

# THE CITY RECORD

Official Journal of The City of New York



#### **VOLUME CXXXV NUMBER 140**

### **MONDAY, JULY 21, 2008**

## **PRICE \$4.00**

TABLE OF CONTENTS
PUBLIC HEARINGS & MEETINGS
Board Meeting
Queens Borough President
City Council
City Planning Commission
Landmarks Preservation Commission2382
Transportation
PROPERTY DISPOSITION
Citywide Administrative Services 2383

Division of Municipal Supply Services 2383
Police
Auction
PROCUREMENT
Administration for Children's Services .2384
Procurement
Buildings
Citywide Administrative Services2384
Division of Municipal Supply Services 2384
Vendor List
Design and Construction

Economic Development Corporation 2384
Employee Retirement System2384
Environmental Protection2384
Bureau of Water Supply
Fire
Health and Hospitals Corporation 2385
Health and Mental Hygiene2385
Agency Chief Contracting Officer2385
Homeless Services
Office of Contracts and Procurement2385
Information Technology and Telecomm. 2385

Juvenile Justice
Labor Relations
Parks and Recreation
Revenue and Concessions
School Construction Authority
AGENCY RULES
Finance
Transportation
SPECIAL MATERIALS
Landmarks Preservation Commission2386
Changes In Personnel
READER'S GUIDE

## THE CITY RECORD

## MICHAEL R. BLOOMBERG, Mayor

MARTHA K. HIRST, Commissioner, Department of Citywide Administrative Services. ELI BLACHMAN, Editor of The City Record.

Published Monday through Friday, except legal holidays by the Department of Citywide Administrative Services of the City of New York under Authority of Section 1066 of the New York City Charter.

Subscription–\$500 a year; daily, \$4.00 a copy (\$5.00 by mail)

Periodicals Postage Paid at New York, N.Y. POSTMASTER: Send address changes to THE CITY RECORD, 1 Centre Street, Room 2208, New York, N.Y. 10007 - 1602

**Editorial Office** 1 Centre Street, Room 2208 New York N.Y. 10007-1602

Telephone (212) 669-8252

Subscription Changes/Information 1 Centre Street, Room 2208 New York N.Y. 10007-1602 Telephone (212) 669-8252

The City of New York Home Page provides Internet access via the WORLD WIDE WEB to solicitations and awards http://www.nyc.gov/cityrecord

## PUBLIC HEARINGS AND MEETINGS

See Also: Procurement; Agency Rules

## **BOARD MEETINGS**

## ■ NOTICE OF MEETINGS

Meets in City Hall, Third Floor, Manhattan, New York 10007 on the second Monday of the month, except August. For changes in the schedule, copies of monthly agendas, or additional information, please call (212) 788-3071 or visit our web site at nyc.gov/artcommission

**City Planning Commission** 

Meets in Spector Hall, 22 Reade Street, New York, New York 10007, twice monthly on Wednesday, at 10:00 A.M., unless otherwise ordered by the Commission.

City Council

Meets by Charter twice a month in Councilman's Chamber, City Hall, Manhattan, New York 10007, at 1:30 P.M.

Contract Awards Public Hearing Meets in Spector Hall, 22 Reade Street, Main Floor,

Manhattan, weekly, on Thursday, commencing 10:00 A.M., and other days, times and location as warranted.

Department of Education
Meets in the Hall of the Board for a monthly business meeting on the Third Wednesday, of each month at 6:00 P.M. The Annual Meeting is held on the first Tuesday of July at 10:00

**Board of Elections** 

32 Broadway, 7th floor, New York, NY 10004, on Tuesday, at 1:30 P.M. and at the call of the Commissioner

**Environmental Control Board** 

Meets at 66 John Street, 10th floor, conference room, New York, NY 10038 at 9:15 A.M., once a month at the call of the Chairman.

**Board of Health** 

Meets in Room 330, 125 Worth Street, Manhattan, New York 10013, at 10:00 A.M., at the call of the Chairman.

**Health Insurance Board** Meets in Room 530, Municipal Building, Manhattan, New York 10007, at call of the Chairman.

**Board of Higher Education** Meets at 535 East 80th Street, Manhattan, New York 10021, at 5:30 P.M., on fourth Monday in January, February, March, April, June, September, October, November and December.

Annual meeting held on fourth Monday in May.

Citywide Administrative Services Division Of Citywide Personnel Services will hold hearings as needed in Room 2203, 2 Washington Street, New York, N.Y.

**Commission on Human Rights** 

Meets on 10th floor in the Commission's Central Office, 40 Rector Street, New York, New York 10006, on the fourth Wednesday of each month, at 8:00 A.M.

In Rem Foreclosure Release Board

Meets in Spector Hall, 22 Reade Street, Main Floor, Manhattan, Monthly on Tuesdays, commencing 10:00 A.M., and other days, times and location as warranted.

Franchise And Concession Review Committee Meets in Spector Hall, 22 Reade Street, Main Floor, Manhattan, Monthly on Wednesdays, Commencing 2:30 P.M., and other days, times and location as warranted.

## Real Property Acquisition And Disposition

Meets in Spector Hall, 22 Reade Street, Main Floor, Manhattan, bi-weekly, on Wednesdays, Commencing 10:00 A.M., and other days, times and location as warranted.

Landmarks Preservation Commission
Meets in the Hearing Room, Municipal Building, 9th Floor
North, 1 Centre Street in Manhattan on approximately three
Tuesday's each month, commencing at 9:30 A.M. unless
otherwise noticed by the Commission. For current meeting dates, times and agendas, please visit our website at www.nyc.gov/landmarks.

Employees' Retirement System

Meets in the Boardroom, 22nd Floor, 335 Adams Street,
Brooklyn, New York 11201, at 9:30 A.M., on the third
Thursday of each month, at the call of the Chairman.

Housing Authority
Board Meetings will be held every other Wednesday at 10:00
A.M. (unless otherwise noted) in the Board Room on the 12th
Floor of 250 Broadway. These meetings are open to the public.
Pre-registration of speakers is required. Those who wish to
register must do so at least forty-five (45) minutes before the scheduled Board Meeting. Comments are limited to the items on the agenda. Speakers will be heard in the order of registration. Speaking time will be limited to three (3) minutes. The public comment period will conclude upon all speakers being heard or at the expiration of thirty (30) minutes allotted by law for public comment, whichever occurs

For Board Meeting dates and times, and/or additional information, please visit our website at nyc.gov/nycha or contact us at (212) 306-6088. Copies of the agenda can be picked up at the Office of the Secretary at 250 Broadway, 12th floor, New York, New York, no earlier than 3:00 P.M. on the Friday before the upcoming Wednesday Board Meeting. Any person requiring a reasonable accommodation in order to participate in the Board Meeting, should contact the Office of the Secretary at (212) 306-6088 no later than five (5) business days before the Board Meeting.

Parole Commission

Meets at its office, 100 Centre Street, Manhattan, New York 10013, on Thursday, at 10:30 A.M.

Board of Revision of Awards

Building, Manhattan, New York 10007, at the call of the Chairman.

**Board of Standards and Appeals** 

Meets at 40 Rector Street, 6th Floor, Hearing Room "E" on Tuesdays at 10:00 A.M. Review Sessions begin at 9:30 A.M. and are customarily held on Mondays preceding a Tuesday public hearing in the BSA conference room on the 9th Floor of 40 Rector Street. For changes in the schedule, or additional information, please call the Application Desk at (212) 513-4670 or consult the bulletin board at the Board's Offices, at 40 Rector Street, 9th Floor.

**Tax Commission**Meets in Room 936, Municipal Building, Manhattan, New York 10007, each month at the call of the President.

## QUEENS BOROUGH PRESIDENT

■ PUBLIC HEARINGS

NOTICE IS HEREBY GIVEN that a Public Hearing will be held by the Borough President of Queens, Helen Marshall, on Thursday, July 24, 2008 at 10:30 A.M., in the Borough Presidents Conference Room located at 120-55 Queens Boulevard, Kew Gardens, New York 11424, on the following

NOTE: Individuals requesting Sign Language Interpreters should contact the Borough President's Office, (718) 286-2860,

TDD users should call (718) 286-2656, no later than FIVE BUSINESS DAYS PRIOR TO THE PUBLIC HEARING.

CD03 - BSA #164-99 BZ - IN THE MATTER of an application submitted by Gerald J. Caliendo, RA, AIA, on behalf of Ivan Douque, pursuant to Sections 11-411& 73-244of the NYC Zoning Resolution, to re-open, extend term and amend previously approved plan of a special permit allowing an existing entertainment and dancing establishment (U.G.12) in a C2-3/R6 district located at 79-03 Roosevelt Avenue, Block 1290, Lot 46, Zoning Map 19d, Jackson Heights, Borough of Queens.

 $\mathbf{CD}~\mathbf{02}$  -  $\mathbf{ULURP}~\mathbf{\#080276}~\mathbf{MMQ}$  - IN THE MATTER of an application submitted by the NYC Economic Development Corporation and the NYC Department of Parks and Recreation, pursuant to Sections 197-c and 199 of the NYC Charter and Section 5-430 et. Seq. of the NYC Administrative Code for an amendment to the City map involving:

- A change in the street system;
- the establishment of a park and park additions;
- the delineation of permanent sewer corridors within an area bounded by 50th Avenue, 2nd Street, the U.S. Pierhead Line at Newtown Creek and the East River;
- the elimination of portions of 48th Avenue between Vernon boulevard and 21st Street;
- the elimination, discontinuance and closing of a portion of Vernon Boulevard and the establishment of a Public Place between 50th and 51st Avenues;
- the adjustment of grades necessitated thereby, and
- any acquisition or disposition of real properties related thereto,

Zoning Map 8d, Hunters Point, Borough of Queens.

(Related Applications: 080362 ZMQ, 080363 ZRQ, 080364 PCQ, 080365 HAQ)

CD 02 - ULURP #080362 ZMQ - IN THE MATTER of an application submitted by the NYC Economic Development Corporation and the Department of Housing Preservation and Development, pursuant to Sections 197-c and 201 of the NYC Charter for an amendment of the Zoning Map Section

- changing from an M1-4 District to an R7-3 District property bounded by 54th Avenue, a line 530 feet easterly of 2nd Street, the U.S. Pierhead and centerline prolongation;
- 2. changing from an M3-1 District to an R10 District property bounded by the southerly street line of 50th Avenue and its westerly prolongation, 2nd Street and its southerly centerline prolongation, the U.S. Pierhead and Bulkhead Line, and the U.S. Pierhead Line:
- 3. establishing within a proposed R7-3 District a C2-5 District bounded by 54th Avenue, a line 75 feet easterly of 2nd Street and its southerly centerline prolongation, a line 695 feet southerly of 54th Avenue, and 2nd Street and its southerly centerline prolongation;
- establishing within a R10 District a C2-5 District 4. bounded by:
  - a. the southerly street line of 50th Avenue sand its westerly prolongation, a line 75 feet easterly of Center Boulevard\*, 51st Avenue\*, and Center
  - b. the southerly street line of 50th Avenue, 2nd Street, 51st Avenue\*, and a line 75 feet westerly of 2nd Street;
  - c. a line 105 feet northerly of Borden Avenue\*, 2nd Street, 51st Avenue\*, and a line 75 feet westerly of 2nd Street:

- d. a line 118 feet northerly of 54th Avenue\*, and Center Boulevard\*;
- e. 54th Avenue\*, a line 75 feet easterly of Center Boulevard\*, 55th Avenue\*, and Center Boulevard\*;
- f. the southerly boundary line of a park\* and its easterly prolongation, 2nd Street, 56th Avenue\*, and a line 75 feet westerly of 2nd Street; and
- g. the southerly boundary line of a park\* and its westerly prolongation, a line 75 feet southeasterly of Center Boulevard\*, 57th Avenue\*, and Center Boulevard\*; and
- 5. establishing a Special Hunters Point South District ("SHP") bounded by the southerly street line of 50th Avenue and its westerly prolongation, 2nd Street, 54th Avenue; a line 530 feet easterly of 2nd Street, the U.S. Pierhead and Bulkhead Line, and the U.S. Pierhead Line;

 $Hunters\ Point,\ Community\ District\ 2,\ Borough\ of\ Queens.$ 

\*Note: Several streets are proposed to be demapped and new streets and parks are proposed to be established under a concurrent application C 080276 MMQ for a change in the City Map.

(Related Applications: 080276 MMQ, 080363 ZRQ, 080364 PCQ, 080365 HAQ)

CD 02 - ULURP #080364 PCQ - IN THE MATTER of an application submitted by the Department of Housing Preservation and Development, pursuant to Section 197-c of the NYC Charter for the acquisition of property located at 2nd Street (Block 1, Lots 1 and 10; Block 5, Lot 1; Block 6, Lots 1,2 and 14) the bed of 54th Avenue between 2nd Street and the East River; and the bed of 55th Avenue between 2nd Street and the East River, Zoning Map No. 8d, Hunters Point, Borough of Queens.

(Related Applications: 080276 MMQ, 080362 ZMQ, 080363 ZRQ, 080365 HAQ)

**CD 02 - ULURP #080365 HAQ -** IN THE MATTER of an application submitted by the Department of Housing Preservation and Development (HPD):

- 1) pursuant to Article 16 of the General Municipal Law of New York State for:
  - a) the designation of property located at 2nd Street (Block 1, Lot 1), 2nd Street (Block 1, Lot 10), 54-02 2nd Street (Block 5, Lot 1), 51-20 & 24, and 52-50 2nd Street (Block 6, Lots 1, 2 and 14) and de-mapped portions of 54th & 55th Avenues, as an Urban Development Action Area: and
  - b) an Urban Development Action Area Project for such area: and
- pursuant to Section 197-c of the NYC Charter for the disposition of such property to a developer selected by HPD;

to facilitate development of Hunters Point South, a mixed-use development , Zoning Map 8d, Hunters Point, Borough of Ouens

(Related Applications: 080276 MMQ, 080362 ZMQ, 080363 ZRQ, 080364 PCQ)

jy18-24

## CITY COUNCIL

■ PUBLIC HEARINGS

NOTICE IS HEREBY GIVEN THAT the Council has scheduled the following public hearings on the matters indicated below:

The Subcommittee on Landmarks, Public Siting and Maritime Uses will hold a public hearing on the following matters in the Council Committee Room, City Hall, New York City, New York 10007, commencing at 11:00 A.M. on Monday, July 21, 2008:

## PIER A LEASE

## MANHATTAN CB-1

20095017 PNM

Application pursuant to Section 1301(2)(f) of the New York City Charter concerning the proposed maritime lease at Pier A in Manhattan between the Department of Small Business Services and Battery Park City Authority.

y11-21

NOTICE IS HEREBY GIVEN THAT the Council has scheduled the following public hearings on the matters indicated below:

The Subcommittee on Zoning and Franchises will hold a public hearing on the following matters in the Council Committee Room, City Hall, New York City, New York 10007, commencing at 9:30 A.M. on Monday, July 21, 2008:

## ST. ANN'S AVENUE DEVELOPMENT

## BRONX CB - 1

C 050018 ZMX

Application submitted by Ebling Partners LLC pursuant to Sections 197-c and 201 of the New York City Charter for an amendment of the Zoning Map, Section No. 6c:

- changing from an M1-1 District to an R7X District property bounded by East 159th Street, Eagle Avenue, East 156th Street, and St. Ann's Avenue;
- 2. establishing within the proposed R7X District a

C2-3 District bounded by East 159 Street, a line 100 feet southeasterly of St. Ann's Avenue, East 156th Street, and St. Ann's Avenue,

as shown on a diagram (for illustrative purposes only) dated March  $24,\,2008.$ 

#### LEADER HOUSE

### MANHATTAN CB - 7 N 050402 ZRM

Application submitted by Leader House Associates, pursuant to Section 201 of the New York City Charter for an amendment of the Zoning Resolution of the City of New York concerning Article VII, Chapter 8 (Special Regulations Applying to Large-Scale Residential Developments), relating to ownership provisions within the former West Side Urban Renewal Area.

Matter <u>underlined</u> is new, to be added; Matter within # # is defined in Section 12-10; Matter in <del>strikeout</del> is text to be deleted; \*\*\* indicates where unchanged text appears in the zoning resolution

ARTICLE VII ADMINISTRATION

Chapter 8:

Special Regulations Applying to Large-Scale Residential Developments

\* \* \* 78-06 Ownership

- Except as otherwise provided in this Section, any #large-scale residential development# for which application is made for an authorization or special permit or modification thereto in accordance with the provisions of this Chapter shall be on a tract of land that at the time of application is all under the control of the applicant(s) as the owner(s) or holder(s) of a written option to purchase. Except as otherwise provided in this Section, no authorization or special permit or modification thereto, shall be granted for such #development# unless the applicant(s) acquired actual ownership (single fee ownership or alternate ownership arrangements according to the #zoning lot# definition in Section 12-10 (DEFINITIONS) for all #zoning lots# comprising the #development#) of, or executed a binding sales contract for, all of the property comprising such tract.
- (b) Except as otherwise provided in paragraph (e) of this Section with respect to a #large scale-residential development# within an urban renewal area or former urban renewal area, for any #large-scale residential development# located in the Community District(s) listed in this paragraph, the owner(s) of a vacant parcel(s) may make application for and be granted modifications of authorizations or special permits previously granted under the provisions of this Chapter with respect to such parcel(s), provided that such modification does not:
  - (1) result in the distribution of #floor area#
    from any #zoning lot# not coextensive
    with or included within such parcel(s); or
  - (2) increase the total allowable #floor area#
    on any #zoning lot# included within such
    parcel(s) beyond that amount permitted
    by the applicable district regulations.

Such modifications may include the withdrawal of such parcel(s) from the boundaries of the #largescale residential development#, provided that such modification would not create a non-compliance within the #large scale residential development#.

Community District

Borough

<del>CD 7</del>

- (b) Notwithstanding the provisions of paragraph (a) of this Section, the following actions shall be permitted:
  - (1) When a #development# is part or all of a designated urban renewal project, the City's urban renewal agency, or a person authorized by such agency, may make application for and  $\underline{may}$  be granted authorizations or special permits under the provisions of this Chapter, even though such #large-scale residential development# does not meet the ownership requirements set forth elsewhere in paragraph (a) of this Section. All parcels comprising such #large-scale residential development# shall be within the designated urban renewal area and subject to the urban renewal controls set forth in the approved urban renewal plan.
  - (2) In the event that the urban renewal plan has expired, the owner(s) of a vacant parcel(s) within such #large-scale residential development#, if located in a former urban renewal area listed in this paragraph, (e) (b)(2), may make application for and may be granted modifications of authorizations or special permits previously granted under the provisions of this Chapter with respect to such parcel(s), pursuant to and subject to the limitations—conditions of paragraph (b)(5) of this Section.

Former Urban Renewal Area

t Side Urban Renewal Area

Community Board

CD7, Manhattan

| Borough Community District Former Urban Renewal Area

Manhattan Community District 7

The owner(s) of a developed parcel(s) within a #large-scale residential development# located in a former urban renewal area listed in paragraph (b)(2), where at least 50 percent of such parcel(s) is located within a C1-9 or C2-8 District, may make application for, and may be granted, modifications of authorizations or special permits previously granted under the provisions of this Chapter, in order to utilize available #floor area# for #commercial# or #community facility uses#, subject to the conditions of paragraph (b)(5) of this Section and provided further that:

West Side Urban Renewal Area

- (i) no #residential use# existing prior to
  (date of enactment) located above the
  level of the ground foor may be changed to
  a non-#residential use#;
- (ii) the #enlarged# portion of the #building#
  shall be restricted to #community facility
  uses# and #commercial uses# listed in
  Use Groups 6A, 6C and 6F, provided that
  any ground floor #community facility
  use#, and any bank or loan office shall
  occupy not more than 25 feet of the #wide
  street# frontage, measured to a depth of
  30 feet from the #wide street line#, and no
  #community facility use# shall be
  permitted above the level of the second
  #story# ceiling;
- (iii) any #enlargement# fronting upon

  Columbus or Amsterdam Avenue shall
  contain a number of establishments, such
  that the entire #block#front on Columbus
  or Amsterdam Avenue shall contain no
  fewer than three establishments, each
  with a separate entrance on Columbus or
  Amsterdam Avenue. The Columbus or
  Amsterdam Avenue frontage of any one
  such establishment shall not exceed 100
  feet;
- (iv) the ground floor street wall of an
  #enlargement# located within C1-9 or
  C2-8 Districts shall be glazed with
  transparent materials which may include
  show windows, glazed transoms or glazed
  portions of doors. Such glazed area shall
  occupy at least 70 percent of the area of
  each such ground floor street wall,
  measured to a height of 12 feet above the
  level of the adjoining sidewalk or public
  access area;
- (v) required #open space# with appropriate circulation, seating, lighting and plantings shall be accessible and usable by all residents of the #development#;
- (vi) a plan, including elevations, shall be submitted showing the proposed #building(s)# and modification, and #open space#; and
- (vii) the #enlargement# enhances the
  streetscape and the design promotes a
  harmonious relationship with the existing
  #development# and contiguous blocks
  within the #large-scale residential
  development#.

In addition, any significant adverse impacts resulting from a #development# or #enlargement# pursuant to such modifications, considered in combination with #developments# or #enlargements# within the same former urban renewal area listed in paragraph (b)(2), previously the subject of modifications under this paragraph, (b)(3), shall have been avoided or minimized to the maximum extent practicable by incorporating as conditions to the modification those mitigative measures that have been identified as practicable.

The provisions of paragraphs (b)(3)(ii) and (b)(3)(iii) shall not apply to #enlargements# of #community facility uses# and bank or loan offices existing prior to (date of enactment), provided that such #enlargement# does not increase existing street frontage on Columbus or Amsterdam Avenues by more than ten feet.

An application filed pursuant to this paragraph, (b)(3), shall be referred to the affected Community Board, and the Commission shall not grant any modification of an authorization or special permit pursuant thereto prior to 45 days after such referral.

(4) For any #large scale residential development#
located in the Community District(s) listed in this
paragraph, (b)(4), the owner(s) of a vacant parcel(s)
may make application for and may be granted
modifications of authorizations or special permits
previously granted under the provisions of this
Chapter with respect to such parcel(s), subject to
the conditions of paragraph (b)(5).

Borough Community District

Queens

Community District #7

5) Modifications of authorizations or special permits previously granted under the provisions of this Chapter, as permitted in paragraphs (b)(2), (b)(3) and (b)(4) of this Section, shall not:

result in the distribution of #floor area#
from any #zoning lot# not coextensive
with or included within such parcel(s); or

increase the total allowable #floor area# on any #zoning lot# included within such parcel(s) beyond that amount permitted by the applicable district regulations.

Such modifications may include the withdrawal of  $\underline{such\ parcel(s)\ from\ the\ boundaries\ of\ the\ \#large}$ scale residential development#, provided that such modification would not create a #non-compliance# within the #large-scale residential development#.

When a #residential large-scale residential development# is to be #developed# or #enlarged# through assemblage by any other governmental agency, other than the City's urban renewal agency, or its agent, having the power of condemnation, authorizations or special permits may be applied for and may be granted under the provisions of this Chapter, even though such #large scale residential development# does not meet the ownership requirements set forth elsewhere in this Section. \* \* \*

## CARROLL GARDENS

#### **BROOKLYN CB-6** N 080345 ZRK

Applicatin submitted by the Department of City Planning pursuant to Section 201 of the New York City Charter for an amendment of the Zoning Resolution of the City of New York, concerning the modification of bulk regulations in Articles II and III, relating to certain narrow streets in Community District 6.

Matter <u>Underlined</u> is new, to be added; Matter in Strikeout is old, to be deleted; Matter within # # is defined in Section 12-10; \* indicate where unchanged text appears in the Zoning Resolution

## OPEN SPACE AND FLOOR AREA REGULATIONS

#### 23-145

#### For residential buildings developed or enlarged pursuant to the Quality Housing Program

R6 R7 R8 R9 R10

In the districts indicated, the maximum #lot coverage# and the maximum #floor area ratio# for any #residential building# on a #zoning lot developed# or #enlarged# pursuant to the Quality Housing Program shall be as set forth in the following table and the maximums for #developments#, or #enlargements# where permitted, located within 100 feet of a #wide street# in R6, R7 or R8 Districts without a letter suffix outside the #Manhattan Core#, shall be as designated by the same district with an asterisk. In an R6 District inside the #Manhattan Core# located within 100 feet of a #wide street#, the maximums shall be indicated by the same district with a double asterisk.

#### MAXIMUM LOT COVERAGE AND FLOOR AREA RATIO FOR QUALITY HOUSING BUILDINGS (in percent)

Maximum #Lot Coverage#

District	#Corner Lot#	#Interior Lot# or #Through Lot#	Maximum #Floor Area Ratio#
R6	80	60	2.20
R6**	80	60	2.43
R6* R6A R7B	80	65	3.00
R6B	80	60	2.00
R7	80	65	3.44
R7* R7A R7D	80 80	65 65	4.00 4.20
R7X	80	70	5.00
R8 R8A R8X	80	70	6.02
R8*	80	70	7.20
R8B	80	70	4.00
R9 R9A	80	70	7.52
R9X	80	70	9.00
R10	100	70	10.00

In Community District 6 in the Borough of Brooklyn, the following #streets# shall be considered #narrow streets# for the purposes of applying #floor area# and open space regulations: Second, Carroll and President Streets, between Smith and Hoyt Streets; First Place, Second Place, Third Place and Fourth Place.

## 23-20

## DENSITY REGULATIONS

## 23-22

## Maximum Number of Dwelling Units or Rooming Units

R1 R2 R3 R4 R5 R6 R7 R8 R9 R10

In all districts, as indicated, the maximum number of #dwelling units# or #rooming units# shall equal the maximum #residential floor area# permitted on the #zoning lot# divided by the applicable factor in the following table. In R1 through R5 Districts, no #rooming units# shall be permitted and any #dwelling unit# shall be occupied by only one #family#. Fractions equal to or greater than threequarters resulting from this calculation shall be considered to be one #dwelling unit# or #rooming unit#.

For the purposes of this Section, where a #floor area ratio# is determined pursuant to Sections 23-142 or 23-143, notwithstanding the #height factor# of the #building#, the maximum #residential floor area ratio# shall be 2.43 in an R6

District within 100 feet of a #wide street#, 3.44 in an R7 District, and 6.02 in an R8 District. In an R6 District beyond 100 feet of a #wide street#, the maximum #residential floor area ratio# shall be as specified in Sections 23-142 or 23-143, or 2.2, whichever is greater.

In Community District 6 in the Borough of Brooklyn, the following #streets# shall be considered #narrow streets# for the purposes of applying density regulations: Second, Carroll and President Streets, between Smith and Hoyt Streets; First Place, Second Place, Third Place and Fourth Place.

#### FACTOR FOR DETERMINING MAXIMUM NUMBER OF DWELLING UNITS OR ROOMING UNITS

District	Factor for #Dwelling Units#	Factor for #Rooming Units#
R1-1	4,750	
R1-2	2,850	
R2, R2A	1,900	
R2X	2,900	
R3-1 R3-2* R3A	625 710	
R3-2 R4 R4-1 R4B	870	
R3X	1,000	
R4A	1,280	
R4** R5** R5B	900	
R5, R5D	760	
R5A	1,560	
R5B***	1,350	
R6 R7 R8B	680	500
R8 R8A R8X R9 R9A	740	530
R9-1 R9X R10	790	600

for #single-# and #two-family detached# and #semidetached residences#

for #residences# in a #predominantly built-up area# for #buildings# subject to the provisions of Section 25-633 (Prohibition of curb cuts in certain districts)

\* \* \*

### 23-60

## HEIGHT AND SETBACK REGULATIONS

## 23-67

## **Special Provisions Relating to Specified Streets**

#### Special Provisions for Zoning Lots Directly Adjoining **Public Parks**

 $R1\ R2\ R3\ R4\ R5\ R6\ R7\ R8\ R9\ R10$ 

In all districts, as indicated, a #public park# with an area of between one and fifteen acres shall be considered a #wide street# for the purpose of applying the regulations set forth in Section 23-63 (Maximum Height of Front Wall and Required Front Setbacks) to any #building or other structure# on a #zoning lot# adjoining such #public park#. However, the provisions of this Section shall not apply to a #public park# more than 75 percent of which is paved.

#### Special provisions for certain streets in Community District 6 in the Borough of Brooklyn

In Community District 6 in the Borough of Brooklyn, the following #streets# shall be considered #narrow streets# for the purposes of applying height and setback regulations: Second, Carroll and President Streets, between Smith and Hoyt Streets; First Place, Second Place, Third Place and Fourth Place.

## **Modifications of Height and Setback Regulations**

R1 R2 R3 R4 R5 R6 R7 R8 R9 R10

In all districts, as indicated, for certain #community facility uses# in specified situations, the Board of Standards and Appeals may modify the regulations set forth in Sections 24-51 to 24-55, inclusive, relating to Height and Setback Regulations, in accordance with the provisions of Section 73-64 (Modifications for Community Facility Uses).

In Community District 6 in the Borough of Brooklyn, the following #streets# shall be considered #narrow streets# for the purposes of applying height and setback regulations: Second, Carroll and President Streets, between Smith and Hoyt Streets; First Place, Second Place, Third Place and Fourth Place.

## 35-24

## Special Street Wall Location and Height and Setback **Regulations in Certain Districts**

## TABLE B HEIGHT AND SETBACK FOR BUILDINGS IN NON-CONTEXTUAL DISTRICTS

\* \* \*

District	Minimum	Maximum	Maximum
	Base	Base	Building
	Height	Height	Height
C1 or C2 mapped in R6** C4-2** C4-3**	* 30	45	55

C1 or C2 mapped in R6* inside Core*** C4-2* inside Core*** C4-3* inside Core***	40		55	65
C1 or C2 mapped in R6* outside Core*** C4-2* outside Core*** C4-3* outside Core***		* * *	60	70

Refers to that portion of a district which is within 100 feet of a #wide street#

Refers to that portion of a district on a #narrow street#, except within a distance of 100 feet from its intersection with a #wide street#

Core refers to #Manhattan Core#.

Note: In Community District 6 in the Borough of Brooklyn, the following #streets# shall be considered #narrow streets# for the purposes of applying height and setback regulations: Second, Carroll and President Streets, between Smith and Hoyt Streets; First Place, Second Place, Third Place and Fourth Place.

## EAST RIVER WATERFRONT

#### MANHATTAN CBs - 1 and 3 N 080358 ZRM

Application submitted by the Department of Small Business Services pursuant to Section 201 of the New York City Charter, for an amendment of the Zoning Resolution of the City of New York concerning Section 62-416 (Special regulations for zoning lots that include parks) relating to the East River Waterfront Esplanade and Piers Project in Community Districts 1 and 3, in the Borough of Manhattan.

Matter in <u>underline</u> is new, to be added; Matter in strikeout is to be deleted; Matter with # # is defined in Section 12-10; \* indicates where unchanged text appears in the Zoning Resolution

#### ARTICLE VI SPECIAL REGULATIONS APPLICABLE TO CERTAIN AREAS

Special Regulations Applying in the Waterfront Area

REQUIREMENTS FOR WATERFRONT PUBLIC ACCESS AND VISUAL CORRIDORS

Special regulations for zoning lots that include parks

In M2 and M3 Districts as permitted in Section 62-27 (Special Use Regulations for Public Parks, Playgrounds or Private Parks), where a #zoning lot# or adjoining #zoning lots# are #predominantly developed# as a park, the requirements of Section 62-41, inclusive, and Section 62-60 shall be deemed satisfied for that portion of the #zoning lots# occupied by such park #use#, provided that:

(a)(1) such park is comprised of a minimum of nine acres of land above water and the #water coverage# of #piers# or #platforms#, located on the #zoning lot# or the #zoning lot# and adjoining #zoning lots#, having at least 600 feet of #shoreline#;

(b)(2)such park provides a continuous paved walkway along the entire portion of the #zoning lots# occupied by such #use# with a minimum clear width of no less than 12 feet, within 40 feet of the #shoreline# for at least 75 percent of those portions of the park that abut the #shoreline#;

such walkway connects with all other #shore public (c)(3)walkways# on the #zoning lot# and adjoining #zoning lots# and any adjoining public sidewalks or other pedestrian areas within #pier# public access areas, a public #street#, #public park#, other public place or park;

such walkway shall be open and accessible from #pier# public access areas, a public #street#, park or other public place at intervals over the length of the park, not exceeding 1,000 feet with an average of 600 feet, by a continuous paved walkway with a minimum clear width of not less than 10 feet;

(e)(5)such park is open and accessible to the public from dawn to dusk, except when hazardous conditions are present that would affect public safety;

(f)(6)a maintenance and operation agreement providing for the maintenance and operation of the park in good condition is entered into with the Department of Parks and Recreation (DPR), except that no such maintenance and operation agreement shall be required for a park developed and maintained by the State or the City of New York, any subdivision or agency of the State or the City, or any public authority or other entity created pursuant to State or local statute for the purpose of operating such a park; and

(g)(7)#visual corridors# shall be provided in accordance with Section 62-42 (Requirements for Visual Corridors).

Any maintenance and operation agreement required pursuant to paragraph (a)(6) of this Section shall include a requirement that prior to obtaining any building permit or opening any portion of the park to the public, the property owner or operator of the park shall post with DPR security in the form of a maintenance bond, letter of credit or other security acceptable to DPR, in an amount certified by a registered architect or landscape architect to be sufficient to cover 125 percent of the cost of maintaining the park for a 12 month period following its final completion, and that such

security shall be replaced every five years with new security in an amount sufficient to cover 125 percent of the then current annual cost of maintaining the park, as certified by a registered architect or landscape architect, for the life of the park. Any maintenance and operation agreement shall be attached to or included within a duly recorded, signed declaration of restrictions, indexed against the #zoning lot#, binding the owners and any lessees, tenants, successors and assigns to maintain and operate the park in conformance with this Section and with the maintenance and operation agreement for the life of the park. The filing of such declaration, where required, shall be a precondition to certification pursuant to paragraph (e) of Section 62-711.

Any portion of a #zoning lot# that is not #developed# for a park #use# shall be subject to all of the requirements of Sections 62-40 and 62-60. For purposes of determining obligations pursuant to this Section, such portions of a #zoning lot# not used for park purposes shall be treated as a separate #zoning lot# or separate #zoning lots#, except that the entire #zoning lot#, including the portion used for park purposes, shall be considered in determining #lot area# for purposes of Section 62-411 (Requirements for shore public

- (b) In order to implement the East River Waterfront Esplanade and Piers Project described in the Final Environmental Impact Statement (FEIS) dated May 18 2007, of the Lower Manhattan Development Corporation and the record of decision (ROD) adopted by such corporation on November 7, 2007 (the ERW Project), in C2-8, C4-6, C6-4 and M1-4 Districts located in Manhattan Community Districts 1 and 3, for #zoning lots predominantly developed# as publicly accessible open space under the ERW Project, the Chairperson shall allow for the phased implementation of such publicly accessible open space, and the requirements of Section 62-40 (REQUIREMENTS FOR WATERFRONT PUBLIC ACCESS AND VISUAL CORRIDORS), inclusive, and 62-60 (DESIGN STANDARDS FOR THE WATERFRONT AREA), inclusive, shall be deemed satisfied,
- (1) the application for certification pursuant to Section 62-711 for any such phase(s) includes a report demonstrating
- a site plan of the design of the publicly accessible open space in such phase(s) has been shown by the applicant to the affected Community Boards and Council Member(s) and such Community Boards and Council Member(s) have had at least 45 days to review such plan;
- (ii) any comments and recommendations of the affected Community Boards and Council Member(s) have been considered by the applicant, and such report includes a response to such comments or recommendations. Where design modifications have been made in response to such recommendations, the report shall address how the design has been modified;
- (iii) the publicly accessible open space in such phase(s) will be open and accessible to the public at a minimum from dawn to dusk, except when hazardous conditions are present that would affect public safety; and
- (iv) a maintenance and operation agreement providing for the maintenance and operation of the publicly accessible open space in such phase(s) in good condition is entered into with the DPR, except that no such maintenance and operation agreement shall be required for a publicly accessible open space developed and maintained by the State or the City of New York, any subdivision or agency of the State or the City, or any public authority or other entity created pursuant to State or local statute for the purpose of operating such publicly accessible open space; and
- (2) the site plan of the design for the publicly accessible open space phase(s) in such application is determined by the Chair to be in substantial compliance with the ERW Project as described in the FEIS and ROD.

No excavation or building permit shall be issued for #development# under any phase for publicly accessible open space under the ERW Project certified pursuant to Section 62-711 in accordance with this paragraph until all applicable federal, state and local permits and approvals have been received with respect to such phase, including, without limitation, permits and approvals of the New York State Department of Environmental Conservation.

The Subcommittee on Landmarks, Public Siting and Maritime Uses will hold a public hearing in the Council Committee Room, City Hall, New York City, New York 10007, commencing at 11:00 A.M. on Monday, July 21, 2008:

The Subcommittee on Planning, Dispositions and Concessions will hold a public hearing on the following matters in the Council Committee Room, City Hall, New York City, New York 10007, commencing at 1:00 P.M. on Monday, July 21, 2008:

## HERITAGE HOUSE

## **MANHATTAN CB-11**

C 080195 HAM

Application submitted by the Department of Housing Preservation and Development (HPD):

- pursuant to Article 16 of the General Municipal Law of New York State for:
  - the designation of property located at 50, 52, 54, 56, 58 and 60 East 131st Street (Block 1755, Lots 45-49 and 146), as an Urban Development Action Area; and
  - b. an Urban Development Action Area Project for such area; and
- pursuant to Section 197-c of the New York City 2) Charter for the disposition of such property to a developer selected by HPD;

to facilitate development of a six-story building, tentatively known as Heritage House, with approximately 40 residential units, to be developed under the Department of Housing Preservation and Development's Cornerstone Program.

20095009 HAK

#### **BROOKLYN CB-4**

Application submitted by the New York City Department of Housing Preservation and Development for Council approval, pursuant to Article 11 of the Private Housing Finance Law, for a modification to a previously approved Urban Development Action Area Project and related tax exemption located at 295 Jefferson Street (Block 3166/Lot 52), Council District No. 4, Borough of Brooklyn.

Proposals subject to Council review and action pursuant to the Urban Development Action Area Act, Article 16 of the New York General Municipal Law, at the request of the Department of Housing Preservation and Development ("HPD"), which requests that the Council:

- 1. Find that the present status of the listed area tends to impair or arrest the sound growth and development of the municipality and that the proposed Urban Development Action Area Project is consistent with the policy and purposes of Section 691 of the General Municipal Law;
- 2. Waive the area designation requirement of Section 693 of the General Municipal Law pursuant to said Section:
- Waive the requirements of Sections 197-c and 197-d 3. of the New York City Charter pursuant to Section 694 of the General Municipal  $\bar{L}aw;$  and
- 4. Approve the project as an Urban Development Action Area Project pursuant to Section 694 of the General Municipal Law.

NON-		BLOCK/		COMMUNI	TY
<u>ULURP NO.</u> 20095001 HAX	ADDRESS 665 Jefferson Place	<b>LOT</b> 2936/65	BORO Bronx	PROGRAM BO Asset Sales	<b>ARD</b> 03
20095002 HAX	667 Jefferson Place	2935/64	Bronx	Asset Sales	03
20095003 HAK	332 Eldert Street	3419/24	Brooklyn	Asset Sales	04
20095004 HAK	38 Martense Street	5089/20	Brooklyn	Asset Sales	14
	72, 74 Lott Street	5127/15,16	Brooklyn	Asset Sales	17
20095006 FIAQ	76-04 Little Neck Parkway	8505/38	Queens	Asset Sales	13
20095007 HAQ	39-22 29th Street	398/33	Queens	Asset Sales	01
20095008 HAQ	218-14 103rd Avenue	11107/31	Queens	Asset Sales	13

jy15-21

#### NOTICE IS HEREBY GIVEN THAT the Council has scheduled the following public hearings on the matters indicated below:

The Subcommittee on Zoning and Franchises will hold a public hearing on the following matters in the Council Committee Room, City Hall, New York City, New York 10007, commencing at 9:30 A.M. on Monday, July 21, 2008:

## **HUDSON YARDS**

## MANHATTAN CB - 4

N 080184 (A) ZRM

A revised application submitted by the Department of City Planning pursuant to Section 201 of the New York City Charter, for an amendment of the Zoning Resolution of the City of New York, concerning Article IX, Chapter 3 (Special Hudson Yards District), concerning Article IX, Chapter 6 (Special Clinton District), and concerning Article VIII, Chapter 1 (Special Midtown District).

Matter in <u>underline</u> is new, to be added; Matter in strikeout is old, to be deleted; Matter within # # is defined in Section 12-10; \* \* indicates where unchanged text appears in the Zoning Resolution

## **Article VIII - Special Purpose Districts**

#### Chapter 1 **Special Midtown District**

## General provisions

Additional floor area bonuses All #developments# located on the west side of

\* \* \*

\* \* \*

Eighth Avenue between 42nd and 45th Streets within the Theater Subdistrict may receive an increase in #floor area# pursuant to Section 96-21 (Floor Area Increase) 96-22 (Special Regulations for Eighth Avenue Perimeter Area) for those #developments# complying with the provisions of Section 23-90 (INCLUSIONARY HOUSING).

## **Article IX - Special Purpose Districts**

Chapter 3 Special Hudson Yards District

(d)

**Applicability of District Regulations** 

Applicability of Chapter 4 of Article VII

## Modification of use and bulk regulations for zoning lots bounding Hudson Boulevard Park

Where the #lot line# of a #zoning lot# coincides with the boundary of the #public parks# located between West  $35^{\hbox{\scriptsize th}}$ Street, Hudson Boulevard East, West 33rd Street and Eleventh Avenue, such #lot line# shall be considered to be the #street line# of Hudson Boulevard West for the purposes of applying all #use# and #bulk# regulations of this Resolution.

Where the #lot line# of a #zoning lot# coincides with the boundary of the #public park# located between West 39th Street, Tenth Avenue, West 38th Street and Eleventh Avenue, such #lot line# shall be considered to be the #street line# of Hudson Boulevard East and West, as applicable, for the purposes of applying all #use# and #bulk# regulations of this Resolution.

## Retail Continuity and Glazing Requirements Along **Designated Streets**

Map 2 (Mandatory Ground Floor Retail and Glazing) in Appendix A of this Chapter specifies locations where the special ground floor #use# and transparency requirements of this Section apply. Such regulations shall apply along either 100 percent or 50 percent of the building's #street# frontage, as indicated on Map 2.

#Uses# located on the ground floor level or within five feet of #curb level#, and within 50 feet of the #street line# shall be limited to #commercial uses# permitted by the underlying zoning district, but not including #uses# listed in Use Groups 6B, 6E, 7C, 7D, 8C, 8D, 9B, 10B, 11 or 12D. A building's #street# frontage shall be allocated exclusively to such #uses#, except for lobby space, entryways or entrances to subway stations. In no event shall the length of #street# frontage occupied by lobby space or entryways exceed, in total, 40 feet or 25 percent of the building's total #street# frontage, whichever is less, except that the width of a lobby need not be less than 20 feet.

For any new #development# or #enlargement# on such designated retail #streets#, each ground floor #street wall# shall be glazed with materials which may include show windows, glazed transoms or glazed portions of doors. Such glazed area shall occupy at least 70 percent of the area of each such ground floor #street wall#, measured to a height of 10 feet above the level of the adjoining sidewalk or public access area. Not less than 50 percent of such area shall be glazed with transparent materials and up to 20 percent of such area may be glazed with translucent materials. For #developments# or #enlargements# fronting upon Hudson Boulevard that are adjacent to existing #buildings# located within the Hudson Boulevard #street# bed or #public park#, the Hudson Boulevard #street wall# of such new #development# or #enlargement# shall be designed in a manner that will enable the glazing requirements of this section to be met upon demolition of the #buildings# within such #street# bed or #public park#, and, within six months of such demolition, such glazing requirements shall be complied

The provisions of this Section shall not apply along the northern #street# frontage of West 35th through West 39th Streets within 100 feet of Eleventh Avenue, as shown on Map 2. However, any #zoning lot# fronting on such #streets# and partially within 100 feet of Eleventh Avenue may, as an alternative, apply the provisions of this Section to the entire West 35th, West 36th, West 37th, West 38th or West 39th Street frontage of the #zoning lot#.

## 93-20 FLOOR AREA REGULATIONS

## 93-223

Maximum floor area ratio in Hell's Kitchen Subdistrict D

Subareas D1 and D2 (a)

> In Subareas D1 and D2 of Hell's Kitchen Subdistrict D, the basic maximum #floor area ratios# of non-#residential buildings# are set forth in Row A in the table in Section 93-22 and may be increased to the amount specified in Row C pursuant to Section 93-31 (District Improvement Fund Bonus) or through the transfer of #floor area# from the #Phase 2 Hudson Boulevard and Park# as set forth in Section 93-32. The basic maximum #floor area ratios# of any #building# containing #residences# are set forth in Row B.

> The #floor area ratio# of any #building# containing #residences# may be increased from 6.5 pursuant to Section 93-31 (District Improvement Fund Bonus) or through the transfer of #floor area# from the #Phase 2 Hudson Boulevard and Park# as set forth in Section 93-32, and pursuant to Section 23-90 (INCLUSIONARY HOUSING), as modified by Section 93-23, as follows:

- The #residential floor area ratio# may be (1) increased from 6.5 to a maximum of 12.0 only if for every five square feet of #floor area# increase pursuant to Sections 93-31 or 93-32 there is a #floor area# increase of six square feet, pursuant to Section 23-90, as modified by Section 93-23.
- (2)Any #floor area# increase above a #floor area ratio# of 12.0 shall be only pursuant to Section 93-31 or 93-32.

Furthermore, in Subarea D1, the #floor area ratio# on a #zoning lot# may exceed 13.0 only where the community facility #floor area ratio# is not less than the excess of such #floor area ratio# above 13.0.

#### 93-30 SPECIAL FLOOR AREA REGULATIONS 93-31 **District Improvement Fund Bonus**

In the #Special Hudson Yards District# and Area P-2 of the #Special Garment Center District#, the Chairperson of the City Planning Commission shall allow, by certification, the applicable basic maximum #floor area ratio# to be increased up to the maximum amount specified in Sections 93-21, 93-22 or 121-31, as applicable, provided that instruments in a form acceptable to the City are executed and recorded ensuring and that, thereafter, a contribution has been be deposited in the #Hudson Yards District Improvement Fund#. The

execution <u>and recording</u> of such instruments <u>and the payment of such non-refundable contribution</u> shall be a precondition to the filing for or issuing of any building permit <u>allowing more than the basic maximum #floor area#</u> for such #development# or #enlargement#.

The Commissioner of Buildings shall not authorize the construction of any #development# or #enlargement# utilizing #floor area# bonused pursuant to this Section, including foundations with respect thereto, nor shall the construction of any bonused portion thereof be authorized, until the Chairperson has certified that the requirements of this Section have been met. Nothing herein shall limit the ability of the Commissioner of Buildings to issue a permit for the construction of a #development# or #enlargement# which does not utilize such bonused floor area.

Such The contribution amount shall be \$100 per square foot of #floor area# as of January 19, 2005, and shall be adjusted by the Chairperson annually on July 1 of the following year and each year thereafter, . Such adjustment shall occur on August 1 of each calendar year, based on the percentage change in the Consumer Price Index for all urban consumers as defined by the U.S. Bureau of Labor Statistics for the twelve months ended on June 30 of that year The contribution amount shall be determined based upon the rate which is in effect at the time the contribution is received, and contributions may be made only on days when the Hudson Yards Infrastructure Corporation (the "Corporation") is open for business and during business hours as specified by the Corporation.

The Commission may promulgate rules regarding the administration of this Section, and the Commission may also, by rule, adjust the contribution amount specified in the preceding paragraph to reflect changes in market conditions within the #Hudson Yards Redevelopment Area# if, in its judgment, the adjusted amount will facilitate the district-wide improvements that are consistent with the purposes of this Chapter and the purposes of the #Special Garment Center District#. The Commission may make such an adjustment by rule, not more than once a year.

For any such adjustment by rule decreasing the contribution amount, or increasing the contribution amount by more than the percentage change in the Consumer Price Index for all urban consumers, the following shall apply:

- (a) Such rule shall be effective for not more than two years; and
- (b) The Commission shall not publish the proposed rule pursuant to the City Administrative Procedure Act unless the City Council Land Use Committee and the Department of City Planning have jointly filed an application for a zoning text amendment under Section 201 of the New York City Charter, which would make such adjustment of the contribution amount permanently effective. The contribution amount established under such rule as finally adopted shall continue in effect with further adjustments based upon the Consumer Price Index for all urban consumers, until the next adjustment of the contribution amount pursuant to this Section.

Such contribution amount shall be payable or secured at the time foundation work has been completed and the Commissioner of Buildings shall not authorize any additional construction until the Chairperson has certified that payment has been made or adequate security therefore has been provided.

\* \* \* \*

#### 93-34 Distribution of Floor Area in the Large-Scale Plan Subdistrict A

\* \* \*
(b) Requirements for application

An application filed with the Chairperson of the Commission for the distribution of #floor area# by certification pursuant to paragraph (a) of this Section shall be made jointly by the owner of the #development# rights of the Eastern Rail Yards Subarea A1 and the receiving site and shall include:

- (1) a site plan and #floor area# zoning calculations for the receiving site; and
- (2) a copy of the distribution instrument legally sufficient in both form and content to effect such a distribution, together with a notice of the restrictions limiting further development of the Eastern Rail Yards Subarea A1.

Such N-notice of restrictions shall be filed by the owners of the respective sites in the Borough Office of the Register of the City of New York, indexed against the Eastern Rail Yards Subarea A1 and the receiving site, a certified copy of which shall be submitted to the Chairperson of the Commission. Receipt of certified copies thereof shall be a pre-condition to issuance of any building permit for any #development# or #enlargement# utilizing #floor area# distributed pursuant to this Section, including foundations with respect thereto, including any foundation or alteration permit, for any #development# or #enlargement# on the receiving site. Nothing herein shall limit the ability of the Commissioner of Buildings to issue a permit for the construction of a #development# or #enlargement# which does not utilize such distributed #floor area#.

#### 93-50 SPECIAL HEIGHT AND SETBACK REGULATIONS IN SUBDISTRICTS A THROUGH E

In Subdistricts A through E, the height and setback regulations set forth in Section 93-42 shall apply, except that such regulations are modified in certain locations as set forth in this Section. Such modifications include the establishment of #street wall# location regulations, minimum base heights, and maximum length of building walls for towers, and modifications of maximum base heights, depths of required setbacks, and tower #lot coverage#. Special provisions for recesses and sidewalk widenings are as follows:

(a) Recesses

Where #street walls# are required to be located on #street lines# or sidewalk widening lines, ground floor recesses up to three feet deep shall be permitted for access to building entrances, and deeper recesses shall be permitted only where necessary to comply with the pedestrian circulation space provisions of Section 93-63. Above the level of the second #story# or a height of 30 feet, whichever is greater, and up to any specified minimum base height, recesses are permitted provided that the  $\underline{aggregate\ length\ of\ such\ recesses\ does\ not\ exceed\ 30}$ percent of the length of the required #street wall# at any level, and the depth of such recesses does not exceed five feet. No limitations on recesses shall apply above any specified minimum base height or to any portion of a #zoning lot# where #street walls# are not required.

Where #street walls# are required to extend along the entire #street# frontage of a #zoning lot#, no recesses shall be permitted within 20 feet of an adjacent #building#, or within 30 feet of the intersection of two #street lines# except where corner articulation rules apply.

(b) Sidewalk Widenings

Where a #street wall# is required to extend along the entire #street# frontage of a #zoning lot#, and such #street# is intersected by a #street# with a mandatory sidewalk widening, no #street wall# shall be required within such sidewalk widening. Where corner articulation rules apply, the inner boundary of any required sidewalk widening may be considered to be the #street line#. The mandatory #street wall# requirements are illustrated on Map 3 in Appendix A of this Chapter. Where sidewalk widening lines are specified, such lines shall be parallel to and five or ten feet from the #street line#, as required pursuant to Section 93-61 and illustrated on Map 4 (Mandatory Sidewalk Widenings) in Appendix A.

#### 93-512 Subareas A3, A4 and A5 of the Large-Scale Plan Subdistrict A

(a) Hudson Boulevard

For the purposes of this paragraph, (a), Hudson Boulevard shall be considered to be a #wide street#. The #street wall# of the #development# or #enlargement# shall be located on the Hudson Boulevard sidewalk widening line and extend along at least 70 percent of the length of the Hudson Boulevard frontage of the #zoning lot#, and shall rise without setback to a minimum base height of 90 feet and a maximum base height of 120 feet. On #corner lots#, the maximum base height may apply along intersecting #narrow street lines# for a distance of 100 feet from its intersection with Hudson Boulevard. Above a height of 120 feet, a setback at least 25 feet in depth is required from the Hudson Boulevard #street line#, and setbacks from intersecting #narrow streets# shall comply with the provisions of paragraph (b) of Section 93-42 (Height and Setback in Subdistricts A through

Alternatively, for #zoning lots# that occupy the entire Hudson Boulevard #block# front, the Hudson Boulevard #street wall# may rise above a height of 120 feet without setback at the Hudson Boulevard sidewalk widening line, provided that:

- (1) the aggregate width of such #street wall# facing Hudson Boulevard does not exceed 100 feet;
- (2) all other portions of the #building# that exceed a height of 120 feet are set back at least 25 feet from the Hudson Boulevard #street line# at a height not lower than 90 feet; and
- (3) all portions of the #building# that exceed a height of 120 feet are set back from a #narrow street# in compliance with the provisions of paragraph (b) of Section 93-42.

For the purposes of applying the #street wall# location and setback provisions of this paragraph to #developments# and #enlargements# fronting on the #public park# between West 38th and West 39th Streets, the #street lines# and sidewalk widening lines of Hudson Boulevard shall be prolonged northward to West 39th Street.

\* \* \*

### 93-513 Four Corners Subarea A2

(a) Hudson Boulevard

The provisions of paragraph (a) of Section 93-512 (Subareas A3, A4 and A5 of the Large-Scale Plan Subdistrict A) shall apply, except that the maximum base height shall be 150 feet., and, for the purposes of applying such #street wall# location and setback provisions to #developments# and #enlargements# fronting upon the #public park# between West 33<sup>rd</sup> and West 35<sup>th</sup> Streets, the westerly #street line# and sidewalk widening lines of Hudson Boulevard West shall be prolonged southward to West 33<sup>rd</sup> Street.

93-54

Special Height and Setback Regulations in Hell's Kitchen Subdistrict D

#### 93-541 Height and setback in Subareas D1 and D2

(a) Tenth Avenue (1) For #

- For #zoning lots# that do not occupy the entire Tenth Avenue #block# front, and for #zoning lots# that occupy the entire Tenth Avenue #block# front where existing #residential buildings# will remain, the #street wall# of any #development# or #enlargement# shall be located on and extend along the entire Tenth Avenue #street line#, except that to allow for corner articulation, the #street wall# may be located anywhere within an area bounded by intersecting #street lines# and lines 15 feet from and parallel to such lines. Such #street wall# shall rise without setback to a minimum base height of 90 feet and a maximum base height of 150 feet, except that such minimum base height requirement shall not apply to any existing #residential buildings# to remain. Where such #zoning lots# also front upon a #narrow street#, these provisions shall apply along such #narrow street# frontage for a minimum distance of 50 feet and a maximum distance of 100 feet from the intersection of Tenth Avenue. Above a height of 150 feet, the setback provisions of paragraph (b) of Section 93-42 shall apply.
- (2)For #zoning lots# that occupy the entire Tenth Avenue #block# front, and where no existing #buildings# fronting upon Tenth Avenue will remain, the #street wall# of the #development# or #enlargement# shall be located within 10 feet of the Tenth Avenue #street line# and extend along the entire Tenth Avenue frontage of the #zoning lot# and shall rise without setback to a minimum base height of 90 feet and a maximum base height of 150 feet. These provisions shall apply for a minimum distance of 50 feet and a maximum distance of 100 feet from the intersection of Tenth Avenue.

Above a height of 150 feet, the setback provisions of paragraph (b) of Section 93-42 shall apply. Alternatively, for #zoning lots# that occupy the entire Tenth Avenue #block# front and no portion of any #building# is within 10 feet of the Tenth Avenue #street line#, the Tenth Avenue #street wall# may rise above 150 feet without setback, provided that:

(1)(i) the aggregate width of such #street wall# does not exceed 100 feet;

(2)(ii) all other portions of the #building# that exceed a height of 150 feet are set back at least 10 feet from the Tenth Avenue #street wall# of the #building# at a height not lower than 90 feet; and

(2)(iii) all portions of the #building# that exceed a height of 150 feet are set back from a #narrow street# in compliance with the provisions of paragraph (b) of Section 93-42, and

(iv)

all portions of the Tenth Avenue
#street wall# that do not exceed
a height of 90 feet are located
ten feet from the Tenth Avenue
#street line#, except that
recesses may be provided in
accordance with the recess
provisions of paragraph (a) of
Section 93-50. Above a height of
90 feet, up to a height of 150
feet, any #street wall# facing
Tenth Avenue shall be located
no closer to Tenth Avenue than
10 feet.

(b) Hudson Boulevard

The regulations set forth in paragraph (a) of Section 93-512 (Subareas A3, A4 and A5 of the Large-Scale Plan Subdistrict A) shall apply, except that wherever a setback from the Hudson Boulevard #street line# is required to be at least 25 feet deep, such setback depth may be reduced to 15 feet.

(c) Midblocks between Tenth Avenue and Hudson Boulevard

The regulations set forth in paragraph (c) of Section 93-512 shall apply.

(d) Length of building wall

The maximum length of any #story# located above a height of 150 feet that faces north or south shall not exceed 100 feet. Such length shall be measured by inscribing within a rectangle the outermost walls at the level of each #story# entirely above a height of 150 feet. Any side of such rectangle from which perpendicular lines may be drawn to the nearest

#narrow street line# shall not exceed 100 feet.

(e) Tower #lot coverage#

> Where more than one tower on a #zoning lot# contains #residences#, the minimum #lot area# requirement of paragraph (c)(1) of Section 93-42 shall not apply to the highest 80 feet of at least half of the number of such towers.

#### 93-542 Height and setback in Subareas D4 and D5

In Subareas D4 and D5 of Hell's Kitchen Subdistrict D, the underlying height and setback regulations shall apply, except

- the rooftop regulations set forth in Section 93-41 shall apply to all #developments# or #enlargements#; and (a)
- (b) within the C2-5 District of Subarea D4, #commercial uses# shall be limited to two #stories# or a height of 30 feet, whichever is less.
- within the C1-7A District of Subarea D5, recesses in (c) the #street wall# of any #building# facing Ninth Avenue shall not be permitted within 20 feet of an adjacent #building# or within 30 feet of the intersection of two #street lines#, except as provided for permitted corner articulation.

## Special Height and Setback Regulations in the South of Port Authority Subdistrict E

In the South of Port Authority Subdistrict E, for any #development# or #enlargement# on a #zoning lot# fronting on Eighth Avenue, the #street wall# of such #development# or #enlargement# shall be located on the Eighth Avenue sidewalk widening line and extend along the entire #street# frontage of the #zoning lot#. Such #street wall# shall rise without setback to a minimum height of 90 feet or the height of the #wildiage #street wall# shall rise with the street wall# shall rise with the of the #building#, whichever is less, and a maximum height of 120 feet. Above a height of 90 feet, no portion of the #development# or #enlargement# shall penetrate a #sky exposure plane# that begins at a height of 120 feet above the Eighth Avenue sidewalk widening line and #street lines# of West 39th Street and West 40th Streets, as applicable, and rises over the #zoning lot# at a slope of four feet of vertical distance for each foot of horizontal distance except as provided

- any portion of the #building or other structure developed# or #enlarged# pursuant to the tower regulations of Sections 33-45 or 35-63, as applicable, (a) may penetrate the #sky exposure plane#,
- permitted obstructions, as listed in paragraph (a) of Section 93-41, may penetrate the #sky exposure plane#. In addition, a dormer, as listed in paragraph (c) of Section 23-62, may penetrate the #sky exposure plane#.

#### <del>93-55</del> 93-56 Special Permit for Modification of Height and Setback Regulations

#### 93-65 **Transit Easements**

Any #development# or #enlargement# on a #zoning lot# that includes the locations listed below shall provide an easement for subway-related use and public access to the subway mezzanine or station:

- The area bounded by Tenth Avenue, West 41st (a) Street, a line 190 feet east of and parallel to Tenth Avenue, and a line 55 feet south of and parallel to West 41st Street. The entrance shall be accessed from Tenth Avenue.
- (b) The area bounded by the western boundary of the #public park# between West 34th and West 35th Streets, West 34th Street, a line 40 feet west of and rallel to the western boundary of the #public park# between West 34th and West 35th Streets and a line 75 feet north of and parallel to West 34th Street. The entrance shall be accessed from the #public park# between West 34th and West 35th
- The area bounded by Eleventh Avenue, West 36th Street, a line 90 feet east of and parallel to Eleventh Avenue, a line 50 feet south of and parallel to West 36th Street, a line 50 feet east of and parallel to
- (<del>d)</del>(b) For any #development# or #enlargement# on a #zoning lot# that includes the southwest corner of West 40th Street and Eighth Avenue, the transit easement shall accommodate a relocated subway entrance from the adjoining sidewalk to a location within the #development# or #enlargement#.

## **Article IX - Special Purpose Districts**

#### Chapter 6 **Special Clinton District**

## 96-20 PERIMETER AREA

#Developments# within the Perimeter Area shall be eligible for increased #floor area# only pursuant to Sections 96-21 (Special Regulations for 42nd Street Perimeter Area) or 96-22 (Special Regulations for Eighth Avenue Perimeter Area)....

## Special Regulations for 42<sup>nd</sup> Street Perimeter Area

The provisions of this Section shall apply to #developments# or #enlargements# located in all #Commercial Districts# within the area bounded by the following:

(b) Floor area regulations

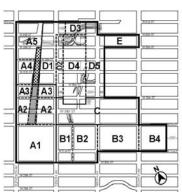
> (2)Floor area regulations in Subarea 2

> > In Subarea 2 of the 42nd Street Perimeter Area as shown in Appendix B, the basic #floor area ratio# of any #development# or #enlargement# shall be 10.0. However, the #floor area ratio# of any #development# or #enlargement# containing #residential use# may exceed 10.0 to a maximum of 12.0 only in accordance with the provisions of Section 23-90 (INCLUSIONARY HOUSING), except that any units for which a #floor area# increase has been earned pursuant to Section 23-90 shall be within the #Special Clinton District#. For #developments# or #enlargements# that have fully utilized the Inclusionary Housing Program, the maximum permitted #floor area ratio# may be increased from 12.0 to 15.0 for new legitimate theater in accordance with the provisions of Section 96-25 (Floor Area Bonus for New Legitimate Theater Use).

> > Where a transit easement volume is required on a #zoning lot# in Subarea 2, such easement volume may be temporarily used by the owner of the #zoning lot# for any permitted #uses# until such time as required by the Transit Authority or by its designee for subway purposes. Any such floor spaces occupied by such transit easement volume shall not count as #floor area#. Improvements or construction of a temporary nature within the easement volume for such temporary #uses# shall be removed by the owner of the #zoning lot# prior to the time at which public #use# of the easement area is required. A minimum notice of six months in writing shall be given by the Transit Authority to the owner of the #zoning lot# to vacate the tenants of such temporary #uses#.

## Special Hudson Yards District

ing Resolution Section: 93-A (ARTICLE IX; CHAPTER 3) APPENDIX A (1/19/05) Map 1: Special Hudson Yards District, Subdistricts and Su



- Special Hudson Yards District
- Subdistricts ---- Subareas within subdistricts
- Phase 1 Hudson Boulevard and Park
- Phase 2 Hudson Boulevard and Park

Large-Scale Plan Subdistrict A Eastern Rail Yard Subarea A Four Corners Subarea A2

Subareas A3 through A5

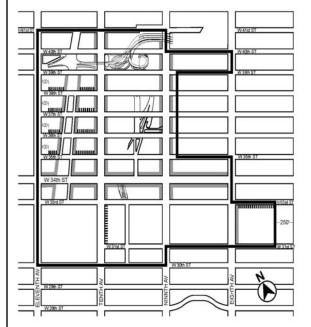
Farley Corridor Subdistrict B Western Blocks Subarea B1 Central Blocks Subarea B2 Farley Post Office Subarea B3 Pennsylvania Station Subarea B4

34th Street Corridor Subdistrict C Hell's Kitchen Subdistrict D

Subareas D1 through D5 South of Port Authority Subdistrict E

## **Special Hudson Yards District**

Zoning Resolution Section: 93-A (ARTICLE IX; CHAPTER 3) APPENDIX A (1/19/05 Map 2: Mandatory Ground Floor Retail



- Special Hudson Yards District
- 100% Retail Requirement

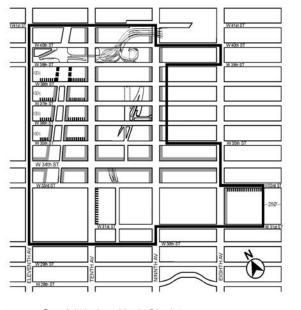
50% Retail Requirement

EXISTING

**EXISTING** 

## Special Hudson Yards District

Zoning Resolution Section: 93-A (ARTICLE IX; CHAPTER 3) APPENDIX A (1/19/05) Map 2: Mandatory Ground Floor Retail and Glazing Requir



- Special Hudson Yards District
- 100% Retail and Glazing Requirement
- 50% Retail and Glazing Requirement
- Glazing Requirement Only

## PROPOSED

## **Special Hudson Yards District**

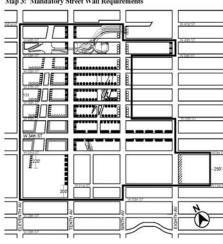
Resolution Section: 93-A (ARTICLE IX; CHAPTER 3) APPENDIX A (\_/ /\_)

Map 3: Mandatory Street Wall Requirements

## Special Hudson Yards District

	Minimum Base Height	Maximum Base Height	Percentage of zoning street frontage that must occupied by a street w	be
***************************************	60'	85'	100%	
•••••	60'	85'	None	
	60'	120'	50%	
	90'	120'	70%	
•••••	60'	150'	70%	
	90'	150'	100%	
	90'	150'	70%	EVICTING
	90'	150'	35%	<b>EXISTING</b>
	120'	150'	100%	

Special Hudson Yards District
Zoning Resolution Section: 93-A (ARTICLE IX; CHAPTER 3) APPENDIX A (\_/\_\_) Map 3: Mandatory Street Wall Requirements



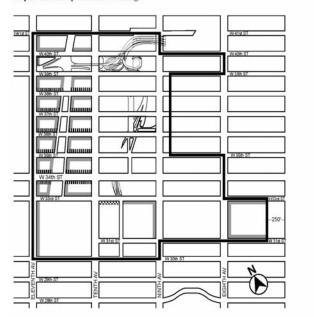
## Special Hudson Yards District

	Minimum Base Height	Maximum Base Height	Percentage of zoning lot street frontage that must be occupied by a street wall
***************************************	60'	85'	100%
	60'	85'	None
	60'	120'	50%
	90'	120'	70%
	60'	150'	70%
	90'	120'	100%
	90'	150'	100%
	90'	150'	70% <b>P</b>
,,,,,,,,,,,,,,,,,,,,,,,,,,,,,,,,,,,,,,,	90'	150'	35%
	120'	150'	100%

**PROPOSED** 

## Special Hudson Yards District

Zoning Resolution Section: 93-A (ARTICLE IX; CHAPTER 3) APPENDIX A (1/19/05) Map 4: Mandatory Sidewalk Widenin



Special Hudson Yards District

10' Sidewalk widening

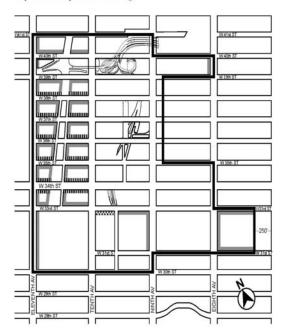
**EXISTING** 

5' Sidewalk widening

5' Sidewalk widening required if more than 75% of the total floor area existing on the zoning lot on January 19, 2005 is demolished

## **Special Hudson Yards District**

Zoning Resolution Section: 93-A (ARTICLE IX; CHAPTER 3) APPENDIX A ( ) Map 4: Mandatory Sidewalk Widenings



Special Hudson Yards District

10' Sidewalk widening

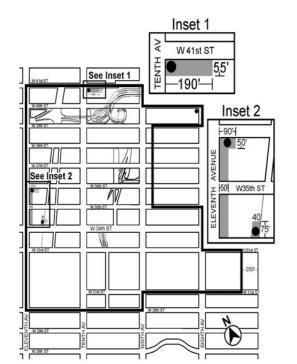
PROPOSED

5' Sidewalk widening

5' Sidewalk widening required if more than 75% of the total floor area existing on the zoning lot on January 19, 2005 is demolished

## Special Hudson Yards District

Zoning Resolution Section: 93-A (ARTICLE IX; CHAPTER 3) APPENDIX A (1/19/05) Map 5: Transit Easements and Subway Entrances



Special Hudson Yards District

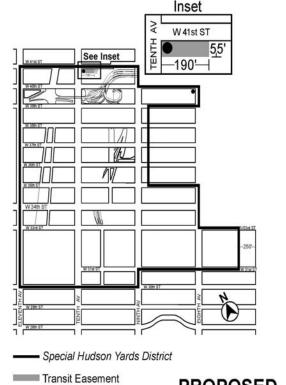
Transit Easement

Subway Entrance

**EXISTING** 

## Special Hudson Yards District

Zoning Resolution Section: 93-A (ARTICLE IX; CHAPTER 3) APPENDIX A (\_/\_/\_) Map 5: Transit Easement and Subway Entrance



PROPOSED

Subway Entrance

jy15-21

#### HEARING BY THE COMMITTEE ON RULES. PRIVILEGES AND ELECTIONS

THE COMMITTEE ON RULES, PRIVILEGES AND ELECTIONS WILL HOLD A HEARING ON WEDNESDAY, JULY 23, 2008, AT 10:30 A.M. IN THE COUNCIL CHAMBERS, CITY HALL, NEW YORK, NEW YORK 10007 ON THE FOLLOWING MATTER:

**Advice and Consent** 

M-1079, Communication from the Queens Borough President submitting the name of Irwin G. Cantor for re-appointment as a member of the **New York City Planning Commission** ("CPC") pursuant to §§ 31 and 192(a) of the *New York City Charter*. Should Mr. Cantor receive the advice and consent of the Council, he will serve the remainder of a fiveyear term that expires on June 30, 2013.

## AND SUCH OTHER BUSINESS AS MAY BE NECESSARY

A Calendar of speakers will be established in advance. Persons interested in being heard should write to the Honorable Christine C. Quinn, Speaker of the City Council, City Hall, New York, New York 10007, setting forth their name, representation and viewpoints.

> Hector L. Diaz City Clerk, Clerk of the Council

> > jy17-23

## CITY PLANNING COMMISSION

■ PUBLIC HEARINGS

NOTICE IS HEREBY GIVEN THAT RESOLUTIONS Have been adopted by the City Planning Commission scheduling public hearings on the following matters to be held at Spector Hall, 22 Reade Street New York, New York, on Wednesday, July 23, 2008, commencing at 10:00 A.M.

#### BOROUGH OF BROOKLYN No. 1 **FULTON STREET BID**

N 080456 BDK

 ${\bf IN} {\bf \ THE \ MATTER \ OF}$  an application submitted by the Department of Small Business Services on behalf of the Fulton Street Business Improvement District pursuant to Section 25-405 of the Administrative Code of the City of New York, as amended, concerning the formation of the Fulton Street Business Improvement District.

#### BOROUGH OF MANHATTAN Nos. 2, 3 & 4 EAST 125TH STREET DEVELOPMENT No. 2

C 080331 HAM

IN THE MATTER OF an application submitted by the Department of Housing Preservation and Development

- pursuant to Article 16 of the General Municipal Law of New York State for:
  - the designation of property located at 2293 Third Avenue (Block 1789, Lot 46); East 125th Street to East 126th Street, from 2nd Avenue to 3rd Avenue (Block 1790, Lots 1, 3, 5, 6, 8, 12, 13, 20, 24, 25, 26-31, 40, 41, 44-46, 49, and 101); 2321 3rd Avenue (Block 1791, Lot 1); 2469 2nd

Avenue (Block 1791, Lot 25); and 230 East 127th Street (Block 1791, Lot 34), Sites 13A, 12, 8A, and 9 of the Harlem-East Harlem Urban Renewal Area, as an Urban Development Action Area; and

- b) an Urban Development Action Area Project for such area; and
- 2) pursuant to Section 197-c of the New York City Charter for the disposition of such property to a developer selected by HPD;

to facilitate development of a mixed use project, tentatively known as the East 125th Street Development, with residential, retail and publicly accessible open space.

## No. 3

IN THE MATTER OF an application submitted by the Department of Housing Preservation and Development (HPD) pursuant to Section 505 of Article 15 of the General Municipal (Urban Renewal) Law of New York State and Section 197-c of the New York City Charter for the 15th amendment to the Harlem East Harlem Urban Renewal Plan for the Harlem East Harlem Urban Renewal Area, Community District 11, Borough of Manhattan.

The proposed Plan changes the designated land uses of Sites 8A, 9, 12, and 13A; removes a density restriction; updates the timetable for the implementation of the plan; extends the expiration date; and adds Block 1790, Lots 8 and 46, and Block 1791, Lots 25 and 34 as properties to be acquired. These changes will facilitate the development of the East 125th Street Development Project.

#### C 080333 ZMM

IN THE MATTER an application submitted by the Department of Housing Presevation and Development pursuant to Sections 197-c and 201 of the New York City Charter for an amendment of the Zoning Map, Section Nos. 6a & 6b

- changing from an R7-2 District to a C6-3 District 1. property bounded by East 127th Street, a line 250 feet westerly of Second Avenue, a line midway between East 126th Street and East 127th Street, Second Avenue, East 126th Street, and Third Avenue;
- changing from a C4-4 to District to a C6-3 District 2. property bounded by a line midway between East 125th Street/Dr. Martin Luther King Jr. Boulevard and East 126th Street, a line 100 feet easterly of Third Avenue, East 125th Street/Dr. Martin Luther King Jr. Boulevard, a line 130 feet easterly of Third Avenue, a line 75 feet southerly of East 125th Street/Dr. Martin Luther King Jr. Boulevard, and Third Avenue; and
- changing from an M1-2 District to a C6-3 District 3. property bounded by:
  - East 127th Street, Second Avenue, a line a) midway between East 126th Street and East 127th Street, and a line 250 feet westerly of Second Avenue; and
  - East 126th Street, Second Avenue, East b. 125th Street/Dr. Martin Luther King Jr. Boulevard, a line 100 feet easterly of Third Avenue, a line midway between East 125th Street/Dr. Martin Luther King Jr. Boulevard and East 126th Street, and Third Avenue; and

as shown on a diagram (for illustrative purposes only) dated March 24, 2008.

## NOTICE

On Wednesday, July 23, 2008, at 10:00 A.M., in Spector Hall, at the Department of City Planning, 22 Reade Street, in Lower Manhattan, a public hearing is being held by the Office of the Deputy Mayor for Economic Development and Rebuilding in conjunction with the above ULURP hearing to receive comments related to a Draft Environmental Impact Statement (DEIS) concerning modifications and amendments to the Harlem-East Harlem Urban Renewal Plan, including a UDAAP and land disposition; amendments to the zoning map to change C4-4, R7-2, M1-2 to C6-3 districts; and a certification regarding a transit easement volume; to facilitate the development of a hotel, affordable housing and parking within the area generally bounded by East 125th Street, 2nd Avenue, East 127th Street, and 3rd Avenue.

This hearing is being held pursuant to the State Environmental Quality Review Act (SEQRA) and City Environmental Quality Review (CEQR), CEQR No. 07DME025M.

## No. 5 DELURY SQUARE PARK

## C 080336 MMM

IN THE MATTER OF an application, submitted by the Department of Parks and Recreation, pursuant to Sections 197-c and 199 of the New York City Charter and Section 5-430 et. seq. of the New York City Administrative Code, for an amendment to the City Map involving:

- the elimination, discontinuance and closing of a portion of Fulton Street, and John DeLury Sr.
- the establishment of DeLury Square Park;
- the adjustment of grades necessitated thereby; and
- any acquisition or disposition of real properties related thereto.

in accordance with Map No. 30224 dated May 1, 2008, and signed by the Borough President.

#### BOROUGH OF QUEENS Nos. 6 & 7 BUDGET RENT-A-CAR No. 6

#### CD 3 C 060466 MMQ

IN THE MATTER OF an application, pursuant to Sections 197-c and 199 of the New York City Charter and Section 5-430 et. seq. of the New York City Administrative Code by GTJ Co., Inc., for an amendment to the City Map involving

- the elimination, discontinuance and closing of 88th Street between 23rd Avenue and 24th Avenue and portions of 24th Avenue between 88th Street and 90th Place;
- the delineation of a Permanent Sewer Easement; the adjustment of grades necessitated thereby; and
- any acquisition or disposition of real properties related thereto,

in accordance with Map No. 4994 dated May 2, 2007, and signed by the Borough President.

#### No. 7

#### C 060467 ZMQ IN THE MATTER OF an application submitted by GTJ Co., Inc. pursuant to Sections 197-c and 201 of the New York City Charter for an amendment of the Zoning Map, Section No. 9c.

- changing from an R3-2 District to a C4-1 District 1. property bounded by a line 320 feet northerly of the former centerline of 24th Avenue\*, 89th Street, the centerline of former 24th Avenue\*, and a line 140 feet westerly of 89th Street; and
- changing from a C4-2 District to a C4-1 District 2. property bounded by a line 320 feet northerly of the former centerline of 24th Avenue\*, a line 140 feet westerly of 89th Street, the centerline of former 24th Avenue\*, and a line 100 feet easterly of the former 88th Street\*.

as shown on a diagram (for illustrative purposes) dated March 24, 2008.

\* Note: 24th Avenue and 88th Street are proposed to be demapped under a concurrent related application C 060466 MMQ for a change in the City Map.

#### No. 8 WALDHEIM REZONING

## C 080457 ZMQ

**CD 7** IN THE MATTER OF an application submitted by the Department of City Planning pursuant to Sections 197-c and 201 of the New York City Charter for an amendment of the Zoning Map, Section Nos. 10b, 10c and 10d:

- eliminating from within an existing R3-2 District a 1. C1-2 District bounded by Franklin Avenue, a line 150 feet northeasterly of Bowne Street, Ash Avenue, and Bowne Street;
- 2. eliminating from within an existing R3-2 District a C2-2 District bounded by a line 150 feet northwesterly of 45th Avenue, a line midway between Smart Street and Bowne Street, 45th Avenue, and a line midway between Bowne Street and Robinson Street;
- 3. eliminating from within an existing R7-1 District a C1-2 District bounded by Franklin Avenue, Bowne Street, Ash Avenue, and a line 150 feet southwesterly of Bowne Street;
- changing from an R3-2 District to an R3X District 4. property bounded by a line midway between Sanford Avenue and Franklin Avenue, Parsons Boulevard, Franklin Avenue, a line 80 feet southwesterly of Parsons Boulevard, Beech Avenue, Parsons Boulevard, a line midway between Cherry Avenue and Delaware Avenue, a line 100 feet northeasterly of Parsons Boulevard, Beech Avenue, a line 460 feet southwesterly of 147th Street, the southeasterly street line of Ash Avenue, 147th Street, a line 125 feet southeasterly of Sanford Avenue, 149th Street, Beech Avenue, a line midway between 149th Street and 149th Place, a line 125feet southeasterly of Sanford Avenue, a line 115 feet southwesterly of Murray Street, Sanford Avenue, a line midway between 155th Street and 156th Street, Beech Avenue, 156th Street, 45th Avenue, a line perpendicular to the southeasterly street line of 45th Avenue distance 150 feet from the point of intersection of the southeasterly street line of 45th Avenue and the northeasterly street line of Parsons Boulevard, Parsons Boulevard, a line midway between 45th Avenue and Georgia Road, a line 320 feet northeasterly of Burling Street, 45th Avenue, Parsons Boulevard, Delaware Avenue, Burling Street, a line 380 feet southeasterly of Cherry Avenue, a line midway between Smart Street and Bowne Street, Cherry Avenue, and Bowne Street;
- changing from an R3-2 District to an R4 District 5. property bounded by Franklin Avenue, Parsons Boulevard, a line 125 feet northwesterly of Beech Avenue, a line 460 feet southwesterly of 147th Street, Beech Avenue, a line 100 feet northeasterly of Parsons Boulevard, a line midway between Cherry Avenue and Delaware Avenue, Parsons Boulevard, Beech Avenue, and a line 80 feet southwesterly of Parsons Boulevard;
- changing from an R3-2 District to an R4A District 6. property bounded by Sanford Avenue, 156th Street, Beech Avenue, and a line midway between 155th Street and 156th Street;
- changing from an R3-2 District to an R4-1 District 7. property bounded by:
  - Sanford Avenue, a line 115 feet a. southwesterly of Murray Street, a line 125 feet southeasterly of Sanford Avenue,

- a line midway between 149th Street and 149th Place, Beech Avenue, 149th Street, a line 125 feet southeasterly of Sanford Avenue, and 147th Street; and
- b. Cherry Avenue, a line midway between Smart Street and Bowne Street, a line 380 feet southeasterly of Cherry Avenue, Burling Street, 45th Avenue, and Robinson Street;
- changing from an R3-2 District to an R6A District 8. property bounded by Ash Avenue, 147th Street, the southeasterly street line of Ash Avenue, a line 460 feet southwesterly of 147th Street, a line 125 feet northwesterly of Beech Avenue, and Parsons
- changing from an R6 District to an R6A District 9. property bounded by Sanford Avenue, 147th Street, Ash Avenue, Parsons Boulevard, a line midway between Sanford Avenue and Franklin Avenue, and Bowne Street;
- 10. changing from an R6 District to an R7-1 District property bounded by Elder Avenue, Kissena Boulevard, 45th Avenue, and Colden Street;
- changing from an R7-1 District to an R7B District 11. property bounded by Franklin Avenue, Bowne Street, Cherry Avenue, Robinson Street, a line 250 feet southeasterly of Cherry Avenue, a line 100 feet southwesterly of Union Street, a line 100 feet southeasterly of Cherry Avenue, and a line 150 feet northeasterly of Kissena Boulevard;
- establishing within a proposed R3X District a C1-3  $\,$ 12. District bounded by:
  - Franklin Avenue, a line 100 feet northeasterly of Bowne Street, Ash Avenue, and Bowne Street; and
  - Elm Avenue, a line 150 feet northeasterly b. of 147th Street, 45th Avenue, a line 100 feet northeasterly of Parsons Boulevard, a line midway between 45th Avenue and Hawthorn Avenue, Parsons Boulevard, a line midway between 45th Avenue and Georgia Road, a line 100 feet southwesterly of Parsons Boulevard, 45th avenue and its northeasterly centerline prolongation, and 147th Street;
- establishing within a proposed R4-1 District a C1-3 13. District bounded by a line 100 feet northwesterly of 45th Avenue, a line midway between Smart Street and Bowne Street, 45th Avenue, and a line midway between Bowne Street and Robinson Street; and
- establishing within a proposed R7B District a C1-3 14. District bounded by Franklin Avenue, Bowne Street, Ash Avenue, and a line 100 feet southwesterly of Bowne Street;

as shown on a diagram (for illustrative purposes only) dated June 2, 2008, and subject to the conditions of CEQR Declaration E-220.

#### Nos. 9 & 10 **DUTCH KILLS REZONING** No. 9

## N 080428 ZRQ

IN THE MATTER OF an application submitted by the Department of City Planning, pursuant to Section 201 of the New York City Charter, for amendments to the Zoning Resolution of the City of New York, concerning Article XI, Chapter 7, (Special Long Island City Mixed Use District), relating to the addition of the Dutch Kills Subdistrict and expansion of the Special Long Island City Mixed Use District, in Community District 1, Borough of Queens.

Matter in <u>underline</u> is new, to be added; Matter in strikeout is to be deleted; Matter with # # is defined in Section 12-10; \*indicates where unchanged text appears in the **Zoning Resolution** 

DEFINITIONS

Special Little Italy District (2/3/77)

The "Special Long Island City Mixed Use District" is a Special Purpose District designated with the letters "LIC" in Long Island City Mixed Use District#: the Hunters Point

Special Long Island City Mixed Use District (7/26/01)

which regulations set forth in Article XI, Chapter 7, apply. There are three four special subdistricts within the #Special Subdistrict, the Court Square Subdistrict, and the Queens Plaza Subdistrict and the Dutch Kills Subdistrict. The #Special Long Island City Mixed Use District# and its regulations supplement, modify and supersede those of the districts on which it is superimposed.

Special Lower Manhattan District (8/27/98)

CD 1

## 7/26/01

Article XI - Special Purpose Districts

Chapter 7 Special Long Island City Mixed Use District

## GENERAL PURPOSES

The "Special Long Island City Mixed Use District" established in this Resolution is designed to promote and protect the public health, safety and general welfare of the Long Island City community. These general goals include, among others, the following specific purposes, to:

- ${\color{red} {\sf te}}$  support the continuing growth of  ${\color{red} {\sf e}}$  mixed residential, commercial and industrial  $neighborhood\underline{s}$  by permitting expansion and new development of residential, commercial, community facility and light manufacturing uses where adequate environmental standards are assured;
- (b)  ${\color{red} {\sf te}}$  encourage the development of moderate to high density commercial uses within a compact transitoriented area;
- to strengthen traditional retail streets in Hunters (c) Point by allowing the development of new residential and retail uses;
- (d) encourage the development of affordable housing;
- $(\mathbf{d} \mathbf{e})$  $extbf{to}$  promote the opportunity for people to work in the vicinity of their residences;
- $(e-\underline{f})$ to retain jobs within New York City;
- $(\mathbf{f} \cdot \mathbf{g})$ to provide an opportunity for the improvement of Long Island City; and
- $(\underline{\mathbf{g}} \underline{\mathbf{h}})$ to promote the most desirable use of land and thus conserve the value of land and buildings and thereby protect City tax revenues.

## 7/26/01

117-01 Definitions

Definitions specifically applicable to this Chapter are set forth in this Section. Other defined terms are set forth in Section 12-10 (DEFINITIONS).

Mixed use, building or development

For the purposes of this Chapter, a "mixed use building" or a "mixed use development" shall be any #building# or #development# used partly for #residential use# and partly for #community facility#, #commercial# or #manufacturing

Special Long Island City Mixed Use District (repeated from Section 12 10)

The "Special Long Island City Mixed Use District" is a Special Purpose District designated with the letters "LIC" in which regulations set forth in Article XI, Chapter 7, apply. There are three special subdistricts within the #Spec Island City Mixed Use District#: the Hunters Point Subdistrict, the Court Square Subdistrict, and the Queens Plaza Subdistrict. The #Special Long Island City Mixed Use District# and its regulations supplement, modify and supersede those of the districts on which it is superimposed.

## 7/26/01

117-02

(c)

General Provisions

In harmony with the general purposes and content of this Resolution and the general purposes of the #Special Long Island City Mixed Use District#, the regulations of the #Special Long Island City Mixed Use District# shall apply to all #developments#, #enlargements#, alterations and changes of #use# within the #Special Long Island City Mixed Use District#, except as otherwise provided in this Chapter. The regulations of all other Chapters of this Resolution are applicable except as modified, supplemented or superseded by the provisions of this Chapter. In the event of a conflict between the provisions of this Chapter and other regulations of this Resolution, the provisions of this Chapter shall

- Notwithstanding the provisions of Section 54-40 (a) (DAMAGE OR DESTRUCTION IN NON-COMPLYING BUILDINGS), when a #building# that existed on October 25, 1995, within the Hunters Point or Court Square Subdistricts, is damaged or demolished by any means, it may be reconstructed to its #bulk# prior to such damage or destruction or to the #bulk# permitted by this Chapter, whichever is greater.
- (b) For #developments# or #enlargements# containing both #residential# and non-#residential uses#, or for changes in #use# that would result in a #building# occupied by #residential# and n #residential uses#, the #residential use# shall be located on a #story# or #stories# above the highest #story# occupied, in whole or in part, by a non-#residential use#. Non-#residential uses# may, however, be located on the same #story#, or on a #story# higher than that occupied by #residential uses#, provided that the non-#residential uses#:
  - are located in a portion of the #mixed use building# that has separate direct access to the #street# with no access to the #residential# portion of the #building# at any #story#; and
  - (2)are not located directly over any portion of the #building# containing #dwelling
  - Regulations relating to #accessory# parking facilities, #public parking lots# and #public parking garages# within the #Special Long Island City Mixed Use District# Hunters Point Subdistrict, the Court Square Subdistrict and the Queens Plaza Subdistrict are set forth in Article I, Chapter 3 (Comprehensive Off-Street Parking Regulations in Community Districts 1, 2, 3, 4, 5, 6, 7 and 8 in the Borough of Manhattan and in Portions of Community Districts 1 and 2 in the Borough of Queens).

- (d) In the granting of special permits or authorizations within the #Special Long Island City Mixed Use District#, the City Planning Commission may prescribe additional appropriate conditions and safeguards to minimize adverse effects on the character of the surrounding uses.
- (e) Where references are made to #block# numbers within this Chapter, such numbers are to be found on the maps appended to this Chapter.
- (f) In areas within the #Special Long Island City Mixed Use District# that are not within a Subdistrict, the regulations of the underlying zoning district shall apply.

#### 7/26/01

117-03 District Plan and Maps

The regulations of this Chapter implement the #Special Long Island City Mixed Use District# Plan.

The District Plan includes the following maps in Appendices A, B and C:

Appendix A

Map of the #Special Long Island City Mixed Use District# and Subdistricts

Appendix B

Court Square Subdistrict Plan Map and Description of Improvements

Appendix C

Queens Plaza Subdistrict Plan Maps:

Map 1 - Designated Districts within the Queens Plaza Subdistrict

Map 2 - Ground Floor Use and Frontage

Map 3 - Sidewalk Widening, Street Wall Location and Ground Floor Use.

The maps are hereby incorporated and made part of this Resolution for the purpose of specifying locations where the special regulations and requirements set forth in the text of this Chapter apply.

#### 8/12/04

117-04 Subdistricts

In order to carry out the purposes and provisions of this Chapter, three four subdistricts are established within the #Special Long Island City Mixed Use District#. In each of these subdistricts <del>certain</del> special regulations apply that do not apply elsewhere within the remainder of the #Special Long Island City Mixed Use District# and supplement or supersede the provisions of Sections 117-00 through 117-03, inclusive. The Special District and Subdistricts are shown in Appendix A of this Chapter.

Special regulations set forth in Sections 117-10 through 117-30, inclusive, shall apply to the Hunters Point Subdistrict and shall supplement or supersede the provisions of Sections 117 00 through 117 03, inclusive.

The Court Square Subdistrict Plan Map is shown in Appendix B of this Chapter. Special regulations set forth in Sections 117-40 through 117-45, inclusive, shall apply to the Court Square Subdistrict and shall supplement or supersede ns of Sections 117-00 through 117-03, inclusive.

The Queens Plaza Subdistrict Plan Maps are included in Appendix C of this Chapter. Special regulations set forth in Sections 117-50 through 117-57, inclusive, shall apply to the Queens Plaza Subdistrict and shall supplement or supersede as of Sections 117 00 through 117 03, inclusive.

Sections 117-60 through 117-64, inclusive, shall apply to the <u>Dutch Kills Subdistrict.</u>

Applicability of Article I, Chapter 1

Within the #Special Long Island City Mixed Use District#, Section 11-15 (Environmental Requirements) shall apply, except that prior to issuing a building permit for any #development#, or for an #enlargement#, #extension# or a change of #use#, on a lot that has an (E) designation for potential hazardous material contamination, or noise or air quality impacts, the Department of Buildings shall be furnished with a report from the Department of Environmental Protection of the City of New York stating:

- in the case of an (E) designation for potential hazardous material contamination, that  $\underline{environmental\ requirements\ related\ to\ the}\ (E)$ designation have been met for that lot; or
- in the case of an (E) designation for noise or air quality impacts, that the plans and drawings for such #development# or #enlargement# will result in  $\underline{compliance\ with\ the\ environmental\ requirements}$ related to the (E) designation.

## 117-60

DUTCH KILLS SUBDISTRICT

In the #Special Long Island City Mixed Use District#, the special regulations of Sections 117-60 through 117-64, inclusive, shall apply within the Dutch Kills Subdistrict.

## 117-61

General Provisions

In specified areas of the Dutch Kills Subdistrict of the

#Special Long Island City Mixed Use District#, an M1 District is paired with a #Residence District#. For the purposes of Section 117-60, inclusive, regulating the Dutch Kills Subdistrict, such #Residence# and M1 Districts are referred to as the "designated districts." The designated districts within the Dutch Kills Subdistrict are indicated on the #zoning map# and are as follows:

> M1-2/R5BM1-2/R5D M1-2/R6AM1-3/R7X

The special provisions of Article XII, Chapter 3, of the #Special Mixed Use District# shall apply to the designated districts within the Dutch Kills Subdistrict except where modified by the provisions of the Subdistrict, and shall supplement or supersede the provisions of the underlying designated #Residence# or M1 District, as applicable.

Special Use Regulations

In the Dutch Kills Subdistrict, the provisions of Section 42-12 (Use Groups 3A, 6A, 6B, 6D, 6F, 7B, 7C, 7D, 7E, 8, 9B, 9C, 10A, 10B, 10C, 11, 12A, 12C, 12D, 12E, 13, 14 and 16) shall be modified to permit food stores, including supermarkets, grocery stores or delicatessen stores, without limitation as to #floor area# per establishment.

Special Bulk Regulations in the Designated Districts

 $\underline{Maximum\ \#floor\ area\ ratio\#,\ \#lot\ coverage\#\ and\ \#street\ wall\#}$ provisions in the designated districts are modified as set forth in Sections 117-631 through 117-633, inclusive.

Floor area ratio and lot coverage modifications

- In the Dutch Kills Subdistrict, the #floor area# of a #building# shall not include floor space used for #accessory# off-street parking spaces provided in any #story# located not more than 33 feet above #curb level#, in any #building#, except where such floor space used for #accessory parking# is contained within a #public parking garage#.
- M1-2/R5B Designated District (b)

The maximum #floor area ratio# for #residential use# shall be 1.65.

The maximum #lot coverage# for a #residential building# shall be 60 percent on an #interior lot# or #through lot# and 80 percent on a #corner lot#.

## M1-3/R7X Designated District

(1) **Inclusionary Housing Program** 

> Where the designated district is M1-3/R7X within the Dutch Kills Subdistrict, such district shall be an #Inclusionary Housing designated area# pursuant to Section 12-10 (Definitions), for the purpose of making the Inclusionary <u>Housing Program regulations of Section</u> 23-90 (Inclusionary Housing Program), inclusive, applicable as modified within the Special District.

Maximum floor area ratio Within such #Inclusionary Housing designated area#, the maximum #floor area ratio# for any #building# containing a #residential use# shall not exceed the base #floor area ratio# of 3.75, except that such base #floor area ratio# may be increased to the maximum #floor area ratio# of 5.0 as set forth in Section 23-942 through the provision of #lower income housing#, pursuant to the provisions relating to #Inclusionary Housing designated areas# in Section 23-90 (INCLUSIONARY HOUSING).

#### 117-632 Street wall location

(2)

In the Dutch Kills Subdistrict, the #street wall# of any #residential# or #mixed use development# or #enlargement# shall be located no closer to nor further from the #street line# than the #street wall# of an adjacent existing #building#. For all #zoning lots#, the #street wall# of a #building# need not be located further from the #street line# than 15 feet.

## 117-633

Maximum street wall height

In M1-2/R5B designated districts, for #residential buildings#,  $\underline{\text{the maximum height of a \#street wall# above the \#base}}$ plane# shall be 33 feet or three #stories#, whichever is less.

Maximum building height for mixed use buildings in designated R5 Districts

The provisions regarding the maximum height of #mixed use buildings# within 25 feet of a #street line#, as set forth in Section 123-661 (Mixed use buildings in Special Mixed Use Districts with R3, R4 or R5 District designations), shall be modified in the Dutch Kills Subdistrict, where the designated Residence District is an R5 District, as follows:

- $\underline{\text{In designated R5B Districts, no \#building or other}}$ (a) structure# shall exceed a height of 33 feet within 25 feet of a #street line#;
- In designated R5D Districts, no #building or other <u>(b)</u> structure# shall exceed a height of 40 feet within 25 feet of a #street line#.

#### 117-64Special Parking Regulations

The provisions of Section 123-70 (Parking and Loading) and the underlying #accessory# off-street parking and loading regulations for the designated districts, are modified as follows:

#### Commercial and community facility uses (a)

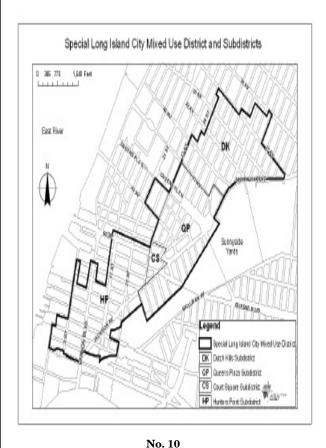
- (1)The #accessory# off- street parking and loading requirements of a C8-2 District, as set forth in Article III, Chapter 6, shall apply to all #commercial# and #community facility uses#, except that this modification shall not apply to #uses# listed in Use Group 5. The #accessory# off- street parking and loading requirements applicable to the designated
  M1 District set forth in Article IV, Chapter 4, and Section 123-70 shall apply to Use Group 5.
- (2) For Use Group 5 #uses#, the provisions of Section 44-23 (Waiver of Requirements for Spaces Below Minimum Number) shall be modified as follows: the maximum number of #accessory# offstreet parking spaces for which requirements are waived shall be 5 spaces.

#### Residential uses (b)

- The provisions of Section 25-241 (Reduced requirements) shall not apply in the designated M1-3/R7X District.
- In the applicable designated #Residence Districts#, the provisions of Section 25-26 (Waiver of Requirements for Small Number of Spaces) are modified as follows:
  - in the designated M1-2/R6A and M1-3/R7X Districts, the provisions of Section 25-26 shall only apply to #zoning lots# existing both on (date of amendment adoption) and on the date of application for a building permit.
  - ii) for all new #residential developments# or #enlargements# in the designated M1-3/R7X District, the maximum number of #accessory# off-street parking spaces for which requirements are waived shall be five spaces.
- (3)Where the designated district is a M1-2/R5B District, the provisions of Section 25-633 (Prohibition of curb cuts in certain districts) shall not apply.

## APPENDIX A

Special Long Island City Mixed Use District and Subdistricts (Proposed Text Map)



#### C 080429 ZMQ IN THE MATTER OF an application submitted by the Department of City Planning pursuant to Sections 197-c and 201 of the New York City Charter for an amendment of the

changing from an M1-3D District to an M1-2 District property bounded by a line 100 feet southwesterly of 37th Avenue, a line 100 feet southeasterly of 24th Street, a line 100 feet southwesterly of 39th Avenue, 24th Street, a line

Zoning Map, Section Nos. 9b:

- 100 feet northeasterly of 40th Avenue, 23rd Street, 39th Avenue, and 24th Street;
- changing from an M1-1 District to an M1-2/R5B
   District property bounded by 36th Avenue, 33rd
   Street, a line 200 feet southwesterly of 36th
   Avenue, a line midway between 32nd Street and
   33rd Street, a line 150 feet northeasterly of 37th
   Avenue, and a line midway between 31st Street and
   32nd Street;
- 3. changing from an M1-1 District to an M1-2/R6A
  District property bounded by a line 100 feet
  southwesterly of 36th Avenue, a line midway
  between 31st Street and 32nd Street, a line 150 feet
  northeasterly of 37th Avenue, a line midway
  between 32nd Street and 33rd Street, a line 200
  feet southwesterly of 36th Avenue, 33rd Street, 37
  Avenue, 29th Street, a line 460 feet southwesterly
  of 36th Avenue, and a line midway between 30th
  Street and 31st Street;
- 4. changing from an M1-3D District to an M1-2/R5B District property bounded by:
  - a line 100 feet southwesterly of 37th
     Avenue, 29th Street, a line 100 feet
     northeasterly of 38th Avenue, and a line
     100 feet northwesterly of 27th Street;
  - a line 100 feet southwesterly of 38th Avenue, a line midway between 29th Street and 30th Street, a line 100 feet northeasterly of 39th Avenue, and a line midway between Crescent Street and 27th Street:
  - c. a line 100 feet southwesterly of 39th
    Avenue, a line midway between 24th
    Street and Crescent Street, a line 100 feet
    northeasterly of 40th Avenue, and 24th
    Street:
  - a line 100 feet southwesterly of 39th
     Avenue, a line 100 feet northwesterly of
     29th Street, a line 100 feet northeasterly
     of 40th Avenue, and a line midway
     between 27th Street and Crescent Street;
  - e. a line 100 feet southwesterly of 40th Avenue, a line midway between 24th Street and Crescent Street, a line 100 fee northeasterly of 41st Avenue, and 23rd Street; and
  - f. a line 100 feet southwesterly of 40th Avenue, 29th Street, a line 100 feet northeasterly of 41st Avenue, and a line midway between 27th Street and Crescent Street;
- 5. changing from an M1-3D District to an M1-2/R5D District property bounded by:
  - a. a line 100 feet southwesterly of 37th
    Avenue, a line 100 feet northwesterly of
    27th Street, a line 100 feet northeasterly
    of 38th Avenue, and a line 100 feet
    southeasterly of 24th Street; and
  - by a line 100 feet southwesterly of 38thb. Avenue, a line midway between Crescent Street and 27th Street, a line 100 feet northeasterly of 39th Avenue, a line midway between 29th Street and 30th Street, a line 100 feet southwesterly of 38th Avenue, a line midway between 30th Street and 31st Street, 39th Avenue, a line midway between 29th Street and 30th Street and its southwesterly prolongation, 40th Road, 29th Street, a line 100 feet southwesterly of 40th Avenue, a line midway between Crescent Street and 27th Street, a line 100 feet northeasterly of 41st Avenue, a line midway between Crescent Street and 24th Street, a line 100 feet southwesterly of 40th Avenue, 23rd Street, a line 100 feet northeasterly of 40th Avenue, and a line 100 feet southeasterly of 24th Street; and excluding the area bounded by a line outhwesterly of 39th Avenue, a line 100 feet northwesterly of 29th Street, a line 100 feet northeasterly of 40th Avenue, and a line midway between 27th Street and Crescent Street;
- 6. changing from an M1-3D District to an M1-2/R6A District property bounded by:
  - a. 37th Avenue, 34th Street, a line 100 feet southwesterly of 38th Avenue, a line midway between 31st Street and 32nd Street, 39th Avenue, a line midway between 30th Street and 31st Street, a line 100 feet southwesterly of 38th Avenue, a line 100 feet southeasterly of 24th Street, a line 100 feet northeasterly of 38th Avenue, 29th Street, a line 100 feet southwesterly of 37th Avenue, and 24th Street; and
  - b. a line 100 feet northeasterly of 41st Avenue, 29th Street, 41st Avenue, and 23rd Street;
- 7. changing from an M1-3D District to an M1-3/R7X District property bounded by 37th Avenue, the northerly centerline prolongation of Standard Lane, Northern Boulevard, 40th Road, a line midway between 29th Street and 30th Street and its southwesterly prolongation, 39th Avenue, a line midway between 31st Street and 32nd Street, a line

- 100 feet southwesterly of 38th Avenue, and 34th Street; and
- 8. establishing a Special Long Island City District (LIC) bounded by 36th Avenue, 33rd Street, 37th Avenue, the northerly centerline prolongation of Standard Lane, Northern Boulevard, 40th Road, 29th Street, 41st Avenue, 23rd Street, a line 100 feet northeasterly of 40th Avenue, 24th Street, a line 100 feet southwesterly of 39th Avenue, a line 100 feet southeasterly of 24th Street, a line 100 feet southwesterly of 37th Avenue, 24th Street, 37th Avenue, 29th Street, a line 460 feet southwesterly of 36th Avenue, a line midway between 30th Street and 31st Street, a line 100 feet southwesterly of 36th Avenue, and a line midway between 32nd Street and 33rd Street;

as shown on a diagram (for illustrative purposes only) dated May 19, 2008, and subject to the conditions of CEQR Declaration E-218.

### NOTICE

On Wednesday, July 23, 2008, at 10:00 A.M., in Spector Hall, at the Department of City Planning, 22 Reade Street, in Lower Manhattan, a public hearing is being held by the City Planning Commission in conjunction with the above ULURP hearing to receive comments related to a Draft Environmental Impact Statement (DEIS) concerning zoning map amendments affecting all or portions of 40 blocks in Dutch Kills neighborhood of Queens Community District 1. The proposed zoning map amendments would create the Dutch Kills Subdistrict within the Special Long Island City Mixed-Use District and establish Inclusionary Housing provisions for an area along Northern Boulevard proposed for an M1-3/R7X District:

This hearing is being held pursuant to the State Environmental Quality Review Act (SEQRA) and City Environmental Quality Review (CEQR), CEQR No. 08DCP021Q.

#### No. 11 LAURELTON REZONING

CD 13 C 080462 ZMQ IN THE MATTER OF an application submitted by the Department of City Planning pursuant to Sections 197-c and 201 of the New York City charter for an amendment of the Zoning Map, Section Nos. 19a, 19b and 19c:

- eliminating from an existing R3-2 District a C1-2
  District bounded by 225th Street, a line 150 feet
  northeasterly of Merrick Boulevard, a
  northwesterly service road of Laurelton Parkway,
  and a line 150 feet southwesterly of Merrick
  Boulevard;
- 2. eliminating from an existing R3-2 District a C2-2 District bounded by:
  - a. a line 100 feet northeasterly of 141st Avenue, 225th Street, 141st Road, 224th Street, Prospect Court, a line 150 feet northwesterly of 224th Street, 141st Avenue, and 224th Street; and
  - b. 143rd Road, a line 150 feet southeasterly of Springfield Boulevard, 144th Avenue, North Conduit Avenue, and Springfield Boulevard;
- 3. changing from an R3-2 District to an R2 District property bounded by:
  - a. a line 75 feet northeasterly of 133rd Avenue, a line midway between 225th Street and 226th Street, 133rd Avenue, and 224th Street;
  - b. a line 150 feet northeasterly of Merrick Boulevard, a line midway between Francis Lewis Boulevard and 231st Street, a line 100 feet northeasterly of Merrick Boulevard, 229th Street, a line 95 feet northeasterly of Merrick Boulevard, 228th Street, a line 100 feet northeasterly of Merrick Boulevard, and 225th Street;
  - a line 100 feet southwesterly of 135th
    Avenue, 224th Street, 137th Avenue,
    224th Street, a line 100 feet northeasterly
    of 141st Avenue, 225th Street, a line 80
    feet northeasterly of 141st Avenue, 224th
    Street, Carson Street, a line midway
    between 222nd Street and 223rd Street,
    139th Avenue, 222nd Street, a line 100
    feet northeasterly of 139th Avenue, a line
    midway between 222nd Street and 223rd
    Street, 138th Avenue, the southwesterly
    prolongation of the southeasterly street
    line of 223rd Street, 137th Avenue, and
    223rd Street;
  - d. a line 100 feet northeasterly of 137th Avenue, 226th Street, 137th Avenue, and 225th Street; and
  - e. 141st Avenue, 226th Street, Mentone Avenue, and 225th Street;
- 4. changing from a C8-1 District to an R2 District property bounded by a line 150 feet northeasterly of Merrick Boulevard, 225th Street, a line 100 feet northeasterly of Merrick Boulevard, and a line midway between 222nd Street and 223rd Street;
- 5. changing from an R2 District to an R2A District property bounded by:
  - a. 121st Street, Laurelton Parkway, 131st Avenue and its southeasterly centerline prolongation, 232nd Street, a line 140 feet

southwesterly of 131st Avenue, a line 90 feet southeasterly of 233rd Street, 133rd Avenue, a line 50 feet southeasterly of 234th Street, a line 150 feet northeasterly of Merrick Boulevard, 234th Street, the northwesterly prolongation of the southwesterly street line of 133rd Road, a line 80 feet southeasterly of 233rd Street, a line 150 feet northeasterly of Merrick Boulevard, a line midway between Francis Lewis Boulevard and 231st Street, 133rd Avenue, a line midway between Francis Lewis Boulevard and 230th Street, a line 330 feet northeasterly of 133rd Avenue, a line midway between 229th Street and 230th Street, 130th Avenue, 224th Street, 131st Avenue,  $223\mathrm{rd}$ Street, a line 100 feet southwesterly of 131st Avenue, a line midway between 222nd Street and 223rd Street, a line 100 feet northeasterly of 133rd Avenue, 223rd Street, a line 100 feet southwesterly of 133rd Avenue, a line midway between 222nd Street and 223rd  $\,$ Street, a line 150 feet northeasterly of Merrick Boulevard, 220th Street, 133rd Avenue, a line midway between 220th Street and 221st Street, a line 100 feet southwesterly of 131st Avenue, 220th Street, 131st Avenue, Springfield Boulevard, a northeasterly boundary line of Montefiore Cemetery, the southwesterly prolongation of a line midway between 227th Street and 228th Street, and Francis Lewis Boulevard; and

- b. 137th Avenue, Francis Lewis Boulevard, 230th Place, a line 100 feet northeasterly of 141st Avenue, a line midway between 229th Street and 230th Street, a line 100 feet southwesterly of 139th Avenue, 228th Street, a line 100 feet northeasterly of 139th Avenue, a line midway between 228th Street and 229th Street, a line 100 feet southwesterly of 138th Avenue, 229th Street, 138th Avenue, 227th Street, a line 100 feet northeasterly of 138th Avenue, and a line midway between 225th Street and 226th Street;
- 6. changing from an R3-2 District to an R2A District property bounded by:
  - a. a line 150 feet northeasterly of Merrick Boulevard, a line 80 feet southeasterly of 233rd Street, a line 100 feet northeasterly of Merrick Boulevard, and a line midway between Francis Lewis Boulevard and 231st Street;
  - b. a line 150 feet northeasterly of Merrick Boulevard, a line 50 feet southwesterly of 234th Street, a line 100 feet southwesterly of 133rd Road, and 234th Street:
  - c. a line 100 feet northeasterly of 137th Avenue, 230th Street, 137th Avenue, and 226th Street; and
  - d. 137th Avenue, the southwesterly prolongation of the southeasterly street line of 223rd Street, 138th Avenue, a line midway between 222nd Street and 223rd Street, a line 100 feet northeasterly of 139th Avenue, 222nd Street, 139th Avenue, a line midway between 222nd Street and 223rd Street, Carson Street, a line 100 feet northwesterly of 222nd Street, 138th Avenue, a line 100 feet southeasterly of 220th Place, 137th Road, and 220th Place;
- 7. changing from a C8-1 District to an R2A District property bounded by a line 150 feet northeasterly of Merrick Boulevard, a line midway between 222nd Street and 223rd Street, a line 100 feet northeasterly of Merrick Boulevard, and 220th Street;
- 8. changing from an R3-2 District to an R3-1 District property bounded by:
  - a. a line 100 feet southwesterly of Merrick Boulevard, 229th Street, a line 95 feet southwesterly of Merrick Boulevard, 230th Street, 135th Avenue, and a line midway between 228th Street and 229th Street; and
  - b. 135th Avenue, a line midway between 228th Street and 229th Street, a line 100 feet southwesterly of 135th Avenue, a line midway between 227th Street and 228th Street, a line 120 feet southwesterly of 135th Avenue, and a line midway between 226th Street and 227th Street;
- 9. changing from an R2 District to an R3-2 District property bounded by:
  - a. 131st Avenue and its southeasterly centerline prolongation, Laurelton Parkway, Merrick Boulevard, a northwesterly service road of Laurelton Parkway, a line 150 feet northeasterly of Merrick Boulevard, a line 50 feet southeasterly of 234th Street, 133rd Avenue, a line 90 feet southeasterly of 233rd Street, a line 140 feet southwesterly of 131st Avenue, and 232nd Street; and
  - b. the northwesterly prolongation of the

- southwesterly street line of 133rd Road, 234th Street, and a line 150 feet northeasterly of Merrick Boulevard;
- 10. changing from an R3-2 District to an R3A District property bounded by:
  - Springfield Boulevard, 135th Avenue, a line 100 feet southeasterly of Springfield Boulevard, a line midway between 134th Road and 135th Avenue, a line 200 feet southeasterly of Springfield Boulevard, 134th Road, 217th Street, a line 175 feet southwesterly of Merrick Boulevard, a line 100 feet northwesterly of 218th Street, a line 150 feet southwesterly of Merrick Boulevard, 222nd Street, 134th Road, 223rd Street, a line 150 feet southwesterly of Merrick Boulevard, 225th Street, a line 100 feet southwesterly of Merrick Boulevard, 227th Street, a line 95 feet northeasterly of 135th Avenue, a line 80 feet southeasterly of 225th Street, a line 100 feet northeasterly of 135th Avenue, 225th Street, a line 75 feet northeasterly of  $135\mathrm{th}$  Avenue,  $224\mathrm{th}$  Street, a line 100feet northeasterly of 135th Avenue, the northeasterly centerline prolongation of 223rd Street, 135th Avenue, 218th Street, 137th Avenue, 219th Street, 137th Road, 218th Street, 138th Avenue, and Carson Street; and
  - a line 100 feet southwesterly of Merrick b. Boulevard, a line 100 feet southeasterly of 234th Street, a line 100 feet northeasterly of 134th Road and its southeasterly prolongation, Laurelton Parkway and its southwesterly centerline prolongation (at North Conduit Avenue), South Conduit Avenue, the southwesterly centerline prolongation of 230th Place, the northeasterly boundary line of the Long Island Rail Road (Montauk Division) right-of-way, a line perpendicular to the southwesterly street line of Mentone Avenue distant 325 feet southeasterly (as measured along the street line) from the point of intersection of the southwesterly street line of Mentone Avenue and the southeasterly street line of 225th Street, Mentone Avenue, a line 100 feet southeasterly of 228th Street, 141st Avenue, 230th Place, Francis Lewis Boulevard, 137th Avenue, 230th Street, a line 100 feet northeasterly of 137th Avenue, a line midway between 229th Street and 230th Street, 135th Avenue, and 230th Street;
- 11. changing from a C8-1 District to an R3A District property bounded by a line 100 feet northeasterly of 219th Street, a line 125 feet southwesterly of Merrick Boulevard, a line 100 feet northeasterly of 220th Street, a line 100 feet southwesterly of Merrick Boulevard, 221st Street, a line 140 feet southwesterly of Merrick Boulevard, 222nd Street, a line 100 feet southwesterly of Merrick Boulevard, 223rd Street, 134th Road, 222nd Street, and a line 150 feet southwesterly of Merrick Boulevard;
- 12. changing an R3-2 District to an R3X District property bounded by:
  - 135 Avenue, 222nd Street, 136th Avenue, a line midway between 221st Street and 222nd Street, a line 100 feet northeasterly of 137th Avenue, 221st Street, 137th Avenue, 220th Place, 137th Road, a line 100 feet southeasterly of 220th Place, 138th Avenue, a line 100 feet northwesterly of 222nd Street, Carson Street, a line 125 feet southeasterly of 219th Street, a line 145 feet southwesterly of 139th Avenue and its southeasterly prolongation, a line 240 feet southeasterly of 219th Street, 140th Avenue and its southeasterly centerline prolongation, a line 110 feet southeasterly of 219th Street, 141st Avenue, a line 300 feet southeasterly of 222nd Street, a line Road, a line 175 feet northwesterly of 224th Street, 141st Road, a line 100 feet northwesterly of 224th Street, Prospect Court and its southeasterly centerline prolongation, a line 210 feet southeasterly of 225th Street, North Conduit Avenue, 225th Street, South Conduit Avenue, Springfield Boulevard, a line 120 feet northwesterly of 142nd Road, a line 255 feet northwesterly of 221st Street, Edgewood Avenue, the northeasterly prolongation of a line 80 feet northwesterly of 221st Street, the southwesterly boundary line of the Long Island Rail Road (Montauk Division) right-of-way, a line 140 feet northwesterly of 222nd Street, 141st Road, a line 100 feet northwesterly of 219th Street, a line 150 feet easterly of Springfield Boulevard, a line 100 feet northeasterly of 138th Road, Carson Street, 138th Avenue, 218th Street, 137th Road, 219th Street, 137th Avenue, and 218th Street; and
  - b. a line 100 feet southwesterly of Merrick Boulevard, a line midway between 228th Street and 229th Street, 135th Avenue, a line midway between 226th Street and 227th Street, a line 120 feet southwesterly of 135th Avenue, a line midway between 227th Street and 228th

Street, a line 100 feet southwesterly of 135th Avenue, a line midway between 228th Street and 229th Street, 135th Avenue, a line midway between 229th Street and 230th Street, a line 100 feet northeasterly of 137th Avenue, 225th Street, 137th Avenue, 224th Street, a line 290 feet southwesterly of 135th Avenue, a line midway between 225th Street and 226th Street, 135th Avenue, a line 80 feet southeasterly of 225th Street, a line 95 feet northeasterly of 135th Avenue, and 227th Street;

20.

- - a. 130th Avenue, a line midway between 227th Street and 228th Street, a line 225 feet southwesterly of 130th Avenue, and a line midway between 226th Street and 227th Street;
  - b. a line 100 feet northeasterly of 141st Avenue, a line midway between 227th Street and 228th Street, 141st Avenue, and 226th Street; and
  - c. a line 100 feet northeasterly of 141st Avenue, 230th Place, and 141st Avenue, and a line midway between 228th Street and 229th Street;
- 14. changing from an R3-2 District to an R4B District property bounded by:
  - a. 130th Avenue, a line midway between 226th Street and 227th Street, 133rd Avenue, a line midway between 225th Street and 226th Street, a line 75 feet northeasterly of 133rd Avenue, and 224th Street; and
  - b. 141st Avenue, a line 100 feet southeasterly of 228th Street, Mentone Avenue, a line perpendicular to the southwesterly street line of Mentone Avenue distant 325 feet southeasterly (as measured along the street line) from the point of intersection of the southwesterly street line of Mentone Avenue and the southeasterly street line of 225th Street, a northeasterly boundary line of the Long Island Rail Road (Montauk Division) right-of-way, 225th Street, Mentone Avenue, and 226th Street;
- 15. changing from an R2 District to an R5D District property bounded by 133rd Road, a line 100 feet southeasterly of Springfield Boulevard, a line midway between 133rd Road and Merrick Boulevard, and Springfield Boulevard;
- 16. changing from an R3-2 District to an R5D District property bounded by a line 150 feet southwesterly of Merrick Boulevard and its northwesterly prolongation (at 217th Street), a line 100 feet northwesterly of 218th Street, a line 175 feet southwesterly of Merrick Boulevard, 217th Street, 134th Road, a line 200 feet southeasterly of Springfield Boulevard, a line midway between 134th Road and 135th Avenue, a line 100 feet southeasterly of Springfield Boulevard, 135th Avenue, and Springfield Avenue;
- changing from a C8-1 District to an R5D District 17. property bounded by a line midway between Merrick Boulevard and 133rd Road, 218th Street, 133rd Road, 220th Street, a line 100 feet northeasterly of Merrick Boulevard, 225th Street, a line 150 feet southeasterly of Merrick Boulevard, 223rd Street, a line 100 feet southwesterly of Merrick Boulevard, 222nd Street, a line 140 feet southwesterly of Merrick Boulevard, 221st Street, a line 100 feet southwesterly of Merrick Boulevard, a line 100 feet northwesterly of 220th Street, a line 125 feet southwesterly of Merrick Boulevard, a line 100 feet northwesterly of 219th Street, a line 150feet southwesterly of Merrick Boulevard and its northwesterly prolongation (at 217th Street), and Springfield Boulevard;
- 18. establishing within a proposed R3X District a C1-3 District bounded by Springfield Boulevard, a line 60 feet northeasterly of 144th Avenue, a line 75 feet southeasterly of Springfield Boulevard, 144th Avenue, and North Conduit Avenue;
- 19. establishing within an existing R3-2 District a C1-3 District bounded by:
  - $225 \mathrm{th}$  Street, a line 100 feet northeasterly of Merrick Boulevard, 228th Street, a line 95 feet northeasterly of Merrick Boulevard, 229th Street, a line 100 feet northeasterly of Merrick Boulevard, 234th Street, a line 100 feet southwesterly of 133rd Road (straight portion) and its southeasterly centerline prolongation, a northwesterly service road of Laurelton Parkway, a line 100 feet northeasterly of 134th Road, a line 100 feet southeasterly of 234th Street, a line 100 feet southwesterly of Merrick Boulevard, 230th Street, a line 95 feet southwesterly of Merrick Boulevard, 229th Street, and a line 100 feet southwesterly of Merrick Boulevard;
  - b. 224th Street, a line 80 feet northeasterly of 141st Avenue, 225th Street, and 141st Avenue;
  - c. 224th Street, the Long Island Rail Road (Montauk Division) right-of-way, 225th Street, and 141st Road; and

- d. 141st Road, 224th Street, Prospect Court, and a line 100 feet northwesterly of 224th Street:
- establishing within a proposed R5D District a C2-3District bounded by Springfield Boulevard, 133rd Road, a line 100 feet southeasterly of Springfield Boulevard, a line midway between 133rd Road and Merrick Boulevard, 218th Street, a line 100 feet northeasterly of Merrick Boulevard, 225th Street, a line 100 feet southwesterly of Merrick Boulevard, 222nd Street, a line 140 feet southwesterly of Merrick Boulevard, 221st Street, a line 100 feet southwesterly of Merrick Boulevard, a line 100 feet northwesterly of 220th Street, a line 125 feet southwesterly of Merrick Boulevard, a line 100 feet northwesterly of 219th Street, a line 150 feet southwesterly of Merrick Boulevard, a line 100 feet northwesterly of 218th Street, a line 175 feet southwesterly of Merrick Boulevard, 217th Street, 134th Road, a line 200 feet southeasterly of Springfield Boulevard, a line midway between 134th Road and 135th Avenue, a line 100 feet southeasterly of Springfield Boulevard, and 135th

as shown on a diagram (for illustrative purposes only) dated June 2, 2008 and subject to the conditions of CEQR Declaration E-219.

#### BOROUGH OF STATEN ISLAND Nos. 12 & 13 ST. GEORGE REZONING No. 12

No. 12 CD 1 N 080425 ZRR

IN THE MATTER OF an application submitted by the Department of City Planning pursuant to Section 201 of the New York City Charter, for amendment of the Zoning Resolution of the City of New York relating to Article I, Chapters 1, 2, 4, 5 and Article 10, Chapter 8 to establish the Special St. George District in Staten Island, CD 1.

#### Special St. George District

Matter <u>underlined</u> is new, to be added; Matter within # # is defined in Section 12-10; Matter in <del>strikeout</del> is old, to be deleted; \* \* indicates where unchanged text appears in the Zoning Resolution

#### 11-12 Establishment of Districts

In order to carry out the purposes and provisions of this Resolution, the following districts are hereby established:

Establishment of the Special South Richmond Development District

In order to carry out the special purposes of this Resolution as set forth in Article X, Chapter 7, the #Special South Richmond Development District# is hereby established.

Establishment of the Special St. George District

In order to carry out the special purposes of this Resolution as set forth in Article X, Chapter 8, the #Special St. George District# is hereby established.

# \* \* \* \* 12-10 DEFINITIONS

Special South Richmond Development District

Special St. George District

The "Special St. George District" is a Special Purpose District designated by the letters "SG" in which special regulations set forth in Article X, Chapter 8, apply. The #Special St. George District# appears on the #zoning maps# superimposed on other districts and its regulations supplement or supersede those of the districts on which it is superimposed.

Special Stapleton Waterfront District

## 14-44

## Special Zoning Districts Where Certain Sidewalk Cafes are Permitted

#Enclosed# or #unenclosed sidewalk cafes# shall be permitted, as indicated, in the following special zoning districts, where allowed by the underlying zoning. #Small sidewalk cafes#, however, may be located on #streets# or portions of #streets# within special zoning districts pursuant to the provisions of Section 14-43 (Locations Where Only Small Sidewalk Cafes Are Permitted).

Staten Island #Enclosed #Unenclosed
Sidewalk Cafe# Sidewalk Cafe#

South Richmond
Development District Yes Yes

South Richmond
Development District Yes Yes

St. George District Yes Yes

Stapleton Waterfront District Yes Yes

Chapter 5 Residential Conversion of Existing Non-Residential Buildings

#### \* \* 15-011

## Applicability within Special Districts

\* \* :

The provisions of this Chapter shall apply in the #Special Downtown Jamaica District# as modified by Article XI, Chapter 5 (Special Downtown Jamaica District).

The provisions of this Chapter shall apply in the #Special St. George District# as modified by Article X, Chapter 8 (Special St. George District).

## ARTICLE X SPECIAL PURPOSE DISTRICTS

\* \* \*

All text is new; it is not underlined

#### Chapter 8 Special St. George District

#### 108-00 GENERAL PURPOSES

The "Special St. George District" established in this Resolution is designed to promote and protect public health, safety and general welfare. These general goals include among others, the following specific purposes, to:

- (a) build upon St. George's existing strengths as a civic center, neighborhood and transit hub by providing rules that will bolster a thriving, pedestrian friendly business and residence district;
- (b) establish zoning regulations that facilitate continuous ground floor retail and the critical mass needed to attract and sustain a broader mix of uses;
- require a tall, slender building form that capitalizes on St. George's hillside topography and maintains waterfront vistas;
- (d) encourage the reuse and reinvestment of vacant office buildings;
- (e) accommodate an appropriate level of off-street parking while reducing its visual impact, and
- (f) promote the most desirable use of land and building development in accordance with the District Plan for St George and thus conserve the value of land and buildings and thereby protect the City's tax revenues

#### 108-01 Definitions

Definitions specifically applicable to this Chapter are set forth in this Section and may modify definitions set forth in Section 12-10 (DEFINITIONS). Where matter in italics is defined both in Section 12-10 and in this Chapter, the definitions in this Chapter shall govern.

## Commercial Street

A "commercial street" shall be a street, or portion thereof, where special regulations pertaining to ground floor uses on "commercial streets", pursuant to Section 108-11, apply to "zoning lots" fronting upon such "streets". "Commercial streets" are designated on Map 2, in the Appendix to this Chapter.

#### 108-02 General Provisions

In harmony with the general purpose and intent of this Resolution and the general purposes of the #Special St. George District#, the regulations of this Chapter shall apply to all #developments#, #enlargements#, alterations and changes of #use# within the #Special St. George District#. The regulations of all other Chapters of this Resolution are applicable, except as superseded, supplemented or modified by the provisions of this Chapter. In the event of a conflict between the provisions of this Chapter and other regulations of this Resolution, the provisions of this Chapter shall control

However, the regulations of this Chapter shall not apply to any property that is the subject of a site selection for a court house and public parking garage pursuant to application 080379 PSR. Such property shall be governed by the underlying regulations of this Resolution.

Furthermore, any property that is the subject of a site selection and acquisition for the use of a lot for open parking pursuant to application 080378 PCR may be governed by the regulations of this Chapter or the underlying regulations of this Resolution for a period of two years after (date of enactment). After (date of enactment), such property shall be subject to the regulations of this Chapter.

#### 108-03 District Plan and Maps

The regulations of this Chapter are designed to implement the #Special St. George District# Plan.

The District Plan includes the following four maps:

Map 1 Special St. George District Plan

Map 2 Commercial Streets

Map 3 Minimum and Maximum Base Heights

 ${\bf Map\ 4} \quad \ {\bf Tower\ Restriction\ Areas}$ 

The maps are located in the Appendix to this Chapter and are hereby incorporated and made a part of this Resolution. They are incorporated for the purpose of specifying locations where special regulations and requirements set forth in this Chapter apply.

#### 108-04 Subdistricts

In order to carry out the purposes and provisions of this Chapter, the #Special St. George District# shall include two Subdistricts: Subdistrict A (Upland) and Subdistrict B (Waterfront), as shown on Map 1 (Special St George District Plan) in the Appendix to this Chapter.

#### 108-05 Applicability of District Regulations

#### 108-051 Applicability of Article I, Chapter 1

Within the #Special St. George District#, Section 11-15 (Environmental Requirements) shall apply, except that prior to issuing a building permit for any #development#, or for an #enlargement#, #extension# or a change of #use#, on a lot that has an (E) designation for hazardous material contamination, noise or air quality, the Department of Buildings shall be furnished with a report from the Department of Environmental Protection of the City of New York stating:

- (a) in the case of an (E) designation for hazardous material contamination, that environmental requirements related to the (E) designation have been met for that lot; or
- (b) in the case of an (E) designation for noise or air quality, that the plans and drawings for such #development# or #enlargement# will result in compliance with the environmental requirements related to the (E) designation.

#### 108-052 Applicability of Article 1, Chapter 2

The definition of "lower density growth management area" in Section 12-10 (DEFINITIONS) shall be modified to exclude all districts within the #Special St George District#.

#### 108-053 Applicability of Article 1, Chapter 5

The provisions of Article 1, Chapter 5 (Residential Conversion of Existing Non-Residential Buildings), shall apply in the #Special St. George District#, except as modified in this Chapter.

#### 108-10 USE REGULATIONS

#### 108-11

### **Ground Floor Uses on Commercial Streets**

Map 2 (Commercial Streets) in Appendix A of this Chapter specifies locations where the special ground floor #use# regulations of this Section apply.

#Uses# on the ground floor of a #building# shall be limited to #commercial uses#. The level of the finished floor of such ground floor shall be located not higher than two feet above nor lower than two feet below the as-built level of the adjoining #street#.

#Commercial uses# shall have a depth of at least 30 feet from the #street wall# of the #building# facing the #commercial street# and shall extend along the entire width of the #building# except for lobbies and entrances to #accessory# parking spaces, provided such lobbies and entrances do not occupy more than 25 percent of the #street wall# width of the #building#. Enclosed parking spaces, or parking spaces covered by a #building#, including such spaces #accessory# to #residences# shall be permitted to occupy the ground floor provided they are located beyond 30 feet of the #street wall# of the #building# facing the #commercial street#.

#### 108-12 Transparency Requirements

Any #street wall# of a #building# containing ground floor #commercial# or #community facility uses#, excluding #schools#, shall be glazed with transparent materials which may include show windows, glazed transoms or glazed portions of doors. Such glazed area shall occupy at least 50 percent of the area of each such ground floor #street wall# measured to a height of 10 feet above the level of the adjoining sidewalk or public access area.

#### 108-13 Location of Uses in Mixed Buildings

The provisions of Section 32-422 (Location of floors occupied by non-residential uses) are modified to permit #residential uses# on the same #story# as a non-#residential use# provided no access exists between such #uses# at any level containing #residences# and provided any non-#residential uses# are not located directly over any #residential uses#. However, such non-#residential uses# may be located over a #residential use# by authorization of the City Planning Commission upon a finding that sufficient separation of #residential uses# from non-#residential uses# exists within the #building#.

#### 108-14 Security Gates

Within the #Special St. George District#, all security gates that are swung, drawn or lowered to secure commercial or community facility premises shall, when closed, permit visibility of at least 75 percent of the area covered by such gate when viewed from the #street# or publicly accessible area, except that this provision shall not apply to entrances or exits to parking garages.

#### 108-20 FLOOR AREA, LOT COVERAGE AND YARD REGULATIONS

## 108-21

## Maximum Floor Area Ratio

In C4-2 Districts within Subdistrict A, the underlying #floor

area ratio# and #open space# regulations shall not apply. In lieu thereof, the maximum #floor area ratio# for any #use#, separately or in combination, shall be 3.4, and no #floor area# bonuses shall apply. However, for #zoning lots# with less than 10,000 square feet of #lot area# without frontage on a #commercial street#, the maximum #floor area ratio# for any #use#, separately or in combination, shall be 2.2, and no #floor area# bonuses shall apply.

#### 108-22 Maximum Lot Coverage

In C4-2 Districts within Subdistrict A, the underlying #open space ratio# provisions shall not apply. In lieu thereof, the maximum permitted #lot coverage# for a #residential building# or portion thereof shall be 70 percent for an #interior# or #through lot# and 80 percent for a #corner lot#. However, no maximum #lot coverage# shall apply to any #corner lot# of 5,000 square feet or less.

#### 108-23 Rear Yard Equivalents

In C4-2 Districts within Subdistrict A, the #rear yard equivalent# regulations for #residential uses# on #through lots# or the #through lot# portion of a #zoning lot# are modified as set forth in this Section. Such #yards# shall be provided within 45 feet of the centerline of the #through lot# or #through lot# portion, and the level of such #yards# may be provided at any level not higher than the floor level of the lowest #story# containing #dwelling units# that face such #yards#. Furthermore, no #rear yard equivalent# regulations shall apply to any #through lot# or #through lot# portion of a #zoning lot# on which a tower is #developed# or #enlarged# pursuant to Section 108-34.

#### 108-30 HEIGHT AND SETBACK REGULATIONS

In C1-2 Districts mapped within R3-2 Districts, all #buildings# shall comply with the height and setback regulations of R4 Districts, except that the maximum perimeter wall height shall be 26 feet, and the #street wall# location provisions of Section 108-32 (Street Wall Location and Base Height) shall apply.

The underlying height and setback regulations in C4-2 Districts within Subdistrict A shall not apply. In lieu thereof, the height and setback regulations of this Section, inclusive, shall apply.

In Subdistrict B, the underlying height and setback regulations of Section 62-34 (Height and Setback Regulations on Waterfront Blocks) shall apply, except as modified in Section 108-31 (Rooftop Regulations).

All heights shall be measured from the #base plane#.

#### 108-31 Rooftop Regulations

The provisions of this Section shall apply to all #buildings# in C4-2 Districts within Subdistricts A and B.

(a) Permitted obstructions

The provisions of Section 33-42 (Permitted Obstructions) shall apply to all #buildings#, except that elevator or stair bulkheads, roof water tanks, cooling towers or other mechanical equipment (including enclosures), may penetrate a maximum height limit, provided that either:

- (1) the product, in square feet, of the #aggregate width of street walls# of such obstructions facing each #street# frontage, times their average height, in feet, shall not exceed a figure equal to eight times the width, in feet, of the #street wall# of the #building# facing such frontage; or
- (2) the #lot coverage# of all such obstructions does not exceed 20 percent of the #lot coverage# of the #building#, and the height of all such obstructions does not exceed 40 feet. In addition, dormers may penetrate a maximum base height in accordance with the provisions of paragraph (c) of Section 23-621 (Permitted obstructions in certain districts)
- (b) Screening requirements for mechanical equipment

For all #developments# and #enlargements#, and conversions of non-#residential buildings# to #residences#, all mechanical equipment located on any roof of a #building or other structure# shall be fully enclosed, except that openings in such enclosure shall be permitted only to the extent necessary for ventilation and exhaust.

#### 108-32 Street Wall Location and Base Height

The provisions of this Section, inclusive, shall apply to all #buildings# within Subdistrict A.

## Street walls along commercial streets

For #zoning lots# with #commercial street# frontage, the #street wall# of any #development# or #enlargement# shall extend along at least 70 percent of the #commercial street# frontage of the #zoning lot# and be located within eight feet of the #street line# of the #commercial street#. In C4-2 Districts within Subdistrict A, such #street walls# shall rise without setback to the minimum height specified on Map 3 (Minimum and Maximum Base Heights), or the height of the #building#, whichever is less.

#### 108-322 Street walls along non-commercial streets

For #zoning lots# without #commercial street# frontage, the #street wall# of any #development# or #enlargement# shall extend along at least 50 percent of the #street# frontage of the #zoning lot# and be located within eight feet of the #street line#. In C4-2 Districts within Subdistrict A, such

#street walls# shall rise without setback to the minimum height specified on Map 3 (Minimum and Maximum Base Heights), or the height of the #building#, whichever is less.

#### 108-323 Maximum base height

The maximum height of a #building or other structure# before setback shall be as specified on Map 3 (Minimum and Maximum Base Heights). All portions of #buildings# above such maximum base height shall provide a setback at least ten feet in depth measured from any #street wall# facing a #wide street# and 15 feet in depth from any #street wall# facing a #narrow street#. In C4-2 Districts within the Subdistrict A, dormers may exceed the maximum base height in accordance with the provisions of paragraph (c) of Section 23-621 (Permitted obstructions in certain districts).

#### 108-33 Maximum building height

In C4-2 Districts within Subdistrict A, the maximum #building# height shall be 70 feet, except where towers are permitted pursuant to Section 108-34.

#### 108-34 Towers

The tower provisions of this Section shall apply to any #zoning lot# with a #lot area# of at least 10,000 square feet. Any portion of a #building developed# or #enlarged# on such #zoning lots# that exceeds a height of 70 feet shall be constructed as either a point tower or a broad tower, as follows:

(a) Point tower

Each #story# located entirely above a height of 70 feet shall not exceed a gross area of 6,800 square feet. The outermost walls of each such #story# shall be inscribed within a rectangle, and the maximum length of any side of such rectangle shall be 85 feet. The highest three #stories#, or as many #stories# as are located entirely above a height of 70 feet, whichever is less, shall have a #lot coverage# of at least 50 percent of the #story# immediately below such #stories#, and a maximum #lot coverage# of 80 percent of the #story# immediately below such stories#.

(b) Broad tower

Each #story# located entirely above a height of 70 feet shall not exceed a gross area of 8,800 square feet. The outermost walls of each such #story# shall be inscribed within a rectangle, and the maximum length of any side of such rectangle shall be 135 feet. The upper #stories# shall provide setbacks with a minimum depth of 15 feet measured from the east facing wall of the #story# immediately below. Such setbacks shall be provided at the level of three different #stories#, or as many #stories# as are located entirely above a height of 70 feet, whichever is less. For towers with at least six #stories# located entirely above a height of 70 feet, the lowest level at which such setbacks may be provided is 100 feet, and the highest #story# shall be located entirely within the western half of the

(c) Orientation of all towers

The maximum length of the outermost walls of any side of each #story# of a #building# facing the #shoreline# that is entirely above a height of 70 feet shall not exceed 80 feet. For the purposes of this Section, the #street line# of St. Marks Place shall be considered to be a line parallel to the #shoreline#, and any side of such rectangle facing St. Marks Place from which lines perpendicular to the #street line# of St Marks Place may be drawn, regardless of intervening structures, properties or #streets#, shall not exceed 80 feet.

 $(d) \hspace{1cm} Location \ of \ all \ towers$ 

Any portion of a #building# that exceeds a height of 70 feet shall be no closer to a #side lot line# than eight feet, and any #story# of a #building# that is entirely above a height of 70 feet shall be located within 25 feet of a #street line#.

(e) Maximum tower height

The maximum height of any #building# utilizing the tower provisions of this Section shall be 200 feet.

(f) Tower and base integration

All portions of a #building# that exceed the applicable maximum base height set forth in Section 108-323 shall be set back at least 10 feet from the #street wall# of a #building# facing a #wide street# and at least 15 feet from the #street wall# of a #building# facing a #narrow street#. However, up to 50 percent of the #street wall# of the portion of the #building# located above a height of 70 feet need not be set back from the #street wall# of the #building#, and may rise without setback from grade, provided such portion of the #building# is set back at least 10 feet from a #wide street line# and at least 15 feet from a #narrow street line#.

(g) Tower exclusion areas

No #building# may exceed a height of 70 feet within the areas designated on Map 4 (Tower Restriction Areas), in the Appendix to this Chapter.

#### 108-40 MANDATORY IMPROVEMENTS

#### 108-41 Sidewalks

Sidewalks with a depth of at least 12 feet, measured perpendicular to the curb of a #street#, shall be provided along the entire #street# frontage of a #zoning lot#. In locations where the width of the sidewalk within the #street# is less than 12 feet, a sidewalk widening shall be provided on the #zoning lot# so that the combined width of the sidewalk within the #street# and the sidewalk widening equals 12 feet. However, existing #buildings# to remain on the #zoning lot#

need not be removed in order to comply with this requirement. All sidewalk widenings shall be improved to Department of Transportation standards for sidewalks, shall be at the same level as the adjoining public sidewalks, and shall be accessible to the public at all times.

## PARKING REGULATIONS

In the #Special St George District#, the underlying regulations governing permitted and required #accessory# off-street parking spaces are modified as set forth in this Section.

#### 108-51 Required off-street parking and loading

In C4-2 Districts, the following special regulations shall apply:

a) Residential uses

One off-street parking space shall be provided for each #dwelling unit# created after (effective date of amendment), including any #dwelling units# within #buildings# converted pursuant to Article 1, Chapter 5 (Residential Conversion of Existing Non-Residential Buildings). However, where the total number of required spaces is five or less, or, for conversions, where the total number of required spaces is 20 or less, no parking shall be required, except that such waiver provision shall not apply to any #zoning lot# subdivided after (effective date of amendment). The provisions of Section 73-46 (Waiver of Requirements for Conversions) shall apply to conversions where more than 20 parking spaces are required.

(b) Commercial uses

For #commercial uses#, the off-street parking and loading requirements of a C4-3 District shall apply, except that food stores with 2,000 or more square feet of #floor area# per establishment shall require one parking space per 400 square feet of #floor area#, and, for places of assembly and hotels, the off-street parking and loading requirements of a C4-2 District shall apply.

(c) Community facility use

For ambulatory diagnostic or treatment health care facilities listed in Use Group 4, the off-street parking requirements of a C4-3 District shall apply.

#### 108-52 Special Floor Area Regulations

The #floor area# of a #building# shall not include floor space used for off-street parking spaces provided in any #story# that complies with the provisions of Section 108-54 (Location of Accessory Off-street Parking Spaces).

#### 108-53 Use of Parking Facilities

All #accessory# off-street parking spaces may be provided within parking facilities, including #public parking garages#, on #zoning lots# other than the same #zoning lot# as the #use# to which they are #accessory#, provided:

- (a) such parking facilities are located within the #Special St. George District#;
- (b) the off-street parking space within such facility is counted only once in meeting the parking requirements for a specific #zoning lot#; and
- the number of #accessory# parking spaces within such facility shall not exceed the combined number of spaces permitted on each #zoning lot# using such facility, less the number of spaces provided on each #zoning lot# using such facility.

## Location of Accessory Off-street Parking Spaces

No open parking areas shall be located between the #street wall# of a #building# and the #street line#, and no open parking area shall front upon a #commercial street#. All open parking areas, regardless of the number of parking spaces, shall comply with the perimeter screening requirements of Section 37-921.

All off-street parking spaces within structures shall be located within facilities that, except for entrances and exits, are:

- (a) entirely below the level of each #street# upon which such facility fronts; or
- (b) located, at every level above-grade, behind commercial, community facility or #residential floor area# so that no portion of such parking facility is visible from adjoining #streets#. The minimum depth of any such #floor area# shall be 30 feet, except that such depth may be reduced to 15 feet where the #street wall# containing such #floor area# fronts upon a #street# with a slope in excess of 11 percent; and
- (c) no parking shall be permitted on the roof of such facilities

#### 108-55 Special Requirements for Roofs of Parking Facilities

The roof of a facility containing off-street parking spaces, not otherwise covered by a #building#, which is larger than 400 square feet shall be landscaped. No parking spaces shall be provided on the roof of such facility. Up to five percent of such roof area may be used for mechanical equipment, provided that such mechanical equipment is screened from view by a fence which is at least 75 percent opaque or by at least three feet of dense planting. No less than 75 percent of such roof area shall be accessible for the recreational use of the occupants of the building in which it is located; and no more than 25 percent may be accessible solely from an adjacent #dwelling unit#. Hard surfaced areas shall not cover more than 60 percent of such roof area.

#### 108-56 Curb Cuts on Commercial Streets

No curb cuts shall be permitted on #commercial streets# as shown on Map 2 in the Appendix to this Chapter. However, if

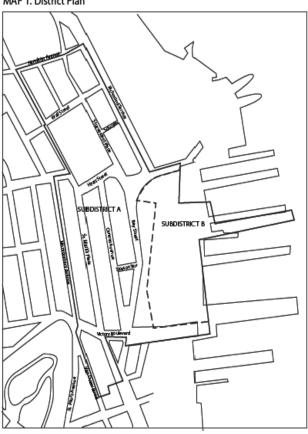
access to a required #accessory# parking facility or loading berth is not possible because of such restriction, a curb cut may be allowed if the Chairperson off the City Planning Commission certifies to the Commissioner of Buildings that such location is the only possible location for the facility or loading berth, is not hazardous to traffic safety, is at least 50 feet from the intersection of two #street lines#, and is constructed so as to have minimal effect on the streetscape.

#### 108-57 Accessory Indoor Bicycle Parking

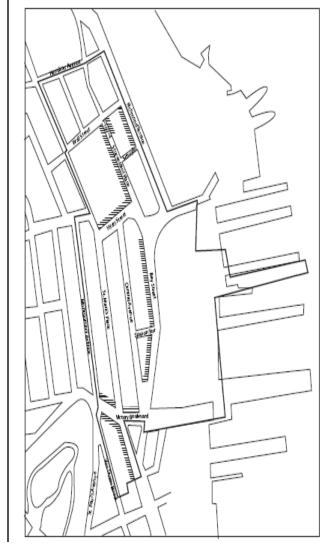
A designated area for #accessory# bicycle parking shall be provided for #developments# or #enlargements# with #residential# or #commercial uses#. Such facility shall be enclosed, accessible and secure. Floor space used for #accessory# bicycle parking located below a height of 33 feet, including #accessory# facilities, such as lockers, showers and circulation space, shall not be included in the definition of #floor area#

- (a) For #residential developments# or #enlargements# with ten or more units per #building# or #building segment#, one bicycle parking space shall be provided for every two #dwelling units#, up to a maximum of 200 bicycle parking spaces.
- (b) For commercial office #developments# or #enlargements# with 10,000 square feet or more of office #floor area#, one bicycle parking space shall be provided for every 5,000 square feet of office space, up to a maximum of 200 bicycle parking spaces.
- (c) For commercial #developments# or enlargements# with 10,000 square feet or more of retail or service #floor area#, one bicycle parking space shall be provided for every per 10,000 square feet of retail space, up to a maximum of 100 bicycle parking spaces.

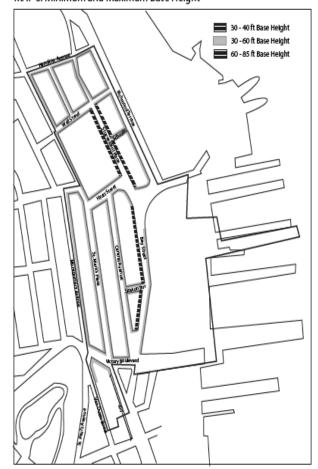
## SPECIAL ST GEORGE DISTRICT MAP 1. District Plan



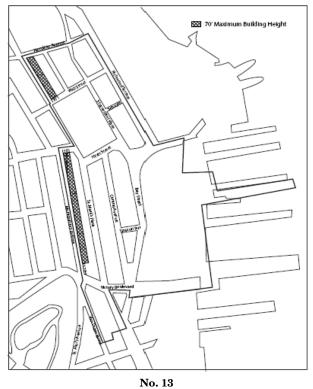
# SPECIAL ST GEORGE DISTRICT MAP 2. Commercial Street Locations



### SPECIAL ST GEORGE DISTRICT MAP 3. Minimum and Maximum Base Height



SPECIAL ST GEORGE DISTRICT MAP 4. Tower Restriction Areas



C 080426 ZMR IN THE MATTER OF an application submitted by the Department of City Planning pursuant to Sections 197-c and

201 of the New York City Charter for an amendment of the Zoning Map, Section No. 21c eliminating from an existing R3-2 District a C1-2

District bounded by Victory Boulevard, Bay Street

- (westerly portion), a line 600 feet northwesterly of Hannah Street, and Van Duzer Street; changing from an R3-2 District to a C4-2 District 2.
- property bounded by Victory Boulevard, Bay Street (westerly portion), a line 600 feet northwesterly of Hannah Street, and Van Duzer Street; and
- the property line of the US Government Lighthouse

Department,

the US Bulkhead line of the Upper Bay, a line forming an angle of 104 degrees with the second-named course distant 225 feet northerly (as measured along the second-named course) of the

establishing a Special St. George District bounded

first-named course, a line perpendicular to the third-named course distant 326 feet westerly (as measured along the third-named course) of the second-named course, the northerly street line of Borough Place and its westerly prolongation,

Richmond Terrace and its southeasterly centerline prolongation,

Hamilton Avenue,

St. Marks Place,

Fort Place,

Montgomery Avenue,

the northerly centerline prolongation of St. Pauls Avenue,

Van Duzer Street,

a line 150 feet northwesterly of Hannah Street, a line midway between Van Duzer Street and Bay

the southwesterly centerline prolongation of

Minthorne Street,

Bay Street (westerly portion), Victory Boulevard,

Bay Street (easterly portion), the southerly street line of Victory Boulevard and its westerly and easterly prolongations, the northerly prolongation of a line 135 feet easterly of Murray Hulbert Avenue, the easterly prolongation of a line 921 feet  $\,$ northerly of the southerly street line of Victory Boulevard, a US Pierhead Line, and the property line of the US Government Lighthouse Department;

as shown on a diagram (for illustrative purposes only) dated May 19, 2008, and subject to the conditions of CEQR Declaration E-217.

YVETTE V. GRUEL, Calendar Officer **City Planning Commission** 22 Reade Street, Room 2E New York, New York 10007 Telephone (212) 720-3370

jy7-23

#### LANDMARKS PRESERVATION COMMISSION

■ PUBLIC HEARINGS

NOTICE IS HEREBY GIVEN that pursuant to the provisions of Title 25, chapter 3 of the Administrative Code of the City of New York (Sections 25-307, 25-308, 25,309, 25-313, 25-318, 25-320) (formerly Chapter 8-A, Sections 207-6.0, 207-7.0, 207-12.0, 207-17.0, and 207-19.0), on Tuesday **July 22, 2008** at 9:30 A.M. in the morning of that day, a public hearing will be held in the Conference Room at 1 Centre Street, 9th Floor, Borough of Manhattan with respect to the following properties and then followed by a public meeting. Any person requiring reasonable accommodation in order to participate in the hearing or attend the meeting should call or write the Landmarks Commission no later than five (5) business days before the hearing or meeting.

#### CERTIFICATE OF APPROPRIATENESS BOROUGH OF BROOKLYN 08-8420 - Block 1917, lot 28-132 Willoughby Avenue - Clinton Hill Historic District A French Second Empire style rowhouse built c. 1871. Application is replace a window.

CERTIFICATE OF APPROPRIATENESS BOROUGH OF BROOKLYN 08-8744 - Block 286, lot 31/32-138-138A Court Street - Cobble Hill Historic District A pair of flats buildings built in 1915-17. Application is to replace storefront infill.

### CERTIFICATE OF APPROPRIATENESS

BOROUGH OF BROOKLYN 09-1047 - Block 1067, lot 50-799 Carroll Street - Park Slope Historic District A rowhouse built in 1889 and redesigned in the neo-Federal style by George Chappell in 1918. Application is to replace the cornice and alter windows.

## ADVISORY REPORT

BOROUGH OF MANHATTAN 09-1281 - Block Various, lot

West Broadway between Chambers Street and Franklin Street - Tribeca South Historic District and Tribeca West

A commercial thoroughfare first laid out in the late 18th Century. Application is to install flood mitigation measures.

## CERTIFICATE OF APPROPRIATENESS

BOROUGH OF MANHATTAN 08-3075 - Block 190, lot 7503-35 North Moore Street - Tribeca West Historic District A Romanesque Revival style cold storage warehouse designed by Thomas R. Jackson and built in 1891. Application is to alter windows in the penthouse addition.

## CERTIFICATE OF APPROPRIATENESS

BOROUGH OF MANHATTAN 08-7529 - Block 230, lot 27-93 Grand Street - SoHo Cast Iron Historic District A store building designed by J. B. Snook and built in 1869. Application is to alter the storefront.

## CERTIFICATE OF APPROPRIATENESS

BOROUGH OF MANHATTAN 08-6504 - Block 475, lot 7502-35 Wooster Street - SoHo-Cast Iron Historic District A French Renaissance style store and loft building designed by S. Curtiss Jr. and built in 1866. Application is to legalize the replacement of an access lift without Landmarks Preservation Commission permit.

## CERTIFICATE OF APPROPRIATENESS

BOROUGH OF MANHATTAN 09-0214 - Block 587, lot 10-26 Commerce Street - Greenwich Village Historic District A Federal style rowhouse built in 1821. Application is to alter the roof and enlarge a rear extension. Zoned C2-6.

## CERTIFICATE OF APPROPRIATENESS

BOROUGH OF MANHATTAN 08-7986 - Block 641, lot 58-335 West 12th Street, aka 802-810 Greenwich Street -Greenwich Village Historic District

A one-story garage building, built in 1944. Application is to demolish the building and construct a four-story building. Zoned R6.

## CERTIFICATE OF APPROPRIATENESS

BOROUGH OF MANHATTAN 08-8470 - Block 608, lot 18-142 West 13th Street - Greenwich Village Historic District A rowhouse built in 1842 and altered in 1938. Application is to remove the front stairs, replace windows, and alter the rear facade.

## CERTIFICATE OF APPROPRIATENESS

BOROUGH OF MANHATTAN 09-1039 - Block 645, lot 25-837 Washington Street, aka 426-432 West 13th Street -Gansevoort Market Historic District A Moderne style market building designed by David  $\mathbf{M}$ .

Oltarch and built in 1938. Application is to alter the facades

and construct a four-story rooftop addition. Zoned M1-5

CERTIFICATE OF APPROPRIATENESS

BOROUGH OF MANHATTAN 09-0802 - Block 738, lot 1-44-54 9th Avenue, aka 357 West 14th Street - Gansevoort Market Historic District

A row of Greek Revival style rowhouses built circa 1845-1846 altered to accommodate stores at the ground floor. Application is to replace storefront infill and install signage

#### CERTIFICATE OF APPROPRIATENESS

BOROUGH OF MANHATTAN 08-6069 - Block 846, lot 14- $17\ East\ 17th\ Street$  - Ladies' Mile Historic District An early 20th century commercial style store and loft building designed by George and Edward Blum and built in 1911-1912. Application is to legalize stair and elevator bulkheads built in noncompliance with Landmarks Preservation Commission permits. Zoned M1-5M.

#### CERTIFICATE OF APPROPRIATENESS

BOROUGH OF MANHATTAN 08-8395 - Block 822, lot 19-19-25 West 20th Street - Ladies' Mile Historic District A 20th Century Utilitarian style parking garage designed by Matthew Del Guardio and built in 1926-27, and a paking lot. Application is to construct a new 16-story building on the empty lot, construct a three-story addition on the garage and install signage. Zoned C6-4A/R10A.

#### CERTIFICATE OF APPROPRIATENESS

BOROUGH OF MANHATTAN 08-3557 - Block 720, lot 35-425 West 22nd Street - Chelsea Historic District Extension An Anglo-Italianate style residence designed by Morgan Pindar and built in 1855. Application is to alter the front facade and construct a rear yard addition. Zoned R7B.

## CERTIFICATE OF APPROPRIATENESS

BOROUGH OF MANHATTAN 08-7304 - Block 850, lot 4-361 West 22nd Street - Chelsea Historic District An Italianate style rowhouse built in 1872. Application is to construct a rooftop addition.

#### CERTIFICATE OF APPROPRIATENESS

BOROUGH OF MANHATTAN 08-8466 - Block 824, lot 46-12 West 23rd Street - Ladies' Mile Historic District A converted dwelling built in 1859 and altered in the Second Empire Commercial style in 1874 by Griffith Thomas. Application is to install storefront infill and signage.

#### CERTIFICATE OF APPROPRIATENESS

BOROUGH OF MANHATTAN 09-0627 - Block 850, lot 14-155 Fifth Avenue - Scribner Building, Individual Landmark-Ladies' Mile Historic District

A Beaux-Arts style store and office building designed by Ernest Flagg and built in 1893-94. Application is to install storefront infill.

## CERTIFICATE OF APPROPRIATENESS

BOROUGH OF MANHATTAN 08-8327 - Block 1300, lot 1-230 Park Avenue - Former New York Central/now the Helmsley Building - Individual Landmark and Interior Landmark

A Beaux-Arts style office building built in 1927-29 designed by Warren & Wetmore. Application is to install a door and

## CERTIFICATE OF APPROPRIATENESS

BOROUGH OF MANHATTAN 08-5825 - Block 1399, lot 66-114 East 65th Street - Upper East Side Historic District A Beaux-Arts style residence designed by Buchman & Deisler and built in 1899-1900. Application is to enclose a rear terrace. Zoned R8B.

## CERTIFICATE OF APPROPRIATENESS

BOROUGH OF MANHATTAN 08-7360 - Block 1406, lot 30-177 East 71st Street - Upper East Side Historic District A neo-Federal style residence designed by S. E. Gage and built in 1909-10. Application is to construct a rooftop addition and a rear yard addition. Zoned R8B, LH-1A.

## CERTIFICATE OF APPROPRIATENESS

BOROUGH OF MANHATTAN 09-0250 - Block 1408, lot 16-133-137 East 73rd Street aka 1024-1030 Lexington Avenue -Upper East Side Historic District

A neo-Georgian style residence designed by William H. Birkmire and constructed in 1899-1900 and a neo-Italian Renaissance style building designed by Charles Stegmayer and constructed in 1898-1899. Application is to construct a rooftop addition, alter the rear yard facade, alter the stoop, and establish a storefront master plan

# CERTIFICATE OF APPROPRIATENESS BOROUGH OF MANHATTAN 09-0826 - Block 1391, lot 49-

64 East 77th Street - Upper East Side Historic District A rowhouse built in 1877, and altered in the neo-Colonial style in 1925 by Treanor & Fatio. Application is to modify a door opening to accommodate a window.

## CERTIFICATE OF APPROPRIATENESS

BOROUGH OF MANHATTAN 08-1195 - Block 1393, lot 33-878-888 Park Avenue, aka 61-71 East 78th Street - Upper East Side Historic District

A neo-Tudor style apartment building designed by Schwartz & Gross and built in 1926-1927. Application is to legalize the installation of through-the-wall air conditioners without Landmarks Preservation Commission permits.

## CERTIFICATE OF APPROPRIATENESS

BOROUGH OF MANHATTAN 08-8148 - Block 1496, lot 71-1035 Fifth Avenue - Metropolitan Museum Historic District A neo-Classical style apartment building designed by J. E. R. Carpenter and built in 1925. Application is to replace windows.

## CERTIFICATE OF APPROPRIATENESS

BOROUGH OF MANHATTAN 09-0150 - Block 1142, lot 39-116 West 71st Street - Upper West Side / Central Park West A Renaissance Revival style rowhouse designed by Thom & Wilson and built in 1883-84. Application is to construct a rear yard addition and a rooftop stair bulkhead, and to excavate the rear yard. Zoned R5-B.

#### CERTIFICATE OF APPROPRIATENESS

BOROUGH OF MANHATTAN 09-0104 - Block 1212, lot 27-117 West 81st Street - Upper West Side/Central Park West Historic District

A Northern Renaissance Revival style rowhouse designed by Henry L. Harris and built in 1884-1885. Application is to alter the rear facade and construct a rooftop addition. Zoned R-8R

#### CERTIFICATE OF APPROPRIATENESS

BOROUGH OF MANHATTAN 08-4655 - Block 1250, lot 7502-334 West 89th Street - Riverside-West End Historic District A Renaissance Revival style rowhouse designed by Ralph S. Townsend and built in 1893-94. Application is to replace the areaway fence and install a trash enclosure.

#### CERTIFICATE OF APPROPRIATENESS

BOROUGH OF MANHATTAN 08-8519 - Block 1251, lot 117-303 West 90th Street - Riverside-West End Historic District A limestone rowhouse designed by Alexander M. Welch, and built in 1896-97. Application is to construct rear and rooftop additions. Zoned R10A.

## CERTIFICATE OF APPROPRIATENESS

BOROUGH OF MANHATTAN 08-8805 - Block 2082, lot 28-1818 Amsterdam Avenue - Joseph Loth and Company Silk Ribbon Mill - Individual Landmark

A Rundbogenstil style mill building designed by Hugo Kafka and built in 1885, with a neo-Classical front entrance portico designed by Buchman and Fox and built in 1905. Application is to alter the front entrance; install railings on the roof, and HVAC equipment on the roof.

jy9-22

## **TRANSPORTATION**

#### ■ PUBLIC HEARINGS

NOTICE IS HEREBY GIVEN, pursuant to law, that the following proposed revocable consents, have been scheduled for a public hearing by the New York City Department of Transportation. The hearing will be held at 40 Worth Street, Room 814 commencing at 2:00 P.M. on Wednesday, July 30, 2008. Interested Parties can obtain copies of proposed agreements or request sign-language interpreters (with at least seven days prior notice) at 40 Worth Street, 9th Floor South, New York, NY 10013, or by calling (212) 442-8040.

#1 In the matter of a proposed revocable consent authorizing Watchtower Bible and Tract Society of New York, Inc. to maintain and use a bridge over and across Columbia Heights, south of Doughty Street, in the Borough of Brooklyn. The proposed revocable consent is for a term of ten years from July 1, 2008 to June 30, 2018 and provides, among other terms and conditions, for compensation payable to the City according to the following schedule:

For the period July 1, 2008 to June 30, 2009 - \$18,540 For the period July 1, 2009 to June 30, 2010 - \$19,054 For the period July 1, 2010 to June 30, 2011 - \$19,568 For the period July 1, 2011 to June 30, 2012 - \$20,082 For the period July 1, 2012 to June 30, 2013 - \$20,596 For the period July 1, 2013 to June 30, 2014 - \$21,110 For the period July 1, 2014 to June 30, 2015 - \$21,624 For the period July 1, 2015 to June 30, 2016 - \$22,138 For the period July 1, 2016 to June 30, 2017 - \$22,652 For the period July 1, 2017 to June 30, 2018 - \$23,166

the maintenance of a security deposit in the sum of \$23,200, and the filing of an insurance policy in the minimum amount of \$1,250,000/\$5,000,000 for bodily injury and property damage for each occurrence in the aggregate amount of \$1.000.000.

#2 In the matter of a proposed revocable consent authorizing Brooklyn Historic Railway Association to maintain and use a railroad tunnel, together with two public entrances, a manhole and ventilators, in Atlantic Avenue from east of Columbia Street, west of Boerum Place, in the Borough of Brooklyn. The proposed revocable consent is for a term of ten years from July 1, 2008 to June 30, 2018 and provides, among other terms and conditions, for compensation payable to the City according to the following schedule:

For the period from July 1, 2008 to June 30, 2018 -  $250/\mathrm{per}$  annum.

the maintenance of a security deposit in the sum of \$2,000, and the filing of an insurance policy in the minimum amount of \$1,250,000/\$5,000,000 for bodily injury and property damage for each occurrence in the aggregate amount of \$1,000,000

#3 In the matter of a proposed revocable consent authorizing Manhattan College to construct, maintain and use a pedestrian bridge over and across Manhattan College Parkway, southwest of West 242nd Street, in the Borough of the Bronx. The proposed revocable consent is for a term of ten years from the Date of Approval by the Mayor to June 30, 2019 and provides, among other terms and conditions, for compensation payable to the City according to the following schedule:

From the date of approval to June 30, 2009 - \$5,640/annum For the period July 1, 2009 to June 30, 2010 - \$5,801 For the period July 1, 2010 to June 30, 2011 - \$5,962 For the period July 1, 2011 to June 30, 2012 - \$6,123

For the period July 1, 2012 to June 30, 2013 - \$6,284 For the period July 1, 2013 to June 30, 2014 - \$6,445 For the period July 1, 2014 to June 30, 2015 - \$6,606 For the period July 1, 2015 to June 30, 2016 - \$6,767 For the period July 1, 2016 to June 30, 2017 - \$6,928 For the period July 1, 2017 to June 30, 2018 - \$7,089 For the period July 1, 2018 to June 30, 2019 - \$7,250

the maintenance of a security deposit in the sum of \$45,000, and the filing of an insurance policy in the minimum amount of \$1,250,000/\$5,000,000 for bodily injury and property damage for each occurrence in the aggregate amount of \$1,000,000.

#4 In the matter of a proposed revocable consent authorizing The New York and Presbyterian Hospitals, Inc. to construct, maintain and use nine pedestrian information sign posts and two campus directory signs along the sidewalks of 165th Street, between Riverside Drive and Broadway, in the Borough of Manhattan. The proposed revocable consent is for a term of ten years from the Date of Approval by the Mayor to June 30, 2019 and provides, among other terms and conditions, for compensation payable to the City according to the following schedule:

From the date of approval to June 30, 2009 - \$4,125/annum For the period July 1, 2009 to June 30, 2010 - \$4,297 For the period July 1, 2010 to June 30, 2011 - \$4,383 For the period July 1, 2011 to June 30, 2012 - \$4,469 For the period July 1, 2012 to June 30, 2013 - \$4,555 For the period July 1, 2013 to June 30, 2014 - \$4,641 For the period July 1, 2014 to June 30, 2015 - \$4,727 For the period July 1, 2015 to June 30, 2016 - \$4,813 For the period July 1, 2016 to June 30, 2017 - \$4,899 For the period July 1, 2017 to June 30, 2018 - \$4,985 For the period July 1, 2018 to June 30, 2019 - \$5,071

the maintenance of a security deposit in the sum of \$5,100, and the filing of an insurance policy in the minimum amount of \$250,000/\$1,000,000 for bodily injury and property damage for each occurrence in the aggregate amount of \$100,000.

#5 In the matter of a proposed revocable consent authorizing The Trustee of Columbia University in the City of New York to construct, maintain and use four pedestrian information sign posts along the west sidewalk of Fort Washington Avenue, between Haven Avenue and 169th Street, and a campus directory map on the southeast corner of intersection of St. Nicholas Avenue and West 168th Street, all in the Borough of Manhattan. The proposed revocable consent is for a term of ten years from the Date of Approval by the Mayor to June 30, 2019 and provides, among other terms and conditions, for compensation payable to the City according to the following schedule:

From the date of approval to June 30, 2009 - \$2,000/annum For the period July 1, 2009 to June 30, 2010 - \$2,043 For the period July 1, 2010 to June 30, 2011 - \$2,086 For the period July 1, 2011 to June 30, 2012 - \$2,129 For the period July 1, 2012 to June 30, 2013 - \$2,172 For the period July 1, 2013 to June 30, 2014 - \$2,215 For the period July 1, 2014 to June 30, 2015 - \$2,258 For the period July 1, 2015 to June 30, 2016 - \$2,301 For the period July 1, 2016 to June 30, 2017 - \$2,344 For the period July 1, 2017 to June 30, 2018 - \$2,387 For the period July 1, 2018 to June 30, 2019 - \$2,430

the maintenance of a security deposit in the sum of \$2,500, and the filing of an insurance policy in the minimum amount of \$250,000/\$1,000,000 for bodily injury and property damage for each occurrence in the aggregate amount of \$100,000.

#6 In the matter of a proposed revocable consent authorizing Teachers Insurance and Annuity Association of America to continue to maintain and use a conduit under and across East 46th Street, west of Third Avenue, in the Borough of Manhattan. The proposed revocable consent is for a term of ten years from July 1, 2007 to June 30, 2018 and provides, among other terms and conditions, for compensation payable to the City according to the following schedule:

For the period July 1, 2007 to June 30, 2008 - \$6,238
For the period July 1, 2008 to June 30, 2009 - \$6,416
For the period July 1, 2009 to June 30, 2010 - \$6,594
For the period July 1, 2010 to June 30, 2011 - \$6,772
For the period July 1, 2011 to June 30, 2012 - \$6,950
For the period July 1, 2012 to June 30, 2013 - \$7,128
For the period July 1, 2013 to June 30, 2014 - \$7,306
For the period July 1, 2014 to June 30, 2015 - \$7,484
For the period July 1, 2015 to June 30, 2016 - \$7,662
For the period July 1, 2016 to June 30, 2017 - \$7,840
For the period July 1, 2017 to June 30, 2018 - \$8,018

the maintenance of a security deposit in the sum of \$8,100, and the filing of an insurance policy in the minimum amount of \$250,000/\$1,000,000 for bodily injury and property damage for each occurrence in the aggregate amount of \$100,000.

#7 In the matter of a proposed revocable consent authorizing St. Vincent's Hospital and Medical Center of New York to continue to maintain and use a conduit under West 12th Street and under Seventh Avenue, in the Borough of Manhattan. The proposed revocable consent is for a term of twelve years from July 1, 2006 to June 30, 2018 and provides, among other terms and conditions, for compensation payable to the City according to the following schedule:

For the period July 1, 2006 to June 30, 2007 - \$4,728 For the period July 1, 2007 to June 30, 2008 - \$4,863 For the period July 1, 2008 to June 30, 2009 - \$5,002 For the period July 1, 2009 to June 30, 2010 - \$5,141 For the period July 1, 2010 to June 30, 2011 - \$5,280

For the period July 1, 2011 to June 30, 2012 - \$5,419 For the period July 1, 2012 to June 30, 2013 - \$5,558 For the period July 1, 2013 to June 30, 2014 - \$5,697 For the period July 1, 2014 to June 30, 2015 - \$5,836 For the period July 1, 2015 to June 30, 2016 - \$5,975 For the period July 1, 2016 to June 30, 2017 - \$6,114 For the period July 1, 2017 to June 30, 2018 - \$6,253

the maintenance of a security deposit in the sum of \$6,300, and the filing of an insurance policy in the minimum amount of \$250,000/\$1,000,000 for bodily injury and property damage for each occurrence in the aggregate amount of \$100,000.

jy9-30

## PROPERTY DISPOSITION

## CITYWIDE ADMINISTRATIVE SERVICES

DIVISION OF MUNICIPAL SUPPLY SERVICES

**AUCTION** 

#### PUBLIC AUCTION SALE NUMBER 09001-B

NOTICE IS HEREBY GIVEN of a bi-weekly public auction of City fleet vehicles consisting of cars, vans, light duty vehicles, trucks, heavy equipment and miscellaneous automotive equipment to be held on Wednesday, July 23, 2008 (SALE NUMBER 09001-B). This auction is held every other Wednesday unless otherwise notified. Viewing is on auction day only from 8:30 A.M. until 9:00 A.M. The auction begins at 9:00 A.M.

#### NOTE:

LOCATION: 570 Kent Avenue, Brooklyn, NY (in the Brooklyn Navy Yard between Taylor and Clymer Streets).

A listing of vehicles to be offered for sale in the next auction can be viewed on our website, on the Friday prior to the sale date at: http://www.nyc.gov/auctions

Terms and Conditions of Sale can also be viewed at this site.

For further information, please call (718) 417-2155 or (718) 625-1313.

jy16-23

SALE BY SEALED BID

### SALE OF: 1 SANDBLAST CABINET AND 1 LOT OF STEAM POWERED DECK WINCHES AND GENIE INDUSTRIES PERSONAL LIFT

**S.P.#:** 08025

**DUE:** July 31, 2008

Use the following address unless otherwise specified in notice, to secure, examine or submit bid/proposal documents, vendor pre-qualification and other forms; specifications/ blueprints; other information; and for opening and reading of bids at date and time specified above.

DCAS, Division of Municipal Supply Services, 18th Floor, Bid Room, Municipal Building, New York, NY 10007. For sales proposal contact Gladys Genoves-McCauley (718) 417-2156 for information.

jy18-31

## POLICE

OWNERS ARE WANTED BY THE PROPERTY CLERK DIVISION OF THE NEW YORK CITY POLICE DEPARTMENT.

The following listed property is in the custody, of the Property Clerk Division without claimants.

Recovered, lost, abandoned property, property obtained from prisoners, emotionally disturbed, intoxicated and deceased persons; and property obtained from persons incapable of caring for themselves.

Motor vehicles, boats, bicycles, business machines, cameras, calculating machines, electrical and optical property, furniture, furs, handbags, hardware, jewelry, photographic equipment, radios, robes, sound systems, surgical and musical instruments, tools, wearing apparel, communications equipment, computers, and other miscellaneous articles.

## INQUIRIES

Inquiries relating to such property should be made in the Borough concerned, at the following office of the Property Clerk.

## FOR MOTOR VEHICLES

## (All Boroughs):

- College Auto Pound, 129-01 31 Avenue,
- College Point, NY 11354, (718) 445-0100 Gowanus Auto Pound, 29th Street and 2nd
- Avenue, Brooklyn, NY 11212, (718) 832-3852 Erie Basin Auto Pound, 700 Columbia Street,

#### Brooklyn, NY 11231, (718) 246-2029 FOR ALL OTHER PROPERTY

- Manhattan 1 Police Plaza, New York, NY 10038, (212) 374-4925.
- Brooklyn 84th Precinct, 301 Gold Street,
- Brooklyn, NY 11201, (718) 875-6675. Bronx Property Clerk - 215 East 161 Street, Bronx, NY 10451, (718) 590-2806.
- Queens Property Clerk 47-07 Pearson Place, Long Island City, NY 11101, (718) 433-2678.
- Staten Island Property Clerk 1 Edgewater Plaza, Staten Island, NY 10301, (718) 876-8484.

j1-d31

AUCTION

#### PUBLIC AUCTION SALE NUMBER 1137

NOTICE IS HEREBY GIVEN of a ONE (1) day public auction of unclaimed salvage vehicles, motorcycles, automobiles, trucks, and vans. Inspection day is July 28, 2008 from 10:00 A.M. - 2:00 P.M. Salvage vehicles, motorcycles, automobiles, trucks, and vans will be auctioned on July 29, 2008 at approximately 9:00 A.M. Auction will be held at the Erie Basin Auto Pound, 700 Columbia Street (in Redhook area of B'klyn., 2 blocks from Halleck St.)

For information concerning the inspection and sale of these items, call the Property Clerk Division's Auction Unit information line (646) 610-4614.

jy16-29

## **PROCUREMENT**

"The City of New York is committed to achieving excellence in the design and construction of its capital program, and building on the tradition of innovation in architecture and engineering that has contributed to the City's prestige as a global destination. The contracting opportunities for construction/construction services and construction-related services that appear in the individual agency listings below reflect that committment to excellence."

## ADMINISTRATION FOR CHILDREN'S SERVICES

PROCUREMENT

SOLICITATIONS

Services (Other Than Human Services)

TECHNICAL ASSISTANCE MANAGEMENT FOR CHILD CARE CONTRACTORS - Negotiated Acquisition -Judgment required in evaluating proposals -PIN# 06809NEG0005 - DUE 08-05-08 AT 3:00 P.M. -Children's Services is launching Project Full Enrollment (PFE) in the Fall of 2008. The project objectives are to achieve full enrollment in contracted child care slots and to transition contractors from budgeting and compensation based capacity, to rate-based reimbursement of only enrolled and attended child care program slots. Children's Services objective is to support Child Care service providers with technical assistance (a.k.a. TA) and training to make this transition. Children's Services is seeking a qualified organization to

administer.

- a procurement process for selection of technical assistance providers.
- contract management and monitoring procedures, and
- a financial construct associated with the provision of PFE related technical assistance to Children's Services Child Care service contractors.

Use the following address unless otherwise specified in notice, to secure, examine or submit bid/proposal documents, vendor pre-qualification and other forms; specifications/ blueprints; other information; and for opening and reading of bids at date and time specified above.

Administration for Children's Services, 150 William Street, 9th Floor, NY, NY 10038. Michael Walker (212) 341-3525, michael.walker@dfa.state.ny.us

jy18-24

## **BUILDINGS**

CONTRACTS UNIT

INTENT TO AWARD

Services (Other Than Human Services)

RELOCATION AND INDEXING OF BROOKLYN BOROUGH OFFICE RECORDS - Negotiated Acquisition – PIN# 81009ADM0036 – DUE 07-31-08 AT 3:00 P.M. -Due to time constraints, it is in the best interest of the City and the Department to enter into negotiated acquisition.

Use the following address unless otherwise specified in notice, to secure, examine or submit bid/proposal documents, vendor pre-qualification and other forms; specifications/ blueprints; other information; and for opening and reading of bids at date and time specified above.

Department of Buildings, 280 Broadway, 6th Floor, New York, NY 10007. Leesel Wong (212) 566-4183, lewong@buildings.nyc.gov

jv18-24

## **CITYWIDE ADMINISTRATIVE SERVICES**

## DIVISION OF MUNICIPAL SUPPLY SERVICES

**■ SOLICITATIONS** 

Goods

**JELLY AND PC SUGAR RE-AD** – Competitive Sealed Bids – PIN# 8570900004 – DUE 07-24-08 AT 10:00 A.M.

Use the following address unless otherwise specified in notice, to secure, examine or submit bid/proposal documents, vendor pre-qualification and other forms; specifications/ blueprints; other information; and for opening and reading of bids at date and time specified above.

Department of Citywide Administrative Services, Office of Vendor Relations, 1 Centre Street, Room 1800, New York, NY 10007. Jeanette Megna (212) 669-8610.

■ VENDOR LISTS

**ACCEPTABLE BRAND LIST** – In accordance with PPB Rules, Section 2-05(c)(3), the following is a list of all food items for which an Acceptable Brands List has been established.

- 1. Mix, Biscuit AB-14-1:92
- 2. Mix, Bran Muffin AB-14-2:91
- 3. Mix, Corn Muffin AB-14-5:91
- 4. Mix, Pie Crust AB-14-9:91
- 5. Mixes, Cake AB-14-11:92A
- 6. Mix, Egg Nog AB-14-19:93 7. Canned Beef Stew AB-14-25:97
- 8. Canned Ham Shanks AB-14-28:91
- 9. Canned Corned Beef Hash AB-14-26:94
- 10. Canned Boned Chicken AB-14-27:91
- 11. Canned Corned Beef AB-14-30:91
- 12. Canned Ham, Cured AB-14-29:91
- 13. Complete Horse Feed Pellets AB-15-1:92
- 14. Canned Soups AB-14-10:92D
- 15. Infant Formula, Ready to Feed AB-16-1:93
- 16. Spices AB-14-12:95
- 17. Soy Sauce AB-14-03:94
- 18. Worcestershire Sauce AB-14-04:94

Application for inclusion on the above enumerated Acceptable Brand Lists for foods shall be made in writing and addressed to: Purchase Director, Food Unit, Department of Citywide Administrative Services, Division of Municipal Supply Services, 1 Centre Street, 18th Floor, New York, NY 10007. (212) 669-4207.

j4-jy17

## EQUIPMENT FOR DEPARTMENT OF SANITATION -

In accordance with PPB Rules, Section 2.05(c)(3), an acceptable brands list will be established for the following equipment for the Department of Sanitation:

- A. Collection Truck Bodies
- B. Collection Truck Cab Chassis
- C. Major Component Parts (Engine, Transmission, etc.)

Applications for consideration of equipment products for inclusion on the acceptable brands list are available from: Vendor Relations, Department of Citywide Administrative Services, Division of Municipal Supply Services, 1 Centre Street, 18th Floor, New York, NY 10007. (212) 669-8562.

## OPEN SPACE FURNITURE SYSTEMS - CITYWIDE - In accordance with PPB Rules, Section 2.05(c)(3), an Acceptable Brands List, #AB-17W-1:99, has been established for open

Application for consideration of product for inclusion on this acceptable brands list shall be made in writing and addressed to: Vendor Relations, Department of Citywide Administrative Services, Division of Municipal Supply Services, 1 Centre Street, 18th Floor, New York, NY 10007, (212) 669-8562.

j4-jy17

## **DESIGN & CONSTRUCTION**

CONTRACT SECTION

■ AWARDS

Construction / Construction Services

CENTRAL HARLEM DISTRICT HEALTH CENTER ENVELOPE REHABILITATION - HVAC AND FIRE PROTECTION WORK, MANHATTAN – Competitive Sealed Bids - PIN# 8502008HL0006C - AMT: \$226,000.00 - $\operatorname{TO}:\operatorname{Mec}$ - Con Associates, Inc., 37-22 55th Street, Woodside,

#### **ECONOMIC DEVELOPMENT** CORPORATION

NY 11377. Project ID: HL82D026A.

CONTRACTS

SOLICITATIONS

Construction / Construction Services

CONSTRUCTION MANAGEMENT SERVICES STRAND THEATER - Request for Proposals - PIN# 29160002 -DUE 08-18-08 AT 4:00 P.M. – Companies who have been certified with the New York City Small Business Services as Minority and Women Owned Business Enterprises ("M/WBE") are strongly encouraged to apply. To find out more about M/WBE certification, please call 311 or go to www.nyc.gov/getcertified.

Respondents may submit questions and/or request clarifications from NYCEDC no later than 4:00 P.M. on Wednesday, July 30, 2008. Questions regarding the subject matter of this RFP should be directed to StrandCMRFP@nycedc.com. Answers to all questions will be posted by Friday, August 8, 2008 to www.nycedc.com/RFP.

Detailed submission guidelines and requirements are outlined in the RFP, available as of Monday, July 21, 2008. To download a copy of the solicitation documents, please visit www.nycedc.com/RFP. Please submit five (5) sets of your

Use the following address unless otherwise specified in notice, to secure, examine or submit bid/proposal documents, vendor pre-qualification and other forms; specifications/ blueprints; other information; and for opening and reading of

bids at date and time specified above.

Economic Development Corp., 110 William Street, 6th Floor,
New York, NY 10038. Maryann Catalano (212) 312-3969, StrandCMRFP@nycedc.com

**☞** jy21

 $Construction \ Related \ Services$ 

#### PROVISION OF ENGINEERING AND RELATED CONSULTING SERVICES SITE A FACILITY NYPD VEHICLE RELOCATION PROJECT – Request for Proposals – PIN# 34680001 – DUE 08-18-08 AT 11:00 A.M. Companies who have been certified with the New York City Small Business Services as Minority and Women Owned Business Enterprises ("M/WBE") are strongly encouraged to apply. To find out more about M/WBE certification, please

call 311 or go to www.nyc.gov/getcertified.

Respondents may submit questions and/or request clarifications from NYCEDC no later than 4;00 P.M. on Wednesday, July 30, 2008. Questions regarding the subject matter of this RFP should be directed to SiteARFP@nycedc.com. Answers to all questions will be posted by Friday, August 8, 2008 to www.nycedc.com/RFP. To download a copy of the solicitation documents, please visit www.nycedc.com/RFP. Please submit eight (8) sets of your

Use the following address unless otherwise specified in notice, to secure, examine or submit bid/proposal documents, vendor pre-qualification and other forms; specifications/ blueprints; other information; and for opening and reading of bids at date and time specified above.

Economic Development Corp., 110 William Street, 6th Floor, New York, NY 10038. Maryann Catalano (212) 312-3969, SiteARFP@nycedc.com

**☞** jy21

## **EMPLOYEES' RETIREMENT SYSTEM**

AWARDS

proposal.

Human/Client Service

SECURITY SERVICE – Renewal – PIN# 00907152008 – AMT: \$250,000.00 – TO: The Wackenhut Corporation, P.O. Box 277469, Atlanta, GA 30384-7469. Provide Security Guard Service using Award #19098.

## **ENVIRONMENTAL PROTECTION**

**ROBMN-09: ROBOTIC WATER QUALITY** 

SOLICITATIONS

Services (Other Than Human Services)

MONITORING NETWORK – Negotiated Acquisition – PIN# 82609ROBWQMN – DUE 07-31-08 AT 4:00 P.M. – DEP intends to develop a comprehensive network of automated water quality monitoring systems that will provide NYC DEP with near real time data that are needed to define optimal reservoir operating procedures in the presence of elevated turbidity. A secondary goal is to provide data to better calibrate and verity DEP's reservoir water quality models, and ot allow these models to be repidly set up and run. The proposed water quality monitoring network will consist of three stream monitoring stations and seven reservoir buoy monitoring stations. These will be strategically placed in the Catskill and Delaware Reservoir systems, and in Kensico Reservoir, so that turbidity increases resulting from storm events can be monitored as they occur, enter upstate reservoirs and are transported through the upstate and Kensico reservoirs. Special instrumentation near the Kensico aqueduct effluents will collect data at especially high frequency (5 min.) so that turbidity effect associated with events in the local watershed can also be detected in time to warn reservoir operators of impending problems.

There is a limited number of suppliers available and able to perform the work. In addition, there is a time sensitive situation where a supplier must be retained quickly, because met via competitive sealed proposal.

DEP will negotiate with all qualified suppliers that express interest. File attached to City Record Online details the required qualifications. Any firm which feels they meet these required qualifications may submit proof of such to the address above by the due date.

 $Use \ the \ following \ address \ unless \ otherwise \ specified \ in$ notice, to secure, examine or submit bid/proposal documents, vendor pre-qualification and other forms; specifications/ blueprints; other information; and for opening and reading of bids at date and time specified above.

 $Department \ of \ Environmental \ Protection, \ 59-17 \ Junction$ Blvd., 17th Floor, Flushing, NY 11373. Bid Room (718) 595-3265.

jv16-22

## BUREAU OF WATER SUPPLY

**■** SOLICITATIONS

Construction Related Services

STORMWATER REMEDIATION AT THE CROTON FALLS RESERVOIR, UPSTATE NEW YORK – Competitive Sealed Bids – PIN# 82608WS00042 – DUE 08-27-08 AT 11:30 A.M. – Contract CRO-490: Document Fee \$100.00. There will be a pre-bid conference on 8/06/08 at 465 Columbus Avenue, Valhalla, Conference Room, 2nd Floor at 10:00 A.M. Jeff Busse, Project Manager, (914) 742-2024. This contract is subject to Local Law 129 M/WBE Requirements. Vendor ID#: 53701. Use the following address unless otherwise specified in notice, to secure, examine or submit bid/proposal documents, vendor pre-qualification and other forms; specifications/ blueprints; other information; and for opening and reading of bids at date and time specified above.

Department of Environmental Protection, 59-17 Junction Boulevard, 17th Floor, Elmhurst, New York 11373. Greg Hall (718) 595-3236, ghall@dep.nyc.gov

**☞** jy21

#### FIRE

#### SOLICITATIONS

Goods

2008 POLARIS RANGER 6X6 700CC E71 ENGINE - Sole Source - Available only from a single source -PIN# 057090000611 - DUE 07-29-08 AT 3:00 P.M. - The Fire Department intends to enter into sole source negotiations with RKO Enterprises for the purchase of a 2008 Polaris Ranger, 6x6 700cc E71 Engine. This vehicle will be part of our Brush Fire Unit. It will assist in putting out fires, saving lives and rescuing people. Qualified vendors wishing to express interest in this procurement, must submit such expression in writing.

Use the following address unless otherwise specified in notice, to secure, examine or submit bid/proposal documents, vendor pre-qualification and other forms; specifications/ blueprints; other information; and for opening and reading of bids at date and time specified above.

Fire Department, 9 MetroTech Center, Rm. 5S-12K, Brooklyn, NY 11201. Aurea Otero (718) 999-1334, oteroal@fdny.nyc.gov

jy17-23

### **HEALTH AND HOSPITALS** CORPORATION

The New York City Health and Hospitals Corporation is regularly soliciting bids for supplies and equipment at its Central Purchasing Offices, 346 Broadway, New York City, Room 516, for its Hospitals and Diagnostic and Treatment Centers. All interested parties are welcome to review the bids that are posted in Room 516 weekdays between 9:00 a.m. and 4:30 p.m. For information regarding bids and the bidding process, please call (212) 442-3863.

j1-d31

## SOLICITATIONS

Goods

BM900 SLIT LAMP, INDIRECT OPHTHALMOSCOPE, SONOMED B5500 SERIES, TONOMETER AND CHART **PROJECTOR** – 1 CSB – BID# QHN 2009 1003 EHC -DUE 07-28-08 AT 2:00 P.M.

Use the following address unless otherwise specified in notice, to secure, examine or submit bid/proposal documents, vendor pre-qualification and other forms; specifications/ blueprints; other information; and for opening and reading of bids at date and time specified above.

Queens Health Network, Procurement Services and Contracts, 82-68 164th Street, "S" Building, 2nd Fl., Jamaica, NY 11432. Leo Morrone (718) 883-6000.

**☞** jy21

PREVENTIVE MAINTENANCE AND SERVICE CONTRACT FOR TWO MDA COAGULATION ANALYZERS BRAND SPECIFIC LABORATORY **EQUIPMENT** – CSB – PIN# 11109007 – DUE 07-25-08 AT 2:00 P.M. - Bid package can be obtained at 462 First Avenue,

Use the following address unless otherwise specified in notice, to secure, examine or submit bid/proposal documents, vendor pre-qualification and other forms; specifications/ blueprints; other information; and for opening and reading of bids at date and time specified above.

Bellevue Hospital Center, Purchasing Dept., Rm. 12E31, New York, NY 10016. Roberta Mazyck, Procurement Analyst, (212) 562-3928.

**☞** jy21

## **HEALTH AND MENTAL HYGIENE**

SOLICITATIONS

Rm. 12E31, New York, N.Y.

Services (Other Than Human Services)

UNIFORM LAND USE REVIEW PROCEDURE (ULURP) - Request for Proposals -

PIN# 09AX188900R0X00 - DUE 08-22-08 AT 2:00 P.M. -The Department is seeking an appropriately qualified vendor to prepare and file Uniform Land Use Reviews Procedure (ULURP) applications and perform City Environmental quality Reviews (CRQR) with Environmental Assessment Statements (EAS), Environmental Impact Statements (EIS), and Fair Share Criteria submissions for various locations in the City of New York. A pre-proposal conference will be held on August 6, 2008 at 9:00 A.M. at 125 Worth Street, 3rd Floor Conference Room, #330, New York, NY 10013, Any questions regarding this RFP should be directed to Betina Seifert, Contracting Officer or James Durrah, Assistance Commissioner at (212) 788-5293. E-mail or faxed proposals will not be accepted by the Agency.

Use the following address unless otherwise specified in notice, to secure, examine or submit bid/proposal documents, vendor pre-qualification and other forms; specifications/ blueprints; other information; and for opening and reading of bids at date and time specified above.

Health and Mental Hygiene, 125 Worth Street, Room 1012, New York, NY 10013. Betina Seifert (212) 788-4829,

bseifert@health.nyc.gov Bureau of Operation, 125 Worth Street, Room 908, CN-10. New York, NY 10013.

## AGENCY CHIEF CONTRACTING OFFICER

■ SOLICITATIONS

Human / Client Service

NEW YORK/NEW YORK III SUPPORTED HOUSING CONGREGATE - Competitive Sealed Proposals - Judgment required in evaluating proposals - PIN# 81608PO0763 DUE 02-13-09 AT 3:00 P.M. - The New York City Department of Health and Mental Hygiene (DOHMH) is issuing a RFP to establish 3,000 units of citywide supportive housing in newly constructed or rehabilitated single-site buildings for various homeless populations pursuant to the New York/New York III Supportive Housing agreement. The subject RFP will be open-ended and proposals will be accepted on an on-going basis. Beginning on February 16, 2007, RFPs may be picked up in person at the address below, between the hours of 10:00 A.M. and 4:00 P.M. on business days only. The RFP is also on line at: http://www.nyc.gov/html/doh/html/acco/acco-rfp-

nynycongregate-20070117-form.shtml A pre-proposal conference will be held on March 6, 2007 at 2:00 P.M. at 125 Worth Street, 2nd Floor Auditorium, New York, NY. Any questions regarding this RFP must be sent in writing in advance to Karen Mankin at the above address or fax to (212) 219-5890. All questions submitted will be answered at the Pre-Proposal conference. All proposals must be hand delivered at the Agency Chief Contracting Officer, Room 812, New York, NY 10013.

As a minimum qualification requirement for (1) the serious and persistent mentally ill populations, the proposer must be incorporated as a not-for-profit organizations, and (2) for the young adult populations, the proposer must document site control and identify the source of the capital funding and being used to construct or renovate the building.

Use the following address unless otherwise specified in notice, to secure, examine or submit bid/proposal documents, vendor pre-qualification and other forms; specifications/ blueprints; other information; and for opening and reading of bids at date and time specified above. Health and Mental Hygiene, 93 Worth Street, Room 812, New York, NY 10013. Karen Mankin (212) 219-5873, kmankin@health.nyc.gov

f16-jy30

#### **HOMELESS SERVICES**

#### OFFICE OF CONTRACTS AND PROCUREMENT

■ SOLICITATIONS

Human/Client Service

SAFE HAVEN OPEN-ENDED RFP – Competitive Sealed Proposals – Judgment required in evaluating proposals - PIN# 071-08S-04-1164 – DUE 08-27-10 – The Department of Homeless Services has issued an Open Ended Request for Proposals (PIN 071-08S-04-1164) as of August 27, 2007 seeking appropriately qualified vendors to develop and operate a stand-alone Safe Haven for chronic street homeless single adults and/or adult couples without minor children.

There is no due date for proposals under this RFP. Proposals will be reviewed by the Department as they are received and contracts will be awarded on an on-going basis until the Department's needs are met.

Use the following address unless otherwise specified in notice, to secure, examine or submit bid/proposal documents, vendor pre-qualification and other forms; specifications/ blueprints; other information; and for opening and reading of bids at date and time specified above.

Department of Homeless Services, 33 Beaver Street, 13th Floor, New York, NY 10004. Suellen Schulman  $(212)\ 361\text{-}8400,\ sschulma@dhs.nyc.gov$ 

a27-f12

#### CORRECTION: TRANSITIONAL RESIDENCES FOR HOMELESS/DROP-IN CENTERS - Competitive Sealed Proposals - Judgment required in evaluating proposals -PIN# 071-00S-003-262Z - DUE 01-02-09 AT 2:00 P.M. -CORRECTION: The Department of Homeless Services is soliciting proposals from organizations interested in developing and operating transitional residences for homeless adults and families including the Neighborhood Based Cluster Residence and drop-in centers for adults. This is an open-ended solicitation; there is no due date for

Request for proposals is also available on-line at www.nyc.gov/cityrecord

 $\it Use the following address unless otherwise specified in$ vendor pre-qualification and other forms; specifications/ blueprints; other information; and for opening and reading of bids at date and time specified above.

Department of Homeless Services, 33 Beaver Street, 13th Floor, New York, NY 10004. Marta Zmoira (212) 361-0888, mzoita@dhs.nyc.gov

f29-d31

## INFORMATION TECHNOLOGY AND **TELECOMMUNICATIONS**

SOLICITATIONS

Services (Other Than Human Services)

INTERNET ACCESS THROUGH SERVICE PROVIDERS – Negotiated Acquisition – PIN# 85809NA0002 – DUE 07-28-08 AT 3:00 P.M. – DoITT intends to enter into negotiations with US LEC Communications, Inc. DBA PAETEC Business Services to provide internet service connectivity to the City of New York. Any firm which believes it can provide the required service is invited to indicate via email to acco@doitt.nyc.gov by July 28th, 2008, 3:00 P.M.

The services cannot be timely procured through competitive sealed bidding or competitive sealed proposals.

Use the following address unless otherwise specified in notice, to secure, examine or submit bid/proposal documents, vendor pre-qualification and other forms; specifications/blueprints; other information; and for opening and reading of bids at date and time specified above.

Department of Information Technology and Telecommunications, 75 Park Place, 9th Floor, New York, NY 10007. Margaret Budzinska (212) 788-6510, acco@doitt.nyc.gov

jy18-24

#### JUVENILE JUSTICE

■ SOLICITATIONS

Human/Client Service

CORRECTION: PROVISION OF NON-SECURE **DETENTION CENTERS** - Negotiated Acquisition -Judgment required in evaluating proposals - PIN# 13007DJJ001 – DUE 11-14-08 AT 3:00 P.M. – CORRECTION: The NYC Department of Juvenile Justice (DJJ) is seeking one or more appropriately qualified vendors to provide non-secure detention services for youth. Services shall include, but not be limited to, custody, basic youth care, food, clothing, shelter, education, health care, recreation, court related services, social work and case management services, social skills instruction, group sessions and monitoring and supervision of these services. In addition, the contract will require that a defibrillator shall be located in each program facility and that all staff requiring CPR training shall be certified in use of said defibrillator.

Each program facility will provide at least 10 and no more than 12 beds in accordance with the applicable regulations promulgated by the New York State Office of Children and Family Services (NYS OCFS), 9 N.Y.C.R.R. Section 180 et seq. The Department is seeking to provide services at facilities that will be operational at any time from January 1, 2007 to December 31, 2010. A vendor may submit an offer for more than one Facility Option. Current Agency vendors operating non-secure group homes that have contracts expiring in calendar year 2006 are urged to respond to this solicitation.

All program facilities shall be appropriately equipped to provide services for male or female youth as required by the Department, and be located in one of the five boroughs. The term of the contracts awarded from this solicitation will be for three years and will include an additional three-year option to renew. The anticipated maximum average annual funding available for each contract will be \$1,067,000, excluding start-up costs. Proposed start-up costs will be considered in addition to the proposed annual line item budget. Greater consideration will be given to applicants offering more competitive prices.

If your organization is interested in being considered for award of the subject contract, please hand deliver a written expression of interest addressed to my attention at 110 William Street, 13th Floor, New York, NY 10038. The expression of interest should specifically address the following:

- 1. Indicate each program facility for which the vendor is submitting.
- 2. Describe each proposed facility, its location, and proposed date of operation.
- 3. Attach appropriate documentation demonstrating the current use of each proposed facility and the vendor's site control of the facility for a period of at least 3 years.
- 4. For each proposed facility,
- a) Indicate the number of beds to be provided and demonstrate that the facility has the capacity to provide the indicated number of beds.
- b) Demonstrate that the facility will be appropriately equipped to provide services for male or female youth.
- 5. Demonstrate the vendor's organizational capability to: a) Provide the indicated number of beds at each proposed facility. (If the vendor is a current provider, also demonstrate the capability to provide the indicated number of beds in addition to those already provided.)
- b) Ensure that each proposed facility will be fully operational by required date in accordance with the applicable regulations promulgated by the New York State Office of Children and Family Services (NYS OCFS), 9 N.Y.C.R.R. Section 180 et sea.
- 6. Demonstrate the quantity and quality of the vendor's successful relevant experience.
- 7. Attach for each proposed facility three-year annual line item operating budget. Include staffing details. Proposed start up costs should be included in addition to the proposed three-year annual line item operating budget.

All expressions of interest received in the manner set forth will be reviewed to determine if they are responsive to the material requirements of this solicitation. Expressions of interest determined to be non-responsive will not be further considered. Expressions of interest determined to be responsive will be considered in terms of the following

- Appropriateness of each proposed facility.
- Demonstrated site control of each proposed facility.
- Demonstrated level of organizational capability to provide the proposed number of beds and to ensure that each proposed facility if fully operational by the applicable requisite date.
- Demonstrated quantity and quality of successful relevant experience.
- Annual budget amount and cost effectiveness of the

The Department will enter into negotiations with the vendor(s) determined to be the best qualified at the time of evaluation, based on consideration of the above-cited factors. A contract will be awarded to the responsible vendor(s) whose offer(s) is/are determined to be the most advantageous to the City, taking into consideration the price and the other factors

set forth in this solicitation. In the case that a vendor is eligible for award of more than one program facility, the Department reserves the right, based upon the vendor's demonstrated organizational capability and the best interest of the City, respectively, to determine how many and for which program facility(ies) the vendor will be awarded a contract

Use the following address unless otherwise specified in notice, to secure, examine or submit bid/proposal documents, vendor pre-qualification and other forms; specifications/ blueprints; other information; and for opening and reading of bids at date and time specified above.

bids at date and time specified above.

Department of Juvenile Justice, 110 William Street, 20th
Floor, New York, NY 10038. Chuma Uwechia (212) 442-7716,
cuwechia@djj.nyc.gov

n20-13

#### LABOR RELATIONS

**SOLICITATIONS** 

Services (Other Than Human Services)

MASTER CUSTODY SERVICES – Competitive Sealed Proposals – Judgment required in evaluating proposals - PIN# 214080000373 – DUE 10-03-08 AT 4:30 P.M. – For the City of New York Deferred Compensation Plan. To obtain a copy of the RFP, please visit the Plan's website at: http://nyc.gov.html/olr/html/requests/rft.shtml

Use the following address unless otherwise specified in notice, to secure, examine or submit bid/proposal documents, vendor pre-qualification and other forms; specifications/ blueprints; other information; and for opening and reading of bids at date and time specified above.

Office of Labor Relations, 40 Rector Street, 3rd Floor,

New York, NY 10006. Georgette Gestely (212) 306-7376.

**☞** jy21

#### PARKS AND RECREATION

#### CONTRACT ADMINISTRATION

■ AWARDS

Construction / Construction Services

## RECONSTRUCTION OF A NATURAL

AMPHITHEATER NORTH OF CLAREMONT PARK – Competitive Sealed Bids – PIN# 8462008X010C04 – AMT: \$1,416,665.00 – TO: Padilla Construction Services, 299 Main St., Westbury, NY 11590. Between Crotona Avenue and Crotona Park East, The Bronx, known as Contract #X010-107M.

**☞** jy21

## REVENUE AND CONCESSIONS

SOLICITATIONS

Services (Other Than Human Services)

**OPERATION AND MAINTENANCE OF A NEWSSTAND** – Competitive Sealed Bids – PIN# X42-NS – DUE 08-04-08 AT 3:00 P.M. – Located at Rose Hill Park, Bronx.

• OPERATION AND MAINTENANCÉ OF A
NEWSSTAND - Competitive Sealed Bids - PIN# X25-NS DUE 08-04-08 AT 3:00 P.M. - Located at 177th Street and
Westchester Avenue, Hugh Grant Circle, Bronx.

Use the following address unless otherwise specified in notice, to secure, examine or submit bid/proposal documents, vendor pre-qualification and other forms; specifications/ blueprints; other information; and for opening and reading of bids at date and time specified above. Parks and Recreation, The Arsenal-Central Park, 830 Fifth

Avenue, Room 407, New York, NY 10021. Alexander Han (212) 360-1397, alexander.han@parks.nyc.gov

jy10-23

FOR THE OPERATION AND MANAGEMENT OF AN OUTDOOR HOLIDAY GIFT MARKET – Competitive Sealed Proposals – Judgment required in evaluating proposals – PIN# M10-CC-AS – DUE 08-01-08 AT 1:00 P.M. At Columbus Circle in Central Park, Manhattan.

To download the RFP, visit http://www.nyc.gov/parks.org/sub\_opportunities/business\_ops/index.php? view\_page equal to con\_listing and, after logging in, click on the "download" link that appears adjacent to the RFB's description.

For more information or to request to receive a copy of the RFP by mail, prospective proposers may contact the Revenue Division's Supervisor of Concession Development, Gabrielle Ohayon, at (212) 360-1397 or at gabrielle.ohayon@parks.nyc.gov

TELECOMMUNICATION DEVICE FOR THE DEAF (TDD) 212-504-4115.

Use the following address unless otherwise specified in notice, to secure, examine or submit bid/proposal documents, vendor pre-qualification and other forms; specifications/ blueprints; other information; and for opening and reading of bids at date and time specified above.

Parks and Recreation, The Arsenal-Central Park, 830 Fifth Avenue, Room 407, New York, NY 10065. Gabrielle Ohayon (212) 360-1397, gabrielle.ohayon@parks.nyc.gov

jy8-21

## SCHOOL CONSTRUCTION AUTHORITY

## CONTRACT ADMINISTRATION

SOLICITATIONS

Services

REPAIR/REPLACEMENT OF DOOR CLOSERS AND RELATED DOOR HARDWARE – Competitive Sealed Bids – PIN# SCA-0809P – DUE 08-05-08 AT 11:30 A.M.

Use the following address unless otherwise specified in notice, to secure, examine or submit bid/proposal documents, vendor pre-qualification and other forms; specifications/ blueprints; other information; and for opening and reading of bids at date and time specified above.

School Construction Authority, Plans Room Window, Room #1046, 30-30 Thomson Avenue, 1st Floor, Long Island City, New York 11101. K. Idlett (718) 472-8360, kidlett@nycsca.org

y21-25

## **AGENCY RULES**

#### FINANCE

■ NOTICE

# NOTICE OF OPPORTUNITY TO COMMENT ON PROPOSED AMENDMENT TO THE RULES RELATING TO PARKING VIOLATIONS

NOTICE IS HEREBY GIVEN PURSUANT TO THE AUTHORITY VESTED IN THE Commissioner of Finance by sections 389 (b) and 1043 of the New York City Charter, section 237 of the Vehicle and Traffic Law and section 19-203 of the Administrative Code of the City of New York, and in accordance with section 1043 of the New York City Charter, that the New York City Department of Finance proposes to adopt the following proposed amendment to the Rules Relating to Parking Violations which is necessary to carry out the powers and duties delegated to the Commissioner of Finance by sections 19-201 of et seq. of the Administrative Code of the City of New York. This rulemaking proposal was not included in the regulatory agenda of the Department of Finance for fiscal year 2009 because the need for the amendment was not anticipated as of the required date for publication of the agenda.

Written comments regarding the proposed rule amendment may be sent to the office of Dara Jaffe, Assistant Commissioner for Legal Affairs, One Centre Street, Room 500, New York, New York, 10007 on or before August 21, 2008. Comments may be submitted electronically to jaffeed@finance.nyc.gov. A hearing for public comment will be held on August 21, 2008 at 345 Adams Street, 3rd floor, Brooklyn, New York at 11:00 A.M. Persons seeking to testify are requested to notify Joan Best at (718) 403-3669 at least three business days prior to the date scheduled for the hearing. Persons who request that a sign language interpreter or other form of reasonable accommodation for a disability be provided at the hearing are asked to notify Joan Best at the foregoing number no later than two weeks prior to the hearing. Written comments and a summary of oral comments received at the hearing will be available for public review within a reasonable time after receipt at the office of Robert S. Dauman, Office of Legal Affairs, 345 Adams Street, 3rd floor, Brooklyn, New York 11201, between the hours of 9:00 A.M.and 5:00 P.M.

NOTE: New Matter is <u>underlined</u>; matter to be deleted is in [brackets]

Section 1. A new subdivision (n) is added to section 39-05 of Title 19 of the Rules of the City of New York to read as follows:

**§39-05 Amount of Fines**. Scheduled fines. Except as otherwise provided for the specific violations within the Restricted Area, the following schedule of fines shall apply to violations listed below:

## VIOLATION

(n) Obstructing traffic at an intersection in violation of 34 RCNY \$4-08(e)(12) \$115.00

## BASIS AND PURPOSE OF PROPOSED AMENDMENT

Chapter 241 of the Laws of 2008 added a new subdivision 2-a to section 236 of the Vehicle and Traffic Law to provide that in New York City, a violation of section 1175 of the Vehicle and Traffic Law is to be considered a parking violation. Section 1175 prohibits a driver from driving a vehicle into an intersection when traffic is stopped on the opposite side of the intersection and there is not adequate space on the opposite side of the intersection to accommodate the vehicle, unless the driver is making a turn.

This amendment to the Rules Relating to Parking Violations establishes a fine of \$115 for such a violation.

Martha E. Stark Commissioner of Finance

**j**y21

## TRANSPORTATION

NOTICE

Notice of Opportunity to Comment on Proposed

Amendments to the rules relating to General No Stopping

Tongs

NOTICE IS HEREBY GIVEN PURSUANT TO THE AUTHORITY VESTED IN THE Commissioner of the Department of Transportation by subdivision (a) of Section 2903 of the New York City Charter, and in accordance with the requirements of Section 1043 of the New York City Charter, that the Department of Transportation proposes to amend subdivision (e) of Section 4-08 of Chapter 4 of Title 34 of the Official Compilation of the Rules of the City of New York, the Traffic Rules by adding new paragraph (12). Matter underlined is new; matter in [brackets] is deleted. The rule

was not included in the agency's regulatory agenda as it was not anticipated at the time the agenda was published.

Written comments regarding the proposed rule may be sent to Michael Primeggia, Deputy Commissioner, Division of Traffic Operations, Department of Transportation, 28-11 Queens Plaza North, 8th floor, Long Island City, NY 11101 on or before August 13, 2008. A public hearing shall be held on August 20, 2008 at 40 Worth Street, Room 1015, New York, NY at 10:00 A.M. Persons seeking to testify are requested to notify Deputy Commissioner Primeggia at the address stated above by August 13, 2008. Persons who need a sign language interpreter or other accommodation for a disability at the hearing are asked to notify Deputy Commissioner Primeggia at the foregoing address by August 13, 2008. Persons interested in receiving comments may request them by writing to: Department of Transportation, Record Access Office, 40 Worth Street, New York, N.Y. 10013. Janette Sadik-Khan, Commissioner.

Subdivision (e) of section 4-08 of Title 34 of the Rules of the City of New York is amended to add a new Paragraph (12) to read as follows:

(12) Obstructing traffic at intersection. When vehicular traffic is stopped on the opposite side of an intersection, no person shall drive a vehicle into such intersection, except for the purpose of making a turn, unless there is sufficient unobstructed space beyond the opposite side of the intersection to accommodate the vehicle in the lane in which the vehicle is being driven, notwithstanding the indication of a traffic control signal which would otherwise permit the vehicle to proceed.

## STATEMENT OF BASIS AND PURPOSE OF PROPOSED RULE

The Commissioner of the Department of Transportation is authorized to promulgate rules regarding parking and traffic in the City pursuant to Section 2903 of the New York City Charter.

Subdivision (e) of section 4-08 is being amended to incorporate recent amendments to the New York State Vehicle & Traffic Law. The Governor of the State of New York recently signed legislation specifying that, in cities with a population of one million or more, blocking an intersection can be adjudicated as a parking violation. The Department is amending the Traffic Rules to implement this change, and to facilitate effective enforcement by the New York City Police Department.

**☞** jy2:

## SPECIAL MATERIALS

# LANDMARKS PRESERVATION COMMISSION

NOTICE

BINDING REPORT

ISSUE DATE: 07/10/08	DOCKET 09080		SRB #: SRB 09-1626
ADDRESS 851 GRAND CONCO	URSE	BOROUGH:	BLOCK/LOT:
Bronx County Courth INDIVIDUAL LANDM		BRONX	2468 / 1

To the Mayor, the Council, and the Assistant Commissioner, NYC Dept. of Design and Construction. This report is issued pursuant to Sections 3020 and 854 (h) of the New York City Charter and Section 25-318 of the Administrative Code of the City of New York, which require a report from the Landmarks Preservation Commission for certain plans for the construction, reconstruction, alteration, or demolition of any improvement or proposed improvement which is owned by the City or is to be constructed upon property owned by the City and is or is to be located on a landmark site or in a historic district or which contains an interior landmark.

The Landmarks Preservation Commission has reviewed a proposal for the removal and replacement of two oil storage tanks beneath the south terrace, including removal and reinstallation of granite paving and portions of a granite curb to accommodate excavation of an area 12' wide by 9' long and approximately 10' deep and shoring; demolition of a portion of the foundation wall; backfill of the excavated area after the storage tanks have been replaced; exterior work at the south façade, including the removal of exposed conduit and vent risers; patching damaged limestone with Jahn M70 Restoration Mortar as manufactured by Cathedral Stone Products; installation of two new 120' high vent risers and 160' of conduit for a new alarm system at the southeast corner; as shown in existing conditions photographs with changes drawn in; written specifications prepared by Thomas V. H. Larison; a letter dated June 24, 2008 from Thomas Agnew; and drawings labeled T-1, G-1, S-1 through S-3, C-1, C-2, M-1, M-2, E-1, and E-2; dated January 5, 2008; prepared by August Anthony Arrigo, P.E.; and submitted as components of the application.

In reviewing this proposal, the Commission noted that the designation report describes 851 Grand Concourse as an austere classical style courthouse designed by Max Hausle and Joseph H. Freedlander and built in 1931-35. The Commission further notes that the work at the fill containment box and bollard installation at the sidewalk will be located outside of the designated boundaries of the individual landmark and the Landmarks Preservation Commission has no jurisdiction over this portion of the property. With regard to this proposal, the Commission finds that the terrace will only be excavated during the course of work and will be restored to its original condition after the tanks have been installed; that the work will not result in damage to or loss of any sgnificant historic fabric; and that the terrace will retain its relationship to the rest of the plaza. With regard to the vert fisers and conduit, the Commission finds that the patching mortar will match the existing stone in terms of profile, color, and texture; that the existing vent risers and conduit are not significant historic fabric; and that the new vent risers and conduit will be discretely located at the corner of the building and will not draw undue attention to themselves. Based on these findings, the proposed work is determined to be appropriate to this Individual Landmark. The work, therefore, is approved.

Also, as the approved work consists of subsurface work, the applicant is required to strictly adhere to the Department of Buildings TPPN 10/88 governing in-ground construction adjacent to historic buildings. It is the applicant's obligation at the time of applying for their permit to inform the Department of Buildings that the TPPN anolies.

This report is issued on the basis of the building and site conditions described in the application and disclosed during the review process. By accepting this permit, the applicant agrees to notify the Commission if the actual building or site conditions vary or if original or historic building fabric is discovered. The Commission reserves the right to amend or revoke this permit, upon written notice to the applicant, in the event that the actual building or site conditions are materially different from those described in the application or disclosed during the review process.

All approved drawings are marked approved by the Commission with a perforated seal indicating the date of approval. The work is limited to what is contained in the perforated documents. Other work or amendments to this filing must be reviewed and approved separately. This report constitutes the permit; a community displayed at the site while work is in progress. Please direct inquiries to Blaire Walsh.

Robert B. Juny (BEW)

**j**y21

							VANCE	FREDERIC A	04841	\$10.2900	TERMINATED	YES	08/01/07
CHANGES	IN PERS	ONNE	et.				WALTER WEAVER	KATE PATRICK J	04294 10102	\$186.7590 \$9.8500	INCREASE APPOINTED	YES YES	06/08/08 05/27/08
	114 1 12100	,O14141	313				WEINSTEIN WHITE WILLIAMS	ROCHELLE TIFFANY CHARISSE D	04685 04800 10102	\$47.7500 \$37699.0000 \$9.8500	APPOINTED INCREASE RESIGNED	YES NO YES	06/09/08 06/15/08 04/06/08
			TY COLLEGE (KINGS				WROTEN YANG	LEKISHA T		\$9.8500 \$9.9600	RESIGNED APPOINTED	YES YES	05/25/08 06/03/08
NA ME		TITLE	·		DDOW	EEE DAME				TY COLLEGE (HOS			
NAME ARDITO	PATRICIA A		\$23945.0000	ACTION RESIGNED	PROV NO	EFF DATE 06/15/08			FOR PER	RIOD ENDING 06/27			
BRIGGS CASSAR		04626	\$39.9300 \$30.0300	APPOINTED APPOINTED	YES YES	01/02/08 05/17/08	NAME BROWN	AINSWORT H		<u>SALARY</u> \$9.8500	ACTION APPOINTED	<u>PROV</u> YES	<u>EFF DATE</u> 06/06/08
CATALDO CHARLES	ROBERT HERMAN P		\$38.0900 \$39.9300	APPOINTED APPOINTED	YES	01/02/08 01/02/08	CONCEPCION FRANKLIN	ROSANA 1 JACQUELI	04844	\$58.6800 \$27561.0000	APPOINTED INCREASE	YES NO	02/06/08 06/22/08
GARLAND HAJJ	LIBBY EDWARD A		\$39.9300 \$36.6100	APPOINTED APPOINTED	YES YES	06/12/08 06/07/08	HENDERSON LEU WAI SEE	FLOR M PETAL C	04294	\$119.7900 \$26.4100	APPOINTED APPOINTED	YES YES	05/25/08 06/02/08
HALL HOCHSTETTER	JORDAN T HELEN	10102	\$9.1600 \$9.2500	APPOINTED RESIGNED	YES YES	02/24/08 06/14/08	MITCHELL OMOIRAWUA	SHERESE A ETINOSA N	04861	\$133.1000 \$26856.0000	APPOINTED TERMINATED	YES YES	05/25/08 06/18/08
HYLAND KAJANKOVA	DEBORAH K MARIA	04689	\$69.1700 \$90.3723	APPOINTED APPOINTED	YES YES	05/12/08 05/11/08	RUSSELL VILLA	MARIELA Y JENNIFER F	04625	\$40.0000 \$58.6800	APPOINTED APPOINTED	YES YES	06/16/08 06/01/08
KNIGHT MANDEL	TASHIKA ROBERT S		\$7.1500 \$26830.0000	APPOINTED RESIGNED	YES NO	06/15/08 06/08/08	WALSTON	FRANK	04625	\$35.2100	APPOINTED	YES	05/04/08
MILLSAPS-MUHAMN NOSIKOVSKAYA	SONYA	04099 10101	\$50484.0000 \$7.1500	RESIGNED APPOINTED	YES YES	06/15/08 06/15/08				COLLEGE (LAGUAN CIOD ENDING 06/27	•		
RICE ROSE	STEVEN P JOSEPH A		\$30.0300 \$7.1500	APPOINTED APPOINTED	YES YES	05/10/08 06/15/08			TITLE				
RUTKOWSKI SACHS	SARA GERALD	04689 04689	\$35.2100 \$35.2100	APPOINTED APPOINTED	YES YES	02/26/08 09/19/07	NAME ALMEKKAWY	MOHAMED I		\$13.3800	ACTION APPOINTED	PROV YES	EFF DATE 03/11/08
TORELLI WILLIAMS	STEPHEN J NIELLAN N		\$23.1700 \$7.1500	APPOINTED APPOINTED	YES YES	06/12/08 06/15/08	BOLAJI CAU-MCPHEE	MORIAM T	04607	\$10.0000 \$66.5500	APPOINTED APPOINTED	YES	06/09/08 03/01/08
YOSHIOKA YOSHIOKA	SEI SEI	04075 04689	\$52301.0000 \$16.7060	RESIGNED RESIGNED	YES YES	06/15/08 06/14/08	COLE GAIARDI	SHARON K	04625	\$26830.0000 \$55.0000	RESIGNED APPOINTED	YES	06/08/08 06/17/08
YOUSSOUF	MICHAEL K		\$36.6100	APPOINTED	YES	09/19/07	HAFEEZ HAUGHNEY	IRAM BRIAN L		\$10.0000 \$42112.0000	APPOINTED RESIGNED	YES	03/19/08 06/01/08
			ITY COLLEGE (MANE RIOD ENDING 06/27				KIM MCKINNEY	JUNYOUNG ANDREW	04687 10102	\$39.9300 \$10.1600	APPOINTED APPOINTED	YES YES	04/28/08 03/10/08
NAME ADEDEJI	SAMUEL I	NUM	<u>SALARY</u> \$9.9600	ACTION APPOINTED	PROV YES	<u>EFF DATE</u> 02/27/08	PAYNTER PERALTA		04075 10102	\$84902.0000 \$10.0000	RESIGNED APPOINTED	YES YES	06/15/08 03/19/08
ANDERSON ANNAMUNTHODO	DOUGLAS K JOHN C	04605	\$166.7625 \$39.7920	INCREASE DECREASE	YES YES	05/25/08 06/08/08	PREZEAU QAZI	ERIC E	10102	\$44062.0000 \$12.0000	RESIGNED APPOINTED	YES YES	06/08/08 06/02/08
ANYANWU APFALTRER VALEI BADALAMENTI	JOSEPHIN C R FELIX J ANTHONY N	04607	\$122.0400 \$149.7375 \$102.6600	APPOINTED INCREASE DECREASE	YES YES YES	06/08/08 05/25/08 06/08/08	SANCHEZ WINSON YEPES	ARTURO I ALAN NATALIA	04008 04294 10102	\$61563.0000 \$58.1400 \$10.0000	RESIGNED APPOINTED APPOINTED	YES YES YES	06/11/08 09/07/07 05/28/08
BAKAYOKO BAKHSH	ANTHONY N ABDOULAY KHURRAM S	10102	\$102.6600 \$9.9600 \$29193.0000	APPOINTED APPOINTED	YES YES YES	06/03/08 06/03/08 06/15/08	ILPES	NATALIA		COLLEGE HIGH SCH		125	03/28/08
BARON BEKRALAS	VERNILLI T		\$9.8500 \$117.3600	APPOINTED APPOINTED	YES YES	06/01/08 06/08/08				RIOD ENDING 06/27			
BERAN BERKLEY	DALE A LAURENCE D	04294	\$10.9200 \$345.8500	APPOINTED INCREASE	YES YES	06/02/08 06/08/08	NAME FLAHERTY	ETHNA B	NUM 04802	<u>SALARY</u> \$32158.0000	ACTION RESIGNED	<u>PROV</u> NO	<u>EFF DATE</u> 06/29/07
BERKLEY BERNSTEIN BOWEN	ZACHARY M JEROME JOYCE	10102 04686 10102	\$9.9600 \$43.0600 \$9.8500	APPOINTED APPOINTED	YES YES YES	06/02/08 05/14/08			DEPARTMEI	T OF EDUCATION A	ADMIN		
BROWN BURNETT	LANCE B BENJAMIN A	10102	\$9.8500 \$9.9600 \$9.9600	APPOINTED APPOINTED APPOINTED	YES YES	06/01/08 06/03/08 06/03/08			FOR PER	RIOD ENDING 06/27	7/08		
CARROLL COAN	LLOYD S JAIME S	04605 10102	\$133.4100 \$10.9200	DECREASE APPOINTED	YES YES	05/25/08 05/27/08	NAME ADEOSO	AUSTIN A		\$53031.0000	ACTION RESIGNED	PROV YES	EFF DATE 06/12/08
COCHRAN CORE BIANCHI	DEIDRE ALBA SUS	10102 04607	\$9.8500 \$74.8688	TERMINATED APPOINTED	YES YES	03/10/07 05/25/08	ANDERSON ARENAS BLAUD	CHARLES C JON ERIK CELESTIN	10251 34190 06745	\$36444.0000 \$54898.0000 \$46512.0000	DECREASE INCREASE APPOINTED	YES YES YES	06/01/08 05/11/08 05/18/08
CRANDALL-JONES CRUZ CULKIN	JOYCE A LUIS A JOSEPHIN		\$9.8500 \$10.1700 \$43.0600	APPOINTED APPOINTED APPOINTED	YES YES YES	06/01/08 06/03/08 06/01/08	BOVELL BRESLIN	ALESHA TRACY A	56057	\$38484.0000 \$118000.0000	INCREASE APPOINTED	YES YES	06/01/08 06/03/08
DANIELS DE ANDA	MARK LAURA	10102 10102	\$9.8500 \$10.1700	TERMINATED APPOINTED	YES YES	12/09/06 06/02/08	CALABRESE CALLE	TIMOTHY P	10026 40510	\$80749.0000 \$40725.0000	APPOINTED APPOINTED	YES YES	05/18/08 06/08/08
DE MYERS DONINELLI	KHRYSTAL C CHRISTIA A	10102	\$9.8500 \$12.5000	TERMINATED APPOINTED	YES	09/22/07 05/30/08	CAPRIETTA CARDOZA	CAROL-AN ORLANDO	54503 56057	\$23717.0000 \$35000.0000	APPOINTED APPOINTED	YES YES YES	04/13/08 06/08/08
DRUMMOND EVERETT FELICIANO	JOHN ADR G CAROLYN A ORVIN L	10102	\$10.1700 \$9.8500 \$10.2900	APPOINTED APPOINTED TERMINATED	YES YES YES	06/03/08 06/01/08 02/01/07	CARECCIA CARLTON CASELLAS	DENNIS M VAN ANTHONY	91237 40526 34190	\$45773.0000 \$34390.0000 \$30.0500	APPOINTED RESIGNED APPOINTED	NO YES	05/27/08 06/01/08 05/20/08
FLORES GANDOLFO	ANTONIO RAYMOND	10102 10102	\$9.8500 \$12.2400	TERMINATED TERMINATED	YES YES	03/10/07 07/21/06	CEDENO CHARLES	VIANNETT A JASON	. 56056 56058	\$25288.0000 \$48375.0000	RESIGNED INCREASE	YES YES	05/23/08 05/18/08
GASTON GHOLSTON	JUNE L BARBARA A	10102	\$47.7500 \$9.8500	APPOINTED APPOINTED	YES	06/07/08 06/01/08	CLANTON COLON	CATHY JASMINE	54503 10252	\$25693.0000 \$28368.0000	APPOINTED APPOINTED	YES YES	03/23/08 06/08/08
GIAMMARELLA GREEN HANSEN	MICHAEL LAVERN J HARDAYE	04291 10102 04609	\$103.2188 \$9.8500 \$44.0100	DECREASE APPOINTED INCREASE	YES YES YES	05/25/08 06/01/08 05/25/08	COLON-GONZALEZ DAVIS DAVIS	JANICE CHRISTOP F DONNETT M		\$39000.0000 \$58142.0000 \$34275.0000	APPOINTED APPOINTED APPOINTED	YES NO YES	05/18/08 11/01/07 05/01/08
HERNANDEZ HOFFMAN	MANUEL MARK S	04292	\$275.2500 \$221.3440	INCREASE APPOINTED	YES YES	05/25/08 05/25/08 06/08/08	DEBOURGH FATHIMA	JUNE M YASMIN		\$42065.0000 \$28368.0000	APPOINTED APPOINTED	YES YES	05/27/08 06/08/08
HUNT JEFFRIES	JACQUELI DEXTER	10102 04686	\$9.8500 \$43.0600	APPOINTED APPOINTED	YES YES	06/01/08 06/03/08	FOSTER GATTUSO	DAWN GIACOMA R		\$53031.0000 \$65175.0000	RESIGNED APPOINTED	YES YES	06/12/08 06/01/08
JOHNSON JOHNSON	ANNIE M MICHELLE L		\$9.8500 \$9.7500 \$9.7500	APPOINTED TERMINATED	YES YES YES	06/01/08 06/24/06	HALL-LHOMME HENLEY HERNANDEZ	KEISHA BELINDA T JOANNA	10252 56057 10251	\$28368.0000 \$42550.0000 \$28368.0000	APPOINTED RESIGNED APPOINTED	YES YES YES	06/12/08 06/17/08 06/08/08
JOHNSON KAISAR KENNEDY	YEDIDAH REVITAL ANN MARI	04687 04294	\$39.9300 \$39.9300 \$132.6400	TERMINATED APPOINTED DECREASE	YES YES	08/19/06 01/29/04 06/08/08	HOROWITZ HUGHES	JULIE H TYRONE J	10245	\$149925.0000 \$72000.0000	RESIGNED RESIGNED	YES YES	07/09/06 07/09/06 06/01/08
KENNEDY KIRKLAND	ANN MARI MICHAEL	04294 04294	\$39.7920 \$142.8525	DECREASE INCREASE	YES YES	06/08/08 05/25/08	ISRAELI IVANOVA	CHAIM GALIA	92610 54503	\$270.0800 \$23717.0000	RETIRED APPOINTED	NO YES	02/20/08 04/01/08
KLIEN KOSKY	RAY CHARLES A		\$9.7500 \$447.2813	TERMINATED INCREASE	YES YES	10/01/05 05/25/08	JAFFE JOHN KAPLAN	DOUGLAS VICTOR SHERRY	10062 56058 56073	\$131470.0000 \$42065.0000 \$48352.0000	INCREASE APPOINTED RETIRED	YES YES YES	04/18/08 05/18/08 06/07/08
KRAUSS KURT LEON	DAVID A ONUR MICHEAL A	10102	\$299.4750 \$10.1700 \$11.3800	INCREASE APPOINTED TERMINATED	YES YES YES	05/25/08 06/02/08 03/30/08	KELLY KIM	OMAIRA LANE C	54503	\$23717.0000 \$23717.0000	APPOINTED APPOINTED	YES YES	05/25/08 05/27/08
LEUNG LEVINE	JOCK W	10102	\$10.1700 \$240.8438	APPOINTED APPOINTED	YES YES	06/02/08 05/25/08	KING LA ROCK	TONISHAN SCOTT	10252 13615	\$28368.0000 \$39320.0000	APPOINTED APPOINTED	YES YES	06/08/08 06/08/08
LEVINSON LI	KENNETH PENG	04605 10102	\$254.6880 \$9.9600	APPOINTED APPOINTED	YES YES	06/08/08 06/03/08	LIN LIRIANO MABRY	BI YADIRA KENYA A	54503 54503 . 56057	\$20623.0000 \$23641.0000 \$34261.0000	APPOINTED APPOINTED RESIGNED	YES YES YES	06/08/08 12/06/07 06/01/08
LYON MAHLER MARK	DOROTHY B MARGARET A NAKESIA K	10102	\$11.9800 \$9.8500 \$9.8500	APPOINTED APPOINTED RESIGNED	YES YES YES	05/27/08 06/01/08 05/31/08	MAKRIS MARINO	JOANN SALVATOR J	10062	\$104443.0000 \$25288.0000	DECEASED APPOINTED	YES YES	05/13/08 05/04/08
MARTE MARTINEZ	RICK J ROOSEVEL E	10102	\$9.7500 \$10.9200	TERMINATED APPOINTED	YES YES	05/20/06 06/02/08	MAYERS MCKELLY	BERNARD KYM R	13615 10251	\$39320.0000 \$32623.0000	APPOINTED APPOINTED	YES YES	06/08/08 06/08/08
MAXWELL MAYERS-ANSELM	RUDYARD V ROBIN D	10102	\$9.9600 \$16.0000	APPOINTED APPOINTED	YES	06/03/08 06/02/08	MCLEOD MOLINA	SHATON M	56057	\$31451.0000 \$39000.0000	RESIGNED APPOINTED	YES YES YES	06/01/08 05/18/08
MCNAIR MESSITT MILLER	DESEAN HOLLY A HARRY S		\$10.1700 \$166.3750 \$103.7550	APPOINTED APPOINTED DECREASE	YES YES YES	06/02/08 06/08/08 05/25/08	ODEN PASTERNACK PERSICHETTE	CANDACE MATTHEW LAURA	40526 10031 12629	\$29904.0000 \$65795.0000 \$65120.0000	APPOINTED RESIGNED APPOINTED	YES YES	06/08/08 05/27/08 06/03/08
MONAHAN MORGULIS	MICHAEL ALLA M	10102 04607	\$9.9600 \$99.8250	APPOINTED INCREASE	YES YES	06/02/08 05/25/08	RAFAILOVA RANUM	MARIYA JUSTIN M	40526 90622	\$29904.0000 \$41655.0000	APPOINTED RESIGNED	YES YES	06/08/08 06/03/08
MOSS MUNROSE	ESTHER DALON	10102 10101	\$9.8500 \$10.0000	TERMINATED APPOINTED	YES YES	07/13/07 06/09/08	REGESTER REYES REYNOSO	RHONDA KENNY SUSAN	60888 13620 56057	\$31451.0000 \$39808.0000 \$34275.0000	RESIGNED RESIGNED RESIGNED	YES YES YES	06/01/08 06/07/08 06/16/08
NEWBY NOBLE NOLASCO	DESIREE JUDITH JOSE D	10102 04294 10102	\$9.7500 \$66.0150 \$10.0000	TERMINATED INCREASE APPOINTED	YES YES YES	07/14/06 05/25/08 06/09/08	RIVERA ROMAN	MOISES ADA IRIS	56073 56073	\$48352.0000 \$48352.0000	DECEASED RETIRED	YES YES	05/29/08 05/29/08 06/01/08
O'MARA PAL	KERRI A ANINDITA	10102 10102	\$14.1400 \$10.9200	TERMINATED TERMINATED	YES YES	05/13/06 02/04/07	SACKO SALMOND	ABRAHAM MYRA	34183 60888	\$44781.0000 \$27349.0000	INCREASE RESIGNED	YES YES	05/18/08 06/01/08
PAPOUTSIS PAPOUTSIS	ALKIS ALKIS	04294 04688	\$149.2200 \$36.6100	INCREASE APPOINTED	YES YES	05/25/08 06/01/08	SAMUEL SCALA	ANU MARIANNE	06217 54483	\$60731.0000 \$49098.0000	APPOINTED RETIRED	YES NO	06/01/08 06/10/08
PASSANTINO PICO PLOTKIN	NANCY J CARLOS D RITA		\$41.5020 \$10.9200 \$35.2100	DECREASE APPOINTED APPOINTED	YES YES YES	06/08/08 06/02/08 06/01/08	SERRANO SIMON SINGH	ISABEL VICTOR A AMRIT	54503 54503 12627	\$23717.0000 \$27581.0000 \$78000.0000	APPOINTED APPOINTED APPOINTED	YES YES YES	03/09/08 01/04/08 06/01/08
POWELL PRICE	SUSANA	04605 04605	\$179.0775 \$254.6880	INCREASE INCREASE	YES YES	05/25/08 06/08/08	SKINNER SOSA	SABRINA RENE	10031 54503	\$99920.0000 \$23717.0000	INCREASE APPOINTED	YES YES	05/01/08 04/04/08
QIAN RAMOS	XIANG R MIGUEL A	04294	\$168.3450 \$103.7550	INCREASE INCREASE	YES YES	05/25/08 05/25/08	TACINA TRUDO	WENDY	10062 06217	\$96000.0000 \$57839.0000	APPOINTED INCREASE	YES	06/08/08 05/14/08
REYNAROWYCH RICOT	ZENON DOROTHY	04293 10102	\$143.9800 \$9.9600	INCREASE APPOINTED	YES YES	06/08/08 06/02/08	ULYSSE VELAZQUEZ VILLANUEVA	PHILLIPP CRYSTAL MAITE	56057 10252 10062	\$29804.0000 \$28368.0000 \$95677.0000	APPOINTED APPOINTED APPOINTED	YES YES YES	04/15/08 06/08/08 05/04/08
RIVERA ROGG ROLSTON	ANGIE E FAY CAITLIN A	10102 04605 04802	\$10.1700 \$124.1550 \$28434.0000	TERMINATED INCREASE INCREASE	YES YES NO	04/13/07 05/25/08 06/13/08	WARD WARTHEN	HELEN KUWANNA A	54483	\$49151.0000 \$38279.0000	RETIRED APPOINTED	NO YES	06/08/08 06/15/08
ROMERO ROSALES	RUTH C JORGE	10102 10102	\$9.8500 \$10.9200	TERMINATED APPOINTED	YES YES	05/16/08 06/02/08	WASSER WILLIAMS	ROSE MAR KISHA	54503 54503	\$23717.0000 \$23717.0000	APPOINTED APPOINTED	YES YES	04/09/08 06/08/08
ROSE RUSHAKOFF	LISA H SARAH B	04686 04688	\$43.0600 \$35.2100	APPOINTED APPOINTED	YES YES	06/01/08 06/11/08	YEBOAH	AUGUSTIN	50910	\$53031.0000	RESIGNED	YES	06/12/08
RYWKIN SACKEYFIO SANCHEZ	SHANTI SAMUEL DANAE	04607 04294 10102	\$311.4900 \$68.6475 \$10.1700	INCREASE INCREASE APPOINTED	YES YES YES	05/25/08 05/25/08 06/02/08				CCE OF PROBATION RIOD ENDING 06/27	7/08		
SANCHEZ SCHICK SCHOENBLUM	SUZANNE C JERROLD W	04686 04605	\$43.0600 \$47.7500	APPOINTED APPOINTED	YES YES	06/01/08 06/09/08	NAME		TITLE NUM	SALARY	ACTION	PROV	EFF DATE
SELIG SHOFFNER	RALPH GLORIA	04294 10102	\$183.5000 \$9.8500	APPOINTED APPOINTED	YES YES	06/08/08 06/01/08	ADAMS BEADLE	STEPHANI E DARCY	51801 51810	\$31934.0000 \$41180.0000	RESIGNED RESIGNED	YES YES	06/21/08 06/14/08
SIMMONS SIREGAR	DIANE NATALIE T		\$47.7500 \$10.9200 \$9.9600	APPOINTED APPOINTED	YES YES YES	06/03/08 06/02/08 06/03/08	EUSTACHE FARRELL	JERRY G	51801 10234	\$36724.0000 \$11.0000	APPOINTED RESIGNED	YES YES	06/15/08 06/06/08
SMITH SOTO STEIN	JULIAN JOSE CHRISTOP	10102 10102 04687	\$9.9600 \$9.9600 \$39.9300	APPOINTED APPOINTED APPOINTED	YES YES YES	06/03/08 06/03/08 06/01/08	GOYETTE HUNTER	ERIC C SHARITA D	51810	\$49414.0000 \$48687.0000	RESIGNED RESIGNED	NO NO	06/06/08 06/08/08
STROBEL SUNDERLAND	AMY E MATTHEW H	10102 10102	\$11.9800 \$9.9600	APPOINTED APPOINTED	YES YES	05/27/08 06/03/08	MANCUSO MANCUSO	THERESA M	12626	\$69807.0000 \$48227.0000	RETIRED RETIRED	YES NO	06/14/08 06/14/08
TAVAKOL TAYLOR	RAHMAT NICHOLAS R VALERIE	04293 10102 04293	\$161.9775 \$10.1700 \$74.8688	INCREASE APPOINTED	YES YES	05/25/08 06/02/08	MEDINA NATION	EMILENNY CATHLEEN	51801 51801	\$31934.0000 \$31934.0000	APPOINTED APPOINTED	YES YES	06/15/08 06/15/08
THIERS-THIAM THOMPSON ULLAH		10102 04841	\$74.8688 \$9.8500 \$10.2900	APPOINTED APPOINTED TERMINATED	YES YES YES	05/25/08 06/01/08 04/01/08	RIVERA WALDES	ESTEBAN D JOCELYN B		\$31934.0000 \$11.0000	RESIGNED APPOINTED	YES YES	06/20/08 06/06/08
VALKAINE	KRISZTIN	10102	\$10.9200	APPOINTED	YES	06/02/08							<b>☞</b> jy21

## READER'S GUIDE

The City Record (CR) is, published each business day and includes notices of proposed New York City procurement actions, contract awards, and other procurement-related information. Solicitation notices for most procurements valued at or above \$100,000 for information technology and for construction and construction related services, above \$50,000 for other services, and above \$25,000 for other goods are published for at least one day. Other types of procurements, such as sole source, require notice in the City Record for five consecutive days. Unless otherwise specified, the agencies and offices listed are open for business Mondays thru Fridays from 9:00 A.M. to 5:00 P.M. except legal holidays.

#### NOTICE TO ALL NEW YORK CITY CONTRACTORS

The New York State Constitution ensures that all laborers. workers or mechanics employed by a contractor or subcontractor doing public work are to be paid the same wage rate that prevails in the trade where the public work is being done. Additionally, New York State Labor Law §§ 220 and 230 provide that a contractor or subcontractor doing public work in construction or building service must pay its employees no less than the prevailing wage. Section 6-109 (the Living Wage Law) of the New York City Administrative Code also provides for a "living wage", as well as prevailing wage, to be paid to workers employed by City contractors in certain occupations. The Comptroller of the City of New York is mandated to enforce prevailing wage. Contact the NYC Comptrollers Office at www.comptroller.nyc.gov, click on Labor Law Schedules to view rates

New York City's "Burma Law" (Local Law No. 33 of 1997) No Longer to be Enforced. In light of the United States Supreme Court's decision in **Crosby v. National Foreign** Trade Council, 530 U.S. 363 (2000), the City has determined that New York City's Local Law No. 33 of 1997 (codified in Administrative Code Section 6-115 and Charter Section 1524), which restricts City business with banks and companies doing business in Burma, is unconstitutional. This is to advise, therefore, that the language relating to Burma contained in existing New York City contracts may

## CONSTRUCTION/CONSTRUCTION SERVICES OR CONSTRUCTION RELATED SERVICES

The City of New York is committed to achieving excellence in the design and construction of its capital program, and building on the tradition of innovation in architecture and engineering that has contributed to the City's prestige as a global destination.

## VENDOR ENROLLMENT APPLICATION

New York City procures approximately \$7 billion worth of goods, services, construction and construction-related services every year. The NYC Procurement Policy Board Rules require that agencies primarily solicit from established mailing lists called bidder/proposer lists. To register for these lists--free of charge-, prospective suppliers should fill out and submit the NYC-FMS Vendor Enrollment application.

- Online at NYC.gov/selltonyc
- To request a hardcopy application, call the Vendor Enrollment Center at (212) 857-1680.

## **Attention Existing Suppliers:**

Even if you already do business with NYC agencies, be sure to fill out an application. We are switching over to citywide, centralized Bidders Lists instead of the agency-specific lists previously used to issue notices about upcoming contract opportunities. To continue receiving notices of New York City contract opportunities, you must fill out and submit a NYC-FMS Vendor Enrollment application.

If you are uncertain whether you have already submitted an application, call us at (212) 857-1680.

## SELLING TO GOVERNMENT TRAINING WORKSHOP

New and experienced vendors are encouraged to register for a free training course on how to do business with New York City. "Selling to Government" workshops are conducted by the Department of Small Business Services, 110 William Street, New York, NY 10038. Morning and afternoon sessions are convened on the first Tuesday of each month. For more information, and to register, call (212) 618-8845.

## PRE-QUALIFIED LIST

New York City procurement policy permits agencies to develop and solicit from pre-qualified lists of vendors, under prescribed circumstance. When it is decided by an agency to develop a pre-qualified list, criteria for pre-qualification must be clearly explained in the solicitation and notice of the opportunity to pre-qualify for that solicitation must be published in at least five issues of the CR.

Information and qualification questionnaires for inclusion on such list may be obtained directly from the Agency Chief Contracting Officer at each agency, (see Vendor Information Manual). A completed qualification Questionnaire may be submitted to the Chief Contracting Officer at any time, unless otherwise indicated and action (approval or denial) shall be taken by the agency within 90 days from the date of submission. Any denial or revocation of pre-qualified status can be appealed to the Office of Administrative Trials and Hearings, (OATH), Section 3-11 of the Procurement Policy Board Rules describes the criteria for the general use of prequalified lists.

#### NON-MAYORAL ENTITIES

The following agencies are not subject to Procurement Policy Board rules and do not follow all of the above procedures: City University, Department of Education, Metropolitan Transportation Authority, Health & Hospitals Corporation, Housing Authority. Suppliers interested in applying for inclusion on bidders list should contact these entities directly (see Vendor Information Manual) at the addresses given.

#### PUBLIC ACCESS CENTER

The Public Access Center is available to suppliers and the public as a central source for supplier-related information through on-line computer access. The Center is located at 253 Broadway, 9th floor, in lower Manhattan, and is open Monday through Friday from 10:00 A.M to 3:00 P.M. For information, contact the Mayor's Office of Contract Services at (212) 788-0010.

#### ATTENTION: NEW YORK CITY MINORITY AND WOMEN OWNED BUSINESS ENTERPRISES

Join the growing number of Minority and Women Owned Business Enterprises (M/WBEs) that are competing for New York City's business. In order to become certified for the program, your company must substantiate that it: (1) is at least fifty-one percent (51%) owned, operated and controlled by a minority or woman and (2) is either located in New York City or has a significant tie to New York City's business community. To obtain a copy of the certification application and to learn more about the program, contact the New York City Department of Small Business Services, 110 William Street, 2nd Floor, New York, New York 10038 (212) 513-6311.

## PROMPT PAYMENT

It is the policy of the City of New York to pay its bills promptly. The Procurement Policy Board Rules generally require that the City pay its bills within 30 days after the receipt of a proper invoice. The City now pays interest on all late invoices. The grace period that formerly existed was eliminated on July 1, 2000. However, there are certain types of payments that are not eligible for interest. These are listed in Section 4-06 of the Procurement Policy Board Rules. The Comptroller and OMB determine the interest rate on late payments twice a year, in January and in July.

### PROCUREMENT POLICY BOARD RULES

AB ...... Acceptable Brands List

The Rules may also be accessed on the City Website, http://NYC.GOV.Selltonyc

## COMMON ABBREVIATIONS USED IN THE CR

The CR contains many abbreviations. Listed below are simple explanations of some of the most common ones appearing in the CR:

*
ACAccelerated Procurement
AMTAmount of Contract
BLBidders List
CSBCompetitive Sealed Bidding
(including multi-step)
CB/PQCB from Pre-qualified Vendor List
CPCompetitive Sealed Proposal
(including multi-step)
CP/PQCP from Pre-qualified Vendor List
CRThe City Record newspaper
DADate bid/proposal documents available
DUEBid/Proposal due date; bid opening date
EMEmergency Procurement
IGIntergovernmental Purchasing
LBELocally Based Business Enterprise
M/WBEMinority/Women's Business Enterprise
NANegotiated Acquisition
NOTICE Data Intent to Nagotiata Notice was publish

NOTICE....Date Intent to Negotiate Notice was published .Award to Other Than Lowest Responsible & Responsive Bidder/Proposer

PIN.....Procurement Identification Number PPB.....Procurement Policy Board PQ.....Pre-qualified Vendors List

RS.....Source required by state/federal law or grant SCE.....Service Contract Short-Term Extension

DP.....Demonstration Project SS.....Sole Source Procurement

ST/FED.....Subject to State &/or Federal requirements

## KEY TO METHODS OF SOURCE SELECTION

The Procurement Policy Board (PPB) of the City of New York has by rule defined the appropriate methods of source selection for City procurement and reasons justifying their use. The CR procurement notices of many agencies include an abbreviated reference to the source selection method utilized. The following is a list of those methods and the abbreviations used:

## CSB.....Competitive Sealed Bidding

(including multi-step)

 $Special\ Case\ Solicitations/Summary\ of\ Circumstances:$ 

## CP ......Competitive Sealed Proposal (including multi-step)

CP/1 .....Specifications not sufficiently definite  ${
m CP/2}$  ......Judgement required in best interest of City CP/3 .....Testing required to evaluate CB/PQ/4 ....

## CP/PQ/4 ....CB or CP from Pre-qualified Vendor List/

Advance qualification screening needed DP.....Demonstration Project

SS.....Sole Source Procurement/only one source RS.....Procurement from a Required Source/ST/FED NA.....Negotiated Acquisition

For ongoing construction project only: NA/8.....Compelling programmatic needs

NA/9.....New contractor needed for changed/additional

NA/10......Change in scope, essential to solicit one or limited number of contractors

NA/11......Immediate successor contractor required due to termination/default

For Legal services only:

NA/12.....Specialized legal devices needed; CP not advantageous

WA .....Solicitation Based on Waiver/Summary of Circumstances (Client Services/BSB or CP

WA1 ......Prevent loss of sudden outside funding

WA2 ......Existing contractor unavailable/immediate need WA3 ......Unsuccessful efforts to contract/need continues

IG .....Intergovernmental Purchasing (award only)

IG/F....Federal

IG/S.....State IG/O .....Other

EM .....Emergency Procurement (award only) An unforeseen danger to:

EM/A....Life

EM/B.....Safety

EM/C.....Property

EM/D.....A necessary service

AC ......Accelerated Procurement/markets with significant short-term price fluctuations

SCE.....Service Contract Extension/insufficient time; necessary service; fair price

Award to Other Than Lowest Responsible & Responsive Bidder or Proposer/Reason (award only)

OLB/a.....anti-apartheid preference

OLB/b.....local vendor preference

OLB/c....recycled preference OLB/d.....other: (specify)

#### HOW TO READ CR PROCUREMENT NOTICES

Procurement Notices in the CR are arranged by alphabetically listed Agencies, and within Agency, by Division if any. The notices for each Agency (or Division) are further divided into three subsections: Solicitations, Awards; and Lists & Miscellaneous notices. Each of these subsections separately lists notices pertaining to Goods, Services, or Construction.

Notices of Public Hearings on Contract Awards appear at the end of the Procurement Section. At the end of each Agency (or Division) listing is a paragraph giving the specific address to contact to secure, examine and/or to submit bid or proposal documents, forms, plans, specifications, and other information, as well as where bids will be publicly opened and read. This address should be used for the purpose specified UNLESS a different one is given in the individual notice. In that event, the directions in the individual notice should be followed. The following is a SAMPLE notice and an explanation of the notice format used by the CR.

## SAMPLE NOTICE:

## **POLICE**

## DEPARTMENT OF YOUTH SERVICES

SOLICITATIONS

Services (Other Than Human Services)

BUS SERVICES FOR CITY YOUTH PROGRAM - Competitive Sealed Bids- PIN# 056020000293 - DUE 04-21-03 AT 11:00 A.M.

Use the following address unless otherwise specified in notice, to secure, examine or submit bid/proposal documents, vendor pre-qualification and other forms; specifications/blueprints; other information; and for opening and reading of bids at date and time specified above NYPD, Contract Administration Unit, 51 Chambers Street, Room 310, New

York, NY 10007. Manuel Cruz (646) 610-5225.

**☞** m27-30

## ITEM

DEPARTMENT OF YOUTH SERVICES ■ SOLICITATIONS

POLICE DEPARTMENT

Services (Other Than Human Services

BUS SERVICES FOR CITY YOUTH PROGRAM PIN # 056020000293 DUE 04-21-03 AT 11:00 am

Use the following address unless otherwise specified in notice, to secure, examinesubmit bid/proposal documents; etc.

## EXPLANATION

Name of contracting division

Type of Procurement action

Category of procurement

Short Title

Method of source selection Procurement identification number Bid submission due 4-21-03 by 11:00 am; bid opening date/time is the same Paragraph at the end of Agency

Division listing giving contact information, or submit bid/information or and Agency Contact address

NYPD, Contract Administration Unit 51 Chambers Street, Room 310 New York, NY 10007. Manuel Cruz (646) 610-5225.

Indicates New Ad

Date that notice appears in City Record

## NUMBERED NOTES

m27-30

Numbered Notes are Footnotes. If a Numbered Note is referenced in a notice, the note so referenced must be read as part of the notice. 1. All bid deposits must be by company certified check or money order made payable to Agency or Company.