
THE CITY RECOR

OFFICIAL JOURNAL.

VOL. XIII.

NEW YORK, WEDNESDAY, MAY 27, 1885.

NUMBER 3,652.



DEPARTMENT OF TAXES AND ASSESSMENTS.

Report for the Quarter ending March 31, 1885.

Department of Taxes and Assessments—Commissioners' Office, Staats Zeitung Building, Tryon Row, New York, April 10, 1885.

To the Honorable WILLIAM R. GRACE, Mayor of the City of New York :

SIR-By direction of the Commissioners of Taxes and Assessments, I transmit herewith their report of the operations and actions of this Department for the quarter ending March 31, 1885. Respectfully,

FLOYD T. SMITH, Secretary.

COMMISSIONERS' OFFICE.

DEPARTMENT OF TAXES AND ASSESSMENTS, (

To the Honorable WILLIAM R. GRACE, Mayor, etc.:

SIR-In accordance with the requirements of section 49 of the New York City Consolidation Act of 1882, this report of the operations and action of the Department of Taxes and Assessments for the quarter ending March 31, 1885, is respectfully submitted. The Books of Annual Record of Assessed Valuations of Real and Personal Property for 1885 were duly completed and opened for inspection and correction, as required by law, on the second Monday (12th) of January. Notice of the opening of such books was published in several of the daily newspapers and in the CITY RECORD previous to the 12th of January, and has since that time been published continuously in the CITY RECORD.

The following statement shows the assessed valuation for the years 1884 and 1885, of the taxable The following statement shows the assessed valuation for the years 1884 and 1885, of the taxable real estate of this city by wards, the increase or decrease in each ward and the net aggregate increase of the assessed value of the taxable real estate of this city for the current year. The valuations appearing in such statement for 1885 are subject to correction by the Commissioners upon applica-tions which have been made since the Books of Annual Record have been open and that may be made before the first of May— the time during which such books are required to be kept open for inspection and correction and during which applicatious for correction of assessed valuations may be made, being limited by law from the second Monday of January till the thirtieth day of April in each vera year :

Comparative Statement of Assessed Valuation of Taxable Real Estate as shown by the Books of Annual Record for 1885, and the Receiver's Books for 1884.

WARD.	Assessed Valuation, 1884.	Assessed Valuation, 1885.	INCREASE.	Decrease.
First	\$66,372,300 30.530,821	\$83,236,537 34,305,716	\$16,864,237 3,774,895	
Third	35,088,881	34,305,710	3,031,110	
Fourth	12,302,006	13,618,893	1,316,887	
Fifth	43,630,618	46,094,366	2,463,748	
Sixth	22,661,088	24.107.841	1,536,753	
Seventh	16,346,192	16,662,859	316,667	
Eighth	38,020,698	38,590,609	569,911	
Ninth	28,793,814	29,023,271	229,457	
Penth	17,167,934	17,432,085	264,151	
Eleventh	16,501,143	16,585,020	83,877	
Twelfth	115,182,425	122,203,690	7,021,265	
Thirteenth	10,025,615	10,197,545	171,930	
Fourteenth	23,964,792	24,340,715	375,923	
Fifteenth	55,064,158	55,345,816	281,658	
SixteenthSeventeenth	36,226,918	37,061,514	834,596	\$128,51
Eighteenth	33,720,442 75,445,363	33,591,931 77,8c0,128	2,354,765	\$120,51
Nineteenth	192,795,948	198,611,368	5,815,420	
Fwentieth	44,269,772	45,103,945	834,173	
I'wenty-first	88,196,998	88,581,811	384,813	
Twenty-second	01,032,606	94,557,276	3,524,670	
Twenty-third	15,632,255	18,609,109	2,975,854	
Twenty-fourth	9,888,810	10,280,840	392,030	
Total	\$1,119,761,597	\$1,175,052,885	\$55,419,799	\$128,51

Net Increase......\$55,291,288

As the assessed valuations of the personal property of individuals and corporations are also subject to correction upon applications that have been and may be made during the time allowed by law, it is impossible at this time to state with any degree of certainty, what the assessed value of the taxable property of the city will be for this year. The number of applications for reduction of assessed valuations of real and personal property received during the quarter for which this report is made is as follows: 467 for reduction of the assessed value of real estate, 342 for reduction of assessed valuations of shareholders of banks, 5,759 for reduction of assessments of personal property of individuals and 734 statements of corporations. A statement of the assessed value of the real estate in this city exempt by law from taxation, as requested in your communication of January 29, 1885, is herewith submitted and made a part of this report : report :

Statement of Real Estate Exempt from Taxation in the First Ward of the City of New York, as appears by the Books of Annual Record of Assessed Valuations of Real Estate for the Year 1885.

	DESCRI	PTION OF PROP	ERTY.		No.		*		
NAME OF OWNER OR OCCUPANT.	Size of Lot.	Size of Building.	Superficial Feet in Lot.	FOR WHAT PURPOSE USED.	BLOCK]	WARD NO.	STREET OR AVENUE.	Assessed Value,	REASON FOR EXEMPTION.
New York City N. Y. City Mission and Tract Soc.	47 X 101 23.2 X 75.11	Cov'd, 3 story. 22 x 63, 5 "	4,747 1,758	Grammar School No. 29 Methodist Mission		517, 518 620A	97 and 99 Greenwich street 135 Greenwich street	\$70,000 25,000	City property. Revised Stat., pt. 1, chap. 13, title 1, sec. 4, subdivs 3 and 4, and chap. 410, Laws of 1882, sec. 827.
St. Peter's Church	23 X 35 22.3 X 34.1		810 758	St. Peter's Church School		615 614	Church street	} 175,000	Revised Stat., pt. 1, chap. 13, title 1, sec. 4, subdivs. 3 and 4, and chap. 410, Laws of 1882, sec. 827.
"	36 x 42	Cov'd, 5 story.	1,512			613	")	(3 and 4, and chap. 410, Laws of 1002, sec. 027.
New York City	24 x 35.8	Covered	856 680	Grammar School No. 29		527 526	72 New Church street	25,000	City property.
rinity Church property	23.9 X 28.8 301.5 X 258.7		101,213	Church		555	Broadway and Church street	1	
" "	25.3 X 60		1,515	Chapel and School		539	Church street		
	0.10 X 53	Gore	44	" ······		541	Thames street		f Revised Stat., pt. 1, chap. 13, title 1, sec. 4, subdiv.
	17 X 54 18.3 X 54.3	17 X 49 18.3 X 49	918	·····		542 543	"		1 3 and 4, and chap. 410, Laws of 1882, sec. 827.
	22.11X 54.3	22.11X 30	990 1.184			545			
" "	17.2 X 54.3	17.2 X 50	931			545	"	J	
J. S. Government	14.3 × 74.9	14.3 x 62, 4 st'y	1,064	U. S. Coast Survey		1246	23 Pine street	40,000	Revised Stat., pt. 1, chap. 13, title 1, sec. 4, subdiv. :
"	204.11 X 140.8	Covered	31,512	U.S. Custom House		1551	Wall street	1,800,000	** **
"	199 X 171.9 75 X 121	· · · · · ·	9,075	U. S. Assay Office		1222	32 Wall street	700,000	
"		**	20,145	U. S. Sub-Treasury		1221	Wall street	1,000,000	
ew York City	25.1 X 50.6	**	1,266	Fire Department		566	100 Cedar street	30,000	City property.
"	28 x 61	"	1,708			868, 869	8 Stone street		
		19.1 x 73, 5 st'y.	1,585	Public School No. 15 New Police Station		1835	68 Pearl street Old Slip		
"	29.10 X 160		4,774	New Fonce Station		23121/2	Old Suptration of the supervision of the supervisio	100,000	
iers & Bulkheads, North River.				Company of the second s			1 C		
ew York City				Bulkhead and part Battery					
		I Cumplicat		Sea-wall		2322, 2323	At Battery, West street side	800,000	
"	30 x 452	Iron Steamboat Co.'s building.	13,560	New Pier No. 1		T		300,000	
"	282 X 250	Solid filling	13,500	Bulkhead		2324		220,000	и
44	19.3 X 301		5,795	North 1/2 Pier		12	At Albany street	22,000	**
"	71			Bulkhead		2336	South of Cedar street		
"	60 x 567		34,020	Pier Bulkhead		13	At Liberty street		
	81 15.3 x 520.6		7,937	South 1/2 Pier.		2337 14	At Liberty street		
"	15.3 1 520.0		/195/	South 1/2 Pier Part of Battery Sea-wall		2321	Battery		"
iers & Bulkheads, East River.		1		The second s					14
Contraction of the second se	.6	- marken sound		Pier	less and	I	Battery and East river	1	
ew York City	36 x 262		9,432	Bulkhead		2320	" "	225,000	
"			7,095	South 1/2 Pier		2	Foot of Battery pl. and East river		"
"	20.7 X 474		9,756	Pier		4	At Broad street	\$ 61.000	- 14
"· ·····	99.8			Bulkhead		2315		1 01,000	
"	40 x 485		19,400	Pier Bulkhead		5		174,000	**
"	38.8 x 482		18,677	Pier		2314	At Coenties Slip	1	
"				Bulkhead		2313	"	} 150,000	
"	40 x 696		27,840	Pier		7 .		} 130,000	"
" ······	65			Bulkhead		2312		1 million and	
a			14,531	Pier Bulkhead		2308	At Old Slip	25,000	
			8,325	Pier		12	**	40,000	
"	17.6			"		15	At Wall street	25,000	
"				"		18	At Maiden Lane, north side	181,000	u
				Bulkhead		2308	Foot of Whitehall street		
"				и и		2319 2318	root of whitehall street	42,000	ü
"			914,760	Battery Park				9,000,000	**
			About	and the second second second second	1.22.20	A A A A A A A A A A A A A A A A A A A			
"			20,000	Bowling Green			Foot of Broadway	300,000	
			1,281,173					\$20,471,500	

WILLIAM R. ROBERTS, Deputy Tax Commissioner.

THE CITY RECORD.

MAY 27, 1885.

Statement of Real Estate Exempt from Taxation in the Second Ward of the City of New York, as appears by the Books of Annual Record of Assessed Valuations of Real Estate for the Year 1885.

	DESCRI	PTION OF PROP	PERTY.		No.				
NAME OF OWNER OR OCCUPANT.	Size of Lot.	Size of Building.	Superficial Feet in Lot.	FOR WHAT PURPOSE USED.	BLOCK NO.	WARD NO.	STREET OR AVENUE.	Assessed Value.	REASON FOR EXEMPTION.
Methodist Church Roosevelt Hospital New York City	$\begin{array}{cccccccccccccccccccccccccccccccccccc$	Covered	1,200 1,584 1,325 2,044 4,583 35,728 7,125 10,048 7,125 10,048 7,437 7,437 7,275	Church. Benefit of Hospital Fire Department Station-house Primary School No. 34 Fulton Market South ½ Pier Bulkhead South ½ Pier Bulkhead South ½ Pier North ½ Pier Bulkhead North ½ Pier Bulkhead Fulton Ferry Pier Bulkhead		159 1100 1108 16 875 1139 1200 22 1207 23 1207 23 24 1205 25 25 21 1208	44 and 46 John street	\$40,000 20,000 25,000 20,000 20,000 20,000 24,000 31,000 58,000 45,000 45,000 25,000 100,000 26,000 100,000 36,000 \$0,	Revised Statutes, 7 ed., pt. 1, chap. 13, sec. 4, sut div. 3, and chap. 410, Laws of 1882, sec. 827. Chapter 279, Laws of 1859. " City property. " " " " " " " " " " " " " "

WILLIAM R. ROBERTS, Deputy Tax Commissioner.

Statement of Real Estate Exempt from Taxation in the Third Ward of the City of New York, as appears by the Books of Annual Record of Assessed Valuations of Real Estate for the Year 1885.

	DESCRI	PTION OF PROP	ERTY.		c No			Assessed	
NAME OF OWNER OR OCCUPANT.	Size of Lot.	Size of Building.	Superficial Feet in Lot.	FOR WHAT PURPOSE USED.	BLOCH	WARD No.	STREET OR AVENUE.	VALUE.	REASON FOR EXEMPTION.
St. Pauil's Episcopal Church	37.4 x 30 36 x 30 101.5 x 127.3 24.9 x 101 33.4 x 75 23.10 x 75 22.8 x 118.5 182.6 x 330 50.5 x 599 111 52 x 760 200 38.4 x 379 200 38.4 x 379 200 25 x 450 68 x 650	75 x 125 } Covered "	62,934 2,200 12,905 2,500 1,786 2,683 53,746 30,199 39,520 39,520 14,523 11,250 44,200 29,250	Church		26 26A, 26B { 824 825 94I 550 1152, 1153 307 { 18 1203 20 1204 21 1205 22 29 1213 30 1214	Broadway, bet. Vesey and Ful- ton streets. Church street, between Vesey and Fulton streets. 16 Barclay street. 16 " 19 Fulton street. 10 Chambers street. 10 October Street. 10 October Street. 11 October Street. 12 October Street. 13 October Street. 14 October Street. 15 October Street. 16 October Street. 17 October Street. 18 October Street. 19 October Street. 10 October Street. 10 October Street. 11 October Street. 12 October Street. 13 October Street. 14 October Street. 15 October Street. 16 October Street. 17 October Street. 18 October Street. 19 October Street. 10 October Street. 10 October Street. 10 October Street. 11 October Street. 12 October Street. 13 October Street. 14 October Street. 14 October Street. 15 October Street. 16 October Str	1	{Revised Stnt., pt. 1. chap. 13, sec. 4, subdiv. 3, and chap. 410, Laws of 1882, sec. 827. {Revised Stat., pt. 1. chap. 13, sec. 4, subdiv. 3, and chap. 410, Laws of 1882, sec. 827. Revised Stat., pt. 1. chap. 13, sec. 4, subdiv. 3, and chap. 410, Laws of 1882, sec. 827. Revised Stat., pt. 1. chap. 13, sec. 4, subdiv. 3, and chap. 410, Laws of 1882, sec. 827. City property. """"""""""""""""""""""""""""""""""""
			310,201					\$3,579,000	

WILLIAM R. ROBERTS, Deputy Tax Commissioner.

Statement of Real Estate Exempt from Taxation in the Fourth Ward of the City of New York, as appears by the Books of Annual Record of Assessed Valuations of Real Estate for the Year 1885.

	DESCRI	PTION OF PROP	ERTY.		No			Assessed	
NAME OF OWNER OR OCCUPANT.	Size of Lot.	Size of Building.	Superficial Feet in Lot.	FOR WHAT PURPOSE Used.	BLOCK	WARD NO.	STREET OR AVENUE.	VALUE.	REASON FOR EXEMPTION.
Roosevelt Hospital			1,112	Benefit of Hospital		437	Bet. James and N. Chambers sts.	1	
4	22 x 30 irreg.		747 660 308			438 439 440 A		\$20,000	Chap. 279, Laws of 1859.
St. James' R. C. Church			7,500	Church		{ 1001, 1002, } 1003, 1004 }	35 to 41 New Bowery	60,000	Revised Stat., pt. 1, chap. 13, sec. 4, subdiv. 3, and chap. 410, Laws of 1832, sec. 827.
	100 X 100	75 X 100	10,000	"		930, 931	James street, bet. New Bowery and Madison street	70,000	Revised Stat., pt. 1, chap. 13, sec. 4, subdiv. 3, and chap. 410, Laws of 1882, sec. 827.
Roosevelt Hospital Madison Street Church		Covered	3,000 4,485	Benefit of Hospital Church		436, 980, 981, 982 35 ⁶	87 to 91 James street 46, 48 and 50 Catharine street	20,000 50,000	Chap. 270, Laws of 1859. Revised Stat., pt. 1, chap. 13, sec. 4, subdiv. 3, and chap. 410, Laws of 1882, sec. 827.
New York City Baptist Church		70 x 126	4,851 12,602	Station-house		421, 422 836, 837	9 and 11 Oak street Oliver street, between East Broadway and Henry street .	40,000	City property. Revised Stat., pt. 1 chap. 13, sec. 4, subdiv. 3, and chap. 410, Laws of 1882, sec. 827.
New York City Episcopal Church Mission	25 X Q1.I	25 X 50 25 X 53	7,079	Primary School No. 14 Public Worship		881, 882, 883 1184	69 Oliver street.	60,000	City property. Laws of 1882, chap. 410, sec. 827.
Roosevelt Hospital		17.7 X 33	839 731	Benefit of Hospital		1192 1193	318 "	35,000	Chap. 279, Laws of 1859.
	43 X 51	21.7 x 33.6 Covered	777 2,193	a		1194 1404, 1405	314 " 21 and 23 Peck Slip	25,000	н
Howard Mission	104 X 135	25 X 42 45 X 100	14,040	Mission		1023	22 to 32 Roosevelt street	65,000	Revised Stat., pt. 1, chap. 13, sec. 4, subdiv. 3, and chap, 410, Laws of 1882, sec. 827.
New York City	75.3 X 97	Covered 75 x 94	4,708 7,300	Primary School No. 12 Grammar School No. 1		264, 265, 266	83 to 87 Roosevelt street 28 to 32 Vandewater street	50,000 50,000	City property.
Children's Aid Society of N. Y ewish Cemetery	25 X 73	30 x 56 25 x 65	1,930 1,825 4,312	Mission Cemetery		135 586 010	261 William street 316 Water street New Bowery, between James and	10,000	Chap. 410, Laws of 1882, sec. 824, subdiv. 12.
St. James' R. C. Church	23.8 x 34	Covered	804	St. James' Home		1043	Oliver streets 76 Roosevelt street	20,000	Revised Stat., pt. 1, chap. 18, title 4, art. 1, sec. 10 Revised Stat., pt. 1, chap. 13, sec. 4, subdiv. 4.
New York City	24 x 65.9	24 X 51	1,578	Fire Department		1043 ¹ /2 1267	5 Duane street	5,000	City property.
t. James' R. C. Church	24.11 × 132.6	125 X 02	3,301	St. James' Home		929	26 James street	12,000	Revised Stat., pt. 1, chap. 13, sec. 4, subdiv. 4.
Vewsboys' Lodging-house	21 x 73.8 109.7 x 65 irreg.	21 X 43	1,547 7,122	Lodging-house	::::	906 152, 154, 1266	21 Oliver street Bounded by Duane, William and New Chambers streets	6,000	" "
New York and Brooklyn Bridge .			abt195,073	Bridge, etc. (see schedule)			New Chambers streets	40,000 2,500,000	Laws of 1868, chap. 468, sec. 2. Special act of Legislature vests title of property i cities of New York and Brooklyn (see opinion a Corporation Counsel to this Department, Novem ber, 1883.
New York City				South ½ Pier Pier		26 31	At Peck Slip, north side At James Slip, south side	16,000	City property.
** ************	15 x 260		3,900	South 1/2 Pier		32	At James Slip, north side	22,000	"
				North ½ Pier		33	At Oliver street	22,000	"
				Bulkhead Pier		1424	Bet. Oliver and Catharine sts At Catharine street, south side	47,000	"
				Bulkhead		1425		40,000	**
40 	261		{	Pier Bulkhead		30 1421	Bet. Roosevelt and James streets.	109,000	

			\$337,049		-		\$3,627,000	
¢.	•••••	261	 {	Pier Bulkhead	 30	Bet. Roosevelt and James streets.	109,000	
		135	 	Bulkhead	1425		40,000	
4		30.6 x 350	 10,675	Pier	34	At Catharine street, south side	45,000	
5		116	 	Bulkhead	1424	Bet. Oliver and Catharine sts	47,000	
		16.9 x 253	 4.237	North 1/2 Pier		At Oliver street	22,000	

SCHEDULE OF PIECES OF PROPERTY TAKEN BY BROOKLYN BRIDGE.

				and a second	
Brooklyn Bridge property	20.11 X 75.6	 	 743, 743 2	South street	
" "	20.IIX 75.8	 	 744		
" "	20.9 X 75.11	 	 745	"	
" "	20.11 X 75.11	 	 746	"	
" "	17.10X 71	 	 747, 747 12, 748	"	
" "	33.6 x 63.10	 	 600	Front street	
** **	37.6 x 65.3	 	 601	"	
** **	20.7 x 72.6	 	 601 1/2, 602	44	
** **	25 x 72.6	 	603, 603 1/2	"	
	32 x Gore	 	715, 716	"	
** ** ******	23 x 67.11	 	714	"	
41 11	21.5 x 68	 	713		
	22 x 68	 	712		
	25.2 x 68.2	 	710%, 711, 711%	"	
44 44	18.2 x 64.7			Water street	
* *	18.1 x 60.7	 	573		
	-60	 	574		
" "		 	 5/5	"	
" "	3/	 ***************************************	570		
	25 X 103.2	 	 57072, 57?		

THE CITY RECORD.

DESCRIPTION OF PROPERTY. No. NAME OF OWNER OR OCCUPANT. FOR WHAT PURPOSE USED. ASSESSED VALUE. WARD NO. STREET OR AVENUE. BLOCK REASON FOR EXEMPTION. Superficial Feet in Lot Size of Building. Size of Lot.

 ty
 34.11 x 8.0.6 59.7 x 80.4 23.5 x 72.7 24.5 x 72.2 24.5 x 72.2 24.5 x 74.3 22 x 51.9 22 x 49.4 22 x 40.4 24.10x 74 25 x 79.9 25.1 x 92.2 23.8 x 105.3 25 x 60 25 x 11.3 25 x 60 25 x 11.3 25 x 109 25 x 11.3 20 x 175 21.7 x 84 21.3 x 96 21.9 x 86.5 21.10 x 41.2 22.0 x 24.9 20.4 x 42.4 19 x 00.6 21 x 74. 21 x 74. 21 x 74. 21 x 86.5 21.10 x 41.2 22.10 x 42.2 22.4 x 76.6 22.4 x 76.6 22.4 x 76.6 22.5 x 109 22.4 x 105.3 21 x 74.0 21 x 10.3 2.6 x 105 22.4 x 105.3 2.6 x 112 20.0 x 497 2.5 x 57. 2.6 x 112 2.0 x 497 2.5 x 50 2.5 x 57. 2.6 x 112 2.0 x 57.2 2.0 x 57.4 2.0 x 57.6 2.1 x 10.107 2.2 x 12.6 x 100.2 2.2 x 12.6 x 100. Brooklyn Bridge property 664¹/₂, 664 663 662¹/₂, 662 661 Water street.....

 Pier

 Bulkhead

 ** Dover street..... 1349 1350 1351 1352 555 555 557 558 559 13, 112 558 13, 112 15, 16 14 14 15, 17 1346 11346 113200 Cherry street..... ******************* Frankfort street New Bowery. ++ -...... 1209 1209½, 316 1210, 315 1211, 1212 1213 1214, 1214½ 314 313 312 ******* Frankfort street..... ****** Vandewater street..... 29 1420 ************* Rose street..... ******* 179 188 170 169 166, 168 William street..... 166, 168 165, 165½, 167 1300 1299 1295 1293, 1293½ 1293, 1293½ 1291, 1291½ 1317, 1318, 1310 1290½, 1297 1297½, 1298 1294½, 1291½ 1294½, 1295½ 181 182 182 182 185 180 180 180 335 Frankfort street..... Rose street. ** **** 180B 111, 112, 113 165 1284A 1285A 1287A 1287A 1288A ** ** ****

WILLIAM R. ROBERTS, Deputy Tax Commissioner.

Statement of Real Estate Exempt from Taxation in the Fifth Ward of the City of New York, as appears by the Books of Annual Record of Assessed Valuations of Real Estate for the Year 1885.

	DESCR	IPTION OF PROP	ERTY.		No.				
NAME OF OWNER OR OCCUPANT	Size of Lot,	Size of Building.	Superficial Feet in Lot.	FOR WHAT PURPOSE USED.	BLOCK 1	WARD NO.	STREET OR AVENUE.	Assessed VALUE.	REASON FOR EXEMPTION.
Baptist Church	. 61 x 85	Covered	5,185	Church		5271/2	63 Varick street	\$50,000	Revised Stat., pt. 1, chap. 13, sec. 4, subdiv. 3, and
St. John's Episcopal Church	. 175 X 175	73 x 75 Covered	30,625	"		5461/2	50 "		chap. 410, Laws of 1882, sec. 827. (Revised Stat., pt. 1, chap. 13, sec. 4, subdiv. 3, and
		Covered	1,777			547	50 "	250,000) chap. 410, Laws of 1882, sec. 827.
New York City	25 x 68	"	1,700	Grammar School No. 44		583	116 West Broadway	15,000	City property.
	74.8 x 84	"	6,272			1379	North Moore street	75,000	u .
"	44 X 106		4,664	Primary School No. 11		1761, 1762	31 and 33 Vestry street	50,000	"
"	27.10 X 91	\$ 49.10 x 60	\$ 2,532	Fire Department		1369	Leonard street	60.000	
"	22.1 X 91	\$ 49.10 x 00	2,009	······		1370	"	бо,000	
"	24.9 X 87.11		2,174	"		1087	173 Franklin street	15,000	
"		18 X 34	1,400	"		1456	7 North Moore street	10,000	
"	140.6 x Irg.		13,909	Public Park or Square		1946	Hoboken, West and Canal streets	20,000	
"	64 x 545		34,880	Pier		31	At Duane and Reade streets	30,000	"
"				Bulkhead		1952	At Duane street	6,000	
"	60 X 261		15,660	Pier		32	Between Duane and Jay streets.	14,000	"
"				Bulkhead		1953	At Jay street	2,500	"
"			34,020	South 1/2 Pier		33	"	35,000	•
"	18 x 504		9,072	North 1/2 Pier		34	At Harrison street	30,000	
"	35 x 576		20,160	"		35	At Franklin street	30,000	a.
	47 X 545		25,615	"		36	At North Moore street	30,000	
"			24,395	"		37	At Beach street	35,000	"
"	38 x 220		8,360	"		38	At Hubert street	15,000	
"	184			Bulkhead		1958	Between Beach and Hubert sts	6,500	
"	165			"		1959	At Hubert street	4,000	
	60			"		1961	At Laight street	10,000	
"	. 80			"		1962	At and north of Laight street	5,000	
"	59 x 560		33.040	Pier		39	At Vestry street	25,000	
"	100			Bulkhead		1968	At Hoboken street		
"	36 x 360		12,960	Pier		42	"	30,000	
"				Bulkhead		1965	At Watts street	4,000	
	60 x 590		35,400	Pier		40	"	25,000	"
"				Bulkhead		1966	**	3,500	"
"		Covered	1,737	Chambers Street Hospital	12666				ture ture
		and an and a state of the		Ambulance Stable		830	og Duane street	16,000	11
"	112 X 253		******	Bulkhead		1969	Between Hoboken and Canal sts.	20,000	"
N. Y. City Mission of M. E. C	24.9 x 87	24 X 42	2,072	Mission		1316	176 Franklin street	5,000	Revised Stat., pt. 1, chap. 13, sec. 4, subdiv. 3, and
									chap. 410, Laws of 1882, sec. 827.
New York City	88			Bulkhead		19561/2	Between Franklin and North		
	1000	1			1000	10 1-	Moore streets	7,000	City property.
"	107			"		1956	Between Franklin and North Moore streets	7,000	
			329,618		-			\$940,500	

1167

WILLIAM R. ROBERTS, Deputy Tax Commissioner.

THE CITY RECORD.

MAY 27, 1885.

Statement of Real Estate Exempt from Taxation in the Sixth Ward of the City of New York, as appears by the Books of Annual Record of Assessed Valuations of Real Estate for the Year 1885.

	DESCRI	PTION OF PROP	ERTY.		No.	and the states			
NAME OF OWNER OR OCCUPANT.	Size of Lot.	Size of Building.	Superficial Feet in Lot.	FOR WHAT PURPOSE USED.	BLOCK	WARD NO.	STREET OR AVENUE.	Assessed Value.	REASON FOR EXEMPTION.
New York City	25 x 45.9	24.9 x 36.6	1,143	Public School		704 105	66 Elm street	1:	
"		Covered	4,783			100	70 "	\$ 60,000	City property.
"		*	2,375 45,000	Hall of Justice		107 124	72 Block bounded by Centre, Elm, Franklin and Leonard streets.	500,000	Revised Stat., pt. 1, chap. 13, title 1, sec. 4, subdiv. 3
State of New York	84.6 x 131.3	"	11,090	Old State Arsenal, Harlem Railroad Co		838	83 Elm street, corner White	90,000	
New York Dispensary Church of Transfiguration and (90.10 X 54.10 80 X 80.4	00 x 45 Covered	4,980	Dispensary Church		839	135 Centre street Corner Mott and Park streets	50,000	Revised Stat., pt. 1, chap. 13, title 1, sec. 4, subdiv. 3
School	20.0 x 8c	** •••••	7,174 1,846	Church School		402	29 Mott street	30,000) and chap. 410, Laws of 1882, sec. 827.
New York City			2,350 2,350	Primary School No. 8		438 437	64 "	40,000	City property.
"		50 x 80	1,782	Police Station		484 485	19 Elizabeth street	40,000	"
Roosevelt Hospital Five Points Mission House	25 X 113 75 X 148	25 X 93 45 X 48	2,825	Mission, etc Five Points Mission Society		517 558	36 Bowery 61½ Park street	35,000	Chap. 279, Laws of 1859. {Revised Stat., pt. 1, chap. 13, sec. 4, subdiv. 3. and
New York City	23.7 x 60.6 24.6 x 87.6	Covered 24 x 46	1,412 2,143	Grammar School No. 23		557 588	63 Park street 32 City Hall place	5,000	chap. 410, Laws of 1882, sec. 827. City property.
	24.6 x 87.6	Covered	2,143	"		590 591	36 " 38 "	35,000	"
"	25 X 92	Covered	2,300	Primary School No. 2 Fire Department		775	for Bayard street	20,000	**
Children's Aid Society	22 X 75.6)	(Newsboys' Aid		932	156 ")	
"	20 X 75.6 19 X 75	Covered	4,605	"		931 9301/2	150 "	50,000	Chap. 410, Laws of 1882, sec. 824.
House of Industry	22 X 108 53 X 61		2,376	House of Industry		987 088	145 Worth street	20,000	Revised Stat., pt. 1, chap. 13, title 1, sec. 4, subdiv. 4
St. Matthew's R. C. Church	100 X 120 7	Covered	12,058 6,250	"		989, 994 1136	149 to 157 " 27 Duane street	75,000 70,000	Revised Stat., pt. 1, chap. 13, title 1, sec. 4, subdiv. 3
New York City			1,145	Store-house, Health Dep't Leased		1108	128 Worth street 8 to 14 Chambers street	15,000	and chap. 410, Laws of 1882, sec. 827. City property.
J. S. Government		· · · · · · ·	3,000	U. S. Post Office			Junction Park Row, Broadway and City Hall Park		Douterd Chat at a share of a
City Hall Park and buildings	520 x 651	•••••	338,520	New Co. Court-house, No. 32 Chambers st., Engine-house,			and City Hall Fark	9,000,000	Revised Stat., pt. 1, chap. 13, sec. 4, subdiv. 2.
				Register's Office, City Hall.		•••••	•••••••••••••••••••••••••••••••••••••••	22,000,000	City property.
			603,892					\$32,320,000	

WILLIAM R. ROBERTS, Deputy Tax Commissioner.

Statement of Real Estate Exempt from Taxation in the Seventh Ward of the City of New York, as appears by the Books of Annual Record of Assessed Valuations of Real Estate for the Year 1885.

	DESCR	IPTION OF PROP	PERTY.		No.			Acomore	
NAME OF OWNER OR OCCUPANT.	Size of Lot.	Size of Building,	Superficial Feet in Lot.	FOR WHAT PURPOSE USED.	BLOCK 1	WARD NO.	STREET OR AVENUE.	Assessed Value.	REASON FOR EXEMPTION.
New York Fire Department Sisters of Charity		25 x 75 Covered	1,875 1,945	Engine-house Sisters of Charity		354 428, 429	55 East Broadway 229 and 231 East Broadway	\$15,0°0 24,000	City property. Revised Stat., 7 ed., 1882, pt. 1, chap. 13, title 1, sub div. 3, and chap. 410, Laws of 1882, sec. 827.
Children's Aid Society	23 x 82.6	1	1,981	Charitable		453	285 East Broadway	1	arr. 3, and chap. 410, Laws of 1002, sec. 027.
"	23 x 82.6	Partly	1,981	**		454	287 "		Chap. 410, Laws of 1882, sec. 824.
	25.7 x 82	[Covered.]	2,097.10				271 Henry street		omp. 4.0, 2200 01 1002, 500.024.
New York Fire Department		24.2 X 40 ex	2,123.5	Engine-house		495	273 " ······		City property.
St. Theresa R. C. Church	100 X 100	Covered		Church		499 2568	143 "		Revised Stat., 7 ed., 1882, pt. 1, chap. 13, title 1, sul
St. Theresa R.C. School	25.6 x 90	25.6 x 49 es		R. C. School		557	139 "	15,000	Revised Stat., 7 ed., 1882, pt. 1, chap. 13, title 1, sul
Reformed Dutch Church	26,6 x 100	Covered		Church			137 "	15,000	1 div. 3, and chap. 410, Laws of 1882, sec. 827.
Reformed Dutch Church	25 X 100		2,500	Church		2398A	61 " ·····	13,000	div a and chap use Laws of 1922 and Set
"	89.3 X 100	67 x 80	8,925	"		2398	Cor. of Henry and Market sts	75,000	Revised Stat., 7 ed., 1882, pt. 1, chao. 13, title 1, sub div. 3, and chap. 410, Laws of 1882, sec. 827.
Hebrew Synagogue		53 X 100	5,341 ex				36 and 38 Henry street	35,000	 div. 3, and chap. 410, Laws of 1882, sec. 827. Revised Stat., 7 ed., 1882, pt. 1, chap. 13, title 1, subj div. 3, and chap. 410, Laws of 1882, sec. 827. Revised Stat., 7 ed., 1882, pt. 1, chap. 13, title 1, subj div. 3, and chap. 410, Laws of 1882, sec. 827. Revised Stat., 7 ed., 1882, pt. 1, chap. 13, title 1, subj div. 3, and chap. 410, Laws of 1883, sec. 827. Revised Stat., 7 ed., 1882, pt. 1, chap. 13, title 1, subj div. 3, and chap. 410, Laws of 1883, sec. 827.
Public School	75 X 100	Covered	7,500	School			116 Henry street	100,000	City property. Chap. 410, Laws 1882, sec. 827.
Grammar School	95.3 A 99.3			School		716	377 Madison street	100,000	City property.
Seventh Ward Police Station	50 X 100	50 x 75	5,000	Police Station		803, 804	245 and 247 Madison street	50,000	and hoters.
Roman Catholic Institute	03 X 100	(57 × 74)	9,300	School			268 to 264 "	50,000	(Revised Stat., 7 ed., 1882, pt. 1, chap. 13, title 1, su
Evangelical Lutheran Church		136 x 20 J 25 x 45.6	2,341	Church			56 Monroe street	15,000	div. 3, and chap. 410, Laws of 1882, sec. 827. Revised Stat., 7 ed., 1882, pt. 1, chap. 13, title 1, sub div. 3, and chap. 410, Laws of 1882, sec. 827.
Public School	25 X 145	1	3,624	School		1194	68 "	1	
** ***************	25 X 149	50 X 125	3.746	"		1195	70 "	3 50,000	City property.
***************	25 X 100.6	Covered				1263	196 "	1	
"				" " Calland' Hama		1264 1265	196 " ······		
Sailors' Home	20.0 X 171	1	6 7.004	Sailors' Home		1531	188 Cherry street	1	
	30 x 176	50.5 X 100 ex	5,280	"		1532	190 "		Revised Stat., pt. 1, chap. 13, title 1, sec. 4, subdiv.
U. S. Government	50 5 X 120	50.5 X 120	6,050	Sailors' Exchange		{ 1901, 1600, } 1902, 1601 }	187 to 189 Cherry street	100,000	
Church and Mission	27 x 82.6	27 x 46	2,227	Church		2490	34 Pike street	8,000	Revised Stat., 7 ed., 1882, pt. 1, chap. 13, title 1, sul div. 3, and chap. 410, Laws of 1882, sec. 827.
St. Theresa Academy	27 X 90	20 X 52	2,430	School		2566	8 Rutgers street	1	Kevised Stat., 7 ed., 1882, pt. 1, chap. 13, title 1, sul
Partia Charla	27 X 127	20 X 52	3,429			2567	10 "	35,000	div. 3, and chap. 410, Laws of 1882, sec. 827
Baptist Church	24.7 × 57	Covered		Church		2706	Madison and Gouverneur sts	1	(Revised Stat., 7 ed., 1882, pt. 1, chap. 13, title 1, sul
"	24.5 × 50 24.6 × 58		1,416 1,410	44 16		2707 2708	" " "	25,000	Revised Stat., 7 ed., 1882, pt. 1, chap. 13, title 1, sub div. 3, and chap. 410, Laws of 1882, sec. 827.
All Souls' Church	26 x 96	** *****	2,496	"		2769	20 Scammel street	30,000	Revised Stat., 7 ed., 1882, pt. 1, chap. 13, title 1, sub
Olive Baptist Church	75 x 56	56 x 75	4,200	"		2656, 2657, 2658	Southwest corner of Montgom- ery and Madison streets	} 30,000	div. 3, and chap. 410, Laws of 1882, sec. 827. {Revised Stat., 7 ed., 1882, pt. 1, chap. 13, title 1, sub div. 3, and chap. 410, Laws of 1882, sec. 827.
New York City	24 X 232		5,568	Pier		35	East river	10,000	City property.
	45 31 × 338.9		15,583	"		36		20,000	
	40 X 300		12,000	"		37 38		16,000	**
<i>b</i>				······································			****************	17,000	
				"		40 41	" ······	18,000	
***			14.756			41 42		3,000	**
** ************	43 x 352		15,100	**		43	"	18,000	**
41	40 x 354			"·····································		44 46	*****************	17,000	
				"		46		16,000	**
			7.176	**		40	"	7,000	41
				"		511/2	"	5,000	**
	40.6 x 200		8,100	"		52		5,000	<i>n</i>
	39.6 x 207			"		53	"	5,000	
	30.6 x 216			"		54		4,500	
4 4	58 X 213			Bulkhead.		2029		5,000	"

" " " " " " " " " " " " " " " " " " "	 100 90 80 55 80				2924 2921 2912 2911 2909 2907 2907		8,000 7,000 6,000 4,500 6,000 10,500	" " " " " " " " " " " " " " " " " " "
"	 A Contractor and a	 	"	1.2259203	2900	Foot of Grand street, East river.	4,000 25,000 \$1,480,500	

DENIS F. BURKE, Deputy Tax Commissioner.

Statement of Real Estate Exempt from Taxation in the Eighth Ward of the City of New York, as appears by the Books of Annual Record of Assessed Valuations of Real Estate for the Year 1885.

NAME OF OWNER OR OCCUPANT.		1		No.		No. No.		ASSESSED		
	ze of Lot.	Size of Building.	Superficial Feet in Lot.	For What Purpose Used.	BLOCK	WARD NO.	STREET OR AVENUE.	VALUE.	REASON FOR EXEMPTION.	
Fire Department	.7 X 100	50 x 80 39.7 x 78 Covered	5,000 3,958 1,093	Headquarters Church and School		388, 389 80434 850	155 and 157 Mercer street 9 Greene street 236 South Fifth avenue	35,000		
" 23 " 23 " 23 " 23 " 23 " 23	3 x 75 3 x 75 3 x 75 3 x 75 3 x 75	· ·····	1,725 1,725 1,725 1,725 1,725 1,725 2,473	· · · · · · · · · · · · · · · · · · ·		851 852 853 854 854 854	234 " · · · · · · · · · · · · · · · · · ·	75,000		

THE CITY RECORD.

the second second	DESCRI	IPTION OF PROP	ERTY.		No.					
NAME OF OWNER OR OCCUPANT.	Size of Lot.	Size of Building.	Superficial Feet in Lot.	FOR WHAT PURPOSE USED.	BLOCK]	WARD NO.	STREET OR AVENUE.	Assessed VALUE,	REASON FOR EXEMPTION.	
German Catholic Church """""""""""""""""""""""""""""""	100 x 100 25 x 99 25 x 101 21 x 75 25 x 100 21 x 75 25 x 100 90 x 100 90 x 583 62 x 595 147 60 70 x 582 70 x 585	Covered	1,066 1,057 1,827 1,827 1,827 1,827 4,275 2,558 7,500 2,0000	Church and School		877 876 875 875 874 873 1163 1163 1163 1163 1163 1163 1163 11	6 Thompson street	18,000 7,500 28,030 7,000 45,000 7,000 45,000 14,000 11,000 30,000 35,000 150,000 125,000 14,700 125,000 14,700 125,000 14,700 125,000 14,000 150,000 14,000 14,000 14,000 14,000 14,000 150,000 14,000	Chap. 410, Laws of 1882, sec. 827. """" City property. Chap. 410, Laws of 1882, sec. 827. City property. Chap. 410, Laws of 1882, sec. 827. City property. "" Chap. 410, Laws of 1882, sec. 827. City property. "" Chap. 410, Laws of 1882, sec. 827. City property. " Chap. 410, Laws of 1882, sec. 827. City property. " Chap. 410, Laws of 1882, sec. 827. City property. " " " " " " " " " " " " "	
								\$1,261,700		

TWISS BERMINGHAM, Deputy Tax Commissioner.

Statement of Real Estate Exempt from Taxation in the Ninth Ward of the City of New York, as appears by the Books of Annual Record of Assessed Valuations of Real Estate for the Year 1885.

	DESCR	IPTION OF PROP	ERTY.	Free Wares Descent Press	No.	W M.	5	Assessed	Received Received
JAME OF OWNER OR OCCUPANT.	Size of Lot.	Size of Building.	Superficial Feet in Lot.	FOR WHAT PURPOSE USED.	BLOCK	WARD NO.	STREET OR AVENUE.	VALUE.	REASON FOR EXEMPTION.
t. Luke's Church	125 X 125	50 X 100	15,625	Church		1119	479 to 485 Hudson street	\$35,000	Chap. 410. Laws of 1882, sec. 827.
Grammar School No. 3	71 X 110 X 148 75 X 62	Covered 75 × 55	9,318 4,650	School		1693 1496	488 Hudson street	30,000	
Iethodist Church	90 X 125	80 x 65	11,250	"		1862	54 **	20,000	
Baptist Church	44 X 97 30 X 64	40 x 65 Covered	4,268 1,920	******		2746 29445/2	164 and 166 Waverley place	14,000	
piscopal Church. Primary School No. 18 Grammar School No. 41	50 x 66	**	3,300	School		3250	187 "	15,000	
rammar School No. 41	75 X 127 83.5 X 102	75 X 117 65 X 95	9,525 8,508	Church		3289 2725	36 to 40 Greenwich avenue 59 Sixth avenue	25,000	
efferson Market	350 x irreg.	Covered	38,710	Court-house and Market		5030		300,000	City property.
t. Joseph's School	24 x 80 75 x 81	24 × 48 65 × 75	1,920 6,075	School Church		2726 1713	67 " 2 to 6 Downing street	12,000 20,000	Chap. 410, Laws of 1882, sec. 827.
rimary School No. 13	25 x 75	13 X 24	1,875	School		1753	o Downing street	1	City property.
t. Joseph's School	50 X 75 50 X 100	48 X 70 45 X 40	3,750 5,000			1754	II "	,	Chap. 410, Laws of 1882, sec. 827.
ire Department	25 X 100	25 x 65 x 20	2,500	Engine Co. No. 24		1042	78 Morton street	10,000	City property.
orthern Dispensaryutheran Church	52.7 x irreg. 64.8 x 91	50 x 85	1,663	Dispensary Church		2757 2360	so Christopher street	15,000	Chap. 410, Laws of 1882, sec. 827.
ire Department rimary School No. 7	25 X 97	25 x 80	2,425	Engine Co. No. 18		3157	132 West 10th street	6,500	City property.
Primary School No. 7	25 X 95 25 X 96.8	25 X 74 25 X 96.8	2,375 2,417	School Station-house		2067	274	3,000	
ire Department	25 x 96.8	25 X 75	2,417	Hook and Ladder Co. No. 5		2068	96 "	5 10,005	
resbyterian Church	65 X 95 20 X 70)	55 × 75	6,175 (1,400	Church		2899 2433	41	20,000	Chap. 410, Laws of 1882, sec. 827.
** ••••••	20 X 70	50 x 70	1,400	"		2434	56 "	20,000	
fethodist Church	20 X 70) 21 X 96	21 X 70	(1,400 2,010			2434 1/2 656	58 " 132 "	1	
"	21 X 97.4	21 X 70	2,044			657	134 "	1 12,000	44 44
piscopal Church	75 x 80 59 x 87.6	50 x 80	6,000 5,163			2944 3110	222 West 11th street 13 to 17 Jane street	27,000	
rimary School No. 24	25 x 88 1	36 x 87	1 2,200	School		2627	31 Horatio street	1	City property.
t. Vincent's Hospital	25 x 88 5	Covered	2,200	Hospital		2628	29 " 151 West 11th street	1	
	25 X 103.3 125 X 103.3	"	2,581 12,905			3337 3339	161 "	60,000	
resbyterian Church	50 X 103.3	44 X 82	5,162	Church		3347	131 to 135 "	16,000	Chap. 410, Laws of 1882, sec 827.
Vincent's Hospital	25 X 108 19 X 105.6	25 x 48 Covered	2,700 2,024	Hospital		2491 3397	279 160 West 12th street	10,000	
	20 X 106.6		2,130	** **********************		3399			
** ••••••	20 X 100.6 20.4 X 103.3	"	2,130 2,099	"······		3400 3394		75,000	Revised Stat., pt. 1, chap. 13, utle 1, sec. 4, subdi-
"	20.4 X 103.3		2,099	** •••••••••••••••		3395			
resbyterian Church	22 X 106.6 74.5 X 103.3	60 x 80	2,143 7,683	Church		3398 3424	168 " 119 to 127 West 12th street	25,000	Chap. 410, Laws of 1882, sec. 827
rammar School No. 16	100 X 103.3	co x ooi	10,325	School		3589	208 to 214 West 13th street	25,000	City property.
resbyterian Church	85 X 103.3 78 X 103.3	60 x 85 78 x 85	8,776 8,053	Church		34 ⁸ 4 3536	141 to 145 " 136 West 14th street	30,000	Chap. 410, Laws of 1882, sec. 827.
t. Barnard's Church	25 X 125.6	Covered	3,137	"		3732	330 ")	
"	25 X 125.6 25 X 125.6		3,137 3,137	" ·····		3733	332 " ·······	40,000	
fethodist Church	22.6 X 100	22.6 x 90	2,250	"		3734 3632	50 Seventh avenue	1	
"	22.6 X 100 22.6 X 100	22.6 X 90 22.6 X 90	2,250 2,250	" ······		3633 3634	58 "	20,000	
resbyterian Church	92 X 100	60 x c0	9,200	**		3468	27 "	27,000	и и С
ew York City	23.6 X 100 23.6 X 100		2,350 2,350	Market		4260 4261		4,000	City property.
** ************	23.6 × 100		2,350			4262		4,000	
" "			2,350 2,350	"		4263		4,000	**
"	23.6 X 100		2,350	• • • • • • • • • • • • • • • • • • • •		4265	13th avenue, east side, Bloomfield	4,000	
······································			2,350 2,500	······································		4266	to Gansevoort street	4,000	ä
			2,500	"		4221		4,000	11 14
"			2,500	"		4222 4223		4,000	
	25 \$ 100		2,500	"		4224		4,000	
ansevoort Market	366 x irreg.	•••••	139,855			4423	Washington, West, Gansevoort and 12th streets	275,000	Chap. 410, Laws of 1882, sec. 827.
ptist Church	25 x 95	25 X 95	2.375	Church		2949	232 West 11th street		· · · · · · · · · · · · · · · · · · ·
	25 X 110	25 X 95 26 X 95	2,900 3,016	" ·····		2950	234 " ········	20,000	
ew York City		20 x 95	2,187	Market		2951 4228	13th avenue and Gansevoort st	4,000	City property.
	25 x 87.6	••••	2,187	"		4229		4,000	
			2,187 2,500	·····		4230 4225		4,000	<i>u</i> ,
	25 X 100		2,500			4220	West and Gansevoort streets	4,000	16 11
	25 X 100 25 X 100		2,500	" ·····		4205 4206	"	4,500	46
"	25 X 100		2,500	"		4207		4,500	11 11
	25 X 100 25 X 100		2,500	· ······		4208	West side of West street, Ganse- voort to Bogert street	4,500 4,500	
"	25 X 100		2,500	"		4210	sour to bogett street	4,500	64 16
	25 X ICO 23.6 X IOO		2,500 2,350			4211] 4250]	West side of West street, Bogert	5,000	
"	23.6 X 100		2,350	"		4251 5	to Bloomfield street	5,000	
	25 x 67 25 x 87.6	25 x 67	1,075 2,187	School		1678 4227	101 Bedford street 13th avenue and Gansevoort st	3,500	
	25 x 87.6		2,187	"		4231		4,000	14 16
	25 x 87.6 25 x 87.6		2,187	"		4232 4233	North side of Gansevoort street, 13th avenue to West street	4,000	**
"	25 x 87.6		2,187	"		4234 J		4,000	17 15
	25 x 87.6 25 x 87.6		2,187			4212		4,000	
	25 x 87.6		2,187			4214		4,000	
"	25 x 87.6		2,187	"		4215	South side of Bogert street, West J street to 13th avenue	4,000	
	25 x 87.6 25 x 87.6		2,187 2,187			4210	street to 13th avenue	4,000	
"	25 x 87.6		2,187	"		4218		4,000	44
	25 x 87.6 25 x 82		2,187 2,050	1 · · · · · · · · · · · · · · · · · · ·		4219]		4,000	**
"	25 x 82		2,050	"		4268		4,000	"
	25 X 82 25 X 82		2,050	41		4269	North side of Bogert street, 13th	4,000	
	25 X 82		2,050			4271	avenue to West street	4,000	14 ···
	25 x 82		2,050	"		4272		4,000	**
	25 X 82		2,050			4273			

1169

THE CITY RECORD.

MAY 27 1885.

	DESCR	PTION OF PROPER	RTY.		No.				
NAME OF OWNER OF OCCUPANT	Size of Lot,		Superficial Feet in Lot.	FOR WHAT PURPOSE USED.	BLOCK 1	WARD NO.	STREET OR AVENUE.	Assessed VALUE.	REASON FOR EXEMPTION.
New York City.	a5 x 82 a5 x 50 b5 x 50 b5 x 236 b5 x 430 b5 x 400 b5 x 100 a1 x 100 a1 50 x 154 b5 x 154		42,880 166,ro linear. 25,200 112,6 linear. 10,750 154 linear. 16,000 125 linear. 4,387 11,700 14,400	Market		$\begin{array}{r} 4252\\ 4253\\ 4253\\ 4253\\ 4255\\ 4255\\ 4255\\ 4255\\ 4259\\ 4259\\ 4259\\ 4259\\ 4259\\ 4259\\ 4259\\ 425\\ 4436\\ 443\\ 444\\ 4436\\ 4437\\ 4439\\ 4448\\ 4437\\ 4439\\ 4449\\ 4439\\ 4449\\ 4439\\ 4449\\ 54\\ 4448\\ 57\\ 58\\ 4459\\ 59\\ 59\\ 60\\ 4453\\ 59\\ 60\\ 50\\ 4453\\ 59\\ 60\\ 50\\ 50\\ 50\\ 50\\ 50\\ 50\\ 50\\ 50\\ 50\\ 5$	South side of Bloomfield street, West street to 1 3th avenue Foot of West Houston street Foot of Charles street Foot of Leroy street Foot of Barrow street Foot of Barrow street Foot of Christopher and West roth sts Foot of West roth street Bet. West roth and Charles sts Foot of Charles street Bet. West roth and Charles sts Between Charles and Perry sts Bet. West roth and Charles sts Foot of Bagert street Bet. West roth and Charles sts Foot of Perry street Bet. West roth and Charles sts Foot of Perry street Bet. Gasevoort and Bogert sts. Foot of Bagert street Bet. Boomfield and Little rath sts Bet. Bloomfield and Little rath sts Bet. Of West right street Foot of West right street	\$4,000 4,000 4,000 4,000 4,000 4,000 150,0000 150,000 150,0000 150,0000 150,0000000000	City property.

TWISS BERMINGHAM, Deputy Tax Commissioner.

Statement of Real Estate Exempt from Taxation in the Tenth Ward of the City of New York, as appears by the Books of Annual Record of Assessed Valuations of Real Estate for the Year 1885.

	Descri	PTION OF PROP	ERTY.		No.			Assessed	
NAME OF OWNER OR OCCUPANT.	Size of Lot.	Size of Building	Superficial Feet in Lot.	FOR WHAT PURPOSE USED.	BLOCK	WARD NO.	STREET OR AVENUE.	VALUE.	REASON FOR EXEMPTION.
Grammar School. Jews' Synagogue. Church of the Holy Martyrs. Methodist Church. Police Station. New York Fire Department. Presbyterian Church. Methodist Church. Jews' Synagogue. Grammar School. New York Fire Department. Primary School. Sesex Market. Primary School. New York Fire Department. Primary School. New York Fire Department. Primary School. Jews' Synagogue. Jews' Synagogue.	$\begin{array}{cccccccccccccccccccccccccccccccccccc$	Covered 49.8 x 99 32 x 100 20 x 40 25 x 50 Covered Covered Covered Covered	10,000 7,053 4 951 3,200 5,500 2,205 6,075 7,204 9,200 7,659 2,189 6,600 17,683 10,000 1,384 1,419 7,500	School		49 1146 1148 148 1457 647, 648 1425, 1426 1457 647, 648 1425, 1426 963 158, 159 689 1253 391 199 750, 751 129 750, 751 124 1284 1284 1284 212	166 Chrystie street	\$100,000 75,000 35,000 50,000 50,000 10,000 45,000 75,000 18,000 15,000 15,000 15,000 15,000 15,000 15,000 15,000 15,000 15,000 15,000 15,000	City property. Chap. 410, Laws of 1882, sec. 827. """"""""""""""""""""""""""""""""""""

DENIS F. BURKE, Deputy Tax Commissioner.

Statement of Real Estate Exempt from Taxation in the Eleventh Ward of the City of New York, as appears by the Books of Annual Record of Assessed Valuations of Real Estate for the Year 1885.

		DESCRI	PTION OF PROP	ERTY.		No.				
NAME OF OWNER OF OCC	UFANT.	Size of Lot.	Size of Building.	Superficial Feet in Lot.	FOR WHAT PURPOSE USED.	BLOCK 1	WARD NO.	STREET OR AVENUE.	Assessed Value.	REASON FOR EXEMPTION.
New York City		10.115 x 80	Vacant	1,597.6	Storage Yard		8oC	Rivington street	1	
"				1,597.6			8oD		\$ \$10,000	City property.
		*********		1,597.6	" ····· ······		80E		[p.0,000	city property.
				1,597.6	***********		8oF		1	
		20 X 80 20 X 80	"	1,600			2797 2796			
		20 X 80		1,600			2795			
** ********		20 x 80		1,600			2794	** **********		
		20 x 80		1,600	"		2793		25,000	
				1,600	u		2792		1 23,000	
**				1,600 1,600			2791	*************		
				1,600			2790 2789			
		20 x 80		1,600	**		2788			
Roman Catholic School	******	25 X 100	Covered	2,500	School		108	221 Stanton street	í	
		17.10 X 71	"	1,265.4			109	219 "		D 1 1 0 1 00 1
		17.10X 71					110	41/		Revised Stat., 7 ed., 1882, chap. 13, pt. 1, title sec. 4, subdiv. 3, and chap. 410, Laws of 1882, se
		17.10X 71 17.6 X 71	***********	1,265.4	*		111 112	**5	100,000	827.
		4 3 100		400			1			(047.
		Rear 20 x 75			"		113	213 "		and the second sec
New York City			Covered	6,000			180	258 "	75,000	City property.
"		20 X 80	"		Fire Department		254	437 Houston street	8,000	
Roosevelt Hospital		25 X 75	25 X 24	1,875	Hospital		292	339 "		and the second se
			25 x 40	1,875			293	341	25,000	Chap. 410, Laws of 1882, sec. 824.
				1,875			295	343 "		
			25 X 48	2,500			940%	345 " ······		и и
Sisters of St. Dominick		23 X 100	Covered		School		928	92 Ridge street	10,000	Revised Stat., 1882, pt. 1, chap. 13, title 1, sec. subdiv. 3, and chap. 410, Laws of 1882, sec. 827.
Union Market		54 X 200			Market		1550A	Houston street	75,000	City property.
New York City			Vacant	2,300	Storage Lot		2900	Between Stanton, Tompkins and		
		20 X 100	"		**		2901)	Rivington streets	6,000	
		20 X 100 22.5 X 100					2902] 2903]	Between Stanton, Mangin and Rivington streets	6,000	
Public School		25 X 100	Covered	2.500	School		684	A straigton an eets	12,000	
New York City			"	2,500			795			
		25 X 100	"	2,500			796			
Roman Catholic Church		22 X 100	***********	2,200	Religious		911)	101, 103 and 105 Pitt street	50,000	1 Revised Stat., 7 ed., 1882, pt. 1, chap. 13, utle 1, se
Roosevelt Hospital	******	30 X 100 25 X 100			Chapitable		912)		, Select	4, subdiv. 3, and chap. 410, Laws of 1882, sec. 82
"		25 X 100			Charitable		937 938	120 Ridge street	and the second second	
					"		939	124 **	\$ 50,000	Chap. 410, Laws of 1882, sec. 824.
							940	126 "	1	
Synagogue		25 X 100	Covered	2,500	Religious		1030	12 Clinton street	1 20.000	f Revised Stat., 7 ed., 1882, pt. 1, chap 13, title 1, se
Dutah Defermed Chart		25 X 100	" ·····	2,500			1031	10 "		4, subdiv. 3, and chap. 410, Laws of 1882, sec. 82
Dutch Reformed Church. Roman Catholic Church.					"		1060	69 Avenue B 121, 123 and 125 Avenue B		Revised Stat., 7 ed., 1882, pt. 1, chap. 13, title 1, se 4, subdiv. 3, and chap. 4 to, Laws of 1882, sec. 82 Revised Stat., 7 ed., 1882, pt. 1, chap. 13, title 1, se
Methodist Church					"		1002, 1003, 1004 1090A		75,000	4, subdiv. 3, and chap. 410, Laws of 1882, sec. 82 Revised Stat., 7 ed., 1882, pt. 1, chap. 13, title 1, se
Church of the Nativity			Covered	1,743.9			1249	70 Avenue C		4, subdiv. 3, and chap. 410, Laws of 1882, sec. 82
"		23.3 X 75	**	1,743.9	"		1250	72 "	40,000	Revised Stat., 7 ed., 1882, pt. 1, chap. 13, title 1, se 4, subdiv. 3, and chap. 410, Laws of 1882, sec. 82
		22.2 x 80	"	1,860	"		1251	74		
Methodist Church		78 x 105	Church	8,195	"		1569	276 Second street	50,000	Revised Stat., 7 ed., 1882, pt. 1, chap. 13, title 1, se 4, subdiv. 3, and chap. 410, Laws of 1882, sec. 82
New York City		23 x 60		1,380	Educational		1570	274 "	1	,
		Rearsox 45					1		1	City property.
		" 3x 60		180					100,000	ony property.
"			23 x 60	1,380			1571	270 "	1	Deviced Cast and pt a chan to title a sec
German Methodist Church			Covered	4,935	Religious		1577	250	30,000	Revised Stat., 7 ed., pt. 1, chap. 13, title 1, sec. subdiv. 3, and chap. 410, Laws of 1882, sec. 827.
City Mission Church and S	school.	17.6 x 70		1,225	Religious and Educational		57 58	276 Rivington street		
		17.6 x 70 17.6 x 70		1,225	" ····		50	278 " 280 "	\$ 50,000	Revised Stat., 7 ed., pt 1, chap. 13, title 1, sec.
** **		17.6 x 70	"	1,225	"		59 60	282 "	5.,	subdiv. 3, and chap. 410, Laws of 1882, sec. 827
** **		17.6 x 70		1,225	"		61	284 "		

THE CITY RECORD.

	DESCRI	PTION OF PROP	ERTY,		No.				
NAME OF OWNER OR OCCUPANT.	Size of Lot.	Size of Building.	Superficial Feet in Lot.	FOR WHAT PURPOSE USED.	BLOCK 1	WARD NO.	STREET OR AVENUE.	Assessed Value.	REASON FOR EXEMPTION,
Public School	24.0 X 100	24.9 X 40	2,475	Educational		1882	269 Rivington street		
	24.9 X 100	24.9 X 40	2,475			1883	267 "		City property.
New York City	22 X 96	Covered	2,112	Fire Department		1930	742 Fifth street	10,000	u .
Public School St. Francis' Hospital	93 x 96		8,928	Educational		1924	724 and 730 Fifth street	100,000	u
St. Francis Hospital	16.8 x 97.5 16.8 x 97.5		1,617.6	Charitable		2006			
	16.8 x 97.5		1,617.6	"		2007			
	23.6 x 97.5		2,280			2008			
"	23.6 × 97.5		2,289	**		2000	Contract Trick		
"	18.6 x 97.5/8		1,805.6	**		2013	605 to 617 Fifth street	240,000	Revised Stat., pt. 1, chap. 13, title 1, sec. 4, subdiv. 4
"	25 X 97.11		2,440.5	"		2010			
	16 x 97.11		1,631			2016			
	16 x 97.11		1,631	*****************		2017			
Hebrew Free School	25 x 97.5/8 24.9 x 96.1/2		2,440.5			2011	Gen TROL starst	20000	D 1 1 00 1 00 1 1
			2,277	Educational		1901	624 Fifth street	13,000	Revised Stat., 7 ed., 1882, pt. 1, chap. 13, title 1, sec 4, subdiv. 3, and chap. 410, Laws of 1882, sec. 827
Baptist Church	21 X 97	Covered	2,037	Religious		2028	644 Sixth street)	(Revised Stat., 7 ed., 1882, pt. 1, chap. 13, title 1, sec
	21 X 97		2,037			2029	646 " ······	40,000	4, subdiv. 3, and chap. 410, Laws of 1882, sec. 827
Church	21 X 97 21 X 97	21 X 40	2,037 2,037	«		2030 2026			
								6,000	Revised Stat., 7 ed., 1882, pt. 1, chap. 13, title 1, sec 4, subdiv. 3, and chap. 410, Laws of 1882, sec. 827
Presbyterian Church	21 X 97	Covered	2,025	****************		2098	735 ")	
"	21 X 97		2,025	**********************		2099	/33		(Revised Stat., 7 ed., 1882, pt. 1, chap. 13, title 1, sec
"	21 X 97 21 X 97		2,025			2100 2101	134 *************	\$ 50,000	4, subdiv. 3, and chap. 410, Laws of 1882, sec. 827
"	21 X 97		2,025	"		2101 2102	729 " ······		
Roman Catholic Sisters	25 X 07		2,425	Charitable		2250	302 Eighth street	18,000	Revised Stat., pt. r, chap. 13 title r, sec. 4, subdiv. 4
Public School	100 X 03.11	Covered	9,390	Educational	10000	(2378, 2379.)	706 to 712 Ninth street	75,000	City property.
New York City	25 X 04	25 x 80	2,370	Fire Department		2380, 2381	6041/2 Eleventh street		and the family
Presbyterian Church	64 x 06	47 x 65	6,144	Religious		2552 1854, 1855	341 and 343 Fourth street	18,000	Revised Stat., 7 ed., 1882, pt. 1, chap. 13, title 1, sec
ricos)terina enarcarriteriteriteri	04 1 90	4/ 10 05	0,144	Rengious		1054, 1055	341 and 343 Fourth Street	15,000	4, subdiv. 3, and chap. 410, Laws of 1882, sec. 827
New York City	266			Bulkhead		3001	Foot of Rivington street	8,000	City property.
"	150.6			"		3002	"	5,000	
" ······				"		3003	"	2,500	"
						3030	Foot of 14th street	3,000	"
Hebrew Meeting House	27 6 x 96	•••••	2,640	Religious		1873	289 Fourth street	12,000	Revised Stat., 7 ed., 1882, pt. 1, chap. 13, title 1, sec 4, subdiv. 3, and chap. 410, Laws of 1882, sec. 827
New York City School	25 X 90		2,250	Educational		2135	186 Seventh street	1	4, 500 0011 5, 000 0100 100 200 200 200 200 200 200 20
"	25 X 90		2,250			2136	188 "	100,000	City property.
	25 x 90	****	2,250			2137	190 "	1 100,000	City property.
New York City	25 X 90		2,250			2134	192 "		
New York City	25 X 200 40 X 375		5,000			60 61	Foot of Rivington street "Stanton street	10,000	
	40 x 375 20 x 375		7,500			62	" Stanton street	20,000	
	59.6 x 352.6		20,973.6			63	3d street	25,000	u
	40 X 424		16,960			64	5th street	25,000	"
								\$1,799,500	

DENIS F. BURKE, Deputy Tax Commissioner.

Statement of Real Estate Exempt from Taxation in the Twelfth Ward of the City of New York, as appears by the Books of Annual Record of Assessed Valuations of Real Estate for the Year 1885. FIRST VOLUME.

	DESCRI	PTION OF PROP	PERTY.	E. M. D.	No.				
NAME OF OWNER OR OCCUPANT.	Size of Lot.	Size of Building.	Superficial Feet in Lot.	FOR WHAT PURPOSE Used.	BLOCK N	WARD NO.	STREET OF AVENUE.	Assessed VALUE.	REASON FOR EXEMPTION.
Commissioners of Emigration	49 acres.	Buildings	2,131,440	Charitable		1 to 16	Ward's Island)	1	Revised Stat., 7 ed., 1882, pt. 1, chap. 13, title 1, 1
New York City	12 9 "	" …		"		18 to 22	"		4, subdiv, 2. City property.
commissioners of Emigration	50%			4 ······		24 to 38 39 to 57	"		Revised Stat., pt. 1, chap. 13, title 1, sec. 4, subdi
lew York City	12 "		522,720			58 to 63			City property.
Commissioners of Emigration	1414 "		620.730			64 to 70 72 to 77	"	\$3,000,000	Revised Stat., pt. 1, chap. 13, title 1, sec. 4, subdi
	100 **	Water-front	22,851	"		85 89	"		
ew York City.		"	108,900 212,572			95	"		City property.
ommissioners of Emigration	4100 "		197,762 80,150	"		100 100	"		Revised Stat., pt. 1, chap. 13, title 1, sec. 4, subdi
"	3 "		130,680			108	"		u u
Iouse of the Good Shepherd	97.1 x irreg.	Barn	71,874 3,104	Reformatory	 51	37 to 39	South side 8ath street)	
" ····	Irregular	Buildings	1 (52	8 to 26 31 to 47	North side 89th street Avenue B and south side 90th street	175,000	
lew York City	100.11 X 138	100.11 X 138	13,925	Public School	62	I to 6	Pleasant avenue and right street	100,000	City property.
t. Joseph's School "Church	25 X 100.8	25 X 47 40 X 100, 54 X 75	2,517 16,113	Parish School Religious	113 113	39 to 44	421 East 86th street South side 87th street	14,500 50,000	Chap. 410, Laws of 1882, sec. 827.
New York City	50 X 100.8	50 X 70	1	Police Station	114	13, 14	North side 87th street	1	City property.
t. Joseph's Asylum and School	Irregular	50 X 101.5 5 Buildings	74,493	Asylum and School	114 116	35, 36 7 to 34	South side 88th street North side 89th st., Ave. A and 90th st.,		
			1,891	Private Charity			433 East 118th street	8,000	Revised Stat., pt. 1, chap. 13, title 1, sec. 4, subdi 3 and 4, and chap. 410, Laws of 1882, sec. 827.
J. Y. Home for Convalescents Church of the Holy Rosary Methodist Episcopal Church	75 X 100.11	40 X 100.11		Religious	148 148	32 to 34	South side rigth street	16,000	Revised Stat., pt. 1, chap. 13, title 1, sec. 4, subdi- Chap. 410, Laws of 1882, sec. 827.
Aethodist Episcopal Church isters of the Poor of St. Francis.	50 X 100.11	30 x 60 10 x 43, frame.	5,045 25,927	"Hospital	153 224	4½, 5 35 to 44	North side 123d street	9,000 42,000	Revised Stat., pt. 1, chap. 13, title 1, sec. 4, subdiv
Iand-in-Hand Synagogue econd Avenue M. E. Church	30 X 100.11	25 x 60	3,027	Religious	231	44	" 116th street	10,000	Chap. 410, Laws of 1882, sec. 827.
econd Avenue M. E. Church Bethel Baptist Church	75 X 100.11 50 X 100.11		7,568 5,045	"	234 237	12 to 15 21, 22	North side 118th street	40,000 10,000	
race Episcopal Church irst United Presbyterian Church.	46 x irreg.	46 X 05	6,445	"	319	45	South side 116th street North side 116th street	45,000	и и и и
frican Church	50 X 100.11	25 X 30	4,037 5,045		320 320	15 31, 32	South side 117th street		it ii
Outch Church	50 X 100.11	30 X 50 25 X 40	5,045	Engine-house	323	9, 10 11	North side 119th street 223 East 119th street	20,000 13,500	City property.
tew Tork City			2,523 2,523	"	323 326	5	209 East 122d street	13,500	"
"									
a	188.4 x 99.11	150 x 80	18,817	Public School	329	13 to 19	North side 125th street	\$3,972,500	u
"	188.4 x 99.11	150 x 80	18,817	Public School		13 to 19		125,000	
"	188.4 x 99.11	150 x 80	18,817	Public School				125,000	Revised Stat., 7 ed., 1882. pt. 1, chap. 13, title 1, 5
" wynagogue	188.4 x 99.11 38.4½ x irreg.	150 x 80	18,817	Public School	SEC	OND VOLU	ME.	125,000 \$3,972,500	Revised Stat., 7 ed., 1882, pt. 1, chap. 13, title 1, s 4, subdiv. 3, and chap. 410, Laws of 1882, sec. 8 Revised Stat. 7, ed., 1882, pt. 1, chap. 13, title 1, s
" ynagogue ivragogue irst Union Presbyterian Church. New York City	188.4 x 99.11 38.4½ x irreg. 63 x 100.8½ 100 x 100.8½	150 x 80 35 x 100 50 x 70 80 x 90	18,817 10,303,386 4,428 6,344 10,070	Public School	SEC 377 377 378	OND VOLU	ME. North side 86th street Northeast cor, 86th st. and Lexing'n ave.	125,000 \$3,972,500 \$20,000 45,000 95,003	Revised Stat., 7 ed., 1882, pt. 1, chap. 13, title 1, s 4, subdiv. 3, and chap. 410, Laws of 1882, sec. 8
" ynagogue irst Union Presbyterian Church. Iew York City	188.4 x 99.11 38.4 ¹ / ₂ x irreg. 63 x 100.8 ¹ / ₃ 100 x 100.8 ¹ / ₃ 32.6 x 100.8 ⁴	150 x 80 35 x 100 50 x 70 80 x 90 25 x 70	18,817 10,303,386 4,428 6,344 10,070	Public School Religious " Public School Engine-house	SEC 377 377 378 378 378	OND VOLU 8 20 to 22 7 to 10 24	ME. North side 86th street Northeast cor, 86th st. and Lexing'n ave. North side 87th street	125,000 \$3,972,500 \$20,000 45,000 95,000 17,000	Revised Stat., 7 ed., 1882, pt. 1, chap. 13, title 1, 9 4, subdiv. 3, and chap. 470, Laws of 1882, sec. 1 Revised Stat., 7 ed., 1882, pt. 1, chap. 13, title 1, 9 4, subdiv. 3, and chap. 470, Laws of 1882, sec. 8 City property.
" ynagogue irst Union Presbyterian Church. lew York City erman Lutheran Church ew York City	188.4 x 99.11 38.4½ x irreg. 63 x 100.8½ 32.6 x 100.8½ 51.1½ x 100.8½	150 x 80 35 x 100 50 x 70 80 x 90 25 x 70 30 x 70	18,817 10,303,386 4,428 6,344	Public School Religious Public School Religious Public School Public School	SEC 377 377 378 378 378 378 378	OND VOLU: 8 20 to 22 7 to 10 24 25 to 27 65, 66	ME. North side 86th street Northeast cor, 86th st, and Lexing'n ave. North side 87th street	\$20,000 \$2,000 \$5,000 \$5,000 \$5,000 \$5,000 \$5,000 \$5,000 \$5,000	Revised Stat., 7 ed., 1882, pt. 1, chap. 13, title 1, s 4, subdiv. 3, and chap. 410, Laws of 1882, sec. 8 Revised Stat., 7 ed., 1882, pt. 1, chap. 13, title 1, s 4, subdiv. 3, and chap 410, Laws of 1882, sec. 82 City property. Chap. 410, Laws of 1882, sec. 827. City property.
" ynagogue irst Union Presbyterian Church. Iew York City " ierman Lutheran Church Iew York City " "	188.4 x 99.11 38.4 ¹ / ₂ x irreg. 63 x 100.8 ¹ / ₂ 105 x 100.8 ¹ / ₃ 80 x 100.8 ¹ / ₃ 51.1 ¹ / ₃ x 100.8 ¹ / ₃ 105 x 100	150 x 80 35 x 100 50 x 70 80 x 90 25 x 70 30 x 70	18,817 10,303,386 4,428 6,344 10,070 3,272 8,056	Public School	SEC 377 377 378 378 378 378 378 378 378 396	OND VOLU 8 20 to 22 7 to 10 24 25 to 27	ME. North side 86th street Northeast cor. 86th st, and Lexing'n ave. North side 87th street " " to8 and tro East 88th street Northwest corr. rogth st, and Lexing'n ave. Southwest correr rogth st, and Lexing'n ave.	\$20,000 \$20,000 45,000 95,000 17,000 25,000 15,000	Revised Stat., 7 ed., 1882, pt. 1, chap. 13, title 1, s 4, subdiv. 3, and chap. 410, Laws of 1882, sec. 8 Revised Stat. 7 ed., 1882, pt. 1, chap. 13, title 1, s 4, subdiv. 3, and chap 410, Laws of 1882, sec. 82 City property. Chap. 410, Laws of 1882, sec. 827. City property. 4
" ynagogue irst Union Presbyterian Church. iew York City ierman Lutheran Church iew York City iew York City i. t. Cecelia's Church	188.4 x 99.11 38.4 ¹ / ₂ x irreg. 63 x 100.8 ¹ / ₃ 100 x 100.8 ¹ / ₃ 32.6 x 100.8 ¹ / ₃ 51.1 ¹ / ₃ x 100.8 ¹ / ₃ 51.1 ¹ / ₃ x 100.8 ¹ / ₃ 105 x 100 105 x 100	150 x 80 35 x 100 50 x 70 80 x 90 25 x 70 30 x 70 51.1 ⅓ 36 200 x 100.11 100 x 100.11	18,817 10,303,386 4,428 6,344 10,070 3,272 8,056 5,146 21,192 15,137	Public School Religious Public School Religious Public School Religious Religious	SEC 377 377 378 378 378 378 378 378 378 378	0ND VOLU 8 20 to 22 7 to 10 24 25 to 27 65, 66 13 to 17 56 to 66	ME. North side 86th street Northeast cor, 86th st. and Lexing'n ave. North side 87th street '' ro8 and rio East 88th street Northwest cor. to3th st. and Lexing'n ave. South side ro6th street	125,000 \$3,972,500 \$20,000 45,000 95,000 15,000 15,000 15,000 15,000 15,000	Revised Stat., 7 ed., 1882, pt. 1, chap. 13, title 1, 2 4, subdiv. 3, and chap. 410, Laws of 1882, sec. 1 Revised Stat., 7 ed., 1882, pt. 1, chap. 13, title 1, 3 4, subdiv. 3, and chap 410, Laws of 1882, sec. 8 City property. Chap. 410, Laws of 1882, sec. 827. City property.
" ynagogue irst Union Presbyterian Church. Iew York City ierman Lutheran Church ew York City ier Gradist Church Ietman Baptist Church	188.4 x 99.11 38.4 ¹ / ₂ x irreg. 63 x 100.8 ¹ / ₃ 105 x 100.8 ¹ / ₃ 105 x 100.8 ¹ / ₃ 105 x 100 155 x 100 155 x 100 150 x 68.11 25 x 100.11	150 x 80 35 x 100 50 x 70 80 x 90 25 x 70 30 x 70 51.13 x 36 200 x 100.11 100 x 100.11 100 x 68.11 25 x 36	18,817 10,303,386 4.428 6,344 10,070 3,272 8,056 5,146 21,192	Public School	SEC 377 377 378 378 378 378 378 378 396 396	OND VOLU: 8 20 to 22 7 to 10 24 25 to 27 65, 66 13 to 17 56 to 66 21 to 24 40	ME. North side 86th street Northeast cor, 86th st. and Lexing'n ave. North side 87th street " to8 and trio East 88th street Northwest cor. to3th st. and Lexing'n ave. South side rofth street Northeast cor. trith st. and Lexing'n ave. South side trath street.	125,000 \$3,972,500 \$20,000 45,000 95,000 25,000 15,000 175,000 5,000 60,000	Revised Stat., 7 ed., 1882, pt. 1, chap. 13, title 1, 4, subdiv. 3, and chap. 470, Laws of 1883, sec. 4, subdiv. 3, and chap 410, Laws of 1883, sec. 8: City property. Chap. 410, Laws of 1882, sec. 827. City property. " Chap. 410, Laws of 1882, sec. 827. " Chap. 410, Laws of 1882, sec. 827. "
" ynagogue irst Union Presbyterian Church. few York City erman Lutheran Church few York City " t. Cecelia's Church erman Baptist Church few York City.	188.4 x 99.11 38.4 ¹ / ₂ x irreg. 63 x 100.8 ¹ / ₃ 100 x 100.8 ¹ / ₃ 32.6 x 100.8 ¹ / ₃ 50.11 ¹ / ₃ x 100.8 ¹ / ₃ 51.1 ¹ / ₃ x 100.8 ¹ / ₃ 105 x 100 150 x 100 150 x 100.11 170 x 100.11	35 x 100 50 x 70 B0 x 90 25 x 70 30 x 70 51.13 x 36 200 x 100.11 100 x 68.11 25 x 36 130 x 100	18,817 10,303,386 4,428 6,344 10,070 3,272 8,056 5,146 21,192 15,137 6,892 2,523 17,155 6	Public School	SEC 377 377 378 378 378 378 378 378 378 378	OND VOLU: 8 20 to 22 7 to 10 24 25 to 27 65, 66 13 to 17 56 to 66 21 to 24 46 403/2 to 46	ME. North side 86th street Northeast cor, 86th st. and Lexing'n ave. North side 87th street " to8 and trio East 88th street Northwest cor. to3th st. and Lexing'n ave. South side rofth street Northeast cor. trith st. and Lexing'n ave. South side trath street.	125,000 \$3,972,500 \$20,000 45,000 95,000 25,000 15,000 175,000 5,000 60,000	Revised Stat., 7 ed., 1882, pt. 1, chap. 13, title 1, 4, subdiv. 3, and chap. 470, Laws of 1882, sec., Revised Stat., 7 ed., 1882, pt. 1, chap. 13, title 1, 4, subdiv. 3, and chap 410, Laws of 1882, sec. 8 City property. " Chap. 410, Laws of 1882, sec. 827. " " Chap. 410, Laws of 1882, sec. 827.
" ynagogue irst Union Presbyterian Church. few York City erman Lutheran Church ew York City t. ceelia's Church tethodist Church ew Tork City t. Paul's R. C. Church	188.4 x 99.11 38.4 ¹ / ₂ x irreg. 63 x 100.8 ¹ / ₃ 100 x 100.8 ¹ / ₃ 32.6 x 100.8 ¹ / ₃ 50 x 100.8 ¹ / ₃ 105 x 100.8 ¹ / ₁ 105 x 100 105 x 100 105 x 100 105 x 100 105 x 100 115 x 100.11 25 x 100.11 125 x 100.11	35 x 100 50 x 70 80 x 90 25 x 70 30 x 70 51.13 36 100 x 100.11 100 x 100.11 100 x 100.11 100 x 100.11 50 x 100 60 x 150	18,817 10,303,386 4,428 6,344 10,070 3,272 8,056 5,146 21,137 6,892 2,523 17,155 25,229 {	Public School.	SEC 377 377 378 378 378 378 378 378 378 396 396 396 396 396 396 396 396 396 402 405 408	0ND VOLU: 8 20 to 22 7 to 10 24 25 to 27 65, 66 13 to 17 56 to 66 21 to 24 40 40 24 40 40 26 to 46 6 to 10 6 2 to 66	ME. North side 86th street Northeast cor, 86th st. and Lexing'n ave. North side 87th street " to8 and trio East 88th street Northwest cor. to3th st. and Lexing'n ave. South side rofth street Northeast cor. trith st. and Lexing'n ave. South side trath street.	125,000 \$3,972,500 \$20,000 45,000 95,000 25,000 15,000 175,000 5,000 60,000	Revised Stat., 7 ed., 1882, pt. 1, chap. 13, title 1, 4, subdiv. 3, and chap. 410, Laws of 1882, sec. 8 Revised Stat., 7 ed., 1882, pt. 1, chap. 13, title 1, 4, subdiv. 3, and chap 410, Laws of 1882, sec. 8 City property. " Chap. 410, Laws of 1882, sec. 827. " " Chap. 410, Laws of 1882, sec. 827. " " Chap. 410, Laws of 1882, sec. 827. " " Chap. 410, Laws of 1882, sec. 827. " Chap. 410, Laws of 1882, sec. 827.
" ynagogue irst Union Presbyterian Church. Iew York City ierman Lutheran Church. Iew York City it. Cecelia's Church. Iethodist Church. Iethodist Church. Iew York City Iew York Iew York City Iew York Iew York City Iew York Iew	188.4 x 99.11 38.4 ¹ / ₂ x irreg. 63 x 100.8 ¹ / ₃ 105 x 100.8 ¹ / ₃ 105 x 100.8 ¹ / ₃ 105 x 100 105 x 100 105 x 100 150 x 100 150 x 100.11 125 x 100.11 125 x 100.11 125 x 100.11 125 x 100.11	150 x 80 35 x 100 50 x 70 80 x 90 25 x 70 80 x 90 30 x 70 51.13 x 36 200 x 100.11 100 x 68.11 25 x 36 130 x 100 60 x 150 50 x 100	18,817 10,303,386 4,428 6,344 10,070 3,272 8,056 5,146 21,192 4,533 15,137 6,892 2,523 17,155 25,229 26,187 (Public School Religious Public School Religious Religious Religious "" Religious "" Engine-house "" Engine-house	SEC 377 377 378 378 378 378 378 396 396 396 396 396 396 396 396 402 402 405 408 408 415	OND VOLU: 8 20 to 22 7 to 10 24 25 to 27 65, 66 13 to 27 56 to 66 21 to 24 40 40 40 40 40 24 25 to 27 65, 66 61 to 66 21 to 26 61 to 66 61 to 66	ME. North side 86th street Northeast cor. 86th st. and Lexing'n ave. North side 87th street " ro8 and 110 East 88th street Northwest cor. togth st. and Lexing'n ave. South side tooth street Northeast cor. 111 h st. and Lexing'n ave. South side 112th street " " 113th street	125,000 \$3,972,500 \$20,000 45,000 95,000 25,000 15,000 175,000 5,000 60,000	Revised Stat., 7 ed., 1882, pt. r, chap. r3, title r, s 4, subdiv. 3, and chap. 410, Laws of 1882, sec. 8 Revised Stat., 7 ed., 1882, pt. r, chap. r3, title r, s 4, subdiv. 3, and chap 410, Laws of 1882, sec. 82 City property. Chap. 410, Laws of 1882, sec. 827. " Chap. 410, Laws of 1882, sec. 827. " Chap. 410, Laws of 1882, sec. 827. " Chap. 410, Laws of 1882, sec. 827. " " Chap. 410, Laws of 1882, sec. 827.
ynagogue irst Union Presbyterian Church. Iew York City ierman Lutheran Church iew York City if t. Cecelia's Church terman Baptist Church iew York City t. Paul's R. C. Church butch Reformed Church iew York City	188.4 x 99.11 38.4 ¹ / ₂ x irreg. 63 x 100.8 ¹ / ₃ 100 x 100.8 ¹ / ₃ 100 x 100.8 ¹ / ₃ 105 x 100.8 ¹ / ₅ 105 x 100.8 ¹ / ₅ 105 x 100 105 x 100 150 x 100.11 125 x 100.11	150 x 80 35 x 100 50 x 70 80 x 90 25 x 70 80 x 90 25 x 70 90 x 70 51.13 x 36 200 x 100.11 100 x 68.11 25 x 36 130 x 100 60 x 150 50 x 100 25 x 75 50 x 100	18,817 10,303,386 4,428 6,344 10,070 3,272 8,056 5,146 21,192 4,523 17,155 25,229 26,187 2,523 4,996	Public School Public School Public School Engine-house Religious Public School Religious Public School Religious Engine-house Station-house	SEC 377 377 378 378 378 378 396 396 402 405 408 408 412 415 416	0ND VOLU 8 20 to 22 7 to 10 24 25 to 27 65, 66 61 to 66 21 to 24 40 ³ / ₂ to 46 6 to 10 62 to 66 62 to 66 62 to 50	ME. North side 86th street. Northeast cor, 86th st. and Lexing'n ave. North side 87th street. "" ro8 and 1ro East 88th street. Northwest cor. tog th st. and Lexing 'n ave. Southwest cor. tog th st. and Lexing 'n ave. South side rofth street. Northeast cor. 11th st. and Lexing 'n ave. South side rath street. Northeast cor. 11th st. and Lexing 'n ave. South side rath street. Northeast cor. 11th st. and Lexing 'n ave. South side rath street. Northeast cor. 11th st. and Lexing 'n ave. South side rath street. Northeast cor. 11th st. and Lexing 'n ave. South side rath street. Northwest corner rats st. and 3d ave. South side rath street.	125,000 \$3,972,500 \$20,000 45,000 95,000 17,000 15,000 5,000 110,000 110,000 20,000 20,000	Revised Stat., 7 ed., 1882, pt. 1, chap. 13, title 1, 4, subdiv. 3, and chap. 410, Laws of 1882, sec. 8 Revised Stat., 7 ed., 1882, pt. 1, chap. 13, title 1, 4, subdiv. 3, and chap 410, Laws of 1882, sec. 8 City property. " Chap. 410, Laws of 1882, sec. 827. " " Chap. 410, Laws of 1882, sec. 827. " " Chap. 410, Laws of 1882, sec. 827. " " Chap. 410, Laws of 1882, sec. 827. " Chap. 410, Laws of 1882, sec. 827.
" ynagogue irst Union Presbyterian Church. Iew York City ierman Lutheran Church iew York City if t. Cecelia's Church Iethodist Church Iethodist Church Iethodist Church Iew York City if a iew York City if a	188.4 x 99.11 38.4 ¹ / ₂ x irreg. 63 x 100.8 ¹ / ₃ 100 x 100.8 ¹ / ₃ 100 x 100.8 ¹ / ₃ 105 x 100.8 ¹ / ₅ 105 x 100.1 ¹ / ₅ 125 x 100.1 ¹ / ₁ 125 x 100.1 ¹ / ₅ 125 x 90.1 ¹ / ₅ 25 x	150 x 80 35 x 100 50 x 70 80 x 90 25 x 70 80 x 90 25 x 70 30 x 70 51.13 x 36 200 x 100.11 100 x 68.11 25 x 36 130 x 100 60 x 150 50 x 100 25 x 75 50 x 100.11 25 x 36 130 x 100 25 x 75 50 x 100 25 x 45 50 x 100	18,817 10,303,386 4,428 6,344 10,070 3,272 8,056 5,146 21,192 15,137 25,229 26,187 2,523 4,996 2,250 25,229 26,187 2,523 4,996 2,250 25,229 26,187 2,523 4,995 2,350 2,350 2,350 2,350 2,350 2,350 2,350 2,350 2,523 4,995 2,350 2,350 2,350 2,523 4,995 2,350 2,523 2,525 2,555 2	Public School Religious Public School Religious Religious Religious Public School "" Religious Public School Religious "" Engine-house Station-house Engine-house Religious	SEC 377 377 378 378 378 378 378 396 396 396 396 396 396 402 402 402 402 402 402 402 402	OND VOLU: 8 20 to 22 7 to 10 24 25 to 27 65, 60 61 to 66 21 to 24 13 to 17 56 to 60 61 to 66 21 to 24 40 40 /2 to 46 6 to to 62 to 66 36 62 49 to 50 72 5	ME. North side 86th street. Northeast cor. 86th st. and Lexing'n ave. North side 87th street. "" ro8 and rio East 88th street . Northwest cor. togth st. and Lexing'n ave. Southwest corner ro6th st. and Lexing'n ave. South side ro6th street. Northeast cor. rith st. and Lexing'n ave. South side right street. "" right street. North side right street.	125,000 \$3,972,500 \$20,000 45,000 95,000 17,000 15,000 50,000 110,000 110,000 110,000 110,000 110,000 110,000 85,000 13,000 13,000	Revised Stat., 7 ed., 1882, pt. 1, chap. 13, title 1, 2 4, subdiv. 3, and chap. 410, Laws of 1882, sec. 1 Revised Stat., 7 ed., 1882, pt. 1, chap. 13, title 1, 9 4, subdiv. 3, and chap 410, Laws of 1882, sec. 82 City property. Chap. 410, Laws of 1882, sec. 827. " Chap. 410, Laws of 1882, sec. 827.
ynagogue irst Union Presbyterian Church. Iew York City ierman Lutheran Church. Iew York City iethodist Church. iethodist Church. Iew York City iethodist Church. Iethodist Church. Ieth	188.4 x 99.11 38.4 ¹ / ₂ x irreg. 63 x 100.8 ¹ / ₃ 105 x 100.8 ¹ / ₃ 105 x 100.8 ¹ / ₃ 105 x 100 105 x 100 150 x 100 150 x 100 150 x 100.11 125 x 90.11 125	150 x 80 35 x 100 50 x 70 80 x 90 25 x 70 80 x 90 30 x 70 51.13 x 36 200 x 100.11 100 x 68.11 25 x 36 130 x 100 60 x 150 50 x 100 25 x 75 50 x 100 25 x 45 60 x 100 25 x 45 60 x 100 25 x 45 60 x 100	18,817 10,303,386 4,428 6,344 10,070 3,272 8,056 5,146 21,192 4,523 17,155 25,229 26,187 2,523 4,996 2,230 28,975 4,996	Public School.	SEC 377 377 378 378 378 378 396 396 396 396 402 405 405 405 405 405 405 405 405	OND VOLU 8 20 to 22 7 to 10 24 25 to 27 65,66 13 to 10 65 10 to 24 40% 10 to 25 10 to 24 10 to 25 10 to 25 13,14	ME. North side 86th street Northeast cor. 86th st, and Lexing'n ave. North side 87th street " ro8 and 110 East 88th street Northwest corner ro6th st. and Lexing'n ave. South side ro6th street Northeast cor. 111 st. and Lexing'n ave. South side 112th street North side 112th street	125,000 \$3,972,500 \$20,000 45,000 95,000 17,000 06,000 5,000 175,003 175,003 175,003 175,003 10,000 10,000 10,000 10,000 20,000 11,000 20,000 11,000 20,000 11,000 20,000 11,000 20,000 11,000 20,000 11,000 20,000 11,000 20,000 11,000 20,000 11,000 20,000 11,000 10,00	Revised Stat., 7 ed., 1882, pt. 1, chap. 13, title 1, 4, subdiv. 3, and chap. 410, Laws of 1882, sec., Revised Stat., 7 ed., 1882, pt. 1, chap. 13, title 1, 4, subdiv. 3, and chap 410, Laws of 1882, sec. 8 City property. Chap. 410, Laws of 1882, sec. 827. City property. " Chap. 410, Laws of 1882, sec. 827. " Chap. 410, Laws of 1882, sec. 827. " City property. Chap. 410, Laws of 1882, sec. 827. " Chap. 410, Laws of 1882, sec. 827. " City property. Chap. 410, Laws of 1882, sec. 827. " Chap. 410, Laws of 1882, sec. 827. "
" ynagogue irst Union Presbyterian Church. 'ew York City 'ew York City 'ew York City '' t. Cecelia's Church Iethodist Church 'ew York City '' t. Paul's Church 'ew York City '' '' '' '' '' '' '' '' '' '' '' ''	188.4 x 99.11 38.4 ¹ / ₂ x irreg. 63 x 100.8 ¹ / ₃ 107 x 100.8 ¹ / ₃ 107 x 100.8 ¹ / ₃ 105 x 100.1 ¹ / ₁ 125 x 100.1 ¹ / ₁ 125 x 100.1 ¹ / ₁ 125 x 99.1 ¹ / ₂ 25 x 99.1 ¹¹ / ₂ 25 x 99.1 ¹ / ₂ 25 x 100.1 ¹ / ₂	150 x 80 35 x 100 50 x 70 80 x 90 25 x 70 30 x 100 120 x 100 130 x 100 130 x 100 25 x 75 50 x 100 25 x 45 50 x 100 25 x 80	18,817 10,303,386 4,428 6,344 10,070 3,272 8,056 5,146 21,192 15,137 25,229 26,187 2,523 4,996 2,250 25,229 26,187 2,523 4,996 2,250 25,229 26,187 2,523 4,995 2,350 2,350 2,350 2,350 2,350 2,350 2,350 2,350 2,523 4,995 2,350 2,350 2,350 2,523 4,995 2,350 2,523 2,525 2,555 2	Public School Religious Public School Religious Religious Religious Public School "" Religious Public School Religious "" Engine-house Station-house Engine-house Religious	SEC 377 377 378 378 378 378 378 396 396 396 396 396 396 402 402 402 402 402 402 402 402	OND VOLU: 8 20 to 22 7 to to 24 25 to 27 65, 66 13 to 27 65, 66 13 to 27 56 to 66 21 to 24 40 40 40 40 40 40 40 52 40 65 65 65 65 65 65 65 65 65 65	ME. North side 86th street. Northeast cor. 86th st. and Lexing'n ave. North side 87th street. "" ro8 and rio East 88th street . Northwest cor. togth st. and Lexing'n ave. Southwest corner ro6th st. and Lexing'n ave. South side ro6th street. Northeast cor. rith st. and Lexing'n ave. South side right street. "" right street. North side right street.	125,000 \$3,972,500 \$20,000 45,000 95,000 17,000 15,000 50,000 110,000 110,000 110,000 110,000 110,000 110,000 85,000 13,000 13,000	Revised Stat., 7 ed., 1882, pt. 1, chap. 13, title 1, 2 4, subdiv. 3, and chap. 410, Laws of 1852, sec. 1 Revised Stat., 7 ed., 1882, pt. 1, chap. 13, title 1, 4, subdiv. 3, and chap 410, Laws of 1882, sec. 82 City property. Chap. 410, Laws of 1882, sec. 827. " Chap. 410, Laws of 1882, sec. 827.
ynagogue irst Union Presbyterian Church. iew York City iew York City iew York City t. Cecelia's Church terman Baptist Church iew York City t. Paul's R. Church iew York City t. Church iew York City t. Andrew's Church iew York City ew York City iew York City	188.4 x 99.11 38.4 ¹ / ₂ x irreg. 63 x 100.8 ¹ / ₃ 100 x 100.8 ¹ / ₃ 100 x 100.8 ¹ / ₃ 105 x 100 105 x 100 105 x 100 105 x 100 105 x 100.11 125 x 100.11 125 x 100.11 125 x 100.11 125 x 100.11 125 x 100.11 125 x 99.11 50 x 99.11 50 x 99.11 50 x 99.11 51 x 90.11 52 x 90.11 53 x 90.11 54 x 90.11 55 x 90.1	35 x 100 50 x 70 80 x 90 25 x 70 80 x 90 25 x 70 80 x 90 25 x 70 50 x 100.11 100 x 100.11 100 x 100.11 25 x 100 130 x 100 60 x 150 50 x 100 25 x 75 50 x 100 25 x 80 41 x 60 25 x 80 40 x 100	18,817 10,303,386 4,428 6,344 10,070 3,272 8,056 5,146 21,192 4,523 17,155 25,229 26,187 2,523 4,996 2,230 28,075 4,996 2,230 28,075 4,996 2,523 6,260	Public School Religious Public School Religious Religious Public School Religious "" Religious "" Engine-house Station-house Religious "" Engine-house Religious "" Engine-house Religious "" Engine-house Religious ""	SEC 377 378 378 378 378 396 396 402 405 402 405 402 405 402 408 408 408 408 404 408 402 415 415 415 415 417 418 395 471	OND VOLU: 8 20 to 22 7 to 10 24 25 to 27 65,66 13 to 27 56 to 66 21 to 24 25 to 27 65,66 13 to 27 56 to 66 21 to 24 20 to 20 62 to 66 66 60 to 10 62 to 66 36 62 49 to 50 72 5 13,14 29 29 20 13,14 29 20 20 13,14 20 13,14 20 12,14 13,14 14 14 14 15 15 15 15 15 15 15 15 15 15	ME. North side 86th street Northeast cor, 86th st. and Lexing'n ave. North side 87th street "" ro8 and rio East 88th street Northwest corner ro6th st. and Lexing 'n ave. South west corner ro6th st. and Lexing 'n ave. South side ro6th street Northeast cor. rirth st. and Lexing 'n ave. South side right street North side right street North side right street North side right street	125,000 \$3,972,500 \$20,000 45,000 95,000 17,000 50,000 175,000 175,000 175,000 175,000 10,000 10,000 10,000 110,000 25,000 110,000 25,000 25,000 13,000 85,000 13,000 85,000 13,000 13,000 10	Revised Stat., 7 ed., 1882, pt. 1, chap. 13, title 1, 2 4, subdiv. 3, and chap. 410, Laws of 1852, sec. 1 Revised Stat., 7 ed., 1882, pt. 1, chap. 13, title 1, 4, subdiv. 3, and chap 410, Laws of 1882, sec. 82 City property. " Chap. 410, Laws of 1882, sec. 827. " " Chap. 410, Laws of 1882, sec. 827. " Chap. 410, Laws of 1882, sec. 827. " " Chap. 410, Laws of 1882, sec. 827. " Chap. 410, Laws of 1882, sec. 827. " " Chap. 410, Laws of 1882, sec. 827. " Chap. 410, Laws of 1882. Chap. 41
ynagogue irst Union Presbyterian Church. ew York City ew York City t. Cecelia's Church tethodist Church ew York City Paul's R. C. Church wy York City Paul's R. C. Church ew York City autch Reformed Church ew York City autch Reformed Church ew York City autch Reformed Church ew York City autch Reformed Church autch Reformed Church a	188.4 x 99.11 38.4 ¹ / ₂ x irreg. 63 x 100.8 ¹ / ₃ 105 x 100.8 ¹ / ₃ 105 x 100.8 ¹ / ₃ 105 x 100 105 x 100 150 x 100 150 x 100 150 x 100 150 x 100 150 x 100.11 125 x 10	150 x 80 35 x 100 50 x 70 80 x 90 25 x 70 80 x 90 25 x 70 30 x 70 51.13 x 36 200 x 100.11 100 x 68.11 25 x 36 130 x 100 60 x 150 50 x 150 50 x 150 50 x 100 25 x 45 60 x 100 40 x 100 40 x 100	18,817 10,303,386 4,428 6,344 10,070 3,272 8,056 5,146 21,102 15,137 6,802 25,229 15,137 6,802 25,233 4,906 2,523 4,906 2,523 6,260 30,883 {	Public School Religious Public School Engine-house Religious Religious Religious r Engine-house Station-house Engine-house Religious Engine-house Religious Rel	SEC 377 378 378 378 378 378 396 396 402 405 408 408 408 408 408 404 412 417 418 395 417 417 417 417 417 417 417 417	OND VOLU 8 20 to 22 7 to 10 24 25 to 27 65,66 13 to 16 56 to 65 56 to 10 62 to 66 21 to 24 40/2 to 46 40/2 to 46 62 to 66 52 40 0 50 5 13,14 20 20 to 22 5 13,14 20 20 to 22 6 to 11 62 to 67	ME. North side 86th street	125,000 \$3,972,500 \$20,000 45,000 95,000 17,000 25,000 15,000 175,000 175,000 110,000 110,000 110,000 110,000 110,000 110,000 110,000 20,000 13,000 85,000 20,000 13,000 13,000 13,000 13,000 13,000 13,000 13,000 13,000 13,000 13,000 13,000 13,000 13,000 10,000	Revised Stat., 7 ed., 1882, pt. 1, chap. 13, title 1, 4, subdiv. 3, and chap. 470, Laws of 1882, sec. 3 Revised Stat., 7 ed., 1882, pt. 1, chap. 13, tile 1, 4, subdiv. 3, and chap 410, Laws of 1882, sec. 8 City property. Chap. 410, Laws of 1882, sec. 827. """"""""""""""""""""""""""""""""""""
ynagogue irst Union Presbyterian Church. ew York City ew York City ew York City Cecelia's Church ethodist Church ew York City paul's R. C. Church ew York City utch Reformed Church ew York City fan wyrk Church ew York City ebriate Asylum agdalen Asylum	188.4 x 99.11 38.4 ¹ / ₂ x irreg. 63 x 100.8 ¹ / ₃ 100 x 100.8 ¹ / ₃ 32.6 x 100.8 ¹ / ₃ 80 x 100.8 ¹ / ₃ 105 x 100 105 x 100 105 x 100 105 x 100 1150 x 168.11 25 x 100.11 125 x 100.	35 x 100 50 x 70 80 x 90 25 x 70 80 x 90 25 x 70 80 x 90 25 x 70 80 x 90 30 x 70 51.13 x 36 200 x 100.11 100 x 160.11 50 x 100 25 x 45 60 x 100 25 x 80 90 x 00 25 x 80 25 x 80 <tr td=""></tr>	18,817 10,303,386 4,428 6,344 10,070 3,272 8,056 5,140 21,192 4,533 15,137 6,892 2,523 17,155 25,229 26,187 2,523 4,996 2,523 4,996 2,523 6,266 30,883 16,549	Public School.	SECC 377 378 378 378 378 396 396 396 396 402 405 402 405 402 405 402 405 404 415 416 417 418 395 471 417 418 395 471 473 473 473	OND VOLU 8 20 to 22 7 to 10 24 25 to 27 65; 66 13 to 17 65 to 66 56 to 16 62 to 24 40 40 40 40 40 52 to 46 62 to 66 62 10 50 62 10 50 72 5 13, 14 29 20 to 22 6 to 11 62 to 67 20 to 26	ME. North side 86th street	125,000 \$3,972,500 \$20,000 45,000 95,000 17,000 17,000 50,000 110,000 110,000 110,000 110,000 110,000 110,000 110,000 110,000 110,000 110,000 13,000 85,000 13,000 13,000 130,000	Revised Stat., 7 ed., 1882, pt. 1, chap. 13, title 1, 2 4, subdiv. 3, and chap. 410, Laws of 1882, sec. 8 Revised Stat., 7 ed., 1882, pt. 1, chap. 13, title 1, 5 4, subdiv. 3, and chap 410, Laws of 1882, sec. 82 City property. """"""""""""""""""""""""""""""""""""
ynagogue irst Union Presbyterian Church. ew York City ew York City ew York City Cecelia's Church ethodist Church ew York City paul's R. C. Church ew York City utch Reformed Church ew York City autor Reformed Church ew York City in the second church ew York City ebriate Asylum agdalen Asylum in Luke's Home	188.4 x 99.11 38.4 ¹ / ₂ x irreg. 63 x 100.8 ¹ / ₃ 100 x 100.8 ¹ / ₃ 32.6 x 100.8 ¹ / ₃ 32.6 x 100.8 ¹ / ₃ 50 x 100.8 ¹ / ₃ 50 x 100.8 ¹ / ₃ 50 x 100.8 ¹ / ₃ 150 x 100 155 x 100 155 x 100.11 125 x 100.11 1	35 x 100 50 x 70 80 x 90 25 x 70 80 x 100 100 x 100.11 25 x 36 130 x 100 50 x 100 25 x 75 50 x 99.11 25 x 80 40 x 100 41 x 60 40 x 100 60 x 75 75 x 80 65 x 80	18,817 10,303,386 4,428 6,344 10,070 3,272 8,056 5,146 21,192 15,137 0,892 25,233 17,155 25,229 26,187 2,533 4,996 2,533 4,995 4,9	Public School Religious Public School Engine-house Religious "" Religious "" Religious "" Religious "" Engine-house Station-house Engine-house Religious "" Engine-house Religious "" Engine-house Religious "" Engine-house Religious "" Engine-house Religious "" Charity Religious	SECC 377 378 378 378 378 396 396 396 396 402 405 402 405 402 405 402 405 404 415 416 417 418 395 471 417 418 395 471 473 473 473	OND VOLU 8 20 to 22 7 to 10 24 25 to 27 65,66 13 to 24 25 to 27 56 to 50 61 to 66 21 to 24 21 to 24 40 40 24 25 to 46 6 to 10 62 to 66 36 62 40 50 72 5 13,14 29 20 to 22 6 to 11 62 to 67 20 to 20 24 to 28	ME. North side 86th street	125,000 \$3,972,500 45,000 95,000 15,000 15,000 175,000 175,000 175,000 175,000 175,000 175,000 170,000 110,000 110,000 110,000 110,000 110,000 13,000 13,000 13,000 130,000 40,000	Revised Stat., 7 ed., 1882, pt. 1, chap. 13, title 1, 9 4, subdiv. 3, and chap. 410, Laws of 1882, sec. 8 Revised Stat., 7 ed., 1882, pt. 1, chap. 13, title 1, 9 4, subdiv. 3, and chap 410, Laws of 1882, sec. 8 City property. Chap. 410, Laws of 1882, sec. 827. """"""""""""""""""""""""""""""""""""
ynagogue	188.4 x 99.11 38.4 ¹ / ₂ x irreg. 63 x 100.8 ¹ / ₃ 100 x 100.8 ¹ / ₃ 32.6 x 100.8 ¹ / ₃ 32.6 x 100.8 ¹ / ₄ 80 x 100.8 ¹ / ₄ 105 x 100 105 x 100 105 x 100 105 x 100 105 x 100.11 125	150 x 80 35 x 100 50 x 70 80 x 90 25 x 70 80 x 90 25 x 70 80 x 90 25 x 70 30 x 70 30 x 100 200 x 100 100 x 100 25 x 36 130 x 100 25 x 45 50 x 100 25 x 80 40 x 100 40 x 100 40 x 100 40 x 80 42 x 63	18,817 10,303,386 4,428 6,344 10,070 3,272 8,056 5,146 21,102 15,137 6,892 2,523 17,155 25,229 26,187 2,523 4,996 2,323 6,260 30,883 16,549 11,983 5,7504	Public School Religious Public School Religious Religious Public School Religious Religious """""""""""""""""""""""""""""""""	SEC 377 378 378 378 378 378 396 402 405 402 405 402 404 408 408 402 404 408 402 405 412 417 418 395 477 477 478 395 478 396 402 405 405 405 405 405 405 405 405	OND VOLU 8 20 to 22 7 to 10 24 25 to 27 65,66 13 to 16 56 to 16 62 to 66 21 to 24 24 25 to 27 5 13,14 29 20 to 22 6 to 11 62 to 26 24 to 28 19 to 24 1 to 3	ME. North side 86th street	125,000 \$3,972,500 45,000 95,000 15,000 15,000 15,000 50,000 10,000 110,000 110,000 110,000 110,000 110,000 110,000 110,000 13,000 10,000 13,000 13,000 10	Revised Stat., 7 ed., 1882, pt. 1, chap. 13, title 1, 4, subdiv. 3, and chap. 410, Laws of 1852, sec. 8 Revised Stat., 7 ed., 1882, pt. 1, chap. 13, title 1, 4, subdiv. 3, and chap 410, Laws of 1852, sec. 8 City property. Chap. 410, Laws of 1852, sec. 827. Chap. 410, Laws of 1852, sec. 827. City property. Chap. 410, Laws of 1852, sec. 827. City property. Chap. 410, Laws of 1852, sec. 827. Chap. 410, Laws of 1852, sec. 827. Chap. 410, Laws of 1852, sec. 827. City property. Chap. 410, Laws of 1852, sec. 827.
ynagogue irst Union Presbyterian Church. Iew York City ierman Lutheran Church Iew York City if Cecelia's Church Iethodist Church Iethodist Church Iew York City t. Paul's R. C. Church Iew York City if Constant Church Iew York City if Church Iew York City if Church Iew York City Internan Lutheran Church Iew York City Internan Consegnational Church Iarlem Congregational Church	188.4 x 99.11 38.4 ¹ / ₂ x irreg. 63 x 100.8 ¹ / ₃ 100 x 100.8 ¹ / ₃ 100 x 100.8 ¹ / ₃ 101 x 100.8 ¹ / ₃ 105 x 100.11 125 x 100.11 125 x 100.11 125 x 100.11 125 x 100.11 125 x 99.11 25 x 99.11 25 x 99.11 25 x 99.11 25 x 99.11 25 x 99.11 153.4 x 100.8 ¹ / ₃ 153.4 x 100.8 ¹ / ₃ 153.5 x 100.8 ¹ /	150 x 80 35 x 100 50 x 70 50 x 70 80 x 90 25 x 70 30 x 70 51.13 x 36 200 x 100.11 100 x 68.11 25 x 36 130 x 100.11 100 x 68.11 25 x 36 130 x 100.11 50 x 100 25 x 36 50 x 100 25 x 100 41 x 60 25 x 80 40 x 100 60 x 75 75 x 80 65 x 80 65 x 63	18,817 10,303,386 4,428 6,344 10,070 3,272 8,056 5,146 21,192 15,137 0,892 25,229 26,187 2,523 4,996 2,523 4,996 2,523 6,260 30,883 16,549 11,983 9,048 16,549 11,983 9,054 2,523 0,002	Public School	SECC 3777 3778 3788 3788 3788 3788 3788 37	0ND VOLU 8 20 to 22 7 to 10 24 25 to 27 65, 66 13 to 17 56 to 60 61 to 66 10 to 24 40 40 2 to 46 6 to 10 62 to 66 62 40 to 50 49 to 50 49 to 50 72 13, 14 29 20 to 22 6 to 11 62 to 27 20 to 22 6 to 11 62 to 28 19 to 24	ME. North side 86th street Northeast cor. 86th st, and Lexing'n ave. North side 87th street "" "" "" "" "" "" "" "" "" "" ""	125,000 \$3,972,500 45,000 95,000 17,000 25,000 15,000 175,000 50,000 175,000 110,000 110,000 110,000 110,000 110,000 110,000 13,000 85,000 20,000 13,000 13,000 130,000 100,000 10	Revised Stat., 7 ed., 1882, pt. 1, chap. 13, title 1, 2 4, subdiv. 3, and chap. 410, Laws of 1852, sec. 8 Revised Stat., 7 ed., 1882, pt. 1, chap. 13, title 1, 4, subdiv. 3, and chap 410, Laws of 1852, sec. 82 City property. Chap. 410, Laws of 1852, sec. 827. """"""""""""""""""""""""""""""""""""
ynagogue irst Union Presbyterian Church. iew York City iew York City iew York City iew York City iew York City t. Cecelia's Church iew York City iew York City iew York City iew York City iew York City iew York City Lutch Reformed Church iew York City iew York City Lutheran Church iew York City iew York Presbytery iarlem Congregational Church iew York Presbyterin iew York Presbyterin	188.4 x 99.11 38.4 ¹ / ₂ x irreg. 63 x 100.8 ¹ / ₃ 100 x 100.8 ¹ / ₃ 32.6 x 100.8 ¹ / ₃ 32.6 x 100.8 ¹ / ₃ 105 x 100 105 x 100 105 x 100 105 x 100 105 x 100 100 x 68.11 25 x 100.11 125 x 100.11 125 x 100.11 125 x 100.11 125 x 100.11 125 x 100.11 125 x 99.11 25 x 99.11 25 x 99.11 25 x 99.11 25 x 100.11 153.4 x 108.8 ¹ / ₃ 153.4 x 108.8 ¹ / ₃ 153.2 x 100 120 x irreg. 75.2 x 100 25 x 100.11 100 x 99.11 100 x 99.11 100 x 99.11 100 x 99.11 100 x 100.11 100 x 100.11 100 x 100.11 100 x 99.11 100 x 99.11 100 x 99.11 100 x 100.11 100 x 100.11	150 x 80 35 x 100 50 x 70 80 x 90 25 x 70 80 x 90 25 x 70 80 x 90 25 x 70 50 x 100 100 x 100.11 100 x 100.11 25 x 36 130 x 100 50 x 150 50 x 150 50 x 100 41 x 60 25 x 80 40 x 100 60 x 75 75 x 80 42 x 63 75 x 80 42 x 63 75 x 100 </td <td>18,817 10,303,386 4,428 6,344 10,070 3,272 8,056 5,146 21,192 15,137 6,892 2,523 17,155 25,229 26,187 2,523 4,996 2,523 4,996 2,523 4,995 4,99</td> <td>Public School</td> <td>SEC 377 378 378 378 378 396 396 402 405 402 405 402 405 415 415 415 417 418 413 473 473 473 473 474 494 494 494 494 516 516 516 517 518 518 518 518 518 518 518 518</td> <td>OND VOLU 8 20 to 22 7 to 10 24 25 to 27 65,66 13 to 24 25 to 27 56 to 66 21 to 24 21 to 24 40 40 24 25 to 36 6 to 10 62 to 66 36 62 40 50 72 5 13,14 29 20 to 22 6 to 11 62 to 67 20 to 22 6 to 11 62 to 67 20 to 20 24 to 28 19 to 24 1 to 3 5 12 to 15 5 1</td> <td>ME. North side 86th street</td> <td>125,000 \$3,972,500 45,000 95,000 15,000 175,000 175,000 175,000 10,000 10,000 10,000 10,000 10,000 10,000 10,000 10,000 13,000 10,000 13,000 10,000</td> <td>Revised Stat., 7 ed., 1882, pt. 1, chap. 13, title 1, 4, subdiv. 3, and chap. 410, Laws of 1852, sec. 1 4, subdiv. 3, and chap. 410, Laws of 1852, sec. 8 City property. Chap. 410, Laws of 1852, sec. 827. City property. Chap. 410, Laws of 1882, sec. 827. Chap. 410, Laws of 1882, pt. 1, chap. 13, title 1, sec subdiv. 4. Rev. Stat., 7 ed., 1882, pt. 1, chap. 13, title 1, sec subdiv. 4. Chap. 410, Laws of 1882, sec. 827. Chap. 410, Laws of 1882, sec. 827.</td>	18,817 10,303,386 4,428 6,344 10,070 3,272 8,056 5,146 21,192 15,137 6,892 2,523 17,155 25,229 26,187 2,523 4,996 2,523 4,996 2,523 4,995 4,99	Public School	SEC 377 378 378 378 378 396 396 402 405 402 405 402 405 415 415 415 417 418 413 473 473 473 473 474 494 494 494 494 516 516 516 517 518 518 518 518 518 518 518 518	OND VOLU 8 20 to 22 7 to 10 24 25 to 27 65,66 13 to 24 25 to 27 56 to 66 21 to 24 21 to 24 40 40 24 25 to 36 6 to 10 62 to 66 36 62 40 50 72 5 13,14 29 20 to 22 6 to 11 62 to 67 20 to 22 6 to 11 62 to 67 20 to 20 24 to 28 19 to 24 1 to 3 5 12 to 15 5 1	ME. North side 86th street	125,000 \$3,972,500 45,000 95,000 15,000 175,000 175,000 175,000 10,000 10,000 10,000 10,000 10,000 10,000 10,000 10,000 13,000 10,000 13,000 10,000	Revised Stat., 7 ed., 1882, pt. 1, chap. 13, title 1, 4, subdiv. 3, and chap. 410, Laws of 1852, sec. 1 4, subdiv. 3, and chap. 410, Laws of 1852, sec. 8 City property. Chap. 410, Laws of 1852, sec. 827. City property. Chap. 410, Laws of 1882, sec. 827. Chap. 410, Laws of 1882, pt. 1, chap. 13, title 1, sec subdiv. 4. Rev. Stat., 7 ed., 1882, pt. 1, chap. 13, title 1, sec subdiv. 4. Chap. 410, Laws of 1882, sec. 827. Chap. 410, Laws of 1882, sec. 827.
ynagogue irst Union Presbyterian Church. Iew York City ierman Lutheran Church Iew York City ierman Baptist Church Iethodist Church Iethodist Church ierman Baptist Church Iethodist Church iew York City with Reformed Church iew York City iew York City Landrew's Church iew York City iethodist Church iethodist Church iarlem M.E. Church iarlem M.E. Church ist Sants' Church ist Sants	188.4 x 99.11 38.4 ¹ / ₂ x irreg. 63 x 100.8 ¹ / ₃ 100 x 100.8 ¹ / ₃ 32.6 x 100.8 ¹ / ₃ 32.6 x 100.8 ¹ / ₄ 105 x 100 105 x 100 105 x 100 105 x 100 105 x 100 100 x 68.11 25 x 100.11 125 x 100.11 125 x 100.11 125 x 100.11 125 x 100.11 125 x 99.11 25 x 99.11 25 x 99.11 25 x 99.11 25 x 99.11 25 x 100.8 ¹ / ₄ 153.4 x 100.8 ¹ / ₄ 153.2 x 100.11 100 x 99.11 100 x 99.11	150 x 80 35 x 100 50 x 70 80 x 90 25 x 70 80 x 90 25 x 70 80 x 90 25 x 70 50 x 100 100 x 100.11 100 x 100 50 x 100 50 x 100 50 x 100 25 x 4.5 50 x 100 41 x 60 25 x 80 40 x 100 41 x 60 42 x 63 75 x 80 42 x 63 75 x 80 500 x 25	18,817 10,303,386 4,428 6,344 10,070 3,272 8,056 5,146 21,192 15,137 0,523 17,155 25,229 26,187 2,523 4,996 2,523 4,995 4,99	Public School Religious Public School Engine-house Religious "" Religious "" Religious "" Religious "" Engine-house Station-house Engine-house Religious "" Engine-house Religious "" Engine-house Religious "" Engine-house Religious "" Engine-house Religious "" Charity Religious "" Charity Religious ""	SEC 377 378 378 378 378 396 396 402 405 402 404 408 408 408 408 408 408 408	OND VOLU: 8 20 to 22 7 to 10 24 25 to 27 7 to 10 56 to 60 13 to 17 56 to 60 61 to 66 21 to 24 40 40 40 40 40 40 40 50 to 10 62 to 66 36 62 40 5 13, 14 20 20 to 22 6 to 11 62 to 67 20 to 20 24 to 28 19 to 24 1 to 3 5 12 to 15 20 to 24	ME. North side 86th street	125,000 \$3,972,500 45,000 95,000 17,000 15,000 17,000 5,000 100,000 110,000 110,000 110,000 110,000 110,000 110,000 110,000 110,000 110,000 110,000 130,000 130,000 135,000 15,000 135,000 135,000 12,000 12,000 135,000 12,000 12,000 12,000 12,000 12,000 12,000 12,000 12,000 12,000 11,000 12,000 11,000 1	Revised Stat., 7 ed., 1882, pt. 1, chap. 13, title 1, 4, subdiv. 3, and chap. 410, Laws of 1882, sec., Revised Stat., 7 ed., 1882, pt. 1, chap. 13, title 1, 4, subdiv. 3, and chap 410, Laws of 1882, sec. 8 City property. " Chap. 410, Laws of 1882, sec. 827. " " Chap. 410, Laws of 1882, pt. 1, chap. 13, title 1, sec subdiv. 4. { Rev. Stat., 7 ed., 1882, pt. 1, chap. 13, title 1, sec subdiv. 4. Chap. 410, Laws of 1882, pt. 1, chap. 13, title 1, sec subdiv. 4. " Chap. 410, Laws of 1882, pt. 1, chap. 13, title 1, sec subdiv. 4. " Chap. 410, Laws of 1882, sec. 827.
ynagogue irst Union Presbyterian Church. few York City erman Lutheran Church ew York City (a. Cecelia's Church tethodist Church ew York City t. Paul's R. C. Church ew York City and the formed Church ew York City and the formed Church ew York City t. Lutheran Church ew York City ferman Lutheran Church ew York City ferman Lutheran Church ew York City and the formed Church ew York City ferman Lutheran Church ew York City ferman Lutheran Church ew York Presbytery arlem Congregational Church arlem M. E. Church ourth Unitarian Church Il Sants' Church	188.4 x 99.11 38.4 ¹ / ₂ x irreg. 63 x 100.8 ¹ / ₃ 100 x 100.8 ¹ / ₃ 100 x 100.8 ¹ / ₄ 80 x 100.8 ¹ / ₄ 105 x 100 105 x 100 105 x 100 105 x 100 1150 x 100.11 125 x 100.11 125 x 100.11 125 x 100.11 125 x 100.11 125 x 99.11 25 x 99.11 25 x 100.12 153.4 x 100.8 ¹ / ₄ 153.4 x 100.8 ¹ / ₄ 150 x 99.11 100 x 99.11 110 x 99.11	35 x 100 50 x 70 80 x 90 25 x 70 80 x 90 25 x 70 80 x 90 25 x 70 50 x 100 100 x 100.11 100 x 68.11 25 x 36 130 x 100 60 x 150 50 x 99.11 25 x 45 60 x 75 75 x 80 40 x 100 exten. 60 x 75 75 x 80 40 x 100 exten. 60 x 75 75 x 80 42 x 63 75 x 125 20 x 65 Covered	18,817 10,303,386 4,428 6,344 10,070 3,272 8,056 5,146 21,192 15,137 0,892 15,137 25,229 26,187 2,523 17,155 25,229 26,187 2,523 4,996 2,533 4,996 2,534 4,996 2,535 2,536 4,996 2,536 2,536 2,536 2,536 2,537 2,537 2,538 2,538 2,538 2,538 2,538 2,538 2,538 2,538 2,538 2,538 2,538 2,538 2,538 2,538 2,538 2,538 2,548 2	Public School Public School Public School Religious Public School Religious Public School a Public School Religious a Public School Religious Charity Reformatory Charity Reformatory a a a a a a a a a a a a a	SECC 377 378 378 378 378 378 378 378	OND VOLU 8 20 to 22 7 to 10 24 25 to 27 65, 66 13 to 17 56 to 66 61 to 66 13 to 24 40 40 40 2 to 46 6 to 10 62 to 66 62 to 66 62 9 to 50 49 to 50 72 5 13, 14 29 20 to 22 6 to 11 62 to 67 20 to 22 6 to 11 62 to 67 20 to 23 1 to 35 12 to 15 20 to 24 1 to 35 12 to 15 20 to 24 24 5 12 to 15 20 to 24 24 5 12 to 15 20 to 24 24 5 20 to 24 24 5 5 5 5 5 5 5 5 5 5 5 5 5 5 5 5 5	ME. North side 86th street	125,000 \$3,972,500 45,000 95,000 17,000 25,000 17,000 5,000 10,000 5,000 110,000 25,000 110,000 20,000 110,000 20,000 13,000 10,000	Revised Stat., 7 ed., 1882, pt. 1, chap. 13, title 1, 2 4, subdiv. 3, and chap. 410, Laws of 1852, sec. 1 Chap. 410, Laws of 1852, 11, chap. 13, title 1, 4 (ity property. """"""""""""""""""""""""""""""""""""
ynagogue	188.4 x 99.11 38.4 ¹ / ₂ x irreg. 63 x 100.8 ¹ / ₃ 100 x 100.8 ¹ / ₃ 100 x 100.8 ¹ / ₃ 105 x 100 105 x 100.11 125 x 90 145 x 100.13 153.4 x 100.8 ¹ / ₃ 153.4 x 100.8 ¹ / ₃ 164.5 ¹ / ₃ x 100.9 ¹ / ₃ 164.5 ¹ / ₃ x 100.8 ¹ / ₃ 164.5 ¹ / ₃ x 100.9 ¹ / ₃ 164.5 ¹ / ₃ x 100.9 ¹ / ₃ 164.5 ¹ / ₃ x 100.9 ¹ / ₃ 160 x 99.11 160 x 99.11 110 x 99.11 1	150 x 80 35 x 100 50 x 70 80 x 90 25 x 70 80 x 90 25 x 70 80 x 90 25 x 70 50 x 100 100 x 100.11 100 x 100 50 x 100 50 x 100 50 x 100 25 x 4.5 50 x 100 41 x 60 25 x 80 40 x 100 41 x 60 42 x 63 75 x 80 42 x 63 75 x 80 500 x 25	18,817 10,303,386 4,428 6,344 10,070 3,272 8,056 5,146 21,192 4,523 17,155 25,229 26,187 2,523 4,996 2,523 25,229 26,187 2,523 4,996 2,523 2,523 4,996 2,523 2,5	Public School Religious Public School Engine-house Religious "" Religious "" Religious "" Religious "" Engine-house Station-house Engine-house Religious "" Engine-house Religious "" Engine-house Religious "" Engine-house Religious "" Engine-house Religious "" Charity Religious "" Charity Religious ""	SEC 377 378 378 378 378 378 378 396 402 405 402 405 402 405 402 405 402 405 402 405 402 405 402 405 402 405 402 405 405 407 407 407 407 407 407 407 407	OND VOLU: 8 20 to 22 7 to 10 24 25 to 27 7 to 10 56 to 50 56 to 50 56 to 10 62 to 66 36 40 1/2 to 46 40 1/2 to 46 40 1/2 to 46 52 to 50 62 40 1/2 to 46 36 62 40 to 10 62 to 67 20 20 to 22 6 to 11 62 to 67 20 to 22 6 to 11 62 to 67 20 to 22 6 to 11 52 to 26 24 to 28 19 to 24 1 to 3 5 12 to 15 20 to 24	ME. North side 86th street	125,000 \$3,972,500 \$20,000 45,000 95,000 17,000 15,000 175,000 10,000	Revised Stat., 7 ed., 1882, pt. r, chap. r3, title r, s 4, subdiv. 3, and chap. 410, Laws of r852, sec. 1 City property. Chap. 410, Laws of 1882, sec. 827. City property. Chap. 410, Laws of 1882, sec. 827. Chap. 410, Laws of 1882, pt. 1, chap. 13, title 1, sec subdiv. 4. Subdiv. 4. Chap. 410, Laws of 1882, pt. 1, chap. 13, title 1, sec subdiv. 4. Chap. 410, Laws of 1882, pt. 1, chap. 13, title 1, sec subdiv. 4. Chap. 410, Laws of 1882, pt. 1, chap. 13, title 1, sec subdiv. 4. Chap. 410, Laws of 1882, sec. 827.
magogue	188.4 x 99.11 38.4 ¹ / ₂ x irreg. 63 x 100.8 ¹ / ₃ 100 x 100.8 ¹ / ₃ 100 x 100.8 ¹ / ₃ 105 x 100 105 x 100.11 125 x 90 145 x 100.13 153.4 x 100.8 ¹ / ₃ 153.4 x 100.8 ¹ / ₃ 164.5 ¹ / ₃ x 100.9 ¹ / ₃ 164.5 ¹ / ₃ x 100.8 ¹ / ₃ 164.5 ¹ / ₃ x 100.9 ¹ / ₃ 164.5 ¹ / ₃ x 100.9 ¹ / ₃ 164.5 ¹ / ₃ x 100.9 ¹ / ₃ 160 x 99.11 160 x 99.11 110 x 99.11 1	35 x 100 50 x 70 80 x 90 25 x 70 80 x 90 25 x 70 80 x 90 25 x 70 30 x 70 50 x 100 100 x 100.11 100 x 100 130 x 100 50 x 100 25 x 75 50 x 100 25 x 75 50 x 100 41 x 60 25 x 80 40 x 100 41 x 60 25 x 80 40 x 100 42 x 63 75 x 80 65 x 80 42 x 63 75 x 55 20 x 65 Covered x 65 Covered x 65 Covered x 65 Covered x 65 X X 75	18,817 10,303,386 4,428 6,344 10,070 3,272 8,056 5,146 21,192 15,137 6,892 25,229 26,187 2,523 4,996 2,523 4,996 2,523 6,260 30,883 16,549 11,983 9,048 16,549 11,983 9,048 10,549 13,180 1,998 10,991 10,995 1	Public School Religious Public School Religious Public School Religious Religious "" Religious "" Engine-house Station-house Religious "" Engine-house Religious "" Engine-house Religious "" Engine-house Religious "" Engine-house Religious "" Charity Religious "" Charity Religious "" "" "" "" "" "" "" "" ""	SEC 377 378 378 378 378 378 396 396 402 405 402 405 406 408 408 408 408 408 408 404 404	OND VOLU: 8 20 to 22 7 to 10 24 25 to 27 65, 66 13 to 10 65 to 66 21 to 24 21 to 24 24 25 to 27 5 13, 14 29 20 to 22 6 to 11 62 to 67 20 to 26 24 to 28 19 to 24 1 to 3 5 12 to 15 20 to 24 49 to 52	ME. North side 86th street	125,000 \$3,972,500 45,000 95,000 17,000 25,000 17,000 5,000 10,000 5,000 110,000 25,000 110,000 20,000 110,000 20,000 13,000 10,000	Revised Stat., 7 ed., 1882, pt. 1, chap. 13, title 1, 1 4, subdiv. 3, and chap. 410, Laws of 1852, sec. 1 chap. 410, Laws of 1852, 11, chap. 13, title 1, 1 chap. 410, Laws of 1852, sec. 827. """"""""""""""""""""""""""""""""""""

1171

HENRY G. AUTENRIETH, Deputy Tax Commissioner.

THE CITY RECORD.

MAY 27, 1885.

=

	Descri	PTION OF PROP	ERTY.		0	1			
AME OF OWNER OR OCCUPANT.	Size of Lot.	Size of Building.	Superficial Feet in Lot.	FOR WHAT PURPOSE USED.	BLOCK N	WARD NO.	STREET OR AVENUE.	Assessed Value.	REASON FOR EXEMPTION.
piscopal Church. aptist Church resbyterian Church. erman Lutheran Church. ew York City aptist Church of the Redeemer. piscopal Church. ew York City.	75 x irreg. 100 x 104.11 50 x 100.11 150 x 99.11 50 x 99.11	40 X 89 45 X 60 125 X 99.11 30 X 80 40 X 50	7.493.9 7.900	Religious. Public School. Religious. Central Park	611 615 710 714 717 723	33 to 36 36 to 38 27 to 30 9 and 10 40 to 46 53 and 54 11, 12, 522, 532	rasth street and sth avenue sth avenue raoth street rasth street rasth street rasth street rasts street from centre of Seth to south side of rroth street, between 5th and 8th avenues.	45,000 65,000 20,000 100,000 15,000 10,000 31,000,000	Chap. 410, Laws of 1882, sec. 827.
					FOU	DTH YOLUS	1P	\$31,335,000	
						RTH VOLUM		1	1
cademy Sacred Heart			79,500 92,500	Church and School	938 939	1	St. Nicholas and 9th avenues, north side 126th street	\$40,000	Chap. 410, Laws of 1882, sec. 827.
			92,500		010 020	1, 19	128th streets St. Nicholas and 9th avenues, 128th and	35,000	** **
**	4034 "		101,875	"	941	1, 19	129th streets St. Nicholas and 9th avenues, 129th and 130th streets		
"		•••••	45,050		942	r	St. Nicholas and 9th avenues, 130th and 131st streets	8,000	** **
	26 lots.		65,000 65,000		913 914	r	St. Nicholas and oth avenues, 131st and 132d streets	10,000	
			14,300	··· ···	945	1	133d streets St. Nicholas and 9th avenues, 133d and	10,000	
esbyterian Church			1	Rel gious		1	134th streets 86th street and 10th avenue]	
	25 X 100 25 X 100,81		10,071.21	44	1013	53 100		\$ 25,005	City property
ew York City	4 **			Croton Aqueduct	1018	28 28 37	goth and gist streets, gth and roth avenues gist and god streets, " gad and ggd streets, "	12,000 12,000 16,000	City property.
······································	4 "		10,000		1020 1021	37 28	93d and 94th streets, " 94th and 95th streets, "	12,000	
14 14 14	4	Brick b'lding.	10,000	******	1023	28 28 28	95th and 96th streets, " 96th and 97th streets, " 97th and 98th streets, "	12,000	n n
" ······	1		10,000	··· ····	1025	28 28	98th and 99th streets, " 99th and rooth streets, "	12,000 12,000	
11	4 "	50 X 100 23 X 100	10,001.2	Station-house and stables Croton Aqueduct		17, 18, 47, 48 28	" " " " "	50,000	
10 · · · · · · · · · · · · · · · · · · ·	4 "		10,000	Charitable	1020	28 28	rorst and road streets, " road and road streets, "	12,000 12,000	" Revised State and assess at a shap as side
ome for Aged remales		50 x 125	47:430	Croton Aqueduct		28	oth avenue, 103d and roath streets oth and 10th evenues, 103d and 104th sts.	85,000	Revised Stat., 7 ed., 1882, pt. 1, chap. 13, title sec. 4, subdiv. 4. City property.
Michael's Cemetery	59 x irreg.	30 × 75	8,700 12,614.7	Burial Religious		17 to 21	" 104th street		Revised Stat., chap 18, pt. 1, title 4, sec. 10, art. Revised Stat., 7 ed., 1882, pt. 1, chap. 13, title 1, se
ew York City		65 x 90	12,614.7	Grammar School Croton Aqueduct	1031 1031	1 to 5	10th avenue, 104th street	25,000	4, subdiv. 3, and chap. 410, Laws of 1882, sec. 8 City property.
ome for Infirm Aged Hebrews.		81 x 176	11,250 20,183.4	Charitable	1032 1032	1932 21 to 24,41 to 44	" ro5th and robth sts.	14,000 75,000	Revised Stat., 7 ed., 1882, pt. 1, chap. 13, title
ew York City	435 "		11,250	Croton Aqueduct Charitable		83% x	" rofth and ro7th sts. rioth and riith streets, gth and roth aves.		sec. 4, subdiv. 4. City property.
ake & Watts Orphan Asylum	5510 "	100 x 60	139,750 120,000		1038	1 and 64	rrith and rrith streets, " rrith and rrith streets, "	\$ 450,000	{Revised Stat., 7 ed., pt. 1, chap. 13, title 1, sec. { subdiv. 4.
ew York City	31¾ acres.		1,361,230	Park	1038 1039 1040 1041 1042 1043 1044 1045 1045 1045 1046 1047	·	110th to 123d street, 9th and 10th avenues.	1,550,000	City property.
	50 X 127		6,350		1048 1049 1045	63	rigth street and roth avenue	3,400	n Defetore i n
erman Catholic Church		40 x 80	4.938.4	Religious Church and School		29, 30 33	195th street and 9th avenue		Revised Stat., 7 ed., 1882, pt. 1, chap. 13, title 1, s 4, subdiv. 3, and chap. 410, Laws of 1882, sec. 8 Revised Stat., 7 ed., 1882, pt. 1, chap. 13, title 1, s
w York City	28 x irrog.	22 X 50	1,512	Engine-house	1053	60	Lawrence street	6,000	4, subdiv. 3, and chap. 410, Laws of 1882, sec. 8 City property.
ademy Sacred Heart	710		19,750 19,000 36,500	Church and School	1055	28, 29 23 29	ra7th and ra8th sts., 9th and roth aves ra8th and ra9th sts.,		
	10 "		27,000 61,230		1056	12 29	129th and 130th sts., "	6,500 15,000	
"	38 10 "		34:450 95,750 50,750		1057	11 29 5	130th and 131st sts., " 131st and 132d sts., "	7,500 23,000 12,000	
** ······	5410 " 183 "		135,750 45,833.4		1058	29 1	132d and 133d sts., "	32,500	Revised Stat., 7 ed., 1882, pt. 1, chap. 13, title 1, s
······································	183 "	200 X 225	45,833 145,000		1000	29 1 29	133d and 134th sts.,	13,000	4, subdiv. 3, and chap. 410, Laws of 1882, sec. 8
	4 408 "		10,000		1001	1 12	134th and 135th sts., "	3,000 24,000	
	0 11				robr	50 64 65		11,000	
		***********	58,750 15,000	"	1062 1062	1 15 16	135th and 136th sts., "	16,000	
ew York City	24.11 X 100	Brick b'lding.		Engine-house	1081	2	10th avenue, 154th and 155th streets	6,000	City property.
					1			\$3,290,500	
			1			TH VOLUM	F.	1	
nurch of the Holy Name ew York City		50 X 120 25 X 53	12,800	Religious		29 to 31	roth avenue and 97th street		Revised Stat., 7 ed, 1882, pt. 1, chap. 13, title 1, s 4, subdiv. 3, and chap. 410, Laws of 1882, sec. 8: City Property.
. Michael's Church	106.111X 151.5	45 x 65	16,200	Religious	1141	28 and 29		30,000	Revised Stat., 7 ed., 1882, pt. 1, chap. 13, title 1, s 4, subdiv. 3, and chap. 410, Laws of 1882, sec. 8
ew York Hospital	2 "		1,220 48,400	Charitable	1154	1 to 10 41 and 42 43 to 64	112th and 113th sts., 10th and 11th aves.	20,000 1,000 30,000	Chap. 410, Laws of 1882, sec. 824.
"	64 " 71 10 "	15 Buildings. Hospital & other neces-	179,750		1:55 1156	I to 64	113th and 114th sts., " 114th and 115th sts., "	165,000	
"	8710 8710	sary Build- ings.	218,500 218,500 203,000	<i>u</i> <i>u</i> <i>u</i>	1158	I	115th and 116th sts., " 116th and 117th sts., " 117th and 118th sts., "	200,000 200,000 250,000	
"	8110 " 7110 "		203,000		1100	1 2	118th and 119th sts., " 119th and 120th sts., "	200,000	" " " "
Mary's Church	70 X 100	33.10 X 75 22 X 30	2,800 7,000 11,760	Religious Charitable	1170	23 to 25 28 to 30 32 to 34	Bloomingdale road.	6,000	Revised Stat., pt. 1, chap. 13, title 1, sec. 4, subdiv Chap. 410, Laws of 1882, sec. 827. Revised Stat., pt. 1, chap. 12, title 1, sec. 4, subdiv
eltering Arms	24.11 x irreg. 25 x 76		600 1,900		1170 1170	37 1/2 40 1/2	roth avenue	2,000	Revised Stat., pt. 1, chap. 13, title 1, sec. 4, subdiv
ew York City	25 x irreg.		25,600	Engine-house	1170	40 36 33	10th avenue and 129th street Lawrence street 129th street	80,000	City property.
arish School	50 xirreg. 99.11 x 125	30 x 48 99.11 x 80	3,000		1172	37 and 38 1 to 6	131st street 11th avenue and 131st street	8,000	
nnunciation Church	118 x irreg. 129.11 x irreg.	50 x 80	11,701 27,685	Religious College ground	1173 1173	7 to 11 55 to 64 1 to 8	131st street 11th avenue	50,000	и и и и и и
anhattan College	75 x irreg. 78.6 x irreg.	Stables	7,050 5,150		1174 1174	53 to 55 59 and 60	Bloomingdale road	8,000	
ebrew Benev. Orphan Asylum	74-10 X 75 261 lots.	1	5,612 65,250 82,750	Charitable	1174	62 to 64 6 36 and 37	r36th street	10,000	" "
"	27.1 x irreg. 27.1 x irreg.	And the second	200 175		1179 1179	50 and 37 6 7	137th street 10th and 11th aves., 137th and 138th sts		
** **	27.1 x irreg. 26.0 x irreg.	Large Brick Building.	150 100 18,250		1179 1179	8 9 4½		200,000	Revised Stat., 7 ed., 1882, pt. 1, chap. 13, title 1, 5 4, subdiv. 4.

THE CITY RECORD.

	DESCRI	IPTION OF PROP	ERTY.		No.				
NAME OF OWNER OR OCCUPANT.	Size of Lot.	Size of Building.	Superficial Feet in Lot.	FOR WHAT PURPOSE Used.	BLOCK NO	WARD NO.	STREET OR AVENUE.	Assessed Value.	REASON FOR EXEMPTION.
Colored Orphan Asylum	5810 lots.	Large Brick Building	} 146,000	Charitable	1185	1 to 9,56 to 62	143d and 144th sts., roth and 11th aves	\$150,000	Revised Stat., 7 ed., 1882, pt. 1, chap. 13, title 1 sec. 4, subdiv. 4.
New York City	99 II X 100 {	50 x 80 40 x 80	9,991	Police	1193	33 to 36	roth avenue	60,000	City property.
Methodist Church	74.11 X 100		7,491	Religious	1194	34 to 36	"	50,000	Revised Stat., 7 ed., 1882, pt. 1, chap. 13, title 1, sec 4, subdiv. 3, and chap. 410, Laws of 1882, sec. 827
Trinity Cemetery	142 8 lots.		356,500	Burial {	1195	1 1	153d and 155th sts., 10th and 11th aves	260,000	Revised Stat., chap. 18, pt. 1, title 4, sec. 10, art. 1.
New York City. New York Hospital.	24 lots. 7 do " 16 " 15 do " 16 do " 15 do " 16 do	75 X 100	2,950 60,000 12,250 40,000 38,300 12,250 40,600 38,300 12,000 12,000 12,000 12,000 19,983 7,000 5,540 155,000 19,983	Hospital.	1256 1273 1273 1274 1274 1275 1276 1276 1276 1288 1307 1310 1310 1310 1310 1311 1311	17 and 29 37 and 49 30 and 29 39 29 36 and 37 72 27 to 29 to 38 r 64 1/2 65 67 64 64 1/2	12th avenue, Hudson river	35,000	City property. Chap. 410, Laws of 1882, sec. 824. """"""""""""""""""""""""""""""""""""
" New York City Presbyterian Church Deaf and Dumb Asylum St. Elizabeth's Church Presbyterian Church New York City " " Naegle Cemetery New York City	38.8 x 210 103.7 $\frac{1}{2}$ x 165 74.11 x 150 150 x 180,10 24 acres. 56 x 112.9 $\frac{1}{2}$ 175 x 107 24 acres. 25 $\frac{1}{2}$ " 8 lots. 100 x 169 175 x 99.11	50 x 75 40 x 70 40 x 70 Large b'lding. 35 x 70 40 x 60 Large b'lding. 40 x 60 35 x 60	22,500 8,120 17,100 11,237 28,475 943,440 6,261 18,725 943,440 1,210,780 20,000 16,900 15,487 3,126,640	" School Religious. Charitable Religious. {Aqueduct and High Bridge Park. Reformatory. School Burial. Park, Riverside	Farm No. 1 5 9 32, 36 43 55 ^{1/2} 5 ⁸ 60 68	57 29 29 583/2	and Dyckman and Academy streets	25,000 25,000 300.000 13,000 200,000 200,000 10,000 25,000 3,125,000	City property. Chap. 410, Laws of 1882, sec. 827. Revised Stat., pt. 1, chap. 13, title 1, sec. 4, subdiv., Chap. 410, Laws of 1882, sec. 827. City property. Revised Stat., 7 ed., 1882, pt. 1, chap. 13, title 1 sec. 4, subdiv. 4. City property. Revised Stat., chap. 18, pt. 1, title 4, sec. 10, art. 1. City property.

Total of Twelfth Ward, \$49,613,200.

J. D. AMES, Deputy Tax Commissioner.

Statement of Real Estate Exempt from Taxation in the Thirteenth Ward of the City of New York, as appears by the Books of Annual Record of Assessed Valuations of Real Estate for the Year 1885.

	DESCRI	PTION OF PROP	ERTY.	Far Wreen Democra	No.	1		A	
NAME OF OWNER OF OCCUPANT.	Size of Lot.	Size of Building.	Superficial Feet in Lot.	FOR WHAT PURPOSE USED.	BLOCK	WARD NO.	STREET OR AVENUE.	Assessed Value,	REASON FOR EXEMPTION.
Methodist Church School. Christian Church Baptist Church Primary School. Fire Department Fifth District Court Methodist Church St. Mary's Church " Grammar School	75 x 100 50 x 100 72.3 x 100 72.3 x 100 48 x 34 25 x 100 25 x 100 25 x 100 23 x 100 25 x 100 25 x 100 25 x 100 25 x 100 73.2 x 100 25 x 100 73.2 x 100 125 x 125 25 x 79.10 29 x 87.6 25 x 87.	48 x 34	7,500 7,500 5,000 7,225 1,632 2,500 2,537 2,537 2,537 2,537 2,537 2,550 2,500 2,500 2,537 2,537 2,537 2,500 2,500 2,500 2,575 2,500 2,575 2,500 2,575 2,500 2,575 2,500 2,575 2,500 2,575 2,500 2,575 2,500 2,575 2,500 2,575 2,500 2,575 2,500 2,575 2,500 2,575 2,500 2,575 2,500 2,575 2,500 2,575 2,500 2,575 2,	Church		20, 21 37, 38, 39 52, 53 71, 72, 73, 74, 75 167 187 195 226 275 333 324 1033 344 1033 351 403, 404 435 613, 614, 615, 1 613, 614, 615, 1 613, 614, 615, 1 613, 614, 615, 1 613, 1074 1231 1433 1499 58 57	52 and 54 Norfolk street 102, 104 and 106 Norfolk street. 4342 to 51 Suffolk street 4352 to 51 Suffolk street 4352 to 51 Suffolk street 145 Clinton street 154 154 154 154 154 154 154 154 154 154 155 154 155 154 155 154 155 154 155 154 155 156 157 158 154 155 154 155 156 157 158 159 159 154 155 156 157 158 158 159 151 152 153 154	\$60,000 10,000 50,000 75,000 10,000 10,000 10,000 10,000 140,000 40,000 45,000 125,000 125,000 125,000 100,000 50,000 10,000	Revised Stat., 1882, pt. 1, chap. 13, title 1, sec. 4 subdiv. 3, and chap. 410, Laws of 1882, sec. 827. City property. City property. " Revised Stat., 1889, pt. 1, chap. 13, title 1, sec. 4 subdiv. 3, and chap. 410, Laws of 1882, sec. 827. City property. {Revised Stat., 1882, pt. 1, chap. 13, title 1, sec. 4 subdiv. 3, and chap. 410, Laws of 1882, sec. 827. City property. Chap. 410, Laws of 1882, sec. 827. City property. Chap. 410, Laws of 1882, sec. 827. City property. Chap. 410, Laws of 1882, sec. 27. City property. Chap. 410, Laws of 1882, sec. 827. City property. Chap. 410, Laws of 1882, sec. 827. City property.
	114.6		5,000	Pier South ½ pier Bulkhead		56 60 1603 1605		7,500 10,000 2.500 1,500	а 12 12
								\$1,051,000	

DENIS F. BURKE, Deputy Tax Commissioner.

Statement of Real Estate Exempt from Taxation in the Fourteenth Ward of the City of New York, as appears by the Books of Annual Record of Assessed Valuations of Real Estate for the Year 1885.

	DESCRIP	TION OF PROP	PERTY.		No.			Assessed	
NAME OF OWNER OR OCCUPANT.	Size of Lot.	Size of Building.	Superficial Feet in Lot.	FOR WHAT PURPOSE USED.	BLOCK]	WARD NO.	STREET OR AVENUE.	VALUE.	REASON FOR EXEMPTION.

1173

Roosevelt Hospital	23.10 x 99 25.3 x 100 25.3 x 100 26.3 x 100 26.3 x 100 26.4 x 65.4 78 x 99.1 24.7 x 99.1 24.7 x 99.1 24.7 x 99.1 24.5 x 63 rr. 25.10 x 105,100 24.6 x 93 rr. 25.10 x 105,100 26.5 x 99.3 26.5 x 99.3 26.5 x 99.3 27.1 x 201 irr. 75 x 97.1 24.11 x 98 25 x 94.9 110.11 x 139 101 x 89 50.1 x 100.1	28.2 x 42 Covered	1,454 1,138 2,734 2,395 1,775 1,380 2,621 2,621 2,621 2,621 56,475 7,281 2,441 2,350	Benefit of Hospital		50 51 52 335 497 605 596 593 1360 50 650 1300 1308 1307 750 686 685 684 795 911 1057 903 295 1153 295 1153 1247 1367 635	482 Broadway. 480 """"""""""""""""""""""""""""""""""""	<pre>\$ \$200,000 24,000 6,000 12,000 25,000 150,000 } 45,000 8,500 8,500 }</pre>	Laws of 1882, chap. 410, sec. 824. "" City property. Revised Stat., pt. z, chap. 13, title 1, sec. 4, subdiv. 4. City property. "" Chap. 410, Laws of 1882, sec. 827. City property. {Revised Stat., 7th ed., 1882, pt. 1, chap. 13, title 1, sec. 4, subdiv. 3. Chap. 410, Laws of 1882, sec. 827. City property. Chap. 410, Laws of 1882, sec. 827. City property. Chap. 410, Laws of 1882, sec. 827. City property. Revised Stat., pt. 1, chap. 13, title 1, sec. 4, subdiv. 4. Chap. 410, Laws of 1882, sec. 827. City property. Revised Stat., pt. 1, chap. 13, title 1, sec. 4, subdiv. 4. Chap. 410, Laws of 1882, sec. 827. City property.
--------------------	---	----------------------	---	---------------------	--	--	--	---	---

T. BERMINGHAM, Deputy Tax Commissioner.

=

11

THE CITY RECORD.

MAY 27, 1885.

Statement of Real Estate Exempt from Taxation in the Fifteenth Ward of the City of New York, as appears by the Books of Annual Record of Assessed Valuations of Real Estate for the Year 1885.

	DESCRI	PTION OF PROP	ERTY.		No.				
NAME OF OWNER OR OCCUPANT.	Size of Lot.	Size of Building.	Superficial Feet in Lot.	FOR WHAT PURPOSE USED.	BLOCK N	WARD NO.	STREET OR AVENUE.	Assessed Value.	REASON FOR EXEMPTION.
Grace Memorial of Grace Church	19.6 x 76 19.6 x 76	19.6 x 45 19.6 x 45	1,482 1,482	Home		1550 B 1550 A	96 Fourth avenue	\$30,000	Revised Stat., pt. r, chap. r3, title r, sec. 4, subdiv. 4
Police Department	95.6 x 84	Covered	8,022	Headquarters		(1681, 1682, 1683,1683 ¹ / ₂ , 1684, 1684 ¹ / ₂)	301, 303 and 305 Mott street	50,000	City property.
	91.2 x 84		7,658			(1691, 1691 1/2.)	298, 300 and 302 Mulberry street.	50,000	
St. Bernard's Home		30.5 x 46	2,404	Home		1 1692, 1693 1	304 Mulberry street		(Revised Stat., 7 ed., 1882, pt. 1, chap. 13, title 1
"	30.4 x 81.6	30.4 X 44	2,472	**		1695	306 "	30,000	sec. 4. subdiv. 4.
Episcopal Church Astor Library	89 x 88.6	65 x 75 Covered	6,969	Church		1696	305 and 307 Mulberry street 52 Lafayette place	35,000	Chap. 410, Laws of 1882, sec. 827.
"		"	2,441 2,572	"		1586 1587	50 "		and the second
**	20,3 X 103		2.703			1588	48 "	1	and a state to a state of the s
			2,808			1589	46	} 150,000	Laws of 1882, chap. 410, sec. 824.
			2,940 3,071			1590 1591	44 " · · · · · · · · · · · · · · · · · ·	1.000	
	65 X 120	** *****	7,800			1592	26 to 40 "	1	and a second second second second second
St. Joseph's Home	77.7 × 119.6	"	9.271	Home		1612	2 and 4 "	100,000	Revised Stat., pt. 1, chap. 13, title 1, sec. 4, subdiv.
Dutch Reformed Church Clinton Hall	122.9 X 115 52.1 X 150	70 x 85 Covered	14,678	Church Library		1619 1641	15 " 8th street	100,000	Chap. 416, Laws of 1882. sec. 827.
	150 X 150	65 X 125	22,500	Church		1810	790 to 802 Broadway	350,000	Laws of 1882, chap. 410, sec. 824. Chap. 410, Laws of 1882, sec. 827.
Church of the Strangers	100 X 125	70 X 95	12,500			1996	Mercer street	50,000	<i>a a</i>
Police Department		21.6 X 80 21.6 X 80	2,150	Station-house		2001	255 Mercer street	26,000	City property.
Presbyterian Church	46 X 75	46 × 75	2,150	Library		2002 2053	253 258 Greene street	20,000	Rev. Stat,, pt. 1, chap. 13, title 1, sec. 4, subdiv. 5.
	54 × 75	37 X 50	4,050	Lecture-room		2054	260 "	25,000	
Grammar School No. 10 Sullivan Street Church	75 X 100 60 X 100	75 x 90 60 x 85 (40 x 50)	7,500 6,000	School Church		2103 2289	180 to 184 Wooster street 214 and 216 Sullivan street	40,000	City property. Laws of 1882, chap. 410, sec. 827.
Presbyterian Church	206.6 X 125	70 X 100	25,812			2475	5th avenue	175,000	
Episcopal Church	91 X 126 11	70 X 100	11.549			2482	34 to 38 Fifth avenue	80,000	
Dutch Reformed Church	79.0 X 109.0	70 X 100 Covered	8,705 17,858	College		2130	78 University place	70,000	
Seminary	100 X 75	65 x 80	7,500	" ·····		2133 2632	a	60,000	Rev. Stat., pt. 1, chap. 13, title 1, sec. 4, subdiv. 3.
Presbyterian Church	80 x 148.9	70 X 115	11,000	Church		2639	27 10 31 "	75,000	Laws of 1882, chap. 410, sec. 827.
New York Society Library	19 X 108.4 20 X 106.2	Covered	2,058	Library		2669	65 " 67 "	1	(Rev. Stat., 7 ed., 1882, pt. 1, chap. 13, title 1, sec
	26 X 104.2		2,762	"		2670 2671	67 " 59 "	55,000	1 4, subdiv. 5.
Home for Discharged Convicts	35 X 100 irr.	35 x 50	3.052	Home		5 A	40 East Houston street	25,000	Rev. Stat., 7 ed., 1882, pt. 1, chap. 13, title 1, sec. 4 subdiv. 4.
N. Y. Free Circulating Library	25 x 77 25.2 x 80	25 X 45 ex. 25.2 X 75	1,925	Library Repair Shop		386	49 Bond street	13,000	Rev. Stat., 7 ed., 1882, pt. 1, chap. 13, title 1, sec. 4 subdiv. 5. City property.
	25.2 X 80	25.2 X 75	2.012		66351	263	720 11	12,500	city property.
Episcopal Church	78 x 90.7	75 x 80	7.005	Church		272	108 to 112 "	20,000	Chap. 410, Laws of 1882, sec. 827.
Fire Department	20 X 100	26 X 94 26 X 52.18		Engine Company No. 33 Benefit of Hospital		454	15 Great Jones street	20,000	City property. Chap. 410, Laws of 1882, sec. 824.
	23 X 06.2)	2,212	Church		456 5221/2	9 135 West 4th street)	Chap. 410, Laws of 1002, sec. 024.
	20 X 96.2	60 x 90 }	1,923			5231/2	137 "	20,000	" sec. 827.
	20 X 06.2 25 X 69	Covered	1,923	Asylum		524 ¹ /2 1027	65 West roth street		
	25 x 69	**	1,725			10271/2	63 "	1 11 10 1	(Rev. Stat., 7 ed., 1882, pt. 1, chap. 13, title 1, sec.
	22.6 X 04.10		2,133	"		1028	61 "	40,000	(4, subdiv. 4.
	22.6 x 94.10 25 x 94.10		2,133	Sahaal		1029	59 12 West 11th street	8 000	Chan we Town of all and the
ewish Cemetery	73.6 x irreg.		1,283	School Cemetery		1090	West 11th street	6,000	Chap. 410, Laws of 1882, sec. 827. Rev. Stat., 7 ed., 1882, pt. 1, chap. 18, title 4, art. 1, sec. 10.
	25 X 103.3		2,581	School		1177	34 East 12th street		
		100 x 85	2,581	" ·····		1178	32 " ·······	65,000	City property.
**	25 X 103.3 Irr.	i	1,814	"		1180	28 "		
Srammar School No. 35	37.6 x 76.2	37.6 x 35	2,856	" ······		1240	33 West 12th street	15,000	Chap. 410, Laws of 1882, sec. 827.
New York Juvenile Asylum	67 X 103.3 25 X 103.3	87 x 100	8,982 2,581	Asylum		1341 1343	54 to 58 West 13th street	40,000	
** *****	25 X 103.3 25 X 103.3	75 x 80	2,581 2,581	¹⁰		1344 1345	6r "	40,000	{ Rev. Stat., 7 ed., 1882, pt. 1, chap. 13, title 1, sec. 4 subdiv. 4.
								\$2,223,000	

T. BERMINGHAM, Deputy Tax Commissioner.

Statement of Real Estate Exempt from Taxation in the Sixteenth Ward of the City of New York, as appears by the Books of Annual Record of Assessed Valuations of Real Estate for the Year 1885.

	DESCR	IPTION OF PROP	ERTY.		No.				
NAME OF OWNER OR OCCUPANT.	Size of Lot.	Size of Building.	Superficial Feet in Lot.	FOR WHAT PURPOSE USED.	BLOCK N	WARD NO.	STREET OR AVENUE.	Assessed Value,	REASON FOR EXEMPTION.
Theological Seminary	184 X 100 {	100 X 50 115 X 50	} 147,200	College		382, 433	10th ave., bet. 20th and 21st sts	\$340,000	Revised Stat., 7 ed., 1882, pt. 1, chap. 13, title ; sec. 4, subdiv. 3, and chap. 410, Laws of 188; sec. 827.
Presbyterian Mission School Society for the Blind Union M. E. African Church Sisters of Charity	25 X 120 25 X 103 104.8 X 103.3	Covered 25 x 65 25 x 52 Covered	4.500 3,000 2,575 10,805	School Charity Church Charity		916, 918 1133 1393 1397, 1396	41 Seventh avenue 219 West 14th street 58 West 15th street 59	25,000 30,000 13,000 104,500	Chap. 410, Laws of 1882, sec. 827. Chap. 468, Laws of 1868. Chap. 410, Laws of 1862, sec. 827. Revised Stat., pt. 1, chap. 13, title 1, sec. 4, subdiv. 4
Catholic Apostolic Church	50 x 95.9	25 X 40 40 X 60 150 X 25	6,386 4,787	<i>"</i>		1603, 1605	66 West 16th street	25,000	
Children's Aid Society Baptist Church		(30 X 10 57 X 100	5,162 7.866	" Church		1629, 1630) 1691	6g "	45,000	Chap. 410, Laws of 1882, sec. 827.
Public School Colored Public School New York City	100 X 115.8 25 X 92 25 X 92	100 X 100 25 X 60 25 X 60	11.566 2,300 2,300	School Engine-house		1838 1887 1987	75 West 17th street	60,000 12,000 12,000	City property.
Children's Aid Society Methodist Church	25 X 92 81 X 100	25 X 40 65 X 70	2,300 8,100	Charity		2198 2224	89 West 18th street	18,000	Chap. 410, Laws of 1882, sec. 824. sec. 827.
Public School Methodist Cemetery	44 × 92	Covered	9,200 4,048	SchoolCemetery		2242,2243,2244 2371	95 West 19th street	70,000 20,000	City property. Revised Stat., 7 ed., 1882, pt. r, chap. 18, title 1 art. 1, sec. 10.
Catholic Brothers School St. Peter's Church	(30 X 50 31.6 X 50 65 X 110	4.354	Charity		2465, 2466	98 "	25,000	Chap. 410, Liws of 1882, sec. 827.
Public School	1	41 X 120 Covered	\$ 17,220 8,263	Church		2659	105 West 20th street	125,000	City property.
New York City	25 X 75 25 X 89.11		1,875 2,248	Engine-house		2776 2688	100 " 106 "	10,000	
Jewish Cemetery	13.31 × 59.31 80 × 124	10 x 40	785 9,920	Eating-house Cemetery		1 ½ 2959	J Thirteenth avenue	5,000 120,000	Revised Stat., pt. 1, chap. 13, title 1, sec. 4, subdiv. 4 Revised Stat., 7 ed., 1882, pt. 1, chap. 18, title 1 art. 1, sec. 10.
Westminster Presbyterian Church Third Reformed Church West Twenty-third Street Presby-		60 x 75 50 x 75	6,665 4,937	Church	::::	3301 3569, 3570	West 22d street West 23d street	50,000 40,000	Chap. 410, Laws of 1882, sec. 827.
terian Church Church of St. Vincent de Paul	100 X 118 75 X 98.9 50 X 98.9	60 x 90 65 x 90 50 x 75	11,800 7,406 4,937	" " "		3578 to 3581 3625, 3626, 3627 3943, 3944	"	80,000 75,000 25,000	
Public School	25 x 98.9	{50 x irreg. 20 x 32	} 2,468	School		3993 to 3997	<i>u</i>	70,000	City property.
Twenty-fourth Street Methodist Episcopal Church Twenty-fifth Street United Pres-	50 x 98.9	Covered	4.937	Church		4042, 4043	359 to 361 West 24th street	35,000	Chap. 410, Laws of 1882, sec. 827.
byterian Church South Baptist Church	74-7 ¹ / ₂ x 98.9 80 x 98.9	60 x 60 74 x 98.9	7,364 7,900	"		4301, 4302, 4303 4321, 4322, 4323	West 24th street	40,000 60,000	
Colored Church and School New York City		60 x 98 50 x 98	11,837	Church and School		4349, 4350, 4351	331 West 24th street	75,000	и и Сінь витеральні
South Reformed Church and Mission Chapel		25 X 100 Covered				4358	355	15,000	City property.
Sisters of Charity	12 X 103	Vacant		Church Charity		4517 1604, 1605	350 " 204 to 208 West 16th street	12,000	Chap. 410, Laws of 1882, sec. 827. Revised Stat., pt. 1, chap. 13, title 1, sec. 4, subdiv. 4
Home for the Aged	49 x 98	25 x 40 Covered	3,080 4,802	Piers and Bulkheads	::::	3178 4700	416 West 22d street Foot of West 14th street	30,000 6,000	Chap.410, Laws of 1882, sec. 824. City property.
	41 X 174		7,040 7,134	· ·····	0.000		" róth "	9,000 9,000	
	40 X 352 40 X 265		14,080	"			" 17th " " 18th "	16,000	"
	17 X 50		850	"		4658	" roth "	13,500	**
""			11,880				" 20th "	15,000	
**			27,600 18,060				" 21st " " 22d "	24,000 21,000	
"	102.8 X 154		15,810	"		4626	" 23d "	35,000	
			21,000				" 24th "	22,000	
"	60 x 318 40 x 310		19,080 12,400	········			" 25th " " 26th "	20,000 18,000	
			529,394					\$2,282,500	1

JAMES C. STRAHAN, Deputy Tax Commissioner.

=

THE CITY RECORD.

Statement of Real Estate Exempt from Taxation in the Seventeenth Ward of the City of New York, as appears by the Books of Annual Record of Assessed Valuations of Real Estate for the Year 1885.

	DESCRI	IPTION OF PROP	ERTY,		No.			Assessed	
NAME OF OWNER OR OCCUPANT.	Size of Lot.	Size of Building.	Superficial Feet in Lot.	FOR WHAT PURPOSE USED.	BLOCK	WARD NO.	STREET OR AVENUE.	VALUE.	REASON FOR EXEMPTION.
ewish Synagogue	24 × 70 }	48 x 70 {	1,680	Church		124	43 Stanton street	\$35,000	Chap. 410, Laws of 1882, sec. 827.
hurch of the Eninhany	24 x 75 irreg.)	60 x 80	1,800 8,000			125 198	45 " ······	50,000	
rammar School eformed Dutch Church	100 ¥ 00.0	100 x 85	9,917	School	****	239	237 Houston street	100,000	City property.
. Augustine R. C. Church	86.10 x 253	55 X 75 86.9 X 160	6,700 2,197.6	Church		280 301	141 " 109 "	50,000	
wish Synagogue ethodist Episcopal Church	78.3 X 100	78.3 X 94 58.10 X 80	7,825			478	146 Norfolk street	50,000	11
ew York City	25 X 100	Covered	2,500	Fire Department		506 834	131 " 199 Chrystie street	40,000	
rst M. E. Cemetery	22 X 25	"				835	199 "	10,000	
imary School	25.3 X 120	Covered	7,977 3,030	Cemetery School		930 ¹ / ₂ 933, 932, 930	First street	20,000	Revised Stat., chap. 18, pt. 1, title 4, sec. 10, art. 1 City property.
ty Mission Church oman Catholic School		"	1,300	Church		982, 9303/4	63 Second street	40,000	Chap. 410, Laws of 1882, sec. 827.
**	20 X 106 5	40 X 100	2,120 2,120	School		1004	121 " 123 "	40,000	
sters of St. Dominic	80 X 106 21.6 X 100	78 x 88 21.6 x 42	8,480	Church Charitable		1009	127 "	75,000	
	21.6 x 100	21.6 x 42	2,150 2,150	Educational		1011 1012	135 " ······		f Revised Stat., pt. 1, chap. 13, title 1, sec. 4, subo
"	21.6 x irreg. 21.6 x irreg.	21.6 X 42 21 6 X 42	2,150	<i>u</i>		1013	135 "	50,000	1 4, and chap. 410, Laws of 1882, sec. 827.
arble Cemetery	375 X 100		2,150 37,500	Cemetery		1014 1100	135 " ······	100,000	Revised Stat., chap. 18, pt. 1, title 4, sec. 10, art
anhattan R. C. College	25 X 110.5	25 x 53.9		School	10.000				title 1, subdiv. 3.
"	25 X 110.5	25 x 53.9	2,756 2,756	"		1105 1106	44 "	60.000	{ Revised Stat., 7 ed., 1882, pt. 1, chap. 13, title 1, 5
"	25 xirreg.	25 x 53.9 25 x 53.9	2,756	"		1107	44 "	\$ 60,000	4, subdiv. 3, and chap. 410, Laws of 1882, sac. 8
erman R. C. School	125.3 X 102		2,556 23,048			1108	161 Third street	150,000	City property.
C. Sisters of Notre Dame hool of the Holy Redeemer	24.9 x 96 24.9 x 96	24 9 x 75 24.9 x 65	2,376	Charitable		1343	218 Fourth street	20,000	Revised Stat., pt. 1, chap. 13, title 1, sec. 4, subdiv
"	24.9 x 96	24.9 x 65	2,376 2,376			1345 1346	224 "	60,000	Chap. 410, Laws of 1882, sec. 827.
rammar School	25 x 96 25 x 96	Covered	2,400 2,400	" ······		1454	326 Fifth street		
"	25 x 96	**	2,400	"		1455 1456	326 "	125,000	City property.
formed Dutch Church	25 X 96 75 X 90.10	58 x 80	2,400 6,812	Church		1457	326 "		Chap are I amont and an
ethodist Episcopal Church	73 X 00.10	60 x 70	6,630	Church		1690 1714	327 Sixth street	40,000	Chap. 410, Laws of 1882, sec. 827.
wish Cemetery Society nited Hebrew Charities	25 X 90 10 25 X 97.6		2,270	Cemetery		1733 1865	68 "	15,000	Revised Stat., chap. 18, pt. 1, title 4, sec. 10, art.
ildren's Aid Society	26 X 112.10		2,437 2,934	Charitable		1805	58 Eighth street	17,500	Rev. Stat., 7 ed., 1882, pt. 1, chap. 13, title 1, subdi-
ters of Charity, R. C		25 X 50	2,369	"	****	2111	313 Tenth street	15,000	
elsh Church	25 x 94.9 36 x 76	25 X 50 33 X 70	2,369 2,736	Church		2112 2188	315 " 206 Eleventh street	15,000	Chap. 410, Laws of 1882, sec. 827.
ission School	20 X 103.3	20 X 75	2,066	School		22581/2	547 "	25,000	" "
C. Cemetery	AT2 X 200	20 X 75	2,066 85,078	Cemetery		2258 3108A	545 " ······	200,000	Revised Stat., chap. 18, pt. 1, title 4, sec. 10, art.
mmissioners of Charities	48 x 77.5	30 X 25	3,710	Charities		2305	127 "	30,000	City property.
Ann's R.C. School	25 X 100 25 X 100	Covered	2;500 2,500	Church		2310 2311	117 " ·········		Chap. 410, Laws of 1882, sec. 827.
**	25 X 100	**	2,500			2312	113 0	75,000	Chap. 410, Laws 01 1002, Sec. 027.
Ann's R. C. Church	75 X 106 20 X 103.2	65 x 80 Covered	7,950 2,063	School		2321 2380	112 Twelfth street	75,000	
	20 X 103.2		2,063	"		2381	536 "	****	City property.
	20 X 103.2 20 X 103.2	"	2,063	"		2382 23821/2	536 " ······	100,000	city property.
ew York City	20 x 87.5	20 x 59	1,748	Fire Department		2465	108 Thirteenth street	30,000	
elsh Presbyterian Church	20 X 103.3	20 x 85	2,065 2,581	Church		2466	108 "	30,000	(Revised Stat., 7 ed., 1882, pt. 1, chap. 13, title 1, st
	25 x 103.35	45 x 84	2,581	" ·····		2613 2614	329 " 1	40,000	div. 3, and chap, 410. Laws of 1882, sec. 827
	25 X 100 37.6 X 100	62.6 x 100	2,500	"·····································		2652 2653	130 Fourteenth street	100,000	Revised Stat., 7 ed., 1882, pt. 1, chap. 13, title 1, su div. 3, and chap. 410, Laws of 1882, sec. 827.
	26.6 x 103.3	Covered	3,750 2,736	"		2676	240 "	20,000	Revised Stat., 7 ed., 1882, pt. 1, chap. 13, title 1, st div. 3, and chap. 410, Laws of 1882, sec. 827.
erman Baptist Church	25 X 103.3		2,581			2688	334 ")		
	25 X 103.3	"	2,581	" ·····		2689	334 "	60,000	Revised Stat., 7 ed., 1882, pt. 1, chap. 13, title 1, 50 div. 3, and chap. 410, Laws of 1882, sec. 827.
w York City	10 X 103.3 15 X 103.3	"	1,032	Fire Department		26901/2	334 "		
	10 x 103.3)	25 X 103	1,549 1,032	"		2691 26921/2	342 " ······	30,000	City property.
	15 X 103.3 25 X 103.3	Covered	1.549 2,581	School		2692	350 " ······		
"	25 X 103.3	"	2,581	"		2693 2694	350 "	150,000	a
**************	20 X 103 3 20 X 103 3	"	2,063 2,063	" "		2694A 2694B	350 " ······		
	25 X 91	25 X 50	2,275	Church		2702	350 ··· ······ /	20,000	Revised Stat., 7 ed., 1882, pt. 1, chap. 13, title 1, st
mpkins Square	74 x 666		49,284	Park		20001/2	Tompkins Square	150,000	div. 3, and chap. 410, Laws of 1882, sec. 827. City property.
E. Church Mission	26.7 X 113		3,004	Church		2951	157 Avenue A }		(Revised Stat., 7 ed., 1882, pt. 1, chap. 13, title 1, su
	26.4 X 113 50.9 X 113	50.9 x 86	2,976 6,650	School		2952	155 " ··································	75,000	div. 3, and chap. 410, Laws of 1882, sec. 827. Revised Stat., 7 ed., 1882, pt. 1, chap. 13, title
			0,050	501001		2962, 2964		50,000	subdiv. 4.
	69 X 100 48 X 100	Covered	6,900	Police Station		3093	152 First avenue	60,000	City property.
	75 X 100	64 X 100	4,800	Church		3182 3240	46 Second avenue	35,000	Revised Stat., 7 ed., 1882, pt. 1, chap 13, subdiv.
man's Prison Association	26 X 125	26 x 56	2.050	Charitable		3269	110 "		and chap. 410, Laws of 1882, sec. 827.
Y. Infirmary	26 X 125	26 X 57	3,250 3,250	Hospital		3278	128 "	25,000	Revised Stat., pt. 1, chap. 13, title 1, sec. 4, subdiv.
	38 X 125 84 X 100	38 x 57 66 x 92	4,750	Charitable		3282, 3281	136 and 138 Second avenue	35,000	" Chap. 410, Laws of 1882, sec. 827.
Y. Historical Society	55 X 100	Covered	8,400 5,500	Educational		3295 3298	166 "	100,000	Revised Stat., pt. 1, chap. 13, title 1, sec. 4, subdiv.
	25 X 100	51.8 x 70 {	2,500	Hospital		3317	216 " ···································	80,000	
"	25 X 100)	(2,500			3319	220 "		subdiv
sbyterian Church 1 Mark's P. E. Church 1	77.6 X 112.6	66 6 X 112.6 65 X 100	8,718			3325	223 "	80,000	Chap. 410, Laws of 1882, sec. 827.
rble Cemetery 2	50 x 66		6,500 16,500	Cemetery		3349 3406		150,000	Revised Stat., chap. 18, pt. 1, title 4, sec. 10, art.
npkins Market 1 nmissioners of Charities	181 X 001	Covered	18,160	Market		34361/2	3d avenue and 7th street	300,000	City property.
"			1,755 741	Charities		3521	fo to so Third avanue		
	14.3 X 52	** *****	741	"		3523	62 to 72 Third avenue	75,000	
osevelt Hospital	19.8 X 52 24.9 X 76		1,022 1,881	Hospital		3524 J 3565	243 Bowery	30,000	Chap. 410, Laws of 1882, sec. 824.
rman Hospital	35 X 120)	70 x 60 }	4,200	"· ·····		3360	135 Second avenue,	80,000	Chap. 348, Laws of 1884.
oper Institute	41 X 160	Covered	4,200 22,630	Educational		3361 3645	137 "	800,000	Chap. 410, Laws of 1882, sec. 824.
			19,110	Park		3636	4th avenue	35,000	City property.
y Park									

DENIS F. BURKE, Deputy Tax Commissioner.

Statement of Real Estate Exempt from Taxation in the Eighteenth Ward of the City of New York, as appears by the Books of Annual Record of Assessed Valuations of Real Estate for the Year 1885.

	Descrit	PTION OF PROP	PERTY.		No.					
NAME OF OWNER OR OCCUPANT.	Size of Lot.	Size of Building.	Superficial Feet in Lot.	FOR WHAT PURPOSE USED.	BLOCK	WARD NO.	STREET OR AVENUE.	Assessed VALUE.	REASON FOR EXEMPTION.	

Lutheran Church	50 x 80	50 x 80 84 x 120	4,000	Religious service			S. E. cor. 6th ave. and 15th street	\$100,000	Chap. 410, La	ws of 1882, sec. 827	
Church of the Holy Communion.			14,112				N. E. cor. 6th ave. and 20th st	250,000			
Home for the Aged	20 x 73.9	20 X 55	1,490	Home for the Aged Upper floors for masonic and)		55	330 Sixth avenue	35,000	Chap. 410, La	ws of 1882, sec. 824.	
Masonic Hall and Asylum Fund.	98.9 × 141	Covered	14,034	lodge rooms ; 1st floor, banking-house, retail		{76, 77, 78, 79, {6040 and 6041}	N. E. cor. 6th ave. and 23d street	600,000	City Consolid	ation Act, sec. 824,	subdiv. 2.
Reformed Dutch Church		92 X 136	13.156	stores, etc		160	S. W. cor. 5th ave. and 20th st	450,000	Chap. 410, La	ws of 1882, sec. 827.	
Madison Sq. Presbyterian Church	7434 X 150	7434 x 138	11.110	"		379	S. E. cor. Madison ave. and 24th st	375,000		"	
National Academy of Design	98.9 x 80	Covered	7,960	Exhibitions of art, paintings, etc., and free classes for							
			(instruction Upper floors for Association)		422, 423, 424, 425		275,000		ation Act of 1882, s	
Young Men's Christian Association	83.4 ¹ / ₂ x 175	"	14,655	rooms, etc.; 1st floor for retail stores, etc., etc			S. W. cor. 4th ave. and 23d street	600,000	Chap. 410, La	ws of 1882, sec. 824.	
Fourth Ave. Presbyterian Church	76.11 x 100	76.1 x 90	7.625	Religious			N. W. cor. 4th ave. and 22d st	300,000	Chap, 410, La	ws of 1882, sec. 827	
	02 X 100	Covered	9,200			517	S. E. cor. 4th ave. and 20th street	200,000			
Calvary Church	117.6 X 145	117.6 X 140	17,095	"		530	N. E. cor. 4th ave. and 21st street	300,000	"	**	
Methodist Church	7434 X 150	7434 X 142	9,119			536, 537, 538	N. E. cor. 4th ave. and 22d street	260,000	"		
Stanton Street Baptist Church		79 x 50	3,950	"		536, 537, 538 (5988A, 5988,) 5987A, 5987	N. W. cor. Lexington ave. and }	45,000	**		
Church of the Epiphany	75.74 X 150	75.71 × 110	11,352	"		963, 964, 965	371, 373 and 375 Second avenue.	175,000	**	**	
St. George's Church	100 4 X 175	100.4 X 160	16,053	"		1000	371, 373 and 375 Second avenue. 5 to 8 Rutherford place	300,000	**	**	
Society of Friends	26 X 124.9 25.7 X 124.9	School,				1003		5			
"	25.7 X 124.9	40 x 65				1005					
"	25.7 X 124.9 25.7 X 158.10	Meeting- house,	29,208	Educational and religious		1006	15th to 16th st., Rutherford place	500,000			
"	25.7 × 158.10	50 X Q0				1008				444	
	25.7 X 158.10 25.7 X 158.10	1	Se	-	1	1000					

THE CITY RECORD.

MAY 27, 1885.

		RIPTION OF PRO	PERTY.	Bar Illar Dans Illa	No.	Were M	Same on Armon	Assessed	REASON FOR EXEMPTION.
NAME OF OWNER OR OCCUPANT	Size of Lo	Size of Building.	Superficial Feet in Lot.	FOR WHAT PURPOSE USED.	BLOCK	WARD NO.	STREET OR AVENUE.	VALUE.	KEASON FOR EXEMPTION.
Eclectic Medical College New York Infirmary for Women) and Children	26 x 97 25.9 x 120 197.6 x 113		2,522 6,126 22,317	Educational Charitable care of women and children		1019 1022, 1023 1314 to 1321	r Livingston place 4 and 5 Livingston place West side of Avenue A, between 24th and 25th streets	\$25,000 60,000 50,000	Revised Stat., pt. 1, chap. 13, title 1, sec. 4, subdiv. 5 Revised Stat., pt. 1, chap. 13, title 1, sec. 4, subdiv. 4 City property.
"	184 x 678	33 x 84	. } 124,752 {	Street Cleaning Department, hospital, disinfecting house, dog pound and receiving hospital	••••	3428 to 3447 1771 to 1778 1699 to 1706 3730 to 3749	Avenue C to Avenue D, from 16th to 17th street	400,000	
"	184 x irr		15,744	Storage	••••	1815 to 1822	Avenue D, east side, between 16th and 17th streets		"
atholic Church and School	120.6 x 103	3 (Ch. 60 x 90) 3 (Sch. 40 x 90)	12,441	Religious and educational		1904 to 1908	503 to 513 East 14th street	100,000	Chap. 410, Laws of 1882, sec. 827.
resbyterian Church resbyterian Church and School	95.11 X 103	3 80 x 90	9,902 5,162			2019 2026	51 and 53 West 14th street 54 and 56 West 15th street	200,000 40,000	
utheran Church	75 X 103	75 x 90	7,725	Educational	1.00000	2085, 2086 3043 to 3046	212 to 216 East 15th street 510 East 15th street	90,000 75,000	0 0 0
oung Women's Christian)		a ro x 60	7.762 {	Free care and instruction for young women		3238, 3239, 3240	7, 9 and 13 East 15th street	100,000	Revised Stat., pt. 1, chap. 13, sec. 4, subdiv. 3 and
Association	175 X 103	00 X 103	18,025	Hospital		3243 to 3249	7 to 21 West 15th street	200,000	Chap. 410, Laws of 1882, sec. 824.
		30 X 45 30 X 45		warmen and a second					
College of St. Francis Xavier	300.7 X 103 247 X 103		30,977	Educational Religious and educational		3257 to 3268 3274 to 3281	35 to 59 28 to 46 West 16th street	250,000	** **
		20 X 65 20 X 65							
lew York Hospital	150 X 103	20 x 65	15,488	Hospital		3291 to 3296	6 to 10 West 16th street	140,000	
pprentices' Library rimary School No. 4	38 X 181	38 x 50.4	6,878 6,900	Educational		3305	18 East 16th street 411, 413 and 415 East 16th street.	65,000 35,000	Revised Stat., pt. 1, chap. 13, title 1, sec. 4, subdiv. City property.
. George's Church . Mary's School	40 X 02		3,680	Religious Educational		3529 3794, 3795	207 East 16th street	35,000	Chap. 410, Laws of 1882, sec. 827.
. Mary's Chapel ledding Methodist Church	50 X 02		4,600	Religious		3797, 3798	529 East 17th street 523 337 and 339 East 17th street	20,000	
. John Baptist Home	74 X 104	74 x 96	7,696	Charitable and educational		3859, 3860, 3861	331 to 335 "	90,000	Revised Stat., pt. 1, chap. 13, title 1, sec. 4, subdiv and chap. 410, Laws of 1882, sec. 827.
onvent of the Sacred Heart		78.9 x 48 60 x 25	3,976 3,976	Religious		3931, 3932, 3933 3043, 3044, 3045	47 to 51 West 17th street 44, 46 and 48 West 18th street	00,000 80,000	Chap. 410, Laws of 1882, sec. 827.
ngine Company George's Mission Chapel	25.2 X 75	25.2 x 68 75 x 68	1,963	Fire Department Religious		3971 4420, 4421, 4422	44, 46 and 48 West 18th street 14 East 18th street	35,000	City property. Chap. 410, Laws of 1882, sec. 827.
piscopal Church	80 x 92		7,360	"		(4561, 4562,)	7 West 18th street	100,000	" "
imary School No. 29		83 x 84 70 x 90	7,636 6,440	Educational Religious		4503, 4504 1	431 to 437 East 19th street 1, 3 and 5 West 19th street	45,000	City property. Chap. 410, Laws of 1882, sec. 827.
ciety of Friends	a final second second second second	80 x 84	11,554	Religious and educational		{4767, 4768, 4769, 4770}	140 to 146 East 20th street	130,000	
sylum for Aged and Indigent) Friends	95 X 92	95 x 40	8,740 {	Charitable Home for Aged }		14752. 4753.	224 to 230 "	80,000	Rev. Stat., pt. 1, chap. 13, title 1, sec. 4, subdiv. 4.
hurch and School	120 x 92	120 x 80	11,040	Religious and educational		4804, 4806, 4807 (5022, 5023,)	322 to 326 "	75,000	Chap. 410, Laws of 1882, sec. 827.
rammar School No. 50	100 x 92	100 x 84	9,200	Educational		5024, 5025, 5026	211 to 219 "	75,000	City property.
hurch of the Epiphany loly Trinity Church	23 X 27 90 X 98	23 X 27 90 X 84	621 8,820	Religious		5337 ¹ /2 5427 ¹ /2	Rear of 235 East 21st street 45 and 47 West 21st street	5,000	Chap. 410, Laws of 1882, sec. 827.
piscopal Church lission Chapel	58.23 x 98	9 52.21 x 80	5.751 4,877	" "		5449, 5450 5546, 5547	30 and 32 West 22d street 338 and 340 East 22d street	100,000	16 16 16 16
ew York City	50 x 98		4,940	Eighteenth Precinct Police Station.	1000	5649, 5650	325 and 327 "	25,000	City property.
aptist Church			4,940	Religious		5684	153 "	40,000	Chap. 410, Laws of 1882, sec. 827.
ree Academy	100 X 75 50 X 74		7,500	Educational Religious		(5690, 5691) 5700, 5701	107 and 100 "	80,000	City property. Chap. 410, Laws of 1882, sec. 827.
oung Men's Christian Association				{Educational and religious;} first floor, retail stores,}		5802, 5803, 5804	44 to 54 East 23d st., assessed with Ward Nos. 427, 428 and	}	a a
ree Academy	27		1000	(etc) Educational	1	5824	429 on 4th av S. E. cor, Lexington avenue and)	
piscopal Chapel			9,190	Religious	1		23d street 214 to 218 East 23d street	200,000 60,000	City property. Chap. 410, Laws of 1882, sec. 827.
ew York City			9,657	Educational		{ 5960, 5961, } 5962, 5963 }	225 to 233 "	100,000	City property.
emilt Dispensary		g Covered	4,823	Charitable		5954	N. W. cor. 2d av. and 23d street	50,000	Revised Stat., 7 ed., 1882, pt. 1, chap. 13, title sec. 4, subdiv. 4.
ollege of Pharmacy		9 48.93 x 80	4,823	"	1.000	5970, 597x	211 East 23d street	45,000	Revised Stat., 7 ed., 1882, pt. 1, chap. 13, title sec. 4, subdiv. 4.
ew York City rinity Chapel and School (Epis	-			Engine-house	1000	6463	223 East 25th street	18,000	City property.
copal	100		- 24,693	Religious and educational (Free classes in medical in-)		6506, 6509	13 to 25 West 25th street	275,000	Chap. 410, Laws of 1882, sec. 827.
tion of the University of the City of New York	95 x 98	9 90 x 90	9,837	{ struction		6633, 6634	406 to 412 East 26th street	125,000	Revised Stat., pt. r, chap. 13, title 1, sec. 4, subdiv
Yew York City	66			Bulkhead		6700 6702	At foot of East 14th street At foot of East 15th street	6,000 6,500	City property.
" ······						6704 6705	From south side of 16th to 17th st . South side 17th street, from Ave-	20,000	
	100			South 1/2 Bulkhead		6706	nue C to D Between 17th and 18th streets	40,000 8,000	
41	84			Pier}		6714	At foot of East 22d street	45,000	
	44 × 527 57.6		23,188	Pier		6716	At foot of East 23d street	50,000	
"	203 X 305	Irregular		Greenpoint Ferry-Bulkhead, ferry slip, waiting-rooms, etc.		6717, 6718	From 23d to 24th street	85,000	
#	233			Pier Buikhead		6718A 6719	At foot of East 24th street Between 24th and 25th streets	30,000	
	42 × 350 8.6		: } 14,700 {	Bulkhead		6720	At foot of East 25th street	18,000	
"	31			Union Square		6722	At foot of East 26th street From 14th to 17th street, 4th		
к	40 x 160 x i	r	. 6,400	Worth Monument plot			avenue to Union place 5th ave., bet. 24th and 25th sts	2,800,000 300,000	
"	61/2 acres .		· 283,140 · 92,565	Madison Square Stuyvesant Square			23d to 26th st., Madison to 5th ave. Bet. Rutherford pl. and 2d ave	4,500,000	
"	21/8 " .		. 92,565	Gramercy Park			Bet. Livingston pl. and 1st ave Between 20th and 21st streets,	518,000	
							3d and 4th avenues	725,000	"
			1,537,795					\$19,480,000	

JAMES C. STRAHAN, Deputy Tax Commissioner.

Statement of Real Estate Exempt from Taxation in the Nineteenth Ward of the City of New York, as appears by the Books of Annual Record of Assessed Valuations of Real Estate for the Year 1885.

	DESCRI	PTION OF PROP.	ERTY.	- FOR WHAT			Name of Arrows in	Assessed	
NAME OF OWNER OR OCCUPANT.	Size of Lot.	Size of Building.	Superficial Feet in Lot.	PURPOSE USED.	BLOCK NO.	WARD NO.	STREET OR AVENUE.	VALUE.	REASON FOR EXEMPTION.
New York City. Blackwell's) Island, including all the build- ings thereon erected, viz. : Charity Hospital, Gas and Boat Houses, Small-pox Hos- pital, a Fever Hospitals. Pen- itentiary, Warden's House, etc., Blacksmith Shop, etc., Store-houses, Almshouse, Almshouse Oarden's House, Almshouse Warden's House, Almshouse Warden's House, Almshouse Warden's House, Park House, Stable, Work- house and adjuncts, Lunatic Asylum, Retreat, Mad-house, 8 Pavilions, Shed, Gymnasium, Gas-house, Paralytic and Ep- ileptic Hospital, Ice-house	About 100} acres}		{	Under the control and supervision of the Commissioners of Charities and Cor- rection				\$6,000,000	City property.
New York City Colored Home and Asylum St. Monica's Church, R. C	204.4 X 340 30 X 100 30 X 100 200 X 540 25 X 102.2 125 X 204.4 204.4 X 94	Irregular 25 x 60 75 x 100 204 x 94 70 x 90	69,473 3,000 3,000	Public Park Charitable and religious School Religious Religious	21 91 104 106 112	I to 26 } I to 24 7 7 II I to 21, 29 to 50 46 5 to 9, 42 to 46 I to 4, 47 to 50 46, 47, 48	Between Avenue B and East river and 84th and 86th streets	200,000 200,000 5,000 60,000 160,000	" " Revised Stat., pt. 1, chap. 13, title 1, sec. 4, subdiv. 4 Chap. 410, Laws of 1882, sec. 827. " " City property. Chap. 410, Laws of 1882, sec. 827.

THE CITY RECORD.

1177

	Desce	PTION OF PROP	PRTV						
NAME OF OWNER OR OCCUPANT.		1	1	FOR WHAT PURFOSE USED.	CK No.	WARD NO.	STREET OR AVENUE.	Assessed Value.	REASON FOR EXEMPTION.
	Size of Lot.	Size of Building.	Superficial Feet in Lot.		BLOCK				
German School, R. C	50 x 100	50 x 90	5,000	Educational	162	43, 44	Between 1st and 2d avenues and 46th and 47th streets	\$16,000	Chap. 410, Laws of 1882, sec. 827.
St. Boniface Church, R. C	60.6 x 100	60 x 100	6,050	Religious	162	481/2, 49, 50, 501/2	Between 1st and 2d avenues and 46th and 47th streets	40,000	** **
Methodist Episcopal Church	65 x 130 irreg.	65 x 100	9,900	"	166	10, 111/2	Between 1st and 2d avenues and 50th and 51st streets	75,000	
Blinn Mission Church, Methodist	50 X 100	50 x 90	5,000	"	170	47, 48	Between 1st and 2d avenues and 54th	40,000	** **
St. John the Evang. Church, R. C.		80 x 100	14,800	"	171	231/2 to 29	and 55th streets Between 1st and 2d avenues and 55th and 56th streets	50,000	
Iebrew Hospital Iebrew Synagogue Iebrew School	75 x 85 60 x 77	Small houses. 45 x 70	6,300 4,620	Charitable Religious	172	28, 29, 30 32, 33	S. W. corner 1st avenue and 57th street. 57th st., south side, bet. 1st and 2d aves.	30,000	Revised Stat., pt. r, chap. r3, title r, sec. 4, subdiv. 4 Chap. 410, Laws of 1882, sec, 827.
Hebrew School Dominican Convent, R. C New York City African Church	100 X 100 100.5 X 100	22 X 30 Irregular 100 X 90	1,450 10,000 10,000 2,500	Educational Charitable and religious Public School Religious	172 179 186	44 14, 15, 16, 17 23, 24, 25, 26 52	63d st., north side, N.W. corner 1st avenue and 70th street 2d ave., east side, bet. 83d and 84th sts.	8,000 60,000 60,000 8,500	" " City property. Revised Stat., 7 ed., 1882, pt. 1, chap. 13, title 1, sub div. 3, and chap. 410, Laws of 1882, sec. 827. Chap. us. Laws of 1882, sec. 827.
isters of Charity, R. C	20 X 100	20 X 50	2,000	Educational	193	491/2	78th st., south side, bet. 1st and 2d aves. 42d st., south side, bet. 2d and 3d aves.	8,000	Chap, 410, Laws 01 1002, Sec. 027.
New York City	100 X 100	75 x 90 100 x 90	7,500	Public School		44. 45, 46 7, 8, 9, 10	46th st., north side, "	75,000 80,000	City property.
Roswell P. Flower Mission	100 X 100 50 X 100	100 X 90 50 X 90	10,000	Police Station	200	33, 34, 35, 36 37, 38	57tb st., south side, " 59th st., south side, "	100,000 20,000	"
Church, P. E	45 X 100 60 X 100	45 x 90 50 x 80	4,500	Charitable and religious.		14, 15	59th st., north side, " both st., south side, "	40,000	Chap. 410, Laws of 1882, sec. 827.
Methodist Church	75 X 120	50 X 80 70 X 100 125 X 100	9,750	Religious Public School	ofe	35 12, 13, 14 35, 36, 37, 38, 39	61st st., north side, " 63d st., south side, "	75,000	City property.
New York City Little Sisters of the Poor, R. C	230 X 100 200 X 100	Irregular Garden	17,250	Charitableand religious	274	4 ¹ / ₂ to 12 inc. 37 to 44 inc.	7oth st., south side, " 71st st., south side, "	150,000	Revised Stat., pt. r, chap. r3, title r, sec. 4, subdiv.
New York City	100 X 100	100 X 90 25 X 100	10,000 2,500	Home for Aged People Public School Fire-engine House	279	5, 6, 7, 8	75th st., north side, "	80,000 15,000	City property.
Methodist Episcopal Church	125 X 100	50 X 100	12,500	Religious	279 280	16,17, 18, 19, 20	76th st., north side, "	60,000	Revised Stat., 7 ed., 1882, pt. 1, chap. 13, title 1 subdiv. 3, and chap. 410, Laws of 1882, sec. 827.
New York City German Lutheran Church	100 X 100	100 X 90	10,000	Public School Religious	283 287	5, 6, 7, 8	79th st., north side, " 83d st., north side, "	100,000	City property. Revised Stat., 7 ed., 1882, pt. r, chap. 13, title 1 subdiv. 3, and chap. 470, Laws of 1882, sec. 827. Revised Stat., 7 ed., 1882, pt. r, chap. 13, title 1
Baptist Church		73 x 90	7,500	Religious		18	83d st., north side, "	65,000	subdiv. 3, and chap. 410, Laws of 1882, sec. 827. Revised Stat., 7 ed., 1882, pt. 1, chap. 12, title
Dutch Reformed Church		40 x 75	10,200	"	285	34	85th st., south side, "	75,000	subdiv. 3, and chap. 410, Laws of 1882, sec.827. Revised Stat., 7 ed., 1882, pt. 1, chap. 13, title :
Fortieth St. Presbyterian Church.	L'ALACEST	40 x 98	3,920			231/2, 24	40th st., north side, between Lexington	1	 Subdit. 3, and chap. 470, Laws of 1882, sec. 827. Revised Stat., 7 ed., 1882, pt. 1, chap. 13, tille 1 subditv. 3, and chap. 410, Laws of 1882, sec. 827. Revised Stat., 7 ed., 1882, pt. 1, chap. 13, tille 1 subditv. 3, and chap. 410, Laws of 1882, sec. 827. {Revised Stat., 7 ed., 1882, pt. 1, chap. 13, tille 1 subditv. 3, and chap. 410, Laws of 1883, sec. 827. Revised Stat., 7 ed., 1882, pt. 1, chap. 13, tille 1 subditv. 3, and chap. 410, Laws of 1883, sec. 827.
Eye and Ear Hospital		98 x 70	7,840	Charitable	334	69, 70, 71, 72	and ad avenues	30,000	subdiv. 3, and chap. 410, Laws of 1882, sec. 827. Revised Stat., pt. 1, chap. 13, title 1, sec. 4, subdiv.
Hospital for the Ruptured St. Agnes' R. C. Church	125 X 100.5	75 x 80 75 x 90	12,500	Religious	336	13, 14, 15, 16, 17 28, 29, 30, 31, 32	S. E. cor. 41st street and 4th avenues N. E. cor. Lexington ave. and 42d st 43d street, north side, between Lexing-	160,000	
Methodist Episcopal Church		40 x 80	4,200	"		59, 60	ton and 3d avenues	125,000	Chap. 410, Laws of 1882, sec. 827.
St. Alban's Church, P. E		50 x 80	6,000	"		60, 61	47th street, south side, between Lexing-	60,000	" "
Home and Orphan Asylum, P. E.	300 X 100.5	Irregular	30,000	Charitable and religious.	342	60		40,000	Revised Stat., pt. 1, chap. 13, title 1, sec. 4, subdiv.
N. Y. State Woman's Hospital New York City. St. Patrick's School, R. C	200.10 X 400.5	24.2 x 60 80 x 90	80,000 2,000 8,000	Charitable Fire-engine House Educational	343	10, 11, 12, 12 ¹ / ₄	S. W. cor. Lexington ave. and 49th st. N. E. cor. 4th ave. and 49th st. S. E. cor. Lexington ave. and 50th st. 50th street, north side, between Lexing- ton and 4th avenues.	450,000 16,000 75,000	City property. Chap. 410, Laws of 1882, sec. 827.
New York City. Nursery and Child's Hospital New York City	300 X 150	Vacant Irregular 100 x 90	680 4,500 10,000	Vacant Charitable Educational	344	42, 50 11	N. E. cor. Lexington ave. and 50th st S. E. cor. Lexington ave. and 51st st 51st street, north side, between Lexing- ton and 4th avenues	7.000	City property.
Methodist Episcopal Church		50 x 90	5,400	Religious Fire-engine House and }	345	58, 59	S.W. cor. Lexington ave, and 52d street 51st street, north side, between Lexing-	75,000	Chap. 410, Laws of 1882, sec. 827.
New York City Hebrew Synagogue		75 x 100 Irregular	7,500	Police Station	345 348	30 56 to 61	ton and ad avenues	75.000	City property. Chap. 410, Laws of 1882, sec. 827.
Presbyterian Church	75 X 100	"		"		25, 26	S. W. cor. Lexington ave. and 55th st 55th street, south side, between Lexing- ton and 3d avenues	60,000	
New York City	100 X 100	"	10,000	Court-house and Prison	351	28 to 31	57th street, north side, between Lexing- ton and 3d avenues	100,000	City property.
Orthopædic Dispensary	25 X 100	25 x 80	2,500	Charitable	352	61	59th street, south side, between Lexing- ton and 4th avenues S. E. cor. Lexington ave. and 63d street.		Revised Stat., pt. r, chap. 13, title 1, sec. 4, subdiv.
Hebrew Synagogue St. Vincent Ferrer's R. C. Church	120 X 100	Irregular	12,000	Religious		49 to 51		150,000	Chap. 410, Laws of 1882, sec. 827.
and Schools Seventh Regiment Armory	450 X 100	405 X 200	45,000	Religious & educational. Armory	359	20 to 28, 45 to 53	4th and Lexington avenues, 66th and	300,000	
Mount Sinai Hospital		Irregular	34,000	Charitable	35914	20	67th streets N. E. cor. Lexington ave. and 66th st 66th street, north side, between Lexing-	650,000 275,000	City property. Revised Stat., pt. 1, chap. 13, title 1, sec. 4, subdiv.
Chapin Home	170 X 200	· ····	34,000		3591/4	32	66th street, north side, between Lexing- ton and 3d avenues	175,000	
Hahnemann Hospital Ladies' Baptist Home	125 X 200 125 X 200	: ::::			3591/2	I 6	ton and 3d avenues N. E. cor. 4th avenue and 67th street 67th street, north side, between 4th and	200,000	
Deaf and Dumb Institution	155 X 200	"	31,000		359 1/2	13	Lexington avenues Lexington avenues, west side, between	150,000	Revised Stat., 7 ed., 1882, pt. 1, chap. 13, title
New Vork City	75 x 100 }	Vacant	71,500	Vacant	3591/2	33 }	Lexington avenues, west side, between 67th and 68th streets Block between Lexington and 3d ave- nues, and 67th and 68th streets)	t subdiv. 4. City property.
New York City {	200 X 320 J 200 X 400	Irregular		Normal College	1.000.00		Block bet. Lexington and 4th avenues	250,000	City property.
Foundling Asylum, R. C			80,000	Charitable	359%	33	Block bet. Lexington and yeth avenues and 68th and 69th streets Block bet. Lexington and 3d avenues and 68th and 69th streets	750,000	Revised Stat., pt. 1, chap. 13, title 1, sec. 4, subdiv.
St. John's Church, P. E	50 X 102	50 X 100	5,100	Religious	363	25, 26	72d street, north side, between Lexing-	600,000	Chap. 410, Laws of 1882, sec. 827.
Holy Sepulchre Church, P. E	100 X 102	Irregular	10,200	"	365	5 to 8	ton and 3d avenues	40,000	Chap. 410, Laws of 1002, sec. 027.
German Hospital	450 X 100	"	45,000	Charitable	367	3, 4, 56 to 72	Lexington avenues	300,000	Laws of 1884, chap. 348.
New York City	25 X 102	25 x 70	2,550	Fire-engine House	376	27	ton and 4th avenues 85th street, north side, between Lexing- ton and ad avenues.	300,000	Character
M. E. Church and School	90 X 100	Irregular	9,000	Religious & educational.	376	69 to 72	ton and 3d avenues S. E. cor. 4th avenue and 86th street	100,000	 City property. Revised Stat., 7 ed., 1882, pt. 1, chap. 13, title ; subdiv. 3, and chap. 410, Laws of 1882, sec. 827. Revised Stat., 7 ed., 1882, pt. 1, chap. 13, title subdiv. 3, and chap. 410, Laws of 1882, sec. 827. Revised Stat., 7 ed., 1882, pt. 1, chap. 13, title subdiv. 3, and chap. 410, Laws of 1882, sec. 827. City property.
Canadian Church, R. C	50 X 102	50 X 100	5,100	Religious	367	26, 27	76th street, north side, between Lexing- ton and 3d avenues	} 20,000	Revised Stat., 7 ed., 1882, pt. 1, chap. 13, title subdiv. 3, and chap. 410, Laws of 1882 36, 237
Hebrew Synagogue	25 X 102	25 X 100	2,550	"	373	14	ton and 3d avenues 82d street, north side, between Lexing- ton and 4th avenues	15,000	Revised Stat., 7 ed., 1882, pt. 1, chap. 13, title subdiv. 3, and chap. 410, Laws of 1882, sec. 807
New York City Holy Trinity Church, P. E	150 X 100	125 X 100 Irregular	12,500	Public School Religious	427	20 to 26	S. E. cor. Lexington avenue and 68th st. N. E. cor. Madison avenue and 42d st. 43d street, south side, between Madison	125,000 350,000	City property. Chap. 410, Laws of 1882, sec. 827.
Holy Trinity Dispensary		40 x 90	4,000	Charitable	1	48	A3d street, south side, between Madison and Vanderbilt avenues N. E. cor. 5th avenue and 43d street	40,000	Revised Stat., pt. 1, chap. 13, title 1, sec. 4, subdiv. 4
Hebrew Synagogue St. Bartholomew's Church, P. E. {	70 x 75)	Irregular		Religious		1 to 7 56 to 61	N. E. cor. 5th avenue and 43d street S. W. cor. Madison avenue and 44th st	650,000	Chap. 410, Laws of 1882, sec. 827.
Church of Disciples	75 X 100 \$ 125 X 125	" …			1.000	48	S. E. cor. Madison avenue and 45th st 5th avenue, cast side, between 45th and	200,000	" "
Church of Holy Apostle, P. E {		"		"		3	46th street, south side, between Madison	150,000	** **
Home of Sisters of Mercy	40 X 100	40 x 93	4,000	Educational		65			
Church of Resurrection Columbia College	75 X 100 200 X 400	Irregular	7,500 80,000	Religious Educational		21 to 23 21 to 52	and 4th avenues. N.E. cor. Madison avenue and 47th st. Block between Madison and 4th avenues and 49th and 50th streets. Block between 51th and 5ad streets and 5th and Madison avenues.	00,000	
Orphan Asylum, R. C		"	88,200	Charitable		x	Block between 51th and 52d streets and	750,000	City Consolidation Act, sec. 824, subdiv. r. Revised Stat., 7 ed., 1882, pt. 1, chap. r3, title 1
	210 X 400	"	84,000	"	436	33	Block between 51st and 52d streets and	500,000	Revised Stat., 7 ed., 1882, pt. 1, chap. 13, title 1
Roman Catholic Cathedral {	100 x 75 }		78,750	Religious	435	{ 1 to 17%	Sth and Madison avenues Block between 51st and 52d streets and Madison and 4th avenues Block between 50th and 51st streets and Madison and 5th avenues S. W. cor. Madison avenue and 53d st.	2,000,000	Revised Stat., 7 ed., 1882, pt. 1, chap. 13, title r
Presbyterian Church	200 X 350 } 120 X 125	"	15,000	"		56 to 60	S. W. cor. Madison avenue and 53d st	350,000	City Consolidation Act, sec. 824, subdiv. r. {Revised Stat., 7 ed., 1882, pt. 1, chap. 13, title 1 sec. 4, subdiv. 4. {Revised Stat., 7 ed., 1882, pt. 1, chap. 13, title 1 sec. 4, subdiv. 4. {Revised Stat., 7 ed., 1882, pt. 1, chap. 13, title 1 subdiv. 3, and chap. 410, Laws of 1882, sec. 827, Revised Stat., 7 ed., 1882, pt. 1, chap. 13, title 1 subdiv. 3, and chap. 410, Laws of 1882, sec. 827, Chap. 410, Laws of 1882, sec. 837. Revised Stat., 7 ed., 1882, pt. 1, chap. 13, title 1 subdiv. 3, and chap. 410, Laws of 1882, sec. 827, Chap. 410, Laws of 1882, sec. 837. Revised Stat., 7 ed., 1882, pt. 1, chap. 13, title 1 subdiv. 3, and chap. 410, Laws of 1882, sec. 837. Revised Stat., 7 ed., 1882, pt. 1, chap. 13, title 1 subdiv. 3, and chap. 410, Laws of 1882, sec. 837.
Sisters of Charity, R. C Reformed Episcopal Church	50 X 100	50 x 70	5,000	Educational Religious		21, 22 21 to 24	N. E. cor. Madison avenue and 54th st.	80,000	Chap. 410, Laws of 1882, sec. 827. Revised Stat., 7 ed., 1882, pt. 1, chap 12, title
Reformed Episcopal Church Dutch Reformed Church		Irregular	1 (2) (3) (3)	"		21 to 24	" " 57th st.	350,000	subdiv. 3, and chap. 410, Laws of 1882, sec. 827. Revised Stat., 7 ed., 1882, pt. 1, chap. 12, title
Durch Actornied Church	/3 1150	"			444	20	5/	220,000	and dive a and aban and Tanan of 00

a second s	10000		and the second se				and the second sec			subdiv. 3, and chap. 410, Laws of 1002, sec. 827.
Dutch Reformed Church	75	x 150	"	11,250	"	442	26	" " 57th st.	350,000	Revised Stat., 7 ed., 1882, pt. 1, chap. 13, title 1, subdiv. 3, and chap. 410, Laws of 1882, sec. 827.
Madison Avenue M. E. Church	100	x 90	"	9,000	"	445	21 to 24	" " 6oth st.	175,000	Revised Stat., 7 ed., 1882, pt. 1, chap. 13, title 1, subdiv. 3, and chap. 410, Laws of 1882, sec. 827.
Madison Avenue Baptist Church.	80	x 135	"	10,800	"	448	48 to 50	S. E. cor. Madison avenue and 64th st.	175,000	Revised Stat., 7 ed., 1882, pt. 1, chap. 13, title 1, subdiv. 3, and chap. 410, Laws of 1882, sec. 827.
Church of the Holy Spirit, P. E	100	X 100	"	10,000	"	451	21 to 24	N. E. cor. Madison avenue and 66th st	175,000	
Union Theological (Presbyterian) Seminary Lenox Library	200	X 125 X 125	200 X 100 200 X 100	25,000 25,000	Educational Free Library	454 455	31 to 41 1 to 5 & 68 to 72	4th ave., west side, bet. 69th and 70th sts. Block between 70th and 71st streets, and Madison and 5th avenues	250,000 750,000	Chap. 410, Laws of 1882, sec. 827. " sec. 824.
Presbyterian Hospital	200	x 400	Irregular	80,000	Charitable	455	21 to 52	Block between 70th and 71st streets and Madison and 4th avenues	650,000	
Phillips' Presbyterian Church, Chapel and Home for Aged Women	75 125	X 100 X 102	İrregular	20,250}	Charitable	458	21 to 29	N.E. corner of Madison avenue and 73d street	275,000	Revised Stat., pt. 1, chap. 13, title 1, sec. 4, subdiv. 4.
Sisters of Mercy, R. C. School	204	x 300	"	61,200	Educational & religious		{ 21 to 32 41 to 52}	Block between 81st and 82d streets and 4th and Madison avenues	300,000	Chap. 410, Laws of 1882, sec. 827.
P. E. Church	204	X 100	Frame	20,400	Religious	466	33 to 40	Block between 81st and 82d streets and Madison and 4th avenues	75,000	Revised Stat., 7 ed., 1882, pt. 1, chap. 13, title 1, subdiv. 3, and chap. 410, Laws of 1882, sec. 827.
St. Lawrence R. C. Church	204	X 100 X 225		22,950	(Educational, chari-) table and religious)	468	321/2 to 49	N. W. cor. of 4th ave. and 83d street	· 250,000	Revised Stat., 7 ed., 1882, pt. 1, chap. 13, title 1, subdiv. 3, and chap. 410, Laws of 1882, sec. 827.
Hebrew Synagogue		x 95	70 x 90	7,125	Religious	449	56 to 58	S.W. cor. Madison ave. and 65th street.	125,000	Revised Stat., 7 ed., 1882, pt. 1, chap. 13, title 1, subdiv. 3, and chap. 410, Laws of 1882, sec. 827.
St. James' Church, P. E.		X 102 }	75 X 100	10,050	Religious		21 to 25	N. E. cor. Madison ave. and 71st street.	175,000	Revised Stat. 7 ed 1882 pt r chap to title -
New York City	446	x 445		198,470	Public Park	525 526	2	6th ave., east side, bet. 40th and 42d sts.	2,000,000	City property.
	455	x 474		215,670	Distributing Reservoir.	2	1	5th ave., west side, bet. 40th and 42d sts.	1,800,000	"

THE CITY RECORD.

DESCRIPTION OF PROPERTY. BLOCK NO. FOR WHAT PURPOSE USED. ASSESSED VALUE. STREET OR AVENUE. REASON FOR EXEMPTION. WARD NO. NAME OF OWNER OR OCCUPANT. Size of Building. Superficial Feet in Lot. Size of Lot. Revised Stat., 7 ed., 1882., pt. 1, chap. 13, title 1, subdiv. 3, and chap. 410, Laws of 1882, sec. 827. Revised Stat., 7 ed., 1882, pt. 1, chap. 13, title 1, subdiv. 3, and chap. 410, Laws of 1882, sec. 827. Revised Stat., 7 ed., 1882, pt. 1, chap. 13, title 1, subdiv. 3, and chap. 410, Laws of 1882, sec. 827. Revised Stat., 7 ed., 1882, pt. 1, chap. 13, title 1, subdiv. 3, and chap. 410, Laws of 1883, sec. 827. Revised Stat., 7 ed., 1882, pt. 1, chap. 13, title 1, subdiv. 3, and chap. 410, Laws of 1882, sec. 827. Revised Stat., 7 ed., 1882, pt. 1, chap. 13, title 1, subdiv. 3, and chap. 410, Laws of 1882, sec. 827. 42d st., north side, bet. 5th and 6th aves. 18 to 20 \$150,000 14,800 Religious..... 527 Presbyterian Charch 100 x 148 Irregular ... ii. ... 529 38 to 41 S. W. cor. of 5th ave. and 45th street... 350,000 Universalist Church..... 100 x 100 10,000 Fifth Avenue Baptist Church.... 75 x 100 -... 46th street, north side, near 5th avenue 150,000 43, 44, 45 530 7,500 St. Stephen's Church, P. E. 40 x 100 ii. 10 to 11 46th st., north side, bet. 5th and 6th aves. 50,000 531 4,000 40 x 90 ** 30 to 37 N. E. cor. of 48th street and 5th avenue. 750,000 Collegiate Dutch Ref'd Church.. 100 x 200 Irregular.... 533 20,000 N. E. cor. of 53d street and 5th avenue. St. Thomas' Church, P. E. 100 x 200 ... 30 to 37 750,000 - ++ 20,000 538 Block between 54th and 55th streets on west side of 5th avenue....... N. W. cor. of 55th st. and 5th avenue.... St. Luke's Hospital..... 210 x 400 ** 84,000 Charitable..... 539 34 Chap. 410, Laws of 1882, sec. 824. Revised Stat., 7 ed., 1882, pt. 1, chap. 13, title 1, subdiv. 3, and chap. 410, Laws of 1882, sec. 827. 1,200,000 750,000 Presbyterian Church..... 100 x 200 Religious 540 30 to 37 20,000 Intersection of 58th and 59th streets and 5th avenue..... From 59th to 86th streets, and from 5th to 6th avenue.... Public Plaza..... 150 X 200 Vacant Park 30,000 750,000 City property. 6,949,080 44 Central Park 970 x 7, 164.8 21,000,000 44 \$55,013,500

JAMES W. CONNOLLY, Deputy Tax Commissioner.

MAY 27, 1885.

Statement of Real Estate Exempt from Taxation in the Twentieth Ward of the City of New York, as appears by the Books of Annual Record of Assessed Valuations of Real Estate for the Year 1885.

	Descri	PTION OF PROP	ERTY.		No.			Assessed	
NAME OF OWNER OF OCCUPANT.	Size of Lot.	Size of Building.	Superficial Feet in Lot.	FOR WHAT PURPOSE USED.	BLOCK N	WARD NO.	STREET OR AVENUE.	VALUE.	REASON FOR EXEMPTION.
New York City		Irregular	7,407	P. D., Grammar School No. 33		1843	428 West 28th street		City property.
""	100 x 98.9		9,875	Grammar School No. 33		1844 1848	424 "	1 175 000	**
"				Grammar School No. 48		1849 1926	126 "	175,000	
Dutch Reformed Church	25 x 98.9		2,469	Church		2205 2206	160 West 29th street		Chap. 410, Laws of 1882, sec. 827.
New York City	23 x 98.9	23 X 75 ex.	2,272	Engine Co. No. 1		2260	165 " 124 West 30th street	25,000 175,000	City property.
New York Colored Mission	26 X 98.9	26 x 75 ex.		Grammar School No. 26 Church		2545 2507	135 "	25,000	Chap. 410, Laws of 1882, sec. 827.
New York City German Catholic Church	50 x 98.9 55 x 100	50 x 80.4 Irregular	4,938 5,500	29th Precinct Station-house Church		2568 2579	137 and 139 "	75,000	City property.
** *******	20 X 100		2,000	"		2579%2	211 "	i	
	14.6 x 98.9 12.101 x 98.9		1,187			2580 2581	213 215 West 31st street		Char Tana Can an a
	21.6 X 98.9 21.6 X 97.6			4		2839 2840	212 ¹¹ ······	250,000	Chap. 410, Laws of 1882, sec. 827.
** ******	21.6 x 97.6		2,095			2841 2842	208 " 206 "		
u	25 x 97.6		2,437	" ·····		2843	204 "]	
Methodist Church Roman Catholic Church		"	6,813 11,850	"" """""""""""""""""""""""""""""""""""		26141/2 2885	337 West 30th street	65,000 125,000	и и
School, Sisters of St. Mary	25 X 98.9	25 X 50.4	2,469	School		2903	227 "	15,000	
School of St. Michaels St. Michael's R. C. Church	105 × 98.9	Irregular	1,401	Church		2945 ¹ /2 2945	411 "		
······		41		"		3089 3090	412 West 32d street		
"	25 x 98.9		2,469			3091	410 "	\$ 550,000	
"	24.8 X 100	"		"	****	3092 591	381 Ninth avenue	550,000	
" ······				** ************************************		592 593	379 " ······		
41	24.81 × 75		1,856	**		594	375 "		
St. Francis' Parochial School	24.8 X 75 25 X 51.8	25 x 50	1,856	School		595 3152	146 West 32d street	10,000	
Jewish Cemetery Manhattan College	37 x irreg.	Irregular		Cemetery College.		3201 3204	161 " ······	20,000	Revised Stat., pt. 1, chap. 18, title 4, art. 1, sec. 1
	25 X 135.2	4	3,379		++++	3205	213 "	100,000	Chap. 410, Laws of 1882, sec. 827.
New York City		25 X 70 EX.		Engine Co. No. 4		3206 3398	215 440 West 33d street	25,000	City property.
Baptist Church Presbyterian Church	75 X 98.9	Irregular	7,407	Church		697½J	325 " ········	75,000	Chap. 410, Laws of 1882, sec. 827.
Methodist Church	77 x 98.9		2,419 7,604	"		3550 3045	250 West 34th street	100,000	
Presbyterian Church			2,962 2,469	"		3679 3680	126 " ······	150,000	
Reformed Dutch Church	25 x 98.9		2,469			3681	116 " ·······	}	
"	25 × 98.9		2,469 2,469	"		3735 3736	305 "	100,000	
Sisters of St. Mary	25 X 98.9 25 X 98.9		2,469 2,469	School		3737 3759	405 "	1	
Methodist Church	25 x 98.9		2,469			3760	407 460 West 35th street	35,000	п и
Presbyterian Church	25 X 98.9		2,409 2,469	Church		3833 3899	230 ")	
44 +++++++++++++++++++++++++++++++++++			2,469 2,469	** ***********************************		3900 3901	230 "	65,000	
Union Tabernacle	30 X 129		3,870			3934	137 "	60,000	
New York State Arsenal	8.4 x 98.9		1,975 823	State Arsenal		3935 3939½	137 " 153 "	1	
			2,469 2,469			3940 3941	155 "		
	25 X 98.9	** ****	2,469	"		3942	159 "	-	Revised Stat., pt. 1, chap. 13, title 1, sec. 4, subdiv
	24.9 X 100		2,469 2,475	**		3943 1165	161 "	\$ 500,000	Kevisce Stat, p. 1, chap. 13, the 1, sec. 4, subury
	24.8 × 100 24.8 × 100		2,467 2,467	"		1166 1167	503 " ······		
**	24.8 X 100		2,467			1168	507]	City property
New York City	25 x 98.9	25 x 75 ex.	9,875 2,469	Grammar School No. 32 Occupied by the Adult Blind.		3989 4079	432 West 36th street	150,000 25,000	City property.
Baptist Church Methodist Cemetery		Irregular	3,950 3,703	Church Cemetery		4153 4233	154 " 331 "	40,000 20,000	Chap. 410, Laws of 1882, sec. 827. Revised Stat., pt. 1, chap. 18, title 4, art. 1, sec. 10.
New York City	25 x 98.9	50 x 70 ex.	1 2,469	20th Precinct Station-house		4333	434 West 37th street	50.000	City property.
"	25 X 110.4) -	2,469 2,758	Engine Co. No. 26		4334 4392	436 "	25,000	
R. C. School, Holy Innocents R. C. Church, Holy Innocents	24 X 08.9	24 X 70 Irregular	2,352	School		4409	134 " ······	250,000	Chap. 410, Laws of 1882, sec. 827.
New York City	25 x 98.9		9,776 2,469	Primary School No. 48		4413 4522	513 "	1	Cimentation
"	25 x 98.9 24 x 98.9	"	2,469 2,352			4523 4524	515 " 517 "	100,000	City property.
[25 x 98.9		2,469	Asylum		5013	201 West 39th street	1 - 1	
R. C. Orphan Asylum, St. Vin-	25 x 98.9	"	2,469 2,469	"		5014	217 "	130,000	Revised Stat., pt. 1, chap. 13, title 1. sec. 4, subd 4, and chap. 410, Laws of 1882, sec. 827.
	33 x 98.9 24 x 98.9		3,258 2,352	" ······		5016 5017	223 "]	
P. E. Church, St. Chrystosom	24.81 × 100 24.81 × 100	Irregular	* 2,467 2,467	Church		1006	548 Seventh avenue		
	24.8 X 100	"	2,467	**		1008	544	170,000	Chap. 410, Laws of 1882, sec. 827.
Second Ref. Presbyterian Church	24.84 × 100 18 × 98.9		2,467	" ·····		1000 5018	542 225 West 39th street	1	
11 11 11 11	25 x 98.9 32 x 98.9	: ::::	2,469 3,160	"		5019 5020	227 " 220 "	100,000	a 4
Methodist Church	25 x 98.9		2,469	"		5178	348 West 40th street	40,000	
Dutch Evangelical Church	25 x 98.9 25 x 98.9	"	2,469 2,469			5179 5210	346 " ······	}	
	25 x 98.9 25 x 98.9	:	2,469 2,469	"	1.2.2	5211 5212	244 " ······	70,000	
Congregational Church	18.6 x 100	"	1,850	"		324	461 Tenth avenue	ĺ	
	18.6 X 100 18.6 X 100		1,850 1,850	" ·········		325 326	459	\$ 50,000	ii ii
Northwestern Dispensary	18.6 X 100	. "	1,850	" Dispensary		327	455 471 Ninth avenue	1	
	25 X 100 25 X 100	50 X 100	2,500 2,500			550 551	469 "		City property.
Church of the Apostles, P. E Presbyterian Church	98.9 X 125 24.81 X 100	Irregular	12,343 2,467	Church		654 681	372 "	100,000	Chap. 410, Laws of 1882, sec. 827.
"	24.5 X 100		2,467	"		682	374 "	100,000	
	24.8 × 100 24.8 × 100		2,467 2,467			683 684	378 "]	
Institution for the Blind	24.8 X 100 24.8 X 100		2,467 2,467	Blind Asylum		697A 697B	9th avenue	-	
	24.8 × 100		2.467			697C	"		
" ······	24.8 X 100 24.8 X 100		2.467 2.467			697D 697E	"	750,000	Revised Stat., pt. 1, chap. 13, title 1, sec. 4, subdiv
"	24.8 × 100 24.8 × 100		2,467			697F 697G	" ······	1	
	24.8 X 100		2,467 2,467	"		697H 697	"		
Dutch Church	300 x 197.6 24.8 x 100	Irregular	59,250 2,467	Church		697 734	33d and 34th streets 712 Ninth avenue	{	Chan up I am (10 and 1
Children's Aid Society	24.8 X 100	"	2,467	"		735	714 "		Chap. 410, Laws of 1882, sec. 827.
	25 X 100		2,500	Home		1062	404 Seventh avenue	75,000	" sec. 824.

THE CITY RECORD.

	Description		ERTY.						
NAME OF OWNER OR OCCUPANT.	Size of Lot.	Size of Building.	Superficial Feet in Lot.	FOR WHAT PURPOSE USED.	BLOCK N	WARD NO.	STREET OR AVENUE.	Assessed Value.	REASON FOR EXEMPTION.
New York City	50 x 665 60 x 580 60 x 436 20 x 144 irreg. 40 x 500		33,250 34,800 26,160 4,352 20,000	Pier		52831/2 5289 5290 5291 5292 5293 5293 5293 5283	Foot of 30th street	\$20,000 35,000 40,000 25,000 5,000 20,000 18,000 15,000	City property.
								\$5,603,000	

Statement of Real Estate Exempt from Taxation in the Twenty-first Ward of the City of New York, as appears by the Books of Annual Record of Assessed Valuations of Real Estate for the Year 1885.

Iame of Owner or Occupant.	197.6 x 406.4 238.6 244 15.3 x 37 52 x 98.9 125 x 98.9 irr. 35 x 68	Size of Building. Irregular Bulkhead Small pier	80,253	FOR WHAT PURPOSE USED.	BLOCK	WARD NO.	STREET OR AVENUE.	Assessed Value.	REASON FOR EXEMPTION.
Iethodist Episcopal Church Iew York City iew York City i	197.6 x 406.4 238.6 244 15.3 x 37 52 x 98.9 125 x 98.9 irr. 35 x 68	Bulkhead	80,253						
fethodist Episcopal Church lew York City.	238.0 244 15.3 x 37 52 x 98.9 125 x 98.9 irr. 35 x 68	Bulkhead		Hospital, College, etc		4667)	P-181	-(*=+)	
tethodist Episcopal Church lew York City t. Leo Roman Catholic Church .	15.3 x 37 52 x 98.9 125 x 98.9 irr. 35 x 68					4707	26th to 28th street, and 1st ave. to East river	\$1,500,000	City property.
ew York City.	125 x 98.9 irr. 35 x 68					5032 5034		#1,300,000	City property.
Leo Roman Catholic Church .	35 x 68	Irregular	5,135	Grammar School No. 14		3191 3194, 3197	221 East 27th street	60,000	Chap. 410, Laws of 1882, sec. 827.
. Leo Roman Catholic Church .	15 X 68	"	2,380	"		3215, 3216	230 and 232 East 28th street 228 East 28th street		Characteristic
Leo Roman Catholic Church .	25 x 68	" ····	1,700	" ·····		32161/2 3217	226 "	250,000	City property.
	25 X 98.9	" ····	2,469 2,469	Church		3218 1227	II "	110,000	Chap. 410, Laws of 1882, sec. 827.
oman Catholic School	25 x 98.9 25 x 98.9	25 x 60 ex.	2,409 2,469	School		1228 2254	13 " 145 "	}	
Stephen's R. C. Church	25 x 98.9 95 x irreg.	25 x 60 ex. Irregular	2,469 16,787	Church		2255 2257	147 " 149 "	1	
	25 x 98.9 23 x 98.9	23 x 75 ex.	2,469	Hook and Ladder Co. No. 7		2275 3242	144 East 29th street 217 East 28th street	350,000	
	25 X 08.0	25 x 75 ex.	2,469	Station-house Society Building		1273	34 East 29th street	30,000	"
nerican Geographical Society E. Church of the Transfigu-)	25 X 98.9	25 x 60 ex. Irregular	2,469	Church	1.1.1.1.1.1.1	\$ 1296, 1297,)	3, 5, 7 and 9 East 29th street	50,000	
ciety of the Home for the	10 1 90.9			Cuanon contraction		1 1298, 12995	5, 5, 7 and 9 zaar sym success.	230,000	Chap: 410, Laws 01 1002, Sec. 027.
Friendless ebrew Synagogue ciety of the Home for the	75 x 98.9 25 x 98.9	75 x 90 25 x 90	7,407 2,469	Home Church		1320, 1322 2330	27 and 29 East 29th street 135 East 29th street	100,000 35,000	Revised Stat., pt. 1, chap. 13, title 1, sec. 4, subdiv. Chap. 410, Laws of 1882, sec. 827.
Friendless	75 x 98.9	Irregular	7.407	Home Church		1345	30 East 30th street	75,000	Revised Stat., pt. 1, chap. 13, title 1, sec. 4, subdiv.
	25 x 98.9 25 x 98.9	· ····	2,469 2,469	"		3344 3345	207 "	150,000	Chap. 410, Laws of 1882, sec. 827.
nue Presbyterian Church)	25 x 98.9 25 x 98.9	"	2,469 2,469	" ·····		3340 3347	211 "] -5-1	
E. Church of the Reconciliation	23 x 98.9 60 x 98.9	25 x 50 Irregular	2,271 5,925	Nursery Church		3368, 3369	248 East 31st street 246 and 242 East 31st street	\$ 50,000	
ew York City	25 x 98.9	" …	2,469 2,469	Primary School No. 16		3417	209 East 32d street	ĺ	
** *************	25 x 98.9		2,469			3448 3449	213 "	175,000	City property.
"	25 X 75	25 X 75	2,469 1,875	Engine-house		3450 2600	215 "	20,000	**
elps Mission		Irregular	10,000 2,469	Church		1693 4376	61 East 34th street	375,000	Chap. 410, Laws of 1882, sec. 827.
w York City	25 X 98.9	30.4 x 80 ex.	2,469 3,033	"		4377 2744	314 "· · · · · · · · · · · · · · · · · · ·	{ 40,000 40,000	City property.
edenborgian Church	25 x 98.9	Irregular	2,459	Church		2756	124 ")	Chap. 410, Laws of 1882, sec. 827.
	25 x 98.9		2,469 2,469	"		2757 2758	114 "	\$ 100,000	Chap. 410, Daws of 1002, Sec. 827.
	25 x 98.9 30.4 x 156.5		2,469 4,744	School		697 3668	65 West 35th street 229 East 36th street	40,000	
	25.8 x 99.10 16.8 x 98.9	:	2,537 1,646	"		3669 4456 ¹ /2	231 " ·········	40,000	
"	16.8 x 98.9 16.8 x 98.9	" ····	1,646 1,646	"		4456	309 " · · · · · · · · · · · · · · · · · ·	1	
	25 x 98.9	"	2,469	"		4457 4458	313 "	75,000	
*	25 x 98.9 25 x 98.9	"	2,469 2,469	" ····································		4459 4460	317 "	1	
** ******	25 x 98.9 10 x 98.9		2,469 988			4461 4462½	319 "]	-
	10 X 98.9 25 X 98.9	" ·····	988 2,469	Church		4493½ 4194	310 East 37th street	1	
	25 x 98.9		2,469	11 11		4495	310 "	125,000	"
**	25 x 98.9 25 x 98.9	· · · · · ·	2,469	"		4496 4497	310 "	Į	
	25 x irreg. 25 x irreg.		8,125	"		3719 3720	221 " ······	75,000	ee 11
w York City 1	25 x irreg.	" …	19,020	Grammar School No. 49		3721 3726	221 "· ·······	250,000	City property.
		19.3 x 75 ex Irregular	1,903 2,469	N. Y. Fire Department Church		3856 1067	216 East 40th street	20,000	"
	25 x 98.9		2,469	"		1068	56 "	125,000	Chap. 410, Laws of 1882, sec. 827.
way Tabernacle "	98.9 x 150	"	14,812	"		{615, 616, 617, } (618, 619, 620)	N. E. corner 6th ave. and 34th st.	600,000	
sbyterian Church	98.9 X 150 98.9 X 145	"	14,812 14,318			272 887, 888, 889, 890	274 Fifth avenue N. W. corner 37th st. and 5th ave.	500,000 550,000	en eu
testant Episcopal Church	62.9 × 125 24.8 × 95	24.8 x 70 ex	7,843 2,344	Library		1719	S. E. corner 35th st. and 5th ave. 64 Madison avenue	250,000 30,000	11 11 11 11
tgers Presbyterian Church	74.1 × 95	Irregular	7,038	Church		1237	90 "	200,000	и и и и
testant Episcopal Church 73	4.IXI50 irreg.		9,844 12,422	"		1871 1746	245 " ······ 207 " ·····	250,000 275,000	и и и и
sbyterian Church	78 X 150 98.9 X 130	" …	11,700			1383, 1384, 1385 1757	30 Fourth avenue N. W. corner 39th st. and 4th ave.	225,000 350,000	10 EC 10 H
st Baptist Church	24.9 x 80 24.8 x 80	" …	1,980	"		2021 2022	N. W. corner 39th st. and 4th ave.		
"	24.8 x 80	"	1,973			2023	11 11 11 11	400,000	** **
"	24.8 x 80 24.8 x 80	"	1,973 1,973	"		2024 2025			
	24.8 x 80 49.4 x 80	49.4 x 80	1,973 3,947	······		2026 2329	Southwest corner 30th street and		
	74.1 X 125	Irregular	9,260	"		2796	Lexington avenue Northeast corner 35th street and	60,000	" "
				Pier		5035	Lexington avenue Foot of 26th street, East river	175,000 25,000	" " City property.
"·····································	40 X 373.6 41 X 262		14.940	"		50311/2	" 28th "	20,000	ii ii
	60 X 281 60 X 237		16,860 14,220	"		5031E 5031 D	" 31st "	18,000 16,000	**
"	41 x 195 39.6 x 95.6		7,995 3,772	" "		50314 5031B	" 33d "	14,000	44 11
"	38.6 x 155		5,967	"		5031A	" 38th "	10,000	"

F. C. WAGNER, Deputy Tax Commissioner.

=

1179

Statement of Real Estate Exempt from Taxation in the Twenty-second Ward of the City of New York, as appears by the Books of Annual Record of Assessed Valuations of Real Estate for the Year 1885.
--

		DESCRI	PTION	OF PROP	ERTY.	FOR WHAT PURPOSE	No.	1.000000000	Acres and and	Assessed	and the second sec
NAME OF OWNER OR OCCUPANT.				Superficial Feet in Lot.	USED.		WARD NO.	STREET OR AVENUE.	VALUE.	REASON FOR EXEMPTION.	
St. John's M. E. Church	75	x 98.9	75	x 98.9	7,406	Church	I	38, 39, 40	1c8 to 112 Forty-first street	\$75,000	Revised Stat., 7 ed., 1882, pt. 1, chap. 13, title 1, sec.
Hebrew Synagogue	100	X 100.5	100	X 100.5	10,000	"	5	19 to 22	123 to 129 Forty-fourth street	175,000	4, subdiv. 3, and chap. 410, Laws of 1882, sec. 827. Revised Stat., 7 ed., 1882, pt. 1, chap. 13, title 1, sec.
Anthon Memorial Church	80	X 100.5	70	x 90	8,000		9	13½ to 16	137 to 141 Forty-eighth street	125,000	4, subdiv. 3, and chap. 410, Laws of 1882, sec. 827. Revised Stat., 7 ed., 1882, pt. 1, chap. 13, title 1, sec.
Baptist Church	70	x 100.5	70	x 85	7,000	"	14	5 to 7	157 to 161 Fifty-third street	60,000	4, subdiv. 3, and chap. 410, Laws of 1882, sec. 827. Revised Stat., 7 ed, 1882, pt. 1, chap. 13, title 1, sec.
Chapel R. D. Church	75.5	X 100	45	x 98	7,500	"	15	1, 2, 3	163 and 165 Fifty-fourth street	35,000	4. subdiv. 3, and chap. 410, Laws of 1882, sec. 827, Revised Stat., 7 ed., 1882, pt. 1, chap. 13, title 1, sec.
New York City. School of Ethical Culture Calvary Church	50	X 100.5 X 100.5 X 100.5	50	x 100.5 x 80 x 100.5	10,000 5,000 16,200	Public School Ethical School Church	15 15 18	16 to 19 25, 26 15	125 to 131 " 111 and 113 "	125,000 30,000 200,000	4, subdiv. 3, and chap. 410, Laws of 1882, sec. 827. City property. Chap. 410, Laws of 1882, sec. 827.
New York City	125 100	x 98.9 x 98.9	125	x 98.9 x 98.9	12,750 9,800	Public School	41 42	10 to 13 17 to 27	239 and 241 Fortieth street 225 to 229 Forty-first street 220 to 224 Forty-second street	80,000 70,000	City property.
Baptist Church Widows' Home.		x 98.9 x 100.5	5 60	x 98 x 90 x 50	7,644	Church Home		42 to 44 6 to 9	220 to 224 Porty-second street 251 to 257 "	100,000 75,000	Chap. 410, Laws of 1882, sec. 827. Revised Stat., pt. 1, chap. 13, title 1, sec. 4, subdiv. 4.

-

THE CITY RECORD.

MAY 27, 1885.

	Descr	IPTION OF PROP	PERTY.	FOR WHAT	No.			ASSESSED	
NAME OF OWNER OR OCCUPANT.	Size of Lot.	Size of Building.	Superficial Feet of Lot.	PURPOSE USED.	BLOCK	WARD NO.	STREET OR AVENUE.	VALUE.	REASON FOR EXEMPTION.
Presbyterian Church		80 x 80	8,000	Church		15	233 to 239 Forty-second street 251 to 255 Forty-third street	\$75,000 25,000	Chap. 410, Laws of 1882, sec. 827.
resbyterian Church	50 X 100.5	55 X 100.5 50 X 80	5,500 5,000		45	45 to 50	228 and 230 Forty-fifth street	40,000	
ew York City Iethodist Church	50 X 100.5	22 X 97 50 X 100.5	2,134 5,000	Engine-house Church	48	57, 58	Corner 8th avenue and 45th street 238 and 240 Fiftieth street	15,000 \$8,000	City property. Chap. 410, Laws of 1882, sec. 827.
lethodist Episcopal Church entral Presbyterian Church	75 X 100.5	75 X 100.5	7,500		54	8 to 10 38 to 41	229 to 233 Fifty-third street 57th street, near 7th avenue	50,000 150,000	
ew York City		120 x 89 25 x 80	2,500	Engine-house		14	233 Fifty-eighth street	20,000	City property.
cross	200 X 100.5	100 X 70 100 X 100.5	20,000	Church	89	9 to 14	231 to 239 Forty-second street	175,000	Chap. 410, Laws of 1882, sec. 827.
sters of Charity and Industrial School		43 x 63	17,500	School	89	50 to 56	43d street, between 8th and 9th avenues	40,000	
aptist Church	44.81 × 100	44.81 X 100	4,400 1,950	Church Engine-house.	89	481/2	Forty-third street, rear 304 Forty-seventh street	12,000	City property.
ew York City	50 X 100.5	35 x 45 50 x 80	5,000	Police Station	94	37 9, 10	339 and 341 Forty-seventh street	40,000	u u
ethodist Church	150 X 100.5 64 X 100.5	150 X 100 64 X 80	15,000	Public School		14 to 19 6½ to 8	325 to 331 " 357 and 359 Forty-eighth street	100,000 50,000	Chap. 410, Laws of 1882, sec. 827.
erman Lutheran Church	20.7 X 100.5	20.7 x 60 57 x 80	2,000	<i>a</i>		7, 8	732 Ninth avenue 355 to 359 Fifty-first street	12,000	
ew York City	125 X 100.5	125 X 100.5	5,700	Public School	99	22 to 26	311 to 321 Fifty-second street	100,000	City property.
hildrens' Aid Society	40 X 100.5	34 x 65 75 x 100	4,000	Aid Society Church		51, 52 38 to 41	340 and 342 Fifty-third street 306 to 312 Fifty-fourth street	15,000 40,000	Chap. 410, Laws of 1882, sec. 824, subdiv. 12. Chap. 410, Laws of 1882, sec. 827.
"	75 X 100.5	75 X 125	7,500	"	103	49 to 51 141/2 to 171/2	332 to 336 Fifty-seventh street	90,000	
hurch of the Disciples	60 X 100.5		8,100 6,000	"	103	20, 21	56th street, bet. 8th and 9th avenues	50,000	
eformed Dutch Church	75 X 100.5 100 X 102.2	75 X 100.5 50 X 80	7,500	"		26 to 28 3½ to 6	307 to 311 Fifty-seventh street 71st street, bet. 8th and 9th avenues	90,000	
**	100 X 102.2		10,200	"	118	59 to 611/2	418 and 420 Forty-first street	50,000 35,000	Revised Stat., 7 ed., 1882, pt. 1, chap. 13, title 1, se
ose Memorial Church		38 x 30	4,900			43, 44			4, subdiv. 3, and chap. 410, Laws of 1882, sec. 82
resbyterian Church		35 x 70	5,000	"	132	49, 50	432 and 434 Forty-fourth street	35,000	Revised Stat., 7 ed., 1882, pt. 1, chap. 13, title 1, sec. 4, subdiv. 3, and chap. 410, Laws of 1882, sec. 829
. John's M. E. Church	25 x 80	25 X 70	2,000	"	133	3	roth avenue and 44th street	30,000	Revised Stat., 7 ed., 1882, pt. 1, chap. 13, title 1, sec 4. subdiv. 3, and chap. 410, Laws of 1882, sec.827
econd Baptist Church	50 X 100	50 x 80	5,000	"	134	6, 7	451 and 453 Forty-fifth street	30,000	Revised Stat., 7 ed., 1882, pt. 1, chap. 13, title 1, see 4, subdiv. 3, and chap. 410, Laws of 1882, sec. 82
resbyterian Church	55 X 100.5	Covered	5,500		135	22, 23	46th street, between 9th and 10th aves.	35,000	Revised Stat., 7 ed., 1882, pt. 1, chap. 13, title 1, see 4, subdiv. 3, and chap. 410, Laws of 1882, sec. 827
atholic Church	75 x 100.5	50 x 70	7,500	"	138	18 to 20	49th street, "	45,000	Revised Stat., 7 ed., 1882, pt. 1, chap. 13, title 1, sec. 4, subdiv. 3, and chap. 410, Laws of 1882, sec. 82;
atholic Church and School	50 X 100.5	32 x 70	5,000	"	138	45 to 48	420 to 426 Fiftieth street	40,000	Revised Stat., 7 ed., 1882, pt. 1, chap. 13, title 1, se 4, subdiv. 3, and chap. 410, Laws of 1882, sec. 82
wish Burying Ground		Coursed	2,500	Burying Ground		351/2 to 36	Southwest cor. 9th avenue and 50th st. 50th street	15,000	Rev. Stat., pt. 1, chap. 18, title 4, art. 1, sec. 10, subdiv. Chap. 410, Laws of 1882, sec. 827.
atholic Church	75 X 100.5 85 X 100.5	Covered 85 x 90	8,000	Church	140	40 to 53 8 to 10	447 to 451 Fifty-first street	40,000 50,000	
utheran Church	25 X 100.5	25 X 100 100 X 100	2,500	"	144	57 to 61	444 to 452 Fifty-sixth street s8th street, gth and roth avenues	8,000 60,000	City property.
ew York City oosevelt Hospital	200. IO X 800	200.10 X 190 100 X 200	160,066	Hospital	147	I to 64	58th and 59th streets, 9th and 10th aves.	600,000	Chap. 410, Laws of 1882, sec. 824, subdiv. 10.
nurch of St. Paul the Apostle	200.10 x 400	1 55 X 180	80,033	Church	148	17 to 49	59th and 6oth streets	500,000	Chap. 410, Laws of 1882, sec. 827.
fant Asylum	001 X 002	25 x 75 35 x 58 25 x 58	20,000	Asylum	150	1 to 8	Northeast cor. 10th avenue and 61st st.	80,000	Revised Stat., pt. 1, chap. 13, title 1, sec. 4, subdiv.
mmanuel Chapel ew York City	25 X 100.5	25 x 75 Vacant	2,500	Church 22d Regiment Armory		19 to 49	Broadway and roth avenue and 68th st. B'way and 9th ave., 67th and 68th sts	12,000	Chap. 410, Laws of 1882, sec. 827. City property.
	500 X 100.5	**		12th Regiment Armory.	150	26 to 45	oth and roth avenues, 61st and 62d sts.	80,000	-u
sters of Charity ew York City	340 X 100.5	" 22 X 52	34,000 1,875	Sisters of Charity Public School	157	41 to 44, 26 to 36	oth ave. and B'way, 68th and 60th sts oth and roth avenues, 68th street	45,000	Revised Stat., pt. 1, chap. 13, title 1, sec. 4, subdiv City property.
oadway M. E. Church		120 X 40	} 9,000	Church		15 to 22	Corner Broadway and 68th street	75,000	Chap. 410, Laws of 1882, sec. 827.
piscopal Church	100 X 102.2	40 X 100 Covered	,	"	160	22, 23	71st street, 9th and 10th avenues	20,000	a a
erman Evangelical Church ew York City	51 X 100	25 X 61 25 X 59	5,100 2,500	School and Church Engine-house	171	32, 33 49	oth avenue, 81st and 82d streets 43d street, 10th and 11th avenues	15,000	City property.
ethodist Church	100 X 100	100 X 100	10,000	Public School	179	19 to 22	44th street, "	60,000	a
resbyterian Church	25 X 100 100 X 100	20 X 30 100 X 40	2,500	Church		61 to 64	Corner 11th avenue and 81st street	6,000 30,000	Chap. 410, Laws of 1882, sec. 827.
ew York City	100 X 100	40 x 80	10,000	Public School	217	(18 to 29 in-)	Northeast cor. 11th avenue and 82d st.	40,000	City property.
ew York Orphan Asylum			55,692 29,470	Asylum		cludes 16 to 31, 201/2 to	73d street, 11th and 12th avenues	} 300,000	Revised Stat., pt. 1, chap. 13, title 1, sec. 4, subdiv.
aptist Church	111.3 X 100	75 x 80	11,100	Church	264	(48, 3 to 15) 36	Corner 11th avenue and 84th street	20,000	Chap.410, Laws of 1882, sec. 827.
ouse of Mercy		25 X 100 25 X 50	20,016	House of Mercy		5 to 12, 53 to 60	11th and 12th aves., 85th and 86th sts	150,000	Revised Stat., pt. 1, chap. 13, title 1, sec. 4, subdiv.
ew York City		(50 X 50)				Foot of 43d street		City property.
** •••••••••••	200.10 x 600	Vacant	120,050	Water-fronts, etc	231A		" 51st "	5,000	
"		······		<i>u</i>		26, 29, 39 39 to 65	" 52d " " 53d "	6,000 8,000	
и и	200.10 X 175		25,014	"	235A	29	" 55th "	4,000	11 11
** *******	200 x 633		25,014 120,000		237	29 to 61 45	" 57th "	9,000 5,000	
<i>u</i>		" ·····	35,000 35,014		237A 238A	29 29	" 57th "	4,000	
** ••••••••	200.10 X 175		35,014		238	47	" 57th and 58th streets	5,000	11 16
"	255.34 X 204.4		45,288 52,000		255A 256A	29 29	" 74th street " 76th "	4,000	
«	228.4 X 204.4	" ·····	46,512 47,124	"	257A 258A	29 29 29	" 76th " " 78th "	4,000	
	234.6 X 204 4		47,736		259A	29	" 79th "	6,000	" "
		······	50,932 50,184		260A 264A	29 29	" 80th " " 84th "	6,000 4,000	
		"	750,200		253 to 265	J Vol. 2,)	From 72d to 86th street, between 11th and 12th avenues	1,000,000	- 46
				Part of Central Park		(220 ward,)	That part of the Central Park lying in		
							the Twenty-second Ward		
								\$41,194,000	

DAVID MURRAY, Deputy Tax Commissioner.

•

Statement of Real Estate Exempt from Taxation in the Twenty-third Ward of the City of New York, as appears by the Books of Annual Record of Assessed Valuations of Real Estate for the Year 1885.

	Descri	PTION OF PROP	ERTY.		No.			ASSESSED		
NAME OF OWNER OR OCCUPANT.	Size of Lot.	Size of Building.	Superficial Feet in Lot.	FOR WHAT Purpose Used.	BLOCK	WARD NO.	STREET OR AVENUE.	ASSESSED VALUE.	REASON FOR EXEMPTION.	
St. Jerome's Catholic Church	TT lots.	50 x 80	27,500	Religious and School	1754	(1 to 3, 5 to 10)	Alexander avenue, bet. 137th and 138th	\$ \$50,000	{ Revised Stat., 7 ed., 1882, pt. 1, chap. 13, title 1, sec	
Trustees of Presbytery of N.Y		44 × 75	10,000	Religious	1768	(and 47 and 48) 14 to 17	streets 137th street	10,000	1 4, subdiv. 3, and chap. 410, Laws of 1882, sec. 827 Revised Stat , 7 ed., 1882, pt. 1, chap. 13, title 1, sec	
Baptist Church	100 x 106	50 x 55	10,600	"	1741	6 to 9	Alexander avenue and 141st street	20,000	4. subdiv. 3, and chap. 410, Laws of 1882, sec. 827 Revised Stat., 7 ed., 1882, pt. 1, chap. 13, title 1, sec	
Protestant Episcopal Church	75 X 105	50 x 55	7,875	"	1723	7 to 9		16,000	4. subdiv. 3, and chap. 410, Laws of 1882, sec. 827 Revised Stat., 7 ed., 1882, pt. 1, chap. 13, title 1, sec	
Methodist Episcopal Church	50 X 100	37.6 x 78	5,000		1722	I	Willis avenue	18,000	4, subdiv. 3, and chap. 410, Laws of 1882, sec. 827. Revised Stat., 7 ed., 1882, pt. 1, chap. 13, title 1, sec.	
St. Ann's Episcopal Church	64.5 lots.	50 x 70	161,250	"	1743	8 and 35	St. Ann's avenue	78,000	4. subdiv. 3, and chap. 410, Laws of 1882, sec. 827 Revised Stat., 7 ed., 1882, pt. 1, chap. 13, title 1, sec.	
Fire Department		25 x 80	2,477.5	Engine-house		49	143d street	15,000	4, subdiv. 3, and chap. 410, Laws of 1882, sec. 827. City property.	
	20 X 115 1.277 lots.	25 X 38 25 X 48	2,300		676	40	149th st., Eagle ave. and Teasdale pl Fulton avenue, 168th and 169th sts	3,000		
St. Paul's Luth'n German Church.	50 X 120	50 x 50	6,300	Religious	484 680	15 14½	Fox, Robbins and Concord avenues	4,000	Revised Stat., 7 ed., 1882, pt. 1, chap. 13, title 1, sec. 4, subdiv. 3, and chap. 410, Laws of 1882, sec. 827.	
Ursuline Convent	15.572 lots.	65 x 95	38,930	Academy	656	1	Westchester avenue	1	4, subdiv. 3, and chap. 410, Laws of 1002, sec. 027	
" ·····	46.957 "	Vacant	117,392	"	657	1 1	"	1. Santa	(Revised Stat., 7 ed., 1882, pt. 1, chap. 13, title 1, sec	
	55.596 "		138,000		658	i	"	\$ 90,000	4, subdiv. 3, and chap. 410, Laws of 1882, sec. 827.	
"		"	83,312.5		659	19	"]		
Trinity Church	6.36 "	50 x 65	15,900	Religious	518	34	Trinity ave. and George st	18,000	Revised Stat., 7 ed., 1882, pt. 1, chap. 13, litle 1, sec. 4, subdiv. 3, and chap. 410, Laws of 1882, sec. 827	
St. Augustine's Catholic Church	15.403 "	50 x 82	38,507.5	"	426	1	Franklin and Jefferson avenues	25,000	Revised Stat., 7 ed., 1882, pt. 1, chap. 13, title 1, sec 4, subdiv. 3, and chap. 410, Laws of 1882, sec. 827	
New York City	16.787 "	80 x 82	41,967.5	School	420	17 84	3d avenue, 169th and 170th streets	70,000	City property.	
Public Park	16.717 "	Vacant	41,792.5	Park	429	84	Fulton avenue and 170th street	12,000		
German Lutheran Church		36 x 50	4,402.5	Religious	429	112	169th street, 3d and Fulton avenues	4,000	Chap. 410, Laws of 1882, sec. 827.	
Christ Church		34 x 50	7,125		430	114	Fulton and Franklin avenues	4,000		
New York City		50 X 100	11,357-5	School	1699	I	College avenue and 148th street	105,000	City property.	
	0.497	25 x 60	1,242.5	Engine-house		26	3d avenue and 148th street	8,000		
Dutch Reformed Church	10.25 "	54 x 83	2,562.5	Religious	1698	20	" 146th street	85,000	Revised Stat., pt. 1, chap. 13, title 1, sec. 4, subdiv 3, and chap. 410, Laws of 1882, sec. 827.	
St. Mary's Catholic Church	14.208 "	150 x 50	35,520	"	1647	27	150th and 151st streets	50,000	Revised Stat., pt. 1, chap. 13, title 1, sec. 4, subdiv. 3, and chap. 410, Laws of 1882, sec. 827.	
Catholic Cemetery			30,345	Burial	1596	I	Carr street	5,000	Revised Stat., 7 ed., 1882, pt. 1, chap. 18, title 4 art 1, sec. 10.	
Parschall's Cemetery	21.930 "		54,825	"	1597	1	St. Ann's avenue	1	(Revised Stat., 7 ed , 1882, pt. 1, chap. 18, title 4,	
"			35,630			13	"	\$ 30,000	art 1, sec. 10.	
New York City	25 X 100		2,500	Vacant	1604	12	156th street and Elton avenue	500	City property.	
Lutheran Church	50 X 100	42 x 58	5,000	Religious	1612	28	Courtland avenue, 154th and 155th sts.	8,000	Revised Stat., pt. 1, chap. 13, title 1, sec. 4, subdiv. 3, and chap. 410, Laws of 1882, sec. 827.	
Baptist Church	100 x 99	42 x 60	9,900	"	1586	21	" and 158th street	7,500	Revised Stat., pt. 1, chap. 13, title 1, sec. 4, subdiv. 3, and chap. 410, Laws of 1882, sec. 827.	

THE CITY RECORD.

	DESCRI	PTION OF PROP	ERTY.	The Ways	No.					
NAME OF OWNER OR OCCUPANT	Size of Lot. Size of Building. Superficial Feet in Lot.		FOR WHAT PURPOSE USED.	BLOCK N	WARD NO.	STREET OR AVENUE.	Assessed Value.	REASON FOR EXEMPTION.		
New York City	7.665 lots.		19,162.5	Vacant	1588	22	1 57th street	\$2,000		
Colored Methodist Church	50 X 100	38 x 48	5,000	Religious	1590	14	158th street	8,000	3, and chap. 410, Laws of 1882, sec. 827. Revised Stat., pt. 1, chap. 13, title 1, sec. 4, subdiv. 3, and chap. 410, Laws of 1882, sec. 827.	
German Lutheran Church	74.9 X 100	36 x 62	7,490	"	1591	8	Cor. Elton avenue and 158th street	6,000	Revised Stat., pt. 1, chap. 13, title 1, sec. 4, subdiv.	
Dutch Reformed Church	2.835 lots.	50 x 75	7,087.5	"	1592	I	Elton avenue and 157th st	7,000	3, and chap. 410, Laws of 1882, sec. 827. Revised Stat., pt. 1, chap. 13, title 1, sec. 4, subdiv. 3, and chap. 410, Laws of 1882, sec. 827,	
New York City	Triang. gore.	60 x 70	37,832.5 2,024	School Public Park	1593 1344		3d avenue, near 158th street Brook avenue and 163d street	85,000 1,000	3, and chap. 410, Laws of 1882, sec. 827, City property.	
Methodist Episcopal Church	1.700 lots. 6.078 "	30 x 75 56 x 80	4,250	Engine-house Religious	1290 1296	26	166th street Washington avenue and 166th street	4,000	Revised Stat., pt. 1, chap. 13, title 1, sec. 4, subdiv.	
Church of the Disciples	8.747 "	50 x 70	21,867.5	"	1288	49	Washington avenue	20,000	3, and chap. 410, Laws of 1882, sec. 827, Revised Stat., pt. 1, chap. 13, title 1, 590, 4, subdiv. 3, and chap. 410, Laws of 1882, sec. 827.	
German Lutheran Church	1.15 "	34 x 48	2,875	"	1249	8	" and 169th street	3,000	Revised Stat., pt. r, chap. 13, title 1, sec. 4, subdiv. 3, and chap. 410, Laws of 1882, sec. 827.	
New York City	1.083 " 0.849 "	44 x 56	2,707.5	Police Station	1557 1557	IA	11	1		
" "	2.15 "		5,375.5 1,562.5 1,662.5	" ······	1557 1557	3 3A		35,000	City property.	
Congregational Church	8.04 "	40 x 75	20,100	Religious	1295	73	Washington avenue	20,000	Revised Stat., pt. r, chap. r3, title r, sec. 4, subdiv 3, and chap. 410, Laws of 1882, sec. 827.	
New York City Catholic Church. New York City Methodist Church. New York City	75 x 210 Irregular 50 x 118 ½ acre.	36 x 48 44 x 72 36 x 72 40 x 74 80 x 150	7,500 15,750 9,000 5,900 21,780 615,285	School Public Worship School Public Worship Croton Aqueduct Hospital.		129 94A 110 111	Concord avenue, East Morrisania 3d avenue, Claremont High Bridge " North Brother Island	10,000 4,000 5,000 4,000 50,000 150,000	City property. Chap. 410, Laws of 1882, sec. 827. Chap. 410, Laws of 1882, sec. 827. Chap. 410, Laws of 1882, sec. 827. Chap. 410, Laws of 1882, sec. 827. City property.	
								\$1,184,000		

JOHN KAVANAGH, Deputy Tax Commissioner.

1181

Statement of Real Estate Exempt from Taxation in the Twenty-fourth Ward of the City of New York, as appears by the Books of Annual Record of Assessed Valuations of Real Estate for the Year 1885.

	DESCR	IPTION OF PROP	ERTY.		10.				
NAME OF OWNER OR OCCUPANT.	Size of Lot.	Size of Building.	Superficial Feet in Lot.	FOR WHAT PURPOSE USED.	BLOCK NO	WARD NO.	STREET OR AVENUE.	Assessed Value.	REASON FOR EXEMPTION.
Presbyterian Church	2 acres.	42 × 74	87,120	Religious		27	Samuel street	\$10,000	Revised Stat., 7 ed., 1882, chap. 13, title 1, sec. 4,
Dutch Reformed Church	180 x 144.5	36 x 70	25,995			90	Main street	9,000	subdiv. 3, and chap. 410, Laws of 1882, sec. 827. Revised Stat., 7 ed., 1882, chap. 13, title 1, sec. 4
M. E. Church	60 x 150	38 x 75	9,000			167	Locust avenue	6,000	subdiv. 3, and chap. 410, Laws of 1882, sec. 827. Revised Stat., 7 ed., 1882, chap. 13, title 1, sec. 4
Episcopal Church	146 x irreg.	38 x 80	21,900			183	Main street	8,000	subdiv. 3, and chap. 410, Laws of 1882, sec. 827. Revised Stat., 7 ed., 1882, chap. 13, title 1, sec. 4,
Catholic Church	87 x 100	32 x 50	8,700	"		15952	Locust avenue	7,000	subdiv. 3, and chap. 410, Laws of 1882, sec. 827. Revised Stat., 7 ed., 1882, chap. 13, title 1, sec. 4, subdiv. 3, and chap. 410, Laws of 1882, sec. 827.
New York City	25 X 100	25 x 60	2,500	Engine-house		798	Cross street	6,500	City property.
Baptist Church	353 X 200 100 X 180	60 x 82 40 x 64	70,600	School Religious		202 210	Boston avenue	27,000 8,000	Chap. 410, Laws of 1882, sec. 827.
Dutch Reformed Cemetery	100 2300		30,000	Burial		II	Main street	1,000	Revised Stat., pt. 1, chap. 18, title 4, art. 1, sec. 10.
New York City Home for Incurables	fo x irreg.	60 X 120	1,800	Home for Incurables		43	Kingsbridge road	500 150,000	City property. Chap. 410, Laws of 1882, sec. 824.
New York City	27 "		1,176,120	Aqueduct		137 84	Aqueduct	100,000	City property.
Dutch Reformed Church St. James' Episcopal Church		62 x 82 50 x 88	43,560	Religious	1	64	Kingsbridge road N. E. cor. Jerome ave. and Croton st	18,000	Revised Stat., 7 ed., 1832, chap. 13, title 2, sec. 4, subdiv. 3, and chap. 410, Laws of 1882, sec. 827. Revised Stat., 7 ed., 1882, chap. 13, title 1, sec. 4,
St. John's College		66 x 136	4,073,850	College and Church		58	Fordham and College avenues	400,000	subdiv. 3, and chap. 410, Laws of 1882, sec. 827. Chap. 410, Laws of 1882, sec. 825.
New York City	27 X ICO		2,700	Vacant.		74	Fordham avenue	1,000	City property.
M. E. Church	154 X 120	50 x 64	18,480	Religious		35	Washington avenue		Revised Stat., 7 ed., 1882, chap. 13, title 1, sec. 4, subdiv. 3, and chap. 410, Laws of 1882, sec. 827.
New York City St. Joseph's Catholic Church	68 x 120	32 x 48 54 x 82	10,000 8,160	Police Station Religious		33 38	Madison avenue Washington avenue	10,000 28,000	City property. Revised Stat., 7 ed., 1882, chap. 13, title 1, sec. 4, subdiv. 3, and chap. 410, Laws of 1882, sec. 827.
Presbyterian Church	100 X 150	56 x 80	15,000	"		107, 108	"	25,000	Revised Stat., 7 ed., 1882, chap. 13, title 1, sec. 4, subdiv. 3, and chap. 410, Laws of 1882, sec. 827.
St. Paul's Episcopal Church	130 × 397	48 x 68	39.910	**		274	Fordham avenue	25,000	Revised Stat., 7 ed., 1882, chap. 13. title 1, sec. 4, subdiv. 3, and chap. 410, Laws of 1882, sec. 827.
New York City	150 X 200	80 x 80	30,000	School		225	Gray street	40,000	City property.
Presbyterian Church	100 X 100 75 X 100	60 X 70 40 X 66	10,000 7,500	Religious		16, 17 53	Gray street	5,000	Chap. 410, Laws of 1882, sec. 827.
House of Rest for Consumptives {	100 X 200 }	36 x 48	24,800	Hospital		1, 2, 9	Morris street	24,000	" sec. 824.
New York City	100 X 350	48 x 64	35,000	School		23B	Thomas avenue	91,000	City property.
St. John's College	50 x 200 each		90,000	Vacant		24 to 32	Pelham avenue	13,000	Chap. 410, Laws of 1882, sec. 825. City property.
New York City Sisters of Charity	50 X 124 50 X 105	25 x 38	6,200 5,250	Vacant		162 to 169	Pelham avenue	4,000	Revised Stat., 7 ed., chap. 13, title 1, sec. 4, subdiv. 4.
St. Joseph's Institute New York City	6 acres.	40 x 64	261,360	Deaf and Dumb Asylum. School		A 25, 24	Jacob street Williamsbridge road	60,000 5,000	City property.
M. E. Church	50 X 150	30 X 44 30 X 54	10,000	Religious		25, 24	Marion avenue	5,000	Chapter 410, Laws of 1882, sec. 825.
New York City	About 1/ acre.		10,890	Vacant			High Bridge	12,000	City property.
	Bridge			High Bridge				500,000	"
Sisters of Charity of St. Vincent)		25 x 81	2,025	Engine-house		15 (120, 121,)	Thomas avenue	10,000	(Revised Stat., 7 ed., 1882, chap. 13, title 1, sec. 4.
De Paul	200 X 250	30 x 30	50,000	School for Orphans		1 159 to 161 1	Taylor avenue	8,000	1 subdiv. 3, and chap. 410, Laws of 1882, sec. 827.
New York City			2,400	Vacant Reservoir		Park 114A	Cor. Delancey place and Jacob street Fordham avenue, Kingsbridge and	2,000	City property.
			1,094,400100		1000		Williamsbridge roads	50,000	
Edge Hill Chapel		36 x 60	4,550	Religious	10.00	65	Spuyten Duyvil	5,000	Revised Stat., 7 ed., 1882, chap. 13, title 1, sec. 4, subdiv. 3, and chap. 410, Laws of 1882, sec. 827.
New York City Presbyterian Church		40 X 50 42 X 58	8,250 32,670	School Religious		69.	Riverdale avenue	4,000	City property. Chap. 410, Laws of 1582, sec. 827.
Sisters of Charity	54 "	40 X 140	2,352,240	Convent and School		56		300,000	
Christ Church (trustees) New York City	I "	44 x 66 35 x 60	43,560 8,000	Religious		831/2 2A	"	25,000	City property.
"	L'acro	35 x 60 28 x 36	21,780	School		34	Mosholu avenue	5,000	
Methodist Episcopal Cuurch Woodlawn Cemetery	100 x irreg.	30 x 40	16,680	Religious Burial		42	Jerome avenue	5,000	Chap. 410, Laws of 1882, sec. 827. Revised Stat., pt. 1, chap. 18, title 4, art 1, sec. 10.
Church of the Mediator	100 X 150	48 x 68	17,946,720 15,000	Religious		94 87	Church street	10,000	Revised Stat., 7 ed., 1822, chap. 13, tile 1, sec. 4, subdiv. 3, and chap. 410, Laws of 1882, sec. 827.
Catholic Church	62.6 x 163.6	38 x 54	10,218,73			94A	"	7,000	Revised Stat., 7 ed., 1682, chap. 13, 1162, sec. 827. subdiv. 3, and chap. 410, Laws of 1882, sec. 827.
Methodist Episcopal Church	48 X 110	46 x 65	5,280	"		103	Broadway	9,000	Revised Stat., 7 ed., 1882, chap. 13, title 1, sec. 4, subdiv. 3, and chap. 410, Laws of 1882, sec. 827.
New York City	1/2 acre.	40 x 52	21,780	School		122	Kingsbridge road	10,000	Revised Stat. 7 ed., 1882, chap. 13, itle 1, sec. 4, subdiv. 3, and chap. 410, Laws of 1882, sec. 827.
Methodist Episcopal Church	100 X 100		10,000	Croton Aqueduct Religious		67 to 71	Opdyke avenue	20,000 6,000	City property. Revised Stat., 7 ed., 1882, chap. 13, title 1, sec. 4, subdiv. 3, and chap. 410, Laws of 1882, sec. 827.
New York City	100 acres.		4,356,000	City purposes			Riker's Island, Long Island Sound	120,000	City property,
			1					\$2.873.000	

\$2,873,000

HENRY BRACKEN, Deputy Tax Commissioner.

First Ward..... \$20,471,5 1,022, Third Ward..... 3,579, Fourth Ward 3 627,0 940,9 32,320,0 Sixth Ward. Seventh Ward. Eighth Ward. 1,480,5 1,261, Ninth Ward..... 3.044,1 1,188,0 Tenth Ward. 1,799,5 49,613,2 Twelfth Ward..... Thirteenth Ward..... 1,051,0

Recapit	ulation.	
20,471,500 1,022,600 3,579,000 3 627,000 940,500 12,320,000 1,480,500 1,261,700 3,044,160 1,188,000 1,799,500	Fourteenth Ward. Fifteenth Ward. Sixteenth Ward. Seventeenth Ward. Eighteenth Ward. Twenty-first Ward. Twenty-first Ward. Twenty-third Ward. Twenty-third Ward. Twenty-fourth Ward.	\$1,017,500 2,233,000 2,282,500 4,877,500 19,480,000 55,013,500 5,503,000 8,548,000 4,194,000 1,184,000 2,873,000
9,613,200	Total	\$265,694,060

Summary of Exempt Property.

City property	\$178,894,060	Miscellaneous property	\$33,948,500
United States property	12,640,000	Tatal	
Church property	40,211,500	Total	\$265,694,060

THE CITY RECORD.

MAY 27, 1885.

During the quarter for which this report is made the Commissioners remitted taxes of 1884 in fifty-one instances, the amount of such taxes being in the aggregate \$8,594.32. The following is a detailed statement of such remissions :

Statement of the Remissions of Taxes for 1884, made by the Board of Taxes and Assessments for the Quarter ending March 31, 1885.

NAME.	DESCRIPTION OF ASSESSMENT.	Assessed Valuation.	Assessed Valuation on which Tax was Remitted.	DATE OF REMISSION	Amoun t of Tax Remitted.	REASON FOR REMISSION.
New York Economical Printing Co	Corporation	\$26,650 00	\$21,628 00	Jan. 7, 188	5 \$486 63	Assessed valuation erroneous and excessive. Absence of president of
Rev. A. C. Wedekind	Ward No. 243, Ninth Ward	8,000 00	1,500 00	. 7, "	33 75	company from time assessment was made till January, 1885. \$1,500 exempt ; Revised Statutes, part 1, chapter 13, title 1, section 4, sub-
City of New York. Bernard Nathan. Ferdinand Heilborn. Nathan Falk. Milligan & Higgins Glue Co. Mary Taylor. New York Sportsman. Olinto Sponnochia. Kruse & Murphy Manufacturing Co.	" "	7,500 00 7,500 00 25,000 00 35,000 00 15,000 00	4,500 CO 7,500 OO 25,000 OO 19,624 OO 3,000 OO 1,000 OO 3,000 OO 16,707 CO	" 14, " " 21, "	101 25 168 75 168 75 562 50 441 54 67 50 22 50 67 50 375 90	Absence during time Books of Annual Record were open in 1884. """ Assessed valuation excessive and erroneous. Assessed valuation excessive and erroneous. Assessed valuation excessive and erroneous. Absence during time the Books of Annual Record were open in 1884.
N. L. Munro Glover Birdsall, administrator Estate of E. H. Bird-	Ward Nos. 267 and 268, Fourth Ward	70,000 00	12,000 00	" 21, "	270 00	Assessed out of proportion; tax remitted to equalize.
sall. Merchants' Protective Co. George D. Pitzipio. Packard Sea-king Caboose Co. Raisbeck Electrotype Co. New York Coffee Exchange.	Resident, personal. Corporation. Resident, personal. Corporation.	7,000 00 25,000 00 3,000 00 2,000 00 3,000 00 3,000 00	7,000 00 22,500 00 3,000 00 1,300 00 2,000 00 3,000 00	" 28, " " 28, " " 28, " " 28, " " 28, " " 28, "	157 50 506 25 67 50 29 25 45 00 9 77	Sickness during time Books of Annual Record were open in 1884. Clerical error; assessed valuation of \$25,000 should have been \$2,500. Sick during time Books of Annual Record were open in 1884. Assessed valuation excessive and erroneous. "Corporation assessed by State, chapter 361, Laws of 1881, proportion of State tax remitted.
Henry W. Beardsley Theodore Ollesheimer	Non-resident, personal	1,000 00	1,000 00 3,000 00		22 50 67 50	Absent during time Books of Annual Record were open in 1884.
Aaron Wolff, Jr.	Resident, personal. Ward Nos. 13, 14, 15 and 16, Block 136, Twelfth	5,000 00 2,000 co	5,000 00 2,000 00	" 4, " " 4, "	112 50 45 00	
New York State	Ward. Ward Nos. 29 and 30, Block 518, Twelfth Ward Ward No. 17, Block 610, Twelfth Ward Ward No. 63, Block 848, Twelfth Ward Ward Nos. 14, 15, 16, 17, 18, 19 and 20, Block 960, Twelfth Ward. Ward No. 10, Block 97, Nineteenth Ward	6,000 00 3,600 00 2,200 00 1,200 00 2,900 00 1,300 00	22,025 00	" 4, "	495 56	{Exempt : Revised Statutes, part 1, chapter 13, title 1, section 4, sub- division 2.
" Rev. W. H. Cooke	Ward Nos. 8, 9, 10, 11 and 12, Block 188, Twenty- second Ward Ward No. 51, Block 52, Twenty-second Ward	4,825 00	1,500 00	" 11, "	33 75	Exempt; Revised Statutes, part 1, chapter 13, title 1, section 4, subdi-
Raymond S. Perrin Thomas M. Nichol. John Chadwick. James Hawes. John B. Cornell and D. W. Diggs, executors Estate	Non-resident, personal. Resident, personal.	3,000 00 10,000 00 2,000 00 2,000 00	3,000 00 10,000 00 2,000 00 2,000 00	" 11, " " 11, " " 11, " " 11, " " 18, "	67 50 225 00 45 00 45 00	vision 8. Absent during time Books of Annual Record were open in 1884.
of W. W. Cornell	50 shares Home Bank	12,260 00 4,650 00	12,260 00 4,650 00	" 18, " " 18, "	275 85 104 62	Estate distributed and executors discharged in April, 1883. Sworn off with assessment for other personal property during time Books of Annual Record were open in 1884.
F. H. Holton Rubber Co	Corporation	30,323 00	30,323 00	" 25, "	682 26	Kings County corporation. Principal place of business in Brooklyn, N.Y.
John E. McCrea		5,000 00	5,000 00	" 25, "	112 50	Absence and sickness during the time the Books of Annual Record were open in 1884.
George C. Richardson & Co Septimus J. Marval Rev. Karl Knortz	Ward No. 591, South Melrose, Twenty-third Ward	5,000 00 3,000 00 1,400 00	5,000 00 3,000 00 1,400 00	Mar. 4, "	112 50 67 50 31 50	Members of the firm assessed individually. Absence during time the Books of Annual Record were open in 1884. Exempt: Revised Statutes, part 1, chapter 13, title 1, section 4, subdi-
Bernard Karsch	40 shares Home Bank	3,720 00	3,720 00	" 4, "	83 70	vision 8. Sworn off with assessment for other personal property during the time
Edward Schweyer	50 shares Home Bank	4,650 00	4,650 00	" 4, "	104 62	Books of Annual Record were open in 1884. Sworn off with assessment for other personal property during the time Books of Annual Record were open in 1884.
Alden B. Stockwell. Henry C. Marval. George T. Curtis. Jacob Haegen. William A. Reed, executor Estate of E. Harding	Resident, personal Non-resident, personal Resident, personal	5,000 00 3,000 00 5,000 00 3,000 00 14,500 00	5,000 00 3,000 00 5,000 00 3,000 00 14,500 00	· 4· · · · · · · · · · · · · · · · · ·	112 50 67 50 112 50 67 50 326 25	Absent during time the Books of Annual Record were open in 1884.
Charles H. Godfrey	" "	10,000 00	10,000 00	" ^{4,} "	225 00	Absent and sick during the time the Books of Annual Record were open in 1884.
Charles Watrous	50 shares Murray Hill Bank	4,250 00	4,250 00	" 11, "	95 62	Sworn off with assessment for other personal property during the time Books of Annual Record were open in 1884.
Henry C. Hills ohn F. Stratton eseph Stern	Resident, personal Non-resident, personal Resident, personal	4,000 00 20,000 00 4,000 00	4,000 00 20,000 00 4,000 00	" 11, " " 11, " " 18, "	90 00 450 00 90 00	Absent during the time the Books of Annual Record were open in 1884. Resident of Brooklyn, N. Y. Absent and sick during the time the Books of Annual Record were open
P. E. Church Missionary Society for Seamen	Ward No. 2491, Eighth Ward	12,000 00	12,000 00	" 25, "	270 00	Exempt ; Revised Statutes, part 1, chapter 13, title 1, section 4, subdi-
Sylvestre Suarez Cernandas William D. Clarke Lester L. Fobes	Ward Nos. 568 and 569, Fourth Ward Resident, personal.	25,000 00 4,000 00 5,000 00	7,500 00 4,000 00 5,000 00	" 25, " " 25, " " 25, "	168 75 90 00 112 50	vision 3. Assessed out of proportion ; tax remitted to equalize. Absent during the time the Books of Annual Record were open in 1884.
	Total				\$8,594 32	

Respectfully submitted,

THOS. B. ASTEN, EDWARD C. DONNELLY, THOS. L. FEITNER,

Commissioners of Taxes and Assessments.

POLICE DEPARTMENT.

The Board of Police met on the 22d day of May, 1885.

Present-Commissioners French, Porter, McClave, and Voorhis.

Weekly statement of the Comptroller, showing condition of the several accounts of Police Department, was referred to the Treasurer.

Death reported.

Patrolman Solomon Ferre, Central Office, on 20th instant.

Report of the Superintendent on communication from the Department of Charities and Correc-tion, asking police protection on Ward's Island, was referred to the Chief Clerk to inform said Department that this Board will, on application, appoint their employees as Special Patrolmen.

Applications filed.

Patrolman George A. Kinsler, Thirtieth Precinct, for detail. J. O. Johnston, for detail of Patrolman Daniel Quigley, Twenty-fourth Precinct. The following applications for pension were referred to the Committee on Pensions: Elizabeth Johns, widow of Stephen Johns, pensioner.

Transfers Ordered.

- Sergeant Christopher Boehme, from Thirtieth Precinct to Thirty-fifth Precinct.
 Patrolman Christian Gohl, from Tenth Precinct to Thirty-fourth Precinct.
 William Cleary, from First Precinct to Thirty-fourth Precinct.
 Christopher E. Martin, from Twenty-ninth Precinct to Second Precinct.
 John Oakley, from Twenty-fifth Precinct to Seventeenth Precinct.
 Thomas Gleason, from Seventeenth Precinct to Twenty-fifth Precinct.

Employed on Probation.

Michael Sullivan, Watson Drummond, Edgar M. Goodwin,

Henry Bolte, David A. Lennon, John Flaherty.

Doormen Appointed.

James Smith, Twenty-eighth Precinct. Daniel Strauss, Central Office. Whereas, The Board of Police acting, as now appears, under a misapprehension of all the facts in the case did, as set forth by the records of the 15th instant, upon a request purporting to emanate from certain citizens residing in the Twenty-ninth Precinct, grant permission to Captain A. S. Williams to receive from them a testimonial expressive of their esteem for and confidence in him;

Margaret Hogan, widow of Patrick Hogan, Patrolman.

Application of Captain Garland, Twenty-fifth Precinct, for increase of force, was referred to the Superintendent for report.

Application of Roundsman Enoch A. Goodell, Nineteenth sub-Precinct, for examination for promotion by Civil Service Examiners, was referred to the Superintendent for report as to conduct and efficiency

Application of John E. Hoffmire for transfer of J. M. Johnson, Special Patrolman, to Knicker-bocker Steamboat Company, was referred to the Chief Clerk for inquiry and report. Communication from the Mayor, inclosing complaint of T. T. Jenkins, Treasurer of Seamens' Bank for Savings, of reckless throwing of sleepers from tracks of elevated railroad, was referred to the Superinterdent. the Superintendent.

Communication from William S. Holmes and others, complaining of loafers in Seventy-first

Street, between First avenue and Avenue A, was referred to the Superintendent. Communication from the Counsel to the Corporation, being opinion as to power to grant pension to William B. Warts, guardian of William H. Fitzgerald, son of late Sergeant Francis Fitzgerald, was referred to Commissioner Porter.

was referred to Commissioner Porter. Communication from the Board of Excise asking information relative to violation of Excise Law at Standard Hall, in East Broadway, was referred to the Superintendent to furnish. Communication from William Jay, President Coaching Club, giving notice of parade on 23d instant, was referred to the Superintendent.

Communication from C. H. Woodman, Secretary Civil Service Board, inclosing eligible list of Patrolmen, was ordered on file. Communication from William G. Rice, Private Secretary to the Governor, giving notice of hearing on certain New York City bills on Tuesday, 26th instant, was referred to the President. Communication from John D. Townsend, relative to affidavit of Lizzie Wooldridge against Louis J. Crant, was referred to Commissioner Porter.

and

Whereas, It is alleged that, in consequence of such permission having been granted, arrange-ments have been made for a public presentation of said testimonial on the 26th instant; therefore be it

Resolved, That the Board of Police, in view of the foregoing recited circumstances and arrangements, refrain from interfering with or causing by its action any change to be made in relation thereto, but deem it a fitting occasion to and hereby does express its disapproval of any further acts of this character, believing them to be detrimental to good discipline and subversive of the best interests of the Police Department.

On reading communication from the Comptroller, it was

Con reading communication from the Comptroler, it was Resolved, That the Board of Police hereby consent to the substitution of Nicholas Murray for Richard Carroll as surety in proposal of Jenkins & Tregarthen, for repairs to steamboat "Patrol." Resolved, That honorable mention be and is hereby made in the records of the Department, of the meritorious conduct of Roundsman John Hatton, Twenty-first Precinct, who at the peril of his life entered the burning building at No. 672 First avenue, on the morning of May 3, 1885, and rescued Kate Koerner from death; and that this resolution be suitably engrossed and presented to read officer. said officer

Resolved, That Mary A. Baker be and is hereby employed as cleaner, in place of Estelle L.

Resolved, That John Daly be and he is hereby employed as cleaner, in place of Estelle L. Resolved, That John Daly be and he is hereby granted a re-examination by the Surgeons. Resolved, That full pay while sick be and is hereby granted to Patrolman Edward S. Walling, from May 4 to May 18, 1885.

On reading communication from the Health Department, being copy of resolution requesting the Board of Apportionment to transfer the sum of \$912, from an account of the Police Department for 1884, to an account of the Health Department for 1885, pursuant to resolution of this Board, adopted on the 15th instant, it was

P. Malone.

THE CITY RECORD.

Resolved, That this Board hereby consents to the transfer of said sum by the Board of Estimate and Apportionment, for the purpose stated in the resolution of the Health Department.
 Resolved, That Detective-Sergeant Richard King be granted permission to receive a reward of
 \$10 (subject to the deduction under the rule) from the Elmira Reformatory, for the arrest of William Laboration and

Johnson.

Resolved, That the resolution adopted on the 15th instant, granting full pay while sick to Ser-geant John McNamara, Ninteenth sub-Precinct, be and is hereby rescinded; and that the Treasurer be and is hereby directed to pay to said Sergeant McNamara the sum of \$236.68, being amount deducted for sick time since January 1, 1885. Resolved, That the Counsel to the Corporation be and is hereby respectfully requested to advise this Board as to its power to appoint as Patrolman a man who was convicted of an offense against the law, fined Sto, and subsequently pardoned by the Governor of this State, the conviction having

the law, fined \$10, and subsequently pardoned by the Governor of this State, the conviction having been found to be an error and undeserved. Resolved, That the following bill be approved, and the Treasurer authorized to pay the same

all aye:

-all aye : TO D Wm.

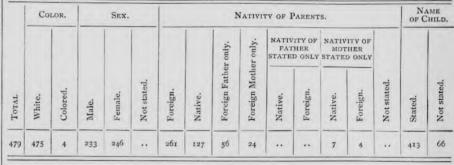
Wm. C. F. Berghold, detect. expenses.	\$15 00	Manchester & Philbrick, masons' ma-
S. L. Berrian, lumber	13 80	terials
M. B. Brown, printing	293 50	terials
" "	10 00	terials
44 44	125 00	terials Metropolitan T. and T. Co., rent tele-
41 44 ·····	65 00	phones
" books, etc	61 50	Robert Miller, mats
William Carlin, horseshoeing	29 75	" carpet
N. L. Coe, photographs	75 00	T. W. Morris & Co., glass
Colwell Lead Co., plumbing ma-	15	Moore & Co., printing
terials	50 79	4 44
terials Colwell Lead Co., plumbing ma-	50 19	Thomas W. Mulry, detective expenses.
terials	255 83	Hugh Nesbit, painting
Elford Dickerman, ladders	8 50	N. Y. Cab Co. (limited) cab hire
John Doran, newspapers	3 80	Nuhn & Strobacher, repairing iron
4 4 · · · · · · · · · · · · · · · · · ·	3 38	badstead N. F. Palmer Jr., & Co., repairs
Deveraue & Conhett abains	3 38	
Doremus & Corbett, chairs	15 00	James K. Price, detective expenses.
James Everson, repairing boats	9 56	Pollock & Van Van Wagenen, rope.
William S. Fraser, expenses	5 30	Wm. Peters Sons, lanterns, etc
Frazee & Co, horsefeed	220 62	J. L. Quackenbush & Son, ironwork.
······································	183 37	
John J. Fox, horseshoeing	31 50	" hardware .
" " · · · · · · · · · · · · · · · · · ·	24 50	
Consolidated Gas Co., gas	697 35	James M. Shaw & Co., kitchen uten-
Central " "	30 60	sils
Northern " "	18 75	Elbert O. Smith, disbursements
B. Gray, carriage hire	15 50	W. & J. Sloane, carpet
E. P. Gleeson Mfg. Co., gas-fittings	39 85	Elizabeth Taylor, prisoners' meals
F. X. Haggerty, expenses	2 40	T. &. W. Thorn & Co., horsefeed
C. H. Hance, soap	61 65	Vail & Swenarton, prisoners' meals
Isaac E. Hoagland, lime and sand	27 35	Ward & Olyphant, coal
George Hopcroft, telegraph ex-		
penses	12 02	Mary Webb, meals
Howe Bros., horseshoeing	31 94	** **
** ** ***	5 25	J. C. Wemple & Co., window shades.
John F. Loase, lead pencils	43 80	White & Co., horsefeed
Francis McCabe, cartages	20 00	D. D. A. Wortendyke & Son, ice
William McKenna, horseshoeing	5 00	Chas. M. Young, Atty., keeping horse,
P Malana "	AT 10	Can Ca

Philbrick, masons' ma-\$145 18 Philbrick, masons' ma-98 00 . and T. Co., rent tele-30 30 18 75 54 90 67 00 mats. carpet..... & Co., glass....... printing 19 00 3 50 alry, detective expenses. painting..... (limited) cab hire.... bacher, repairing iron 85 00 25 75 56 00 10 92 28 25 25 95 60 50 145 00 53 86 14 40 2 05 r., & Co., repairs..... e, detective expenses... n Van Wagenen, rope. ons, lanterns, etc..... bush & Son, ironwork. hardware . w & Co., kitchen uten-8 65 8 81 th, disbursements e, carpet..... lor, prisoners' meals... n & Co., horsefeed... ton, prisoners' meals... 30 36 7 25 168 82 $\begin{array}{c} 5 \\ 5 \\ 485 \\ 21 \\ 25 \\ 59 \\ 10 \\ 16 \\ 00 \\ 125 \\ 85 \\ 8 \\ 75 \end{array}$ ant, coal eals..... Co., window shades. endyke & Son, ice....

> 50 0 \$4,557 89

HEALTH DEPARTMENT.

Births * reported during the week ending May 16, 1885.



Marriages * reported during the week ending May 16, 1885.

		Cor	OR.			NATIVITY,									CONDITION.								
TOTAL.	WHITE.		COLORED.		FOREIGN.		NATIVE.		BORI: AT SEA.		NOT STATED.		FIRST MARRIAGE.		SECOND MARRIAGE.		THIRD MARRIAGE.		FOURTH MARRIAGE.		NOT STATED.		
	Male.	Female.	Male.	Female.	Male.	Female.	Male.	Female.	Male.	Female.	Male.	Female.	Male.	Female.	Male.	Female.	Male.	Female.	Male.	Female.	Male.	Female.	
200	192	193	8	7	99	94	98	103			3	3	169	169	26	30	4				I	1	

* The returns of births, marriages, and still-births are incomplete.

Nativity of those who were Married, and the Parents of the Births and Still-Births, for the we	ek
ending May 16, 1885, and those who Died (actual mortality), week ending May 9, 1885.	

SED.		DE	ATH5.	BIR	THS.	MARE	AIAGES.	STILL-	BIRTHS
NATIVITY OF DECEASED.	COUNTRY.	Nativity of Father.	Nativity of Mother.	Nativity of Father,	Nativity of Mother.	Nativity of Groom.	Nativity of Bride.	Nativity of Father.	Nativity of Mother.
9 18 3 71 120	Austria British America England	15 2 22	15 2	26 I 20	25	2	4 1	I	I
3	France	3	19 3		3	3	4 3	T	2
71	Germany	147	131	3 150 52 8	141	59	59	15	IO
120	Ireland Italy	198 27	207	52	61	6	7	8	9
	Poland	3	3	II	á	5	5	I	r
2	Scotland	7	ő	6	Í	I	3	I	2
5	Switzerland	8	6	4	2	I	2		I
399 United	United States	143	164	150	190	98	103	20	22
5	Unknown or not stated	57	51	II		3	3	I	2
	West Indies			••	I	2		I	
15	Other countries	26	23	31	31	II	6	5	4

r our		1100	III CLy	One	uny		pay.	
S	D.		t on	- A -		1.4.1		
IXI'D	Pro	ecinc	I on	P (19)	VSI	າສານ		

Judgments-Fines Imposed.

31 50

San. Co.....

- <section-header><section-header><text><text><text><text><text><text><text><text><text><text><text><text><text><text>

Complaints	Dismissed.
Precinct.	
OIT	Datualman Thom

Patrolman James Doyle as Gray

Still-Births reported during the week ending May 16, 1885.

		SEX.		Co	LOR.		N	NATIVITY OF PERIOD OF UTERO-GESTATION.															
						F.	ATHE	R.	м	отне	R.	MONTH.											
TOTAL.	Male.	Female.	Not stated.	White.	Colored.	Native.	Foreign.	Not stated.	Native.	Foreign.	Not stated.	I	2	3	4	5	6	7	8	9	10	Unknown or	
56	26	30		54	2	20	35	1	22	32	2			1 1	3	10	7	6	5	24			

1183

35	Nativity of those who were Married, and the Parents of the Births and Still-Births, ending May 16, 1885, and those who Died (actual mortality), week ending May 9
00	

Aajournea.

WM. H. KIPP, Chief Clerk.

Precinct

14

25

APPROVED PAPERS.

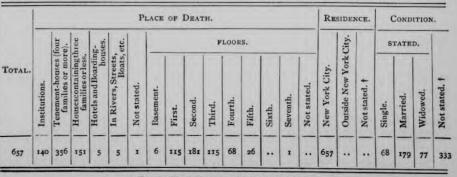
Resolved, That permission be and the same is hereby given to D. H. McAlpin & Co. to place an iron shaft four inches in diameter across Avenue D, between Tenth and Eleventh streets, to connect their premises, Nos. 160 and 161 Avenue D, the same to be laid under the surface of the street, and in no way to interfere with the sewer, gas, or water pipes; the work to be done at their own expense, under the direction of the Commissioner of Public Works; such permission to continue with discussed the Commer Council only during the pleasure of the Common Council.

Adopted by the Board of Aldermen, May 8, 1885. Approved by the Mayor, May 18, 1885.

Resolved, That the sidewalk on the casterly side of St. Ann's and North Third avenues, from the northerly curb-line of East One Hundred and Sixty-first or Clifton street to the southerly curb-line of East One Hundred and Sixty-third street, be flagged four feet in width where not already done, and that where required the present flagging be taken up and relaid, all of said work to be in accordance with the established grades, under the direction of the Commissioners of the Depart-ment of Public Parks; and that the accompanying ordinance therefor be adopted.

Adopted by the Board of Aldermen. May 8, 1885. Approved by the Mayor, May 18, 1885.

Deaths reported during the week ending May 16, 1885.



† Principally children and deaths in Institutions

THE CITY RECORD.

MAY 27, 1885.

HEALTH DEPARTMENT OF THE CITY OF NEW YORK, SANITARY BUREAU, SEVENTH DIVISION-VITAL STATISTICS.

REPORTED MORTALITY * for the week ending May 16, 1885, together with the ACTUAL MORTALITY for the week ending May 9, 1885.

W. DE F. DAY, M. D., Sanitary Superintendent and Register : SIR—There were 657 deaths reported to have occurred in this city during the week ending Saturday, May 16, 1885, which is a decrease of 90, as compared with the number reported the preceding week, and 41 more than were reported during the corresponding week of the year 1884. The actual mortality for the week ending May 9, 1885, was 658, which is 26.6 below the average for the corresponding week for the past five years, and represents an annual death-rate of 24.59 per 1,000 persons living, the population estimated at 1,391,612.

Table showing the Reported Mortality for the week ending May 16, 1885, and the Actual Number of Deaths each day, from the Principal Causes, with the Ages of Decedents, for the week ending May 9, 1885.

Image: manual by for the works watches Total and by for the works watches	Meteorology.	ending	Week ending May 9		Ad	TUAL	L NU	MBEF	ROF		week	corre-	AGE BY YEARS.														SEX.										
CAMERS OF DEAM Signal of a second secon	" reading of barometer " " humidity for the week was Number of miles traveled by the wind was	for the week was											1	1	1			_																			
$ \begin{array}{ c c c c c c c c c c c c c c c c c c c$	CAUSES OF DEATH.	uths reported he week end- 7 16, 1885.	ths reported he week end- ' 9, 1885.		1		DATE	E.	-	1	tual Mortality May 9, 1885.	veek	mber of week of	n-rate per estimated						un.																	
$ \begin{array}{cccccccccccccccccccccccccccccccccccc$		Total Dea during t ing May	Total Der during (ing May	May 3.							Total Ac ending	Actual n spondi	Average	Annual I (popul-	Under 1		2	2	to	Total un	5 to 10.	IO to 15.			10	to	to	to	10	2	to	2	to	and	Male.	Female.	
$ \begin{array}{cccccccccccccccccccccccccccccccccccc$	Total Deaths from all Causes	657		97								597	684.6	24 59	127	55	33					11	13	23	36	38	36	34	23	31	23	33	22	62	356	302	
$ \begin{array}{cccccccccccccccccccccccccccccccccccc$	fotal Zymotic Diseases	139									132	130	174.0	4.93							14		I				3					2			73	59	
$ \begin{array}{cccccccccccccccccccccccccccccccccccc$	Total Constitutional Diseases	150										260	206.0	5.40						30	30		36												73	73	
Deaths y Violance	Total Developmental Diseases				23	7		4		45			43.8	1.40			5	2								I I	*5										
Small pox				IO	5	6	2	2	7	2			28.2									3	3	3	2	5	3										
$ \begin{array}{cccccccccccccccccccccccccccccccccccc$	Small-pox			1.000									4.0									+ .													10000		
$ \begin{array}{c} Dipheterim $	Measles	20		6	2	4	7	3	3	4							5	3		20			**												16	13	
Membranes Cropp. if if< if if if if i				3	I	2	4	**	I	2						I	3	3		8	5							**	**	**				1000		6	
Whooping Cough				4	2	I	6	3	4	5						5	D	0			26	++	••			••		••					1.2.2				
$ \begin{array}{cccccccccccccccccccccccccccccccccccc$			27	1	1	J	2		I							2	5				0			**									1.000			10.00	
	Frysinelas	2	2	1.	I		I						1														I						1	10.000	1.1.1.1.1.1	5	
Vallow Fever <	Typhus Fever	I																															1.000	1	10.0	1.	
$ \begin{array}{c} 2 \mbox{reproduce} Spinal Tever,, reproduce Spinal Tever, Tever, reproduce $	Yellow Fever								1.0.0																												
Remitternt, Typho-Malarial, Congestive and Simple Continued Fevers. 6 4 . 2 1 4 4 9. 6 .	Typhoid Fever		5		I		I			I	3						**						I	I	**	**							1				
$ \begin{array}{c} Conjective and Simple Continued Fevers, 6 \\ 3 \\ control of Freezess,, 6 \\ control of Freezess,, 7 \\ control of Freezes, 7 \\ control of$	Cerebro-Spinal Fever	7	7		2		2		I	1	0	3	10.2	.22	2		2		**	4	I	••	**]	I					••	**		••			3	3	
Preprind Discasses	Remittent, Intermittent, Typno-Malarial,	6			1.0	2	T					i.	10.6										. I				-									1 .	
$ \begin{array}{cccccccccccccccccccccccccccccccccccc$	Paerneral Diseases	6	7				3			I	4					1								T	1	T									-	4	
$ \begin{array}{c} \text{Induction}, Want of Breast Milk, etc., \dots, 10 & 3 & 1 & 1 & \dots & \dots & 4 & 0 & 7, 2 & 15 & 4 & \dots	Diarrhœal Diseases		18		3	3	2	I	2		11				5	2	I	I																	i o	2	
Rheumatism and Gout 4 8 3 1 1	Inanition, Want of Breast Milk, etc	10	3	I	I			2	1		4	9	7.2			1				4			1												2	2	
$ \begin{array}{c} Cancer 12 & 20 & 2 & 6 & 4 & . & 2 & 1 & . & 15 & 17 & 13.0 & .56 &$	Alcoholism		30			**				I	I					1												I							I		1 4
Phthesis Pulmonalis	Rheumatism and Gout		8		Thus -	I	••	1		I							**	**	••	**	I	**	2		I		I	1	••						3	3	
Bronchitis 33 25 7 5 4 4 2 6 5 35 40 15 41 10 33 1 1 1 1 2 3 1 1 1 1 2 3 1 1 1 1 2 3 1 1 1 2 3 1 1 1 2 3 1 1 2 3 1 1 1 6 3 5 7 7 7 4 4 1 1 1 1 1 1 1 1 1 1 1 3 3 2 2 8 67 1	Dancer				TE	74		12					13.0	.50			**			6	••			"s	76		3				1				5	10	
$ \begin{array}{c ccccccccccccccccccccccccccccccccccc$	Bronchitis				-5	1	4	2		5						1 2	T			~		-			T	10		10			3					41	
Heart Diseases		88	81		12	13	II	10	14	10	83	65	86.0			IO	I	I					I	2	6	6	6	6		4							
Aneurism I	Heart Diseases	38	44	8	6	2	6	6	5	7		44		1.49								4	2	3	4	I	I	I	I	6	3		2	5		18	
Hydrocephalus and Tubercular Meningitis. 12 18 2 2 3 3 3 2 1 16 17 15.2 .60 6 4 3 1 14 2	Aneurism					I			I		2												**				I	I								T	
Memigritis and Encephalitis	Marasmus-Tabes Mesenterica and Scrotula				4	2	2	3				7				I	**	**	••				••		••		••	**	11	••	••						
$ \begin{array}{c} \text{Convulsions}, \dots,	Maningitis and Encephalitis	8		6	2	3 2	3 5	3	ī	I						4	3	I	••			••	••	**	**	••	••		••	**							
$\begin{array}{c ccccccccccccccccccccccccccccccccccc$	Convulsions					2	I	I	2	4							I	0																10000		3	
Apoplexy	Direct Effect of Solar Heat																																				
$\begin{array}{c ccccccccccccccccccccccccccccccccccc$	Apoplexy	19	17	I	3	2	4	3				12	13.8			I								I								3		7		7	
$ \begin{array}{c ccccccccccccccccccccccccccccccccccc$	All Diseases of the Brain and Nervous System		64	8	7	9	10	5	8	10	57					5	3	3	1.101/1.1			2	••		2						3	2		1			
$ \begin{array}{c ccccccccccccccccccccccccccccccccccc$	Cirrhosis of Liver and Hepatitis	7	7	I		I	2	I		2	7	0	5.0	.20			**			**			••	••	••	I		I		3	I	I			5	2	
$ \begin{array}{cccccccccccccccccccccccccccccccccccc$		10	10	2			3	T	I	2	14	TT	14.6		8	1	11	1.11		8	24	1	22	1	T				1	T	T	T		1	6	8	
$ \begin{array}{cccccccccccccccccccccccccccccccccccc$	Bright's Disease and Nephritis.			4	13	8	10	4	I	7								I						I	3	2	4	8								15	
$ \begin{array}{cccccccccccccccccccccccccccccccccccc$	Cvanosis and Atelectasis	6			2	2	2				6			.22	6					6															1000	10	
$\begin{array}{cccccccccccccccccccccccccccccccccccc$	Premature and Preternatural Births	II	15	1	2	4	2	4	3			8	12.0	.60	ıб					ıб																	
$ \underbrace{ \begin{array}{c} \begin{array}{c} \begin{array}{c} \begin{array}{c} \end{array}} \\ \begin{array}{c} \end{array} \\ \end{array} \\ \end{array} \\ \underbrace{ \begin{array}{c} \end{array} \end{array} \\ \\ \underbrace{ \begin{array}{c} \end{array} \end{array} \\ \\ \underbrace{ \end{array} \end{array} \\ \\ \underbrace{ \begin{array}{c} \end{array} \end{array} \\ \\ \underbrace{ \end{array} \end{array} \\ \\ \underbrace{ \begin{array}{c} \end{array} \end{array} \\ \\ \underbrace{ \begin{array}{c} \end{array} \end{array} \\ \\ \\ \end{array} \end{array} \\ \begin{array} \\ \begin{array} \end{array} \\ \\ \end{array} \end{array} \\ \begin{array} \\ \begin{array}$			2	I		I					2													1000			I					**				2	
		8	7	••	I	I		11	3		5												I		I	I								1 -	3	2	
		5	10	I	I	1		**									••	••						I	**	**	I								1 7		
not to dilling a literation and an and an an and an an and an an and an and a literation of a						- 3						166	107.6	9.75							••					••				••	••	••					110
11 millions who and in in in 10 10 10 10 10 10 10 10												206	264.6																								

* Refers to the number of death certificates received.

	Area	N	DEATHS FROM ZYMOTIC DISEASES. NEW YORKDEATHS FROM SMALL-POX, MEASLES, SCARLA- TINA, DIPHTHERIA, CROUP, WHOOTING COUGH, TYTHOID FEVER, TYPHUS FEVER, MALARIAL FEVERS, PUEPERAL FEVER, DIARRHEAL MALADIES, CEREBRO-SPINAL FEVER, AND OTHER ZYMOTIC DISEASES. Actual Mortality during the Week ending May 9, 1885.													Causes.	re of in Public Institutions.	Wards), Census of 1880	
WARDS.	IN ACRES	Small-pox.	Measles.	Scarlatina.	Diphtheria,	Croup.	Whooping Cough.	Typhus Fever.	Typhoid Fever.	Malarial Fevers,	Puerperal Fever.	All Diarrhocal Diseases.	Cerebro-Spinal Fever	Other Zymotic	Total Deaths from Zymotic Diseases.	Total Deaths from all	Total Deaths, exclusive of those in	Total Population (m W	Remarks,
First. second Chird Yourth Yifth Six	95 83		1 1 2 2	······································	···· ··· ··· ···	··· 2 ··· 1 2 1				··· ··· ··· ···					2 · · · · · · · · · · · · · · · · · · ·	7 3 12 8 19 21 18 35 22 27	6 2 12 12 8 18 21 18 30 22 24	17,939 1,008 3,582 20,996 15,845 20,196 50,066 35,879 54,596 47,534 68,778	Twenty-seventh Precinct Station, -; House of Relief, réo Chambers street, r; Newsboys' Lodgings, Fourth Precinct Station, -; Mission Home, -; St. James' Home, -; Sailor Home, Fifth Precinct Station, -; Trinity Infirmary, 50 Varick street, City Prison, -; Home of Industry, r; Centre Street Dispensary, -; N. Y. Dispensary, Seventh Precinct Station, -; Deborah Day Nursery, -; Nursery and Child's Protectory, East Broadway, Eighth Precinct Station, -; St. Vincent's Hospital, 5; Jefferson Market Prison, -; Home for Old Men and Aged Couples,
Welfth	5,504.13		5	I	3	2						2	3	3	19	79	45	81,800	 St. Francis' Hospital, 3; Eleventh Precinct Station, -: Soldiers' Retreat, -; N. V. City Asylum for the Insane, 4; Colored Orphan Asylum, -; Ward's Island, 2; Randall's Island, 17; Bloomingdale Lunatic Asylum, r; St. Joseph's Asylum, -; House of Refuge, -; House of Mercy, -; Idiot Asylum, Randall's Island, -; Union Home and School, -; House of Good Shepherd, -; N. Y. Juvenile Asylum, -; Old Ladies' Home, -; Homeopathic Hospital, 5; Home for Aged and Infirm r; Sheltering Arms, -; St. Joseph's Hospital, 3; Leake and Watt's Orphan Home, -; Deborah Nursery,
Chirteenth Sourteenth Sifteenth eventeenth Eighteenth	107 96 198 348.77 331 449.89		·· 3 ·· 2 ··	·· ·· ·· ·· ·· ·· ·· ·· ·· ·· ·· ·· ··	1 3 2 	1			 			2 	 	::::::	3 7 4 10 	15 20 8 22 35 28	15 20 8 22 35 26	37.797 30,171 31,882 52,188 104,837 66,611	R. C. Orphan Asylum, -; Lying-in-Asylum, -; Fourteenth Precinct Station, -; House of Mercy, Midnight Mission, -; N.Y. Juvenile Asylum, -; Mission of Immaculate Virgin, -; Home for Incurables, St. Joseph's Home for the Aged, -; French Hospital, -; Baby's Shelter, -; Sixteenth Precinct Station, Home of the Holy Trinity, -; Eye and Ear Infirmary, -; Infirmary for Women and Children, [Home for Respectable Aged and Indigent Females, -; New York Hospital, 2; St. Stephen's Home, -;]
lineteenth	1,480.60		I	2	4	3	I			I		2		3	17	116	56	158,191	 [Reception Hospital, -; Old Ladies Home, -; Post Graduate Hospital, [Presbyterian Hospital, -; Old Ladies Home, -; Post Graduate Hospital, -; Hospital, Hospital, Tr; Women's [Presbyterian Hospital, 1; Kurshill, 3; Mt, Sinai Hospital, 8; Foundling Hospital, 1; Women's [Hospital and College, 1; City Lunatic Asylum, 2; Almshouse, 4; Penitentiary, 1; Small-pox Hospital, -; Charity Hospital, 1; St. Luke's Hospital, 2; Murshouse, 1; Fever Hospital, -; Roman Catholic [Orphan Asylum, -; Hospital for Ruptured and Crippled, -; Home for the Aged (Little Sisters of the Poor), 1; Chapin Home for the Aged, -; Hahnemann's Hospital, 1; Hebrew Orphan Asylum, -; St. Joseph's Infirmary, -; Baptist Home, -; Dominican Convent, 1; Nineteenth Precinct Station, -;
wentieth	444		3	3	4	5									15	40	40	86,015	[Manhattan Eye and Ear Hospital, -; Montefiore Home, -; Convent of our Lady of the Rosary,] St. Elizabeth's Hospital, -; St. Mary's Hospital, -; Home for Aged Poor, -; Little Sisters of the Poor,]
wenty-first	411		2			3				I					6	52	29	66,536	Believue Hospital, 21; in Ambulances, -; Ophthalmee Hospital, -; Skin and Cancer Hospital, 1; St.] Stephen's Home, -; Emergency Hospital, -; St. Luke's Home, -; Home of the Friendless, 1
wenty-second .	1,529.42		6		2	I	I			••		2	I		13	50	46	111,606	(Roosevelt Hospital, 4; Old Ladies' Home,-; New York Infant Asylum, -; Twenty-second Precinct Station,-;) N. Y. Orphan Asylum, -; N. Y. Hosp. and Med. College for Women and Children, -; Barrett Home, -, . (
wenty-third	4,267.023 8,050.323	••		2					1 .,						3	16 5	16 3	28,338 13,288	Thirty-third Precinct Station, -; Old Gentlemen Unsectarian Home, -; St. Vincent de Paul's Nursery, {House of Rest for Consumptives, r; Home for Incurables, r; Thirty-fourth Precinct Station, -; Thirty-} { fifth Precinct Station, -; Peabody Home, -; St. Stephen's Home, -; St. John's Inst. for Deaf and Dumb, }
Totals	24,893.156		29	13	25	26	5		3	3		11	6	11	132	658	522	1,206,299	Total mortality in Public Institutions

1184

Account).

For rent. .

NEW YORK AND BROOKLYN BRIDGE.

Statement of the Cash Receipts and Expenditures of the New York and Brooklyn Bridge for the month ending April 30, 1885 (Construction

RECEIPTS.

EXPENDITURES.

Bergen & Dykman, legal services\$1,794 22John Davis, repairs to buildings54 00"Brooklyn Eagle," printing.....136 00Thos. H. Terry, commissions95 84

County of Kings, ss.: James S. T. Stranahan, President, and Otto Witte, Treasurer, of the Trustees of the New York and Brooklyn Bridge, being severally duly sworn, each for himself, deposes and says, that the foregoing statement is in all respects true, according to the best of his knowledge, infor-mation and belief.

P. A. WADELY,

OFFICIAL DIRECTORY.

STATEMENT OF THE HOURS DURING WHICH all the Public Offices in the City are open for business, and at which each Court regularly opens and adjourns, as well as of the places where such offices are kept and such Courts are held; together with the heads of Departments

EXECUTIVE DEPARTMENT.

Mayor's Office. No. 6 City Hall, to A. M. to 3 P. M. WILLIAM R. GRACE, Mayor ; RICHARD J. MORRIS-SON, Scoretary ; WILLIAM L. TURNER, Chief Clerk.

Mayor's Marshal's Office.

Permit Bureau Office. No. 13 City Hall, 9 A. M. to 4 P. M. HENRY WOOD, Registrar.

COMMISSIONERS OF ACCOUNTS.

Rooms 11, and 115 Stewart Building, 9 A. M. to 4 P. M. WM. PITT SHEARMAN, J. B. ADAMSON.

AQUEDUCT COMMISSIONERS.

Room 209, Stewart Building, 5th floor, 9 A. M. to 5 P. M. THE MAYOR, President ; JAMES W. MCCULLOH, Sec-retary ; BENIAMIN S CHURCH, Chief Engineer.

LEGISLATIVE DEPARTMENT.

Office of Clerk of Common Council. No. 8 City Hall, 10 A. M. to 4 P. M. ADOLPH L. SANGER, President Board of Aldermen. FRANCIS J. TWOMEY, Clerk Common Council. City Library.

No. 12 City Hall, 10 A. M. to 4 P. M.

DEPARTMENT OF PUBLIC WORKS. Commissioner's Office.

No. 31 Chambers street, 9 A. M. to 4 P. M. ROLLIN M. SQUIRE, Commissioner; DAVID LOWBER SMITH, Deputy Commissioner.

Bureau of Chief Engineer. No. 31 Chambers street, 9 A. M. to 4 F. M. GEORGE W. BIRDSALL, Chief Engineer.

Bureau of Water Register.

Bureau of Street Improvements. No. 31 Chambers street, 9 A. M. to 4 P. M. GEORGE A. JEREMIAH, Superintendent.

Engineer-in-Charge of Sewers.

No. 31 Chambers street, 9 A. M. to 4 P. M. John H. Chambers, Register.

No. 1 City Hall, 9 A. M. to 4 P. M. THOMAS W. BYRNES, First Marshal. GEORGE W. BROWN, JR., Second Marshal.

Sworn before me the 8th (day of May, 1885.

and Courts

J. S. T. STRANAHAN, President. OTTO WITTE, Treasurer.

J. S. T. STRANAHAN, OTTO WITTE.

Notary Public, Kings County.

For rent. For material sold

\$240 00

176 01 \$416 OI

\$2.080 06

THE CITY	Y RECORD.	1185
Auditing Bureau.	DEPARTMENT OF STREET CLEANING.	CITY COURT.
Nos. 19, 21, 23 Stewart Building, Chambers street and Broadway, 9 A. M. to 4 P. M WM. J. LVON, Auditor of Accounts. DAVID E. AUSTEN, Deputy Auditor.	Nos. 31 and 32 Park Row, "World" Building, Rooms 8 and 9, 9 A. M. to 4 P. M. JAMES S. COLEMAN, Commissioner; JACOB SEABOLD, Deputy Commissioner; M. J. MORRISSON, Chief Clerk.	City Hall. General Term, Room No. 20. Trial Term, Part I., Room No. 20. Part IL. Room No. 10.
Bureau for the Collection of Assessments and Arrears of Taxes and Assessments and of Water Rents.		Part III., Room No. 19. Part III., Room No. 15. Special Term, Chambers, Room No. 21, 10 A. M. 10 4 P.M. Clerk's Office Room No. 10. City Hall of M. 10 4 P.M.
Nos. 31, 33, 35, 37, 39 Stewart Building, Chambers street and Broadway, 9 A. M. to 4 P. M. ARTEMAS S. CADY, Collector of Assessments and Clerk	CIVIL SERVICE SUPERVISORY AND EXAMIN- ING BOARDS.	Clerk's Office, Room No. 10, City Hall, 9 A. M. to 4 P. M. DAVID MCADAM, Chief Justice; JOHN REID, Clerk.
of Arrears. Bureau for the Collection of City Revenue and of	Room No. 11, City Hall. EVERETT P WHEELER, Chairman of the Advisory Board; CHARLES H. WOODMAN, Secretary and Executive	
Markets. Nos. 1 and 3 Stewart Building, Chambers street and	Officer.	OVER AND TERMINER COURT. New County Court-house, second floor, southeast cor-
Broadway, 9 A. M. to 4 P. M. Superintendent of Markets.	BOARD OF ESTIMATE AND APPORTIONMENT. Office of Clerk, Staats Zeitung Building, Room 5.	ner. Room No. 13. Court opens at 10½ o'clock A.M. Clerk's Office, Brown-stone Building, City Hall Park, second floor, northwest corner, Room No. 11, 10 A.M. till 4 P. M.
Bureau for the Collection of Taxes. First floor, Brown-stone Building, City Hall Park.	The MAYOR, Chairman ; CHARLES V. ADEE, Clerk.	
MARTIN T. MCMAHON, Receiver of Taxes; ALFRED VREDENBURG, Deputy Receiver of Taxes.	—	COURT OF SPECIAL SESSIONS. At Tombs, corner Franklin and Centre streets, daily
Bureau of the City Chamberlain. Nos. 25, 27 Stewart Building, Chambers street and	BOARD OF ASSESSORS. Office, City Hall, Room No. 111/2, 9 A. M. to 4 P. M.	at 10.30 A. M., excepting Saturday. Clerk's Office. Tombs.
Broadway, 9 A. M. to 4 P. M. WM. M. Ivins, City Chamberlain.	JOHN R. LYDECKER, Chairman; WM. H. JASPER, Secretary.	-
Office of the City Paymaster. No. 33 Reade street, Stewart Building.	_	DISTRICT CIVIL COURTS. First District-First, Second, Third, and Fifth Wards
MOOR FALLS, City Paymaster.	BOARD OF EXCISE	First District—First, Second, Third, and Fifth Wards, southwest corner of Centre and Chambers streets. MICHAEL NORTON, Justice.
LAW DEPARTMENT.	Corner Bond street and Bowery, 9 A. M. to 4 P. M. NICHOLAS HAUGHTON, President; JOHN K. PERLEY, Secretary and Chief Clerk.	Clerk's office open from 9 A. M. to 4 P. M. Second District—Fourth, Sixth, and Fourteenth Wards corner of Pearl and Centre streets, 9 A. M. to 4 P. M.
Office of the Counsel to the Corporation. Staats Zeitung Building, third floor, 9 A. M. to 5 F. M.		CHARLES M. CLANCY, Justice. Third District-Ninth and Fifteenth Wards, southwest
Saturdays, 9 A. M. to 4 P. M. E. HRNRY LACOMBE, Counsel to the Corporation ANDREW T. CAMPBELL, Chief Clerk.	SHERIFF'S OFFICE. Nos. 3 and 4 New County Court-house, 9 A. M. to 4 P. M.	corner Sixth avenue and West Tenth street. Court open daily (Sundays and legal holidays excepted) from 9 A. M. to 4 P. M.
Office of the Public Administrator.	ALEXANDER V. DAVIDSON, Sheriff; ARON ARONS, Under Sheriff; DAVID MCGONIGAL, Order Arrest Clerk.	GEORGE W. PARKER. Justice. Fourth District—Tenth and Seventeenth Wards, No
No. 49 Beekman street, 9 A. M. to 4 P. M. ALGERNON S. SULLIVAN, Fublic Administrator. Office of the Corporation Attorney.		a First street, corner Second avenue. Court opens g A. M. daily : continues to close of business. ALFRED STECKLER, Justice.
No. 49 Beekman street, 9 A. M. to 4 P. M. WILLIAM A. BOYD, Corporation Attorney.	REGISTER'S OFFICE. East side City Hall Park, 9 A. M. to 4 P. M.	Fifth District—Seventh, Eleventh, and Thirteenth Wards, No. 154 Clinton street. JOHN H. MCCARTHY, Justice.
POLICE DEPARTMENT.	JOHN REILLY, Register; J. FAIRFAX McLaughlin Deputy Register.	Sixth District—Eighteenth and Twenty-first Wards, No. 61 Union place, Fourth avenue, southwest corner of Eighteenth street. Court opens 9 A. M. daily : continues
Central Office.	COMMISSIONER OF JURORS.	to close of business. WILLIAM H. KELLY, Justice.
No. 300 Mulberry street, 9 A. M. to 4 P. M. STEPHEN B. FRENCH, President; WILLIAM H. KIPP, Chief Clerk; JOHN J. O'BRIEN, Chief Bureau of Elections.	Room 127. Stewart Building, Chambers street and Broadway, 9 A. M. to 4. P. M. CHARLES REILLY, Commissioner; JAMES E. CONNER, Deputy Commissioner.	Seventh District-Nineteenth and Twenty-second Wards, No. 135 East Fifty-seventh street. Court opens every morning at 9 o'clock (except Sundays and legal holidays), and continues to the close of business. AMBROSE MONELL Justice.
DEPARTMENT OF CHARITIES AND CORREC-		Eighth District-Sixteenth and TwentiethWards, south- west corner of Twenty-second street and Seventh avenue.
TION. Central Office.	COUNTY CLERK'S OFFICE. Nos. 7 and 8 New County Court-house, 9 A. M. to 4 P. M.	Court opens at 9 A. M. and continues to close of business. Clerk's office open from 9 A. M. to 4 P. M. each court day. FREDERICK G. GEDNEY, Justice.
No. 66 Third avenue, corner Eleventh street, 8.30 A. M. 0 5.30 P. M. THOMAS S. BRENNAN, President ; GEORGE F. BRITTON,	PATRICK KEENAN, County Clerk; H. S. BEATTIE, Deputy County Clerk.	Ninth District-Twelfth Ward, No. 225 East One Hun- dred and Twenty-fifth street.
Secretary.	DISTRICT ATTORNEY'S OFFICE.	HENRY P. McGown, Justice. Clerk's office open daily from 9 A. M. to 4 P. M. Trial days Tuesdays and Fridays. Court opens at 9½ A.M.
FIRE DEPARTMENT.	Second floor, Brown-stone Building, City Hall Park, 9	Tenth District—Twenty-third and Twenty-fourth Wards, corner of Third avenue and One Hundred and
Office hours for all except where otherwise noted from A. M. to 4 P. M. Saturdays, to 3 P. M.	RANDLPH B. MARTINE, District Attorney; JOHN M. COMAN, Chief Clerk.	Fifty-eighth street. Office hours, from 9 A. M. to 4 P. M. Court opens at
Headquarters. Nos. 155 and 157 Mercer street.		9 A. M. JAMES R. ANGELL, Justice.
HENRY D. PURROY, President: CARL JUSSEN, Sec- etary.	THE CITY RECORD OFFICE,	Eleventh District-No. 919 Eighth avenue : Twenty- second Ward, and all that part of the Twelith Ward lying south of One Hundred and Tenth street and west
Bureau of Chief of Department. CHARLES O. SHAY, Chief of Department.	And Bureau of Printing, Stationery, and Blank Books. No. 2 City Hall, 8 A.M. to 5 P. M., except Saturdays, on	of Sixth avenue. Court open daily (Sundays and legal holidays excepted) from 0 A. M. to 4 P. M.
Bureau of Inspector of Combustibles. PETER SEERY, Inspector of Combustibles.	which days 8 A. M. to 3 F. M. THOMAS COSTIGAN, Supervisor; R. P. H. ABELL, Book- keeper.	LEO C. DESSAR, Justice.
Bureau of Fire Marshal.		POLICE COUPER
GEORGE H. SHELDON, Fire Marshal.	CORONERS' OFFICE. Nos. 13 and 15 Chatham street, 8 A. M. to 5 P. M. Sun-	POLICE COURTS. <i>Judges</i> -MAURICE J. POWER, J. HENRY FORD, JACOB PATTERSON, JR., JAMES T. KILBRETH, JOHN J. GOMAN, HENRY MURRAY, SOLON B. SMITH, ANDREW
Bureau of Inspection of Buildings. ALBERT F. D'OENCH, Inspector of Buildings.	MICHAEL J. B. MESSEMER, FERDINAND LEVY, BERNARD F. MARTIN and WILLIAM H. KENNEDY, CORONERS ; JOHN	J. WHITE, CHARLES WELDE, DANIEL O'REILLY, PATRICK G. DUFFY.
Attorney to Department. WM. L. FINDLEY, Nos. 155 and 157 Mercer street	T. TOAL, Clerk of the Board of Coroners.	GEORGE W. CREGIER, Secretary. Office of Secretary, Fifth District Police Court, One Hundred and Twenty-fifth street, near Fourth avenue.
Fire Alarm Telegraph J. ELLIOT SMITH, Superintendent of Telegraph, Nos.		First District-Tombs, Centre street.
55 and 157 Mercer street. Central Office Fire Alarm Telegraph open at all hours.	SUPREME COURT. Second floor, New County Court-house, 10½ A. M. to 3 P. M.	Second District—Jefferson Market. Third District—No. 69 Essex street.
Repair Shops. Nos. 128 and 130 West Third street.	General Term, Room No. 9. Special Term, Room No. 10.	Fourth District—Fifty-seventh street, near Lexington avenue.
JOHN CASTLES, Foreman-in-Charge, 8 A. M. to 5 P. M.	Chambers, Room No. 11. Circuit, Part I., Room No. 12. Circuit, Part II., Room No. 13. Circuit, Part III., Room No. 14. Judges' Private Chambers, Room No. 15.	Fifth District—One Hundred and Twenty-fifth street, near Fourth avenue. Sixth District—One Hundred and Fifty-eighth street
Hospital Stables. Ninety-ninth street, between Ninth and Tenth avenues. JOSEPH SHEA, Foreman-in-Charge.	Circuit, Part III., Room No. 14. Judges' Private Chambers, Room No. 15. Noah Davis, Chief Justice : Patrick Keenan, Clerk.	and Third avenue.
Open at all hours.		EXECUTIVE DEPARTMENT.
HEALTH DEPARTMENT.	SUPERIOR COURT. Third floor, New County Court-house, 11 A. M.	MAYOR'S OFFICE, NEW YORK, May 23, 1885.

HEALTH DEPARTMENT. No. 301 Mott street, 9 A. M. to 4 P. M. Alexander Shaler, President; Emmons Clark, Secretary.

DEPARTMENT OF PUBLIC PARKS.

No. 36 Union Square, 9 A. M. to 4 P. M. John D. CRIMMINS, President : EDWARD P. BARKER

SUPERIOR COURT. Third floor, New County Court-house, 11 A. M. General Term, Room No. 33. Chambers, Room No. 33. Chambers, Room No. 33. Part II., Room No. 34. Part II., Room No. 35. Part III., Room No. 36. Judges' Private Chambers, Room No. 30. Naturalization Bureau, Room No. 32. Clerk's Office, Room No. 31. 9 A. M. to 4 P. M. John SedGwick, Chief Judge; THOMAS BOESE, Chief lerk.

such ordinance, will be seized and disposed of as provided therein. The Dog Pound at the foot of Sixteenth street, East river, is hereby designated as the place where dogs so captured must be delivered to the keeper thereof. The pound will be open from eight o'clock A. M., until five o'clock P. M., daily, Sundays excepted, on and aiter the first day of June next. W. R. GRACE, Mayor.

IN PURSUANCE OF THE ORDINANCE, approved April 30, 1877, and amended June 1, 1877, entitled "An ordinance to prevent the danger of hydro-phobia to any of the inhabitants of the City of New York," notice is hereby given that all dogs found at large in the City of New York on and after June 1, 1885, contrary to such ordinance, will be seized and disposed of as provided therein

Bureau of Repairs and Supplies. No. 31 Chambers street, 9 A. M. to 4 P. M. THOMAS H. McAvoy, Superintendent.

No. 31 Chambers street, 9 A. M. to 4 P. M. STEVENSON TOWLE, Engineer-in-Charge.

Bureau of Water Purveyor. No. 31 Chambers street, 9 A. M. to 4 P. M. ALSTON CULVER, Water Purveyor.

Bureau of Lamps and Gas. No. 31 Chambers street, 9 A. M. to 4 P. M. STEPHEN MCCORMICE, Superintendent.

Bureau of Streets. No. 31 Chambers street, 9 A. M. to 4 P. M. GEO. E. BABCOCK, Superintendent.

Bureau of Incumbrances. No. 31 Chambers street, 9 A. M. 10 4 P. M. JOSEPH BLUMENTHAL, Superintendent.

Keeper of Buildings in City Hall Park. MARTIN J. KEESE, City Hall.

FINANCE DEPARTMENT.

Comptroller's Office. No. 15 Stewart Building, Chambers street and Broad-Way, 9 A. M. 104 P. M. EDWARD V. LOEW, Comptroller : RICHARD A. STORRS, Deputy Comptroller.

Civil and Topographical Office Arsenal, Sixty-fourth street and Fifth avenue, 9 A. M. to 5 P. M.

Office of Superintendent of 23d and 24th Wards. One Hundred and Forty-sixth street and Third ave-nue, 9 A. M. to 5 F. M.

DEPARTMENT OF DOCKS.

Nos. 117 and 119 Duane street, 9 A. M. to 4 P. M. JOSEPH KOCH, President; JOHN T. CUMING, Secretary. Office hours from 9 A. M. to 4 P. M. daily, except Satur-days; on Saturdays as follows; from September 15 bo June 15, from 9 A. M. to 3 P. M.; from June 15 to Septem-ber 15, from 9 A. M. to 12 M.

DEPARTMENT OF TAXES AND ASSESSMENTS Staats Zeitung Building, Tryon Row, 9 A.M. to 4 P.M. Saturdays, 3 P.M. MICHAEL COLEMAN, President; FLOYD T. SMITH, Secretary.

Office Bureau Collection of Arrears of Personal Taxes. Brown-stone Building, City Hall Park, 9 A. M. to 4 P. M. CHARLES S. BEARDSLEY, Attorney; WILLIAM COM-ERFORD, Clerk.

COURT OF COMMON PLEAS.

Third floor, New County Court-house, 11 A. M.

Assignment Bureau, Room No. 23, 9 A. M. to 4 P. M. Clerk's Office, Room No. 22, 9 A. M. to 4 P. M General Term, Room No. 24, 11 o'clock A. M. to ad-ourument. Special Term, Room No. 21, 11 o'clock A. M. to adjourn-

Chambers, Room No. 21, 10.30 o'clock A. M. to ad-

journment. Part I., Room No. 25, 11 o'clock A. M. to adjournment. Part II., Room No. 26, 11 o'clock A. M. to adjournment. Part III., Room No. 27, 11 o'clock A. M. to adjournment. Naturalization Bureau, Room No. 23, 9 A. M. to 4 F. M. CHARLES P. DALY, Chief Justice; NATHANIEL JARVIS, Jr., Chief Clerk.

COURT OF GENERAL SESSIONS.

No. 32 Chambers street. Parts I. and II. Courtopens at 11 o'clock A. M.

FREDERICK SMYTH, Recorder; HENRY A. GILDER-SLEEVE and RUFUS B. COWING, Judges of the said Court. Terms, first Monday each month. JOHN SPARKS, Clerk. Office, Room No. 11, 10 A. M. till 4 P. M.

DEPARTMENT OF PUBLIC PARKS

CITY OF NEW YORK, DEPARTMENT OF PUBLIC PARKS, 36 UNION SQUARE, December 26, 1884.

December 20, 1884. J PROPERTY-OWNERS INTERESTED IN THE proposed change of the grades of the streets and avenues intersecting and crossing the tracks of the Harlem Railroad Company, in the Twenty-third and Twenty-fourth Wards, are requested to call at the office of the Topographical Engineer of the Department of public Parks, at the Arsenal building, Sixty-fourth street and Fifth avenue. Central Park, and examine plans, as prepared by the Department of Public Parks, showing a system of proposed over grade crossings, and make known their views in relation to the same with the view of secur-ing such legislation as may be necessary in order to secure such change of grades. By order of the Department of Public Parks. E D BADKED

E. P. BARKER, Secretary.

CORPORATION NOTICE.

PUBLIC NOTICE IS HEREBY GIVEN TO THE owner or owners, occupant or occupants of all houses and lots, improved or unimproved lands affected thereby, that the following assessments have been com-pleted and are lodged in the office of the Board of Assessors. for examination by all persons interested, viz.: Inst 1750, No. 1. Regulating and grading Fourth avenue, from Ninety-sixth to One Hundred and Second street. List 1935, No. 2. Regulating, grading, setting curb-stones and flagging in First avenue, from Ninety-second to One Hundred and Ninth street. The limits embraced by such assessments include all the several houses and lots of ground, vacant lots, pieces and parcels of land situated on— No. Both sides of Fourth avenue, from Ninety-sixth One Hundred and Second street, and to the extent of half the block at the intersecting streets. All persons whose interests are affected by the above-mamed assessments, and who are opposed to the save, or in writing to the Board of Assessors, at their office, No. 13 City Hall, within thirty days from the date of this norm. The above-described lists will be transmitted, as pro-PUBLIC NOTICE IS HEREBY GIVEN TO THE

notice. The above-described lists will be transmitted, as pro-vided by law, to the Board of Revision and Correction of Assessments for confirmation, on the 2d day of June ensuing. IOHN R LYDECKER

JOHN R. LYDECKER, JOHN W. JACOBUS, JOHN MULLALY. HENRY A. GUMBLETON, Board of Assessors.

OFFICE OF THE BOARD OF ASSESSORS, NO. 111/2 CITY HALL, NEW YORK, April 30, 1885.

FIRE DEPARTMENT.

HBADQUARTERS FIRE DEPARTMENT, CITY OF NEW YORK, 155 & 157 MERCER STREET, NEW YORK, May 12, 1885.

NOTICE IS HEREBY GIVEN THAT THE Board of Commissioners of this Department will meet daily, at 10 o'clock A. M., for the transaction of business. By order of

HENRY D. PURROY, President, RICHARD CROKER, ELWARD SMITH, Commissioners.

CARL JUSSEN, Secretary.

JURORS.

NOTICE

IN RELATION TO JURORS FOR STATE COURTS.

Office of the Commissioner of Jurors, Room 127, Stewart Building, Chambers Street and Broadway, New York, June 1, 1383.

A PPLICATIONS FOR EXEMPTIONS WILL BE

Are York, June F. 1935. J A PIPLICATIONS FOR EXEMPTIONS WILL BE heard here, from roto 3 daily, from all persons inherto liable or recently serving who have become area. The second second service of the second second area of the second second second second second second provide permanent exemption, will receive a "jury en-forded permanent exemption, will receive a "jury en-system" (in person, if loable, and at this office only proof of exemption, if liable, he must also answer in proof of exemption, if liable, he must also answer in the second second second second second second second proof of exemption, if liable, he must second second second proof of exemption, if liable must serve when called for the second second second second second second second proof of the second second second second second second second and the second second second second second second second method between the property of the delinquents Area reliable and respectable juries, and equalize their fuer reliable and respectable juries, and equalize their proof citrares between sexity and second sec

GEORGE CAULFIELD,

Commissioner of lurors.

POLICE DEPARTMENT.

Police Department—City of New York, Office of the Proferty Clerk (Room No. 39), No. 300 Mulberry Street, New York, 1884.

OWNERS WANTED BY THE PROPERTY Clerk of the Police Department of the City of New York, No. 300 Mulberry street, Room No. 39, for the following property, now in his custody, without claim-ants: Boats, rope, iron, lead, male and female clothing, boots, shoes, wine, blankets, diamonds, canned goods, liquors, etc. also small amount money taken from

and with his or their name or names and the date of presentation, to the head of said Department, at the said office, on or before the day and hour above named, at which time and place the bids or estimates received will be publicly opened by the President of the Board and read.

<text><text><text><text><text><text><text><text>

Dated, New York, May 25, 1885.

THOMAS S. BRENNAN, President, HENRY H. PORTER, Commissioner, CHARLES E. SIMMONS, Commissioner, Public Charities and Correction,

DRY GOODS, ETC. 1,000 yards White Flannel. 200 pounds Linen Thread, black, No. 40. 20 gross Fine Combs. 1/2 "Barbers' Combs. 100 dozen Cotton Mops. 24 "Shoe Brushes.

HARDWARE. 6 dozen R. R. Lanterns. 2 quires Emery Cloth, assorted. 2 dozen Hay Forks. 12 " Iron Padlocks (2 keys each). 20 kegs 6d. Cut Nails. 48 R. & L. Pass-locks. 100 Pass-keys for same. 3 dozen Shovels. 6 dozen Brass Clothes Hooks. 6 dozen Iron Butt Hinges, 2½ in. HARDWARE.

THE CITY RECORD.

CROCKERY.

5 gross Handled Mugs. 2 gross Male Urinals.

CEMENT.

50 barrels first quality Cement, equal to Rosendale. LUMBER.

LUMBER.
4,000 square feet prime quality Georgia Yellow Pine Wainscoting, 2 in. wide % thick, dressed one side.
500 feet prime quality Ash, 1 in. by 10 to 12 in. by 2 feet long, dressed one side.
300 feet prime quality Ash, 3 by 3 in. by 12 feet long, dressed one side.
300 feet prime quality Ash, 1 5 m. by 12 feet long, dressed one side.
300 feet prime quality Ash, 1 5 m. by 10 to 12 in. by 12 feet long, dressed one side.
300 feet prime quality Coorgia Yellow Pine Flooring, 12 in. by 25 in., tongued and grooved, dressed both sides.
300 feet half round Georgia Yellow Pine Moulding, "Prime quality," 12 in. wide by 4 in. thick.
300 feets prime quality Spruce, 41 in. by 51 in. by 18 feet.
300 pieces prime quality Spruce, 4 in. by 51 in. by 12 feet.
All lumber to be delivered at Blackwell's Island.
--will be received at the office of the Department of

All lumber to be delivered at Blackwell's Island. -will be received at the office of the Department of Public Charities and Correction, in the City of New York, until 0.50 o'clock A. M. of Friday, June 5, 1885. The person or persons making any bid or esti-mate shall furnish the same in a sealed envelope, in-dorsed "Bid or Estimate for Groceries, Dry Goods, Hardware, Crockery and Lumber," with his or their name or names, and the date of presentation, to the head of said Department, at the said office, on or before the day and hour above named, at which time and place the bids or estimates received will be publicly opened by the President of said Department and read. The BOARD or PUBLIC CHARITIES AND CORRECTION RESERVES THE RIGHT TO REJECT ALL BIDS OR ESTIMATES FF DEEMED TO BE FOR THE FUELC INTEREST, AS PROVIDED IN SECTION 64, CHAFTER 410, LAWS OF 1882. No bid or estimate will be accepted from, or a contract awarded to, any person who is in arrears to the Corpora-tion upon debt or contract, or who is a defaulter, as surety or otherwise, upon any obligation to the Corpora-tion.

The award of the contract will be made as soon as practicable after the opening of the bids. Delivery will be required to be made from time to time, and in such quantities as may be directed by the said Commissioner.

<text><text><text><text><text>

Bidders will write out the amount of their estimate in addition to inserting the same in figures. Payment will be made by a requisition on the Comp-troller, issued on the completion of the contract, or from time to time, as the Commissioners may determine. Bidders are informed that no deviation from the speci-fications will be allowed, unless under the written instruc-tion of the Commissioners of Public Charities and Correction. No bid or estimate will be accepted from, or contract awarded to, any person who is in arrars to the Cor-poration upon debt or contract, or who is a defaulter, as surety or otherwise, upon any obligation to the Corpora-don.

surfety or otherwise, upon any strength of the agreement, including specifications, and showing the manner of payment, can be obtained at the office of the Department. Dated New York, May 23, 1885.

THOMAS S. BRENNAN, HENRY H. PORTER, CHARLES E. SIMMONS, Commissioners of the Department of Public Charities and Correction.

DEPARTMENT OF PUBLIC CHARITIES AND CORRECTION, No. 66 THIRD AVENUE,

TO CONTRACTORS.

PROPOSALS FOR FLOUR.

SEALED BIDS OR FSTIMATES FOR FURNISH-ing and delivering free of all expense at the Bake-house dock, Blackwell's Island (cast side), 4,000 barrels extra Wheat Flour, in lots of 500 to 1,000 barrels, one-half of each quality, as follows :

2,000 barrels of sample marked No. 1. 2,000 barrels of sample marked No. 2.

2,000 barrels of sample marked No. 2. -will be received at the office of the Department of Public Charities and Correction, No. 66 Third avenue, in the City of New York, until 9,30 o'clock A. M., of Friday, June 5, 1885. The person or persons making any bid or estimate shall furnish the same in a scaled en-velope, indorsed "Bid or Estimate for Flour," and with its or their name or names, and the date of presentation, to the head of said Department, at the said office, on or before the day and hour above named, at which time and place the bids or estimates received will be publicly opened by the President of said Department, and read. The contractor shall furnish a certificate of inspection by the Flour Inspector of the New York Produce Exchange, also an award from the Committee on Flour of the Exchange that the flour offered is equal to the standards of the Department, and which certificate shall accompany each delivery of flour, the expense of such inspection and award to be borne by the contractor, also certificate of weight and tare to be furnished with each delivery.

certificate of weight and tare to be furnished with each delivery. The BOARD OF PUBLIC CHARITIES AND CORRECTION RESERVES THE RIGHT TO REJECT ALL BIDS OR ESTIMATES IF DEEMED TO BE FOR THE FUELL INTEREST, AS PRO-VIDED IN SECTION 64, CHAPTER 410, LAWS OF 1882. No bid or estimate will be accepted from, or a contract awarded to, any person who is in arrears to the Corpora-tion upon debt or contract, or who is a defaulter, as surety or otherwise, upon any obligation to the Corpora-tion.

<text><text><text><text><text><text> law. The quality of the articles, supplies, goods, wares, and merchandise must conform in every respect to the sam-ples of the same, respectively, at the office of the said Department. Bidders are cautioned to examine the specifications for particulars of the articles, etc., required, before making their estimates.

MAY 27, 1885.

liquors, etc., also small amount money taken from prisoners and found by patrolmen of this Department JOHN F. HARRIOT, Property Clerk.	DEPARTMENT OF PUBLIC CHARITIES AND CORRECTION, No. 66 THIRD AVENUE,
DEPARTMENT OF PUBLIC CHAR- ITIES AND CORRECTION.	TO CONTRACTORS.
DEPARTMENT OF PUBLIC CHARITIES AND CORRECTION, No. 66 THIRD AVENUE, }	PROPOSALS FOR GROCERIES, DRY GOODS, HARDWARE, CROCKERY AND LUMBER.
TO CONTRACTORS.	
 PROPOSALS FOR THE WORK TO BE DONE TO REPAIR THE ROOF OF THE WORKHOUSE, BLACKWELL'S ISLAND. THE SPECIFICATIONS FOR WHICH ARE a this office-will be received at the office of the Pepartment of Public Charities and Correction, in the City of New York, until 9.30 o'clock A. M., of Saturday, June 6, 1885. The person or persons making any bid or estimate shall furnish the same in a sealed envelope, indorsed "Bid or Estimate for THE WORK TO BE DONE TO REPARE THE ROOF OF THE WORK TO BE DONE TO SLAND," for which there is one separate set of specifica- tions and the work for which is to be let in one contract, 	SEALED BIDS OR ESTIMATES FOR FURNISH- ing CROCERIES. 6,500 pounds Dairy Butter: sample on exhibition Thursday, June 4, 1885. 1,000 pounds Ruo Coffee, roasted. 1,000 bushels Beans, including packages. 1,500 bushels Beans, including packages. 1,500 bushels Beans, including packages. 1,500 bushels Beans, including packages. 1,500 bushels Oats. 300 barrels good sound Irish Potatoes, to weigh 108 bushels Oats. 100 bags Coarse Meal (roo pounds each). 100 bags Bern (50 pounds each). 100 prime quality city cured Smoked Hams, to aver- age about 14 pounds each. 2,500 dozen Fresh Eggs, all to be candled.

Bidders will state the prices for each article, by which the bids will be tested. Bidders will write out the amount of their estimate in addition to inserting the same in figures. Payment will be made by a requisition on the Comp-troller, issued on the completion of the contract, or from time to time, as the Commissioners may determine. Bidders are informed that no deviation from the speci-fications will be allowed, unless under the written instruc-tion of the Commissioners of Public Charities and Correction. The form of the agreement, including specifications.

Correction. The form of the agreement, including specifications, and showing the manner of payment, can be obtained at the office of the Department.

Dated New York, May 23, 1885.

THOMAS S. BRENNAN, HENRY H. PORTER. CHARLES E. SIMMONS, Commissioners of the Department of Public Charities and Correction

DEPARTMENT OF PUBLIC CHARITIES AND CORRECTION, No. 66 THIRD AVENUE.

TO CONTRACTORS.

REPAIRS TO WORKHOUSE BLACKWELL'S ISLAND. ROOF.

PROPOSALS WILL BE RECEIVED AT THE office of the Commissioners of Public Charities and Correction until 9.30 A. M. of Friday, May 29, 1885, for the following materials :

250 squares Chapman's Slate, prime quality, 12 by 24 iz boxes best quality charcoal Roofing Tin, 14 by 20 inches.

inches. 1,500 pounds best quality Roofing Solder. 500 feet, more or less, best quality 5-inch galvanized corrugated iron Leaders, complete for putting

up. 350 squares, more or less, best quality two-ply Roof-ing Felt. Slate to be delivered at Blackwell's Island.

Slate to be delivered at Blackwell's Island. The person or persons making any bid or estimate shall furnish the same in a scaled envelope, indorsed "Bid or Estimate for Roofing Slate, Solder, Tin, Galvanized Iron Leader and Roofing Felt," with his or their name or names, and the date of presentation, to the head of said Department, at the said office, on or before the day and hour above named, at which time and place the bids or estimates received will be publicly opened by the President of said Department, and read. THE BOARD OF PUBLIC CHARTITES AND CORRECTION RESERVES THE RIGHT TO REJECT ALL RIDS OR ESTI-MATES IF DEEMED TO BE FOR THE PUBLIC INTEREST, AS PROVIDED IN SECTION 64, CHAFTER 410, LAWS OF 1882. No bid or estimate will be accounted for

No bid or estimate will be accepted from, or a contract awarded to, any person who is in arrears to the Cor-poration upon debt or contract, or who is a defaulter, as surety or otherwise, upon any obligation to the Corpora-

<text><text><text><text><text><text><text>

THE CITY

Bidders will state the prices for each article, by which the bids will be tested. Bidders will write out the amount of their estimate in addition to inserting the same in figures. Payment will be made by a requisition on the Comp-troller, issued on the completion of the contract, or from time to time, as the Commissioners may determine. Bidders are informed that no deviation from the speci-fications will be allowed, unless under the written instruc-tion of the Commissioners of Public Charities and Correc-tion.

No bid or estimate will be accepted from, or contract awarded to, any person who is in arrears to the Corpora-tion upon debt or contract, or who is a defaulter, as surety or otherwise, upon any obligation to the Corpora-tion.

The form of the agreement, including specifications, and showing the manner of payment, can be obtained at the office of the Department.

Dated New York, May 18, 1885.

THOMAS S. BRENNAN, HENRY H. PORTER, CHARLES E. SIMMONS, issoners of the Department of Public Charities and Correction. Commi

DEPARTMENT OF PUBLIC CHARITIES AND CORRECTION, No. 66 THIRD AVENUE,

TO CONTRACTORS.

PROPOSALS FOR THOROUGH REPAIRS TO CONNECTING SEWERS AND EN-TIRE PLUMBING SYSTEM OF BELLEVUE HOSPITAL.

THE SPECIFICATIONS AND PLANS FOR which are at this office-will be received at the office of the Department of Public Charities and Correc-tion, in the City of New York, until 9.30 o'clock A.M., of Fiday, May 20, 1885. The person or persons making any bid or estimate shall furnish the same in a sealed envelope, indorsed "Bid or Estimate for THOROUGH REPARS TO CONNECTING SEWERS AND ENTRE PLUMBING SYSTEM OF BELLEVUE HOSPITAL," for which there is one separate set of specifications and the work for which is to be let in one contract, and the work for which is to be let in one contract, and the work for which lace the bids or estimates excised at which time and place the bids or estimates beard and read. The BOARD OF PUBLIC CHARITIES AND CORRECTION REDEVENTING FOR THE FOR THE PUBLIC INTEREST, AS PRO-UNEL IN SECTION 64, CHARITIES AND CORRECTION IN DESERVES THE RIGHT TO REJECT ALL BIDS OR ESTIMATES IP DENERD TO BE FOR THE PUBLIC INTEREST, AS PRO-UNE IN SECTION 64, CHARITIES AND CORRECTION RED or SUMME will be accepted from, or a contract warded to, any person who is in arrears to the Corpora-ion upon debt or contract, or who is a defaulter, as averdy or otherwise, upon any obligation to the Corpora-tion. The award of the contract will be made as soon as

<text><text><text><text><text>

Bidders are informed that no deviation from the specifications will be allowed, unless under the voritien instructions of the Commissioners of Public Charities and Correction. AND ARE PARTICULARLY CAU-TIONED TO EXAMINE WITH CARE THE PRO-VISIONS OF ARTICLE 5 OF THE PRINTED CONTRACT FORM. The form of the agreement, including specifications, and showing the manner of payment, can be obtained at the office of the Department. Dated New York. May 14, 1835.

RECORD.

ne office of the Department. Dated New York, May 14, 1835. THOMAS S. BRENNAN, President, HENRY H. PORTER, Commissioner, CHARLES E. SIMMONS, Commissioner, Public Charities and Correction.

DEPARTMENT OF PUBLIC CHARITIES AND CORRECTION, No. 66 THIRD AVENUE.

TO CONTRACTORS.

PROPOSALS FOR BUILDING A NEW GAS-HOLDER AND BENCH FOR THE GAS-WORKS ON RANDALL'S ISLAND.

THE SPECIFICATIONS FOR WHICH ARE at this office-will be received at the office of the Department of Public Charities and Correction, in the City of New York, until 9.30 o'clock A. M. of Friday, May 29, 1885. The person or persons making any bid or estimate shall furnish the same in a sealed envelope, indorsed "Bid or Estimate for EULDING A NEW GAS-HOLDER AND BENCH FOR THE GAS-WORKS ON RANDALL'S ISLAND, for which there is one sep-arate set of specifications and the work for which is to be let in one contract, and with his or their name or names and the date of presentation, to the head of said Department, at the said office, on or before the day and hour above named, at which time and place the bids or estimates received will be publicly opened by the President of the Board and read. The BOARD OF PUBLIC CHARTIES AND CORRECTION RESERVERS THE RIGHT TO REFER ALL BIDS OR ESTIMATES FOREMED TO BE FOR THE PUBLIC INTEREST, AS PRO-VIDED IN SECTION 64, CHAPTER 410, LAWS OF 1882. No bid or estimate will be accepted from, or a contract awarded to, any person who is in arrears to the Cor-poration upon debt or contract, or who is a defaulter, as surety or otherwise, upon any obligation to the Cor-poration. The award of the contract will be made as soon as

No bid or estimate will be accepted from, or a contract avarded to, any person who is in arrears to the Cor-parition. The avard of the contract will be made as soon as practicable after the opening of the bids. The person or persons to whom the contract may be avarded will be required to give security for the per-formance of the contract will be made as soon as an expected will be required to give security for the per-formance of the contract by his or their bond, with two sufficiences of the contract will be made and without any connection with any other person beso interested, it shall distically state that fact; also that it is made without any connection with any other person beso interested, it shall distically state that fact; also that it is made without any connection with any other person beso interested, it shall distically state there and is not member of the Com-mon Council, Head of a Department, Chief of a Bureau, Deputy thereof or Clerk therein, or other officer of the Corporation, is directly or indirectly interested therein, or in the supplies or work to which it relates, or in any portion of the profits thereof. The lud or estimate must be verified by the oath, in writing, of the party or parties making the estimate; shall be accompanied by the con-sent, in writing, of two householders or freeholders in the City of New York, with their respective places of business or residence, to the effect that if the contract be awarded to the person making the estimate, they will, on its being so awarded, become bound as his surflexe bits faithful performance; and that in the scholders or freeholders in the City of New York, with their respective places of business or residence, to be calculated upon the estimated amount of the work by which the bids are tested. The consent hove making the estimate, they will, on its completion, and that which the Corporation any difference between the sam to which and vertical be and or affirmation, in writing, effection by the contract may be awarded to feetive the

bidder as consenting to be bound for the faithful execution of this contract if awarded. Thereupon, if the Board shall not deem it for the best interests to reject all the proposals, the contract for this aforesaid work shall be awarded to this lowest bidder, who shall execute the contract and bond of even date therewith in due form, to the satisfaction of said Board, within five days after the award aforesaid. If the party or parties to whom said contract is awarded neglect or refuse to execute the same as aforesaid, the said contract shall be regarded as having been abandoned, the party or parties notified as in default to the Corporation of the City of New York, and the work will be re-advertised as provided in section 64, chapter 4to, Laws of 1882. Payment will be made by a requisition on the Comp-troller, in accordance with the terms of the contract, as the Commissioners may determine. Bidders are informed that no deviation from the specifications will be allowed unless under the workten instructions of the Commissioners of Public Charities and Correction, AND ARE PARTICULARELY CAU-TIONED TO EXAMINE WITH CARE THE PRO-VISIONS OF ARTICLE 5 OF THE PRINTED CONTRACT FORM. The form of the agreement, including specifications, and showing the manner of payment, can be obtained at the office of the Department. Dated New YORK, May 14, 1885.

DEPARTMENT OF PUBLIC CHARITIES AND CORRECTION, No. 66 THIRD AVENUE, New York, May 16, 1885.

IN ACCORDANCE WITH AN ORDINANCE OF the Common Council, "In relation to the burial of strangers or unknown persons who may die in any of the public institutions of the City of New York," the Com-missioners of Public Charities and Correction report as follows:

missioners of Public Charities and Correction report as follows: At Charity Hospital, Blackwell's Island--Kate Col-lins; aged 38 years; 5 feet 2 inches high; dark hair; blue eyes. Had on when admitted Corporation clothing. At Penitentiary, Blackwell's Island--Ellen Douglass; aged 58 years; 5 feet 4 inches high; gray hair; brown eyes. Had on when admitted, blue dress, brown shawl. At Workhouse, Blackwell's Island--George Ellis, com-mitted April 17, 1885. At Lumatic Asylum, Blackwell's Island--Matilda Lachman; aged 48 years; 5 feet 2 inches high; black hair; blue eyes. At Homœopathic Hospital, Ward's Island--Robert McGovern; aged 26 years; 5 feet 6 inches high; brown eyes and haur. Had on when admitted black coat and pants, brown mixed vest, brogan shoes, black dreby pat. Eliza Hopkins (colored); aged 45 years; 5 feet 2 inches high; black hair and eyes. Had on when admitted black dress, pairters, brown sited vest, brogan shoes, black dreby pat. Bigh; black hair and eyes. Had on when admitted brown mixed ulster, green silk sacque, black dress, gaiters, brown straw hat. At Branch Lunatic Asylum, Hart's Island--Elizabeth Ormes; aged 25 years.

Ormes ; aged 25 years, Nothing known of their friends or relatives.

By order.

G. F. BRITTON Secretary.

THE CITY RECORD.

COPIES OF THE CITY RECORD CAN BE obtained at No. 2 City Hall (northwest corner basement). Price three cents each.

DEPARTMENT OF PUBLIC WORKS.

Department of Public Works, Commissioner's Office, Room 6, No. 31 Chambers Street, New York, May 25, 1885.

TO CONTRACTORS.

BIDS OR ESTIMATES, INCLOSED IN A SEALED envelope, with the tile of the work and the name of the bidder endorsed thereon, also the number of the work as in the advertisement, will be received at this office until Tuesday, June 9, 1885, at 12 o'clock M., at which place and hour they will be publicly opened by the head of the Department and read for—

No. 1. LAYING WATER-MAINS IN KINGSBRIDGE ROAD, FROM ONE HUNDRED AND FIFTY-FIFIH TO ONE HUNDRED AND NUNETIETH STREET.

NUMETIETH STREET. No.2. LAYING WATER-MAINS IN FORDHAM, PELHAM, MADISON, RIVERDALE, EAGLE, WALTON, NINTH, SEVENTH, BAILEY, ST. ANN'S AND CRESTIN AVENUES, AND IN KINGSBRIDGE ROAD, BROADWAY, CHURCH, ONE HUNDRED AND SIXTY-FIRTH, ONE HUNDRED AND SIXTH, FIRST, ONE HUNDRED AND FIFTY-FIRST, ONE SIDE DRIVE.

SIDE DRIVE. No. 3. LAVING WATER-MAINS IN TIEBOUT, GERARD, HULL, ANTHONY, FLEET-WOOD AND MORRIS AVENUES, AND IN ONE HUNDRED AND SEVENTY. SIXTH, ONE HUNDRED AND SEVEN. TIETH, ONE HUNDRED AND THIRTY. SIXTH, ONE HUNDRED AND THIRTY. FIRST, ONE HUNDREDTH, NINETY. FIRST, ONE HUNDREDTH, NINETY. FIRST, SIXTY-SIXTH, SUMMIT, AN. THONY AND ROCKFIELD STREETS, AND IN KINGSBRIDGE ROAD, SOUTH-ERN BOULEVARD AND WASHINGTON PLACE.

AND IN KINGSBRIDGE ROAD, SOUTH-ERN BOULEVARD AND WASHINGTON PLACE. The setting of the person making the same, the names of all persons interested with hurt herein, and if no other person be so interested, it shall distinctly state that fact. That it is made without any connection with any other person making an estimate for the same work, and is in all persons interested with hurt herein, and if no other person the so interested, it shall distinctly state that fact. That it is made without any connection with any other person making an estimate for the same work, and is in all persons interested. The same work, and is in all persons interested of the Corporation, is directly or indirectly interested in the estimate or in the work to which it relates or in the profits thereof. The party making the same, that the several matters therein stated are true, and must be accompanied by the consent, in writing, of two householders or freeholders in the difference between the sum to which the corpora-tion is being so awarded, become bound as his surveices for its faitful performance; and that if he shall refuse or neglect to execute the same, they will pay to the Corpora-tion any difference between the sum to which the corpora-tion any difference between the sum to which the corpora-tion tast above mentioned must be accompanied by the cath or affirmation, in writing, of each of the per-sons signing the same, that he is a householder of the per-sons signing the same, that he is a householder of the perinted upon its completion, and that which the Corpora-tinat shall be awarded at any subsequent letting; the anount to be calculated upon the content letting the same which the bids are tested. The consent last above mentioned must be accompanied by the cath or affirmation, in writing, of each of the per-sons signing the same, that he is a householder of the point and offered himself as surety or otherwise, and that he has offered himself as surety or otherwise, and that he has offered himself as surety or otherwise,

Dated NEW YORK, May 14, 1885.

THOMAS S. BRENNAN, President, HENRY H. PORTER, Commissioner, CHARLES E. SIMMONS, Commissioner, Public Charities and Correction

THE CITY. Black forms of bid or estimate, the proper envelopes in which to inclose the same, the specifications and agree-ments, and any further information desired, can be obtained at the office of the Chief Engineer of the Croton Aqueduct, Room 10, No. 31 Chambers street.

ROLLIN M. SQUIRE, Commissioner of Public Works.

DEPARTMENT OF PUBLIC WORKS, COMMISSIONER'S OFFICE, ROOM 6, NO. 31 CHAMBERS STREET, NEW YORK, May 15, 1885.

PROPOSALS FOR STOP-COCKS, STOP-COCK BOXES AND HYDRANTS.

BIDS OR ESTIMATES, INCLOSED IN A SEALED envelope, with the tille of the work and the name of the bidder indorsed thereon, also the number of the work as in the advertisement, will be received at this office until Thursday, May 28, 1885, at 12 o'clock M., at which place and hour they will be publicly opened by the head of the Department and readior—

No. 1. FURNISHING AND DELIVERING STOP-COCKS, STOP-COCK BOXES AND HYDRANTS. No. 2 FURNISHING AND DELIVERING STOP-COCKS, HYDRANTS, AND STOP-COCK BOXES AND COVERS.

<text><text><text><text><text><text>

THE COMMISSIONER OF PUBLIC WORKS RESERVES THE RIGHT TO REJECT ALL BIDS RECEIVED FOR ANY PARTICULAR WORK IF HE DEEMS IT FOR THE BEST INTERESTS OF THE CITY.

THE CITY. Blank forms of bid or estimate, the proper envelopes in which to inclose the same, the specifications and agree-ments, and any further information desired, can be obtained at the office of the Chief Engineer of the Croton Aqueduct, Room 10, No. 31 Chambers street.

ROLLIN M. SQUIRE, Commissioner of Public Works,

Department of Public Works, Commissioner's Office, No. 31 Chambers Street, New York, Nov. 1, 1883.

 No. 3r CHAMBERS STREET, New York, Nov. r, rass.

 PUBLIC NOTICE IS HEREBY GIVEN TO roperty-owners of the City of New York that, by the New York City Consolidated Act of %82, among other matters relating to Croton water rates and alter-ting all properties liable for Croton water rates and alter-ting all properties liable for Croton water rates and alter-ting all properties liable for Croton water charges, is en-based to following, in "Titie, a Dutes and Powers of Department of Public Works as to Procuring and Department of Public Works and Department of the Mark Public Work and the distributing water-pipes and a ther the first profess stone cutting or dressing, slaughter-houses, dyer, water-closets and minals, laundries, restaurands profess at the public Work the the use of Croton water setting of an exercision of Department, meter sand meter setting and there public work the the anound due on each bulk Department of the public Work the use of Croton water setting and there public Work the use of Croton water setting and there public Work the use of Croton water setting and there public Work the use of Department of the public Department of the public Work the use of Department of the public Work the use of Department of the public Work the use of Departm

THE CITY RECORD.

SUPREME COURT.

In the matter of the application of the Department of Public Works for and in behalf of the Mayor, Alder-men and Commonalty of the City of New York, rela-tive to the opening of ONE HUNDRED AND NINTH STREET, between Eighth and Riverside avenues, in the City of New York.

avenues, in the City of New York. N OTICE IS HEREBY GIVEN THAT THE BILL of the costs, charges and expenses incurred by reason of the proceedings in the above-entitled matter, will be presented for taxation to one of the Justices of the Supreme Court, at the Chambers thereof, in the County Court-house at the City Hall, in the City of New York, on the 29th day of May, 1885, at 10½ of clock in the forenoon of that day, or as soon thereafter as coursel can be heard thereon; and that the said bill of costs, charges and expenses has been deposited in the office of the Department of Public Works, there to remain for and during the space of ten days. Dated New York, May 14, 1885. WILLIAM V. 1. MERCER, WILLIAM H. BARKER, JOHN WHALEN, Commissioners. ARTHUR BERRY, Clerk.

ARTHUR BERRY, Clerk.

In the matter of the application of the Department of Public Works for and in behalf of the Mayor, Alder-men and Commonalty of the City of New York, rela-tive to the opening of ONE HUNDRED AND SIX-TIETH STREET, between Eleventh avenue and Kingsbridge road, in the City of New York.

N OTICE IS HEREBY GIVEN THAT THE BILL N OTICE IS HEREBY GIVEN THAT THE BILL of the costs, charges and expenses incurred by rea-son of the proceedings in the above-entitled matter, will be presented for taxation to one of the Justices of the Supreme Court, at the Chambers thereof, in the County Court-house at the City Hall, in the City of New York, on the zoth day of May, 1885, at 16½ of clock in the foremoon of that day, or as soon thereafter as counsel can be heard thereon; and that the said bill of costs, charges and expenses has been deposited in the office of the De-partment of Public Works, there to remain for and during the space of ten days. id expenses has artment of Public Works, tue. ie space of ten days. Dated New York, May 14, 1885. JOHN WHALEN, J. DANA JONES, EDWARD HOGAN, Commissione

In the matter of the application of the Department of Public Works, for and in behalf of the Mayor, Alder-men and Commonalty of the City of New York, rela-tive to the opening of EIGHIV-THIRD STREET, between Avenue A and Avenue B, in the City of New

between Avenue A and Avenue B, in the City of New York. WE, THE UNDERSIGNED COMMISSIONERS of Estimate and Assistement in the above-entitled matter, hereby give notice; to the owner or owners, occu-pant or occupants, of all houses and lots and improved or unimproved lands affected thereby, and to all others whom it may concern, to wit: Trist-That we have completed our estimate and assess-ment, and that all persons interested in these proceed-ings, or in any of the lands affected thereby, and who may be opposed to the same, do present their objections in writing, duly verified, to us at our office, No. 73 Wil-liam street (third floor), in the said city, on or before the eleventh day of June, 1885, and that we, the said Com-missioners, will hear parties so objecting within the ten week-days next after the said eleventh day ot June, 1852, and for that purpose will be in attendance at our said office on each of said ten days at 2½ o'clock P.M. Second-That the abstract of the said estimate and assessment, together with our maps, and also all the use in dust, estimates and other documents which were used by us in making our report, have been deposited in the office of the Department of Public Works, in the City of New York, there to remain until the fifteenth day of June, 1825. Third-That the limits embraced by the assessment

the office of the Department of Public Works, in the City of New York, there to remain until the fitteenth day of June, 1855. Third—That the limits embraced by the assessment atoresaid are as follows, to wit : All those lots, pieces or parcels of land, stuate, lying and being in the City of New York, which, taken together, are bounded northerly by the centre line of the block between Eighty-third and Eighty-fourth streets, easterly by the westerly side of Avenue B, southerly by the centre line of the block between Eighty-second and Eighty-third streets, and westerly by the easterly side of Avenue A, except-ing therefrom all the land lying within the streets and avenues within said area — Fourth—That our report herein will be presented to the Supreme Court of the State of New York, at a Special Term thereof, to be held at the Chambers thereof, in the County Court-house, at the City Hall, in the City of New York, on the twenty-sixth day of June, 1858, at the opening of the Court on that day, and that then and there, or as soon thereafter as counsel can be heard thereon, a motion will be made that the said report be confirmed. — Dated New York, May 2, 1885.

en and thereon, a motion was eard thereon, a motion was e confirmed. Dated New York, May 2, 1885. PETER BOWE, EDWARD HOGAN, JOHN WHALEN, Commission

In the matter of the application of the Department of Public Works, for and in behalf of the Mayor, Alder-men and Commonalty of the City of New York, rela-tive to the opening of ONE HUNDRED AND FORTIETH STREET, between Seventh and Eighth avenues, in the City of New York.

Wenues, in the City of New York. WE, THE UNDERSIGNED COMMISSIONERS of Estimate and Assessment in the above-entitled matter, hereby give notice to the owner or owners, occu-pant or occupants, of all houses and lots and improved or unimproved lands aftected thereby, and to all others whom it may concern, to wit: First—That we have completed our estimate and assessment, and that all persons interested in these pro-ceedings, or in any of the lands affected thereby, and who may be opposed to the same, do present their objec-tions in writing, duly verified, to us at our office, No. 73 William street (third floor), in the said city, on or before the 1rth day of June, 1855, and that we, the said Commissioners, will hear parties so objecting within the ten week-days next after the said 1rth day of June, 1885, and for that purpose will be in attendance at our said office on each of said ten days at 2½ o'clock F. M. Second—That the abstract of the said estimate and said office on each of said ten days at 2½ o'clock P. M. Second—That the abstract of the said estimate and assessment, together with our maps, and also all the affi-davits, estimates and other documents which were used by us in making our report, have been deposited in the office of the Department of Public Works, in the City of New York, there to remain until the 15th day of June, 1885. office of the Départment of Public Works, in the City of New York, there to remain until the 15th day of June, 1885. Third—That the limits embraced by the assessment aforesaid are as follows, to wit: All those lots, pieces or parcels of land, situate, lying and being in the City of New York, which, taken together, are bounded north-erly by the centre line of the block between One Hun-dred and Fortieth and One Hundred and Forty-first streets, easterly by the vesterly side of Seventh avenue, southerly by the centre line of the block between One Hundred and Thirty-ninth and One Hundred and For-tieth streets, and westerly by the easterly side of Eighth avenue, excepting thereform all the land lying within the streets and avenues within said area. Fourth—That our report herein will be presented to the Supreme Court of the State of New York, at a Special Term thereof, to be held at the Chambers there-of, in the County Court-house, at the City Hall, in the City of New York, on the 26th day of June, 185, at the opening of the Court on that day, and that then and there, or as soon thereafter as counsel can be head there, a motion will be made that the said report be confirmed. ereon, a motion will be the onfirmed. Dated New York, May 2, 1885. GILBERT M. SPEIR, Jr., JOHN T. BOYD. JOHN O'BYRNE, Commissioners.

FINANCE DEPARTMENT.

CITY OF NEW YORK, FINANCE DEPARTMENT, COMPTROLLER'S OFFICE, May 25, 1885.

NOTICE TO PROPERTY-OWNERS.

I N PURSUANCE OF SECTION 916 OF THE "New York City Consolidation Act of 1882," the Comptroller of the City of New York hereby gives public notice to all persons, owners of property affected by the following assessment lists, viz. : Avenue B sewer, between Fourth and Fifth streets. Lexington avenue sewer, between One Hundred and Eighth and One Hundred and Ninth streets. Ninety-fifth street sewer, between Eighth and Ninth avenues.

Ninety-fifth street sewer, between Eighth and reach avenues. One Hundred and Seventh street sewer, between Third and Lexington avenues. One Hundred and Forty-sixth street sewer, between Boulevard and Tenth avenue, and in Tenth avenue, west side, between One Hundred and Forty-sixth and One Hundred and Forty-seventh streets. Frankfort street basins, northeast and southeast corners of Cliff street. One Hundred and Fourth street basin, northwest cor-ner of Fourth avenue, and for basin on northwest cor-ner of Fourth avenue, and for basin on northwest corner of One Hundred and Seventeenth street and Lexington avenue.

<text><text><text><text><text><text><text>

EDWARD V. LOEW, Comptroller.

SCOTT & MYERS, AUCTIONEERS.

CORPORATION SALE OF REAL ESTATE ON THIRD AVENUE AND SIXTY-SEV-ENTH AND SIXTY-EIGHTH STREETS.

PUBLIC NOTICE IS HEREBY GIVEN THAT the Commissioners of the Sinking Fund of the City of New York, by virtue of the powers vested in them, will offer for sale, at public auction, on Wednesday, May 27, 1835, at noon, at the Real Estate Exchange and Auc-tion Room (limited), Nos. 59 to 65 Liberty street, in the City of New York, the following real estate belonging to the Corporation of said city, situated on Block Number 59%, between Third and Lexington avenues, and Sixty-seventh and Sixty-eighth streets, in the Nineteenth Ward of said city, and shown on a map or survey drawn by Eugene E. McLean, City Surveyor, dated March 23, 1885, filed in the Comptroller's office, to wit :

March 23, 1885, filed in the Comptroller's office, to wit: Lot No. 1. On the west side of Third avenue, corner of Sixty-seventh street, 25,5 x 100. Lots Nos. 2, 3, 4, 5, 6, and 7. On the west side of Third avenue, between 'xixty-seventh and Sixty-eighth streets, each 25 x 100. Lot No. 8. On the west side of Third avenue, corner of Sixty-eighth street, 25,5 x 100. Lot No. 9. On the south side of Sixty-eighth street, in in the rear of the lots on Third avenue, 20 x 100.5. Lot No. 10. Adjoining, 25 x 100.5. Not No. 11. Adjoining, 25 x 100.5. Lot No. 12. On the north side of Sixty-seventh street, 25 x 100.5.

Lot No. 13. Adjoining, 25 x 100.5. Lot No. 13. Adjoining and in the rear of the lots on Lot No. 14. Adjoining and in the rear of the lots on Third avenue, 20 x 100.5.

TERMS AND CONDITIONS OF SALE.

The highest bidders will be required to pay ten (10) per cent. of the purchase money and the auctioneer's fee on each lot immediately after the sale ; thirty (30) per cent. upon the delivery of the deeds, within thirty days from the date of sale ; and the balance, sixty (60) per cent., of the purchase money, or any portion thereof may remain, at the option of the purchaser, on bond and mortgage, for five years, with interest at the rate of six per centum per annum, payable semi-annually, the mortgages to contain the customary thirty days' interest and ninety days tax clauses. The bond and mortgage may be paid off at any time

and ninety days tax clauses. The bond and mortgage may be paid off at any time within the term thereof on giving thirty days' notice to the Comptroller, or it may be paid by installments of not less than five hundred dollars, on any day when the in-terest is due, or on thirty days' notice. The bonds and mortgages will be prepared by the Counsel to the Cor-poration, and the sum of twelve dollars and fifty cents will be charged for drawing, acknowledging and recording each separate mortgage. If more than one lot of land is mcluded in any mortgage, the whole mortgage must be paid off before any release can be given by the corpora-tion, as a release of any part of the premises included in a mortgage to the corporation is forbidden by law. The Comptroller may, at his option, resell any lot

MAY 27, 1885.

NOTICE OF POSTPONEMENT OF SALE OF LANDS AND TENEMENTS FOR UNPAID ASSESSMENTS FOR LOCAL IMPROVEMENTS IN THE CITY OF YORK.

PURSUANT TO SECTION 928 OF THE NEW York City Consolidation Act of 1882, the Comp-roller of the City of New York hereby gives Public Notice that the sale at public auction of lands and tene-ments in said city for unpaid assessments laid and con-firmed during the year 1879 and prior thereto, for local improvements, which sale was advertised to be held at the County Court-house, in the City Hall Park, in the city of New York, on Monday, November 24, 1884, at ra o'clock noon, and which was postponed until Monday, May 25, 1885, has been and is again postponed until Wednesday, November 25, 1835, to be held on that day was the same hour and place. The property advertised for sale may be obtained at the Bureau for the Collection of Assessments and Arrears of taxes and Assessments and of Water Rents, Room 3r, Stewart Building. EDWARD V. LOEW, Construction

EDWARD V. LOEW, Comptroller.

CITY OF NEW YORK-FINANCE DEPARTMENT, COMPTROLLER'S OFFICE, May 22, 1885.

City of New York, Finance Department, Comptroller's Office, May 15, 1885.

NOTICE TO PROPERTY-OWNERS.

IN PURSUANCE OF SECTION 997 OF THE "New York City Consolidation Act of 1882," the Comptroller of the City of New York hereby gives public notice to all persons, owners of property, affected by the assessment lists for the opening of— — The Mundred and Forty-second street, between Tenth and Boulevard. The Hundred and Sity-first street, between Tenth and Eleventh avenues. — which were confirmed by the Supreme Court, May 8, 7885, and entered on the 12th day of May, 1285, in the foor the Collection of Assessments, kept in the "Bureau for the Collection of Assessments, kept in the "Bureau and an entered on the 12th day of May, 1285, in the for the Collection of Assessments and Arrears of Taxes and Assessments, and of Water Rents," that unless the amount assessed for benefit on any person or property shall be paid within sixty cays after the date of said entry of the collection of assessments and Arrears of Taxes and Assessments, interest will be collected thereon as pro-vided in section 908 of said "New York City Consolida-tion Act of 1882." — Section 998 of the said act provides that, " If any such assessment shall remain unpaid for the period of sixty days after the date of entry thereof in the said Record of such assessment, is thall be the duty of the officer autorized to collect and receive the amount of such assessment, to charge, collect and receive interest thereon, at the rate of seven per centum per annum, to autom. The Above assessments are payable to the Collector of

be calculated from the date of such entry to the date of payment." The above assessments are payable to the Collector of Assessments and Clerk of Arrears at the "Bureau for the Collection of Assessments and Arrears of Taxes and Assessments and of Water Rents," between the hours of 9 A. M. and 2 P. M., and all payments made thereon, on or before July 20, 1885, will be exempt from interest as above provided, and after that date will be subject to a charge of interest at the rate of seven per cent. per annum from the date of entry in the Record of Titles of Assessments in said Bureau to the date of nayment. payment.

EDWARD V. LOEW, Comptroller.

NOTICE OF POSTPONEMENT OF SALE OF LANDS AND TENEMENTS FOR UN-PAID TAXES AND CROTON WATER RENTS IN THE CITY OF NEW YORK.

PURSUANT TO SECTION 928 OF THE NEW York City Consolidation Act or 1882, the Comm-roller of the City of New York hereby gives public notice that the sale at public auction of lands and tene-ments in said city for unpaid taxes levied in the year 1880, and Croton water rents laid for the year 1870, and now remaining due and unpaid, which sale was adver-tised to be held at the County Court-house in the City Hall Park, in the City of New York, on Monday, De-eventor 22, 1884, at r2 o'clock noon, and was postponed until Monday, May 17, 1885, has been and is hereby again postponed until Wednesday, November 17, 1885, to be Held on that day at the same hour and place. The pamphlet containing a detailed statement of the Bureau for the Collection of Assessments and Arreats of taxes and Assessments and of Water Rents, Room 31, Stewart Building. EDWARD V. LOEW,

EDWARD V. LOEW, Comptroller.

CITY OF NEW YORK-FINANCE DEPARTMENT, COMPTROLLER'S OFFICE, May 9, 1885.

REAL ESTATE RECORDS.

THE ATTENTION OF LAWYERS, REAL Estate Owners, Monetary Institutions engaged in making loans upon real estate, and all who are interested in providing themselves with facilities for reducing the cost of examinations and searches, is invited to these Official Indices of Records, containing all recorded trans-fers of real estate in the City of New York from 1653 to 7857, prepared under the direction of the Commissioners of Records.

HUBERT O. THOMPSON, Commissioner of Public Works.

DEPARTMENT OF DOCKS.

DEPARTMENT OF DOCKS, 117 AND 119 DUANE STREET, NEW YORK CITY.

NOTICE TO MARINERS IN THE PORT OF NEW YORK, PILOTS, AND ALL OTHERS TO WHOM IT MAY CONCERN.

PLEASE TAKE NOTICE THAT THIS DEPART-ment has placed off the Battery and south of Pier, new 1, North river, two wooden floats or buoys, cubical in shape, six feet on each side, painted black, and anchored on a line bearing S. 7½° east from southwest corner of Pier, new 1, North river, the first float being anchored about 209 feet and the second about 335 feet distant therefrom.

order of the Board.

JOHN T. CUMING, etarv The Comptroller may, at his option, resell any lot which may be struck off to the highest bidder if he fail to comply with the terms of sale, and the party who may fail to comply therewith will be held liable for any deficiency that may result from any such resale.

The Comptroller is authorized and empowered to make such conditions and provisions with respect to the removal of any and all of the buildings on the premises fronting on Third avenue, and for the erection of new buildings thereon as he may consider advisable and necessary in the interest of the city.

On and after May 1st, 1885, lithographic maps of the remises may be had at the office of the Comptroller.

By order of the Commissioners of the Sinking Fund, under a resolution adopted April 17, 1885.

EDWARD V. LOEW, Comptroller.

CITY OF NEW YORK-FINANCE DEPARTMENT COMPTROLLER'S OFFICE, April 20, 1885.

EDWARD V LOEW, Comptroller

AQUEDUCT COMMISSION.

Commissioners of Appraisal of Real Estate to be taken for the New Aqueduct within the County of New York. AQUEDUCT WITHIN THE COUNTY OF NEW YORK.) The second secon

E. ELLERY ANDERSON, HENRY F. SPAULDING, ROBERT MURRAY,