

Official Journal of The City of New York

THE CITY RECORD

Printed on paper containing 40% post-consumer material

VOLUME CXXXVI NUMBER 74

FRIDAY, APRIL 17, 2009

PRICE \$4.00

TABLE OF CONTENTS
PUBLIC HEARINGS & MEETINGS
City Council1433
City Planning Commission1437
Employees' Retirement System1442
Environmental Protection1442
Landmarks Preservation Commission $\dots 1442$
Transportation1443
COURT NOTICES
Supreme Court1444
Queens County1444
See Court Notice Maps1452-1455

PROPERTY DISPOSITION
Citywide Administrative Services1445
Division of Municipal Supply Services 1445
Sale By Sealed Bid1445
Police
Auction1445
PROCUREMENT
Citywide Administrative Services1445
Division of Municipal Supply Services 1445
Vendor Lists1445
Design and Construction1445
Environmental Protection1445
Bureau of Water Supply1445
Health and Hospitals Corporation1446
Health and Mental Hygiene1446
Agency Chief Contracting Officer1446

Homeless Services.1446Office of Contracts and Procurement.1446Housing Authority.1446Human Resources Administration.1446Information Technology and.1446Telecommunications.1446Juvenile Justice.1446Office of Management and Budget.1447Vendor Lists.1447Parks and Recreation.1447Revenue and Concessions.1447School Construction Authority.1447Transportation.1447	Triborough Bridge and Tunnel Authority
	5

46	AGENCY RULES
46	Buildings1448
	Housing Preservation and Development 1449
46 46	SPECIAL MATERIALS
40 47	Citywide Administrative Services1449
47	City Planning1450
47	Comptroller1450
47	Police
47 47	Transportation
47	Changes in Personnel1450
48	LATE NOTICE
	Human Resources Administration1452
48	READERS GUIDE

THE CITY RECORD

MICHAEL R. BLOOMBERG, Mayor

MARTHA K. HIRST, Commissioner, Department of Citywide Administrative Services. ELI BLACHMAN, Editor of The City Record.

Published Monday through Friday, except legal holidays by the Department of Citywide Administrative Services of the City of New York under Authority of Section 1066 of the New York City Charter.

Subscription-\$500 a year; daily, \$4.00 a copy (\$5.00 by mail) Periodicals Postage Paid at New York, N.Y. POSTMASTER: Send address changes to THE CITY RECORD, 1 Centre Street, Room 2208, New York, N.Y. 10007 - 1602

Editorial Office 1 Centre Street, Room 2208 New York N.Y. 10007-1602 Telephone (212) 669-8252

Subscription Changes/Information 1 Centre Street, Room 2208 New York N.Y. 10007-1602 Telephone (212) 669-8252

The City of New York Home Page provides Internet access via the WORLD WIDE WEB to solicitations and awards http://www.nyc.gov/cityrecord

illustrative purposes only) dated October 27, 2008.

CLINTON PARK

PUBLIC HEARINGS AND MEETINGS

See Also: Procurement; Agency Rules

CITY COUNCIL

PUBLIC HEARING

NOTICE IS HEREBY GIVEN THAT the Council has scheduled the following public hearing on the matters indicated below:

The Subcommittee on Zoning and Franchises will hold a public hearing on the following matters in the Council Committee Room, City Hall, New York City, New York 10007, commencing at 9:30 A.M. on Monday, April 20, 2009:

PLAZA LOUNGE

QUEENS CB-1 20095082 TCQ Application pursuant to Section 20-226 of the Administrative Code of the City of New York, concerning the petition of Plaza Patisserie, Inc., d/b/a Plaza Lounge, to continue to maintain and operate an unenclosed sidewalk café at 29-20 30th Avenue.

354 CLARKSON AVENUE REZONING C 070396 ZMK **BROOKLYN CB-17**

MANHATTAN CB-4 N 080009 ZRM Application submitted by 536 W 54th LLC A, 536 W 54th LLC B and 536 W 54th Street LLC C pursuant to Section 201 of the New York City Charter for an amendment of the Zoning Resolution of the City of New York, relating to Article II, Chapter 3 (Bulk Regulations for Residential Buildings in Residence Districts) and relating to Article IX, Chapter 6 (Special Clinton District).

Matter in <u>underline</u> is new, to be added; Matter in strike out is old, to be deleted; Matter within # # is defined in Section 12-10 (DEFINITIONS)

*** indicates where unchanged text appears in the Resolution

* * *

EXCLUDED AREAS

96-80

Except as provided in this Section, the regulations set forth in this Chapter shall not apply to the following areas:

parcels within the blocks bounded by West 50th (a) Street, Tenth Avenue, West 56th Street and Eleventh Avenue known as the Clinton Community Urban Renewal Development Area, provided that in this area the provisions of Sections 96-40 (MODIFICATIONS OF GENERAL LARGE-SCALE DEVELOPMENT PROVISIONS) .96-51 (Mandatory Tree Planting Provisions) and 96-81 (C6-3X Designated District) shall apply :...

> In addition, in C6-3X Districts, the following shall be permitted #uses# below the level of any floor

to Section 12-10 (Definitions), for the purpose of making the Inclusionary Housing Program regulations of Section 23-90 (Inclusionary Housing Program), inclusive, applicable as modified within the Special District.

(b) Maximum #floor area ratio#

Within such #Inclusionary Housing designated area#, the maximum #floor area ratio# for any # zoning lot# containing a #residential use# shall not exceed the base #floor area ratio# of 6.75, except that such base #floor area ratio# may be increased to the maximum #floor area ratio# of 9.0, through the provision of #lower income housing#, pursuant to the provisions relating to #Inclusionary Housing designated areas# in Section 23-90.

CLINTON PARK

MANHATTAN CB-4 C 080010 ZSM Application submitted by 536 W 54th LLC A, 536 W 54th LLC B and 536 W 54th Street LLC C pursuant to Sections 197-c and 201 of the New York City Charter for the grant of a special permit pursuant to Section 74-743(a) of the Zoning Resolution to modify the height and setback regulations of Section 35-24 (Special Street Wall Location and Height and Setback Regulations in Certain Districts) to facilitate the construction of a mixed use development on property located at 770 Eleventh Avenue (Block 1082, Lot 1), in a C6-3X District, within the Special Clinton District (Excluded Area), in a general large-scale development.

CLINTON PARK

C 080011 ZSM

MANHATTAN CB-4 Application submitted by 536 W 54th LLC A, 536 W 54th LLC B and 536 W 54th Street LLC C pursuant to Sections 197-c and 201 of the New York City Charter for the grant of special permits pursuant to Section 74-744(b) of the Zoning Resolution to allow residential and non-residential uses to be arranged on the third floor level without regard for the regulations set forth in Section 32-42 (Location within Buildings) and Section 74-744(c) to modify the sign regulations of Section 32-67 (Special Provisions Applying along District Boundaries) to facilitate the construction of a mixed use development on property located at 770 Eleventh Avenue (Block 1082, Lot 1), in a C6-3X District, within the Special Clinton District (Excluded Area), in a general largescale development.

150 AMSTERDAM AVENUE

MANHATTAN CB-7 C 090132 ZMM Application submitted by 150 Amsterdam Avenue Holdings, LLC pursuant to Sections 197-c and 201 of the New York City Charter for an amendment of the Zoning Map, Section 8c. by establishing within an existing R8 Dist District bounded by a line 230 feet northerly of West 66th Street, Amsterdam Avenue, West 66th Street, and a line 100 feet westerly of Amsterdam Avenue, Borough of Manhattan, Community District 7, as shown on a diagram (for illustrative purposes only) dated November 17, 2008.

Application submitted by ESP Group LLC pursuant to Sections 197-c and 201 of the New York City Charter for an amendment of the Zoning Map, Section No. 17b:

- changing from an M1-1 District to an R7A District 1. property bounded by Clarkson Avenue, a line 100 feet westerly of New York Avenue, a line midway between Clarkson Avenue and Lenox Avenue, and a line 100 feet easterly of Nostrand Avenue; and
- establishing within the proposed R7A District a 2. C2-4 District bounded by Clarkson Avenue, a line 100 feet westerly of New York Avenue, a line midway between Clarkson Avenue and Lenox Avenue, and a line 100 feet easterly of Nostrand Avenue;

as shown on a diagram (for illustrative purposes only) dated November 17, 2008 and subject to the conditions of CEQR Declaration E-224.

CLINTON PARK

MANHATTAN CB-4

C 080008 ZMM

Application submitted by 536 W 54th LLC A, 536 W 54th LLC B and 536 W 54th Street LLC C pursuant to Sections 197-c and 201 of the New York City Charter for an amendment of the Zoning Map, Section No. 8c changing from an M1-5 District to a C6-3X District property bounded by West 54th Street, a line 470 feet easterly of Eleventh Avenue, West 53rd Street and Eleventh Avenue, as shown on a diagram (for

occupied by #dwelling units#:

- (1) automobile showrooms with automobile sales and preparation of automobiles for delivery;
- automobile repairs; and (2)
- New York City Police Department stables (3)for horses, with #accessory# automobile parking.

Should the floor to ceiling height of such Police Department stable, as measured from the #base plane#, exceed 23 feet, then any floor space occupied by #accessory# parking located on the floor immediately above the floor occupied by such Police Department stable and immediately below the level of any floor occupied by #dwelling units# shall be exempted from the definition of #floor area#.

* * *

96-81

C6-3X Designated District

Inclusionary Housing Program (a) Where the designated district is C6-3X within the Excluded Area, such district shall be an #Inclusionary Housing designated area# pursuant

OCEANA-BRIGHTON BY THE SEA **BROOKLYN CB 13**

M 910478E ZMK

Application submitted by Brighton Development, LLC for the modification of Restrictive Declaration D -131 and its subsequent amendments, pursuant to Section 2b of that Restrictive Declaration (1998 Declaration) which was previously approved as part of an application for a modification of Restrictive Declaration D-131 (C 910478(A) ZMK), and originally approved as part of an application for a Zoning Map Amendment (C 910478 ZMK) for a residential development on property generally bounded by Brighton Beach Avenue, Seacoast Terrace, a park and Coney Island Avenue (Block 8720, part of Lot 14), in an R7-1 District.

OCEANA-BRIGHTON BY THE SEA BROOKLYN CB 13 C 090179 ZMK

Application submitted by the Brighton Development LLC pursuant to Sections 197-c and 201 of the New York City Charter for an amendment of the Zoning Map, Section No. 28d, by establishing within an existing R7-1 District a C2-4 District bounded by a line 100 feet southerly of Brighton

Beach Avenue, a line 200 feet easterly of Coney Island Avenue, a line perpendicular to the easterly street line of Coney Island Avenue distant 340 southerly (as measured along the street line) from the point of intersection of the easterly street line of Coney Island Avenue and the southerly street line of Brighton Beach Avenue, and Coney Island Avenue, as shown on a diagram (for illustrative purposes only) dated November 17, 2008.

WATERFRONT ZONING TEXT

CITYWIDE N 090239 ZRY Application submitted by the Department of City Planning pursuant to Section 201 of the New York City Charter, for an amendment of the Zoning Resolution of the City of New York, relating to modifications of Article VI, Chapter 2 (Special Regulations Applying in the Waterfront Area), and various related Sections of the Zoning Resolution. See City Council's Link at

http://www.nyccouncil.info/html/calendar/calendar_new.cfm

NORTH FLUSHING REZONING

QUEENS CBs - 7 and 11 C 090281 ZMQ Application submitted by the Department of City Planning pursuant to Sections 197-c and 201 of the New York City Charter for an amendment of the Zoning Map, Section Nos. 7d, 11a and 11c:

- 1. eliminating from within an existing R4 District a C1-2 District bounded by:
 - a. 25th Avenue, Francis Lewis Boulevard, 26th Avenue, a line 150 feet westerly of 168th Street, a line 150 feet southwesterly of Francis Lewis Boulevard, Bayside Lane, 25th Drive, and 166th Street;
 - b. 26th Avenue, a line 150 feet northeasterly of Francis Lewis Boulevard, 27th Avenue, a line midway between Francis Lewis Boulevard and 172nd Street, 28th Avenue, and Francis Lewis Boulevard;
- 2. eliminating from within an existing R5 District a C1-2 District bounded by:
 - 1. Willets Point Boulevard,
 - 2. Parsons Boulevard,
 - 3. the westerly prolongation of the northerly street line of 25th Drive,
 - 4. a line 125 feet westerly of Parsons Boulevard, and
 - 5. a line perpendicular to Willets Point Boulevard and passing through a point on Course No. 4 distance 160 feet northerly of Course No. 3;
- 3. eliminating from within an existing R4 District a C1-3 District bounded by 24th Road, a line 100 feet northeasterly of Francis Lewis Boulevard, 169th Street, Francis Lewis Boulevard, and 166th Street;
- 4. eliminating from within an existing R4 District a C1-4 District bounded by 169th Street, a line 100 feet northeasterly of Francis Lewis Boulevard, 26th Avenue, and Francis Lewis Boulevard;
- 5. changing from an R1-2 District to an R1-2A District property bounded by 32nd Avenue, a line midway between 162nd Street and 163rd Street, a line 60 feet northerly of 35th Avenue, a line midway between 167th Street and 168th Street, Elmer E. Crocheron Avenue, 164th Street, a line 100 feet northerly of Elmer E. Crocheron Avenue, a line 100 feet northerly of Northern Boulevard, 158th Street, Northern Boulevard, 157th Street, a line 150 feet northerly of Northern Boulevard, and 156th Street;
- 6. changing from an R1-2 District to an R2 District property bounded by Riverside Drive, 159th Street, Powells Cove Boulevard, and a line midway between 158th Street and 159th Street;
- 7. changing from an R6 District to an R2 District property bounded by a line 100 feet southerly of 33rd Avenue, the southerly prolongation of a line 90 feet easterly of 143rd Street (straight line portion),

33rd Avenue, 191st Street, a line 150 feet southerly of 33rd Avenue, a line 100 feet southwesterly of Francis Lewis Boulevard, the westerly centerline prolongation of 34th Avenue, 192nd Street, a line 100 feet northerly of 35th Avenue, 190th Street, 35th Avenue, Utopia Parkway, a line perpendicular to the westerly street line of Utopia Parkway distant 100 feet northerly (as measured along the street line) from the point of intersection of the westerly street line of Utopia Parkway and the northerly street line of Elmer E. Crocheron Avenue, 172nd Street, a line perpendicular to the westerly street line of 172nd Street distant 90 feet northerly (as measured along the street line) from the point of intersection of the westerly street line of 172nd Street and the northerly street line of Elmer E. Crocheron Avenue, a line midway between 171st Street and 172nd Street, Elmer E. Crocheron Avenue, 169th Street, a line 100 feet northerly of Elmer E. Crocheron Avenue, 168th Street, Elmer E. Crocheron Avenue, a line midway between 167th Street and 168th Street, a line 100 feet northerly of 35th Avenue, a line midway between 162nd Street and 163rd Street, 32nd Avenue, 156th Street, a line 100 feet southerly of 33rd Avenue, 154th Street, 33rd Avenue, Murray Street, 34th Avenue, a line midway between 147th Place and 148th Street, 33rd Avenue, Union Street, 29th Avenue, and a line 100 feet easterly of Union Street, and excluding the area bounded by a line 150 feet northwesterly of Bayside Lane, 28th Avenue and its easterly prolongation, Bayside Lane, a line 100 feet southerly of 27th Avenue, a line midway between 167th Street and 168th Street, a line 100 feet northerly of 32nd Avenue, 168th Street, 32nd Avenue, a line midway between 166th Street and 167th Street, a line 100 feet northerly of 32nd Avenue, a line midway between 162nd Street and 163rd Street, 29th Avenue, and 161st Street;

14.

16.

19.

20.

22.

23.

- b. 26th Avenue, a line 100 feet northeasterly of 202nd Street, a line 250 feet northwesterly of 29th Avenue, 202nd Street, 29th Avenue, Utopia Parkway, 28th Avenue, and 172nd Street; and
- c. 26th Avenue, the westerly service road of the Clearview Expressway, 29th Avenue, and 206th Street;
- 10. changing from an R3-2 District to an R2A District property bounded by:
 - a. Willets Point Boulevard, 149th Street, a line 100 feet northerly of 25th Drive, 148th Street, 25th Drive and a line midway between 147th Street and 148th Street;
 - b. Bayside Avenue, Murray Lane, a line 100 feet southerly of Bayside Avenue, and 150th Street;
 - c. 34th Avenue, Murray Street, a line 150 feet northerly of 35th Avenue, 150th Place, 35th Avenue, and a line midway between 150th Street and 150th Place;
 - d. a line 150 feet northwesterly of Bayside Lane, 28th Avenue, a line 240 feet easterly of 161st Street, a line 100 feet northwesterly of Bayside Lane, and 161st Street;
 - e. Bayside Lane, a line 100 feet southerly of 27th Avenue, 166th Street, a line 100 feet northerly of 32nd Avenue, 164th Street, a line 100 feet southerly of 29th Avenue, 65th Street, a line 100 feet northerly of 29th Avenue, 163rd Street, and the easterly centerline prolongation of 28th Avenue; and

- b. 24th Road, a line 150 feet northeasterly of Francis Lewis Boulevard, 169th Street, and a line 100 feet northeasterly of Francis Lewis Boulevard;
- c. a line 150 feet northeasterly of Francis Lewis Boulevard, 26th Avenue, a line 100 feet northeasterly of Francis Lewis Boulevard, and 169th Street; and
- d. a line 100 feet southeasterly of 26th Avenue, 172nd Street, 28th Avenue, and 100 feet northeasterly of Francis Lewis Boulevard;
- 13. changing from an R4-1 District to an R2A District property bounded by 32nd Avenue, the westerly service road of the Clearview Expressway, a line 95 feet northwesterly of 34th Avenue, a line midway between 204th Street and 205th Street, a line 95 feet southeasterly of 33rd Avenue, 204th Street, a line 95 feet northwesterly of 33rd Avenue, a line midway between 204th Street and 205th Street, a line 95 feet southeasterly of 32rd Avenue, and 204th Street;
 - changing from an R5 District to an R2A District property bounded by 35th Avenue, 190th Street, a line 100 feet northerly of Elmer E. Crocheron Avenue, and Utopia Parkway;

changing from an R3-2 District to an R3-1 District property bounded by Willets Point Boulevard, a line midway between 147th Street and 148th Street, 25th Drive, 148th Street, a line 100 feet northerly of 25th Drive, 149th Street, 28th Avenue, and 147th Street;

changing from an R2 District to an R3-2 District property bounded by:

a. a line midway between 28th Avenue and 29th Avenue, 149th Street, Bayside Avenue, 148th Street, 29th Avenue, and the northerly prolongation of the easterly street line of 148th Street; and

- b. a line 100 feet northerly of 34th Avenue, a line 100 feet westerly of 153rd Street, a line 40 feet northerly of 34th Avenue, 153rd Street, 34th Avenue, and Murray Street;
- 17. changing from an R2 District to an R3X District property bounded by 26th Avenue, 203rd Street, 29th Avenue, 202nd Street, a line 250 feet northwesterly of 29th Avenue, and a line 100 feet northeasterly of 202nd Street;
- 18. changing from a R4-1 District to an R3X District property bounded by 32nd Avenue, 204th Street, a line 95 feet southeasterly of 32nd Avenue, and 201st Street;
 - changing from an R2 District to an R4 District property bounded by 25th Drive, Bayside Lane, a line 150 feet southwesterly of Francis Lewis Boulevard, a line midway between 25th Drive and 26th Avenue, Bayside Lane, and 166th Street;
 - changing from an R5 District to an R4 District property bounded by:
 - a. Willets Point Boulevard, 146th Street, 28th Avenue, and Parsons Boulevard; and
 - b. 35th Avenue, Francis Lewis Boulevard, the southerly boundary line of the Long Island Rail Road right-of-way (Northside Division), 192nd Street, 39th Avenue, 194th Street, 37th Avenue, 193rd Street, Elmer E. Crocheron Avenue, and a line 240 feet easterly of 192nd Street;
- 21. changing from an R5 District to an R4-1 District property bounded by 35th Avenue, a line 240 feet easterly of 192nd Street, Elmer E. Crocheron Avenue, 193rd Street, 37th Avenue, 194th Street,

- the southerly terminus of 143rd Street and its northwesterly and southeasterly prolongations, and Union Street;
- 8. changing from an R1-2 District to an R2A District property bounded by a line 100 feet northerly of 35th Avenue, a line midway between 167th Street and 168th Street, a line 60 northerly of 35th Avenue, and a line midway between 162nd Street and 163rd Street;
- 9. changing from an R2 District to an R2A District property bounded by:

a.

- a line midway between 28th Avenue, and 29th Avenue and its westerly prolongation, the northerly prolongation of the easterly street line of 148th Street, 29th Avenue, 148th Street, Bayside Avenue, 150th Street, a line 100 feet southerly of Bayside Avenue, Murray Lane, Bayside Avenue, a line 100 feet westerly of Murray Street, 25th Avenue, 166th Street, Bayside Lane, a line midway between 25th Drive and 26th Avenue, a line 150 feet southwesterly of Francis Lewis Boulevard, a line 150 feet westerly of 168th Street, 26th Avenue, Francis Lewis Boulevard, 170th Street, 29th Avenue, Francis Lewis Boulevard,
- f. a line 100 feet southerly of 27th Avenue, a line midway between 167th Street and 168th Street, 29th Avenue, and 167th Street;
- 11. changing from an R3X District to an R2A District property bounded by:
 - a. 29th Avenue, 202nd Street, 32nd Avenue, and 201st Street; and
 - b. 29th Avenue, the westerly service road of the Clearview Expressway, 32nd Avenue, and 204th Street;
- 12. changing from an R4 District to an R2A District property bounded by:
 - a. a line midway between 25th Drive and 26th Avenue and its easterly prolongation, 168th Street, 26th Avenue, a line 150 feet westerly of 168th Street, and a line 150 feet southwesterly of Francis Lewis Boulevard;

39th Avenue, 193rd Street, a line 100 feet southerly of 37th Avenue, 190th Street, 37th Avenue, 192nd Street, a line 100 feet northerly of 37th Avenue, a line midway between 191st Street and 192nd Street, Elmer E. Crocheron Avenue, and 192nd Street;

- changing from an R3-2 District to an R4A District property bounded by:
 - a. Willets Point Boulevard, 147th Street, 28th Avenue, 194th Street, a line midway between 28th Avenue and 29th Avenue, and 146th Street;
 - b. 25th Avenue, a line 100 feet westerly of Murray Street, Bayside Avenue, 150th Street, a line midway between 29th Avenue and Bayside Avenue, a line 100 feet easterly of 150th Street, 26th Avenue, and a line 95 feet easterly of 150th Street; and
 - c. 34th Avenue, 149th Place, a line 100 feet northerly of Northern Boulevard, 149th Street, 35th Avenue, and 146th Street;
- changing from a R5 District to an R4A District property bounded by 28th Avenue, 146th Street, a line midway between 28th Avenue and 29th Avenue, and Parsons Boulevard;

- 24. changing from an R2 District to an R4B District property bounded by:
 - a. Francis Lewis Boulevard, 29th Avenue, and 170th Street; and
 - b. a line 100 feet northerly of 32nd Avenue, 168th Street, 32nd Avenue, and a line midway between 166th Street and 167th Street:
- 25. changing from an R3-2 District to an R4B District property bounded by a line 100 feet southerly of 27th Avenue, 167th Street, 29th Avenue, a line midway between 167th Street and 168th Street, a line 100 feet northerly of 32nd Avenue, and 166th Street;
- 26. changing from an R4 District to an R4B District property bounded by 28th Avenue, Utopia Parkway, and Francis Lewis Boulevard;
- 27. changing from an R4-1 District to an R4B District property bounded by a line 95 feet northwesterly of 34th Avenue, the westerly service road of Clearview Expressway, a line 100 feet southeasterly of 34th Avenue, and 205th Street;
- 28. changing from an R2 District to an R5B District property bounded by:
 - a. a line 100 feet northerly of 35th Avenue, 192nd Street, 35th Avenue, and 190th Street; and
 - b. a line perpendicular to the westerly street line of 172nd Street distant 90 feet northerly (as measured along the street line) from the point of intersection of the westerly street line of 172nd Street and the northerly street line of Elmer E. Crocheron Avenue, 172nd Street, a line perpendicular to the westerly street line of Utopia Parkway distant 100 feet northerly (as measured along the street line) from the point of intersection of the westerly street line of Utopia Parkway and the northerly street line of Elmer E. Crocheron Avenue, Utopia Parkway, Elmer E. Crocheron Avenue, and a line midway between 171st Street and 172nd Street;
- 29. changing from an R5 District to an R5B District property bounded by:
 - 35th Avenue, 192nd Street, Elmer E. a. Crocheron Avenue, a line midway between 191st Street and 192nd Street, a line 100 feet northerly of 37th Avenue, 192nd Street, 37th Avenue, 190th Street, a line 100 feet southerly of 37th Avenue, 192nd Street, the southerly boundary line of the Long Island Rail Road right-of-way (Northside Division), the northerly prolongation of the easterly street line of 189th Street, 39th Avenue, 170th Street, Depot Road, a line midway between 168th Street and 169th Street, a line 100 feet southerly of Elmer E. Crocheron Avenue, 169th Street, Elmer E. Crocheron Avenue, Utopia Parkway, a line 100 feet northerly of Elmer E. Crocheron Avenue, and 190th Street; and
 - b. the southwesterly centerline of 34th Avenue, Francis Lewis Boulevard, 35th Avenue, and 192nd Street;
- changing from an R2 District to an R5D District property bounded by a line 100 feet northerly of Elmer E. Crocheron Avenue, 169th Street, Elmer E. Crocheron Avenue, and 168th Street;
- 31. changing from an R5 District to an R5D District property bounded by Elmer E. Crocheron Avenue, 169th Street, a line 100 feet southerly of Elmer E. Crocheron Avenue, a line midway between 168th Street and 169th Street, Depot Road, the northerly centerline prolongation of 168th Street, Station

pursuant to Section 201 of the New York City Charter, for amendment of the Zoning Resolution of the City of New York relating to the creation of an R1-2A Zoning District.

Matter in <u>underline</u> is new, to be added; Matter in strikeout is to be deleted; Matter with # # is defined in Section 12-10; * * * indicates where unchanged text appears in the Zoning Resolution

Article 1 General Provisions

Chapter 1 Title, Establishment of Controls and Interpretation of Regulations

* * *

* * *

11-12 Establishment of Districts

In order to carry out the purposes and provisions of this Resolution, the following districts are hereby established:

Residence Districts

R1-1 Single-Family Detached Residence District R1-2 Single-Family Detached Residence District R1-2A Single-Family Detached Residence District

* * *

11-335 Building per

Building permits for other construction in <u>R1-2A and</u> R2A Districts

In <u>R1-2A Districts established on or before (effective date)</u> and R2A Districts established on or after December 20, 2006, if a building permit for other construction has been lawfully issued prior to the date establishing such R2A District, such construction may be continued, notwithstanding the provisions of paragraph (a) of Section 11-332 (Extension of period to complete construction), provided that the Department of Buildings determines that all of the requisite structural framing to perform the work authorized under the permit was completed on or before the date establishing such R2A District. If the Commissioner of Buildings determines that such framing was not complete on such date, the provisions of paragraph (a) of Section 11-332 shall apply.

* * *

Article 1

Chapter 2

Construction of Language and Definitions

*

12-10 Definitions

includes:

Floor area

"Floor area" is the sum of the gross areas of the several floors of a #building# or #buildings#, measured from the exterior faces of exterior walls or from the center lines of walls separating two #buildings#. In particular, #floor area#

* * *

- (i) floor space used for #accessory# off-street parking spaces provided in any #story# after June 30, 1989:
 - within #detached# or #semi-detached single-# or #two-family residences# in <u>R1-</u> <u>2A</u>, R2A, R2X, R3, R4 or R5 Districts, except that:
 - (i) in R2A Districts, #floor area# within such #residences# shall include only floor space in excess of 300 square feet for one such space; and
 - (ii) in R3, R4A and R4-1 Districts in #lower density growth management areas#, and in all R1-2A Districts, #floor area# within such #residences# shall include only floor space in excess of 300 square feet for one such space and in excess of 500 square feet for two such spaces;

Districts, such exclusion shall be limited to 50 square feet for the first #dwelling unit#, an additional 30 square feet for the second #dwelling unit# and an additional 10 square feet for each additional #dwelling unit#. For the purposes of calculating floor space used for mechanical equipment, #building segments# on a single #zoning lot# may be considered to be separate #buildings#;

 (9) except in <u>R1-2A</u>, R2A, R2X, R3, R4 and R5 Districts, the lowest #story# (whether a #basement# or otherwise) of a #residential building#, provided that:

> such #building# contains not more than two #stories# above such #story#;

> > * * *

Article II Chapter 3 Bulk Regulations for Residential Buildings in Residence Districts

* * * 23-12 Permitted Obstructions in Open Space

R1 R2 R3 R4 R5 R6 R7 R8 R9 R10

In the districts indicated, the following shall not be considered obstructions when located in any #open space# required on a #zoning lot#, except that no portion of such #open space# which is also a required #yard# or #rear yard equivalent#, or is needed to satisfy the minimum required area or dimensions of a #court#, may contain any obstructions not permitted in such #yard#, #rear yard equivalent# or #court#:

* * *

Parking spaces, off-street, enclosed, #accessory#, not to exceed one space per dwelling unit#, when #accessory# to a #single-family#, #two-family# or three-#family residence#, provided that the total area occupied by a #building# used for such purposes does not exceed 20 percent of the total required #open space# on the #zoning lot#. However, two such spaces for a #single-family residence# may be permitted in #lower density growth management areas# and in R1-2A Districts;

23-141

(e)

Open space and floor area regulations in Rl, R2, R3, R4 or R5 Districts

* * *

R1 R2 R3 R4 R5

Except as otherwise provided in paragraph (a) of Section 23-147 (For non-profit residences for the elderly), in the districts indicated, the minimum required #open space# or #open space ratio#, the maximum #lot coverage# and the maximum #floor area ratio# for any #building# on a #zoning lot# shall be as set forth in the following tables:

(a)

R4

District Minimum Required Maximum #Floor #Open Space Ratio# Area Ratio# R1 $^{\ast}_{-}$ R2* 150.00.50R1-2A, R2A and R2X are subject to the provisions of paragraph (b). (b) Minimum Required Maximum #Floor Maximum #Open Space# #Lot Coverage# Area Ratio# (in percent) District (in percent) <u>R1-2A</u> 30 70<u>.50</u> R2A 30 70 .50 governed by #yard# requirements R2X .85 R3-1 R3-2 3565 .50R3A R3X governed by #yard# requirements .50

- 32. changing from an R6 District to an R5D District property bounded by 31st Drive, Union Street, 33rd Avenue, Leavitt Street, 32nd Avenue, and 140th Street;
- establishing within an existing R3-2 District a C1-3 District bounded by 28th Avenue, 163rd Street, a line 100 feet northerly of 29th Avenue, 161st Street, a line 100 feet northwesterly of Bayside Lane, and a line 240 feet easterly of 161st Street; and
- 34. establishing within an existing R4 District a C1-3 District bounded by 25th Avenue, a line 100 feet northeasterly of Francis Lewis Boulevard, 169th Street, a line 100 feet northeasterly of Francis Lewis Boulevard, 28th Avenue, Francis Lewis Boulevard, 26th Avenue, 168th Street, a line midway between 25th Drive and 26th Avenue and its easterly prolongation, a line 100 feet westerly of 168th Street and its northerly prolongation, and Francis Lewis Boulevard;

as shown in a diagram (for illustrative purposes only) dated January 20, 2009.

- NORTH FLUSHING REZONING CITYWIDE N
 - N 090282 ZRY

(8)

Application submitted by the Department of City Planning

* *

(o) any other floor space not specifically excluded.

However, the #floor area# of a #building# shall not include:

* * *

- (6) floor space used for #accessory# off-street parking spaces provided in any #story#:
 - up to 200 square feet per required space existing on June 30, 1989, within #residential buildings# in R3, R4 or R5 Districts, and up to 300 square feet for one required space in R2A Districts. However, for #detached# or #semidetached single-# or #two-family residences# in R3, R4A and R4-1 Districts within #lower density growth management areas#, and in all <u>R1-2A</u> <u>Districts</u>, #floor area# shall not include up to 300 square feet for one required space and up to 500 square feet for two required spaces;

* * *

floor space used for mechanical equipment, except that such exclusion shall not apply in R2A Districts, and in <u>R1-2A</u>, R2X, R3, R4, or R5

R4B	55 4	45	.90
R5	55 4	45	1.25
R5A	governed by #yard#	requirements	1.10
R5B	55 4	45	1.35
R5D	60*	40*	2.00

55

For #corner lots#, the maximum #lot coverage# shall be 80 percent and the minimum required #open space# shall be 20 percent.

In addition, the following rules shall apply:

(4)

45

R4A R4-1 governed by #yard# requirements

* * *

In R3, R4A and R4-1 Districts within #lower density growth management areas#, <u>and in all R1-2A Districts</u>, the permitted #floor area# of a #single-# or #two-family detached# or #semi-detached residence# may be increased by up to 300 square feet for one parking space and up to 500 square feet for two parking spaces provided such spaces are in a garage located, wholly or partly, in the #side lot ribbon# pursuant to Sections 23-12, paragraph (e), 23-441 or 23-442, except that in R1-2A Districts, such parking spaces need not be located in the #side lot ribbon#.

.75

.75

* * *

Road, and 167th Street and its southerly centerline;

1436

23-22

Maximum Number of Dwelling Units or Rooming Units

R1 R2 R3 R4 R5 R6 R7 R8 R9 R10

In all districts, as indicated, the maximum number of #dwelling units# or #rooming units# shall equal the maximum #residential floor area# permitted on the #zoning lot# divided by the applicable factor in the following table. In R1 through R5 Districts, no #rooming units# shall be permitted and any #dwelling unit# shall be occupied by only one #family#. Fractions equal to or greater than threequarters resulting from this calculation shall be considered to be one #dwelling unit# or #rooming unit#.

* * * FACTOR FOR DETERMINING MAXIMUM NUMBER OF DWELLING UNITS OR ROOMING UNITS

District	Factor for #Dwelling Units#	Factor for #Rooming Units#
----------	-----------------------------	----------------------------

R1-1 4,750 R1-2, R1-2A 2,850R2, R2A 1,900

23-30 LOT AREA AND LOT WIDTH REGULATIONS

23-32

Minimum Lot Area or Lot Width for Residences

* *

R1 R2 R3 R4 R5 R6 R7 R8 R9 R10

In all districts, as indicated, except as provided in Section 23-33 (Special Provisions for Existing Small Lots), no #residence# is permitted on a #zoning lot# with a total #lot area# or #lot width# less than as set forth in the following table:

REQUIRED MINIMUM LOT AREA AND LOT WIDTH

Type of #Residence#	Minimum #Lot Area# (in sq. ft.)	Minimum #Lot Width (in feet)		
#Single-family detached#	9,500	100	R1-1	
actuencan	5,700	60	R1-2 <u>R1-2A</u>	
	3,800	40	R2 R2A	
	2,850	30	R2X	
#Single-# or #two-	3,800	40	R3-1 R3-2 R4-R10	
family detached# or #zero lot line# where permitted	3,325	35	R3X	
	2,850	30	R4A* R5A	
	2,375	25	R3A* R4B	
			R4-1* R5B R5D	
Any other permitted	1,700	18	R3-R10*	
	*	* *		
23-40 YARD REGULATIONS				
23-45 Minimum Required Front Yards				

R1 R2 R3 R4 R5

(a) In the districts indicated, #front yards# shall be provided as set forth in the following table, except that for a #corner lot# in an R1-2 District, one #front yard# may have a depth of 15 feet and, for a #corner lot# in an R3 District, one #front yard# may have a depth of 10 feet.

Furthermore, if an opening to an #accessory# offstreet parking space is located within the #street wall# of a #residential building#, there shall be an open area between the opening and the #street line# which is at least 8 and 1/2 feet in width by 18 feet in depth, except this provision shall not apply in R5D Districts.

R2A R3A R3X R4-1 R4A R4B R5A R5B R5D

For the purpose of paragraphs $\left(b\right)$ and $\left(c\right)$ the area (b) between the #street line# and the front building wall of adjacent #buildings# on the same or adjoining #zoning lots# shall be considered adjacent #front yards#.

> Except as provided in paragraph (c) of this Section, in the districts indicated, if adjacent #residential buildings# on the same or on adjoining #zoning lots# fronting on the same #street# have #front yards# greater than the minimum set forth in paragraph (a) of this Section, then a #front yard# shall be provided which:

- (1)in R1-2A, R2A, R3A, R3X, R4A, R4-1 or R5A Districts is at least as deep as an adjacent #front yard#; and
- in R4B, R5B or R5D Districts is no deeper (2)than the deepest adjacent #front yard# and no shallower than the shallowest adjacent #front yard#.

However, a #front yard# need not exceed 20 feet in depth, except that in R1-2A Districts, a #front yard# need not exceed 25 feet in depth.

In determining the depth of the adjacent #front yards#, balconies, and projections from the front building wall that do not exceed 33 percent of the aggregate width of the #building#, shall be disregarded.

For new #developments# or #enlargements#, projections into the required #front yard# are permitted provided that the aggregate width of all projections at the level of any #story# does not exceed 33 percent of the aggregate width of the #building#. The depth of such projections shall not exceed three feet into the #front yard#. However, balconies shall be subject to the provisions of Sections 23-13 (Balconies) and 23-44 (Permitted Obstructions in Required Yards or Rear Yard Equivalents).

* * *

23-461

Side yards for single- or two-family residences

R1 R2 R3 R4 R5 R6 R7 R8 R9 R10

In all districts, as indicated, for #single-family detached residences# or, where permitted, for #two-family detached residences#, #side yards# shall be provided as set forth in the table in this paragraph, except that on #corner lots# in R1, R2, R3, R4 and R5 Districts, one #side yard# shall be at least 20 feet in width:

MINIMUM REQUIRED SIDE YARDS

Number Required	Required Total Width (in feet)	Required Minimur Width of any #Side Yard# (in feet)	
2	35	15	R1-1
2	20	8	R1-2 <u>R1-2A</u>
2	13	5	R2 R2A R3-1
R3-2 R4-	R10		

* * *

Height and setback in R1, R2, R3, R4 and R5 Districts

23-631

are subject to setback regulations at a maximum height above the #base plane# of:

21 feet R2A R2X R3 R4A	
------------------------	--

25 feet <u>R1-2A</u> R4 R4-1 R5A

26 feet* R3 R4A R4-1 within #lower density growth management areas#

The Subcommittee on Landmarks, Public Siting and Maritime Uses will hold a public hearing on the following matters in the Council Committee Room, City Hall, New York City, New York 10007, commencing at 11:00 A.M. on Monday, April 20, 2009:

CONSOLIDATED EDISON CO. BUILDING MANHATTAN CB - 6 20095359 HKM (N 090330 HKM) Designation (List No. 410/LP-2313) by the Landmarks Preservation Commission pursuant to Section 3020 of the New York City Charter of the landmark designation of the Consolidated Edison Building, located at 4 Irving Place a.k.a. 2-12 Irving Place, 121-147 East 14th Street, 120-140 East 15th Street (Block 870, part of Lot 24), as an historic landmark.

ONE CHASE MANHATTAN PLAZA MANHATTAN CB - 1 20095360 HKM (N 090331 HKM) Designation (List No. 410/LP-2294) by the Landmarks Preservation Commission pursuant to Section 3020 of the New York City Charter of the landmark designation of One Chase Manhattan Plaza, aka 16-48 Liberty Street, 26-40 Nassau Street, 28-44 Pine Street, 55-77 William Street (Block 44, Lot 1), as an historic landmark.

ALICE AND AGATE COURTS 20095361 HKK (N 090329 HKK) BROOKLYN CB - 3 Designation (List No. 410/LP-2309) by the Landmarks Preservation Commission pursuant to Section 3020 of the New York City Charter of the landmark designation of Alice and Agate Courts Historic District. The district boundaries are:

property bounded by a line beginning at the intersection of the northern curbline of Atlantic Avenue and a line extending southerly from the western property line of 1 Alice Court (aka 1463 Atlantic Avenue), continuing easterly along said curbline to a point formed by its intersection with a line extending southerly from the eastern property line of $2\ {\rm Agate}$ Court (aka 1491 Atlantic Avenue), northerly along said line and the eastern property lines of 2 through 18 Agate Court, westerly along the northern property line of 18 Agate Court, continuing westerly along a line extending from the northern property line of 18 Agate Court to the northern property line of 17 Agate Court, along the northern property lines of 17 Agate Court and 18 Alice Court, continuing westerly along a line extending from the northern property line of 18 Alice Court to the northern property line of 17 Alice Court, along the northern property line of 17 Alice Court, to the western property line of 17 Alice Court, southerly along said property line and the property lines of 15 through 1 Alice Court, to the point of the beginning. The boundary description is intended to encompass the wall along the northern edge of Agate Court between lot 72 and 74, as an historic district.

P.S. 160-K ANNEX

20095191 SCK

BROOKLYN CB-12 Application pursuant to Section 1732 of the New York School Construction Authority Act, concerning the proposed site selection for a new, approximately 535-Seat Primary School Facility, known as P.S. 160-K Annex, to be located at 1061-1071 52nd Street (Block 5653, Lot 55) in Community School District No. 20.

COMMUNITY HEALTH ACADEMY

20095290 SCM

MANHATTAN CB - 12 Application pursuant to Section 1732 of the New York School Construction Authority Act, concerning the proposed site selection for a new, approximately 572-Seat Intermediate/ High School Facility, known as Community Health Academy of the Heights, Manhattan, to be located at 1970 Amsterdam Avenue (Block 2116, Lot 33 in portion) in Community School District No. 6.

The Subcommittee on Planning, Dispositions and Concessions will hold a public hearing on the following matters in the Council Committee Room, City Hall, New York City, New York 10007, commencing at 1:00 P.M. on Monday, April 20, 2009:

Front Yard	District	(a) In the districts indicated, except <u>R1-2A</u> , R2A and R2X Districts, the front wall or any other portion of	LIBERTY FOUNTAIN APARTMENTS BROOKLYN CB - 5 C 090227 HAK
20 feet	R1	a #building or other structure# shall not penetrate the #sky exposure plane# set forth in the following	Application submitted by the Department of Housing Preservation and Development (HPD):
<u>20 feet*</u>	<u>R1-2A</u>	table:	1) pursuant to Article 16 of the General Municipal
15 feet	R2 R2X R3-1 R3-2	<u>R1-2A</u> R2A R2X R3 R4 R4A R4-1 R5A	Law of New York State for:
15 feet*	R2A	(b) In the districts indicated, the height and setback of a #building or other structure# shall be as set forth	a) the designation of property located at 115, 117, 119, 123, 125, 127, and 129 Fountain
10 feet*	R3A R3X R4-1 R4A R5A	herein except where modified pursuant to paragraphs (h) and (i) of this Section.	Avenue (Block 4191, Lots 14-20); 922, 924, 926, 928, 930, and 932 Liberty
10 feet**	R4 R5	For the purposes of this Section, where #base	Avenue (Block 4191, Lot 22, and Lots 26-30); an 66, 68, 70, and 72 Crystal
5 feet*	R4B R5B R5D	planes# of different elevations apply to different portions of a #building or other structure#, each	Street (Block 4191, Lots 32-35), as an Urban Development Action Area; and
* Excent as provid	ded in paragraphs (b) and (c) of	such portion of the #building# may be considered to be a separate #building#. Furthermore, for the	b) an Urban Development Action Area
this Section.	acu în paragraphis (b) ana (c) or	purposes of this Section, #building segments# may be considered to be separate #buildings# and	Project for such area; and
** If the depth of a #front yard# exceeds 10 feet or the #zoning lot# is #developed# pursuant to the optional regulations applicable in a #predominantly built-up area#, the depth of a #front yard# shall be at least 18 feet. However, on a #corner lot#, if one #front yard# has a depth of at least 18 feet, the other #front yard# shall have a depth of at least 10 feet.		abutting #semi-detached buildings# and abutting #semi-detached buildings# may be considered to be one #building#. The perimeter walls of a #building or other structure# are those portions of the outermost walls enclosing the #floor area# within a #building or other structure# at any level and height is measured from the #base plane#. Perimeter walls	2) pursuant to Section 197-c of the New York City Charter for the disposition of property located at 115, 117, 119, 123, 125, 127, and 129 Fountain Avenue (Block 4191, Lots 14-20); 924, 926, 930, and 932 Liberty Avenue (Block 4191, Lot 22, and Lots 26, 27, 29, and 30); an 66, 68, 70, and 72 Crystal Street (Block 4191, Lots 32-35), to a developer selected by HPD;

to facilitate development of a three-story building, tentatively known as Liberty/Fountain Apartments, with approximately residential 43 units.

CONEY ISLAND COMMONS

BROOKLYN CB - 13 C 090250 ZMK Application submitted by the Department of Housing Preservation & Development, pursuant to Sections 197-c and 201 of the New York City Charter for an amendment of the Zoning Map, Section Nos. 28d, changing from an R6 District to an R7-2 District property bounded by a line 460 feet southerly of Mermaid Avenue, West 29th Street, Surf Avenue, and West 30th Street, as shown on a diagram (for illustrative purposes only) dated January 5, 2009, and subject to the conditions of CEQR Declaration E-226.

CONEY ISLAND COMMONS

BROOKLYN CB - 13 C 090251 HAK Application submitted by the Department of Housing Preservation and Development (HPD):

- 1) pursuant to Article 16 of the General Municipal Law of New York State for:
 - a. the designation of property located at:

BLOCK LOT ADDRESS

7051	33	2958 West 29th Street
7051	35	2962 West 29th Street
7051	37	2964 West 29th Street
7051	38	2968 West 29th Street
7051	39	2964A West 29th Street
7051	40	2970A West 29th Street
7051	41	2972 West 29th Street
7051	42	2980 West 29th Street
7051	46	2901 Surf Avenue
7051	57	2981 West 30th Street
7051	59	2975 West 30th Street
7051	61	2973 West 30th Street
7051	63	2971 West 30th Street
7051	64	2969 West 30th Street
7051	65	2967 West 30th Street
7051	68	2957 West 30th Street
7051	138	2968A West 29th Street
7051	139	2968B West 29th Street
7051	140	2970 West 29th Street
7051	141	2974 West 29th Street
7051	142	2974 ½ West 29th Street
7051	143	2974T West 29th Street
7051	144	2974Q West 29th Street
7051	145	2974D West 29th Street
7051	165	2967A West 30th Street
7051	166	2928 West 30th Street
7051	167	2967C West 30th Street
7051	168	2967D West 30th Street
7051	169	2968E West 30th Street
7051	170	2967F West 30th Street
7051	171	2967G West 30th Street
7051	172	2967H West 30th Street
7051	239	2906 West 30th Street
7051	269	2971A West 30th Street
7051	339	2968C West 29th Street
7051	439	2908I West 29th Street

as an Urban Development Action Area; and

- an Urban Development Action Area b. Project for such area; and
- 2)pursuant to Section 197-c of the New York City Charter for the disposition of such property to a developer selected by HPD;

to facilitate a mixed use development, tentatively known as Coney Island Commons, with community center space and approximately 188 affordable residential units, to be developed under the Department of Housing Preservation and Development's Multi-Family Program. a14-20

(e)

(f)

HEARING BY THE COMMITTEE ON RULES, PRIVILEGES AND ELECTIONS

THE COMMITTEE ON RULES, PRIVILEGES AND ELECTIONS WILL HOLD A HEARING ON

New York City Landmarks Preservation Commission ("LPC") pursuant to §§ 31 and 3020 of the New York City Charter. Should Mr. Byrns receive the advice and consent of the Council, he will serve the remainder of a three-year term that expires on June 28, 2011.

Appointment

• Pre-considered M, Robert L. Cohen, M.D., candidate for appointment by the Council to the New York City Board of Correction pursuant to § 626 of the New York City Charter. If Dr. Cohen is appointed, he will be eligible to serve for the remainder of a six-year term expiring on October 12, 2011.

AND SUCH OTHER BUSINESS AS MAY BE NECESSARY

A calendar of speakers will be established in advance. Persons interested in being heard should write to the Honorable Christine C. Quinn, Speaker of the City Council, City Hall, New York, New York 10007, setting forth their name, representation and viewpoints.

> Michael M. McSweenev City Clerk, Clerk of the Council

> > a15-22

CITY PLANNING COMMISSION

PUBLIC HEARINGS

CDs 4 & 5

NOTICE IS HEREBY GIVEN THAT RESOLUTIONS Have been adopted by the City Planning Commission scheduling public hearings on the following matters to be held at Spector Hall, 22 Reade Street New York, New York, on Wednesday, April 22, 2009, commencing at 10:00 A.M.

BOROUGH OF MANHATTAN No. 1 TIMES SQUARE BID

N 090346 BDM **IN THE MATTER OF** an pplication submitted by the

Department of Small Business Services on behalf of the Times Square Business Improvement District pursuant to Section 25-405 of the Administrative Code of the City of New York, as amended, concerning the amendment of the Times Square Business Improvement District.

No. 2 BATTERY PARK CITY SITE 3 N 090306 ZRM

CD 1 IN THE MATTER OF an application submitted by the Battery Park City Authority pursuant to Section 201 of the New York City Charter, for an amendment of the Zoning Resolution of the City of New York, concerning Article VII, Chapter 4 (Special Battery Park City District) relating to paragraph (e) of Section 84-144 (Location of Curb Cuts) on the east side of Battery Place between Second Place and Third Place.

Matter Underlined is new, to be added: Matter in Strikeout is old, to be deleted; Matter within # # is defined in Section 12-10;

84-144 Location of curb cuts

Curb cuts are permitted only in the areas or locations indicated in Appendices 2.6 and 3.5. The aggregate width of all curb cuts provided for any #development# shall not exceed 20 feet, except that:

- for the #zoning lot# bounded to the north by a (a) mapped public place, to the west by North Park, to the south by Chambers Street, and to the east by Marginal Street, the aggregate width of all curb cuts shall not exceed 40 feet;
- for the #zoning lot# bounded by Warren Street to (b) the north, River Terrace to the west, North End Avenue to the east and Park Place West to the south, the aggregate width of all curb cuts shall not exceed 30 feet, comprised of two 15 foot curb cuts;
- for the #zoning lot# bounded by Murray Street to (c) the north, River Terrace to the west, North End Avenue to the east and Vesey Place to the south, the aggregate width of all curb cuts shall not exceed 40

Zoning Map, Section No.14a; by changing from an R1-2 District to an R1-2A* District property bounded by a line midway between 66th Avenue and 66th Road, 110th Street, 67th Road, 112th Street, the easterly centerline prolongation line of 67th Drive, the southwesterly service road of the Grand Central Parkway, the easterly centerline prolongation of 72nd Avenue, 72nd Avenue, a line 425 feet northeasterly of 112th Street, a line midway between 72nd Avenue and 72nd Road. 112th Street, 71st Avenue, 110th Street, 70th Road, and 108th Street, as shown on a diagram (for illustrative purposes only) dated March 2, 2009.

* Note: An R1-2A District is proposed to be created under a related application N 090282 ZRY for an amendment of the Zoning Resolution.

No. 4

SPECIAL LONG ISLAND CITY DISTRICT TEXT AMENDMENT

CD 2 N 090304 ZRQ IN THE MATTER OF an application submitted by the New York City Department of City Planning pursuant to Section 200 of the New York City Charter for an amendment of the Zoning Resolution of the City of New York, relating to Article XI, Chapter 7 to modify certain provisions concerning the Queens Plaza, Court Square, and Hunters Point subdistricts of the Special Long Island City Mixed Use District.

Matter <u>Underlined</u> is new, to be added;

Matter in **Strikeout** is old, to be deleted;

Matter within # # is defined in Section 12-10;

* * * indicate where unchanged text appears in the Zoning Resolution

Article III - Commercial District Regulations

Chapter 7 **Special Urban Design Regulations**

37-40 OFF-STREET RELOCATION OR RENOVATION OF A SUBWAY STAIR

Where a #development# or #enlargement# is constructed on a #zoning lot# of 5,000 square feet or more of #lot area# that fronts on a portion of a sidewalk containing a stairway entrance or entrances into a subway station located within the #Special Midtown District# as listed in Section 81-46, the #Special Lower Manhattan District# as listed in Section 91-43. the #Special Downtown Brooklyn District# as listed in Section 101-43, the <u>#Special Long Island City Mixed Use</u> <u>District# as described in Section 117-44</u>, the #Special Union Square District# as listed in Section 118-60 and those stations listed in the following table, the existing entrance or entrances shall be relocated from the #street# onto the #zoning lot#. The new entrance or entrances* shall be provided in accordance with the provisions of this Section.

Article XI - Special Purpose Districts

Chapter 7 Special Long Island City Mixed Use District 117-10 HUNTERS POINT SUBDISTRICT 117 - 23**Street Wall Location in Certain Designated Districts**

<u>R6B M1-4/R6A M1-4/R6B M1-4/R7A M1-4/R7X M1-5/R8A</u> In the districts indicated, the #street wall# of any #development# or #enlargement# containing #residences# shall be located no closer to nor further from the #street line# than the #street wall# of an adjacent existing #building#. However, the #street wall# of a #building# need not be located further from a #street line# than 15 feet. On #corner lots#, the #street wall# along one #street line# need not be located further from the #street line# than five feet. Existing #buildings# may be vertically enlarged by up to one #story# or 15 feet without regard to the #street wall# location provisions of this Section.

* 117-40

COURT SQUARE SUBDISTRICT

* 117-401

WEDNESDAY. APRIL 22 AT 10:00 A.M. IN THE COUNCIL CHAMBERS, CITY HALL, NEW YORK, NEW YORK 10007 ON THE FOLLOWING MATTERS:

Advice and Consent

HEARINGS

• Pre-considered M, Communication from the Mayor submitting the name of Margery H. Perlmutter for reappointment as a member of the New York City Landmarks Preservation Commission ("LPC") pursuant to §§ 31 and 3020 of the New York City Charter. Should Ms. Perlmutter receive the advice and consent of the Council, she will serve the remainder of a three-year term that expires on June 28, 2011.

• M-1353, Communication from the Mayor submitting the name of Ms. Betty Y. Chen for re-appointment as a member of the New York City Planning Commission pursuant to §§ 31 and 192 of the New York City Charter. Should Ms. Chen receive the advice and consent of the Council, she will be eligible to serve the remainder of a five-year term that expires on June 30, 2013.

• M-1354, Communication from the Mayor submitting the name of Nancy G. Chaffetz for appointment as a member of the New York City Civil Service Commission pursuant to §§ 31 and 813 of the New York City Charter. Should Ms. Chaffetz receive the advice and consent of the Council, she will be eligible to serve the remainder of a six-year term that expires on March 21, 2011.

• M-1355, Communication from the Mayor submitting the name of Stephen Byrns for re-appointment as a member of the feet, including a 25 foot wide curb cut to the #accessory# off-street parking facility;

- for the #zoning lot# south of First Place and east of (d) Battery Place, the aggregate width of all curb cuts shall not exceed 50 feet;
 - for each #zoning lot# located on the east side of Battery Place:
 - <u>(1)</u> between First Place and Third Second Place, the aggregate width of all curb cuts shall not exceed 40 feet;
 - between Second Place and Third Place, the <u>(2)</u> aggregate width of all curb cuts shall not exceed 50 feet; and
 - for the #zoning lot# south of First Place and west of Battery Place, the aggregate width of all curb cuts shall not exceed 24 feet.

BOROUGH OF QUEENS No. 3 CORD MEYER-FOREST HILLS REZONING CD 6 C 090283 ZMQ **IN THE MATTER OF** an application submitted by the Department of City Planning pursuant to Sections 197-c and

201 of the New York City charter for an amendment of the

General provisions

The regulations governing #developments#, #enlargements#, #extensions# or changes of #use# within the Court Square Subdistrict of the #Special Long Island City Mixed Use District# are contained within Sections 117-40 through 117-45, inclusive. These regulations supplement the provisions of Sections 117-01 through 117-03, inclusive, of the #Special Long Island City Mixed Use District# and supersede the underlying districts.

Mandatory pedestrian circulation and subway improvements are those elements of the Subdistrict Plan which shall be built by the developer of the #zoning lot# to which they apply.

For the purposes of the mandatory pedestrian circulation and subway improvements in the Subdistrict, the #floor area# of the #development# or #enlargement# shall be the total amount of #floor area# resulting from #developments# or #enlargements# after August 14, 1986.

For the purposes of the mandatory pedestrian circulation and subway improvements in the Subdistrict, any tract of land consisting of two or more contiguous lots of record under single ownership or control as of March 1, 1986, shall be considered a single #zoning lot#.

117-41

Court Square Subdistrict Plan

The Subdistrict Plan for the Court Square Subdistrict

specifies the location of Blocks 1, 2 and 3 and identifies the improvements to be provided in the District under the provisions of this Chapter. The elements of the Subdistrict Plan are set forth in Appendix B of this Chapter, which consists of the Subdistrict Plan Map and the Description of Improvements, and is incorporated into the provisions of this Chapter.

117-42

Special Bulk and Use Regulations in the Court Square Subdistrict

#Developments# or #enlargements# containing at least 70,000 square feet of #floor area# on #zoning lots# of at least 10,000 square feet are subject to the provisions of the underlying C5-3 District, as modified by Sections 117-40 through 117-45, inclusive.

Other #developments# or #enlargements# are subject to the #use# provisions of the underlying C5-3 District and the #bulk# provisions of an M1-4/R6B designated district pursuant to the regulations of Article XII, Chapter 3 (Special Mixed Use District), as modified by Sections 117-00 through 117-22, inclusive.

117-421

Special bulk regulations

- (a) #Developments# or #enlargements# that meet the minimum #floor area# and #zoning lot# standards of Section 117-44 and provide mandatory subway improvements as required by Section 117-44, may #develop# to a #floor area ratio# of 15.0.
 #Developments# or #enlargements# that do not meet the minimum standards of Section 117-44 shall not exceed the maximum #floor area ratio# of the designated district for the applicable #use#.
- (b) The following provisions shall not apply within the Court Square Subdistrict:

Section 33-13 (Floor Area Bonus for a Public Plaza) Section 33-14 (Floor Area Bonus for Arcades) Section 33-26 (Minimum Required Rear Yards) Section 34-223 (Floor area bonus for a public plaza) Section 34-224 (Floor area bonus for an arcade) Section 34-23 (Modification of Yard Regulations).

- (c) The height and setback regulations of the underlying C5-3 District shall apply, except that:
 - (1) No #building or other structure# shall exceed a height of 85 feet above the #base plane# within the area bounded by 23rd Street, 44th Road, a line 60 feet east of and parallel to 23rd Street, and a line 75 feet north of and parallel to 45th Road, and
 - (2)On Blocks 1 and 3, the #street wall# of a <u>#building# or other structure# shall be</u> located on the #street line# or sidewalk widening line, where applicable, and extend along the entire #street# frontage of the #zoning lot# up to at least a height of 60 feet and a maximum height of 85 feet before setback. Recesses, not to exceed three feet in depth from the #street line#, shall be permitted on the ground floor where required to provide access to the #building#. Above the level of the second #story#, up to 30 percent of the #aggregate width of #street walls# may be located beyond the #street line#, provided no such recesses are within 15 feet of an adjacent #building#.

Above a height of 85 feet, the underlying height and setback regulations shall apply. However, the underlying tower regulations shall be modified to permit portions of #buildings# that exceed a height of 85 feet to be set back at least five feet from a #wide street line#, provided no portion of such #building# that exceeds a height of 85 feet is located within 15 feet of a #side lot line#. The provisions of this paragraph (c)(2) shall

* * * 117-48 Mandatory Circulation Improvement

All #developments# or #enlargements# on #zoning lots# of at least 15,000 square feet that contain at least 50,000 square feet of #floor area# or on #zoning lots# of any size providing at least 200,000 square feet of #floor area# shall provide a minimum amount of pedestrian circulation space at the rate

provided in the following table: #Lot Area# Minimum Area of Pedestrian Circulation Space 15,000 to 40,000 eq. ft. 1 sq. ft. per 350 sq. ft. of #floor area; Above 40,000 eq. ft. 1 sq. ft. per 300 sq. ft. of #floor area;

The pedestrian circulation space provided shall be one or more of the following types: building entrance recess area, corner circulation space, sidewalk widening or subway stair relocation.

Such pedestrian circulation space shall meet the requirements set forth in Section 117-431 (Design standards for pedestrian circulation spaces). No sidewalk widenings or corner circulation spaces shall be permitted along 23rd Street within the Court Square Subdistriet.

117-431

Design standards for pedestrian circulation spaces

(a) Sidewalk widening

(2)

A sidewalk widening is a continuous, paved open area along the #front lot line# of a #zoning lot# at the same elevation as the adjoining sidewalk and directly accessible to the public at all times. A sidewalk widening shall meet the following requirements:

(1) Dimensions

A sidewalk widening shall have a width no less than 5 feet nor greater than 10 feet measured perpendicular to the #street line#, and shall be contiguous along its entire length to a sidewalk. Permitted interruptions

Only under the following conditions shall any interruptions of the continuity of a qualifying sidewalk widening be permitted.

- (i) A sidewalk widening may beoverlapped by a cornercirculation space or a buildingentrance recess area thatpermits uninterruptedpedestrian flow.
- (ii) An off-street subway entrancemay interrupt a sidewalkwidening, provided such anentrance is located at a #side lot line# or is located at theintersection of two #streetline#.
- (iii) A sidewalk widening may beoverlapped by the queuing space of a relocated subway entrance, provided that the queuing space for the entrance leaves a 5 footuninterrupted width of sidewalk widening along the entirelength of the queuing space.
- (iv) A sidewalk widening may beinterrupted by a driveway thatis located at a #side lot line#. The area occupied by the driveway, up to the width of thesidewalk widening, may becounted towards meeting the pedestrian circulation spacerequirement, provided that there shall be no change of-

Special design treatment

(5)

When one end of the sidewalk widening abuts an existing #building# on the #zoning lot# or an existing #building# on the #side lot line# of the adjacent #zoning lot#, design treatment of the termination of the sidewalk widening is required to smooth pedestrian flow. The portion of the sidewalk widening subject to design treatment, hereinafter called the transition area, shall not extend more than 10 feet along the sidewalk widening from its termination.

The transition area shall be landscaped and the paved portion shall have a curved or diagonal edge effecting a gradual reduction of its width over the length of the transition area to no width at the point of the sidewalk widening termination. The unpaved portion of such landscaped treatment shall not exceed 50 percent of the transition area and shall be considered a permitted obstruction.

Corner circulation space

(b)

A corner circulation space is a small open space on the #zoning lot# of a #development# or #enlargement#, adjoining the intersection of two #streets#, at the same elevation as the adjoining sidewalk or sidewalk widening and directly accessible to the public at all times. A corner circulation space shall meet the following requirements:

(1) Dimensions

A corner circulation space shall have a minimum area of 200 square feet, a minimum depth of 15 feet measured along a line bisecting the angle of intersecting #street lines#, and shall extend along both #street lines# for at least 15 feet but not more than 40 feet from the intersection of the two #street lines#.

(2) Obstructions

A corner circulation space shall be clear of all obstructions, including, without limitation, door swings, building columns, #street# trees, planters, vehicle storage, parking or trash storage. No gratings except for drainage are permitted.

(3) Building entrances

Entrances to ground level #uses# are permitted from a corner circulation space. An entrance to a building lobby is permitted from a corner circulation space, provided that the entrance is at no point within 20 feet of the intersection of the two #street lines# which bound the corner circulation space.

(4) Permitted overlap

A corner circulation space may overlap with a sidewalk widening.

Building entrance recess area

(e)

A building entrance recess area is a space which adjoins and is open to a sidewalk or sidewalk widening for its entire length and provides unobstructed access to the building's lobby entrance . A building entrance recess area shall meet the following requirements.

(1) Dimensions

A building entrance recess area shall have a minimum length of 15 feet and a maximum length of 40 feet measured parallel to the #street line#. It shall have a maximum depth of 15 feet measured from the #street line#, and if it adjoins a sidewalk widening shall have a minimum depth of 10 feet measured from the #street line#.

not apply to #enlargements# on #zoning lots# existing on (the effective date of amendment), where such #zoning lot# includes an existing #building# to remain with at least 300,000 square feet of #floor area#.

* * *

<u>117-423</u> Sidewalk widening

For any #development# or #enlargement# on Block 3 with a building wall facing 45th Road, a sidewalk widening with a minimum depth of five feet and a maximum depth of ten feet shall be provided on 45th Road between 23rd Street and Jackson Avenue. Such sidewalk widening shall be a continuous, paved open area along the #front lot line# of the #zoning lot# at the same elevation as the adjoining sidewalk and directly accessible to the public at all times. Such sidewalk widening shall be unobstructed from its lowest level to the sky except for temporary elements of weather protection, such as awnings or canopies, provided that the total area (measured on the plan) of such elements does not exceed 20 percent of the sidewalk widening area, and that such elements and any attachments thereto are at least 8 feet above #curb level#, and that any post or other support for such element or any attachment to the support has a maximum horizontal dimension of 6 inches. No #street# trees, vehicle storage, parking or trash storage is permitted on such sidewalk widening.

sidewalk widening.

Permitted obstructions

A sidewalk widening shall be unobstructed from its lowest level to the sky except for temporary elements of weather protection, such as awnings or canopics, provided that the total area (measured on the plan) of such elements does not exceed 20 percent of the sidewalk widening area, and that such elements and any attachments thereto are at least 8 feet above the #curb level#, and that any post or other support for such element or any attachment to the support has a maximum horizontal dimension of 6 inches.

(4)

(3)

Specific prohibitions

No #street# trees are permitted on a sidewalk widening. No vehicle storage, parking or trash storage is permitted on a sidewalk widening. Gratings may not occupy more than 50 percent of the sidewalk widening area nor be wider than one half the width of the sidewalk widening. Obstructions

(2)

A building entrance recess area shall either be completely open to the sky or completely under an overhanging portion of the "building" with a minimum clear height of 15 feet. It shall be free of obstructions except for building columns, between any two of which there shall be a clear space of at least 15 feet measured parallel to the "street line". Between a building column and a wall of the "building" there shall be a clear path at least 5 feet in width.

(3)

Permitted overlap

A building entrance recess area may overlap with a sidewalk widening or a corner circulation space.

117-44 Mandatory Subway Improvements

<u>#Developments# or #enlargements# containing at least</u> 70,000 square fect of total #floor area# on #zoning lots# of at

least 10,000 square feet shall provide mandatory subway improvements as described in Appendix B of this Chapter

<u>(a)</u> #Zoning lots# with at least 5,000 square feet of #lot area#

> #Developments# or #enlargements# on #zoning lots# with 5,000 square feet or more of #lot area#, which front on a sidewalk containing a sidewalk entrance(s) into a subway, shall relocate the stairway or entrance(s) to the subway onto the #zoning lot# in accordance with the provisions of Section 37-40 (Off-Street Relocation or Renovation of a Subway Stair), with the exception that, in addition to the waivers provided by Section 37-44, the additional standards for location, design and hours of public accessibility contained in Section 37-41 may be waived upon a finding by the Metropolitan Transportation Authority that they are undesirable or unnecessary to ensure a good overall design.

<u>(b)</u> #Zoning lots# with at least 10,000 square feet of #lot area#

> #Developments# or #enlargements# on Blocks 1, 2 or 3, identified in Appendix B (Court Square Subdistrict Plan Map and Description of Improvements) of this Chapter, containing at least 70,000 square feet of #floor area# on #zoning lots# of at least 10,000 square feet of #lot area# shall provide mandatory subway improvements as described in paragraph (a) for Block 1, paragraph (b) for Block 2 and paragraph (c)(1) for Block 3 in Appendix B.

In addition, on <code>#_Block #-</code> 3, any <code>#development#</code> or #enlargement# containing at least 300,000 square feet of total #floor area# or any #development# or #enlargement# on a #zoning lot# of at least 30,000 square feet of #lot area# shall provide all the mandatory subway improvements for the #-block #, as described in paragraphs (c)(1) and (c)(2) for (# Block #-3).

117-441

Standards and procedures for mandatory subway improvements

(b)

Procedure (1)

Pre-application

(6)

Where a #development# or #enlargement# is located on a #zoning lot# which fronts on a sidewalk containing a sidewalk entrance or entrances into a subway and such #zoning lot# contains 5,000 square feet or more of #lot area#, h #development# or #enlargement# shall relocate the stairway entrance or entrances to the subway onto the #zoning lot# in accordance with the provisions of Section 37 03 (Off Street Relocation or Renovation of a Subway Stair), with the on that, in addition to the waiv provided by Section 37 034 (Waiver of requirements), the additional standards contained in Section 37-031 (Standards for location, design and hours of public accessibility) may be waived upon a finding by the Metropolitan Transportation Authority that they are undesirable or unnecessary to ensure a good overall design.

117-50 QUEENS PLAZA SUBDISTRICT 117-531 **Street wall location**

For any #development# or #enlargement# on a (g) #zoning lot# located on Jackson Avenue between 42nd Road and Queens Plaza South, the #street wall# fronting on Jackson Avenue may be set back en five feet from the #street line# only upon

- A subway improvement, to consist of a connection (1)between the G and 7 lines and maintenance of glass partitions in the control area of the E/F Ely Avenue mezzanine and near the control area of the G mezzanine which are to be installed by the developer of #Block-#-2. The developer shall notify the Chairperson of the City Planning Commission upon both application for and issuance of a first building permit for the #development# on this #block#.
- #Block #2 <u>(b)</u>
- (1)A subway improvement, to consist of a connection between the E/F and G lines, preparation of preliminary plans for a G/7 connection and installation of glass partitions in the control area of the E/F Ely Avenue mezzanine and near the control area of the G mezzanine upon receipt of a written request by the Chairperson of the City Planning Commission, which shall occur only after the issuance of a first building permit for the #development# on -#-Block#-1.
- #Block #-3 <u>(c)</u>
 - (1) A subway improvement, to consist of construction of a building entrance within the #lot line# at the northwestern e of the #block#, a direct link to the 7 platform and construction of a new mezzanine area; and/or The first #development# to meet the criteria for a subway improvement shall construct new entrances at the intersection of 44th Drive and 23rd Street for the Number 7 45th Road/Courthouse Square station, in consultation with the Metropolitan Transportation Authority and the Department of City Planning.
 - (2)way improvement , to consist of a substantial physical improvement to the G platform and mezzanine areas, including reconfiguration of control areas as necessary and acoustical upgrading. For subsequent #developments#, a subway improvement to the north end of the Number 7 45th Road/Courthouse Square station shall be required. Such improvement shall be determined in consultation with the Metropolitan Transportation Authority and the Department of City Planning.

CITYWIDE No. 5

PRIVATELY OWNED PUBLIC PLAZAS FOLLOW-UP TEXT AMENDMENT

CITYWIDE N 090317 ZRY IN THE MATTER OF an application submitted by the Department of City Planning pursuant to Section 201 of the New York City Charter for an amendment of the Zoning Resolution of the City of New York relating to Article III, Chapter 7 (Special Urban Design Regulations concerning provisions related to privately owned public plazas.

Matter in <u>underline</u> is new, to be added; Matter in strikeout is old, to be deleted; Matter within # # is defined in Section 12-10; * indicates where unchanged text appears in the Zoning Resolution

ARTICLE III COMMERCIAL DISTRICT REGULATIONS **Chapter 7 Special Urban Design Regulations** 37-60

PUBLICLY ACCESSIBLE OPEN AREAS EXISTING PRIOR TO OCTOBER 17, 2007

37-62

* * *

Changes to Existing Publicly Accessible Open Areas

between two #public plazas#, or between a #public plaza# and a #building# wall or #arcade#. of the #develop

Any non-bonused open area located adjacent to a #public plaza#, other than an open area bounding a #street line# used for pedestrian access, must either:

- be separated from the #public plaza# by a buffer, (a) such as a wall, decorative fence, or opaque plantings at least six feet in height; or
- (b) meet all requirements for minor portions of #public plazas# related to size, configuration, orientation, as specified in Section 37-716.

37-713

Locational restrictions

No #public plaza#, or po ortion thereof, shall be located within 175 feet of an existing #publiely accessible open area# or #public park#. The distance of 175 feet shall be measured along the #street# on which the existing amenity fronts No #public plaza#, or portion thereof, shall be located within 175 feet of an existing #publicly accessible open area# or #public park# as measured along the #street line# on which the existing amenity fronts if the #public plaza# is to be located on the same side of the #street#, or as measured along the directly opposite #street line# if the #public plaza# is to be located on the other side of the #street#. Such distance shall include the width of any #street# that intersects the #street# on which the amenity fronts.

However, such location restriction may be waived if the #public plaza# is located directly across the #street# from the existing #publicly accessible open area# or #public park# and if the Chairperson of the City Planning Commission finds that the location of the #public plaza# at such location would create or contribute to a pedestrian circulation network connecting the two or more open areas.

37-72

Access and Circulation

37-721

Sidewalk frontage

To facilitate acco to a #public plaza#, the area within 15 feet of a #street line# or sidewalk widening, along at least 50 percent of each aggregate #street# frontage of the major and minor portions, shall be free of obstructions to public a to the #public plaza# from the adjacent sidewalk or sidewalk widening, except for those obstructions listed in this Section. For #corner public plazas#, the area within 15 feet of the intersection of any two or more #streets# on which the #public plaza# fronts shall be at the same elevation as the adjoining public sidewalk and shall be free of obstructions. except for those listed in this Section. Only areas with at least five feet of clear, unobstructed area when measured parallel to the street line shall be considered to be free of obstructions. For the remaining 50 percent of the frontage and within 15 feet of the #street line#, no walls or other obstructions, except for permitted obstructions listed in this Section and fixed and moveable seating and tables, shall be higher than two feet above the #curb level# of the #street line# in front of the #public plaza#.

The following shall be considered permitted obstructions within the sidewalk frontage:

- Light stanchions;
- Public space signage:
- Railings for steps
- Trash receptacles;

Trees planted flush to grade.

To facilitate pedestrian access to a #public plaza#, the following rules shall apply to the area of the #public plaza# located within 15 feet of a #street line# or sidewalk widening line:

- At least 50 percent of such area shall be free of <u>(a)</u> obstructions and comply with the following provisions:
 - <u>(1)</u> At least 50 percent of the #public plaza# rontage along each #street ineŧ

certification of the Chairperson of the City Planning Commission to the Department of Buildings that the Jackson Avenue sidewalk adjacent to the #zoning lot# will be landscaped in accordance with a plan acceptable to the Department of Transportation and the Chairperson. Such plan shall include five planting beds that shall contain a mixture of deciduous and evergreen shrubs, ground covers and flowers. Such planting beds shall be installed and maintained by the owner of the #development# or #enlargement#. The #street wall# of any subsequent #development# or #enlargement# shall be located no closer to nor further from the #street line# than the #street wall# of an adjacent existing #building#.

Appendix B **Court Square Subdistrict Plan Map and Description of** Improvements

Description of Improvements

This Appendix describes the mandatory lot improvements that are designated on the District Plan Map in Appendix B for the Court Square Subdistrict. This Descriptions refers-to the text for requirements and standards for the following improvements.

<u>(a)</u> #Block #1

*

37-625 **Design changes**

Design changes to existing #plazas#, #residential plazas# or #urban plazas# may be made only upon certification by the Chairperson of the City Planning Commission that such changes would result in a #plaza#, #residential plaza# or #urban plaza# that is in greater accordance with the standards set forth in Section 37-70 (PUBLIC PLAZAS), inclusive. The provisions of Section 37-78 (Compliance), other than paragraph (e) (Special regulations for an urban plaza in the Special Lower Manhattan District), shall be made applicable to such #plaza#, #residential plaza# or #urban plaza#.

37-70 PUBLIC PLAZAS 37-71 **Basic Design Criteria** 37-712

Area dimensions

A #public plaza# shall contain an area of not less than 2,000 square feet. In no case shall spaces between existing #buildings# remaining on the #zoning lot# qualify as #public plazas#. In addition, in order to preserve the provisions relating to the boundaries, proportions and obstructions of #public plazas#, on any one #zoning lot#, an open area which does not qualify for bonus #floor area# may not be located

sidewalk widening line shall be free of obstructions; and

<u>(2)</u>

<u>(b)</u>

Such unobstructed access area shall extend to a depth of 15 feet measured perpendicular to the #street line#. The width of such access area need not be contiguous provided that no portion of such area shall have a width of less than five feet measured parallel to the #street line#, and at least one portion of such area shall have a width of at least eight feet measured parallel to the #street line#.

In the remaining 50 percent of such area, only those obstructions listed in Section 37-726 (Permitted Obstructions) shall be allowed, provided such obstructions are not higher than two feet above the level of the public sidewalk fronting the #public plaza#, except for light stanchions, public space signage, railings for steps, trash receptacles, trees and fixed or moveable seating and tables. Furthermore, planting walls or trellises, water features and artwork may exceed a height of two feet when located within three feet of a wall bounding the #public plaza#.

For #corner public plazas#, the requirements of this Section

shall apply separately to each #street# frontage, and the area within 15 feet of the intersection of any two or more #streets# on which the #public plaza# fronts shall be at the same elevation as the adjoining public sidewalk and shall be free of obstructions.

37-724

Subway entrances

Where an entry to a subway station exists in the sidewalk area of a #street# on which a #public plaza# fronts and such entry is not replaced within the #public plaza# itself, the #public plaza# shall be #developed# at the same elevation as the adjacent sidewalk for a distance of at least 15 feet in all directions from the entry superstructure. Such #public plaza# area around a subway entry shall be free of all obstructions and may count towards the required clear area requirements as specified in Section 37-721 (Sidewalk frontage).

* * *

37-726

Permitted obstructions

(d) Prohibition of garage entrances, driveways, parking spaces, loading berths, exhaust vents, mechanical equipment and building trash storage facilities

* * *

No exhaust vents or mechanical equipment are permitted on any <code>#public plaza#</code> or on the any building wall of the #development# fronting upon the <code>#public plaza#</code>, <code>except that unless such</code> exhaust vents on the building wall that are more than 15 feet above the level of the adjacent #public plaza# shall be permitted. All exhaust vents and mechanical equipment located adjacent to a #public plaza# shall be separated from it by a barrier sufficient to substantially, visually and audibly, conceal their presence and operation. Air intake vents or shafts shall be permitted within a #public plaza# provided that such vents are concealed from public view by planting or other design features and that such vents do not impair visibility within the *#public plaza#* area.

* *

37-728

Standards of accessibility for persons with disabilities All #public plazas# shall conform with applicable laws pertaining to access for persons with disabilities regardless of whether the #building# associated with the #public plaza# is existing or is a new. #development#.

37-73

Kiosks and Open Air Cafes

Kiosks and open air cafes may be placed within a #publicly accessible open area# upon certification, pursuant to this Section. Such features shall be treated as permitted obstructions. Only #uses# permitted by the applicable district regulations may occupy #publicly accessible open areas# or front on #publicly accessible open areas#.

(a) Kiosks

Where a kiosk is provided, it shall be a one-story temporary or permanent structure that is substantially open and transparent as approved by the Department of Buildings in conformance with the Building Code. Kiosks, including roofed areas, shall not occupy an area in excess of 100 square feet per kiosk. One kiosk is permitted for every 5,000 square feet of #publicly accessible open area#, exclusive of areas occupied by other approved kiosks or open air cafes. Kiosk placement shall not impede or be located within any pedestrian circulation path. Any area occupied by a kiosk shall be excluded from the calculation of #floor area#. Kiosks may be occupied only by #uses# permitted by the applicable district regulations such as news, book or magazine stands, food or drink service, flower stands, information booths, or other activities that promote the public use and enjoyment of the #publicly accessible open area#. Any kitchen equipment shall be stored entirely within the kiosk.

Kiosks must be in operation and provide service a minimum of 225 days per year. However, kiosks may operate for fewer days <u>in accordance with</u> conditions set forth in paragraph (c) of this Section if they are completely removed from the *#publiely* accessible open area *#* when not in operation and if the area previously occupied by the kiosk is returned to public use and such area is in compliance with the *#publie plaza#* design standards.

FRIDAY, APRIL 17, 2009

that provides service for such cafe must be included in the calculation of the maximum aggregate area of the open air cafe. Open air cafes shall be located along the edge of the $\bar{\#} publicly$ accessible open area#, except for open air cafes located within #publicly accessible open areas# greater than 30,000 square feet in area. Open air cafes may not occupy more than one third of any #street# frontage in a major portion of the #publicly accessible open area# and may not contain any required circulation paths. An open air cafe must be accessible from all sides where there is a boundary with the remainder of the #publicly accessible open area#, except where there are planters or walls approved pursuant to a prior certification for an open air café. Subject to the foregoing exception, Ffences, planters, walls, fabric dividers or other barriers that separate open air cafe areas from the *#public plaza# <u>#publicly</u>* accessible open area# or sidewalk are prohibited. Open air cafes shall be located at the same elevation as the adjoining #public plaza# and sidewalk areas, except for platforms that shall not exceed six inches in height. All furnishings of an open air cafe, including tables, chairs, bussing stations, and heating lamps, shall be completely removed from the #publicly accessible open area# when the open air cafe is not in active use, except that tables and chairs may remain in the #publicly accessible open area# if they are unsecured and may be used by the public without restriction. No kitchen equipment shall be installed within an open air cafe; kitchen equipment, however, may be contained in a kiosk adjoining an open air cafe. An open air cafe qualifying as a permitted obstruction shall be excluded from the definition of #floor area#.

The exterior corners of the border of the space to be occupied by an open air cafe shall be marked on the ground by a line painted with white latex traffic or zone marking paint. The line shall be one inch wide and three inches in length on each side of the cafe border from the point where the borders intersect at an angled corner. In addition, a line one inch wide and three inches long shall be marked on the ground at intervals of no more than five feet starting from the end point of the line marking the cafe corners.

Open air cafes must be in operation and provide service a minimum of 225 days per year.

Open air cafes shall be located at the same elevation as an adjoining #public plaza# and sidewalk area, except for platforms that shall not exceed six inches in height.

(c) Certification

Kiosks and open air cafes that comply with the provisions of this Section may be placed within the area of a #publicly accessible open area# upon certification by the Chairperson of the City Planning Commission to the Commissioner of Buildings, that:

- (1) such #use# promotes public use and enjoyment of the #publicly accessible open area#;
- (2) such #use# complements desirable #uses# in the surrounding area;
- (4)(3) the owners of such #use# or the building owner will maintain such #use# in accordance with the provisions of Section 27 77 (Maintenance) shall be responsible for the maintenance of such kiosk or open air café, which shall be located within areas designated on building plans as available for occupancy by such #uses# and no encroachment by a kiosk or open air café outside an area so designated shall be permitted;
- (5)(4) such #use# does not adversely impact visual and physical access to and throughout the #publicly accessible open area#;

Process

(d)

An application for certification shall be filed with the Chairperson of the City Planning Commission, and the Chairperson shall furnish a copy of the application for such certification to the affected Community Board at the earliest possible stage. The Chairperson will give due consideration to the Community Board's opinion as to the appropriateness of such a facility in the area and shall respond to such application for certification within 60 days of the application's receipt.

The Chairperson shall file any such certification with the City Council. The Council, within 20 days of such filing, may resolve by majority vote to review such certification. If the Council so resolves, within 50 days of the filing of the Chairperson's certification, the Council shall hold a public hearing and may approve or disapprove such certification. If, within the time periods provided for in this Section, the Council fails to act on the Chairperson's certification, the Council shall be deemed to have approved such certification.

Such certification shall be effective for a period of three years.

All applications for the placement of kiosks or open air cafes within a #publicly accessible open area filed with the Chairperson of the City Planning Commission shall include a detailed site plan or plans indicating compliance with the provisions of this Section, including the layout and number of tables, chairs, restaurant equipment and heating lamps, as well as the storage location for periods when the kiosk or open air cafe is closed. Where a kiosk or open air cafe is to be located within an existing #publicly accessible open area# each kiosk or open air cafe application must be accompanied by a compliance report in accordance with the requirements of Section 37-78, paragraph (b)(c). except that date of inspection shall be within 15 days of the date that the application is filed. Where design changes to #publicly accessible open areas# are necessary in order to accommodate such kiosk or open air café, or to comply with paragraph (c)(6) of this Section, a certification pursuant to Section 37-625 (Design Changes) shall be required.

All such plans for kiosks or open air cafes, once certified, shall be filed and duly recorded in the Borough Office of the City Register of the City of New York, indexed against the property in the form of a legal instrument providing notice of the certification for the kiosk or open air cafe, pursuant to this Section. The form and contents of the legal instrument shall be satisfactory to the Chairperson, and the filing and recording of such instrument shall be a precondition for the placement of the kiosk or open air cafe within the #publicly accessible open area#.

* * * 37-741 Seating

The following standards shall be met for all required seating:

- (3) At least 50 percent of the linear feet of fixed seating shall have backs at least 14 inches high <u>and a</u> <u>maximum seat depth of 20 inches</u>. Walls located adjacent to a seating surface shall not count as seat backs. All seat backs must either be contoured in form for comfort or shall be reclined from vertical between 10 to 15 degrees.
- (4) Moveable seating or chairs, excluding seating for open air cafes, may be credited as 24 inches of linear seating per chair. Moveable seating provided as a required amenity shall be provided in the amount of one chair per 200 square feet of #public plaza# area. One table shall be provided for every four such moveable chairs.

All moveable seats must have backs <u>and a</u> <u>maximum seat depth of 20 inches</u>. Moveable chairs shall not be chained, fixed, or otherwise secured while the #public plaza# is open to the public; moveable chairs, however, may be removed during the nighttime hours of 9:00 pm to 7:00 am.

Notwithstanding the provisions of Section 32-41 (Enclosure Within Buildings), outdoor eating services or #uses# occupying kiosks may serve customers in a #publicly accessible open area# through open windows.

(b)

Open air cafes

Where an open air cafe is provided, it shall be a permanently unenclosed restaurant or eating or drinking place, permitted by applicable district regulations, which may have waiter or table service, and shall be open to the sky except that it may have umbrellas, temporary fabric roofs with no vertical supports in conformance with the Building Code, and removable heating lamps. Open air cafes shall occupy an aggregate area not more than 20 percent of the total area of the #publicly accessible open area#. #Publicly accessible open areas# less than 10 feet in width that are located between separate sections of the same open air cafe or between sections of an open air cafe and a kiosk (3)(5) such #use#, <u>when located within a #public</u> <u>plaza#</u>, is provided in accordance with <u>all</u> the requirements set forth in this Section;

- (6) for kiosks and open air cafes located within an existing #publicly accessible open area# such #use#, is proposed as part of a general improvement of the #publicly accessible open area# where necessary, including as much landscaping and public seating as is feasible, in accordance with the standards for #public plazas#;
- (7) a #sign# shall be provided in public view within the cafe area indicating the days and hours of operation of such café; and
- (8) for kiosks that are in operation less than 225 days per year, an off-season plan has been submitted to the Chairperson showing that such kiosks will be completely removed from the #publicly accessible open area# when not in operation, that the area previously occupied by the kiosk is returned to public use and such area is in compliance with the applicable #publicly accessible open area# design standards.

37-742

Planting and trees

The provisions of this Section are intended to facilitate a combination of landscaping elements in order to provide comfort, shade and textural variety.

At least 20 percent of the area of a #public plaza# shall be comprised of planting beds with a minimum dimension of two feet, exclusive of any bounding walls.

All #public plazas# shall provide a minimum of four trees. For a #public plaza# greater than 6,000 square feet in area, an additional four caliper inches in additional trees or multistemmed equivalents must be provided for each additional 1,000 square feet of #public plaza# area, rounded to the nearest 1,000 square feet.

All #public plazas# shall also provide one of the following additional planting types: additional trees, planters, planting beds, or accessible lawns. Trees provided to satisfy this requirement shall be provided at the rate of one tree for every 2,000 square feet of #public plaza# area. Planters, planting beds, and accessible lawns provided to satisfy this requirement shall be provided at the rate of 150 square feet for every 1,000 square feet of #public plaza# area. Plantings contained in hanging containers shall not satisfy this planting requirement.

For all #public plazas#, at least 50 percent of the required

#public plaza# trees shall be planted flush-to-grade or planted at grade within planting beds with no raised curbs or railings. Trees planted flush-to-grade shall be surrounded by a porous surface (such as grating or open-joint paving) that allows water to penetrate into the soil for a minimum radius of two feet, six inches. Such porous surface shall be of sufficient strength and density to accommodate pedestrian circulation, including all requirements related to accessibility for the disabled, and shall be of a design that allows for tree growth. Installed fixtures such as lighting stanchions, electrical outlets or conduits shall not be located within the required porous area of any tree planted flush-to-grade.

Where trees are planted within a #public plaza#, they shall measure at least four inches in caliper at the time of planting, unless alternative, multi-stemmed equivalents are specified in the approved planting plans. Each tree shall be planted in at least 200 cubic feet of soil with a depth of soil of at least 3 feet, 6 inches.

When pPlanting beds are provided, they shall have a soil depth of at least eighteen inches for grass or other ground cover, three feet for shrubs and 3 feet, 6 inches for trees. No planters or planting beds shall have bounding walls that exceed 18 inches in height above any adjacent walking surfaces. Any planting bed containing required trees shall have a continuous area of at least 75 square feet for each tree exclusive of bounding walls. Furthermore, each tree located within a planting bed shall be surrounded by a continuous permeable surface measuring at least five feet square. Any lawns or turf grass planting beds shall not exceed six inches above any adjacent walking surfaces.

* * *

37-747

Public space signage

Entry and information plaques shall be provided, as described in Section 37-751 (Public space signage systems).

37-75 Signs

37-751

Public space signage systems

The following public space signage systems shall be required for all #public plazas#:

Entry plaque (a) *

> The entry plaque shall be mounted on a wall or a permanent free-standing post within five feet of the sidewalk with its center five feet above the elevation of the nearest walkable pavement. The maximum height of such free-standing post shall be six feet, with a maximum width and depth of 16 inches. It shall be in a position that clearly identifies the entry into the #public plaza#, and placed so that the entire entry plaque is obvious and directly visible, without any obstruction, along every line of sight from all paths of pedestrian access to the #public plaza#.

(b) Information plaque

> An information plaque, constructed from the same permanent materials as the entry plaque or combined with one or more of the required entry plaques shall be provided. Information plaques shall be located within five feet of a sidewalk and shall have all required lettering located above a height of three feet. The information plaque shall ist of:

> An information plaque, constructed from the same permanent materials as the entry plaque or combined with one or more of the required entry plaques shall be provided. Information plaques shall be mounted on a wall or a permanent freestanding post within five feet of the sidewalk and shall have all required lettering located three feet above the elevation of the nearest walkable pavement. The maximum height of such freestanding post shall be six feet, with a maximum width and depth of 16 inches. The information plaque shall consist of:

* 37-753

*

(f)

Accessory signs

A #public plaza# shall be treated as a #street# for the s of the applicable #sign# regulations. #Signs#, ex for the plaque required by Section 37 751, are permitted only ssory# to #uses# permitted within the #public plaze as #nr

awnings within the #public plaza# shall contain only the building or establishment name and must not exceed a height of one foot.

A #public plaza# shall be treated as a #street# for the purposes of the applicable #sign# regulations. #Signs#, except for the plaque required by Section 37-751, are permitted only as #accessory# to #uses# permitted within the #public plaza# and #uses# adjoining the #public plaza#, and are otherwise regulated by the applicable district regulations set forth in Section 32-60 (SIGN REGULATIONS), except as provided below:

- <u>(a)</u> each establishment fronting on the #public plaza# shall be permitted to have not more than one #sign# affixed to the building wall fronting on the #public plaza#;
- all #signs# shall be non-#illuminated#; <u>(b)</u>
- <u>(c)</u> all #signs# shall contain only the building or establishment name and address;
- <u>(d)</u> all #signs accessory# to retail #uses# affixed to building walls may not exceed four square feet in
- <u>(e)</u> all #accessory signs# located within the #public plaza#, including structures to which the signs are affixed, shall not be higher than three feet above the level of the adjoining public access area. Such #signs# shall not exceed an area of two square feet. In addition, no portion of such sign facing the #street# shall exceed a width of 16 inches, except for corner #public plazas#, this limitation shall apply on only one #street# frontage. If such #sign# is associated with a #building# used for office uses, such #sign# shall contain only the names of principal building tenants and shall also contain the public space symbol as described in Section 37-751 and the words "Open to Public" in lettering at least two inches in height; and
- <u>(f)</u> all #signs# located on permitted canopies or awnings within the #public plaza# shall contain only the building or establishment name and shall not exceed a height of one foot.

37-76

Mandatory Allocation of Frontages for Permitted Uses At least 50 percent of the total frontage of <u>all new</u> building walls of the #development# fronting on an #public plaza#, or fronting on an #arcade# adjoining a #public plaza#, exclusive of such frontage occupied by building lobbies and frontage used for subway access, shall be allocated for occupancy \underline{at} the ground floor level by retail or service establishments permitted by the applicable district regulations but not including uses in Use Groups 6B, 6E, 7C, 8C, 9B, 10B, 11 and 12D, or banks, automobile showrooms or plumbing, heating or ventilating equipment showrooms. In addition, libraries, museums and art galleries shall be permitted. All such #uses# shall:

- be directly accessible from the major portion of the (1)#public plaza#, an adjoining #arcade#, or a #street# frontage shared by the retail-establishment and the #public plaza#;
- Such retail spaces shall have a minimum depth of <u>(2)</u> 15 feet, measured perpendicular to the wall adjoining the #public plaza#; and
- <u>(3)</u> occupy such frontage for the life of the increased #floor area# of the bonused #development#.

The remaining frontage may be occupied by other #uses#, lobby entrances or vertical circulation elements, in accordance with the district regulations.

Principal entrances to #buildings# A public entrance to the principal use of the #building# associated with the #public plaza# shall be located within 10 feet of the major portion of the #public plaza#. Frontage on the #public plaza# that is occupied by a building entrance or lobby shall not exceed 60 feet or 40 percent of the total aggregate frontage of the #development's# new building walls on the major and minor portions of the #public plaza#, whichever is less, but in no case shall building entrances or lobbies occupy less than 20 case shall building entrances or lobbies occupy less than 20 feet of frontage on the #public plaza#.

The building frontage All new building walls fronting on the major and minor portions of the #public plaza# shall be treated with clear, untinted transparent material for 50 percent of its surface area below 14 feet above the #public plaza# level, or the ceiling level of the ground floor of the #building#, whichever is lower. Any non-transparent area fronting on the major or minor portion of a #public plaza# shall be treated with a decorative element or material or shall be planted to a minimum height of 15 feet above the #public plaza#.

seating exclusive of any seating for open air cafes and the litter free maintenance of the #public plaza# including the replacement of such t moveable furniture during the life of the #development#.

In the event of a failure in the required performance, the Chairperson of the City Planning Commission shall notify the building owner in writing of such failure and shall stipulate the period of time in which the building owner has to correct the failure. If the failure is not corrected in the stipulated time, the Chairperson may declare the building owner in default in the required performance and the City may enforce the obligation by whatever means may be appropriate to the situation, including letting contracts for doing any required planting, installation or maintenance and paying all labor, material and other costs connected with such work from the bond or City securities that the building owner is required to provide.

In the event that the City enforces the aforementioned obligation as provided for in this paragraph, (c), the building owner shall, within 90 days of such enforcement, provide the City with an additional bond or City securities in an am less than that which was expended to cure the default.

The value of the bond or City securities if tendered prior to January 1, 1998, shall be at a rate of \$750 per required tree, \$100 per moveable chair and \$200 per 1,000 square feet of #urban plaza# for litter removal, as set forth in this Second

Effective January 1, 1989, and at five year intervals thereafter, the City Planning Commission shall establish new rates for the mandatory tree planting, moveable seating and litter free maintenance of the #public plaza#.

37-78

Compliance Building permits (a)

> No foundation permit shall be issued by the Department of Buildings for any #development# <u>or</u> <u>#enlargement#</u> that includes a #public plaza#, <u>nor</u> shall any permit be issued by the Department of Buildings for any change to a #plaza#, #residential plaza# or #urban plaza# without certification by the Chairperson of the City Planning Commission of compliance with the provisions of Section 37-70 or Section 37-625, as applicable.

An application for such certification shall be filed with the Chairperson showing the plan of the #zoning lot#; a site plan indicating the area and dimensions of the proposed #public plaza# and the location of the proposed #development# or #enlargement# and all existing #buildings# temporarily or permanently occupying the #zoning lot#; computations of proposed #floor area#, including bonus #floor area#; and a detailed plan or plans prepared by a registered landscape architect, including but not limited to a furnishing plan, a planting plan, a signage plan, a lighting/ photometric plan and sections and elevations, as necessary to demonstrate compliance with the provisions of Section 37-70 <u>or Section 37-625</u>, as applicable.

All plans for #public plazas# <u>or other #publicly</u> All plans for #public plazas# <u>or other #publicly</u> <u>accessible open areas# that are the subject of a</u> <u>certification pursuant to Section 37-625</u> shall be filed and duly recorded in the Borough Office of the City Register of the City of New York, indexed against the property in the form of a legal instrument, in a form satisfactory to the Chairperson, providing notice of the certification of the #public plaza#, pursuant to this Section. Such filing and recording of such instrument shall be a precondition to certification. The recording information shall be included on the certificate of occupancy for any #building#, or portion thereof, on the #zoning lot# issued after the recording date. No temporary or final certificate of occupancy shall be issued for any bonus #floor area# generated by a issued for any bonus #floor area# generated by a has been substantially completed in accordance with the approved plans, as verified by the Department of City Planning and certified to the Department of Buildings.

Notwithstanding any of the provisions of Section 11-33 (Building Permits for Minor or Major Development or Other Construction Issued Before Effective Date of Amendment), any #residential plaza# or #urban plaza# for which a certification was granted pursuant to Article II, Chapter 3, or Article III, Chapter 7, between June 4, 2005 and June 4, 2007, and any #urban plaza# for which a certification was granted prior to (effective date of <u>amendment</u>) may be #developed# in accordance with the regulations in effect on the date of such certification.

and #uses# adjoining the #public plaza#, and are otherwise regulated by the applicable district regulations set forth in Section 32 60 (SIGN REGULATIONS).

#Signs a sory# to the #building# or tenants of retail fronting on the #public plaza# are permitted within the #public plaza# area. provided that:

- no more than three such #signs# are provided (a) within the #public plaza#, but in no event shall ore than one of these #signs# be freestanding, as described in paragraph (e) of this Section;
- (b) all such #signs# shall be non illuminated;
- such #signs# shall contain only the building or (e) establishment name and address;
- any #signs# affixed to the building walls may not (d) exceed two feet square in size;
- (e) any freestanding #signs# shall not exceed two feet in horizontal dimension and, if associated with a #building# used for office uses, may contain the names of principal building tenants in addition to the content permitted, as described in this Section, and shall also contain the public space symbol as described in Section 37-751 and the words "Open to Public" in lettering at least two inches in height; and
 - any #sign# located on permitted canopies or

37-77 Maintenance

(a)

(b)

(e)

The building owner shall be responsible for the maintenance of the #public plaza# including, but not limited to, the location of permitted obstructions pursuant to Section 37-726, litter control, management of pigeons and rodents, maintenance of required lighting levels, and the care and replacement of furnishings and vegetation within the #zoning lot# and in the #street# sidewalk area adjacent to the #zoning lot#.

Kiosks and open air cafes #developed# in accordance with the provisions of Section 37 73 shall be located within areas designated on building plans as available for occupancy by such #uses# and no encroachment by a kiosk or open air cafe an area so designated shall be permitted.

Performance bond

Prior to obtaining any certificate of occupancy from the Department of Buildings, the building owner shall post with the Comptroller of the City of New York, a performance bond, City securities or fixed income securities, at the Comptroller's discretion, to ensure the mandatory tree planting, moveable

Periodic compliance reporting

No later than June 30 of the year, beginning in the third calendar year following the calendar year in which certification was made and at three year intervals thereafter, the Director of the Department of City Planning and the affected Community Board shall be provided with a report regarding compliance of the *#public plaza#* <u>#publicly</u> accessible open area# with the regulations of Section 37-70 or Section 37-625, as applicable, as of a date of inspection which shall be no earlier than May 15 of the year in which the report is filed. Such report shall be provided by a registered architect, landscape architect or professional engineer, in a format acceptable to the Director and shall include, without limitation:

(1)

(b)

a copy of the original #public plaza# <u>or</u> <u>design change</u> certification letter, and if applicable, any approval letter pertaining to any other authorization or certification pursuant to this Chapter;

- a statement that the **#public plaza**: (2)<u>#publicly accessible open area</u> has been inspected by such registered architect, landscape architect or professional engineer and that the "public plaza" such open area is in full compliance with the regulations under which the "public plaza# it was approved as well as the approved plans pertaining to such #publie a# <u>open area</u> and, if applicable, the requirements of any other authorization or certification pursuant to this Chapter, or non-compliance with such regulations and plans;
- (3)an inventory list of amenities required under the regulations under which the #public plaza# #publicly accessible open area# was approved and the approved plans pertaining to such #public plaza# open area and, if applicable, the requirements of any other authorization or certification pursuant to Section 37-70, together with an identification of any amenity on such inventory list for which inspection did not show compliance, including whether such amenities are in working order, and a description of the non-compliance;
- (4)photographs documenting the condition of the **#public plaza# <u>#publicly accessible</u>** <u>open area#</u> at the time of inspection, sufficient to indicate the presence or absence, either full or partial, of the amenities on the inventory list of amenities.

The report submitted to the Director of the Department of City Planning shall be accompanied by documentation demonstrating that such report has also been provided to the affected Community Board.

Compliance reporting pursuant to this paragraph, (b), shall be a condition of all certifications granted pursuant to Section 37-70.

 (\mathbf{c}) Compliance reports at time of application

> In a<u>A</u>ny application for a new certification or authorization for involving an existing #public plaza#, #publicly accessible open area# where #public plaza<u>#</u> was the subject of a previously granted certification or authorization granted pursuant to Section 37-70, the applicant shall provide include a compliance report in the format required under paragraph (b) of this Section, based upon an inspection of the *#public plaza# #publicly* accessible open area# by a registered architect, landscape architect or professional engineer conducted no more than 45 days prior to the filing of such application.

> The following conditions may constitute grounds to disapprove the application for certification or authorization:

- (1)such report shows non-compliance with the regulations under which the #public plaza# #publicly accessible open area# was approved, conditions or restrictions of a previously granted certification or authorization, or with the approved plans pertaining to such *#public plaza#* #publicly accessible open area#; or
- the **#public plaza# <u>#publicly accessible</u>** <u>open area</u> has been the subject of one or (2)more enforcement proceedings for which there have been final adjudications of a violation with respect to any of the foregoing. In the case of a certification, the Chairperson, or in

the case of an authorization, the Commission, may, in lieu of disapproval, accept a compliance plan for the *#public plaza# #publicly accessible open area#*, which plan shall set forth the means by which future compliance will be ensured.

(d) Failure to comply

Failure to comply with a condition or restriction in an authorization or certification granted pursuant to Section 37-70 or with approved plans related thereto, or failure to submit a required compliance <u>report</u> shall constitute a violation of this Resolution and may constitute the basis for denial or revocation

of a building permit or certificate of occupancy, or for a revocation or such authorization or certification, and for all other applicable remedies.

ENVIRONMENTAL PROTECTION

NOTICE

NOTICE IS HEREBY GIVEN that, pursuant to Title 5, Chapter 3, Subchapter 3 of the Administrative Code of the City of New York, a public hearing will be held at, 22 Reade Street, Borough of Manhattan on Wednesday, April 22, 2009, at 10:00 A.M. on the following:

REAL PROPERTY PUBLIC HEARING in the matter of the acquisition by the City of New York of fee simple (Fee) and conservation easement (CE) interests, and by the Watershed Agricultural Council (WAC) of conservation easement interests using funds provided by the City of New York on the following real estate in the Counties of Delaware, Dutchess, Greene, Putnam, Schoharie, Sullivan and Ulster for the purposes of preserving and preventing the contamination or pollution of the water supply of the City of New York:

NYC ID	County	<u>Municipality</u>	<u>Type</u>	Tax Lot ID	<u>Acres (+/-)</u>
5488	Delaware	Andes	CE	2821-1	130.00
5754		Delhi	Fee	p/o 17112	63.53
2888		Franklin	CE	1673-11.1	216.24
7164		Hamden	Fee	2321-2.2	100.70
7055		Middletown	Fee	2841-82.2 & 82.3	49.10
3149		Roxbury	Fee	911-69	73.20
3655		Roxbury	Fee	1131-40.11	8.79
5307		Roxbury	Fee	712-10	27.75
5987		Roxbury	Fee	p/o 1801-17.1	90.40
6118		Roxbury	WAC	1581-1	263.00
3161	Dutchess	East Fishkill	Fee	6555-00-437358-0000	12.70
5127		East Fishkill	Fee	6655-02-829870-0000	2.92
3965	Greene	Ashland	Fee	59.00-1-17.1	62.77
7131		Ashland	Fee	76.00-2-36 & 93.00-2-26	70.08
5766		Halcott	CE	125.00-1-10 & 142.00-1-2	208.53
5228		Hunter	Fee	164.00-1-1	6.50
7410		Hunter	Fee	163.00-3-8.1	24.20
1628		Jewett	CE	146.00-4-1	180.97
7031		Prattsville	Fee	91.00-1-13	5.24
3003	Putnam	Kent	Fee	331-13	1.01
3354		Kent	Fee	42.8-1-1	3.73
4353		Kent	Fee	22.17-1-4	3.18
7001		Kent	Fee	312-67	4.10
5421	Schoharie	Conesville	Fee	1944-2	7.60
1525	Sullivan	Fallsburg	Fee	61-5.2	37.21
1525		Neversink	Fee	451-15.8, 15.9. 15.10	31.39
6039		Neversink	WAC	p/o 331-35	36.00
6119		Neversink	WAC	111-16 & 17	231.19
3782	Ulster	Denning	CE	p/o 421-2	87.00
30		Olive	Fee	45.3-1-11.220	9.08
429		Olive	Fee	36.3-2-5 & 28	24.82
2005		Woodstock	Fee	142-3.120	33.83
7213		Woodstock	Fee	151-1-45	19.30

A copy of the Mayor's Preliminary Certificates of Adoption and maps of the real estate to be acquired are available for public inspection upon request. Please call (845) 340-7810.

BUREAU OF ENGINEERING DESIGN AND CONSTRUCTION	BU:
PUBLIC HEARINGS	_

NOTICE IS HEREBY GIVEN that a Public Hearing will be held at the Department of Environmental Protection Offices at 59-17 Junction Boulevard, 17th Floor Conference Room, Flushing, New York, on April 30, 2009 commencing at 10:00 A.M. on the following:

IN THE MATTER OF a proposed contract between the Department of Environmental Protection and URS Corporation-New York, 650 From Road, Suite 475, Paramus, New Jersey 07652 for PEDS-09: Professional Engineering Design Services & Technical Engineering Support Services. The Contract term shall be 36 months from the date of the written notice to proceed. The Contract amount shall be \$11,170,851.00 - Location: Borough of Queens PIN# 82609WP01154.

A copy of the Contract may be inspected at the Department of Environmental Protection, 59-17 Junction Boulevard, Flushing, New York, 11373, on the 17th Floor Bid Room, on business days from April 17, 2009 to April 30, 2009 between the hours of 9:30 A.M. - 12:00 P.M. and from 1:00 P.M. - 4:00 P.M.

Note: Individuals requesting Sign Language Interpreters should contact Ms. Debra Butlien, Office of the ACCO, 59-17 Junction Boulevard, 17th Floor, Flushing, New York 11373, (718) 595-3423, no later than FIVE(5) BUSINESS DAYS PRIOR TO THE PUBLIC HEARING.

NOTICE IS HEREBY GIVEN THAT a Public Hearing will

Offices at 59-17 Junction Boulevard, 17th Floor Conference Room, Flushing, New York, on April 30, 2009 commencing at

be held at the Department of Environmental Protection

IN THE MATTER OF a proposed contract between the

Department of Environmental Protection and Milone and

MacBroom, Inc., 99 Realty Drive, Cheshire, CT 06410 for

CAT-346: Environmental Assessment and Management

Services. The Contract term shall be 3 years with an option

to renew for 2 years from the date of the written notice to

Location: NYC Watershed Region - PIN# 82608WS00005.

A copy of the Contract may be inspected at the Department of

Environmental Protection, 59-17 Junction Boulevard, Flushing, New York, 11373, on the 17th Floor Bid Room, on business days from April 17, 2009 to April 30, 2009 between

the hours of 9:30 A.M. - 12:00 P.M. and from 1:00 P.M. - 4:00 P.M.

Note: Individuals requesting Sign Language Interpreters should contact Ms. Debra Butlien, Office of the ACCO,

59-17 Junction Boulevard, 17th Floor, Flushing, New York

proceed. The Contract amount shall be \$2,400,000.00 -

BUREAU OF WATER SUPPLY

10:00 A.M. on the following:

PUBLIC HEARINGS

BUREAU OF WASTEWATER TREATMENT	
PUBLIC HEARINGS	

NOTICE IS HEREBY GIVEN that a Public Hearing will be held at the Department of Environmental Protection Offices at 59-17 Junction Boulevard, 17th Floor Conference Room, Flushing, New York, on April 30, 2009 commencing at 10:00 A.M. on the following

IN THE MATTER OF a proposed contract between the Department of Environmental Protection and Eaton Corporation, 1000 Cherrington Parkway, Moon Township, Pennsylvania 15108 for 1218-GEN: Rental of Two, 2.0 Mega Watt Generators, Red Hook W.P.C.P. The Contract term shall be 730 consecutive calendar days with an option to renew for one year from the date of the written notice to proceed. The Contract amount shall be \$964,320.00 Location: Borough of Brooklyn - PIN# 826091218GEN.

A copy of the Contract may be inspected at the Department of Environmental Protection, 59-17 Junction Boulevard, Flushing, New York, 11373, on the 17th Floor Bid Room, on business days from April 17, 2009 to April 30, 2009 between the hours of 9:30 A.M. - 12:00 P.M. and from 1:00 P.M. - 4:00 P.M.

Pursuant to Section 2-11(c)(3) of the Procurement Policy Board Rules, if DEP does not receive, by April 23, 2009, from any individual a written request to speak at this hearing, then DEP need not conduct this hearing. Written notice should be sent to Ms. Debra Butlien, NYCDEP, 59-17 Junction Blvd., 17th Floor, Flushing, NY 11373 or via email to dbutlien@dep.nyc.gov.

*

CD 7

BOROUGH OF QUEENS No. 6 GRACE ASPHALT PLANT C 090366 PCQ

IN THE MATTER OF an application submitted by the Department of Transportation and the Department of Citywide Administrative Services, pursuant to Section 197-c of the New York City Charter, for the site selection and acquisition of property located at 130-31 Northern Boulevard (Block 1791, Lots 52, 68 and 72), for use as an asphalt plant.

YVETTE V. GRUEL, Calendar Officer City Planning Commission 22 Reade Street, Room 2E New York, New York 10007 Telephone (212) 720-3370

a9-22

EMPLOYEES' RETIREMENT SYSTEM

MEETING

Please be advised that the next Regular Meeting of the Board of Trustees of the New York City Employees' Retirement System has been scheduled for Thursday, April 23, 2009 at 9:30 A.M. to be held at the New York City Employees' Retirement System, 335 Adams Street, 22nd Floor Boardroom, Brooklyn, NY 11201-3751.

Note: Individuals requesting Sign Language Interpreters should contact Ms. Debra Butlien, Office of the ACCO, 59-17 Junction Boulevard, 17th Floor, Flushing, New York 11373, (718) 595-3423, no later than FIVE(5) BUSINESS DAYS PRIOR TO THE PUBLIC HEARING.

🖝 a17

a17

LANDMARKS PRESERVATION COMMISSION

PUBLIC HEARINGS

NOTICE IS HEREBY GIVEN that pursuant to the provisions of Title 25, chapter 3 of the Administrative Code of the City of New York (Sections 25-307, 25-308, 25,309, 25-313, 25-318, 25-320) (formerly Chapter 8-A, Sections 207-6.0, 207-7.0, 207-12.0, 207-17.0, and 207-19.0), on Tuesday, April 21, 2009 at 9:30 A.M. in the morning of that day, a public hearing will be held in the Conference Room at 1 Centre Street. 9th Floor. Borough of Manhattan with respect to the following properties and then followed by a public meeting. Any person requiring reasonable accommodation in order to participate in the hearing or attend the meeting should call or write the Landmarks Commission no later than five (5) business days before the hearing or meeting.

CERTIFICATE OF APPROPRIATENESS BOROUGH OF QUEENS 09-7269- Block 133, lot 60-

a16-22

11373, (718) 595-3423, no later than FIVE(5) BUSINESS DAYS PRIOR TO THE PUBLIC HEARING. 🖝 a17 39-87 48th Street - Sunnyside Gardens Historic District A brick rowhouse with Colonial Revival style details designed by Clarence Stein, Henry Wright and Frederick Ackerman and built in 1927. Application is to install a fence.

CERTIFICATE OF APPROPRIATENESS

BOROUGH OF QUEENS 08-8128- Block 182, lot 79-39-02 44th Street - Sunnyside Gardens Historic District A brick rowhouse with Colonial Revival style details designed by Clarence Stein, Henry Wright and Frederick Ackerman and built in 1927. Application is to install a curb cut and parking pad.

CERTIFICATE OF APPROPRIATENESS

BOROUGH OF BROOKLYN 09-6415- Block 154, lot 17-372 Fulton Street - Gage & Tollner Restaurant, Interior Landmark - Individual Landmark A late-Italianate style townhouse with restaurant, built circa

1870. Application is to modify interior features.

CERTIFICATE OF APPROPRIATENESS

BOROUGH OF BROOKLYN 09-7473- Block 1977, lot 22-474 Waverly Place - Clinton Hill Historic District A neo-Grec style rowhouse designed by Robert Dixon and built in 1888. Application is to construct a rooftop addition. Zoned R68.

CERTIFICATE OF APPROPRIATENESS

BOROUGH OF BROOKLYN 09-6846- Block 230, lot 15-112 Hicks Street - Brooklyn Heights Historic District An eclectic style rowhouse built between 1880-1899. Application is to construct a rear yard addition. Zoned R6, LH-1.

ADVISORY REPORT

BOROUGH OF MANHATTAN 09-7352- Block 7777, lot 77-Canal Street and Broadway - SoHo-Cast Iron Historic District and Tribeca East Historic District A commercial thoroughfare first laid out as a canal in 1805 and filled in as a road bed circa 1815. Application is to install flood mitigation measures.

CERTIFICATE OF APPROPRIATENESS

BOROUGH OF MANHATTAN 09-4742- Block 591, lot 48-82 Christopher Street - Greenwich Village Historic District An apartment building built in 1892. Application is to legalize the installation of a bracket sign installed without Landmarks Preservation Commission permits and to install a second bracket sign.

CERTIFICATE OF APPROPRIATENESS

BOROUGH OF MANHATTAN 08-5152- Block 612, lot 7504-15 Charles Street - Greenwich Village Historic District An apartment house built in 1961. Application is to legalize the installation of a storefront in non-compliance with CofA 06-7239.

CERTIFICATE OF APPROPRIATENESS

BOROUGH OF MANHATTAN 09-5670 - Block 611, lot 8-247 West 4th Street - Greenwich Village Historic District A Federal style rowhouse built in 1828. Application is to excavate the rear yard, to construct a rear yard addition, and modify an existing rooftop addition. Zoned R6.

CERTIFICATE OF APPROPRIATENESS

BOROUGH OF MANHATTAN 09-7103 - Block 633, lot 37-145 Perry Street - Greenwich Village Historic District A two-story building used as a freight loading station since 1938. Application is to demolish the existing building and construct three buildings and create curb cuts. Zoned C6-1.

CERTIFICATE OF APPROPRIATENESS

BOROUGH OF MANHATTAN 09-2361- Block, 7777 lot 777 - 97-99 7th Avenue South -Greenwich Village Historic District A converted garage building built in 1919. Application is to modify a fence installed without Landmarks Preservation Commission permits.

CERTIFICATE OF APPROPRIATENESS

BOROUGH OF MANHATTAN 09-7506- Block 849, lot 7505-141 Fifth Avenue - Ladies' Mile Historic District A Beaux-Arts style loft building designed by Robert Maynicke and built circa 1896-1900. Application is to install storefront infill.

CERTIFICATE OF APPROPRIATENESS

BOROUGH OF MANHATTAN 09-7580 - Block 823, Lot 4-

CERTIFICATE OF APPROPRIATENESS

BOROUGH OF MANHATTAN 09-7914 - Block 1119, lot 36-2 West 67th Street, aka 70 Central Park West- Upper West Side/Central Park West Historic District A peo-Beneissance style studio building designed by Bich &

A neo-Renaissance style studio building designed by Rich & Mathesius and built in 1919. Application is to replace windows.

CERTIFICATE OF APPROPRIATENESS

BOROUGH OF MANHATTAN 09-7345 - Block 1141, lot 15-154 West 70th Street - Upper West Side/Central Park West Historic District

A neo-Renaissance style apartment building designed by Robert Maynicke, and built in 1899-1900. Application is to modify the ground floor, replace windows, and construct elevator and mechanical bulkheads.

CERTIFICATE OF APPROPRIATENESS

BOROUGH OF MANHATTAN 08-8278 - Block 1205, lot 29-315 Central Park West - Upper West Side/Central Park West Historic District

A neo-Renaissance style apartment building designed by Schwartz and Gross and built in 1912-13. Application is to construct a barrier-free access ramp.

CERTIFICATE OF APPROPRIATENESS

BOROUGH OF MANHATTAN 09-7059 - Block 1217, lot 141 118 West 87th Street - Upper West Side Historic District A Queen Anne style rowhouse designed by John G. Prague and built in 1887-88. Application is to legalize the installation of security cameras without Landmarks Preservation Commission permits, and a light fixture installed in non-compliance with PMW 08-5565.

CERTIFICATE OF APPROPRIATENESS

BOROUGH OF MANHATTAN 09-6640 - Block 1202, lot 41-22 West 89th Street - Upper West Side/Central Park West Historic District

A Renaissance Revival style rowhouse designed by Gilbert A. Schellenger and built in 1894. Application is to construct a rear yard addition and relocate a window. Zoned R7-2.

CERTIFICATE OF APPROPRIATENESS

BOROUGH OF MANHATTAN 09-6528 - Block 1380, lot 69-4 East 66th Street – Upper East Side Historic District A neo-Italian Renaissance style apartment building designed by J.E.R. Carpenter and built in 1919-20. Application is to modify and create new window openings and install windows and balconies.

CERTIFICATE OF APPROPRIATENESS

BOROUGH OF MANHATTAN 09-0998 Block 1402, lot 1-651-657 - Park Avenue, aka 101-109 East 67th Street, 102-108 East 68th Street - Upper East Side Historic District A neo-Federal style apartment building designed by J.E.R. Carpenter and built in 1923. Application is to construct a rooftop addition. Zoned R10.

CERTIFICATE OF APPROPRIATENESS

BOROUGH OF MANHATTAN 09-5983 - Block 1404, lot 9-117-119 East 69th Street – Upper East Side Historic District A neo-Georgian style townhouse designed by Julius F. Gaynor and built in 1928-29. Application is to modify the rear facade.

CERTIFICATE OF APPROPRIATENESS

BOROUGH OF MANHATTAN 09-7773 - Block 1410, lot 69-829 Park Avenue - Upper East Side Historic District A neo-Classical style apartment building designed by Pickering & Walker and built in 1910-11. Application is to install tree-pits with metal bollards.

CERTIFICATE OF APPROPRIATENESS

BOROUGH OF MANHATTAN 09-7911 - Block 1504, lot 44-66 East 93rd Street - Carnegie Hill Historic District A Queen Anne style rowhouse designed by A.B. Ogden & Son and built in 1890-91. Application is to alter the areaway, install a barrier-free access lift, and construct a rooftop bulkhead.

CERTIFICATE OF APPROPRIATENESS

BOROUGH OF MANHATTAN 08-2731 - Block 2059, lot 156-466 West 145th Street - Hamilton Heights Historic District Extension

A Renaissance Revival style rowhouse designed by G. A. Schellenger and built in 1896. Application is to alter the areaway and install a barrier-free access chair lift.

a8-21

and the filing of an insurance policy in the minimum amount of \$250,000/\$1,000,000 for bodily injury and property damage for each occurrence in the aggregate amount of \$100,000.

#2 In the matter of a proposed revocable consent authorizing The New York and Presbyterian Hospitals, Inc. to continue to maintain and use a tunnel under and across Fort Washington Avenue, south of West 168th Street, in the Borough of Manhattan. The proposed revocable consent is for a term of ten years from July 1, 2008 to June 30, 2018 and provides, among other terms and conditions, for compensation payable to the City according to the following schedule:

For the period July 1, 2008 to June 30, 2009 - \$15,057 For the period July 1, 2009 to June 30, 2010 - \$15,496 For the period July 1, 2010 to June 30, 2011 - \$15,935 For the period July 1, 2011 to June 30, 2012 - \$16,374 For the period July 1, 2012 to June 30, 2013 - \$16,813 For the period July 1, 2013 to June 30, 2014 - \$17,252 For the period July 1, 2014 to June 30, 2015 - \$17,691 For the period July 1, 2015 to June 30, 2016 - \$18,130 For the period July 1, 2016 to June 30, 2017 - \$18,569 For the period July 1, 2017 to June 30, 2018 - \$19,008

the maintenance of a security deposit in the sum of \$19,000, and the filing of an insurance policy in the minimum amount of \$1,250,000/\$5,000,000 for bodily injury and property damage for each occurrence in the aggregate amount of \$1,000,000.

#3 In the matter of a proposed revocable consent authorizing The Trustees of Columbia University in the City of New York to continue to maintain and use three transformer vaults and a conduit, together with a manhole, under the south sidewalk of West 120th Street, east of Broadway, in the Borough of Manhattan. The proposed revocable consent is for a term of ten years from July 1, 2009 to June 30, 2019 and provides, among other terms and conditions, for compensation payable to the City according to the following schedule:

For the period July 1, 2009 to June 30, 2010 - \$20,058 For the period July 1, 2010 to June 30, 2011 - \$20,642 For the period July 1, 2011 to June 30, 2012 - \$21,226 For the period July 1, 2012 to June 30, 2013 - \$21,810 For the period July 1, 2013 to June 30, 2014 - \$22,394 For the period July 1, 2014 to June 30, 2015 - \$22,978 For the period July 1, 2015 to June 30, 2016 - \$12,562 For the period July 1, 2016 to June 30, 2017 - \$24,146 For the period July 1, 2017 to June 30, 2018 - \$24,730 For the period July 1, 2018 to June 30, 2019 - \$25,314

the maintenance of a security deposit in the sum of \$25,400, and the filing of an insurance policy in the minimum amount of 250,000/, 1,000,000 for bodily injury and property damage for each occurrence in the aggregate amount of \$100,000.

#4 In the matter of a proposed revocable consent authorizing Sprint Communications Company L.P. to continue to maintain and use conduits in West 15th Street, West 16th Street, Eighth Avenue and Ninth Avenue, and cables in the existing facilities of the Empire City Subway Company (Limited), in the Borough of Manhattan. The proposed revocable consent is for a term of ten years from July 1, 2009 to June 30, 2019 and provides, among other terms and conditions, for compensation payable to the City according to the following schedule:

For the period July 1, 2009 to June 30, 2010 - \$150,319For the period July 1, 2010 to June 30, 2011 - \$154,697For the period July 1, 2011 to June 30, 2012 - \$159,075For the period July 1, 2012 to June 30, 2013 - \$163,453For the period July 1, 2013 to June 30, 2014 - \$167,831For the period July 1, 2014 to June 30, 2015 - \$172,209For the period July 1, 2015 to June 30, 2016 - \$176,587For the period July 1, 2016 to June 30, 2017 - \$180,965For the period July 1, 2017 to June 30, 2018 - \$185,343For the period July 1, 2018 to June 30, 2019 - \$189,721

the maintenance of a security deposit in the sum of \$189,800, and the filing of an insurance policy in the minimum amount of \$250,000/\$1,000,000 for bodily injury and property damage for each occurrence in the aggregate amount of \$100,000.

#5 In the matter of a proposed revocable consent authorizing Grand Millennium Condominium to continue to maintain and use an electrical conduit under and along the west sidewalk of Broadway, south of West 67th Street, and under and along the south sidewalk of West 67th Street, west of Broadway, in the Borough of Manhattan. The proposed revocable consent is for a term of ten years from July 1, 2008 to June 30, 2018 and provides, among other terms and conditions, for compensation payable to the City according to the following schedule:

682 6th Avenue - Ladies' Mile Historic District A neo-Renaissance style store and loft building designed by Stephenson & Greene and built in 1897. Application is to install storefront infill.

CERTIFICATE OF APPROPRIATENESS BOROUGH OF MANHATTAN 08-3540 - Block 875, lot 18-34 Gramercy Park – Gramercy Park Historic District A Queen Anne style apartment house designed by George W. DaCunha and built in 1882-1883. Application is to install pigeon netting.

CERTIFICATE OF APPROPRIATENESS BOROUGH OF MANHATTAN 09-7587- Block 1121, lot 25-15 West 68th Street- Upper West Side/Central Park West Historic District

A Beaux Arts style rowhouse designed by Buchman & Fox and built in 1909 -10. Application is to modify a window opening to accommodate an at-grade entrance.

MODIFICATION OF USE AND BULK BOROUGH OF MANHATTAN 09-3804 - Block 1121, lot 25-15 West 68th Street - Upper West Side/Central Park West Historic District

A Beaux Arts style rowhouse designed by Buchman & Fox and built in 1909-10. Application is to request that the Landmarks Preservation Commission issue a report to the City Planning Commission relating to an application for a Modification of Use pursuant to Section 74-711 of the Zoning Resolution. Zoned R8B.

TRANSPORTATION

PUBLIC HEARINGS

NOTICE IS HEREBY GIVEN, pursuant to law, that the following proposed revocable consents, have been scheduled for a public hearing by the New York City Department of Transportation. The hearing will be held at 40 Worth Street, Room 814 commencing at 2:00 P.M. on Wednesday, April 29, 2009. Interested parties can obtain copies of proposed agreements or request sign-language interpreters (with at least seven days prior notice) at 40 Worth Street, 9th Floor South, New York, NY 10013, or by calling (212) 442-8040.

#1 In the matter of a proposed revocable consent authorizing Mr. and Mrs. S. Graham to continue to maintain and use a stoop and a fenced-in area on the south sidewalk of East 78th Street, west of Madison Avenue, in the Borough of Manhattan. The proposed revocable consent is for a term of ten years from July 1, 2008 to June 30, 2018 and provides, among other terms and conditions, for compensation payable to the City according to the following schedule:

From the Approval Date to June 30, 2018 - \$25/annum

the maintenance of a security deposit in the sum of \$5,000,

For the period July 1, 2008 to June 30, 2009 - \$2,761For the period July 1, 2009 to June 30, 2010 - \$2,841For the period July 1, 2010 to June 30, 2011 - \$2,921For the period July 1, 2011 to June 30, 2012 - \$3,001For the period July 1, 2012 to June 30, 2013 - \$3,081For the period July 1, 2013 to June 30, 2014 - \$3,161For the period July 1, 2014 to June 30, 2015 - \$3,241For the period July 1, 2015 to June 30, 2016 - \$3,321For the period July 1, 2016 to June 30, 2017 - \$3,401For the period July 1, 2017 to June 30, 2018 - \$3,481

the maintenance of a security deposit in the sum of 33,500, and the filing of an insurance policy in the minimum amount of 250,000/1,000,000 for bodily injury and property damage for each occurrence in the aggregate amount of 100,000.

#6 In the matter of a proposed revocable consent authorizing New York University to continue to maintain and use a conduit under and across Stuyvesant Street, north of East 9th Street, a conduit under and across Cooper Square, north of East 4th Street, and cables in the existing facilities of the Empire City Subway Company (Limited), in the Borough of Manhattan. The proposed revocable consent is for a term of ten years from July 1, 2009 to June 30, 2019 and provides, among other terms and conditions, for compensation payable to the City according to the following schedule:

For the period July 1, 2009 to June 30, 2010 - \$15,643For the period July 1, 2010 to June 30, 2011 - \$16,099For the period July 1, 2011 to June 30, 2012 - \$16,655For the period July 1, 2012 to June 30, 2013 - \$17,011For the period July 1, 2013 to June 30, 2014 - \$17,467For the period July 1, 2014 to June 30, 2015 - \$17,923For the period July 1, 2015 to June 30, 2016 - \$18,379For the period July 1, 2016 to June 30, 2017 - \$18,835For the period July 1, 2017 to June 30, 2018 - \$19,291For the period July 1, 2018 to June 30, 2019 - \$19,747

the maintenance of a security deposit in the sum of \$15,200, and the filing of an insurance policy in the minimum amount of \$250,000/\$1,000,000 for bodily injury and property damage for each occurrence in the aggregate amount of \$100,000.

#7 In the matter of a proposed modification revocable consent authorizing New York University to construct, maintain and use the additional conduits under and across Washington Place, west of Mercer Street, under and across Mercer Street, north of Washington Place, and under and across Washington Place, east of Mercer Street, in the Borough of Manhattan. The proposed modification revocable consent is for the period from the Date of Approval by the Mayor to June 30, 2009 is increased by \$10,059 per annum and thereafter annual compensation shall be based on the following schedule:

For the period July 1, 2009 to June 30, 2010 - \$35,601

the filing of an insurance policy in the minimum amount of \$250,000/\$1,000,000 for bodily injury and property damage for each occurrence in the aggregate amount of \$100,000.

a9-29

COURT NOTICES

SUPREME COURT

NOTICE

QUEENS COUNTY IA PART 8 NOTICE OF PETITION INDEX NUMBER 8655/09

In the Matter of the Application of THE CITY OF NEW YORK, relative to acquiring title in fee to certain real property where not heretofore acquired for the same purpose located along

BEACH 43rd STREET from Beach Channel Drive to Conch Basin Bulkhead; and

BEACH 44th STREET from Beach Channel Drive to Conch Road; and

BEACH 45th STREET from Beach Channel Drive to Norton Avenue; and

CONCH DRIVE

from Beach 43rd Street to Norton Basin Bulkhead; and

NORTON AVENUE from Beach 45th Street to Beach 43rd Street; and

EDGEMERE DRIVE from Beach 44th Street to Beach 43rd Street; and

HANTZ ROAD from Beach 45th Street to Beach 44th Street; and

CONCH ROAD from Beach 43rd Street to Beach 44th Street the DEPARTMENT OF TRANSPORTATION in the Borough of Queens City and State of New York.

The description of the real property to be acquired is as follows:

PART 1

Beginning at a point on the northerly line of Beach Channel Drive (75 feet wide) extended easterly, said point being 4.00 feet distant easterly from the corner formed by the intersection of the northerly line of Beach Channel Drive and the westerly line of Beach 45th Street (50 feet wide) as said streets are shown on Alteration Map No. 4929 and on Acquisition and Damage Map No. 5944, dated April 9, 2007

- No. 1 Running thence northerly along a line through the bed of Beach 45th Street, for 887.71 feet to a point;
- No. 2 Running thence westerly and deflecting to the left 90 degrees 00 minutes 00 seconds from the lastmentioned course, for 4.00 feet to a point on the westerly line of Beach 45th Street;
- No. 3 Running thence northerly along the westerly line of Beach 45th Street and deflecting to the right 90 degrees 00 minutes 00 seconds from the lastmentioned course, for 164.09 feet to a point on the westerly line of Beach 45th Street;
- No. 4 Running easterly along a line through the bed of Beach 45th Street and deflecting to the right 90 degrees 00 minutes 00 seconds from the lastmentioned course, for 5.48 feet to a point;
- No. 5 Running thence northerly along a line through the bed of Beach 45th Street and deflecting to the left 90 degrees 00 minutes 00 seconds from the lastmentioned course, for 33.20 feet to a point;
- No. 6 Running thence westerly along a line through the bed of Beach 45th Street and deflecting to the left 90 degrees 00 minutes 00 seconds from the lastmentioned course, for 5.48 feet to a point on the westerly line of Beach 45th Street;
- No. 7 Running thence northerly along the westerly line of Beach 45th Street and deflecting to the right 90 degrees 00 minutes 00 seconds from the lastmentioned course, for 79.61 feet to a point of curvature;
- No. 8 Running thence easterly through the bed of Norton Avenue and along a curve bearing to the right with a radius of 20.00 feet and a central angle of 90 degrees 00 minutes 00 seconds, an arc distance of 31.42 feet to a point of tangency in the bed of Norton Avenue;
- No. 9 Running thence easterly along a line through the bed of Norton Avenue, for 21.54 feet to a point in the bed of Beach 44th Street (60 feet wide);
- No. 10 Running thence southerly along a line through the bed of Beach 44th Street, deflecting to the right 90 degrees 00 minutes 00 seconds from the last mentioned course, for 50.00 feet to a point in the bed of Beach 44th Street;
- No. 11 Running thence westerly along a line through the bed of Norton Avenue, deflecting to the right 90 degrees 00 minutes 00 seconds from the last mentioned course, for 131.54 feet to a point of curvature;
- No. 12 Running thence southerly through the bed of Norton Avenue and along a curve bearing to the left with a radius of 54.50 feet and a central angle of 90 degrees 00 minutes 00 second, an arc distance of 85.61 feet to a point of tangency in the bed of Beach 45th Street;
- No. 13 Running thence southerly along a line through the bed of Beach 45th Street for 725.00 feet to a point on the northerly line of Hantz Road (50 feet wide) extended westerly;
- No. 14 Running thence easterly along the northerly line of Hantz Road, deflecting to the left 90 degrees 00 minutes 00 seconds from the last mentioned course, for 189.54 feet to point in the bed of Beach 44th Street;
- No. 15 Running thence southerly along a line through the bed of Beach 44th Street, deflecting to the right 90 degrees 00 minutes 00 seconds from the last mentioned course, for 50.00 feet to a point on the southerly line of Hantz Road extended easterly;
- No. 16 Running thence westerly along said southerly line of Hantz Road extended westerly, deflecting to the right 90 degrees 00 minutes 00 seconds from the last mentioned course, for 189.54 feet to a point in the bed of Beach 45th Street;

mentioned course for 392.68 feet to a point of curvature;

No. 4 Running thence easterly through the bed of Beach 44th Street and along a curve bearing to the right with a radius of 20.00 feet and a central angle of 90 degrees 06 minutes 52.5 seconds, an arc distance of 31.74 feet to a point of tangency in the bed of Conch Road;

No. 5 Running thence easterly along a line through the bed of Conch Road, for 250.09 feet to a point on the westerly line of Beach 43rd Street (50 feet wide);
No. 6 Running thence southerly along the westerly line of Beach 43rd Street deflecting to the right 90 degrees 02 minutes 42.5 seconds from the last mentioned course, for 50.00 feet to a point;

No. 7 Running thence westerly along a line through the bed of Conch Road, deflecting to the right 89 degrees 57 minutes 17.5 seconds from the last mentioned course, for 164.87 feet to a point of curvature;

No. 8 Running thence southerly through the bed of Conch Road and along a curve bearing to the left with a radius of 55.00 feet and a central angle of 90 degrees 06 minutes 52.5 seconds, an arc distance of 86.50 feet to a point of tangency in the bed of Beach 44th Street;

No. 9 Running thence southerly along a line through the bed of Beach 44th Street for 257.51 feet to a point in the bed of Beach 44th Street;

No. 10 Running thence easterly along a line through the bed of Norton Avenue, deflecting to the left 90 degrees 00 minutes 00 seconds from the last mentioned course, for 219.12 feet to point on the westerly line of Beach 43rd Street;

No. 11 Running thence southerly along the westerly line of Beach 43rd Street, deflecting to the right 90 degrees 09 minutes 35 seconds from the last mentioned course, for 50.00 feet a point;

No. 12 Running thence westerly along a line through the bed of Norton Avenue, deflecting to the right 89 degrees 50 minutes 25 seconds from the last mentioned course, for 222.99 feet to a point in the bed of Beach 44th Street;

- No. 13 Running thence southerly along a line through the bed of Beach 44th Street, deflecting to the left 90 degrees 00 minutes 00 seconds from the last mentioned course, for 382.82 feet to a point on the northerly line of Edgemere Drive (50 feet wide) extended westerly in the bed of Beach 44th Street;
- No. 14 Running thence easterly along the northerly line of Edgemere Drive, deflecting to the left 90 degrees 00 minutes 00 seconds from the last mentioned course, for 221.93 feet to the corner formed by the intersection of the northerly line of Edgemere Drive with the westerly line of Beach 43rd Street;

No. 15 Running thence southerly along the westerly line of Beach 43rd Street, deflecting to the right 90 degrees 09 minutes 35 seconds from the last mentioned course, for 50.00 feet to the corner formed by the intersection of the southerly line of Edgemere Drive with the westerly line of Beach 43rd Street;

No.16 Running thence westerly along the southerly line of Edgemere Drive extended westerly, deflecting to the right 89 degrees 50 minutes 25 seconds from the last mentioned course, for 221.79 feet to a point in the bed of Beach 44th Street;

No. 17 Running thence southerly along a line through the bed of Beach 44th Street, deflecting to the left 90 degrees 00 minutes 00 seconds from the last mentioned course, for 701.79 feet to a point on the northerly line of Beach Channel Drive;

No. 18 Running thence westerly along the northerly line of Beach Channel Drive, deflecting to the right 90 degrees 00 minutes 00 seconds from the last mentioned course, for 41.98 feet to the place and point of beginning.

PART 3

Beginning at the corner formed by the intersection of the northerly line of Beach Channel Drive (75 feet wide) with the westerly line of Beach 43rd Street (50 feet wide), as said streets are shown on Alteration Map No. 4929 and on Acquisition and Damage Map No. 5944, dated April 9, 2007.

Running thence northerly along said westerly line No. 1 of Beach 43rd Street for 2071.91 feet to the intersection of the northerly terminus of Bea 43rd Street and the southerly U.S. Pierhead and Bulkhead Line of Conch Basin as shown on Alteration Map No. 4929; No. 2 Running thence northerly along said U.S. Pierhead and Bulkhead Line, deflecting to the right 45 degrees 13 minutes 06.7 seconds from the last mentioned course, for 7.04 feet to an angle point in the U.S. Pierhead and Bulkhead Line as shown on Alteration Map No. 4929; No. 3 Running thence northeasterly along said U.S. Pierhead and Bulkhead Line, deflecting to the right 21 degrees 15 minutes 19.5 seconds from the last mentioned course, for 49.08 feet to the intersection of the easterly line of Beach 43rd Street with the southerly U.S. Pierhead and Bulkhead Line of Conch Basin as shown on Alteration Map No. 4929; No. 4 Running thence southerly along the easterly line of Beach 43rd Street, deflecting to the right 113 degrees 31 minutes 33.8 seconds from the last mentioned course, for 84.65 feet to a point of curvature; No. 5 Running thence along a curve bearing to the left with a radius of 25.00 feet and a central angle of 90 degrees 00 minutes 00 seconds, an arc distance of 39.27 feet to a point of tangency on the northerly line of Conch Drive (50 feet wide); Running thence easterly along said northerly line of No. 6 Conch Drive for 70.00 feet to the intersection of easterly terminus of Conch Drive and the westerly

in the Borough of Queens, City and State of New York.

PLEASE TAKE NOTICE that the Corporation Counsel of the City of New York intends to make application to the Supreme Court of the State of New York, Queens County, IA Part 8, for certain relief.

The application will be made at the following time and place: At 88-11 Sutphin Blvd., Jamaica, in the Borough of Queens, City and State of New York, on May 8, 2009 at 10:00 A.M., or as soon thereafter as counsel can be heard. The application is for an order:

- A. authorizing the City to file an acquisition map in the Office of the City Register;
- B. directing that upon the filing of said map, title to the property sought to be acquired shall vest in the City;
- C. providing that just compensation therefor be ascertained and determined by the Supreme Court without a jury; and
- D. providing that notices of claim must be served and filed within one calendar year from the vesting date.

The City of New York, in this proceeding, intends to acquire title in fee simple absolute to certain real property where not heretofore acquired for the same purpose, for the DEPARTMENT OF DESIGN AND CONSTRUCTION and

- No. 17 Running thence southerly along a line through the bed of Beach 45th Street, deflecting to the left 90 degrees 00 minutes 00 seconds from the last mentioned course, for 304.61 feet to a point on the northerly line of Beach Channel Drive;
- No. 18 Running thence westerly along the northerly line of Beach Channel Drive, deflecting to the right 90 degrees 00 minutes 00 seconds from the last mentioned course, for 42.00 feet to the place and point of beginning.

PART 2

Beginning at a point on the northerly line of Beach Channel Drive (75 feet wide) extended easterly, said point being 9.00 feet distant easterly from the corner formed by the intersection of the northerly line Beach Channel Drive and the westerly line of Beach 44th Street (60 feet wide) as said streets are shown on Alteration Map No. 2929 and on Acquisition and Damage Map No. 5944, dated April 9, 2007.

- No. 1 Running thence northerly along a line through the bed of Beach 44th Street, for 1134.61 feet to a point;
- No. 2 Running thence westerly along a line through the bed of Beach 44th Street, and deflecting to the left 90 degrees 00 minutes 00 seconds from the lastmentioned course, for 4.00 feet to a point on the westerly line of Beach 45th Street;
- No. 3 Running thence northerly along a line through the bed of Beach 44th Street and deflecting to the right 90 degrees 00 minutes 00 seconds from the last-

New York City Bulkhead Line of Norton Basin as

- shown on Alteration Map No. 4929; Running thence southerly along said New York No. 7 City Bulkhead Line, deflecting to the right 90 degrees 00 minutes 00 seconds from the last mentioned course, for 50.00 feet to a point on the southerly line of Conch Drive;
- Running thence westerly along the southerly line of No. 8 Conch Drive, deflecting to the right 90 degrees 00 minutes 00 seconds from the last mentioned course, for 70.00 feet to a point of curvature;
- No. 9 Running thence along a curve bearing to the left with a radius of 25.00 feet and a central angle of 90 degrees 00 minutes 00 seconds, an arc distance of 39.27 feet to a point of tangency on the easterly line of Beach 43rd Street;
- Running thence southerly along said easterly line No. 10 of Beach 43rd Street for 1903.68 feet to a corner formed by the intersection of the northerly line of Beach Channel Drive with the easterly line of Beach 43rd Street as shown on Alteration Map No. 4949.
- No. 11 Thence westerly along a line, deflecting to the right 92 degrees 43 minutes 34 seconds from the last mentioned course, for 5.00 feet to a point;
- Thence westerly along a line deflecting to the left No. 12 14 degrees 31 minutes 48 seconds from the last mentioned course, for 40.90 feet a point;
- Thence westerly along a line, deflecting to the right No. 13 11 degrees 38 minutes 40 seconds from the last mentioned course, for 4.97 feet to the place and point of beginning.

The areas to be acquired are shown as Beach 43rd Street, Beach 44th Street, Beach 45th Street, Edgemere Drive, Conch Road, Conch Drive and Norton Avenue shown on Alteration Map No. 4929, certified by the City Planning Commission on August 18, 1997, and on Acquisition and Damage Map No. 5944 dated April 9, 2007.

The properties affected by this proceeding are located in Beach 43rd Street, Beach 44th Street, Beach 45th Street, Edgemere Drive, Conch Road, Conch Drive and Norton Avenue and Queens Tax Blocks 15960, 15961, 15962, 15963, 15964, 15965, 15966, 15967, and 15968 as shown on the Tax Map of the City of New York for the Borough and County of Queens as said Tax Map existed on March 10 & 16, 2006.

The property shall be acquired subject to encroachments, if any, of the structures, improvements and appurtenances standing or maintained partly upon the above described parcels and partly upon the lands and premises adjoining the same, as long as such encroachments shall stand.

Surveys, maps or plans of the property to be acquired are on file in the office of the Corporation Counsel of the City of New York, 100 Church Street, New York, New York 10007.

PLEASE TAKE FURTHER NOTICE THAT, pursuant to EDPL § 402(B)(4), any party seeking to oppose the acquisition must interpose a verified answer, which must contain specific denial of each material allegation of the petition controverted by the opponent, or any statement of new matter deemed by the opponent to be a defense to the proceeding. Pursuant to CPLR 403, said answer must be served upon the office of the Corporation Counsel at least seven (7) days before the date that the petition is noticed to be heard.

April 3, 2009, New York, New York Dated: MICHAEL A. CARDOZO Corporation Counsel of the City of New York 100 Church Street, Room 5-217 New York, New York 10007 Tel. (212) 788-0424

SEE MAPS ON BACK PAGES

SALE BY SEALED BID

SALE OF: 1 LOT OF UNCLEAN ALUMINUM/COPPER.

S.P. #: 09018

Use the following address unless otherwise specified in notice, to secure, examine or submit bid/proposal documents, vendor pre-qualification and other forms; specifications/ blueprints; other information; and for opening and reading of bids at date and time specified above. DCAS, Division of Municipal Supply Services, 18th Floor Bid Room, Municipal Building, New York, NY 10007. For sales proposal contact Gladys Genoves-McCauley (718) 417-2156 for information.

a10-23

DUE: April 23, 2009

POLICE

OWNERS ARE WANTED BY THE PROPERTY CLERK DIVISION OF THE NEW YORK CITY POLICE DEPARTMENT.

The following listed property is in the custody, of the Property Clerk Division without claimants.

Recovered, lost, abandoned property, property obtained from prisoners, emotionally disturbed, intoxicated and deceased persons; and property obtained from persons incapable of caring for themselves.

Motor vehicles, boats, bicycles, business machines, cameras, calculating machines, electrical and optical property, furniture, furs, handbags, hardware, jewelry, photographic equipment, radios, robes, sound systems, surgical and musical instruments, tools, wearing apparel, communications equipment, computers, and other miscellaneous articles.

INQUIRIES

Inquiries relating to such property should be made in the Borough concerned, at the following office of the Property Člerk.

FOR MOTOR VEHICLES

- (All Boroughs):
- College Auto Pound, 129-01 31 Avenue, College Point, NY 11354, (718) 445-0100 Gowanus Auto Pound, 29th Street and 2nd
- Avenue, Brooklyn, NY 11212, (718) 832-3852
- Erie Basin Auto Pound, 700 Columbia Street, Brooklyn, NY 11231, (718) 246-2029

FOR ALL OTHER PROPERTY

- Manhattan 1 Police Plaza, New York, NY 10038, (212) 374-4925.
- Brooklyn 84th Precinct, 301 Gold Street, Brooklyn, NY 11201, (718) 875-6675.
- Bronx Property Clerk 215 East 161 Street, Bronx, NY 10451, (718) 590-2806.
- Queens Property Clerk 47-07 Pearson Place, Long Island City, NY 11101, (718) 433-2678.
- Staten Island Property Clerk 1 Edgewater Plaza, Staten Island, NY 10301, (718) 876-8484.

j1-d31

AUCTION

a13-28

PUBLIC AUCTION SALE NUMBER 1156

NOTICE IS HEREBY GIVEN of a ONE (1) day public auction of unclaimed salvage vehicles, motorcycles, trucks, and vans. Inspection day is April 20, 2009 from 10:00 A.M. -2:00 P.M.

Salvage vehicles, motorcycles, automobiles, trucks, and vans will be auctioned on April 21, 2009 at approximately 9:30 A.M.

Auction will be held at the Erie Basin Auto Pound, 700 Columbia Street (in Redhook area of B'klyn., 2 blocks from Halleck St.)

For information concerning the inspection and sale of these items, call the Property Clerk Division's Auction Unit information line (646) 610-4614.

a8-21

Use the following address unless otherwise specified in notice, to secure, examine or submit bid/proposal documents, vendor pre-qualification and other forms; specifications/ blueprints; other information; and for opening and reading of bids at date and time specified above. Department of Citywide Administrative Services 1 Centre Street, Room 1800, New York, NY 10007. Jeanette Megna (212) 669-8610. 🖝 a17

EGGS, SHELL, FRESH – Competitive Sealed Bids – PIN# 8570900794 – DUE 04-22-09 AT 10:00 A.M.

Use the following address unless otherwise specified in notice, to secure, examine or submit bid/proposal documents, vendor pre-qualification and other forms; specifications/ blueprints; other information; and for opening and reading of bids at date and time specified above. Department of Citywide Administrative Services 1 Centre Street, Room 1800, New York, NY 10007. Jeanette Megna (212) 669-8610.

VENDOR LISTS

ACCEPTABLE BRAND LIST - In accordance with PPB Rules, Section 2-05(c)(3), the following is a list of all food items for which an Acceptable Brands List has been established.

Goods

- 1. Mix, Biscuit AB-14-1:92
- Mix, Bran Muffin AB-14-2:91 2.
- 3. Mix, Corn Muffin - AB-14-5:91
- 4. Mix, Pie Crust - AB-14-9:91
- Mixes, Cake AB-14-11:92A Mix, Egg Nog AB-14-19:93 Canned Beef Stew AB-14-25:97 6. 7.
- Canned Ham Shanks AB-14-28:91 Canned Corned Beef Hash AB-14-26:94
- Canned Boned Chicken AB-14-27:91 10
- 11. Canned Corned Beef AB-14-30:91 12. Canned Ham, Cured AB-14-29:91
- 13. Complete Horse Feed Pellets AB-15-1:92
- 14. Canned Soups AB-14-10:92D 15. Infant Formula, Ready to Feed AB-16-1:93
- 16. Spices AB-14-12:95
- Soy Sauce AB-14-03:94
- 18. Worcestershire Sauce AB-14-04:94

Application for inclusion on the above enumerated Acceptable Brand Lists for foods shall be made in writing and addressed to: Purchase Director, Food Unit, Department of Citywide Administrative Services, Division of Municipal Supply Services, 1 Centre Street, 18th Floor, New York, NY 10007. (212) 669-4207.

j4-jy17

EQUIPMENT FOR DEPARTMENT OF SANITATION -

In accordance with PPB Rules, Section 2.05(c)(3), an acceptable brands list will be established for the following

- equipment for the Department of Sanitation:
- A. Collection Truck Bodies B. Collection Truck Cab Chassis
- C. Major Component Parts (Engine, Transmission, etc.)

Applications for consideration of equipment products for inclusion on the acceptable brands list are available from: Vendor Relations, Department of Citywide Administrative Services, Division of Municipal Supply Services, 1 Centre Street, 18th Floor, New York, NY 10007. (212) 669-8610.

j4-jy17

OPEN SPACE FURNITURE SYSTEMS - CITYWIDE - In accordance with PPB Rules, Section 2.05(c)(3), an Acceptable Brands List, #AB-17W-1:99, has been established for open space furniture systems.

Application for consideration of product for inclusion on this acceptable brands list shall be made in writing and addressed to: Vendor Relations, Department of Citywide Administrative Services, Division of Municipal Supply Services, 1 Centre Street, 18th Floor, New York, NY 10007, (212) 669-8610.

i4-iv17

DESIGN & CONSTRUCTION AWARDS

Construction / Construction Services

CITYLIGHT, CITY LIGHTS STREETLIGHT DESIGN **COMPETITION, CITYWIDE** – Sole Source – Available only from a single source - PIN# 8502005 HW0060 P – AMT: \$665,500.00 - TO: Thomas Phifer and Partners

🖝 a17

CITYWIDE ADMINISTRATIVE SERVICES

PROPERTY DISPOSITION

DIVISION OF MUNICIPAL SUPPLY SERVICES

AUCTION

PUBLIC AUCTION SALE NUMBER 09001- U AND V

NOTICE IS HEREBY GIVEN of a bi-weekly public auction of City fleet vehicles consisting of cars, vans, light duty vehicles, trucks, heavy equipment and miscellaneous automotive equipment to be held on WEDNESDAY, APRIL 29, 2009 (SALE NUMBER 09001-V). This auction is held every other Wednesday unless otherwise notified. Viewing is on auction day only from 8:30 A.M. until 9:00 A.M. The auction begins at 9:00 A.M.

NOTE: The auction scheduled for Wednesday, April 15, 2009 (SALE NUMBER 09001-U) has been cancelled.

LOCATION: 570 Kent Avenue, Brooklyn, NY (in the Brooklyn Navy Yard between Taylor and Clymer Streets).

A listing of vehicles to be offered for sale in the next auction can be viewed on our Web site, on the Friday prior to the sale date at: http://www.nyc.gov/auctions Terms and Conditions of Sale can also be viewed at this site.

For further information, please call (718) 417-2155 or (718) 625-1313.

a1-29

PROCUREMENT

"The City of New York is committed to achieving excellence in the design and construction of its capital program, and building on the tradition of innovation in architecture and engineering that has contributed to the City's prestige as a global destination. The contracting opportunities for construction/construction services and construction-related services that appear in the individual agency listings below reflect that committment to excellence."

CITYWIDE ADMINISTRATIVE SERVICES

DIVISION OF MUNICIPAL SUPPLY SERVICES

SOLICITATIONS

Goods

LOCKS: PADLOCK, MORTISE CYLINDER, LOCK **SETS** – Competitive Sealed Bids – PIN# 8570900977 – DUE 05-05-09 AT 10:30 A.M.

Architects and Designers, LLP, 180 Varick Street, New York, NY 10014.

🖝 a17

ENVIRONMENTAL PROTECTION

BUREAU OF WATER SUPPLY

SOLICITATIONS

Services (Other Than Human Services)

CATSKILL WATERSHED CORPORATION

OPERATING FUNDS – Sole Source – Available only from a single source - PIN# 82609WS00036 - DUE 05-01-09 AT 4:00 P.M. - The NYC DEP proposes to enter into a sole source contract with the Catskill Watershed Corporation to provide operating funds for the continued implementation of a number of effective water quality protection programs in the West of Hudson Watershed. To implement and manage these programs, the City contracted with the Catskill Watershed Corporation, which is not-for-profit Corporation that was established to administer Watershed Protection and Partnership Programs. Any firm which believes it can also provide the required service is invited to so, indicated by letter which must be received no later than April 30, 2009, at 4:00 P.M., at: Department of Environmental Protection, Agency Chief Contracting Officer, 59-17 Junction Blvd., 17th Floor, Flushing, New York 11373. Debra Butlien (718) 595-3423, dbutlien@dep.nyc.gov. Contract CAT-381.

a15-21

HEALTH AND HOSPITALS CORPORATION

The New York City Health and Hospitals Corporation is regularly soliciting bids for supplies and equipment at its Central Purchasing Offices, 346 Broadway, New York City, Room 516, for its Hospitals and Diagnostic and Treatment Centers. All interested parties are welcome to review the bids that are posted in Room 516 weekdays between 9:00 a.m. and 4:30 p.m. For information regarding bids and the bidding process, please call (212) 442-3863.

j1-d31

SOLICITATIONS

Goods

RADIOLOGY EQUIPMENT – Competitive Sealed Bids – PIN# 22209121 – DUE 05-01-09 AT 3:00 P.M.

Use the following address unless otherwise specified in vendor pre-qualification and other forms; specifications/ blueprints; other information; and for opening and reading of bids at date and time specified above. Lincoln Hospital Center, 234 East 149th Street, Bronx, NY

10451. Erik Bryan (718) 579-5532.

🖝 a17

🖝 a17

SENSOR BANDS AND TAGS FOR THE INFANT PROTECTION SYSTEM (YELLOW SECURITY BANDS) - Competitive Sealed Bids – PIN# 22209123 – DUE 04-30-09 AT 3:00 P.M. -

Use the following address unless otherwise specified in notice, to secure, examine or submit bid/proposal documents, vendor pre-qualification and other forms; specifications/ blueprints; other information; and for opening and reading of bids at date and time specified above. Lincoln Hospital Center, 234 East 149th Street, Room 2A2, Bronx, NY 10451. Giselle Rodriguez (718) 579-5087, giselle.rodriguez@nychhc.org

Goods & Services CORROSION REMOVAL/PREVENTION ON

ABSORPTION UNIT – Sole Source – Available only from a single source - PIN# 231-09-124 – DUE 04-20-09 AT 10:00 A.M. – The North Brooklyn Health Network intends to enter into a sole source service contract for a corrosion removal/prevention on absorbent unit using Enecon Ceram Alloy CL plus AC and Ceram Alloy CP plus AP with Enecon Northeast A.P.S., 58 Florida Street, Farmingdale, NY 11735.

Any other supplier who is capable of providing this service for the North Brooklyn Health Network may express their interest in doing so by writing to Akihiko Hirao, Buyer, 100 North Portland Avenue, Rm C-32, Brooklyn, NY 11205 or akihiko.hirao@woodhullhc.nychhc.org

Use the following address unless otherwise specified in notice, to secure, examine or submit bid/proposal documents, vendor pre-qualification and other forms; specifications/ blueprints; other information; and for opening and reading of North Brooklyn Health Network, 100 North Portland Avenue, Rm. C-32, Brooklyn, NY 11205. bids at date and time specified above. Akihiko Hirao (718) 260-7684, akihiko.hirao @woodhullhc.nychhc.org

a13-17

RE-INSTALLATION OF LRS SOFTWARE AND

TRAINING - Sole Source - Available only from a single source - PIN# 231-09-123 - DUE 04-20-09 AT 11:00 A.M. The North Brooklyn Health Network intends to enter into a sole source contract for re-installation of LRS Software and training for Anyqueue, PageSorter and Web Connect latest version with Siemens Medical Solution USA, Inc. Two Penn Plaza, Suite 1900, New York, NY 10121.

Any other supplier who is capable of providing this service for the North Brooklyn Health Network may express their interest in doing so by writing to Deborah Royster, Procurement Analyst, 100 North Portland Avenue, Rm C-32, Brooklyn, NY 11205 or Roysterd@nychhc.org on or before 10:30 Å.M. on April 20, 2009.

Use the following address unless otherwise specified in notice, to secure, examine or submit bid/proposal documents, vendor pre-qualification and other forms; specifications/ blueprints; other information; and for opening and reading of bids at date and time specified above. North Brooklyn Health Network, 100 North Portland Avenue, Rm. C-32, Brooklyn, NY 11205. Deborah Royster (718) 260-7694, Deborah.Royster@woodhullhc.nychhc.org a13-17

HOMELESS SERVICES

OFFICE OF CONTRACTS AND PROCUREMENT

SOLICITATIONS

Human / Client Service

TRANSITIONAL RESIDENCES FOR HOMELESS/ DROP-IN CENTERS - Competitive Sealed Proposals -Judgment required in evaluating proposals PIN# 071-00\$-003-262Z - DUE 06-25-10 AT 10:00 A.M. The Department of Homeless Services is soliciting proposals from organizations interested in developing and operating transitional residences for homeless adults and families including the Neighborhood Based Cluster Residence and drop-in centers for adults. This is an open-ended solicitation; there is no due date for submission.

Use the following address unless otherwise specified in notice, to secure, examine or submit bid/proposal documents, vendor pre-qualification and other forms; specifications/ blueprints; other information; and for opening and reading of bids at date and time specified above. Department of Homeless Services, 33 Beaver Street 13th Floor, New York, NY 10004. Marta Zmoira (212) 361-0888, mzmoira@dhs.nyc.gov

j12-24

HOUSING AUTHORITY

SOLICITATIONS

Goods & Services
MAINTENANCE PAINTING OF APARTMENTS -
Competitive Sealed Bids – DUE 05-12-09 –
PIN# 9000147 - Manhattanville Houses, Manhattanville
Rehab. (GR.2) and Manhattanville Rehab.
(GR.3) Due at 10:00 A.M.
PIN# 9000148 - Vladeck and Vladeck II Due at 10:05 A.M.
PIN# 9000149 - Marlboro Houses Due at 10:10 A.M.
PIN# 9000150 - Drew Hamilton and P.S. 139 Conversion Due
at 10:15 A.M.
PIN# 9000151 - Brownsville Houses Due at 10:20 A.M.
PIN# 9000152 - Edenwald Houses Due at 10:25 A.M.
PIN# 9000153 - Isaacs, Holmes and Robbins Plaza Due at
10:30 A.M.
PIN# 9000154 - Riis Houses and Riis II Houses Due at 10:35
A.M.
PIN# 9000155 - Bay View Houses Due at 10:40 A.M.
PIN# 9000156 - Queensbridge North Due at 10:45 A.M.
PIN# 9000157 - Queensbridge South Due at 10:50 A.M.
-
There is a non-refundable fee of \$25.00 payable by certified
check or postal money order for each set of contract
documents

documents.

Use the following address unless otherwise specified in notice, to secure, examine or submit bid/proposal documents, vendor pre-qualification and other forms; specifications/ blueprints; other information; and for opening and reading of bids at date and time specified above.

Housing Authority, 23-02 49th Avenue, 4th Floor Bid Room, Long Island City, NY 11101. Joseph Schmidt (718) 707-8921.

🖝 a17

SERVICE OF INTERCOM SYSTEMS - Competitive Sealed Bids - DUE 05-12-09 -

- PIN# 9005012 Various Developments in Brooklyn East Due at 11:00 A.M. PIN# 9005013 - Various Developments in Queens Due at
- 11:05 A.M.
- PIN# 9005014 Various Developments in Staten Island Due at 11:10 A.M.
- PIN# 9005015 Various Developments in Brooklyn West Due at 11:15 A.M.

There is a non-refundable fee of \$25.00 payable by certified check or postal money order for each set of contract documents.

Use the following address unless otherwise specified in notice, to secure, examine or submit bid/proposal documents, vendor pre-qualification and other forms; specifications/ blueprints; other information; and for opening and reading of bids at date and time specified above. Housing Authority, 23-02 49th Avenue, 4th Floor Bid Room, Long Island City, NY 11101. Joseph Schmidt (718) 707-8921.

🖝 a17

CLEANING AND PREVENTIVE MAINTENANCE OF

INSTALLATION OF SMOKE, CARBON MONOXIDE DETECTORS AND STROBE LIGHTS AT VARIOUS MANHATTAN DEVELOPMENTS – Competitive Sealed Bids – PIN# EL9004123 – DUE 05-05-09 AT 10:00 A.M. – Bid documents are available Monday through Friday, 9:00 A.M. to 4:00 P.M., for a \$25.00 fee in the form of a money order or certified check made payable to NYCHA.

Use the following address unless otherwise specified in notice, to secure, examine or submit bid/proposal documents, vendor pre-qualification and other forms; specifications/ blueprints; other information; and for opening and reading of bids at date and time specified above. Housing Authority, 90 Church Street, 11th Floor, New York, NY 10007, Gloria Guillo, MPA, CPPO, (212) 306-3121, gloria.guillo@nycha.nyc.gov

🖝 a17-23

INSTALLATION OF SMOKE, CARBON MONOXIDE DETECTORS AND STROBE LIGHTS AT VARIOUS BROOKLYN / STATEN ISLAND DEVELOPMENTS – Competitive Sealed Bids – PIN# EL9003990 – DUE 04-27-09 AT 10:00 A.M. – Bid documents are available Monday through Friday, 9:00 A.M. to 4:00 P.M., for a \$25.00 fee in the form of a money order or certified check made payable to NYCHA.

Use the following address unless otherwise specified in notice, to secure, examine or submit bid/proposal documents, vendor pre-qualification and other forms; specifications/ blueprints; other information; and for opening and reading of bids at date and time specified above. Housing Authority, 90 Church Street, 11th Floor, New York, NY 10007. Gloria Guillo (212) 306-3121, gloria.guillo@nycha.nyc.gov

a13-17

REPAIRING EXTERIOR BRICKWORK AND NEW

ROOFING AT HIGHBRIDGE REHABS (ANDERSON AVENUE) – Competitive Sealed Bids – PIN# ST9004147 – DUE 04-30-09 AT 10:00 A.M. – Bid documents are available Monday through Friday, 9:00 A.M. to 4:00 P.M., for a \$25.00 fee in the form of a money order or certified check made navable to NVCHA payable to NYCHA.

Use the following address unless otherwise specified in notice, to secure, examine or submit bid/proposal documents, vendor pre-qualification and other forms; specifications/ blueprints; other information; and for opening and reading of bids at date and time specified above. Housing Authority, 90 Church Street, 11th Floor, New York, NY 10007, Gloria Guillo (212) 306-3121, gloria.guillo@nycha.nyc.gov

🖝 a17-23

HUMAN RESOURCES ADMINISTRATION INTENT TO AWARD

Human / Client Service **BEGIN (BEGIN EDUCATION GAIN INDEPENDENCE** NOW) – Competitive Sealed Proposals – DUE 04-20-09 AT 5:00 P.M. –

PIN# 06910H051501 - BEGIN PIN# 06910H051502 - BEGIN PIN# 06910H051503 - BEGIN PIN# 06910H051504 - BEGIN PIN# 06910H051505 - BEGIN

HRA intends to continue doing business with the following vendors: 1) Federation Employment and Guidance Service, Inc. 2) Goodwill Industries of Greater NY and NJ; 3) Hellenic American Neighborhood Committee for the provision of the BEGIN (Begin Education Gain Independence Now) program.

Use the following address unless otherwise specified in notice, to secure, examine or submit bid/proposal documents, vendor pre-qualification and other forms; specifications/ blueprints; other information; and for opening and reading of bids at date and time specified above.

Human Resources Administration, Family Independence Administration, 180 Water Street, New York, NY 10038, 6th Floor. Victor Gramigna (212) 331-5848.

🖝 a17

INFORMATION TECHNOLOGY AND TELECOMMUNICATIONS

SOLICITATIONS

Services (Other Than Human Services)

RFI FOR USE OF THE NYC GTLD - Request for Information - PIN# 85809RFI0038 - DUE 05-27-09 AT 5:00 P.M. - Interested parties should contact Mr. Jean Blanc, Deputy Agency Chief Contracting Officer at DoITT, for

NEURON CATHETERS - Competitive Sealed Bids -PIN# 22209120 - DUE 05-01-09 AT 3:00 P.M.

Use the following address unless otherwise specified in notice, to secure, examine or submit bid/proposal documents, vendor pre-qualification and other forms; specifications/ blueprints; other information; and for opening and reading of bids at date and time specified above. Lincoln Hospital Center, 234 East 149th Street, Bronx, NY 10451. Rhonda Wilder (718) 579-5201.

🖝 a17

HEALTH AND MENTAL HYGIENE

AGENCY CHIEF CONTRACTING OFFICER

AWARDS

Human / Client Service

REPRODUCTIVE HEALTH AND PREGNANCY

PREVENTION – BP/City Council Discretionary – PIN# 09FN071401R0X00 – AMT: \$568,603.00 – TO: Planned Parenthood of New York City, 26 Bleecker Street, New York, NY 10012. 🖝 a17 CCTV EQUIPMENT – Competitive Sealed Bids – PIN# 9004630 – DUE 05-12-09 AT 11:30 A.M. – At various developments in all five (5) boroughs. There is a non-refundable fee of \$25.00 payable by certified check or postal money order for each set of contract documents.

Use the following address unless otherwise specified in notice, to secure, examine or submit bid/proposal documents, vendor pre-qualification and other forms; specifications/ blueprints; other information; and for opening and reading of bids at date and time specified above. Housing Authority, 23-02 49th Avenue, 4th Floor Bid Room, Long Island City, NY 11101. Joseph Schmidt (718) 707-8921.

🖝 a17

a15-21

Construction / Construction Services

REPAIRING WATER TANK ENCLOSURE AT MONROE HOUSES – Competitive Sealed Bids – PIN# RW8014692 – DUE 04-28-09 AT 10:00 A.M. – Bid documents are available Monday through Friday, 9:00 A.M. to 4:00 P.M., for a \$25.00 fee in the form of a money order or certified check made payable to NYCHA.

Use the following address unless otherwise specified in notice, to secure, examine or submit bid/proposal documents, vendor pre-qualification and other forms; specifications/ blueprints; other information; and for opening and reading of bids at date and time specified above. Housing Authority, 90 Church Street, 11th Floor, New York, NY 10007. Gloria Guillo, MPA, CPPO, (212) 306-3121, gloria.guillo@nycha.nyc.gov

additional information.

Use the following address unless otherwise specified in notice, to secure, examine or submit bid/proposal documents, vendor pre-qualification and other forms; specifications/ blueprints; other information; and for opening and reading of bids at date and time specified above.

Department of Information Technology and Telecommunications, 75 Park Place, 9th Floor, New York, NY

10007. Jean Blanc (212) 788-6236, acco@doitt.nyc.gov

🖝 a17

JUVENILE JUSTICE

INTENT TO AWARD

Human / Client Service

NOTICE OF INTENT TO RENEW NON-SECURE **DETENTION GROUP HOME SERVICE** - Renewal -PIN# 13005DJJ001H - DUE 04-20-09 AT 4:00 P.M. - The Department of Juvenile Justice (DJJ) intends to renew the contract of the following provider for three years, at the site listed below, for the provision of non-secure detention group home services to youth in DJJ's custody. The term of this renewal contract will be from May 4, 2009 through May 3, 2012.

CONTRACTOR NAME/ADDRESS:

Episcopal Social Services of New York, Inc. 305 Seventh Avenue, New York, NY 10001

SERVICE SITE: 2604 Davidson Avenue, Bronx, NY 10461

Any information concerning the provider's performance or other factors relevant to the renewal may be expressed by contacting Margaret Tullai, ACCO, DJJ, 110 William St., New York, NY 10038, or mtullai@djj.nyc.gov between the hours of 10:00 A.M. and 4:00 P.M. on business days.

Use the following address unless otherwise specified in notice, to secure, examine or submit bid/proposal documents, vendor pre-qualification and other forms; specifications/ blueprints; other information; and for opening and reading of bids at date and time specified above. Department of Juvenile Justice, 110 William Street, 13th Floor, New York, NY 10038. Margaret Tullai (212) 442-7785, mtullai@djj.nyc.gov

OFFICE OF MANAGEMENT AND BUDGET

■ SOLICITATIONS

Services (Other Than Human Services)

CONSULTING ENGINEER SERVICES – Request for Proposals – PIN# 002-09-0198243 – DUE 05-20-09 AT 5:00

Use the following address unless otherwise specified in notice, to secure, examine or submit bid/proposal documents, vendor pre-qualification and other forms; specifications/ blueprints; other information; and for opening and reading of

bids at date and time specified above. Office of Management and Budget, 75 Park Place, New York, NY 10007. Kadi-Anne McGlashan-Cole (212) 788-5821, contracts@omb.nyc.gov

VENDOR LISTS

Services (Other Than Human Services)

VALUE ENGINEERING VENDOR PRE-VALUE ENGINEERING VENDOR PRE-QUALIFICATION – VENDOR PRE-QUALIFICATION In the category: Value Engineering (VE) Consultant Services for Complex Capital Projects. Consultant must be a Certified Value Specialist (CVS), as accredited by Society of American Value Engineers (SAVE) international or equivalent and must conduct VE studies using the formal five-step VE job plan. Consultant must be able to provide all required VE team members either directly or by providing subteam members, either directly, or by providing sub-consultants. Consultant must have recent, successful experience in performing VE studies for the NYC Office of Management and Budget. Please contact to request a pre-qualified Questionnaire by April 21, 2009: Kadi-Anne McGlashan-Cole, 8th Floor, 75 Park Place, NY, NY 10007, (212) 788-5821 or via e-mail at contracts@omb.nyc.gov

a15-21

🖝 a17

🖝 a17

PARKS AND RECREATION

CONTRACT ADMINISTRATION

SOLICITATIONS

Construction / Construction Services

REASSEMBLY AND RECONSTRUCTION OF THE WYCKOFF DURLING BARN – Competitive Sealed Bids –

DUE 05-11-09 AT 10:30 A.M. – PIN# 8462008B376C02 - Electrical PIN# 8462008B376C03 - Plumbing

- PIN# 8462008B37C604 HVAC

Located at Hillsborough NJ, to be used as an education center at Wyckoff Farmhouse Museum in M. Fidler/Wyckoff House Park, bounded by Ralph and Ditmas and Claredon Road, Brooklyn, known as Contract #B376-207M, B376-307M, B376-407M. Vendor Source ID#: 59303, 59304, 59305.

A pre-bid meeting is schedule for Friday, May 1, 2009, at 11:00 A.M. at the site.

Bid documents are available for a fee of \$25.00 in the Blueprint Room, Room #64, Olmsted Center, from 8:00 A.M. order to the City of NY, Parks and Recreation. A separate check/money order is required for each project. The Company name, address and telephone number as well as the project contract number must appear on the check/money order. Bidders should ensure that the correct company name, address, telephone and fax numbers are submitted by your company/messenger service when picking up bid documents.

Use the following address unless otherwise specified in notice, to secure, examine or submit bid/proposal documents, vendor pre-qualification and other forms: specifications/ blueprints; other information; and for opening and reading of bids at date and time specified above. Parks and Recreation, Olmsted Center Room 64 Center. Flushing Meadows Corona Park, Flushing, NY 11368. Juan Alban (718) 760-6771, Juan Alban@parks.nyc.gov Olmsted Center, Room 5, Design Conference Room Flushing Meadows-Corona Park, Flushing, NY 11368.

Use the following address unless otherwise specified in notice, to secure, examine or submit bid/proposal documents, vendor pre-qualification and other forms; specifications/ blueprints; other information; and for opening and reading of bids at date and time specified above. Parks and Recreation, Olmsted Center, Room 64 Flushing Meadows Corona Park, Flushing, NY 11368. Juan Alban (718) 760-6771, Juan.Alban@parks.nyc.gov Olmsted Center, Room 5, Design Conference Room Flushing Meadows-Corona Park, Flushing, NY 11368.

RECONSTRUCTION CHILLER PLANT AND COOLING TOWER AT THE WAR MEMORIAL ICE RINK -Competitive Sealed Bids - PIN# 8462009R005C01 -DUE 05-19-09 AT 10:30 A.M. - Staten Island, known as Contract #R005-109M. Vendor Source ID#: 59340. This procurement is subject to participation goals for MBEs and/or WBEs as required by Local Law 129 of 2005. This contract is subject to Apprenticeship program requirements.

Bid documents are available for a fee of \$25.00 in the Blueprint Room, Room #64, Olmsted Center, from 8:00 A.M. to 3:00 P.M. The fee is payable by company check or money order to the City of NY, Parks and Recreation. A separate check/money order is required for each project. The Company name, address and telephone number as well as the project contract number must appear on the check/money order. Bidders should ensure that the correct company name, address, telephone and fax numbers are submitted by your company/messenger service when picking up bid documents.

Use the following address unless otherwise specified in notice, to secure, examine or submit bid/proposal documents, vendor pre-qualification and other forms; specifications/ blueprints; other information; and for opening and reading of bids at date and time specified above. Parks and Recreation, Olmsted Center, Room 64 Flushing Meadows Corona Park, Flushing, NY 11368. Juan Alban (718) 760-6771, Juan.Alban@parks.nyc.gov Olmsted Center, Room 5, Design Conference Room Flushing Meadows-Corona Park, Flushing, NY 11368. 🖝 a17

AWARDS

Construction / Construction Services PLANTING OF NEW AND REPLACEMENT STREET

TREES – Competitive Sealed Bids – PIN# 8462009X000C05 – AMT: \$1,239,000.00 – TO: J. Pizzirusso Landscaping Corp., 7104 Avenue W, Brooklyn, NY 11234. And flowering trees in and around parks and playgrounds in Community Boards 1-12, The Bronx, known as Contract #XG-809M. 🖝 a17

REVENUE AND CONCESSIONS

■ SOLICITATIONS

Services (Other Than Human Services)

CONSTRUCTION, OPERATION AND MAINTENANCE OF FIVE (5) BIKE RENTAL STATIONS - Competitive Sealed Proposals – Judgment required in evaluating proposals – PIN# M10,37,72,144-BR – DUE 05-14-09 – At Central Park, Riverside Park, West Harlem Piers Park, East River Park, and Highbridge Park, Manhattan.

There will be four (4) recommended on-site proposer meetings and site tours. On Monday, April 20, 2009 at 12:00 P.M, we will be meeting at the Central Park - Merchants' Gate location, which is located by the Maine Monument on Columbus Circle. Later, on Monday, April 20, 2009 at 3:00 P.M., we will meet at Highbridge Park location, which is at the corner of Fort George Hill and Dyckman Street in the Inwood section of Manhattan. Proposers attending these meetings will be responsible for their own transportation between the two sites. On Tuesday, April 21, 2009 at 11:00 A.M., a proposer meeting will be held at the East River Park location, near the north end of the running track between the East 6th Street and East 10th Street pedestrian bridges that cross the FDR River. On Wednesday, April 22, 2009 at 11:00 A.M., we will meet at the Riverside Park location, which is at 70th, near Pier 1, in Riverside Park. The second half of this meeting will be held at the West Harlem Piers Park location, which is at the end of West 135th Street. Proposers attending this meeting will be responsible for their own transportation between the two sites. If you are considering responding to this RFP, please make every effort to attend these recommended meetings and site tours.

TELECOMMUNICATION DEVICE FOR THE DEAF (TDD) 212-504-4115

Use the following address unless otherwise specified in notice, to secure, examine or submit bid/proposal documents, vendor pre-qualification and other forms; specifications/ blueprints; other information; and for opening and reading of bids at date and time specified above. Parks and Recreation, The Arsenal-Central Park 830 Fifth Avenue, Room 407, New York, NY 10021. Evan George (212) 360-3495, evan.george@parks.nyc.gov

AWARDS

Services (Other Than Human Services)

OPERATION AND MANAGEMENT OF THE CENTRAL PARK TENNIS CENTER - Competitive Sealed Proposals -Judgment required in evaluating proposals - PIN# M10-TP -The City of New York Department of Parks and Recreation has awarded the operation and management of the Central Park Tennis Center, including a tennis professional concession, pro shop and snack bar concession, for a license term of fifteen (15) years to New York Tennis at Central Park, LLC d/b/a Central Park Tennis Center, whose address is 9000 Bay Parkway, Brooklyn, New York 11214. Compensation to the City will be as follows: in each operating year of the license, licensee shall pay the City license fees consisting of the higher of the minimum annual fee (\$200,000 per annum in year one, with 5% increases per annum) or 18% of gross receipts derived from the operation of the licensed premises

• RENOVATION, OPERATION, AND MAINTENANCE OF PARKING FACILITIES - Competitive Sealed Bids -PIN# B369-PL. - The City of New York Department of Parks and Recreation ("Parks") has awarded as a concession the renovation, operation, and maintenance of parking facilities at KeySpan Park in Steeplechase Park, Coney Island, Brooklyn to Maple Ave. Marina, LLC of 1212 Maple Ave. Bay Shore, NY 11706. The concession, which was solicited by a Request for Bids, operates pursuant to a permit agreement for a one (1) year term, with four (4) one (1) year options to renew, exercisable at Parks' sole discretion. Compensation to the City is as follows: Year 1: \$112,000; Option year 1: \$114,240; Option year 2: \$116,524: Option year 3: \$118,855; Option year 4: \$121,232.

• RENOVATION AND OPERATION OF A SNACK BAR - Competitive Sealed Bids – PIN# X92-SB. - The City of New York Department of Parks and Recreation ("Parks") has awarded as a concession the renovation and operation of a snack bar at Van Cortlandt Park Pool in the Bronx to Costa Foods of 11 Lincoln Avenue, Rye Brook, NY 10573. The concession, which was solicited by a Request for Bids, operates pursuant to a permit agreement for a five (5) season term. Compensation to the City is as follows: Season 1: \$6,000; Season 2: \$7,000; Season 3: \$8,000; Season 4: \$9,000; Season 5: \$10,000.

🖝 a17

SCHOOL CONSTRUCTION AUTHORITY

CONTRACT ADMINISTRATION

SOLICITATIONS

 $Construction\,/\,Construction\,\,Services$

HVAC REFURBISHMENT – Competitive Sealed Bids – PIN# SCA09-12785D-1 – DUE 05-04-09 AT 11:00 A.M. – George Wingate HS (Brooklyn). Project Range: \$1,610,000.00 to \$1,694,000.00. Non-refundable bid documents charge: \$100.00.

Use the following address unless otherwise specified in notice, to secure, examine or submit bid/proposal documents, vendor pre-qualification and other forms; specifications/ blueprints; other information; and for opening and reading of bids at date and time specified above. School Construction Authority, 30-30 Thomson Avenue Long Island City, NY 11101. Ricardo Forde (718) 752-5288, rforde@nycsca.org

a15-21

VENTILATION SYSTEM REFURBISHMENT -

Competitive Sealed Bids – PIN# SCA09-12784D-1 – DUE 05-04-09 AT 11:30 A.M. – Prospect Heights H.S (Brooklyn). Project Range: \$800,000.00 to \$930,000.00. Non-refundable bid documents charge: \$100.00, certified check or money order only. Make payable to the New York City School Construction Authority. Bidders must be pre-qualified by the

Use the following address unless otherwise specified in notice, to secure, examine or submit bid/proposal documents, yendor pre-qualification and other forms; specifications/ blueprints; other information; and for opening and reading of bids at date and time specified above. School Construction Authority, 30-30 Thomson Avenue Long Island City, NY 11101. Anthony Largie (718) 752-5842, alargie@nycsca.org a14-20

WINDOWS, PARAPETS - Competitive Sealed Bids -PIN# SCA09-12160D-1 - DUE 05-05-09 AT 10:00 A.M. PS 163 (Bronx). Project Range: \$1,820,000.00 to \$1,915,000.00. NYC School Construction Authority, Plans Room Window, Room #1046, 30-30 Thomson Avenue, 1st Floor, Long Island City, New York 11101. Non-refundable bid documents charge: \$100.00, certified check or money order

🖝 a17

REASSEMBLY AND RECONSTRUCTION OF THE

WYCKOFF DURLING BARN - Competitive Sealed Bids -PIN# 8462008B376C01 - DUE 05-19-09 AT 10:30 A.M. Located at Hillsborough NJ, to be use as an education center at Wyckoff Farmhouse Museum in M. Fidler/Wyckoff House Park, bounded by Ralph and Ditmas Avenues and Claredon Road, Brooklyn, known as Contract #B376-107M. Vendor Source ID#: 59302.

This procurement is subject to participation goals for MBEs and/or WBEs as required by Local Law 129 of 2005. This contract is subject to Apprenticeship program requirements.

A pre-bid meeting is schedule for Friday, May 1, 2009, at 11:00 A.M. at the site.

Bid documents are available for a fee of \$25.00 in the Blueprint Room, Room #64, Olmsted Center, from 8:00 A.M. to 3:00 P.M. The fee is payable by company check or money order to the City of NY, Parks and Recreation. A separate check/money order is required for each project. The Company name, address and telephone number as well as the project contract number must appear on the check/money order. Bidders should ensure that the correct company name, address, telephone and fax numbers are submitted by your company/messenger service when picking up bid documents.

a10-23

DEVELOPMENT AND OPERATIONS OF A SPORTS FACILITY AND FOOD SERVICE FACILITY

Competitive Sealed Proposals – Judgment required in evaluating proposals - PIN# X344-SB-IS-IT - DUE 07-08-09 AT 3:00 P.M. - At Mill Pond Park in the Bronx. Parks will hold a proposer meeting on Thursday, May 21, 2009 at 11:00 A.M. on the 3rd Floor of the Arsenal in Central Park, which is located at 830 5th Ave. (at the intersections of 5th Ave. and E. 64th St.), New York, NY 10065.

TELECOMMUNICATION DEVICE FOR THE DEAF (TDD) 212-504-4115

Use the following address unless otherwise specified in notice, to secure, examine or submit bid/proposal documents, vendor pre-qualification and other forms; specifications/ blueprints; other information; and for opening and reading of bids at date and time specified above. Parks and Recreation, The Arsenal-Central Park 830 Fifth Avenue, Room 407, New York, NY 10021. Joel Metlen (212) 360-1397, joel.metlen@parks.nyc.gov

only. Make payable to the New York City School Construction Authority. Bidders must be pre-qualified by the SCA.

Use the following address unless otherwise specified in notice, to secure, examine or submit bid/proposal documents, vendor pre-qualification and other forms; specifications/ blueprints; other information; and for opening and reading of bids at date and time specified above.

School Construction Authority, 30-30 Thomson Avenue Long Island City, NY 11101. Kevantae Idlett (718) 472-8360, kidlett@nycsca.org

a15-21

EXTERIOR MASONRY, PARAPETS, FLOOD

ELIMINATION – Competitive Sealed Bids PIN# 09-12284D-1 – DUE 05-07-09 AT 10:00 A.M. – PS 279 Annex at PS 242 (Brooklyn). Project Range: \$3,570,000.00 to \$3,755,000.00. Non-refundable bid documents charge: \$100.00, certified check or money order only. Make payable to the New York City School Construction Authority. Bidders must be pre-qualified by the SCA.

Use the following address unless otherwise specified in notice, to secure, examine or submit bid/proposal documents, vendor pre-qualification and other forms; specifications/ blueprints; other information; and for opening and reading of bids at date and time specified above.

School Construction Authority, 30-30 Thomson Avenue Long Island City, NY 11101. Stephanie Lyle (718) 752-5854, slyle@nycsca.org

a8-21

FRIDAY, APRIL 17, 2009

FLOORS - Competitive Sealed Bids - PIN# SCA09-12381D-1 - DUE 04-28-09 ÅT 10:00 A.M. - PS 183 (Brooklyn). Project Range: \$2,150,000.00 to \$2,260,000.00. Nonrefundable bid documents charge: \$100.00, certified check or money order only. Make payable to the New York City School Construction Authority. Bidders must be pre-qualified by the SCA.

Use the following address unless otherwise specified in notice, to secure, examine or submit bid/proposal documents, vendor pre-qualification and other forms; specifications/ blueprints; other information; and for opening and reading of bids at date and time specified above.

School Construction Authority, 30-30 Thomson Avenue Long Island City, NY 11101. Stephanie Lyle (718) 752-5854 slvle@nvcsca.org

a13-17

PARAPETS/EXT. MAS/WINDOW/AUD. UPGD/ELEC SYS. – Competitive Sealed Bids – PIN# SCA09-004462-1 DUE 04-30-09 AT 11:30 A.M. – PS 118 (Queens). Project Range: \$3,530,000.00 to \$3,715,000.00. Non-refundable bid documents charge: \$100.00, certified check or money order. Make payable to the New York City School Construction Authority. Bidders must be pre-qualified by the SCA.

Use the following address unless otherwise specified in notice, to secure, examine or submit bid/proposal documents, vendor pre-qualification and other forms; specifications/ blueprints; other information; and for opening and reading of

bids at date and time specified above. School Construction Authority, 30-30 Thomson Avenue Long Island City, NY 11101. Rookmin Singh (718) 752-5843 rsingh@nycsca.org

a13-17

PROGRAM ACCESSIBILITY – Competitive Sealed Bids – PIN# SCA09-12208D-1 – DUE 05-05-09 AT 3:00 P.M. – Project Range: \$3,000,000.00 to \$3,160,000.00. ● IP SURVEILLANCE CAMERA – Competitive Sealed Bids – PIN# SCA09-12563D-1 – DUE 05-06-09 AT 10:00 A.M. - Project Range: \$990,000.00 to \$1,050,000.00.

Non-refundable bid documents charge: \$100.00, certified check or money order only. Make payable to the New York City School Construction Authority. Bidders must be prequalified by the SCA.

Use the following address unless otherwise specified in notice, to secure, examine or submit bid/proposal documents, vendor pre-qualification and other forms; specifications/ blueprints; other information; and for opening and reading of

bids at date and time specified above. School Construction Authority, 30-30 Thomson Avenue, Plans Room Window, Room #1046, Long Island City, NY 11101. Stacia Edwards (718) 752-5849, sedwards@nycsca.org

a16-22

WINDOWS, EXTERIOR MASONRY, FLOOD ELIMINATION – Competitive Sealed Bids – PIN# 09-12354D-1 – DUE 05-07-09 AT 11:30 A.M. – West Brooklyn Community High School (Brooklyn). Project Range: \$2,310,000.00 to \$2,440,000.00. Non-refundable bid documents charge: \$100.00, certified check or money order only. Make payable to the New York City School Construction Authority. Bidders must be pre-qualified by the SCA.

Use the following address unless otherwise specified in notice, to secure, examine or submit bid/proposal documents, vendor pre-qualification and other forms; specifications/ blueprints; other information; and for opening and reading of bids at date and time specified above.

School Construction Authority, 30-30 Thomson Avenue Long Island City, NY 11101. Stephanie Lyle (718) 752-5854 slyle@nycsca.org

a15-21

ELECTRICAL SYSTEMS/ROOM CONVERSION -Competitive Sealed Bids – PIN# SCA09-004463-1 – DUE 05-07-09 AT 10:30 A.M. – Lehman HS (Bronx). Project Range: \$3,340,000.00 to \$3,520,000.00. Non-refundable bid documents charge: \$100.00, certified check or money order only. Make checks payable to the New York City School Construction Authority. Bidders must be pre-qualified by the SCA.

Use the following address unless otherwise specified in notice, to secure, examine or submit bid/proposal documents, vendor pre-qualification and other forms; specifications/ blueprints; other information; and for opening and reading of

bids at date and time specified above. School Construction Authority, 30-30 Thomson Avenue Long Island City, NY 11101. Rookmin Singh (718) 752-5843 rsingh@nycsca.org

Construction Related Services

🖝 a17-23

The NYC Department of Transportation (DOT) is now accepting applications from eligible not-for-profit organizations to propose sites for new public plazas. Through this program, DOT will work with selected community partners to build new neighborhood plazas throughout the City. After the plazas are designed and built, the partnering organizations will be responsible for the maintenance, operation and management of the plazas, which may include the operation of a concession by the selected not-for-profit organization. Interested not-for-profit organizations should visit www.nyc.gov/plazas to learn more about the program and to download the program's guidelines and application. Interested not-for-profit organizations may also obtain a copy of the program's guidelines and application by contacting Mr. Vaidila Kungys, Senior President Manager at DOT: Planning and Sustainability, 40 Worth Street, Room 1029, NY, NY 10013, or calling: (212) 442-7154.

Use the following address unless otherwise specified in notice, to secure, examine or submit bid/proposal documents, vendor pre-qualification and other forms; specifications/ blueprints; other information; and for opening and reading of bids at date and time specified above. Department of Transportation, 40 Worth Street, Room 942 New York, NY 10013. Vaidila Kungys (212) 442-7154 plazas@dot.nyc.gov

🖝 a17-30

CANCELLATION: UNSUBSIDIZED BUS SERVICE IN BROOKLYN – Request for Proposals – PIN# 84109BKAD415 – DUE 05-20-09 AT 2:00 P.M. -

CANCELLATION: This Request for Proposals (RFP) is being cancelled to allow the City to develop the RFP further, in order to ensure that the final solicitation is in the best interest of the City and its bus-riding patrons.

DOT's Office of Franchises, Concessions and Consents is soliciting proposals for a non-exclusive franchise for an unsubsidized bus line providing common carrier service to passengers along designated routes between Williamsburg and Borough Park in the Borough of Brooklyn. The initial term of the Franchise Contract will be ten (10) years, followed by an optional renewal period of ten (10) years and a second optional renewal period of five (5) years. The renewals shall be exercised at the sole option of the Department of Transportation.

The Request for Proposals will be available online starting on April 20, 2009, from:

http://www.nyc.gov/html/dot/html/about/rfpintro.shtml.

Hard copies may be obtained:

From April 20 - April 30, 2009, 9:00 A.M. to 3:00 P.M.: Department of Transportation, ACCO Contracts Unit, 40 Worth Street, Room 824A, New York, NY 10013. From May 4 - May 19, 2009, 9:00 A.M. to 3:00 P.M.: Department of Transportation, ACCO Contract Management Unit, 55 Water Street, Ground Floor, New York, NY 10041.

Proposals must be submitted to ACCO Contract Management Unit, Department of Transportation, 55 Water Street, Ground Floor, New York, NY 10041. There will be a preproposal conference on May 11, 2009 at 11:00 A.M. at 40 Worth St, NY, NY. Please contact the Authorized Department Contact for the room number. Attendees are asked to RSVP. Attendance by proposers is optional but strongly recommended.

All inquiries should be submitted in writing and will be answered in writing.

Use the following address unless otherwise specified in notice, to secure, examine or submit bid/proposal documents, vendor pre-qualification and other forms; specifications/ blueprints; other information; and for opening and reading of bids at date and time specified above. Department of Transportation, ACCO Contract Management Unit, 55 Water Street, Ground Floor, New York, NY 10041. 40 Worth Street, Room 940, New York, NY 10013. Owiso Makuku (212) 442-8040, franchises@dot.nyc.gov

a14-24

TRIBOROUGH BRIDGE & TUNNEL AUTHORITY

■ SOLICITATIONS

Goods

PELCO BRAND CCTV EQUIPMENT - Competitive Sealed Bids – PIN# WH1372000000 – DUE 05-07-09 AT 3:00 P.M

• GE FIBER OPTIONS BRAND CCTV EQUIPMENT -Competitive Sealed Bids - PIN# WH1373000000 -DUE 05-06 -09 AT 3:00 P.M.

Use the following address unless otherwise specified in notice, to secure, examine or submit bid/proposal documents, vendor pre-qualification and other forms; specifications/ blueprints; other information; and for opening and reading of bids at date and time specified above. Triborough Bridge and Tunnel Authority, 3 Stone Street Bid Suite, New York, NY 10004. Victoria Warren (646) 252-6101, vprocure@mtabt.org

City Charter, and in accordance with Section 1043 of the Charter and Section PC C102.1 of Appendix C of the New York City Plumbing Code, that the Department of Buildings proposes to add a new Chapter 8000 and Section 8000-01 to Title 1 of the Official Compilation of the Rules of the City of New York.

A public hearing on the proposed rule will be held at the Executive Offices of the Department of Buildings, 280 Broadway, 6th Training Room New York, New York on May 19, 2009 at 9:00 A.M. Written comments regarding the proposed rule may be submitted to Phyllis Arnold, Deputy Commissioner, New York City Department of Buildings, 280 Broadway, New York, New York 10007, on or before May 19, 2009

Written comments and an audio tape of oral comments received at the hearing will be available for public inspection, within a reasonable time after receipt, between the hours of 9:00 A.M. and 5:00 P.M. at the Office of the Commissioner, Executive Offices, Department of Buildings.

Persons who request that a sign language interpreter or other form of reasonable accommodation for a disability be provided at the hearing are asked to notify Phyllis Arnold at the foregoing address by May 1, 2009.

This rule was not included in the agency's regulatory agenda.

Matter <u>underlined</u> is new.

It is proposed to add a new Chapter 8000 and Section 8000-01 to Title 1 of the Rules of the City of New York to read as follows:

> <u>Chapter 8000</u> New York City Plumbing Code

§8000-01 Building water conservation reports, plans and waterless urinals.

Scope. This rule sets forth the criteria for the (a) approval of building water conservation plans in accordance with Section PC C102.1 of Appendix C of the New York City Plumbing Code ("Plumbing Code"), which permits the use of waterless urinals only as part of an approved building water conservation plan.

Compliance. Waterless urinals shall comply with national reference standard ANSI/ASME A112.19.19-2006.

Definitions. For the purposes of this section, the following terms shall have the following meanings:

> Baseline water use. Water use calculated from the minimum number of plumbing fixtures required by the Plumbing Code and all additional fixtures as added by the design and/or as existing in the building, using the maximum flow rates permitted by Section PC 604 of the Plumbing Code and excluding the water-conserving strategies proposed in the building water conservation plan.

> > The calculation for new buildings shall be in accordance with LEED NC Version 2.2, WE Credit 3, using Tables 2 and 5; Table 1 shall be replaced by PC Table 604.4; Tables 3 and 4 are not applicable.

> > (ii) The calculation for existing buildings shall be in accordance with LEED EB Version 2.0, WE Prerequisite 1, using Tables 3 and 4; Table 1 shall be replaced by PC Table 604.4; where existing fixtures are water-conserving, Table 2 shall be replaced by the flow rate listed on the fixture or published by the manufacturer.

Design water use. Baseline water use, except that flow rates shall be the lesser of the manufacturer's published flow rates or the maximum flow rates permitted by Section PC 604 of the Plumbing Code, including all waterconserving strategies proposed in the building water conservation plan.

> The calculation for new buildings shall be in accordance with LEED NC Version 2.2, WE Credit 3, using Tables 2 and 4; Table 1 shall be replaced by PC Table 604.4; Table 3 shall be replaced by the lesser of the manufacturers' published flow rates or the maximum flow rates permitted by PC Table 604.4; Table 5 shall not apply.

EXTERIOR MASONRY – Competitive Sealed Bids – PIN# SCA09-12132D-1 – DUE 04-29-09 AT 2:30 P.M. Project Range: \$2,800,000.00 to \$2,950,000.00. NYC School Construction Authority, Plans Room Window, Room #1046, 30-30 Thomson Avenue, 1st Floor, Long Island City, New York 11101. Non-refundable bid document charge: \$100.00, Certified check or money order only. Make payable to the New York City School Construction Authority. Bidders must be pre-qualified by the SCA.

Use the following address unless otherwise specified in notice, to secure, examine or submit bid/proposal documents, vendor pre-qualification and other forms; specifications/ blueprints; other information; and for opening and reading of bids at date and time specified above.

School Construction Authority, 30-30 Thomson Avenue Long Island City, NY 11101. Stacia Edwards (718) 752-5849 sedwards@nycsca.org

a13-17

TRANSPORTATION

DIVISION OF FRANCHISES, CONCESSIONS AND CONSENTS

SOLICITATIONS

Services (Other Than Human Services)

NON-PROFIT PUBLIC PLAZA OPPORTUNITIES -

Other - PIN# 84109MBAD417 - DUE 06-30-09 AT 5:00 P.M.

– NYC Plaza Program Opportunities

***This is not a job application**

🖝 a17

AGENCY RULES

BUILDINGS

NOTICE

NOTICE OF OPPORTUNITY TO COMMENT ON PROPOSED RULE RELATING TO BUILDING WATER CONSERVATION REPORTS, PLANS AND WATERLESS URINALS

Notice is hereby given pursuant to the authority vested in the Commissioner of Buildings by Section 643 of the New York

The calculation for existing buildings shall be in accordance with LEED EB Version 2.0, WE Prerequisite 1, Table 3, and WE Credit 3, Table 4. Tables 1 in each of the prerequisite and the credit shall be replaced by PC Table 604.4. Flow rates for water-conserving flush and flow fixtures shall be taken from the manufacturers' published flow rates. Other tables in WE Prerequisite 1 and WE Credit 3 shall not apply.

Leadership in Energy and Environmental Design ("LEED"). A set of building standards for sustainability, published by the United States Green Building Council.

LEED NC Version 2.2. LEED for New Construction and Major Renovation ("NC"), Version 2.2, dated October 2007.

LEED EB Version 2.0. LEED for Existing Buildings ("EB"), Version 2.0, dated October 2006.

Waterless urinals. Urinals that discharge (6) into a sanitary drainage system, but are not fed by the potable water supply system.

(d) Application. A registered design professional shall submit, with his or her application for construction document approval, a signed and sealed building water conservation report, which shall include:

> (1)A building water conservation plan, demonstrating the means by which the registered design professional will achieve the water reduction requirements set forth below.

> > New buildings. Potable water (i) consumption, as projected by the design water use, shall be reduced by twenty (20) percent from the baseline water use calculated for the building, excluding irrigation supplied from the building.

(ii) Existing buildings. Potable water consumption, as projected by the design water use, shall be reduced by fifteen (15) percent from the baseline water use calculated for the building, excluding irrigation supplied from the building.

Water conservation measures. (iii) Water conservation measures utilized to achieve the efficiencies set forth in subparagraphs (i) and (ii) of this paragraph may include but are not limited to low-flow fixtures and waterless urinals, fixture sensors or metering controls, and water recycling systems in compliance with Section PC C101 of Appendix C of the Plumbing Code.

Manufacturer's specifications and (2)recommended maintenance procedures for the waterless urinals;

(3)The building owner or tenant's maintenance plan for the waterless urinals; and

A copy of the commissioner's written (4)approval for composting toilets issued pursuant to Section 28-113.2.2 of Title 28 of the New York City Administrative Code as well as a copy of the prior written approval of such toilets for the specific project by the New York City Department of Health and Mental Hygiene.

Changes during design or construction. Any changes (e) made to fixture specifications, occupant usage or other elements of the building water conservation plan or report during either design or construction shall require that a revised plan or report be submitted to the department for approval.

STATEMENT OF BASIS AND PURPOSE

The foregoing rule is proposed pursuant to the authority of the Commissioner of Buildings under Sections 643 and 1043 of the New York City Charter.

This rule sets forth the criteria for the approval of building water conservation plans in accordance with Section PC C102.1 of Appendix C of the New York City Plumbing Code ("Plumbing Code"), which permits the use of waterless urinals only as part of an approved building water conservation plan.

Waterless urinals are one of a number of strategies used to reduce potable water consumption in buildings. Since the city anticipates nearly one million additional residents by 2030 and our water resources and delivery structures have become increasingly fragile and contested by stakeholders in the watershed, all means of reducing potable water consumption must be considered. Such means reflect a set of initiatives of PlaNYC 2030. 🖝 a17 public inspection within a reasonable time after receipt between the hours of 9:00 A.M. and 5:00 P.M. at the Office of the TIP Director.

The proposed rule amendments were included in HPD's 2008-09 Regulatory Agenda.

Persons who request that a sign language interpreter or other form of reasonable accommodation for a disability be provided at the hearing are requested to notify the TIP Director by May 8, 2009.

Section one. Item (3) of subclause (B) of clause (iv) of subparagraph (2) of paragraph (b) of the definition of "commence" contained in subdivision (a) of section 6-09 of Chapter 6 of Title 28 of the Rules of the City of New York is amended to read as follows:

(3) December 28, 2007, all of the multiple dwellings in such multibuilding project shall be deemed to have been completed without undue delay. Where construction is not completed within such thirty-six (36) month period and an architect or professional engineer has certified that such construction was completed without undue delay, the Department will not merely rely on such certification. In order to determine

SPECIAL MATERIALS

whether such construction was, in fact, completed without undue delay, the Department will consider the following factors: (i) the extraordinary size and/or complexity of the construction project; (ii) strikes or other unavoidable labor stoppages of substantial duration and severity; (iii) industrywide shortages of construction materials of substantial duration and severity; [and] (iv) substantial damage to completed construction work caused by fire or other casualty, (v) inability, despite diligent and continuous efforts, to obtain financing for the construction of such project, and (vi) mortgage foreclosure proceedings or other lien enforcement litigation by a lender with regard to such project. In each case, the Department will consider such factors and determine whether construction could reasonably have been completed in a materially shorter period of time.

<u>Statement of Basis and Purpose</u>. These proposed rule amendments address the current crisis in the financial markets by authorizing the Department, when it is determining whether a project has been completed without undue delay, to consider certain financial difficulties such as mortgage foreclosure or the inability to obtain the necessary financing to complete a project.

Commissioner Rafael E. Cestero April 17, 2009

🖝 a17

CITYWIDE ADMINISTRATIVE SERVICES DIVISION OF MUNICIPAL SUPPLY SERVICES

NOTICE

27871172787118

2787118

OFFICIAL FUEL PRICE SCHEDULE NO. 6237 FUEL OIL AND KEROSENE

CONTRACT	ITEM	FUEL/OIL		VENDOR	CHANGE	PRICE
NO.	NO.	TYPE				EFF. 4/13/2009
2887105	2.0	#1DULS	MANH	SPRAGUE ENERGY CORP	+.0234 GAL.	1.9608 GAL.
2887105	3.0	#1DULS	BRONX	SPRAGUE ENERGY CORP		
2887105	4.0	#1DULS	BROOKLYN	SPRAGUE ENERGY CORP		
2887105	5.0	#1DULS	QUEENS	SPRAGUE ENERGY CORP		
2887105	6.0	#1DULS	S.I.	SPRAGUE ENERGY CORP		
2887105	7.0	#1DULS	P/U	SPRAGUE ENERGY CORP	+.0234 GAL.	1.8726 GAL.
2887086	3.0	#1DULSB20	CITY WIDE BY TW	SPRAGUE ENERGY CORP	+.0237 GAL.	1.9925 GAL.
2887086	7.0	#1DULSB20	P/U	SPRAGUE ENERGY CORP	+.0237 GAL.	1.9228 GAL.
2887086	1.0	#1DULSB5	CITY WIDE BY TW	SPRAGUE ENERGY CORP	+.0234 GAL.	1.9073 GAL.
2887086	5.0	#1DULSB5	P/U	SPRAGUE ENERGY CORP	+.0234 GAL.	1.8253 GAL.
2887052	1.0	#2	MANH	RAPID PETROLEUM	+.0234 GAL.	1.4703 GAL.
2887052	4.0	#2	BRONX	RAPID PETROLEUM	+.0234 GAL.	1.4701 GAL.
2887052	7.0	#2	BROOKLYN	RAPID PETROLEUM	+.0234 GAL.	1.4597 GAL.
2887052	13.0	#2	S.I.	RAPID PETROLEUM	+.0234 GAL.	1.5032 GAL.
2887053	10.0	#2	QUEENS	METRO FUEL OIL CORP.	+.0234 GAL.	1.4930 GAL.
2887169	1.0	#2B5	CITY WIDE BY TW	METRO FUEL OIL CORP.	+.0235 GAL.	1.8930 GAL.
2887105	8.0	#2DHS	BARGE M.T.F. 111	SPRAGUE ENERGY CORP	+.0234 GAL.	1.7458 GAL.
2887106	9.0	#2DHS	BARGE WI	METRO FUEL OIL CORP.	+.0234 GAL.	1.6572 GAL.
2887301	1.0	#2DLS		METRO FUEL OIL CORP.		
2887301	3.0	#2DLS	P/U	METRO FUEL OIL CORP.		
2887302	4.0	#2DLS		SPRAGUE ENERGY CORP		
2887105	1.0	#2DULS		SPRAGUE ENERGY CORP		
2887105	1.1	#2DULS	P/U	SPRAGUE ENERGY CORP		
2887301	2.0	#2DULS	BARGE ST GEORGE	METRO FUEL OIL CORP.		
2887086	4.0	#2DULSB20		SPRAGUE ENERGY CORP		
2887087	8.0	#2DULSB20	P/U	METRO FUEL OIL CORP.		
2887086	2.0	#2DULSB5	CITY WIDE BY TW	SPRAGUE ENERGY CORP		
2887105	10.0	#2DULSB5		SPRAGUE ENERGY CORP		
2887159	6.0	#2DULSB5	P/U	METRO FUEL OIL CORP.		
2887274	7.0	#2DULSDISP	DISPENSED	SPRAGUE ENERGY CORP		
2887052	2.0	#4	MANH	RAPID PETROLEUM	+.0391 GAL.	
2887052	5.0	#4	BRONX	RAPID PETROLEUM	+.0391 GAL.	
2887052	8.0	#4	BROOKLYN	RAPID PETROLEUM	+.0391 GAL.	
2887052	14.0	#4	S.I.	RAPID PETROLEUM	+.0391 GAL.	
2887053	11.0	#4	QUEENS	METRO FUEL OIL CORP.	+.0391 GAL.	
2887052	3.0	#6	MANH	RAPID PETROLEUM	+.0495 GAL.	
2887052	6.0	#6	BRONX	RAPID PETROLEUM	+.0495 GAL.	
2887052	9.0	#6	BROOKLYN	RAPID PETROLEUM	+.0495 GAL.	
2887052	15.0	#6	S.I.	RAPID PETROLEUM	+.0495 GAL.	
2887054	12.0	#6	QUEENS	CASTLE OIL CORPORATION		
2787347	1.0	JETA	FLOYD BENNETT	SPRAGUE ENERGY CORP		
			AL FUEL PRICE S FUEL OIL, PRIME	CHEDULE NO. 6238		
CONTRACT	ITEM	FUEL/OIL		VENDOR	CHANGE	PRICE
NO.	NO.	TYPE		DA GIRIG ENERGY	000 / 017	EFF. 4/13/2009
2787117	1.0	#2 MANH #2 BRONX	-	PACIFIC ENERGY		1.5496 GAL.
2787117	79.0			PACIFIC ENERGY	+.0234 GAL.	1.5496 GAL.

HOUSING PRESERVATION & DEVELOPMENT

NOTICE

Notice of Opportunity to Comment On Proposed Rules Governing Tax Exemption under §421-a of the Real Property Tax Law

NOTICE IS HEREBY GIVEN PURSUANT TO THE AUTHORITY VESTED IN THE Commissioner of Housing Preservation and Development by §1802 (6) (c) and in accordance with the requirements of §1043 of the New York City Charter that the Department of Housing Preservation and Development intends to modify the rules governing tax exemption under §421-a of the Real Property Tax Law of the State of New York. Additions to the rules are underlined and proposed deletions are [bracketed].

Written comments regarding these rules may be sent to the Department of Housing Preservation and Development, Attention: Elaine Toribio, TIP Director, 100 Gold Street, Room 9S-9, New York, New York 10038, on or before May 21, 2009. A public hearing will be held from 1:00 P.M. to 4:00 P.M. on Thursday, May 21, 2009, at 100 Gold Street, 9th floor, Room 9P-10, New York, New York. Persons seeking to testify are requested to notify the TIP Director at the foregoing address. Written comments and an audiotape of oral comments received at the hearing will be available for

	1.0		111 11 111		1.020 T OILL.	1.0100 OILL.	
7	79.0	#2	BRONX	PACIFIC ENERGY	+.0234 GAL.	1.5496 GAL.	
7	157.0	#2	QNS.,BROOKLYN & S.I.	PACIFIC ENERGY	+.0234 GAL.	1.5486 GAL.	
3	235.0	#4	CITY WIDE BY TW	EAST COAST PETROLEUM	+.0391 GAL.	1.5402 GAL.	
3	236.0	#6	CITY WIDE BY TW	EAST COAST PETROLEUM	+.0495 GAL.	1.5274 GAL.	

OFFICIAL FUEL PRICE SCHEDULE NO. 6239 FUEL OIL AND REPAIRS

CONTRACT NO.	ITEM NO.	FUEI TYPE		VENDOR	CHANGE	PRICE EFF. 4/13/2009
2787112	1.0	#2	MANH	SJ FUEL CO. INC.	+.0234 GAL.	1.4276 GAL.
2787113	79.0	#2	BRONX	PACIFIC ENERGY	+.0234 GAL.	1.3722 GAL.
2787114	157.0	#2	QNS., BROOKLYN & S.I.	NU WAY FUEL OIL	+.0234 GAL.	1.5432 GAL.
2787115	234.0	#4	CITY WIDE BY TW	EAST COAST PETROLEUM	+.0391 GAL.	1.4962 GAL.

OFFICIAL FUEL PRICE SCHEDULE NO. 6240 GASOLINE

CONTRACT NO.	ITEM NO.	FUEL/(TYPE	DIL	VENDOR	CHANGE	PRICE EFF. 4/13/2009
2687312	1.0	E70	CITY WIDE BY TW	SPRAGUE ENERGY CORF	P0074 GAL.	1.9259 GAL.
2687312	2.0	E85	CITY WIDE BY TW	SPRAGUE ENERGY CORF	P. N/A GAL.	1.9668 GAL. (A)
2787192	7.0	PREM	CITY WIDE BY TW	METRO TERMINALS	+.0392 GAL.	1.6924 GAL.
2887274	6.0	PREM	CITY WIDE BY VEHICLE	SPRAGUE ENERGY CORF	P. +.0392 GAL.	1.9259 GAL.
2787192	1.0	U.L.	CITY WIDE BY TW	METRO TERMINALS	+.0527 GAL.	1.5114 GAL.
2887274	1.0	U.L.	MANH P/U BY VEHICLE	SPRAGUE ENERGY CORF	P. +.0527 GAL.	1.8825 GAL.
2887274	2.0	U.L.	BX P/U BY VEHICLE	SPRAGUE ENERGY CORF	P. +.0527 GAL.	1.7825 GAL.
2887274	3.0	U.L.	BR P/U BY VEHICLE	SPRAGUE ENERGY CORF	P. +.0527 GAL.	1.7825 GAL.
2887274	4.0	U.L.	QNS P/U BY VEHICLE	SPRAGUE ENERGY CORF	P. +.0527 GAL.	1.7825 GAL.
2887274	5.0	U.L.	S.I. P/U BY VEHICLE	SPRAGUE ENERGY CORF	P. +.0527 GAL.	1.7825 GAL.

Notes: (A): E85 Fuel (Ethanol 85% / Unleaded Gas 15%) pricing is effective April 15, 2009

CITY PLANNING	9 10
NOTICE	$12 \\ 21$
	1 00

Substantial Amendment to the 2008 Consolidated Plan 12-day Public Comment Period Addendum - Homelessness Prevention and Rapid Re-Housing Program

Pursuant to the Title XII of the American Recovery and Reinvestment Act of 2009 ("ARRA" or the "Recovery Act") the City of New York announces the 12-day public comment period for the substantial amendment to the 2008 Consolidated Plan: Addendum - Homelessness Prevention and Rapid Re-Housing Program (HPRP).

The Public Comment period will begin Thursday, April 30 and end Monday, May 11, 2009.

The HPRP was created by Congress to provide grants to States and localities to provide financial assistance and services to either prevent individuals and families from becoming homeless or help those are experiencing homelessness to be quickly re-housed and stabilized. The City of New York is expected to receive approximately \$73,929,700 in HPRP funds.

Under existing U.S. Department of Housing and Urban Development (HUD) Consolidated Plan citizen participation regulations, substantial amendments to an approved Plan are required to undergo a 30-day comment period. However, in order to expedite the localities receiving the funds, Congress has waived this regulation and requires the Program to undergo only a 12-day public review period instead.

All comments received at the end of the comment period (close of business) will be summarized and the City's responses incorporated into the 2008 Consolidated Plan amendment addendum for submission to HUD.

The City of New York must submit the amendment to HUD by May 18, 2009 in order to be eligible to receive its allocation.

Copies of the 2008 Consolidated Plan - Addendum: Homelessness Prevention and Rapid Re-Housing Program (HPRP) will be made available at: The City Planning Bookstore, 22 Reade Street, New York, NY (10:00 A.M. - 4:00 P.M., Mon. - Fri.).

In addition, on Thursday, April 30, 2009 at 10:00 A.M. an Adobe PDF version of the amendment will be available for free downloading from the internet via both the Department of Homeless Services' and the Department of City Planning's websites at: www.nyc.gov/dhs and www.nyc.gov/planning, respectively.

Question and comments may be directed to: Bill Distefano Director of Planning, Development and Grants Division of Prevention, Policy and Planning NYC Department of Homeless Services 33 Beaver Street, Room 2011, New York, NY 10007 Phone: 212-232-0563 Email: bdistefa@dhs.nyc.gov

The City of New York: Amanda M. Burden, FAICP, Director, Department of City Planning Robert V. Hess, Commissioner, Department of Homeless Services

a16-30

COMPTROLLER

NOTICE

<u>NAME</u> ABRAMS

ADESANYA

AMELYANCHYK

NOTICE OF ADVANCE PAYMENT OF AWARDS PURSUANT TO THE STATUTES IN SUCH cases made and provided, notice is hereby given that the Comptroller of the City of New York, will be ready to pay, at 1 Centre St., Rm. 629, New York, NY 10007 on April 21, 2009, to the person or persons legally entitled an amount as certified to the Comptroller by the Corporation Counsel on damage parcels, as follows:

Damage Parcel No.	Block	Lot
9	3544	25
10,10A	3544	43
12	3545	41
21,21A	3550	15
22,22A	3551	P/O 116
23,23A	3551	115
24,24A	3551	113
25,25A	3551	112
26	3551	14
37	3551	8
29	3551	56
30	3551	53

Acquired in the proceeding, entitled: New Creek Bluebelt, Phase 3 subject to any liens and encumbrances of record on such property. The amount advanced shall cease to bear interest on the specified date above.

> William C. Thompson, Jr. Comptroller

POLICE

■ NOTICE

The New York City Police Department (NYPD) is currently accepting applications for permits for the 2009 Arterial Tow Program selection process. Applications are available and may be picked up from May 4, 2009 to May 18, 2009 between the hours of 9:00 A.M. and 5:00 P.M., Monday through Friday, at 315 Hudson Street, 3rd Floor, New York, NY 10013. Or you may download applications by visiting the City Record Website http://a856-internet.nyc.gov/nycvendoronline/ VendorShort/asp/VendorMenu.asp and follow the links to NYPD solicitations. Note: The applications will not be available for download until May 4, 2009. Completed applications will be accepted from July 6, 2009 to July 10, 2009 between the hours of 9:00 A.M. and 5:00 P.M. at 315 Hudson Street, 3rd Floor, New York, NY 10013. Completed applications are due no later than July 10, 2009 at 5:00 P.M. Any inquiries regarding this solicitation must be directed to Mr. Frank Bello, Agency Chief Contracting Officer, NYPD Contract Administration Unit, via email at frank.bello@nypd.org or via fax at (646) 610-5129 on or before May 18, 2009.

a1-m18

a7-21

TRANSPORTATION

DIVISION OF FRANCHISES, CONCESSIONS AND
CONSENTS
NOTICE

PUBLIC NOTICE OF A CONCESSION OPPORTUNITY FOR THE OPERATION, MANAGEMENT AND MAINTENANCE OF PEDESTRIAN PLAZAS LOCATED ON BROADWAY AND 6th AVENUE, BETWEEN 33rd AND 36TH STREETS, BOROUGH OF MANHATTAN

Pursuant to the Concession Rules of the City of New York, the Department of Transportation ("DOT") intends to enter into a concession for the operation, management, and maintenance of pedestrian plazas located on Broadway and 6th Avenue between 33rd and 36th Streets, Borough of Manhattan, including through DOT-approved events, sponsorships, and subconcessions providing for the sale of any of the following: prepared food, flowers, locally grown produce or locally manufactured products, merchandise that promotes the neighborhood or the concessionaire, or other similar merchandise. The concessionaire shall issue solicitations in the basic form of a Request for Proposals to select entities to operate and manage such subconcessions. The selection of the entities to portate and manage the subconcessions will be subject to DOT's approval.

The concession agreement will provide for one (1) nine-month term, followed by one (1) five-year and four (4) one-year renewal options. The renewal options shall be exercisable at DOT's discretion. Any revenue received by the concessionaire in excess of both the amount attributable to maintenance of the pedestrian plazas and reasonable administrative costs shall be paid to DOT for the City's General Fund.

EFF DATE

03/08/09

01/11/09

03/01/09

PROV

YES

YES

NO

DOT has identified the 34th Street Partnership as a potential concessionaire, but DOT will consider additional expressions of interest from other potential not for profit concessionaires for the operation, management, and maintenance of pedestrian plazas located on Broadway and 6th Avenue between 33rd and 36th Streets, Borough of Manhattan. In order to qualify, interested organizations should have demonstrated experience in the management, operation and maintenance of publicly-accessible facilities, including but not limited to programming/events management and concession or retail operation/management.

Not for profit organizations may express interest in the proposed concession by contacting Andrew Wiley-Schwartz, Assistant Commissioner for Public Spaces by email at <u>awileyschwartz@dot.nyc.gov</u> or in writing at 40 Worth Street, 10th Floor, New York, NY 10013 by May 12, 2009. Mr. Wiley-Schwartz may also be contacted with any questions relating to the proposed concession by email or by telephone at (212) 442-7462.

Please note that the New York City Comptroller is charged with the audit of concession agreements in New York City. Any person or entity that believes that there has been unfairness, favoritism or impropriety in the concession process should inform the Comptroller, Office of Contract Administration, 1 Centre Street, New York, New York 10007, telephone number (212) 669-2323.

a10-23

PUBLIC NOTICE OF A CONCESSION OPPORTUNITY FOR THE OPERATION, MANAGEMENT AND MAINTENANCE OF PEDESTRIAN PLAZAS LOCATED ON BROADWAY AND 7TH AVENUE BETWEEN 41st AND 47TH STREETS, BOROUGH OF MANHATTAN

Pursuant to the Concession Rules of the City of New York, the Department of Transportation ("DOT") intends to enter into a concession for the operation, management, and maintenance of pedestrian plazas located on Broadway and 7th Avenue between 41st and 47th Streets, Borough of Manhattan, including through DOT-approved events, sponsorships, and subconcessions providing for the sale of any of the following: prepared food, flowers, locally grown produce or locally manufactured products, merchandise that promotes the neighborhood or the concessionaire, or other similar merchandise. The concessionaire shall issue solicitations in the basic form of a Request for Proposals to select entities to operate and manage such subconcessions. The selection of the entities to operate and manage the subconcessions will be subject to DOT's approval.

The concession agreement will provide for one (1) nine-month term, followed by one (1) five-year and four (4) one-year renewal options. The renewal options shall be exercisable at DOT's discretion. Any revenue received by the concessionaire in excess of both the amount attributable to maintenance of the pedestrian plazas and reasonable administrative costs shall be paid to DOT for the City's General Fund.

DOT has identified the Times Square Alliance as a potential concessionaire, but DOT will consider additional expressions of interest from other potential not for profit concessionaires for the operation, management, and maintenance of pedestrian plazas located on Broadway and 7th Avenue between 41st and 47th Streets, Borough of Manhattan. In order to qualify, interested organizations should have demonstrated experience in the management, operation and maintenance of publicly-accessible facilities, including but not limited to programming/events management and concession or retail operation/management. Not for profit organizations may express interest in the proposed concession by contacting Andrew Wiley-Schwartz, Assistant Commissioner for Public Spaces by email at awileyschwartz@dot.nyc.gov or in writing at 40 Worth Street, 10th Floor, New York, NY 10013 by May 12, 2009. Mr. Wiley-Schwartz may also be contacted with any questions relating to the proposed concession by email or by telephone at (212) 442-7462.

Please note that the New York City Comptroller is charged with the audit of concession agreements in New York City. Any person or entity that believes that there has been unfairness, favoritism or impropriety in the concession process should inform the Comptroller, Office of Contract Administration, 1 Centre Street, New York, New York 10007, telephone number (212) 669-2323.

VIOLA

VIKTAR

OLUWATOY O

FIRE DEPARTMENT FOR PERIOD ENDING 03/20/09

			TITLE					1 2
NAME			NUM	SALARY	ACTION	PROV	EFF DATE	
ALAM	ABU	м	31661	\$38285.0000	RETIRED	NO	07/26/07	
BIONDI	JOHN	А	70310	\$73546.0000	RETIRED	NO	03/05/09	
CARVER	CHRISTOP	в	71060	\$65115.0000	INCREASE	NO	03/01/09	
CONOWAY	MARK	н	70314	\$76226.0000	INCREASE	YES	12/15/08	
DENIGRIS	SEAN	Ρ	70310	\$36400.0000	RESIGNED	NO	11/21/07	
HYDO	WILLIAM	N	70365	\$104081.0000	RETIRED	NO	03/01/09	
INNISS	KEITH	н	31661	\$43568.0000	DECEASED	NO	02/28/09	
JACK	GISELLE		10124	\$48476.0000	RESIGNED	YES	03/08/09	
JOHNSON	ROBERT	Е	70310	\$73546.0000	RETIRED	NO	03/08/09	1
LEON DE CHECO	DAISY	D	10124	\$21.0400	APPOINTED	YES	03/08/09	
PARISH	CENTIA		10251	\$32443.0000	APPOINTED	YES	03/08/09	
PONICKLY	AGATHA		10124	\$47584.0000	APPOINTED	YES	03/08/09	
PRESSLER	RICHARD	Α	71060	\$65115.0000	INCREASE	NO	03/01/09	
ROBERTS	WILLIAMS		92575	\$94548.0000	PROMOTED	NO	12/19/08	
ROHAN	ROBERT	Е	70392	\$82372.0000	RETIRED	NO	03/11/09	1
ROONEY	JOSEPH	J	71010	\$50127.0000	RETIRED	NO	03/02/09	
SMITH	MALISSA		12158	\$37111.0000	APPOINTED	YES	01/15/09	
								Ι.
			ADMIN	FOR CHILDREN'S S	VCS			
			FOR PE	RIOD ENDING 03/2	0/09			

<u>SALARY</u> \$44691.0000

\$68087.0000

\$42354.0000

ACTION INCREASE

INCREASE

APPOINTED

TITLE

<u>NUM</u> 52366

52633

60910

101070	~~~~		52366	\$41151.0000	100011000		03/10/09
ARAUJO BAILEY	SUSANA JO-ANN	г	52366 52366	\$41151.0000 \$44691.0000	APPOINTED INCREASE	NO YES	03/08/09
		ь					
BEYDERMAN	IRINA		52304	\$33632.0000	APPOINTED	NO	03/01/09
BLACKBURNE	FRANCINE		52633	\$68087.0000	RETIRED	YES	03/06/09
BLACKBURNE	FRANCINE	_	52369	\$45793.0000	RETIRED	NO	03/06/09
BOXHILL	BERYL	А	52366	\$44691.0000	INCREASE	YES	03/08/09
BRATCHER	ILLENE	м	52366	\$44691.0000	INCREASE	YES	03/08/09
BRIGGS	CASHANA	S	52366	\$44691.0000	INCREASE	YES	03/08/09
BROWN	CONSTANT		52366	\$44691.0000	INCREASE	YES	03/08/09
BRYCE	SHEREE	J	52366	\$44691.0000	INCREASE	YES	03/08/09
CAMPBELL	JILL	Α	52366	\$44691.0000	INCREASE	YES	03/08/09
CAPERS	TYESHA		52366	\$44691.0000	INCREASE	YES	03/08/09
COLE	VERNICE		56093	\$38677.0000	RESIGNED	YES	03/08/09
COLLADO	KRYSTLE	М	52366	\$44691.0000	INCREASE	YES	03/08/09
DAUGHTRY	ANIKA	J	52366	\$41151.0000	APPOINTED	NO	03/10/09
DAVIS	ROCHELLE	А	52366	\$44691.0000	INCREASE	YES	03/08/09
DEPAULIS	JACIE		52633	\$68087.0000	INCREASE	YES	02/22/09
DEUTSCH	JOSHUA	Α	30087	\$66428.0000	RESIGNED	YES	02/13/09
DUBROWSKY	NICHOLAS		30087	\$49169.0000	DECREASE	YES	02/08/09
DUNHAM	RONELL	Ρ	52366	\$41151.0000	APPOINTED	NO	03/10/09
FANFAN	JENNIFER	А	52366	\$44691.0000	INCREASE	YES	03/08/09
FELDER	PAULA	М	52613	\$45791.0000	APPOINTED	YES	12/07/08
FRANCIS	MARIA	А	52366	\$44691.0000	INCREASE	YES	03/08/09
GLASGOW	ROBIN	N	52366	\$41151.0000	TERMINATED	NO	03/13/09
GUZMAN	MARIA	D	52366	\$44691.0000	INCREASE	YES	03/08/09
HOWARD	BARBARA		52633	\$68087.0000	INCREASE	YES	02/22/09
HUNTER	MICAH	С	52366	\$44691.0000	INCREASE	YES	03/08/09
JOHNSON	NIA	S	52366	\$44691.0000	INCREASE	YES	03/08/09
JOSEPH	YVONNE	м	52366	\$44691.0000	INCREASE	YES	03/08/09
LAUGHLIN	MARK	А	30087	\$49169.0000	DECREASE	YES	02/08/09
LAWRENCE	ZAKIYYAH	Y	52366	\$44691.0000	INCREASE	YES	03/08/09
LAZARO	LISETTE		52633	\$65468.0000	DECREASE	NO	01/20/09
LEIBEL	JESSICA	А	52366	\$44691.0000	INCREASE	YES	03/08/09
LEWIS	GESSY		52633	\$68087.0000	INCREASE	NO	01/20/09
LIS-JOHNSON	KATARZYN	А	52366	\$44691.0000	INCREASE	YES	03/08/09
LOUISSAINT	NATARSKY	-	52366	\$44691.0000	INCREASE	YES	03/08/09
MCCALLA	LASHAUN	м	52366	\$44691.0000	INCREASE	NO	03/08/09
						-	

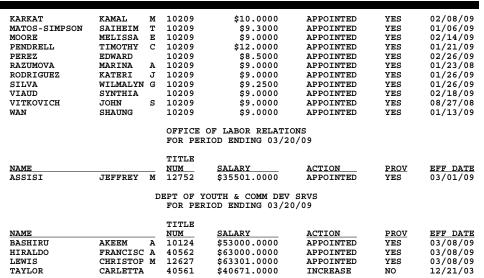
CARTHY DERMOTT	LINDA W 3 WINSOME D 1	0087 0056	\$63873.0000 \$78294.0000	RESIGNED RESIGNED	YES YES	03/04/09 03/08/09	ROBERTS ROBINSON	MITCHELL BETTY	10124 10124	\$42510.0000 \$40052.0000	DISMISSED RETIRED	NO NO	03/03/ 12/28/
LNE	LOIS A 3	2366 0087	\$41151.0000 \$74053.0000	APPOINTED RESIGNED	NO YES	03/05/09 06/01/08	RODRIGUEZ RUIZ	SARA MIGUEL A	10104 10104	\$30603.0000 \$34172.0000	APPOINTED RETIRED	NO NO	03/08/ 03/14/
VASSEGHI	PASHAN 3	2633 0087 2366	\$68087.0000 \$58806.0000 \$44691.0000	INCREASE RESIGNED INCREASE	YES YES YES	02/22/09 03/25/08 03/08/09	SARMIN SEATON SEGGERS	FARJANA KARLEEN E MICHELLE	11702 10104 10104	\$23903.0000 \$30603.0000 \$30603.0000	APPOINTED APPOINTED DISMISSED	NO NO YES	03/08/ 03/08/ 03/04/
RMAN	LIZABETH 5	2366 2626	\$44691.0000 \$48227.0000	INCREASE	YES	03/08/09 07/20/08	SEVERE	ALLAN GERALDIN	40517 52304	\$52223.0000 \$39053.0000	APPOINTED RETIRED	NO NO	03/08/ 03/01/
ARE	ADZUA B 5	2304 2304	\$38677.0000 \$33632.0000	APPOINTED APPOINTED	YES	11/30/08 03/01/09	STRIDIRON SWANSON	ENEISHEA VALERIE L	10104 13632	\$30603.0000 \$88662.0000	APPOINTED DECREASE	NO NO	03/08/ 02/24/
RRY	YVETTE L 5	2366 2366	\$44691.0000 \$44691.0000	INCREASE INCREASE	YES	03/08/09 03/08/09	THOMAS VAUGHN FLEMING	PEARLIE MATTIE L	10251 10251	\$34172.0000 \$30709.0000	RETIRED DECEASED	NO YES	03/05/ 03/03/
ILIPPEAUX	MARIE C 1	2366 0056 2366	\$44691.0000 \$135500.0000	INCREASE INCREASE APPOINTED	YES YES NO	03/08/09 02/24/09 03/10/09	VELEZ VIGLIS	VERONICA SPIREDOU ANDENE G	10251 30087 70810	\$32623.0000 \$74053.0000 \$29096.0000	INCREASE INCREASE	YES YES NO	03/08/ 01/18/ 03/01/
PE	RENEE L 5	2366 2366 2366	\$41151.0000 \$44691.0000 \$44691.0000	INCREASE INCREASE	YES YES	03/08/09 03/08/09	WARREN WHITE WILLIAMS	ANDENE G GLORIA JOSEPH P	10104 80609	\$29098.0000 \$30603.0000 \$28998.0000	APPOINTED APPOINTED RESIGNED	NO NO YES	03/09/ 07/07/
BINSON	STACEY M 5	2366 2366	\$44691.0000 \$44691.0000 \$44691.0000	INCREASE	YES	03/08/09 03/08/09	WILLIAMS	KELLY KIA K	10104 52314	\$30603.0000 \$34365.0000	APPOINTED	NO YES	03/08/ 03/08/
Y	SUSHMITA 3	0087 2366	\$51136.0000 \$44691.0000	RESIGNED	YES	03/04/08 03/08/09	WILLIAMS	MARY SHARON D	10251 10104	\$33928.0000 \$35194.0000	INCREASE APPOINTED	YES	03/08/ 03/08/
RCIA	MARYANN D 5	2366 0087	\$41151.0000 \$51136.0000	APPOINTED RESIGNED	NO YES	03/10/09 03/22/08	WILLIAMS WILSON-ROZIER	THERESA A SANDRA S		\$63301.0000 \$47563.0000	INCREASE INCREASE	YES NO	03/08/ 03/08/
ANO	LORI A 6	5005 0910	\$99604.0000 \$42354.0000	DECREASE APPOINTED	YES NO	03/01/09 12/31/08	WOODS II WOODY	KEVIN E WARREN J	10104 11702	\$30603.0000 \$23903.0000	APPOINTED APPOINTED	NO NO	03/08/ 03/08/
ERRITT-PERRY	MONIFA F 53	2627 2633	\$65833.0000 \$68087.0000	RESIGNED INCREASE	NO YES	02/11/09 02/22/09	WRIGHT YAN	SHAREETA BRENDA	10104 10104	\$30603.0000 \$30603.0000	APPOINTED APPOINTED	NO NO	03/08/ 03/08/
то	JOHNNY M 5	2366 2366	\$41151.0000 \$47655.0000	APPOINTED RESIGNED	NO YES	03/05/09 02/26/09	YARBROUDY YEREMENKO	JOSEPH A LARYSA	91717 10104	\$329.0000 \$30603.0000	APPOINTED APPOINTED	NO NO	03/01/ 03/08/
BRYAN	CURTIS R 5	0080 2366 2370	\$33491.0000 \$44691.0000 \$58463.0000	APPOINTED INCREASE RETIRED	NO YES NO	03/08/09 03/08/09 09/10/08				OF HOMELESS SERVE RIOD ENDING 03/20			
YLOR	ANTHEA A 5		\$68087.0000 \$50439.0000	INCREASE	YES	01/11/09 03/03/09			TITLE		,		
EKU	DENISE 5	2366 2367	\$47655.0000 \$54803.0000	RESIGNED RETIRED	NO NO	03/03/09 03/07/09	NAME BASS	STEPHEN N	<u>NUM</u> 10026	<u>SALARY</u> \$120453.0000	ACTION INCREASE	<u>PROV</u> NO	<u>EFF D</u> 03/01/
RLEY	ALISON M 3	2366 0087	\$44691.0000 \$67059.0000	INCREASE RESIGNED	YES YES	03/08/09 02/23/08	CALDERON COCKBURN	CHRISTIA G TIMOTHY R	70810 56094	\$34207.0000 \$43283.0000	APPOINTED RESIGNED	NO YES	12/29/ 02/22/
RDEN	MADELINE D 52	6095 2366	\$58320.0000 \$41151.0000	INCREASE APPOINTED	YES NO	11/16/08 03/10/09	DORAN EDWARDS	CODY A GEORGE S	30086 91830	\$52483.0000 \$245.0000	RESIGNED DISMISSED	YES NO	02/25/ 01/10/
	KIMBERLY B 53 SHAMAR H 53	2366 2366	\$44691.0000 \$44691.0000	INCREASE INCREASE	YES YES	03/08/09 03/08/09	ELLIS GALLOZA	PRINCE EVELYN A	80184 52304	\$63648.0000 \$38677.0000	APPOINTED APPOINTED	NO YES	12/29/ 12/14/
			OF SOCIAL SERVI LOD ENDING 03/20				GIBBS GOUGH HECHTER	FRANCINE BIRDENA STEVEN I	10124 52304 31113	\$53339.0000 \$38677.0000 \$33638.0000	APPOINTED RESIGNED RESIGNED	YES NO NO	08/06/ 02/19/ 03/03/
		ITLE	IOD ENDING 03/20	703			KAIGH LEONHARDT	EDWARD J JAMES A	30087 31662	\$58806.0000 \$60384.0000	RESIGNED RESIGNED	YES	11/05/ 08/07/
<u>ME</u> RONSON	N	<u>UM</u> 0087	<u>SALARY</u> \$74053.0000	ACTION INCREASE	<u>prov</u> Yes	<u>EFF DATE</u> 10/26/08	MOORE REYNOLDS	BARTHOLO S ROBERT	91212 70815	\$176.5600 \$45385.0000	APPOINTED RETIRED	NO YES	06/02/ 03/06/
00	DAHAN K 1	3632 2304	\$75662.0000 \$33632.0000	APPOINTED	NO NO	03/02/09 02/23/09	ROBINSON TINDLE	CHARLES E MONICA M	70810 70810	\$29096.0000 \$29096.0000	RESIGNED	NO NO	03/03, 12/29,
XANDER	STACY A 1 NAJMA 3	0104 0087	\$30603.0000 \$66428.0000	APPOINTED INCREASE	NO YES	03/08/09 10/12/08		-	DEPAR	MENT OF CORRECT	ION		
EN	SHIRLEY P 12 YVES 52	3611 2316	\$46030.0000 \$48360.0000	TERMINATED DISMISSED	NO NO	03/13/09 01/27/09			FOR PE	RIOD ENDING 03/20			
UE	RUSI V 1	0104 0124	\$30603.0000 \$42510.0000	APPOINTED INCREASE	NO YES	03/08/09 03/08/09	NAME		TITLE NUM	SALARY	ACTION	PROV	EFF D
NISTER	AISHA L 1	2304 0104 2015	\$35543.0000 \$30603.0000 \$30152.0000	INCREASE APPOINTED	NO NO	02/22/09 03/08/09 03/04/09	BOLDEN BOYD BROCK	BENJAMIN D TAFAUN D TBACY B	70410 70410 70410	\$70717.0000 \$70717.0000 \$70717.0000	DECEASED RETIRED BETIRED	NO NO	03/05 03/01
ROW		2015 0124 2314	\$30152.0000 \$42510.0000 \$34635.0000	DISMISSED INCREASE RESIGNED	NO YES YES	03/04/09 03/01/09 03/05/09	BROCK BUTTACAVOLI CAPELLUPO	TRACY B PHILIP M STEVEN J	70410 70410 70410	\$70717.0000 \$70717.0000 \$70717.0000	RETIRED RETIRED RETIRED	NO NO NO	03/02, 03/10, 03/01,
KFORD		1702	\$27488.0000 \$30603.0000	APPOINTED APPOINTED	NO NO	03/08/09 03/08/09	CLARK	HARRY MICHELLE S	70410 70467 70410	\$90673.0000 \$90673.0000 \$70717.0000	RETIRED RETIRED RETIRED	NO NO NO	03/02
ĸ	JARED 1	2627 0250	\$64050.0000 \$23902.0000	APPOINTED TERMINATED	YES	03/08/09 03/12/09	COBERG	ELIZABET A	70410 70467 70410	\$90673.0000 \$70717.0000	RETIRED	NO NO	03/01
MELL	MARGARET 5	2316 2314	\$48470.0000 \$35947.0000	RETIRED	YES	03/14/09 03/14/09	CREO	STEPHEN F LAWRENCE R	91915 91628	\$296.8700 \$342.0000	PROMOTED	NO NO	01/29
UAL	LEONARD W 1		\$69041.0000 \$30603.0000	INCREASE APPOINTED	YES	03/01/09 03/08/09	ELKIND FIGUEROA	STEVEN A EUGENE B	70410 70410	\$70717.0000 \$70717.0000	RETIRED	NO NO	03/01 03/02
	MAYRA E 1		\$30603.0000 \$30603.0000	APPOINTED APPOINTED	NO NO	03/08/09 03/08/09	GRIFFITHS HENRY	VERONA H MELISSA	90210 70410	\$33556.0000 \$70717.0000	RETIRED APPOINTED	YES NO	03/12 02/23
FER	MICHAEL D 9	002A 1722	\$71058.0000 \$210.7000	RESIGNED APPOINTED	YES NO	08/28/08 03/02/09	JACK LETZTER	GISELLE JAY D	10124 70410	\$53323.0000 \$70717.0000	APPOINTED RETIRED	YES NO	03/08 03/01
NG	HSIU CHI 1	0050 0104	\$59248.0000 \$30603.0000	RESIGNED APPOINTED	YES	01/30/09 03/08/09	LOPEZ LUNDY	VICTOR M RONY F	91212 70410	\$38919.0000 \$70717.0000	APPOINTED RETIRED	NO NO	12/16 03/02
W	ERIC 3	0122 0087 0104	\$53216.0000 \$53102.0000	APPOINTED DECREASE	NO YES	02/08/09 03/01/09	MCKAY MELE MOODE	STACEY S THOMAS	70410 70410 70410	\$70717.0000 \$70717.0000 \$70717.0000	RESIGNED RETIRED	NO NO	03/06
RKE	MARTHA A 1 KATHRINE A 1 SHELIA T 1	0104	\$38586.0000 \$30603.0000 \$30603.0000	RETIRED APPOINTED APPOINTED	NO NO NO	10/25/08 03/08/09 03/08/09	MOORE MYRIE NERIS	JAMES E GLENIS J WILLIAM D	70410 70410 70410	\$70717.0000 \$70717.0000 \$38809.0000	RETIRED DECEASED RESIGNED	NO NO NO	03/12 03/07 02/24
Е	VERNICE 1	0104 0124	\$39840.0000 \$47563.0000	APPOINTED	NO NO NO	03/08/09 03/08/09	O'CONNOR OLANIYI	ROBERT H ROSE O	91212 30081	\$42111.0000 \$38443.0000	APPOINTED	NO NO YES	12/16
PER	SHEREEMA L 1		\$30603.0000 \$68021.0000	APPOINTED	NO NO	03/08/09 03/01/09	PARRIS PRIDE	ROGER MELISSA E	10026 12627	\$106380.0000 \$65833.0000	DECREASE	YES YES	03/02/ 12/28/
RERI	JAMIE 9	0104 0702	\$30603.0000 \$176.5600	APPOINTED INCREASE	NO YES	03/08/09 01/18/09	PRIDE RAMIREZ	MELISSA E FREDDY X	60947 70410	\$40138.0000 \$70717.0000	APPOINTED RETIRED	NO NO	12/28 03/02
IS	ANDREA V 5	0104 2314	\$30603.0000 \$41996.0000	APPOINTED INCREASE	NO YES	03/08/09 03/08/09	REVAN RIVERS	PERNELL O CECIL E	70410 70410	\$70717.0000 \$70717.0000	RETIRED RESIGNED	NO NO	03/02/ 03/14/
IS	SHANNON N 1	0104 0251	\$30603.0000 \$33928.0000	APPOINTED INCREASE	NO YES	03/08/09 07/27/08	SERVANCE SHACKLEFORD	SHARION D KAREN V	70410 70467	\$70717.0000 \$75363.0000	RETIRED RETIRED	NO NO	03/02, 03/01,
ORBE	EDWARD 1	002A 0124	\$68365.0000 \$42510.0000	INCREASE INCREASE	YES YES	01/04/09 03/08/09	SHEEHY SMITH	GEORGE RASHID	70410 10209	\$70717.0000 \$10.2600	RETIRED RESIGNED	NO YES	03/01
NIS	LATOYA A 1		\$37352.0000 \$30603.0000	APPOINTED APPOINTED	NO NO YES	03/08/09 03/08/09	TERRIER VELEZ	KEVIN E JORGE A	70410 70410 70410	\$40351.0000 \$70717.0000	TERMINATED RETIRED	NO NO	03/05 03/01
ITI	LUCKNER 5	0026 2316 2626	\$145000.0000 \$48470.0000 \$56001.0000	INCREASE RETIRED APPOINTED	NO NO	03/01/09 03/10/09 02/08/09	VELEZ VICENZO WYCHE	RONALD JOSEPH A TAMMY C	70410 70410 70400	\$70717.0000 \$70717.0000 \$29503.0000	RETIRED RETIRED APPOINTED	NO NO YES	03/01 03/02 03/01
ON		0104	\$38471.0000 \$35194.0000	APPOINTED RESIGNED	NO NO	03/08/09 03/06/09	WICHE		/0400	CITY COUNCIL	AFFOINIED	145	05/01
NUM		0104	\$30603.0000 \$45791.0000	APPOINTED	NO NO	03/08/09 12/08/08			FOR PE	RIOD ENDING 03/20	0/09		
NANDEZ	XAVIER 1	0104 0104	\$30603.0000 \$30603.0000	APPOINTED	NO	03/08/09 03/08/09	NAME		TITLE NUM	SALARY	ACTION	PROV	<u>eff D</u>
CHARD	JEAN C 1 ELROY 8	0104 0609	\$30603.0000 \$31414.0000	APPOINTED APPOINTED	NO NO	03/08/09 12/14/08	CARBONE DUEN	JOANNE BONNIE M	30183 94074	\$41473.0000 \$40000.0000	RESIGNED APPOINTED	YES YES	03/14 03/01
EDMAN INDO	SUSAN 1 DANIEL 1	0104 0124	\$33840.0000 \$42510.0000	DECREASE INCREASE	NO YES	03/08/09 03/08/09	GEORGE LYNCH	LAUREN B MEGHAN	94074 94074	\$50000.0000 \$55000.0000	RESIGNED APPOINTED	YES YES	03/01 02/22
[DOREEN J 3	0104 0087	\$30603.0000 \$66428.0000	APPOINTED INCREASE	NO YES	03/08/09 07/06/08	MURRELL MYERS	JOAN L JUSTIN	94074 94074	\$31300.0000 \$49000.0000	APPOINTED RESIGNED	YES YES	03/01
SZ	ELBA 1	0087 0104 1702	\$66428.0000 \$30603.0000 \$27488.0000	RESIGNED APPOINTED	YES NO	05/31/08 03/08/09 03/08/09	OBALANLEGE SMITH	ADELOLA S RASHEIDA T	30166 30183	\$60000.0000 \$45000.0000	APPOINTED RESIGNED	YES YES	03/01 03/05
IAM	DORA 1	1702 0251 0104	\$27488.0000 \$30627.0000 \$30603.0000	APPOINTED DISMISSED APPOINTED	NO NO NO	03/08/09 03/13/09 03/08/09			ਯੂਰ ਬੁੁੁੁਰੂ	CITY CLERK RIOD ENDING 03/20	0/09		
RECHT	ROBERT 3	0087 0251	\$66428.0000 \$33928.0000	INCREASE INCREASE	YES	03/08/09 07/06/08 03/04/09			TITLE	KIOD ENDING 03/20	J/ 0 J		
3	FRANCIS X 1		\$30627.0000 \$26632.0000	RETIRED	NO NO	03/01/09 03/08/09	NAME MCSWEENEY	MICHAEL M	<u>NUM</u> 12988	<u>SALARY</u> \$185700.0000	ACTION INCREASE	<u>PROV</u> YES	<u>EFF D</u> 03/02
INS-FIGEROU	DORI L 5	2316 0026	\$42052.0000 \$101044.0000	INCREASE	NO NO	03/08/09 03/08/09				IMENT FOR THE AG			
	OLUSEGUN 5	2304 2627	\$38677.0000 \$63301.0000	APPOINTED INCREASE	NO YES	11/30/08 03/01/09			FOR PE	RIOD ENDING 03/20	0/09		
DBS	JEFFREY A 1	1118 2626	\$53908.0000 \$56001.0000	DECREASE INCREASE	NO NO	02/08/09 03/01/09	NAME		TITLE NUM	SALARY	ACTION	PROV	<u>EFF D</u>
I-PHILIPPE	JENNIFER 1	2304 0104	\$38677.0000 \$30603.0000	RETIRED APPOINTED	YES NO	02/22/09 03/08/09	ALMENDAREZ BATTISTI	MARTHA PAUL F	09749 09749	\$7.1500 \$7.1500	RESIGNED RESIGNED	YES YES	02/10 01/04
1	QIAOYUN 1	0087 0104	\$58806.0000 \$30603.0000	RESIGNED APPOINTED	YES NO	02/27/08 03/08/09	CAPONE DREXEL	MARIE M JOSPEH C	09749 09749	\$7.1500 \$7.1500	RESIGNED RESIGNED	YES YES	12/28 12/11
RDAIN	ALEX C 5	2316 2312 0086	\$56790.0000 \$56147.0000 \$54500.0000	RETIRED APPOINTED APPOINTED	NO NO VES	03/04/09 02/22/09 03/01/09	FITZGERALD FRANCIS	PALESTA L MARIAN LI KE	09749 09749 09749	\$7.1500 \$7.1500 \$7.1500	RESIGNED RESIGNED APPOINTED	YES YES VES	12/14 11/27 02/22
IAN	INA 1	0086 0104 0104	\$54500.0000 \$30603.0000 \$33928.0000	APPOINTED APPOINTED APPOINTED	YES NO NO	03/01/09 03/08/09 01/18/09	HU JEFFERSON KEMP	LI KE LORETTA HARRIET O	09749 09749 09749	\$7.1500 \$7.1500 \$7.1500	APPOINTED RESIGNED APPOINTED	YES YES YES	02/22 12/12 03/01
JARDIA	MARC R 93	0104 2005 6057	\$33928.0000 \$291.9700 \$35739.0000	APPOINTED APPOINTED APPOINTED	NO NO YES	01/18/09 03/01/09 03/08/09	KEMP KENNEDY LARRY	HARRIET O MELIDA E CATHERIN	09749 09749 09749	\$7.1500 \$7.1500 \$7.1500	APPOINTED APPOINTED APPOINTED	YES YES YES	03/01 02/22 03/01
S	CAROLYN D 1	6057 0104 0251	\$35739.0000 \$33840.0000 \$33928.0000	APPOINTED DECREASE APPOINTED	YES NO NO	03/08/09 03/08/09 03/08/09	LARRY LAURIA LEAVER	CATHERIN JOSEPH S CHRISTIN L	09749 12626 09749	\$7.1500 \$50156.0000 \$7.1500	APPOINTED RESIGNED APPOINTED	YES NO YES	03/01 03/01 02/22
ICERO	LORETTA 1	0050 2314	\$79309.0000 \$39520.0000	INCREASE INCREASE	NO NO YES	03/01/09 03/06/09	LIN	JIE FEN TAO KUA	09749 09749 09749	\$7.1500 \$7.1500 \$7.1500	APPOINTED APPOINTED APPOINTED	YES	02/22 02/22 03/01
SHALL	CLIFTON 5	6094 0104	\$31433.0000 \$30603.0000	RETIRED APPOINTED	YES	02/19/09 03/08/09	LINANE LOOMIS	BARBARA M PATRICIA A	52441	\$7.1500 \$2.6500 \$7.1500	APPOINTED APPOINTED APPOINTED	YES	03/01 03/01
ERMOTT	WINSOME D 5	1638 0104	\$79844.0000 \$30603.0000	APPOINTED APPOINTED	YES NO	03/08/09 03/08/09	MCRAE MICHAELS	VALDA LESLIE R	52441	\$2.6500 \$2.1500 \$7.1500	APPOINTED APPOINTED APPOINTED	YES	03/01 03/01 03/01
ER	STEPHANI 5	2311 0104	\$45901.0000 \$35612.0000	INCREASE RETIRED	YES	03/08/09 03/14/09	MILLER MOORE	ELLA CAROL A	09749 09749	\$7.1500 \$7.1500 \$7.1500	RESIGNED	YES	11/02 11/02
ENO	NORMA I 1		\$22983.0000 \$70396.0000	DECREASE	NO YES	03/01/09 12/07/08	MORALES MORALES	FERNANDO A SANDRA	09749 09749	\$7.1500 \$7.1500 \$7.1500	APPOINTED	YES	02/22 03/01
	CHOI LIN 1 ABIOLA 1	0104 2627	\$33840.0000 \$63301.0000	INCREASE	NO NO	03/08/09 10/05/08	MUNOZ NELSON	NEREIDA M ELAINE B	09749 09749	\$7.1500 \$7.1500	APPOINTED APPOINTED	YES	03/01 02/22
Z NE	NORMA 1 CRYSTAL E 1	0104 0056	\$30603.0000 \$86882.0000	APPOINTED INCREASE	NO YES	03/08/09 03/01/09	ROBINSON RODRIGUEZ	HERBERT CARMEN M	09749 09749	\$7.1500 \$7.1500	APPOINTED APPOINTED	YES YES	02/22, 03/01,
RCE TMAN	SAREE 1 BEVERLY 1	0124 0251	\$47563.0000 \$34291.0000	INCREASE RETIRED	NO NO	03/08/09 03/01/09	ROJAS DE QUINTA SITU	AANA L NAI DING	09749 09749	\$7.1500 \$7.1500	APPOINTED APPOINTED	YES YES	03/01, 03/01,
E	LISA 53 ALEKSEY 93	2304 1717	\$38677.0000 \$329.0000	APPOINTED APPOINTED	NO NO	02/22/09 03/01/09	STEPHEN STURM	PANSY P MARK	09749 09749	\$7.1500 \$7.1500	APPOINTED APPOINTED	YES YES	03/01, 02/22,
		0124	\$36965.0000	APPOINTED	YES	03/01/09 01/18/09	TANG LIAO	BAU LING	09749 09749	\$7.1500	APPOINTED APPOINTED	YES	03/01/

FRIDAY, APRIL 17, 2009

🖝 a17

🖝 a17

	EN XIONG	09749	\$7.1500	APPOINTED	YES	03/01/09	KARKAT MATOS-S			
			CULTURAL AFFAIRS FOR PERIOD ENDING 03/20/09							
		TITLE					PEREZ RAZUMOV			
<u>NAME</u> KIM	LISA E	<u>NUM</u> 12627	<u>SALARY</u> \$84209.0000	ACTION RESIGNED	<u>PROV</u> YES	<u>EFF DATE</u> 09/09/08	RODRIGU SILVA			
			AL INFO SVCS AG				VIAUD VITKOVI WAN			
		TITLE								
<u>NAME</u> LLAMBELIS	CHRISTIN	<u>NUM</u> 10050	<u>SALARY</u> \$92000.0000	ACTION RESIGNED	<u>PROV</u> YES	<u>EFF DATE</u> 03/01/09				
	:		T OF JUVENILE JUNE OF LOOD ENDING 03/2				<u>NAME</u> ASSISI			
		TITLE								
NAME		NUM	SALARY	ACTION	PROV	EFF DATE				
BODDEN	DINO	52295	\$38677.0000	RESIGNED	NO	03/04/09	1			
CALVERT	KEVIN E		\$35350.0000	APPOINTED	NO	03/09/09	NAME			
DUNCAN	ROSA B CLYDE J		\$38677.0000	RETIRED	NO	03/11/09	NAME BACUTDI			
FREEMAN HAYNES	CLYDE J TONIA	52295 10252	\$33632.0000 \$23671.0000	RESIGNED APPOINTED	YES YES	03/01/09 11/10/02	BASHIRU			
HUTCHINSON	VALERIE L		\$33632.0000	APPOINTED	NO	03/10/02	LEWIS			
JOHNSON	TANYA M		\$35350.0000	APPOINTED	NO	04/14/08	TAYLOR			
PENA	JUNIOR	70810	\$29901.0000	APPOINTED	NO	04/14/08				
RODRIGUEZ	MARITZA	70810	\$35350.0000	APPOINTED	NO	04/14/08				
TOMPKINS	LAKERA	12627	\$66560.0000	RESIGNED	YES	08/29/08				
			YROLL ADMINISTR							
		TITLE		-,						
		NUM	SALARY	ACTION	PROV	EFF DATE				
NAME										
PABON	AIDA RONALD E	10025	\$94735.0000	INCREASE	YES	03/01/09 02/08/09				
NAME PABON STONE		10025 10050	\$94735.0000 \$82170.0000	INCREASE PROMOTED	YES	03/01/09 02/08/09				
PABON		10025 10050 TAXI & I	\$94735.0000	INCREASE PROMOTED SION	YES		HUM			
PABON STONE		10025 10050 TAXI & I	\$94735.0000 \$82170.0000	INCREASE PROMOTED SION	YES		I			
PABON STONE NAME		10025 10050 TAXI & I FOR PEF TITLE	\$94735.0000 \$82170.0000 IMOUSINE COMMIS IOD ENDING 03/2	INCREASE PROMOTED SION 0/09	YES NO	02/08/09	I			
PABON STONE NAME AGBONKPOLOR	RONALD E	10025 10050 TAXI & I FOR PEF TITLE <u>NUM</u> 56057	\$94735.0000 \$82170.0000 MOUSINE COMMIS TOD ENDING 03/2 SALARY	INCREASE PROMOTED SION 0/09 ACTION	YES NO <u>PROV</u>	02/08/09 <u>EFF DATE</u>	I			
PABON STONE NAME AGBONKPOLOR ARAUZ CARNEY	RONALD E OVIAMWON FREDDY J JAMES T	10025 10050 TAXI & I FOR PER TITLE <u>NUM</u> 56057 56057 56057	\$94735.0000 \$82170.0000 MOUSINE COMMIS: TOD ENDING 03/2 <u>SALARY</u> \$41727.0000 \$41727.0000 \$41727.0000	INCREASE PROMOTED SION 0/09 <u>ACTION</u> INCREASE INCREASE INCREASE	YES NO <u>PROV</u> YES YES YES	02/08/09 <u>EFF DATE</u> 02/15/09 02/15/09 02/15/09	PUBLI			
PABON STONE NAME AGBONKPOLOR ARAUZ CARNEY DIPAOLO	RONALD E OVIAMWON FREDDY J JAMES T FRANK P	10025 10050 TAXI & I FOR PEF TITLE <u>NUM</u> 56057 56057 56057 12200	\$94735.0000 \$82170.0000 MOUSINE COMMIS: TOD ENDING 03/2 <u>SALARY</u> \$41727.0000 \$41727.0000 \$41727.0000 \$37738.0000	INCREASE PROMOTED SION 0/09 <u>ACTION</u> INCREASE INCREASE INCREASE INCREASE	YES NO <u>PROV</u> YES YES YES YES YES	02/08/09 EFF DATE 02/15/09 02/15/09 02/15/09 03/08/09				
PABON STONE AGBONKPOLOR ARAUZ CARNEY DIPAOLO GAVIN	RONALD E OVIAMWON FREDDY J JAMES T FRANK P HASSAN A	10025 10050 TAXI & I FOR PEF TITLE <u>NUM</u> 56057 56057 56057 56057 12200 56057	\$94735.0000 \$82170.0000 MIMOUSINE COMMIS NOD ENDING 03/20 <u>SALARY</u> \$41727.0000 \$41727.0000 \$37738.0000 \$41727.0000	INCREASE PROMOTED SION 0/09 <u>ACTION</u> INCREASE INCREASE INCREASE INCREASE INCREASE	YES NO YES YES YES YES YES YES	02/08/09 <u>EFF DATE</u> 02/15/09 02/15/09 03/08/09 02/15/09	■ PUBLI NOTIC April 23			
PABON STONE AGBONKPOLOR ARAUZ CARNEY DIPAOLO GAVIN HARTWELL	RONALD E OVIAMWON FREDDY J JAMES T FRANK P HASSAN A ALISON J	10025 10050 TAXI & I FOR PER TITLE <u>NUM</u> 56057 56057 56057 12200 56057 30087	\$94735.0000 \$82170.0000 MOUSINE COMMIS: DO ENDING 03/2 <u>SALARY</u> \$41727.0000 \$41727.0000 \$41727.0000 \$41727.0000 \$41727.0000 \$41727.0000	INCREASE PROMOTED SION 0/09 INCREASE INCREASE INCREASE INCREASE INCREASE INCREASE	YES NO YES YES YES YES YES YES YES YES	02/08/09 EFF DATE 02/15/09 02/15/09 03/08/09 03/08/09 02/15/09	PUBLI NOTIC April 23			
PABON STONE AGBONKPOLOR ARAUZ CARNEY DIPAOLO GAVIN HARTWELL LOPEZ JR	RONALD E OVIAMWON FREDDY J JAMES T FRANK P HASSAN A ALISON J ROBERT	10025 10050 TAXI & I FOR PEF TITLE NUM 56057 56057 56057 12200 56057 12200 56057 10124	\$94735.0000 \$82170.0000 IMOUSINE COMMIS: IOD ENDING 03/2 <u>SALARY</u> \$41727.0000 \$41727.0000 \$41727.0000 \$41727.0000 \$41727.0000 \$41727.0000 \$41727.0000	INCREASE PROMOTED SION 0/09 <u>ACTION</u> INCREASE INCREASE INCREASE INCREASE INCREASE INCREASE INCREASE INCREASE	YES NO YES YES YES YES YES YES YES YES YES	02/08/09 EFF DATE 02/15/09 02/15/09 02/15/09 03/08/09 02/15/09 03/08/09	■ PUBLI NOTIC April 23 commer			
PABON STONE AGBONKPOLOR ARAUZ CARNEY DIPAOLO GAVIN HARTWELL LOPEZ JR MAREERO	RONALD E OVIAMWON FREDDY J JAMES T FRANK P HASSAN A ALISON J ROBERT RUDOLF	10025 10050 TAXI & I FOR PER TITLE <u>NUM</u> 56057 56057 56057 12200 56057 30087 10124	\$94735.0000 \$82170.0000 MIMOUSINE COMMIS: NOD ENDING 03/20 <u>SALARY</u> \$41727.0000 \$41727.0000 \$41727.0000 \$37738.0000 \$41727.0000 \$51136.0000 \$4851.0000 \$4422.0000	INCREASE PROMOTED SION 0/09 <u>ACTION</u> INCREASE INCREASE INCREASE INCREASE INCREASE INCREASE INCREASE INCREASE	YES NO YES YES YES YES YES YES YES YES YES	EFF DATE 02/15/09 02/15/09 02/15/09 03/08/09 02/15/09 02/15/09 03/08/09 03/08/09	■ PUBLI NOTIC April 23 commer			
PABON STONE MAME AGBONKPOLOR ARAUZ CARNEY DIPAOLO GAVIN HARTWELL LOPEZ JR MARRERO QUASH	RONALD E OVIAMWON FREDDY J JAMES T FRANK P HASSAN A ALISON J ROBERT RUDOLF ANGELA N	10025 10050 TAXI & I FOR PER TITLE <u>NUM</u> 56057 56057 56057 12200 56057 30087 10124 10124 13620	\$94735.0000 \$82170.0000 SIMOUSINE COMMIS: IOD ENDING 03/21 SALARY \$41727.0000 \$41727.0000 \$41727.0000 \$41727.0000 \$51136.0000 \$48451.0000 \$648451.0000 \$38218.0000	INCREASE PROMOTED SION 0/09 INCREASE INCREASE INCREASE INCREASE INCREASE INCREASE INCREASE INCREASE INCREASE INCREASE INCREASE INCREASE	YES NO YES YES YES YES YES YES YES YES YES NO	EFF DATE 02/15/09 02/15/09 02/15/09 02/15/09 02/15/09 02/15/09 02/15/09 02/12/08 03/08/09 02/08/09	■ PUBLI NOTIC April 23 commer IN THE the City			
PABON STONE AGBONKPOLOR ARAUZ CARNEY DIPAOLO GAVIN HARTWELL LOPEZ JR MARRERO QUASH ROMERO	RONALD E OVIAMWON FREDDY J JAMES T FRANK P HASSAN A ALISON J ROBERT RUDOLF ANGELA N SERGIO J	10025 10050 TAXI & I FOR PER TITLE <u>NUM</u> 56057 56057 12200 56057 12200 56057 12200 56057 12200 56057 12200 56057 12200 56057 12200 56057 12200 56057 12200 56057 12200 56057 56057 12200 56057 56057 12200 56057 56057 12200 56057 12200 56057 56057 12200 1024 1024 1024 1024 1024 1024 102	\$94735.0000 \$82170.0000 SIMOUSINE COMMIS: SIDD ENDING 03/2 SALARY \$41727.00000 \$41727.00000 \$41727.00000 \$41727.00000 \$41727.00000 \$41727.00000 \$41727.00000 \$41727.00000 \$41727.00000 \$41727.000000 \$41727.00000 \$41727.00000000000000000000000000000000000	INCREASE PROMOTED SION 0/09 <u>ACTION</u> INCREASE INCREASE INCREASE INCREASE INCREASE INCREASE INCREASE INCREASE INCREASE APPOINTED	YES NO YES YES YES YES YES YES YES YES NO NO	02/08/09 EFF DATE 02/15/09 02/15/09 02/15/09 03/08/09 03/08/09 03/08/09 03/08/09 02/08/09 02/17/09	■ PUBLI NOTIC April 23 commer IN THE the City distribu			
PABON STONE AGBONKPOLOR ARAUZ CARNEY DIPAOLO GAVIN HARTWELL LOPEZ JR MARRERO QUASH ROMERO SHAW	RONALD E OVIAMWON FREDDY J JAMES T FRANK P HASSAN A ALISON J ROBERT RUDOLF ANGELA N	10025 10050 TAXI & I FOR PER TITLE NUM 56057 56057 56057 56057 12200 56057 30087 10124 10124 13620 35116 10124	\$94735.0000 \$82170.0000 SIMOUSINE COMMIS: IOD ENDING 03/21 SALARY \$41727.0000 \$41727.0000 \$41727.0000 \$41727.0000 \$51136.0000 \$48451.0000 \$648451.0000 \$38218.0000	INCREASE PROMOTED SION 0/09 INCREASE INCREASE INCREASE INCREASE INCREASE INCREASE INCREASE INCREASE INCREASE INCREASE INCREASE INCREASE	YES NO YES YES YES YES YES YES YES YES YES NO	EFF DATE 02/15/09 02/15/09 02/15/09 02/15/09 02/15/09 02/15/09 02/15/09 03/08/09 03/08/09 02/08/09	■ PUBLI NOTIC April 23 commer IN THE the City distribu			
PABON STONE AGBONKPOLOR ARAUZ CARNEY DIPAOLO GAVIN HARTWELL LOPEZ JR MARRERO QUASH ROMERO SHAW STERN	RONALD E OVIAMWON FREDDY J JAMES T FRANK P HASSAN A ALISON J ROBERT RUDOLF ANGELA N SERGIO J STEVEN C	10025 10050 TAXI & I FOR PER TITLE NUM 56057 56057 56057 56057 12200 56057 30087 10124 10124 13620 35116 10124	\$94735.0000 \$82170.0000 SIMOUSINE COMMIS: SALARY \$41727.0000 \$41727.0000 \$41727.0000 \$41727.0000 \$41727.0000 \$37738.0000 \$41727.0000 \$41727.0000 \$41727.0000 \$41727.0000 \$4282.0000 \$38218.0000 \$37697.0000 \$45055.0000	INCREASE PROMOTED SION 0/09 <u>ACTION</u> INCREASE INCREASE INCREASE INCREASE INCREASE INCREASE INCREASE INCREASE INCREASE APPOINTED APPOINTED INCREASE	YES NO YES YES YES YES YES YES YES YES YES NO NO YES	02/08/09 EFF DATE 02/15/09 02/15/09 02/15/09 02/15/09 03/08/09 03/08/09 03/08/09 02/17/09 03/08/09	PUBLI NOTIC April 23 commen IN THE the City distribu needy p			
PABON STONE AGBONKPOLOR ARAUZ CARNEY DIPAOLO GAVIN HARTWELL LOPEZ JR MARRERO QUASH ROMERO SHAW STERN	RONALD E OVIAMWON FREDDY J JAMES T FRANK P HASSAN A ALISON J ROBERT RUDOLF ANGELA N SERGIO J STEVEN C MARTIN L	10025 10050 TAXI & I FOR PER TITLE <u>NUM</u> 56057 56057 12200 56057 12200 56057 10124 10124 10124 13620 35116 10124 56057 56057	\$94735.0000 \$82170.0000 SIMOUSINE COMMIS: SIDD ENDING 03/2 \$41727.0000 \$41727.0000 \$41727.0000 \$41727.0000 \$51136.0000 \$48451.0000 \$64282.0000 \$38218.0000 \$38218.0000 \$37697.0000 \$41727.0000	INCREASE PROMOTED SION 0/09 INCREASE INCREASE INCREASE INCREASE INCREASE INCREASE INCREASE INCREASE INCREASE INCREASE INCREASE INCREASE INCREASE INCREASE INCREASE	YES NO YES YES YES YES YES YES YES YES NO NO YES YES	EFF DATE 02/15/09 02/15/09 02/15/09 02/15/09 02/15/09 02/15/09 03/08/09 03/08/09 02/08/09 02/08/09 03/08/09	PUBLI NOTIC April 23 commen IN THE the City distribu needy p			
PABON STONE AGBONKPOLOR ARAUZ CARNEY DIPAOLO GAVIN HARTWELL LOPEZ JR MARRERO QUASH ROMERO SHAW STERN VELEZ	RONALD E OVIAMWON FREDDY J JAMES T FRANK P HASSAN A ALISON J ROBERT RUDOLF ANGELA N SERGIO J STEVEN C MARTIN L JESSICA	10025 10050 TAXI & I FOR PER TITLE NUM 56057 56057 56057 12200 56057 10124 10124 10124 10124 10124 10124 56057 56057 35116	\$94735.0000 \$82170.0000 SIMOUSINE COMMIS: SIDD ENDING 03/2 SALARY \$41727.0000 \$41727.0000 \$41727.0000 \$41727.0000 \$41727.0000 \$48451.0000 \$48451.0000 \$48451.0000 \$48451.0000 \$48451.0000 \$45055.0000 \$41727.0000 \$41727.0000	INCREASE PROMOTED SION 0/09 <u>ACTION</u> INCREASE INCREASE INCREASE INCREASE INCREASE INCREASE INCREASE INCREASE INCREASE INCREASE INCREASE INCREASE INCREASE INCREASE INCREASE INCREASE	YES NO YES YES YES YES YES YES YES YES NO NO YES YES YES	EFF DATE 02/15/09 02/15/09 02/15/09 03/08/09 03/08/09 03/08/09 02/08/09 02/08/09 02/08/09 02/17/09 03/08/09 03/08/09 02/15/09	■ PUBLI NOTIC April 23 comment IN THE the City distribu needy p Contra			
PABON STONE AGBONKPOLOR ARAUZ CARNEY DIPAOLO GAVIN HARTWELL LOPEZ JR MARRERO QUASH ROMERO SHAW STERN VELEZ ZAINO	RONALD E OVIAMWON FREDDY J JAMES T FRANK P HASSAN A ALISON J ROBERT RUDOLF ANGELA N SERGIO J STEVEN C MARTIN L JESSICA JENNIFER J	10025 10050 TAXI & I FOR PER TITLE NUM 56057 56057 56057 56057 12200 56057 30087 10124 10124 10124 10124 10124 10124 56057 56057 56057 56057 56057 9000 9000 9000 9000 9000 9000 9000 9	\$94735.0000 \$82170.0000 SIMOUSINE COMMIS: SALARY \$41727.0000 \$41727.0000 \$41727.0000 \$41727.0000 \$37738.0000 \$41727.0000 \$48451.0000 \$48451.0000 \$48451.0000 \$48451.0000 \$45055.0000 \$41727.0000 \$41727.0000 \$41727.0000 \$41727.0000	INCREASE PROMOTED SION 0/09 <u>ACTION</u> INCREASE	YES NO YES YES YES YES YES YES YES NO NO YES YES YES YES YES NO	EFF DATE 02/15/09 02/15/09 02/15/09 02/15/09 03/08/09 03/08/09 03/08/09 02/17/09 03/08/09 03/08/09 03/08/09 03/08/09 03/08/09 02/15/09	■ PUBLI NOTIC April 23 commer IN THE the City distribu needy p Contra Food Ba			
PABON STONE AGBONKPOLOR ARAUZ CARNEY DIPAOLO GAVIN HARTWELL LOPEZ JR MARRERO QUASH ROMERO SHAW STERN VELEZ ZAINO ZELAYA	RONALD E OVIAMWON FREDDY J JAMES T FRANK P HASSAN A ALISON J ROBERT RUDOLF ANGELA N SERGIO J STEVEN C MARTIN L JESSICA JENNIFER J	10025 10050 TAXI & I FOR PER TITLE NUM 56057 56057 56057 56057 12200 56057 30087 10124 10124 10124 10124 10124 10124 56057 56057 56057 56057 56057 56057 56057 10124 10124 10124 1024 1024 1024 1024 1	\$94735.0000 \$82170.0000 SIMOUSINE COMMIS: IDD ENDING 03/2 SALARY \$41727.0000 \$41727.0000 \$41727.0000 \$41727.0000 \$41727.0000 \$48451.0000 \$48451.0000 \$48451.0000 \$48451.0000 \$4282.0000 \$42555.0000 \$41727.00000 \$41727.0000 \$41727.0000 \$41727.0000	INCREASE PROMOTED SION 0/09 <u>ACTION</u> INCREASE INCREASE INCREASE INCREASE INCREASE INCREASE INCREASE INCREASE INCREASE INCREASE INCREASE INCREASE INCREASE INCREASE INCREASE INCREASE S 0/09	YES NO YES YES YES YES YES YES YES NO NO YES YES YES YES YES	EFF DATE 02/15/09 02/15/09 02/15/09 03/08/09 03/08/09 03/08/09 02/08/09 02/08/09 02/08/09 02/17/09 03/08/09 02/15/09 02/15/09	PUBLI NOTIC April 23 commer IN THE the City distribu needy p Contra Food Ba 355 Foo			
PABON STONE NAME AGBONKPOLOR ARAUZ CARNEY DIPAOLO GAVIN HARTWELL LOPEZ JR MARRERO QUASH ROMERO SHAW STERN VELEZ ZAINO ZELAYA NAME	RONALD E OVIAMWON FREDDY J JAMES T FRANK P HASSAN A ALISON J ROBERT RUDOLF ANGELA N SERGIO J STEVEN C MARTIN L JESSICA JENNIFER J LUIS E	10025 10050 TAXI & I FOR PER TITLE NUM 56057 56057 12200 56057 10124 10124 13620 35116 10124 56057 35116 56057 9016 FOR PER TITLE NUM	\$94735.0000 \$82170.0000 SIMOUSINE COMMIS: IDD ENDING 03/20 SALARY \$41727.0000 \$41727.0000 \$41727.0000 \$41727.0000 \$41727.0000 \$41727.0000 \$4451.0000 \$48451.0000 \$48451.0000 \$48451.0000 \$44727.0000 \$41727.0000	INCREASE PROMOTED SION 0/09 ACTION INCREASE INCREASE INCREASE INCREASE INCREASE INCREASE INCREASE INCREASE INCREASE INCREASE INCREASE INCREASE INCREASE INCREASE INCREASE INCREASE INCREASE S 0/09 ACTION	YES NO YES YES YES YES YES YES YES YES YES YES	EFF DATE 02/15/09 02/15/09 02/15/09 02/15/09 02/15/09 02/15/09 03/08/09 03/08/09 02/08/09 02/08/09 02/08/09 02/15/09 02/15/09 02/15/09	■ PUBLI NOTIC April 23 commer IN THH the City distribu needy p Contra Food Ba 355 Foo <u>PIN#</u> 00			
PABON STONE NAME AGBONKPOLOR ARAUZ CARNEY DIPAOLO GAVIN HARTWELL LOPEZ JR MARRERO QUASH ROMERO SHAW STERN VELEZ ZAINO ZELAYA NAME BAIERL	RONALD E OVIAMWON FREDDY J JAMES T FRANK P HASSAN A ALISON J ROBERT RUDOLF ANGELA N SERGIO J STEVEN C MARTIN L JESSICA JENNIFER J LUIS E EMILY D	10025 10050 TAXI & I FOR PER TITLE NUM 56057 56057 56057 10124 13620 35116 10124 56057 56057 56057 56057 56057 56057 56057 56057 56057 56057 56057 56057 56057 56057 56057 56057 56057 56057 FOR PER FOR PER TITLE NUM 10209	\$94735.0000 \$82170.0000 SIMOUSINE COMMIS: IDD ENDING 03/21 SALARY \$41727.0000 \$41727.0000 \$41727.0000 \$41727.0000 \$41727.0000 \$41727.0000 \$48451.0000 \$48451.0000 \$48451.0000 \$48451.0000 \$41727.0000 \$41720.00000 \$41720.00000 \$41720.00000 \$41720.00000 \$41720.0000000 \$41720.00000000000000000000000000000000000	INCREASE PROMOTED SION 0/09 <u>ACTION</u> INCREASE INCREASE INCREASE INCREASE INCREASE INCREASE INCREASE INCREASE INCREASE INCREASE INCREASE INCREASE APPOINTED INCREASE APPOINTED INCREASE S 0/09 <u>ACTION</u> APPOINTED	YES NO YES YES YES YES YES YES YES NO NO YES YES YES NO YES YES	02/08/09 EFF DATE 02/15/09 02/15/09 02/15/09 03/08/09 02/15/09 03/08/09 02/17/09 02/15/09 02/17/09 02/15/09 02/15/09 02/15/09 02/15/09 02/15/09 02/15/09 02/15/09 02/15/09 02/15/09 02/15/09 02/15/09	■ PUBLI NOTIC April 23 commer IN THH the City distribu needy p Contra Food Ba 355 Foo PIN# 00 The pro			
PABON STONE STONE AGBONKPOLOR ARAUZ CARNEY DIPAOLO GAVIN HARTWELL LOPEZ JR MARRERO QUASH ROMERO SHAW STERN VELEZ ZAINO ZELAYA NAME BAIERL BOBB	RONALD E OVIAMWON FREDDY J JAMES T FRANK P HASSAN A ALISON J ROBERT RUDOLF ANGELA N SERGIO J STEVEN C MARTIN L JESSICA JENNIFER J LUIS E EMILY D ANDRIA N	10025 10050 TAXI & I FOR PER TITLE NUM 56057 56057 56057 10124 10124 10124 10124 10124 10124 10124 105057 56057 56057 10124 10520 10124 56057 56057 56057 56057 56057 56057 56057 56057 56057 56057 56057 56057 56057 56057 56057 56057 90081 FOR PER TITLE NUM 10209 10209	\$94735.0000 \$82170.0000 SIMOUSINE COMMIS: IDD ENDING 03/2 SALARY \$41727.0000 \$41727.0000 \$41727.0000 \$41727.0000 \$41727.0000 \$48451.0000 \$48451.0000 \$45055.0000 \$45055.0000 \$41727.0000 \$41727.0000 \$41727.0000 \$41727.0000 \$41727.0000 S1C SERVICE CORP. IDD ENDING 03/2 SALARY \$10.0000 \$9.7500	INCREASE PROMOTED SION 0/09 ACTION INCREASE INCREASE INCREASE INCREASE INCREASE INCREASE INCREASE INCREASE INCREASE INCREASE INCREASE INCREASE INCREASE INCREASE INCREASE INCREASE S0/09 ACTION APPOINTED RESIGNED	YES NO YES YES YES YES YES YES YES YES YES YES	02/08/09 EFF DATE 02/15/09 02/15/09 03/08/09 02/15/09 03/08/09 03/08/09 02/15/09 03/08/09 02/15/09 02/15/09 02/15/09 02/15/09 02/15/09 02/15/09 02/15/09 02/15/09 02/15/09 EFF DATE 01/22/09 03/08/09	■ PUBLI NOTIC April 23 commer IN THH the City distribu needy p Contra Food Ba 355 Foo PIN# 00 The pro			
PABON STONE MAME AGBONKPOLOR ARAUZ CARNEY DIPAOLO GAVIN HARTWELL LOPEZ JR MARRERO QUASH ROMERO SHAW STERN VELEZ ZAINO ZELAYA NAME BAIERL BOBB CHERRY	RONALD E OVIAMWON FREDDY J JAMES T FRANK P HASSAN A ALISON J ROBERT RUDOLF ANGELA N SERGIO J STEVEN C MARTIN L JESSICA JENNIFER J LUIS E E E E E E E E E E E E E E E E E E E	10025 10050 TAXI & I FOR PER TITLE NUM 56057 56057 56057 56057 30087 10124 13620 35116 56057 56057 56057 56057 56057 56057 56057 56057 56057 56057 56057 56057 56057 56057 56057 FOR PER TITLE NUM 10209 10209 10209 10209	\$94735.0000 \$82170.0000 SIMOUSINE COMMIS: IDD ENDING 03/20 SALARY \$41727.0000 \$41727.0000 \$41727.0000 \$41727.0000 \$41727.0000 \$41727.0000 \$4451.0000 \$48451.0000 \$48451.0000 \$41727.00000 \$41727.00000 \$41727.00000 \$41727.000000 \$41727.0	INCREASE PROMOTED SION 0/09 ACTION INCREASE INCREASE INCREASE INCREASE INCREASE INCREASE INCREASE INCREASE INCREASE INCREASE INCREASE INCREASE INCREASE INCREASE INCREASE INCREASE INCREASE S0/09 ACTION APPOINTED RESIGNED APPOINTED	YES NO YES YES YES YES YES YES YES YES YES YES	EFF DATE 02/08/09 02/15/09 02/15/09 02/15/09 02/15/09 02/15/09 03/08/09 02/08/09 02/08/09 02/08/09 02/17/09 02/15/09 02/15/09 02/15/09 02/15/09	PUBLI NOTIC April 23 commer IN THE the City distribu needy p Contra Food Ba 355 Foo PIN# 00 The pro			
PABON STONE MAME AGBONKPOLOR ARAUZ CARNEY DIPAOLO GAVIN HARTWELL LOPEZ JR MARRERO QUASH ROMERO SHAW STERN VELEZ ZAINO ZELAYA NAME BAIERL BOBB CHERRY CLARKE	RONALD E OVIAMWON FREDDY J JAMES T FRANK P HASSAN A ALISON J ROBERT RUDOLF ANGELA N SERGIO J STEVEN C MARTIN L JESSICA JENNIFER J LUIS E E MARTIN L ANDRIA N CALVIN M KATHRINE A	10025 10050 TAXI & I FOR PER TITLE NUM 56057 50057 50057 FOR PER TITLE NUM 10209 10209 10209 10209 10209	\$94735.0000 \$82170.0000 SIMOUSINE COMMIS: IDD ENDING 03/21 SALARY \$41727.0000 \$41727.0000 \$41727.0000 \$41727.0000 \$41727.0000 \$48451.0000 \$48451.0000 \$48451.0000 \$48452.0000 \$41727.0000 \$41720.00000 \$41720.00000 \$41720.00000 \$41720.00000 \$41720.00000 \$41720.000000 \$41720.00000 \$41720.00000000000000000000000000000000000	INCREASE PROMOTED SION 0/09 ACTION INCREASE INCREASE INCREASE INCREASE INCREASE INCREASE INCREASE INCREASE INCREASE INCREASE INCREASE INCREASE INCREASE INCREASE INCREASE INCREASE S 0/09 ACTION APPOINTED RESIGNED APPOINTED RESIGNED	YES NO YES YES YES YES YES YES YES YES YES YES	02/08/09 EFF DATE 02/15/09 02/15/09 02/15/09 03/08/09 02/08/09 02/08/09 02/08/09 02/17/09 02/08/09 02/15/09 02/15/09 02/15/09 02/15/09 02/15/09 02/15/09 02/15/09 02/15/09 02/15/09 02/15/09 02/15/09	■ PUBLI NOTIC April 23 commer IN THH the City distribu needy p Contra Food Ba 355 Foo PIN# 00 The pro Appropri A draft			
PABON STONE MAME AGBONKPOLOR ARAUZ CARNEY DIPAOLO GAVIN HARTWELL LOPEZ JR MARRERO QUASH ROMERO SHAW STERN VELEZ ZAINO ZELAYA NAME BAIERL BOBB CHERRY CLARKE DARFLER	RONALD E OVIAMWON FREDDY J JAMES T FRANK P HASSAN A ALISON J ROBERT RUDOLF ANGELA N SERGIO J STEVEN C MARTIN L JESSICA JENNIFER J LUIS E EMILY D ANDRIA N CALVIN M KATHRINE A KAYLEE R	10025 10050 TAXI & I FOR PER TITLE NUM 56057 90081 FOR PER TITLE NUM 10209 10209 10209 10209 10209 10209	\$94735.0000 \$82170.0000 SIMOUSINE COMMIS: IDD ENDING 03/2 SALARY \$41727.0000 \$41727.0000 \$41727.0000 \$41727.0000 \$41727.0000 \$48451.0000 \$48451.0000 \$48451.0000 \$45055.0000 \$41727.00000 \$41727.00000 \$41727.00000 \$41727.00000 \$41727.00000 \$41727.00000 \$41727.000000 \$41727.0000000 \$41727.00000000000000000000000000000000000	INCREASE PROMOTED SION 0/09 <u>ACTION</u> INCREASE INCREASE INCREASE INCREASE INCREASE INCREASE INCREASE INCREASE INCREASE INCREASE INCREASE INCREASE INCREASE INCREASE INCREASE SO/09 <u>ACTION</u> <u>APPOINTED</u> RESIGNED APPOINTED RESIGNED APPOINTED	YES NO YES YES YES YES YES YES YES YES YES NO YES YES YES YES YES YES YES YES	02/08/09 EFF DATE 02/15/09 02/15/09 03/08/09 02/15/09 03/08/09 02/15/09 02/08/09 02/08/09 02/08/09 02/15/09 02/25/09 02/08/09 02/25/09 02/25/09 02/26/09 02/26/09 02/26/09 02/26/09 02/26/09	■ PUBLI NOTIC April 23 commer IN THE the City distribu needy p Contra Food Ba 355 Foo PIN# 00 The pro Appropu			
PABON STONE MAME AGBONKPOLOR ARAUZ CARNEY DIPAOLO GAVIN HARTWELL LOPEZ JR MARRERO QUASH ROMERO SHAW STERN VELEZ ZAINO ZELAYA NAME BAIERL BOBB CHERRY CLARKE DARFLER DIXON	RONALD E OVIAMWON FREDDY J JAMES T FRANK P HASSAN A ALISON J ROBERT RUDOLF ANGELA N SERGIO J STEVEN C MARTIN L JESSICA JENNIFER J LUIS E E MARTIN L CALVIN M KATHRINE A KAYLEE R EBONY C	10025 10050 TAXI & I FOR PER TITLE NUM 56057 FOR PER TITLE NUM 10209 10209 10209 10209 10209 10209 10209 10209	\$94735.0000 \$82170.0000 SIMOUSINE COMMIS: IDD ENDING 03/2 SALARY \$41727.0000 \$41727.0000 \$41727.0000 \$41727.0000 \$41727.0000 \$41727.0000 \$4451.0000 \$44555.0000 \$45055.0000 \$41727.0000 \$4172.0000 \$4172.0000 \$4172.0000 \$4172.0000 \$4172.0000 \$4172.0000 \$4172.0000 \$40000 \$40000 \$40000 \$40000 \$40000 \$40000 \$40000 \$40000 \$40000 \$40000 \$40000 \$40000 \$40000 \$40000 \$400000 \$40000 \$400000 \$400000 \$400000 \$400000 \$400000 \$400000 \$400000 \$400000 \$400000 \$400000 \$400000 \$400000 \$400000 \$400000 \$400000 \$400000 \$4000000 \$400000 \$400000000 \$4000000000 \$40000000000	INCREASE PROMOTED SION 0/09 ACTION INCREASE INCREASE INCREASE INCREASE INCREASE INCREASE INCREASE INCREASE INCREASE INCREASE INCREASE INCREASE INCREASE INCREASE INCREASE INCREASE SO/09 ACTION APPOINTED RESIGNED APPOINTED RESIGNED APPOINTED RESIGNED	YES NO YES YES YES YES YES YES YES YES YES YES	02/08/09 EFF DATE 02/15/09 02/15/09 02/15/09 02/15/09 02/15/09 02/15/09 02/15/09 02/15/09 02/15/09 03/08/09 02/17/09 03/08/09 02/15/09 02/15/09 EFF DATE 01/22/09 03/08/09 01/22/09 03/08/09 01/29/09 03/08/09 01/26/09 07/06/08	 PUBLI NOTIC April 23 comment IN THE the City distribu needy p Contra Food Ba 355 Foo PIN# 00 The proposed A draft Adminisis on busing 			
PABON STONE MAME AGBONKPOLOR ARAUZ CARNEY DIPAOLO GAVIN HARTWELL LOPEZ JR MARRERO QUASH ROMERO SHAW STERN VELEZ ZAINO ZELAYA NAME BAIERL BOBB CHERRY CLARKE DARFLER	RONALD E OVIAMWON FREDDY J JAMES T FRANK P HASSAN A ALISON J ROBERT RUDOLF ANGELA N SERGIO J STEVEN C MARTIN L JESSICA JENNIFER J LUIS E EMILY D ANDRIA N CALVIN M KATHRINE A KAYLEE R	10025 10050 TAXI & I FOR PER TITLE NUM 56057 56057 56057 10124 13620 35116 10124 56057 56057 56057 10124 56057 56057 56057 56057 56057 56057 56057 56057 56057 56057 56057 9024 50029 10209 10209 10209 10209 10209 10209 10209 10209 10209 10209 10209 10209 10209 10209	\$94735.0000 \$82170.0000 SIMOUSINE COMMIS: IDD ENDING 03/2 SALARY \$41727.0000 \$41727.0000 \$41727.0000 \$41727.0000 \$41727.0000 \$48451.0000 \$48451.0000 \$48451.0000 \$45055.0000 \$41727.00000 \$41727.00000 \$41727.00000 \$41727.00000 \$41727.00000 \$41727.00000 \$41727.000000 \$41727.0000000 \$41727.00000000000000000000000000000000000	INCREASE PROMOTED SION 0/09 <u>ACTION</u> INCREASE INCREASE INCREASE INCREASE INCREASE INCREASE INCREASE INCREASE INCREASE INCREASE INCREASE INCREASE INCREASE INCREASE INCREASE SO/09 <u>ACTION</u> <u>APPOINTED</u> RESIGNED APPOINTED RESIGNED APPOINTED	YES NO YES YES YES YES YES YES YES YES YES NO YES YES YES YES YES YES YES YES	02/08/09 EFF DATE 02/15/09 02/15/09 03/08/09 02/15/09 03/08/09 02/15/09 02/08/09 02/08/09 02/08/09 02/15/09 02/25/09 02/08/09 02/25/09 02/25/09 02/26/09 02/26/09 02/26/09 02/26/09 02/26/09	HUM PUBLI NOTIC April 23 comment IN THE the City distribu needy p Contra Food Ba 355 Foo PIN# 00 The pro Appropri A draft Adminis on busin to 5:00 I			



LATE NOTICE

HUMAN RESOURCES ADMINISTRATION

PUBLIC HEARINGS

NOTICE IS HEREBY GIVEN that a Contract Public Hearing will be held on Thursday, April 23, 2009, in Spector Hall, 22 Reade Street, Main Floor, Borough of Manhattan, commencing at 10:00 A.M. on the following:

IN THE MATTER of a proposed contract between the Human Resources Administration of the City of New York and the Contractor listed below, for the provision of warehousing and distribution of non-perishable food to various food distribution centers for the hungry and needy population, Citywide. The contract term shall be from July 1, 2008 to June 30, 2009.

Contractor/Address

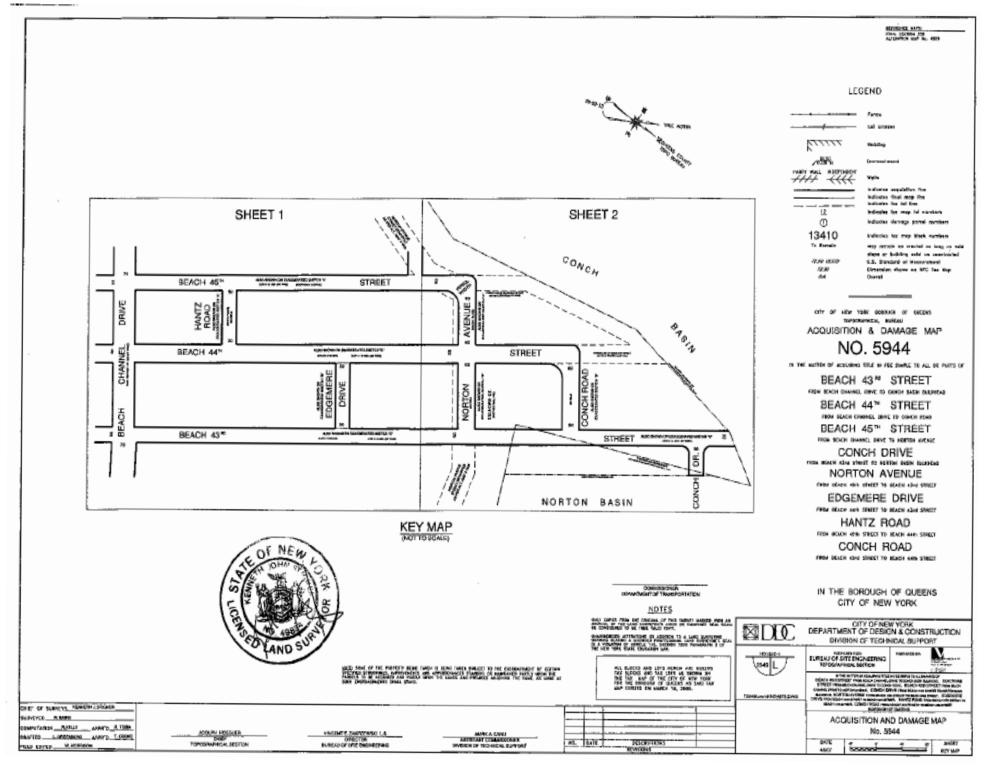
Food Bank for New York City, Food for Survival 355 Food Center Drive, Bronx, NY 10474

PIN# 06909H070013 <u>Amount</u> \$500,000

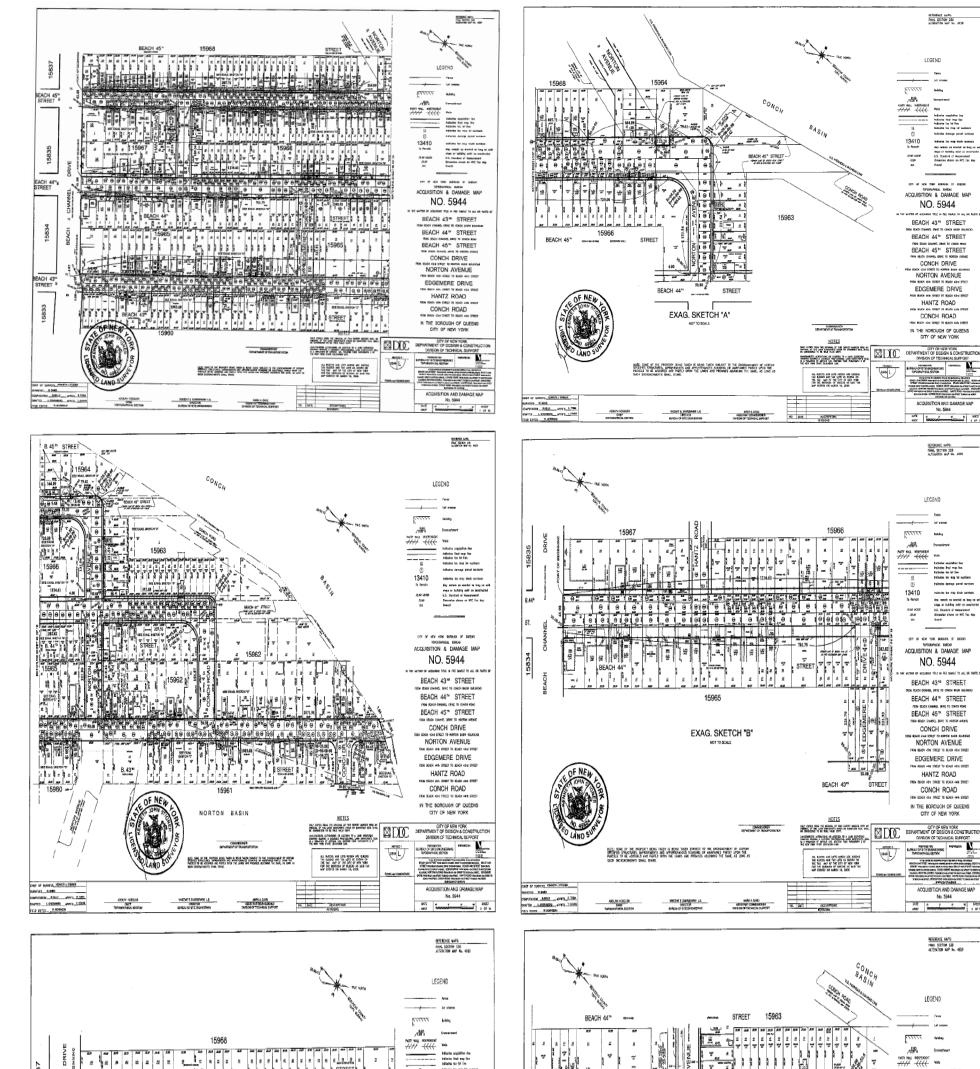
The proposed contractor is being funded through City Council Discretionary Funds Appropriation, pursuant to Section 1-02 (e) of the Procurement Policy Board Rules.

A draft copy of the proposed contract is available for public inspection at the Human Resources Administration of the City of New York, 180 Water Street, Room 1420, New York, NY 10038, on business days, from April 17, 2009 to April 23, 2009, excluding Holidays, from 10:00 A.M. to 5:00 P.M.


COURT NOTICE MAPS FOR BEACH 43RD STREET ET AL.



COURT NOTICE MAPS FOR BEACH 43RD STREET ET AL.



N 99001



LEGEND

Rullding

-

Knune (Dated)

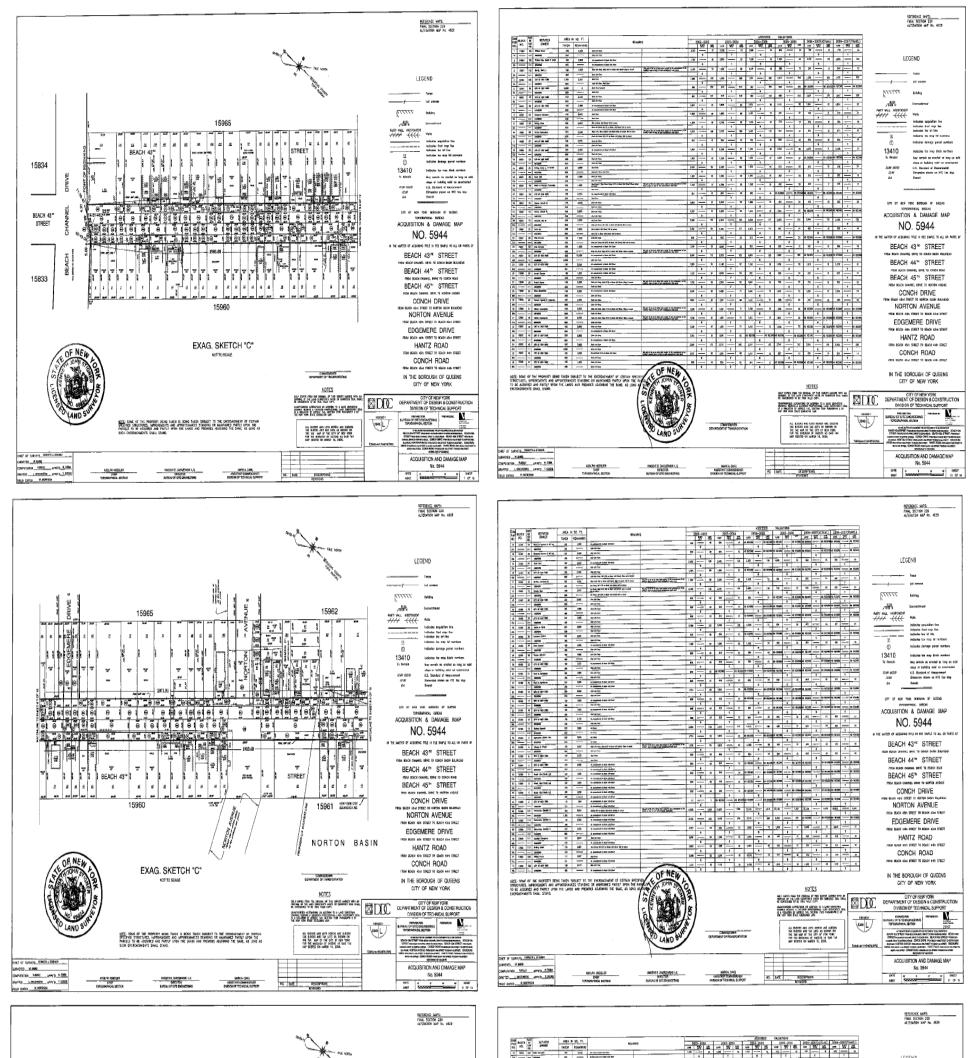
Indiates acquilities fine Indiates lind may file Indiates for int line Coductes for int line Coductes for any fill auritars Indiates donces percel surface

Indicates too not block members Reg remain at attacked at blog 22 m slogo or boldeling while are combrated U.S. Stocher in Meansmoot bismandes shown on MRD Fee Map Decell

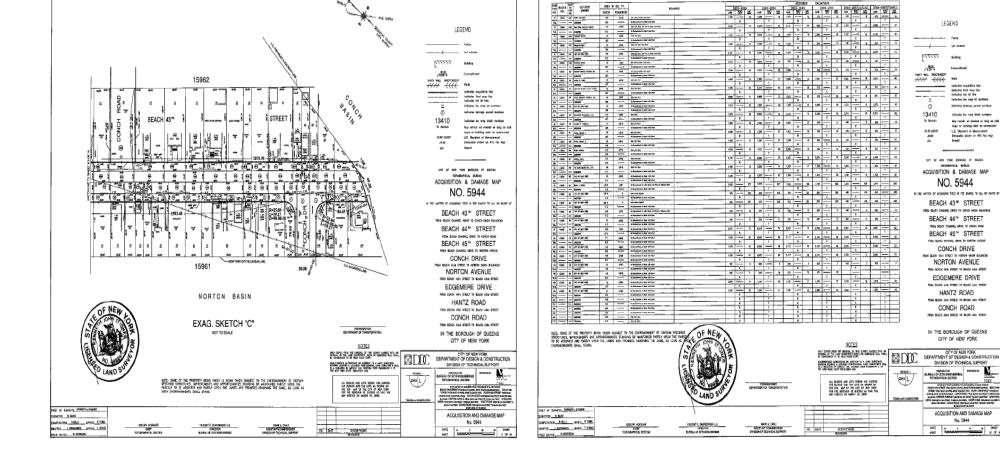
No. 5944

9407 12 07 14

COURT NOTICE MAPS FOR BEACH 43RD STREET ET AL.








LEGEND

CONTR. AREA :

COURT NOTICE MAPS FOR BEACH 43RD STREET ET AL.



_____ \@ ener **Building** (respined Natu

DH/ OF SANTY FORTHATIONS	CAND ST	SENATIMET OF TAKEFORTAGE	10 50 10 40 50 50 107 50 400 500 17 50 50 50 50 50 50 50 50 50 50 50 50 50	Kennetzensymmetry i Standard Stand	our or course. 200014.0000	CAND SUM	The set set of a first of a set of a se	Mach addrefs medical-sentent representational access ETVI means another the medical access of the ETVI means another the medical access of the Access 4010 + 5010 medical enter the means and the access 4010 + 5010 medical enter the means and the access 4010 + 5010 medical enter the means and the access 4010 + 5010 medical enter the means and the access 4010 + 5010 medical enter the access 4010 medical
				CONTROL OF DESKNOOL DEPARTMENT OF DESKNOOL DEPARTMENT OF DESKNOOL DEFARTMENT OF DESKN	(c) (II. ALEVER) and PARTY INTO A CONTRACT AND THE LARGE AND A CONTRACT AND A CONT A CONTRACT AND A CONTRACT			
NUT: SOME OF THE PROPERTY ROAD TAK STRUCTURES, IMPOUNDEDTS AND APPLICATE TO BE ADDRESS AND FARTLY UNDER THE I DECEMBERATIONS SHELL REAPS.	AND REAL TO BE PRODUCTION OF CHEMINA SPECIAL OF NEW LOCAL OF NEW LOCAL OF NOTION OF MODELS ADDRESS ADD	<u>\</u>	NOTES	IN THE BOROUGH OF QUEENS CITY OF NEW YORK	BOTO SALE OF THE FRENTIAT BOYE TAKEN BARLES TO THE DESIGNATION OF Effectives, interfactors and analyticates barles of analyticate frequency of the accentre and principal frequency devices accentres for same		HDIES	IN THE BOROUGH OF QUEENS CITY OF NEW YORK
Image Image <th< td=""><td>8 138 AAANS 84 AAANS 5 VIII araada</td><td>M J M J M H J J J J J M H J J J J J J J M H J</td><td></td><td>CONCH ROAD</td><td></td><td></td><td></td><td>CONCH ROAD</td></th<>	8 138 AAANS 84 AAANS 5 VIII araada	M J M J M H J J J J J M H J J J J J J J M H J		CONCH ROAD				CONCH ROAD
310 10 mmm 00	M WARNY NJ Analy M			HANTZ ROAD				HANTZ ROAD
23 Mon	15 - Augusta and a start and a	1	$\begin{array}{c c c c c c c c c c c c c c c c c c c $	THE MAR HE STEET TO KNOW STREET				EDGEMERE DRIVE
20 099 1 Novi Addi di	All All <td>200 - M 200 - M 200 - M 200 - M</td> <td>- 60 0.00 HE 0.00</td> <td>EDGEMERE DRIVE</td> <td></td> <td></td> <td></td> <td>WER BUILD AND TANKET TO MARCH AD-4 STREET</td>	200 - M 200 - M 200 - M 200 - M	- 60 0.00 HE 0.00	EDGEMERE DRIVE				WER BUILD AND TANKET TO MARCH AD-4 STREET
202 10000 1 trans. Not 1	5 187 444144 48	104 - 3 LMI - 5 LMI		WEN BRACH AND THEFT TO REPORT MADE RELEASED	au			NORTON AVENUE
10 UB1 7 Seit Line 1	H US Alexandrad Star	149 - 1 148 - 1 32 -		CONCH DRIVE	10			CONCH DRIVE
Alla ummer Allanda de no topia e Venere Mar	1 UB Hole 1 UB Hole 1 UB moto	1 (40 - 1 (10 - 1 (7) - 1 (7) - 1 (7) (7) (7) (7) (7) (7) (7) (7) (7) (7)	$\begin{array}{c c c c c c c c c c c c c c c c c c c $	BEACH 45™ STREET	Bit arrays default XI defaults to me day Bit default Xu defaults to me day Bit default Xu defaults to me day Bit default Xu defaults to me day Bit defaults to me day Dit defaults to me day			BEACH 45" STREET
27 (199) N Jan Arkis (1 213 2000) 4	HE - Addition H LANS Anton H JANA Anton H JANA	<u><u><u></u></u><u></u><u></u><u></u><u></u><u></u><u></u><u></u><u></u><u></u><u></u><u></u><u></u><u></u><u></u><u></u><u></u><u></u></u>		BEACH 44" STREET	T1 == Window 50 Window 64 Window 66			BEACH 44" STREET
254	19 190 Autorite for the set of task 20 and the set of task 21 and the set of task 22 and the set of task	······································		BEACH 43 ** STREET	101 102 0 Instants Red Mills III. 101 Bill Analytics Also in the set of the set of the set of the set of t		1 3 40 mode 5 11 5 10 mode 9 4 4 4 1 </td <td>BEACH 43¹⁰ STREET</td>	BEACH 43 ¹⁰ STREET
2H 12HK 12 H-A Max	10 Advances the street		- 2 241 - 2 19 - 1 m - 1 4 4 - 1 20 - 1 1 m - 1	IN THE WATTER OF WOLLINGS TOLD IN THE MARKE TO ALL OF PARTS OF	Marc marc pages still marc pages still st	1.01 - R UR - U U		H THE MATTER OF ALLOWING TILL IN FEE SMALL TO ALL OR THIRS IF
201 20200 11	III Parities	Vie - 1 UII - 1 VII	a b 44 mmm 2 10 - 2 27	NO. 5944	Ida		Image: state Image: state<	NO. 5944
ana meren ern andere et	M Ight Notaccessible (+) (+) 10	Life		ACQUISITION & DAMAGE MAP	Tata	UN 6 UN 6 UN		ACQUISITION & DAMAGE MAP
756 insist	10 14534			DTI OF HOM YORK BOROLOGY OF CALENS	B0 TD1 G Since optime 140 LB1 And drifter BA	1 1 1 1 1 1 1 1 1 1 1 1 1 1 1 1 1 1 1		OTV OF 1004 MORE BREAKS OF BUILDS
200	Num Advances to a new service Bit	NR r VR R		32.47 Disandon Anno as MC Tao May AL Disand	20 CHE 10 The Argent Face Over 10 Latt Automatic	U4 - 7 V8 - 8 16	Image: Second	det desat
107 1000 IS Perry July ISS	0 178 Addata	208 - 1 UN - 1 UN - 1	$\begin{array}{c c c c c c c c c c c c c c c c c c c $	In The Particle Stage namedia as another the processing of the second stage and the second	page training training training training difference difference <thdifference< th=""> difference</thdifference<>			Page of building odd on sendoutled 72,00 dBDD U.S. Stockard of Messurement Jgap Dimension street on MD Ten Mes
105	123 123 14 America in the fold 1	100 1 1/10 1 1/10	i 13 132 0 120 0 120	13410 indicates for man black combers to Particle	Mill Mill A Key & same 112 3.09 Add to be include of equil-table and to be a set of the same HI Add to be include of the same Add to be include of equil-table to be added on the same of the same HI Add to be include of the same	000- 0 000 - 0 000 - 0 000 000- 0 000 - 0 000 - 0 000 000- 0 000 - 0 000 - 0 000 000- 0 000 - 0 000 - 0 000 0 0 000 0 0 0 0 000 0 0 000 0 0 000 0 0 0 0	1 0	13410 indicates ins. map block numbers To Receive Key semants as presided as long as weld
IN NEE I Provi Salay Add.	1 13 Annin 23 Atta	1 120 1 1 120 1 1 100 1 1 100 1 1 1 100 1 1 1 1	i M J J M J J M J J M J J M J J M J J M J J M J J M J J M J J J J J J J J J J J J J J J J	12 belieste for men tel nembers (7) belieste doesge parat numbers	Effy instance Later memory Later memory 250 11002 40 66 64 <t< td=""><td>100 - D 148 - D 148 - D 148</td><td></td><td>teatimen het genn ant establiet mednen kenne speende sakelber</td></t<>	100 - D 148 - D 148 - D 148		teatimen het genn ant establiet mednen kenne speende sakelber
200	43 Augusta U 188 Alexandriad Bur Augusta Augusta		$\begin{array}{c ccccccccccccccccccccccccccccccccccc$	before encoded on the beautifuer for the beautifuer	April 1985 To do the do yet April 1985 April 1986 A	463 507 107 06 10 1 1 1 1 1 1 1 1 1 1 1 1 1 1 1 1 1 1 1	a Lin Lin <thlin< th=""> <thlin< th=""> <thlin< th=""></thlin<></thlin<></thlin<>	toleans that any the indicates that in indicates the indic
24 — — ABATA 6	1 120 an eller 2	II II III IIII IIIII IIIIII IIIIIIIIIIIIIIIIIIIIIIIIIIIIIIIIIIII		nary val, increases	Asso → asso i and			ANTY AUL INCOMPANY
24 194 2 (27 / 27 7)	NE VIII Addition		- 3 10 min 1 100 - 1 100 -	N N	All annual to annual the second to be an an inter-	AG2 10 17 17	* · · · · · · · · · · · · · · · · · · ·	All Isonastand
ald JEON II me 1994 2º hull, Mercel	Bit A constant case of the 1 Addition case the time are not an even 1 Addition case the time are not an even 1 Addition case the time are not an even 1 Addition case the time are not an even	1/0 - 4 UN - 4 UN -		BRAN	Ligit	vai - ii 101 - ii vai		28860 777777

READER'S GUIDE

1456

The City Record (CR) is, published each business day and includes notices of proposed New York City procurement actions, contract awards, and other procurement-related information. Solicitation notices for most procurements valued at or above \$100,000 for information technology and for construction and construction related services, above \$50,000 for other services, and above \$25,000 for other goods are published for at least one day. Other types of procurements, such as sole source, require notice in the City Record for five consecutive days. Unless otherwise specified, the agencies and offices listed are open for business Mondays thru Fridays from 9:00 A.M. to 5:00 P.M. except legal holidays.

NOTICE TO ALL NEW YORK CITY CONTRACTORS

The New York State Constitution ensures that all laborers. workers or mechanics employed by a contractor or subcontractor doing public work are to be paid the same wage rate that prevails in the trade where the public work is being done. Additionally, New York State Labor Law §§ 220 and 230 provide that a contractor or subcontractor doing public work in construction or building service must pay its employees no less than the prevailing wage. Section 6-109 (the Living Wage Law) of the New York City Administrative Code also provides for a "living wage", as well as prevailing wage, to be paid to workers employed by City contractors in certain occupations. The Comptroller of the City of New York is mandated to enforce prevailing wage. Contact the NYC Comptrollers Office at www.comptroller.nyc.gov, click on Labor Law Schedules to view rates.

New York City's "Burma Law" (Local Law No. 33 of 1997) No Longer to be Enforced. In light of the United States Supreme Court's decision in <u>Crosby v. National Foreign</u> <u>Trade Council</u>, 530 U.S. 363 (2000), the City has determined that New York City's Local Law No. 33 of 1997 (codified in Administrative Code Section 6-115 and Charter Section 1524), which restricts City business with banks and companies doing business in Burma, is unconstitutional. This is to advise, therefore, that the language relating to Burma contained in existing New York City contracts may not be enforced.

CONSTRUCTION/CONSTRUCTION SERVICES OR CONSTRUCTION RELATED SERVICES

The City of New York is committed to achieving excellence in the design and construction of its capital program, and building on the tradition of innovation in architecture and engineering that has contributed to the City's prestige as a global destination.

VENDOR ENROLLMENT APPLICATION

New York City procures approximately \$7 billion worth of goods, services, construction and construction-related services every year. The NYC Procurement Policy Board Rules require that agencies primarily solicit from established mailing lists called bidder/proposer lists. To register for these lists--free of charge-, prospective suppliers should fill out and submit the NYC-FMS Vendor Enrollment application.

- Online at http://nyc.gov/selltonyc
- To request a hardcopy application, call the Vendor Enrollment Center at (212) 857-1680. Attention Existing Suppliers:

Even if you already do business with NYC agencies, be sure to fill out an application. We are switching over to citywide, centralized Bidders Lists instead of the agency-specific lists previously used to issue notices about upcoming contract opportunities. To continue receiving notices of New York City contract opportunities, you must fill out and submit a NYC-FMS Vendor Enrollment application.

If you are uncertain whether you have already submitted an application, call us at $\left(212\right)$ 857-1680.

SELLING TO GOVERNMENT TRAINING WORKSHOP New and experienced vendors are encouraged to register for

NON-MAYORAL ENTITIES

The following agencies are not subject to Procurement Policy Board rules and do not follow all of the above procedures: City University, Department of Education, Metropolitan Transportation Authority, Health & Hospitals Corporation, Housing Authority. Suppliers interested in applying for inclusion on bidders list should contact these entities directly (see Vendor Information Manual) at the addresses given.

PUBLIC ACCESS CENTER

The Public Access Center is available to suppliers and the public as a central source for supplier-related information through on-line computer access. The Center is located at 253 Broadway, 9th floor, in lower Manhattan, and is open Monday through Friday from 10:00 A.M to 3:00 P.M. For information, contact the Mayor's Office of Contract Services

ATTENTION: NEW YORK CITY MINORITY AND WOMEN OWNED BUSINESS ENTERPRISES

Join the growing number of Minority and Women Owned Business Enterprises (M/WBEs) that are competing for New York City's business. In order to become certified for the program, your company must substantiate that it: (1) is at least fifty-one percent (51%) owned, operated and controlled by a minority or woman and (2) is either located in New York City or has a significant tie to New York City's business community. To obtain a copy of the certification application and to learn more about the program, contact the New York City Department of Small Business Services, 110 William Street, 2nd Floor, New York, New York 10038 (212) 513-6311.

PROMPT PAYMENT

at (212) 788-0010.

It is the policy of the City of New York to pay its bills promptly. The Procurement Policy Board Rules generally require that the City pay its bills within 30 days after the receipt of a proper invoice. The City now pays interest on all late invoices. The grace period that formerly existed was eliminated on July 1, 2000. However, there are certain types of payments that are not eligible for interest. These are listed in Section 4-06 of the Procurement Policy Board Rules. The Comptroller and OMB determine the interest rate on late payments twice a year, in January and in July.

PROCUREMENT POLICY BOARD RULES

The Rules may also be accessed on the City Website, http://nyc.gov/selltonyc

COMMON ABBREVIATIONS USED IN THE CR

The CR contains many abbreviations. Listed below are simple explanations of some of the most common ones appearing in the CR:

- AB Acceptable Brands List
- ACAccelerated Procurement
- $AMT \dots \dots Amount \ of \ Contract$
- BLBidders List
- CSB.....Competitive Sealed Bidding (including multi-step)
- CB/PQ......CB from Pre-qualified Vendor List CP.....Competitive Sealed Proposal
- (including multi-step)
- CP/PQCP from Pre-qualified Vendor List
- CRThe City Record newspaper
- DA.....Date bid/proposal documents available
- DUEBid/Proposal due date; bid opening date EMEmergency Procurement
- IGIntergovernmental Purchasing
- LBE.....Locally Based Business Enterprise
- M/WBEMinority/Women's Business Enterprise
- NA.....Negotiated Acquisition
- NOTICE....Date Intent to Negotiate Notice was published in CR
- OLB.....Award to Other Than Lowest Responsible & Responsive Bidder/Proposer
- PIN.....Procurement Identification Number
- PPBProcurement Policy Board
- PQ.....Pre-qualified Vendors List
- RS.....Source required by state/federal law or grant
- SCEService Contract Short-Term Extension DPDemonstration Project
- SS.....Sole Source Procurement
- ST/FED.....Subject to State &/or Federal requirements

NA/9.....New contractor needed for changed/additional work NA/10......Change in scope, essential to solicit one or limited number of contractors NA/11.....Immediate successor contractor required due to termination/default For Legal services only: NA/12......Specialized legal devices needed; CP not advantageous WASolicitation Based on Waiver/Summary of Circumstances (Client Services/BSB or CP only) WA1Prevent loss of sudden outside funding WA2Existing contractor unavailable/immediate need WA3Unsuccessful efforts to contract/need continues IGIntergovernmental Purchasing (award only) IG/F.....Federal IG/S.....State IG/OOther EMEmergency Procurement (award only) An unforeseen danger to: EM/A.....Life EM/B.....Safety EM/C.....Property EM/D.....A necessary service ACAccelerated Procurement/markets with significant short-term price fluctuations SCEService Contract Extension/insufficient time; necessary service; fair price Award to Other Than Lowest Responsible & Responsive Bidder or Proposer/Reason (award only) OLB/a.....anti-apartheid preference OLB/b.....local vendor preference OLB/c.....recycled preference OLB/d.....other: (specify) HOW TO READ CR PROCUREMENT NOTICES Procurement Notices in the CR are arranged by alphabetically listed Agencies, and within Agency, by Division if any. The notices for each Agency (or Division) are further divided into three subsections: Solicitations,

Awards; and Lists & Miscellaneous notices. Each of these subsections separately lists notices pertaining to Goods, Services, or Construction. Notices of Public Hearings on Contract Awards appear at the end of the Procurement Section. At the end of each Agency (or Division) listing is a paragraph giving the specific address to contact to secure, examine and/or to submit bid or proposal documents, forms, plans, specifications, and other information, as well as where bids will be publicly opened and read. This address should be used for the purpose specified UNLESS a different one is

given in the individual notice. In that event, the directions in the individual notice should be followed. The following is a SAMPLE notice and an explanation of the notice format used by the CR.

SAMPLE NOTICE:

POLICE

DEPARTMENT OF YOUTH SERVICES

SOLICITATIONS

Services (Other Than Human Services)

BUS SERVICES FOR CITY YOUTH PROGRAM – Competitive Sealed Bids – PIN# 056020000293 – DUE 04-21-03 AT 11:00 A.M.

Use the following address unless otherwise specified in notice, to secure, examine or submit bid/proposal documents, vendor pre-qualification and other forms; specifications/blueprints; other information; and for opening and reading of bids at date and time specified above.

NYPD, Contract Administration Unit, 51 Chambers Street, Room 310, New York, NY 10007. Manuel Cruz (646) 610-5225.

- 🖝 m27-30
- EXP

EXPLANATION

a free training course on how to do business with New York City. "Selling to Government" workshops are conducted by the Department of Small Business Services, 110 William Street, New York, NY 10038. Morning and afternoon sessions are convened on the first Tuesday of each month. For more information, and to register, call (212) 618-8845.

PRE-QUALIFIED LIST

New York City procurement policy permits agencies to develop and solicit from pre-qualified lists of vendors, under prescribed circumstance. When it is decided by an agency to develop a pre-qualified list, criteria for pre-qualification must be clearly explained in the solicitation and notice of the opportunity to pre-qualify for that solicitation must be published in at least five issues of the *CR*.

Information and qualification questionnaires for inclusion on such list may be obtained directly from the Agency Chief Contracting Officer at each agency, (see Vendor Information Manual). A completed qualification Questionnaire may be submitted to the Chief Contracting Officer at any time, unless otherwise indicated and action (approval or denial) shall be taken by the agency within 90 days from the date of submission. Any denial or revocation of pre-qualified status can be appealed to the Office of Administrative Trials and Hearings, (OATH), Section 3-11 of the Procurement Policy Board Rules describes the criteria for the general use of prequalified lists.

KEY TO METHODS OF SOURCE SELECTION

The Procurement Policy Board (PPB) of the City of New York has by rule defined the appropriate methods of source selection for City procurement and reasons justifying their use. The CR procurement notices of many agencies include an abbreviated reference to the source selection method utilized. The following is a list of those methods and the abbreviations used:

CSB.....Competitive Sealed Bidding (including multi-step)

Special Case Solicitations/Summary of Circumstances:

CP.....Competitive Sealed Proposal (including multi-step)

CP/1Specifications not sufficiently definite

CP/2Judgement required in best interest of City

CP/3Testing required to evaluate

CB/PQ/4

$CP/PQ/4\ldots CB$ or CP from Pre-qualified Vendor List/

Advance qualification screening needed

DP.....Demonstration Project

SS.....Sole Source Procurement/only one source

RS.....Procurement from a Required Source/ST/FED

NA.....Negotiated Acquisition

For ongoing construction project only:

NA/8.....Compelling programmatic needs

P	υ	ы	ιU	Ŀ	D	Ŀ	P.	A	τ.	I I	VL	21	N	T

DEPARTMENT OF YOUTH SERVICES ■ SOLICITATIONS

ITEM

Services (Other Than Human Services)

BUS SERVICES FOR CITY YOUTH PROGRAM CSB PIN # 056020000293 DUE 04-21-03 AT 11:00 am

Use the following address unless otherwise specified in notice, to secure, examinesubmit bid/proposal documents; etc. Name of contracting agency

Name of contracting division

Type of Procurement action

Category of procurement

Short Title

Method of source selection Procurement identification number Bid submission due 4-21-03 by 11:00 am; bid opening date/time is the same.

Paragraph at the end of Agency Division listing giving contact information, or submit bid/information or and Agency Contact address

NYPD, Contract Administration Unit 51 Chambers Street, Room 310 New York, NY 10007. Manuel Cruz (646) 610-5225.

Indicates New Ad

Date that notice appears in City Record

NUMBERED NOTES

m27-30

Numbered Notes are Footnotes. If a Numbered Note is referenced in a notice, the note so referenced must be read as part of the notice. **1.** All bid deposits must be by company certified check or money order made payable to Agency or Company.