

# THE CITY RECORD

Official Journal of The City of New York

## **VOLUME CXL NUMBER 24**

#### TUESDAY, FEBRUARY 5, 2013

PRI	4	$\alpha$

THE CITY RECORD

TABLE OF CONTENTS				
PUBLIC HEARINGS & MEETINGS				
Brooklyn Borough President				
Bronx Borough President				
Staten Island Borough President385				
City University				
City Planning Commission				
Community Boards390				
Districting Commission				
Finance				
Franchise and Concession Review				
Committee				

Information Technology and			
Telecommunications			
Labor Relations			
Landmarks Preservation Commission $\dots 390$			
Transportation			
PROPERTY DISPOSITION			
Citywide Administrative Services $\dots391$			
Citywide Purchasing391			
Police			
PROCUREMENT			
Citywide Administrative Services $\dots391$			
Citywide Purchasing391			

Municipal Supply Services391
Vendor Lists
Comptroller
Information Systems391
Design and Construction
Contracts
Economic Development Corporation392
Contracts
Education
Contracts and Purchasing
Environmental Protection
Agency Chief Contracting Officer392

Information Technology and		
Telecommunications392		
School Construction Authority		
Youth and Community Development 392		
SPECIAL MATERIALS		
City Planning Commission		
Collective Bargaining		
Office of the Mayor		
Changes in Personnel		
<b>READER'S GUIDE</b> 396		

Health and Hospitals Corporation . . . . . 392

## THE CITY RECORD

# MICHAEL R. BLOOMBERG, Mayor

EDNA WELLS HANDY, Commissioner, Department of Citywide Administrative Services, **ELI BLACHMAN,** Editor of The City Record.

Published Monday through Friday, except legal holidays by the Department of Citywide Administrative Services of the City of New York under Authority of Section 1066 of the New York City Charter.

Subscription–\$500 a year; daily, \$4.00 a copy (\$5.00 by mail) POSTMASTER: Send address changes to THE CITY RECORD, 1 Centre Street, 17th Floor, New York, N.Y. 10007 - 1602

Subscription Changes/Information

1 Centre Street, 17th Floor New York N.Y. 10007-1602 Telephone (212) 669-8252

The City of New York Home Page provides Internet access via the world wide web to THE DAILY CITY RECORD http://www.nyc.gov/cityrecord

Periodicals Postage Paid at New York, N.Y.

# PUBLIC HEARINGS AND MEETINGS

See Also: Procurement; Agency Rules

# BROOKLYN BOROUGH PRESIDENT

PUBLIC HEARINGS

**Editorial Office** 

1 Centre Street, 17th Floor New York N.Y. 10007-1602

Telephone (212) 669-8252

# UNIFORM LAND USE REVIEW PROCEDURE

NOTICE IS HEREBY GIVEN that, pursuant to Sections 82 and 197-C of the New York City Charter, the Brooklyn Borough President will hold a public hearing on the following matters in the Borough President's Court Room, Brooklyn Borough Hall, 209 Joralemon Street, Brooklyn, New York 11201, commencing at 5:30 P.M. on Wednesday, February 6, 2013.

CALENDAR ITEM 1 OCEANVIEW MANOR HOME FOR ADULTS ZONING SPECIAL PERMITS; CHAIR CERTIFICATION **COMMUNITY DISTRICT 13** 130107 ZSK; 130108 ZSK; 130109 ZSK; 130110 ZCK

IN THE MATTER OF applications submitted by Oceanview Manor Home for Adults pursuant to Sections 197-c and 201 of the New York City Charter for the grant of special permits to Sections 74-90, 74-902; and 62-836 to allow the existing domiciliary care facility to be converted to a health relafacility while expanding from 176 beds to 200 bed by enlarging an existing 5-story building located at  $3010~\mathrm{West}$ 33rd Street. These permits will facilitate the use of community facility floor area (up to sixty percent more than otherwise permitted), more coverage of the rear and front yards (recreation and storage uses on the ground floor extensions; additional office space and new bedrooms on the upper floors) and, maintaining the building's street wall height above what is now permitted.

Note: To request a sign language interpreter, or to request TTD services, call Mr. Kevin Parris at (718) 802-3856 at least five business days before the day of the hearing. j31-f6

# BRONX BOROUGH PRESIDENT

■ PUBLIC HEARINGS

A PUBLIC HEARING IS BEING CALLED by the President of the Borough of The Bronx, Honorable Ruben Diaz Jr. for Thursday, February 7, 2013 at 10:00 A.M. in the office of the Borough President, 851 Grand Concourse, Room 206, The Bronx, New York 10451. The following matter will be considered at the hearing:

CD 4-ULURP APPLICATION NO: C 130064 ZMX-IN THE MATTER OF AN application submitted by NR Property 2

LLC pursuant to Sections 197-c and 201 of the New York City Charter for an amendment of the Zoning Map, Section No. 6a:

- 1. changing from an M1-2 District to an R7A District property bounded by a line 360 feet northerly of East 150th Street, a line midway between Gerard Avenue and Walton Avenue, East 150th Street, and Gerard Avenue; and
- 2. establishing within the proposed R7A District a C2-4 District bounded by a line 360 feet northerly of East 150th Street, a line midway between Gerard Avenue and Walton Avenue, East 150th Street, and Gerard Avenue;

Borough of The Bronx, Community District 4, as shown on a diagram (for illustrative purposes only) dated November 13,

ANYONE WISHING TO SPEAK MAY REGISTER AT THE HEARING. PLEASE DIRECT ANY QUESTIONS CONCERNING THIS MATTER TO THE ATTENTION OF THE BOROUGH PRESIDENT'S OFFICE (718) 590-6124.

j31-f6

## STATEN ISLAND BOROUGH PRESIDENT

■ PUBLIC MEETING

Notice of Public Meeting, Staten Island Borough Board on Wednesday, February 6, 2013, Conference Room 122 at 5:30 P.M., Staten Island Borough Hall, Stuyvesant Place, Staten Island, New York 10301.

# CITY UNIVERSITY

■ PUBLIC HEARINGS

# **BOARD OF TRUSTEES**

Notice of Borough Public Hearing, Annual Brooklyn Borough Hearing, Tuesday, February 19, 2013 at 5:00 P.M.

Brooklyn Borough Hall, The Courtroom, 209 Joralemon Street, Brooklyn, New York 11201.

# CITY PLANNING COMMISSION

■ PUBLIC HEARINGS

NOTICE IS HEREBY GIVEN THAT RESOLUTIONS Have been adopted by the City Planning Commission Scheduling public hearings on the following matters to be held at Spector Hall, 22 Reade Street, New York, NY, on Wednesday, February 6, 2013 at 10:00 A.M.

#### BOROUGH OF BROOKLYN No. 1 AQUADILLA CHILD CARE CENTER

C 130018 PQK CD 3 IN THE MATTER OF an application submitted by the Administration for Children's Services and the Department of

Citywide Administrative Services, pursuant to Section 197-c of the New York City Charter for the acquisition of property located at 656 Willoughby Avenue (Block 1769, Lot 7) for continued use as a child care center.

#### **BOROUGH OF MANHATTAN** Nos. 2, 3, 4 & 5 CORNELL NYC TECH CAMPUS No. 2

C 130007 MMM

 ${\bf IN} {\bf \ THE \ MATTER \ OF}$  an application submitted by Cornell University and the New York City Economic Development Corporation, pursuant to Sections 197-c and 199 of the New York City Charter, for an amendment to the City Map involving:

- the establishment of East Main Street, West Main Street, North Loop Road, South Loop Road, East Loop Road and West Loop Road; and
- the establishment of legal grades necessitated thereby.

including authorization for any acquisition or disposition of real property related thereto, in accordance with Map No. 30241, dated October 11, 2012 and signed by the Borough President.

# No. 3

# C 130076 ZMM

 ${\bf IN} {\bf \ THE \ MATTER \ OF}$  an application submitted by Cornell University and New York City Economic Development Corporation pursuant to Sections 197-c and 201 of the New York City Charter for an amendment of the Zoning Map, Section Nos. 8d and 9b, by:

- changing from and R7-2 District to a C4-5 District property bounded by North Loop Road\* and its northwesterly and southeasterly prolongations, the U.S. Pierhead and Bulkhead Line, a line 1380 feet southwesterly of the centerline of North Loop Road\* and its northwesterly and southeasterly prolongations, and the U.S. Pierhead and Bulkhead Line; and
- establishing a Special Southern Roosevelt Island District (SRI) bounded by North Loop Road\* and its northwesterly and southeasterly prolongations, the U.S. Pierhead and Bulkhead Line, a line 1380 feet southwesterly of the centerline of North Loop Road\* and its northwesterly and southeasterly prolongations, and the U.S. Pierhead and Bulkhead Line: as shown on a diagram (for illustrative purposes only) dated October 15, 2012.
- \* Note: North Loop Road is proposed to be mapped under a concurrent related application (C 130007 MMM) for a change in the City Map.

N 130077 ZRM

IN THE MATTER OF an application submitted by Cornell University and NYC Economic Development Corporation pursuant to Section 201 of the New York City Charter for an amendment of the Zoning Resolution of the City of New York, concerning Article XIII, Chapter 3 (Special Southern Roosevelt Island District) establishing a special district in the Borough of Manhattan.

Matter in <u>underline</u> is new, to be added; Matter in strikeout is old, to be deleted; Matter in # # is defined in Section 12-10; \* indicate where unchanged text appears in the Zoning Resolution

# **Establishment of Districts**

Establishment of the Special Southern Hunters Point

Establishment of the Special Southern Roosevelt Island District

In order to carry out the special purposes of this Resolution as set forth in Article XIII, Chapter 3, the #Special Southern Roosevelt Island District# is hereby established.

**Definitions** 

Establishment of the Special Southern Hunters Point District

The "Special Southern Roosevelt Island District" is a Special Purpose District designated with the letters "SRI" in which regulations set forth in Article XIII, Chapter 3, apply. The #Special Southern Roosevelt Island District# appears on #zoning maps# superimposed on other districts and, where indicated, its regulations supplement, modify and supersede those of the districts on which it is superimposed.

**Article XIII - Special Purpose Districts** 

Special Southern Roosevelt Island District

## 133-00 GENERAL PURPOSES

The #Special Southern Roosevelt Island District# established in this Resolution is designed to promote and protect public health, safety and general welfare. These general goals include, among others, the following specific purposes:

- providing opportunities for the development of an academic and research and development campus in a manner that benefits the surrounding community;
- (b) allowing for a mix of residential, retail, and other commercial uses to support the academic and research and development facilities and complementing the urban fabric of Roosevelt Island;
- (c) establishing a network of publicly accessible open areas that take advantage of the unique location of Roosevelt Island and that integrate the academic campus into the network of open spaces on Roosevelt Island and provide a community amenity;
- (d) strengthening visual and physical connections between the eastern and western shores of  $\underline{Roosevelt\ Island\ by\ establishing\ publicly\ accessible}$ connections through the Special District and above grade view corridors;
- encouraging alternative forms of transportation by (e) eliminating required parking and placing a maximum cap on permitted parking;
- providing flexibility of architectural design within limits established to assure adequate access of light and air to the street and surrounding waterfront open areas, and thus to encourage more attractive and innovative building forms; and
- promoting the most desirable use of land in this (g) area and thus conserving the value of land and buildings, and thereby protect the City's tax revenues.

#### <u>133-01</u> **Definitions**

Definitions specifically applicable to this Chapter are set forth in this Section and may modify definitions set forth in Section 12-10 (DEFINITIONS). Where matter in italics is defined both in Section 12-10 and in this Chapter, the definitions in this Chapter shall govern.

The definition of "base plane" is hereby modified to mean elevation 19.0, which elevation reflects the measurement in feet above Belmont Island Datum, which is 2.265 feet below the mean sea level at Sandy Hook, NJ.

# Development Parcel

The "Development Parcel" shall mean all of the property located within the boundaries of the #Loop Road#, as shown on Map 1 in Appendix A of this Chapter. The #Development Parcel# shall be deemed a single #zoning lot# for the purpose of applying all regulations of this Resolution.

# Loop Road

Loop Road" shall be comprised of the East Loop Road, the North Loop Road, the South Loop Road, and the West Loop Road, as shown on Map 1 in Appendix A of this Chapter. All such roads shall be deemed separate #streets# for the purposes of applying all regulations of this Chapter and shall not generate #floor area#.

# 133-02

# **General Provisions**

The provisions of this Chapter shall apply within the #Special Southern Roosevelt Island District#. The regulations of all other Chapters of this Resolution are applicable, except as superseded, supplemented or modified by the provisions of this Chapter. In the event of a conflict between the provisions of this Chapter and other regulations of this Resolution, the provisions of this Chapter shall control.

# District Plan and Maps

The regulations of this Chapter are designed to implement the #Special Southern Roosevelt Island# District Plan.

The District Plan includes the following maps:

Map 1 - Special Southern Roosevelt Island District, Development Parcel, and Loop Road Map 2 – Public Access Areas

The Maps are located in Appendix A of this Chapter and are hereby incorporated and made part of this Resolution. The Maps are incorporated for the purpose of specifying locations where the special regulations and requirements set forth in the text of this Chapter apply.

## Applicability of Article III, Chapter 6 (Accessory Off-**Street Parking and Loading Regulations**)

The provisions of Article III, Chapter 6 (Accessory Off-Street Parking and Loading Regulations) shall not apply in the #Special Southern Roosevelt Island District#. In lieu thereof, a maximum of 500 #accessory# parking spaces shall be permitted, which may be made available for public use.

However, bicycle parking shall be provided in accordance with the provisions of Section 36-70 (BICYCLE PARKING).

#### Applicability of Special Regulations Applying in the Waterfront Area

The provisions of Article VI, Chapter 2 (Special Regulations Applying in the Waterfront Area) shall not apply in the #Special Southern Roosevelt Island District#. In lieu thereof, the area between the shoreline and the western #street line# of the #West Loop Road# and the area between the shoreline and the eastern #street line# of the #East Loop Road# shall be used exclusively for open recreational uses, and shall be accessible daily from 6am to 10pm between April 15th and October 31st and from 7:00 A.M. to 8:00 P.M. for the remainder of the year.

# SPECIAL USE REGULATIONS

#### 133-11

## Additional Uses

Within the #Development Parcel#, the provisions of Section 32-10 (Uses Permitted As-Of-Right) are modified to permit Use Group 17B research, experimental or testing laboratories.

#### 133-12

<u>Location within buildings</u>

Within the #Development Parcel#, the provisions of Section 32-422 (Location of floors occupied by commercial uses) shall not apply.

#### 133-20

SPECIAL BULK REGULATIONS

Within the #Development Parcel#, the special #bulk# regulations of this Section 133-20, inclusive, shall apply.

# **133-21**

# Floor Area Ratio

The #floor area# provisions of Section 23-14 (Minimum Required Open Space, Open Space Ratio, Maximum Lot Coverage and Maximum Floor Area Ratio), shall be modified to permit a maximum #residential floor area ratio# of 3.44 without regard to #height factor#. In addition, the maximum permitted #floor area ratio# for a Use Group 17B research, experimental or testing laboratory shall be 3.40.

# **Lot Coverage**

The #open space ratio# requirements of Section 23-14 (Minimum Required Open Space, Open Space Ratio, Maximum Lot Coverage and Maximum Floor Area Ratio), and the #lot coverage# requirements of Sections 23-14 (Minimum Required Open Space, Open Space Ratio, Maximum Lot Coverage and Maximum Floor Area Ratio) and 24-11(Maximum Floor Area Ratio and Percentage of Lot Coverage) shall not apply. In lieu thereof, the aggregate #lot coverage# for all #buildings# shall comply with the following:

- The maximum #lot coverage# from the #base plane# to a height that is 20 feet above the #base plane# shall be 70 percent.
- The maximum #lot coverage# from a height that is more than 20 feet above the #base plane# to a height that is 60 feet above the #base plane# shall be 60 percent.
- The maximum #lot coverage# from a height that is more than 60 feet above the #base plane# to a height that is 180 feet above the #base plane# shall
- The maximum #lot coverage# above a height of 180 feet above the #base plane# shall be 25 percent.

# **Height and Setback**

The height and setback regulations of Sections 23-60, 24-50, and 33-40 shall apply except as modified by this Section. All heights shall be measured from the #base plane.#

# 133-231

# **Modification of height and setback controls**

#Buildings or other structures# may exceed the underlying height and setback regulations for a percentage of the length of each #street line# of the #Loop Road# as follows:

- #North Loop Road#: 65 percent
- #East Loop Road#: 35 percent
- #West Loop Road#: 35 percent (c)
- (d) #South Loop Road#: 65 percent

Furthermore, the #street line# length percentage limitations set forth in paragraphs (a) through (d) of this Section may be  $\underline{exceeded}\ by\ one\ percentage\ point\ for\ every\ two\ percentage$ points that the #lot coverage# within 50 feet of a #street line# is less than the following percentage:

- #North Loop Road#: 50 percent (1)
- (2)#East Loop Road#: 30 percent
- (3)#South Loop Road#: 50 percent
- #West Loop Road#: 30 percent (4)

All portions of #buildings or other structures# that exceed the underlying height and setback regulations in accordance with this Section shall comply with the height regulations of Section 133-232.

## 133-232

## **Height regulations**

For the portion of any #building or other structure# exceeding the height and setback controls set forth in Section 133-231, the maximum height of such portion located within 500 feet of the #North Loop Road# shall be 320 feet, exclusive of permitted obstructions allowed by the underlying height and setback regulations, and the maximum height for any such portion on the remainder of the #Development Parcel# shall be 280 feet, exclusive of such permitted obstructions.

## Maximum area of stories above a height of 180 feet

The gross area of any #story# located entirely above a height of 180 feet shall not exceed 15,000 square feet. Where a single #building# has multiple #stories# entirely above a height of 180 feet, each such #story# shall not exceed a gross area of 15,000 square feet.

#### **133-234**

#### **Permitted Obstructions**

Sections 23-62 (Permitted Obstructions), 24-62 (Permitted Obstructions) and 33-42 (Permitted Obstructions) shall be modified to allow #accessory# energy generating systems on the roof of a #building#, or any other structures supporting such systems, as permitted obstructions, without limitations.

#### **Distance Between Buildings**

The requirements of Sections 23-70 (Minimum Required Distance Between Two or More Buildings on a Single Zoning Lot) and 23-82 (Building Walls Regulated by Minimum Spacing Requirements) shall not apply, provided that if two or more #buildings# or portions of #buildings# are detached from one another at any level, such #buildings#, or such detached portions of #buildings# shall at no point be less than eight feet apart at or below a height of 180 feet, and shall at no point be less than 60 feet apart above a height of 180 feet.

# **133-25**

# **Modification of Bulk Regulations**

Within the #Special Southern Roosevelt Island District#, the City Planning Commission may authorize a modification of the #bulk# regulations of this Chapter and the underlying #bulk# regulations, except #floor area# regulations, provided the Commission finds that:

- such modifications are necessary to achieve the programmatic requirements of the academic and research and development campus;
- such distribution of #bulk# will result in better site planning and will thus benefit both the residents, occupants or users of the #Special Southern Roosevelt Island District# and the surrounding neighborhood;
- such distribution of #bulk# will permit adequate access of light and air to surrounding public access areas, #streets# and properties; and
- that such distribution of #bulk# will not unduly increase the #bulk# of #buildings# in the #Special Southern Roosevelt Island District#, to the detriment of the occupants or users of #buildings# in the #Special Southern Roosevelt Island District# or on nearby #blocks#.

# PUBLIC ACCESS AREAS

At least 20 percent of the #lot area# of the #Development Parcel# shall be publicly accessible and shall include, but need not be limited to, a Central Open Area, a North-South Connection, and a Waterfront Connection Corridor, the size and location requirements for which are set forth in Section 133-31. Any supplemental public access areas provided in order to meet the minimum public access #lot area# requirements of this Section shall comply with the requirements of paragraph (d) of Section 133-31. Design and operational standards for such public access areas are set forth in Section 133-32.

# Size and Location of Public Access Areas

Central Open Area

A Central Open Area shall front upon the #West Loop Road# for a minimum linear distance of 150 feet and be located at least 300 feet south of the #North Loop Road#, and at least 300 feet north of the #South Loop Road#. The Central Open Area shall be at least 30,000 square feet in area, with no portion having a dimension less than 20 feet in all directions counting towards such minimum area.

North-South Connection

A continuous pedestrian connection shall be provided through the #Development Parcel# from the #North Loop Road#, or from the #West Loop

Road# or #East Loop Road# within 200 feet of the #North Loop Road#, to the #South Loop Road#, or to the #West Loop Road# or #East Loop Road# within 200 feet of the #South Loop Road#. Such North-South connection shall have a minimum width of 50 feet throughout its required length. The North-South Connection shall include at least one segment with a minimum length of 300 feet located more than 100 feet from both the #West Loop Road# and #East Loop Road#.

The North-South Connection shall connect to the Central Open Area either directly, or through a supplemental public access area having a minimum width of 30 feet. In the event that the North-South Connection traverses the Central Open Area, the area within the North-South Connection, as determined by its length and minimum required width shall not be included in the 30,000 square foot minimum area of the Central Open Area.

There shall be at least one publicly accessible connection from each of the #East Loop Road# and the #West Loop Road# to the North-South Connection. Such connections shall have a minimum width of 30 feet, and shall be located a minimum of 300 feet south of the #North Loop Road# and a minimum of 300 feet north of the #South Loop Road#. In addition, such connections may be coterminous with the Waterfront Connection Corridor required by paragraph (c) of this Section.

#### Waterfront Connection Corridor c.

A Waterfront Connection Corridor shall be provided through the #Development Parcel# allowing for pedestrian access between the western boundary of the #East Loop Road# and either the eastern boundary of the #West Loop Road# or the eastern boundary of the Central Open Area. Such corridor  $\underline{shall} \ \underline{be} \ \underline{located} \ \underline{in} \ \underline{its} \ \underline{entirety} \ \underline{in} \ \underline{the} \ \underline{area} \ \underline{located}$ 300 feet south of the #North Loop Road# and 300 feet north of the #South Loop Road#. The Waterfront Connection Corridor shall have a minimum width of 30 feet.

#### Supplemental Public Access d.

Supplemental public access areas may be located anywhere within the #Development Parcel#, provided such areas have a minimum dimension of 20 feet in all directions and connect directly to one or more of the #Loop Roads#, the North-South Connection, the Central Open Space, and the Waterfront Connection Corridor.

#### 133-32 **Design Requirements for Public Access Areas**

(a) Level of public access areas and limits on coverage At least 80 percent of publicly accessible areas shall be located at grade level, or within five feet of grade level, as such grade level may change over the #Development Parcel#, and shall be open to the sky. The remainder of such publicly accessible areas may be enclosed, covered by a structure, or located more than five feet above or below grade level, provided that such publicly accessible areas are directly accessible from public access areas that are at grade level or within five feet of grade level, and in all cases have a minimum clear height of 15

> At least 50% of the linear #street# frontage for the Central Open Area required under Section 133-31(a) shall be located at the same elevation as the adjoining sidewalk of the West Loop Road. At least 80% of the area of the Central Open Area shall be open to the sky, and the remainder may be open to the sky or covered by a #building or other structure#. A minimum clear height of 30 feet shall be provided in any area of the Central Open Area covered by a #building or other structure#.

> The northern and southern access points to the North-South Connection shall be located at the same elevation as the adjoining public sidewalk. The elevation of the North-South Connection may vary over the remainder of its length. At least 70 percent of the area of the North-South Connection shall be open to the sky, and the remainder may be open to the sky or covered by a #building or other structure#. A minimum clear height of 15 feet shall be provided in any area of the North-South Connection covered by a #building or other structure#.

> Any portion of the Waterfront Connection Corridor that is covered by a #building# or located within a #building#, shall have a minimum clear height of 30 feet, provided that overhead walkways, structures and lighting occupying in the aggregate no more than 10 percent of the area of the Waterfront Connection Corridor, as determined by the minimum required width, shall be permitted within the required clear height.

#### (b) Clear paths

The North-South Connection and the Waterfront Connection Coprridor shall each have a clear path of 12 feet throughout their entire required lengths, including those connections required between the North-South Connection and the #East# and #West Loop Roads#. All such clear paths shall be accessible to persons with disabilities.

Permitted obstructions

Permitted obstructions allowed under paragraph (a) of Section 62-611 may be located within any required public access area, provided that no such  $\underline{permitted\ obstructions\ shall\ be\ located\ within\ a}$ required clear path. Furthermore, kiosks may be up to 500 square feet in area, and open air cafes may occupy not more than five percent of any required public access area.

## Seating

A minimum of one linear foot of seating shall be provided for each 200 square feet of required public access areas. Required seating types may be moveable seating, fixed individual seats, fixed benches with or without backs, and design-feature seating such as seat walls, planter edges or steps. All required seating shall comply with the following standards:

- Seating shall have a minimum depth of (1) 18 inches. Seating with 36 inches or more in depth may count towards two seats, provided there is access to both sides. When required seating is provided on a planter ledge, such ledge must have a minimum depth of 22 inches.
- Seating shall have a height not less than 16 inches nor greater than 20 inches above the level of the adjacent walking surface. However, as described in paragraph (5) of this Section, seating steps may have a height not to exceed 30 inches and seating walls may have a height not to exceed 24 inches.
- (3) At least 50 percent of the linear feet of fixed seating shall have backs at least 14 inches high and a maximum seat depth of 20 inches. Walls located adjacent to a seating surface shall not count as seat backs. All seat backs must either be contoured in form for comfort or shall be reclined from vertical between 10 to 15 degrees.
- Moveable seating shall be credited as 24 inches of linear seating per chair. All moveable seats must have backs and a maximum seat depth of 20 inches. Moveable chairs shall not be chained, fixed, or otherwise secured while the public access area is open to the public.
- Seating steps and seating walls may be used for required seating if such seating does not, in aggregate, represent more than 15 percent of the linear feet of all required seating. Seating steps shall not include any steps intended for circulation and must have a height not less than six inches nor greater than 30 inches and a depth not less than 18 inches. Seating walls shall have a height not greater than 18 inches; such seating walls, however, may have a height not to exceed 24 inches if they are located within 10 feet of an edge of a public access area.

Seating shall be provided in the Central Open Area in an amount equal to a minimum of one linear foot for every 100 square feet of the Central Open Area. Such seating shall include at least one moveable chair for every 500 square feet of the Central Open Area, and at least one other seating type. One table shall be provided for every four moveable chairs. At least 15 percent of the required seating shall be located within 20 feet of any #Loop Road#, and at  $\underline{least\ 10\ percent\ of\ such\ required\ seating\ shall\ be}$ located within 20 feet of the North-South Connection or any Supplemental Public Access Area that connects the Central Open Area to the North-South Connection.

Seating shall be provided in the North-South Connection in an amount equal to at least one linear foot for every 150 square feet of the North-South Connection. At least 20 linear feet of such seating shall be located within 20 feet of its northern entrance and an additional 20 linear feet of such seating shall be located within 20 feet of its southern entrance. There shall be at least two types of seating in the North-South Connection.

At least 20 percent of the required public access areas on the #Development Parcel# shall be comprised of planted areas, including planting beds and lawns.

At least 30 percent of the Central Open Area shall be planted with lawns, planting beds, or a combination thereof.

#### (f) **Hours**

All required public access areas shall be open daily from 6:00 A.M. to 10:00 P.M. between April 15th

and October 31st and from 7:00 A.M. to 8:00 P.M. for the remainder of the year. Signs stating that the North-South Connection is publicly accessible shall be posted at its northern and southern entrances. Signs indicating that the Central Open Space is publicly accessible shall be posted at its entrance from the West Loop Road and the North-South Connection.

387

#### **133-40**

#### **BUILDING PERMITS**

The Department of Buildings shall not approve any application for a building permit for a #development# or an #enlargement# unless such application shows the location of the Central Open Area, the North-South Connection and the Waterfront Connection Corridor, and any Supplemental Public Access Areas, for the purposes of demonstrating that the required amount of public access area, as set forth in Sections 133-30 and 133-31, is able to be accommodated on the #Development Parcel#.

# 133-50

## **PHASING**

The public access areas required pursuant to Section 133-30, inclusive, may be built out in phases on the #Development Parcel# in accordance with this Section.

- Prior to obtaining a temporary or permanent a. certificate of occupancy for more than 300,000 square feet of #floor area# #developed# or #enlarged# on the #Development Parcel#, at least 25,000 square feet of public access area shall be substantially completed and shall be open to the
- b. Prior to obtaining a temporary or permanent certificate of occupancy for more than 500,000 square feet of #floor area# #developed# or #enlarged# on the #Development Parcel#, at least 40,000 square feet of public access area shall be substantially completed and shall be open to the public. The Central Open Area shall be part of the public access area required to be substantially completed and open to the public under this paragraph.
- c. Prior to obtaining a temporary or permanent certificate of occupancy for each additional 200,000 square feet of #floor area# #developed# or #enlarged# on the #Development Parcel#, an additional 12,000 square feet of public access area shall be substantially completed and open to the public. A portion of the North-South Connection connecting at least one of the #Loop Roads# and the Central Open Area shall be substantially completed and open to the public prior to obtaining a temporary or permanent certificate of occupancy for more than 750,000 square feet of #floor area# #developed# or #enlarged# on the #Development Parcel#. The Waterfront Connection shall be substantially completed and open to the public prior to obtaining a temporary or permanent certificate of occupancy for more than 900,000 square feet of #floor area# #developed# or #enlarged# on the #Development Parcel#.
- d. Except as set forth above, the open space provided pursuant to this Section may include interim open space areas, provided that all of the Central Open Area, the North-South Connection, and the Waterfront Connection shall be substantially completed prior to the issuance of a temporary or permanent certificate of occupancy for more than 1,700,000 square feet of #floor area developed# or #enlarged# on the #Development Parcel.#

Not more than 20 percent of the #lot area# of the #Development Parcel# shall be required to be improved as public access areas, and the obligation to provide public access areas in accordance with paragraphs (a), (b), (c), and (d) of this Section shall terminate at such time as 20 percent of the #lot area# of the #Development Parcel# has been improved as public access areas and has been opened to the public.

# **133-60**

# MODIFICATION OF PUBLIC ACCESS AREAS

Any public access area may be modified, eliminated, or reconfigured over time, provided that such modification, elimination, or reconfiguration does not reduce the amount of public access area required under Section 133-40 (Phasing) for the amount of #floor area# located on the #Development Parcel# at the time of such activity. Any modified or reconfigured public access area shall comply with the applicable provisions of Section 133-30 (PUBLIC ACCESS AREAS), inclusive.

# **NO-BUILD VOLUME**

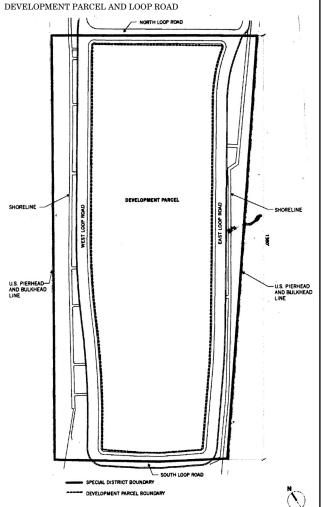
A volume shall be established on the #Development Parcel# between a line that is 300 feet south of the #North Loop Road# and a line that is 300 feet north of the #South Loop Road#. Such volume shall extend from the #East Loop Road# to the #West Loop Road# along a line that is within 30 degrees of the line connecting true east and true west. The minimum width of such volume shall be 50 feet, with its lowest level 60 feet above the #base plane#. Such volume shall be open to the sky. No obstructions of any kind shall be permitted within such volume.

# APPENDIX A

#Special Southern Roosevelt Island District# Plan

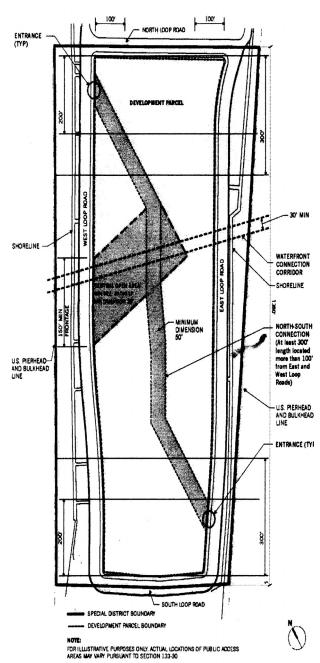
Map 1 - Special Southern Roosevelt Island District, **Development Parcel and Loop Road** 

MAP 1 - SPECIAL SOUTHERN ROOSEVELT ISLAND DISTRICT.



Map 2 - Public Access Areas

MAP 2 – PUBLIC ACCESS AREAS



No. 5

**CD** 8 C130078 PPM IN THE MATTER OF an application submitted by the NYC Department of Citywide Administrative Services (DCAS), pursuant to Section 197-c of the New York City Charter, for the disposition to the New York City Land Development Corporation (NYCLDC) of city-owned property located on Block 1373, Lot 20 and p/o Lot 1, pursuant to zoning. NOTICE

On Wednesday, February 6, 2013, at 10:00 A.M., in Spector Hall, at the Department of City Planning, 22 Reade Street, in Lower Manhattan, a public hearing is being held by the Office of the Deputy Mayor for Economic Development in conjunction with the above

ULURP hearing to receive comments related to a Draft **Environmental Impact Statement (DEIS) concerning** disposition of City-owned property, approval of the lease and sale terms of the disposition parcels, amendment of the NYC Health and Hospitals Corporation operating agreement with the city in order to surrender a portion of the project site, zoning map changes and zoning text amendments, and a City map amendment to map a one-way loop road surrounding the project site and its connection to Main Street as a city street. Roosevelt Island Operating Corporation's actions as an involved agency may include amendment of the 1969 Master Lease originally between the City and the NYS Urban Development Corporation (RIOC's predecessor in interest) and related actions. It is also possible that an approval from the U.S. Environmental Protection Agency would be required with respect to a geothermal well system that may be part of the project. The proposed actions would facilitate an initiative by the Office of the Deputy Mayor for Economic Development to allow for the development of an applied science and engineering campus, Cornell NYC Tech, on Roosevelt Island by Cornell University of an approximately 1.8 million gross square feet (gsf) of building space, of which 620,000 gsf must be for academic use. The project site is located in Manhattan Community District 8 on the southern portion of Roosevelt Island, south of the Ed Koch Queensboro Bridge.

The zoning map amendment would rezone the project site and surrounding area from R7-2 to C4-5, and to map the Special Southern Roosevelt Island District over the same area. The zoning text amendments would create the Special Southern Roosevelt Island District and establish special use, bulk, and public access controls for the rezoning area. The Special District is intended to create a uniform, flexible framework for the ongoing development of the Cornell NYC Tech campus. The proposed C4-5/Special Southern Roosevelt Island District zoning designation would allow for the commercial uses anticipated with the project up to a maximum FAR of 3.4. Residential uses in the C4-5/Special Southern Roosevelt Island District would be permitted to a maximum FAR of 3.44, and community facility uses would be allowed to a maximum FAR of 6.5. Use Group 17B research labs would also be allowed under the C4-5/Special Southern Roosevelt Island District, to a maximum FAR of 3.4. Comments are requested on the DEIS and will be accepted until Tuesday, February 19, 2013.

This hearing is being held pursuant to the State Environmental Quality Review Act (SEQRA) and City Environmental Quality Review (CEQR), CEQR No. 12DME004M.

#### BOROUGH OF QUEENS No. 6 AIRTRAIN TEXT AMENDMENT

N 130096 ZRQ IN THE MATTER OF an application submitted by the

Department of City Planning pursuant to Section 201 of the New York City Charter, for an amendment of the Zoning Resolution of the City of New York, relating to Article XI Chapter 5 (Special Downtown Jamaica District) to modify the bulk and sidewalk regulations of the Special Downtown Jamaica District.

Matter in <u>underline</u> is new, to be added; Matter in strikeout is to be deleted; Matter with # # is defined in Section 12-10; \* \* indicates where unchanged text appears in the Zoning Resolution.

Article XI Special Purpose Districts

Chapter 5 Special Downtown Jamaica District

**Mandatory Improvements** 

115-31 Sidewalk Widenings

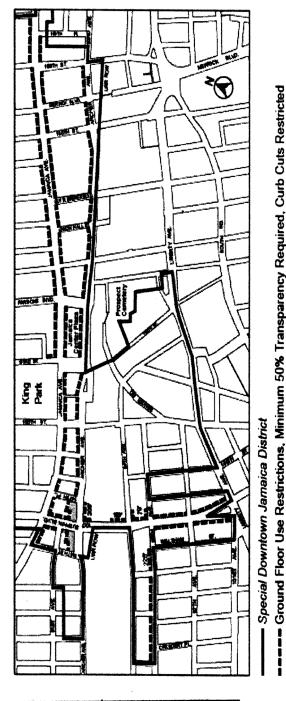
The provisions of this Section shall apply to all #developments# fronting upon locations requiring sidewalk widenings as shown on Map 6 (Sidewalk Widenings) in Appendix A of this Chapter. A sidewalk widening is a continuous, paved open area along the #street line# of a #zoning lot# having a depth of two feet or five feet or 10 feet, as set forth on Map 6. Such depth shall be measured perpendicular to the #street line#. Sidewalk widenings shall be improved as sidewalks to Department of Transportation standards, at the same level as the adjoining public sidewalk and directly accessible to the public at all times. No #enlargement# shall be permitted to decrease the depth of such sidewalk to less than such minimum required total sidewalk depth.

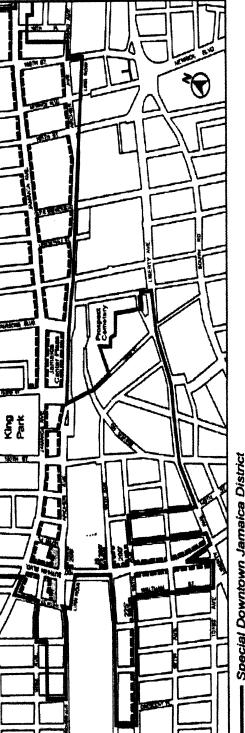
All mandatory sidewalk widenings must provide lighting in accordance with the requirements of Section 37-743, except that the minimum level of illumination shall be not less than two horizontal foot candles throughout the entire mandatory sidewalk widening.

Sidewalk widening of 10 feet or more must provide one linear foot of seating for every 150 square feet of mandatory sidewalk widening. In additions, the provisions of paragraphs (a) through (d) of Section 62 652 (Seating) shall apply.

APPENDIX A **Special Downtown Jamaica District Maps**  Map 2. Ground Floor Use and Transparency and Curb Cut Restrictions

EXISTING MAP TO BE DELETED





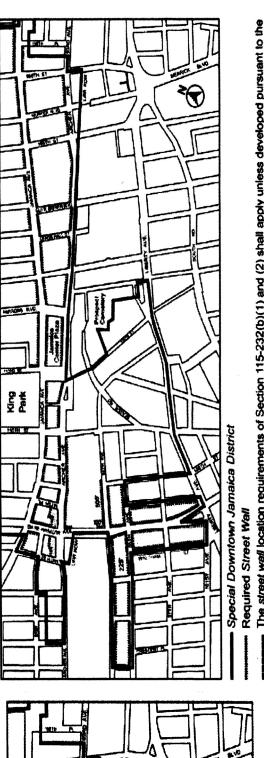
District Special Downtown

nsparency Required, Curb Cuts Restricted Ground Floor Use Restrictions, Minimum 50% Tra EXISTING MAP TO BE DELETED

Map 4. Street Wall Height

Map 3. Street Wall Location

EXISTING MAP TO BE DELETED

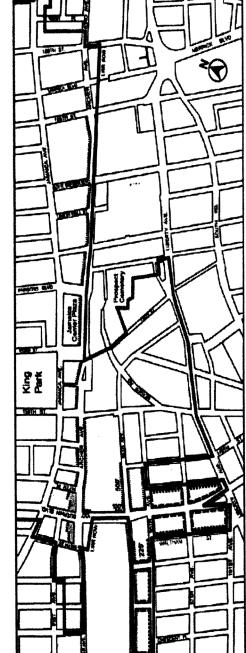


The street well location requirements of Section 115-232(b)(1) and (2) shall apply unless developed pursuant to the Jamaica Gateway Urban Renewal Plan, in which case no street wall location requirements shall apply Public Place

King Park

F Required Comer Articulation at Base

Required Tower Corner Articulation



Minimum - 60' Maximum Minimum - 40" 90 **6** 

or Setback Required

Street Wall Height

Public Place

Special Downtown Jamaica District

-- 40' Minimum - 60' Maximum

No Maximum Street Wall Height or Setback Required Public Place

X Tring

EXISTING MAP TO BE DELETED

Map 6. Sidewalk Widening

Special Downtown Jamaica District

10' Sidewalk Widening

THE PARTY PROSECULA IL-SO

YVETTE V. GRUEL, Calendar Officer City Planning Commission 22 Reade Street, Room 2E New York, New York 10007 Telephone (212) 720-3370

j23-f6

# **COMMUNITY BOARDS**

■ PUBLIC HEARINGS

PUBLIC NOTICE IS HEREBY GIVEN THAT the following matters have been scheduled for public hearing by Community Boards:

#### **BOROUGH OF MANHATTAN**

COMMUNITY BOARD NO. 06 - Monday, February 11, 2013 at 7:00 P.M., Community Board 6, 866 United Nations Plaza (Suite 308), New York, NY

Public Hearing Agenda: Response to Mayor's Preliminary Budget Planning forum on NYC Department of Parks and Recreation budget. Old/New business

**☞** f5-11

PUBLIC NOTICE IS HEREBY GIVEN THAT the following matters have been scheduled for public hearing by Community Boards:

#### BOROUGH OF QUEENS

COMMUNITY BOARD NO. 07 - Monday, February 11, 2013 at 7:00 P.M., Union Plaza Care Center, 33-23 Union Street, Flushing, NY

#### BSA# 305-12-A

5 Point Crescent, Malba, Queens Application seeking approval to permit proposed 2-story extension of the existing single family two-story home at premises, which will be partially in the mapped but unbuilt portion of Point Crescent when constrcted and requires approval.

**☞** f5-11

## **DISTRICTING COMMISSION**

PUBLIC MEETING

NOTICE IS HEREBY GIVEN THAT, in accordance with Section 51 of the New York City Charter, the City of New York 2012-2013 Districting Commission will hold a public meeting on February 6, 2013 at 6:00 P.M. at New York Law School, 185 West Broadway, New York, NY 10013. This meeting will be open to the public, but will not provide an opportunity for public testimony. The meeting location is fully accessible to those with physical disabilities.

j31-f6

# FINANCE

# BANKING COMMISSION

MEETING

PLEASE TAKE NOTICE THAT THERE WILL BE A

Meeting of the Banking Commission on Wednesday, February 13, 2013 at 11:30 A.M. in the Conference Room at 210 Joralemon Street, 5th Floor, Brooklyn, N.Y.

# FRANCHISE AND CONCESSION REVIEW COMMITTEE

MEETING

PUBLIC NOTICE IS HEREBY GIVEN THAT the Franchise and Concession Review Committee will hold a Public Meeting on Wednesday, February 13, 2013 at 2:30 P.M., at 22 Reade Street, 2nd Floor Conference Room, Borough of Manhattan.

NOTE: Individuals requesting Sign Language Interpreters should contact the Mayor's Office of Contract Services, Public Hearings Unit, 253 Broadway, 9th Floor, New York, NY 10007, (212) 788-7490, no later than SEVEN (7) BUSINESS DAYS PRIOR TO THE PUBLIC MEETING. TDD users should call Verizon relay service.

f4-13

# INFORMATION TECHNOLOGY AND TELECOMMUNICATIONS

LEGAL/FRANCHISE

■ PUBLIC HEARINGS

NOTICE OF A FRANCHISE AND CONCESSION REVIEW COMMITTEE ("FCRC") PUBLIC HEARING to be held on Monday, February 11, 2013 commencing at 2:30 P.M. at 22 Reade Street, Borough of Manhattan on the following items: 1) a proposed information services franchise agreement between the City of New York and Stealth Communications Services, LLC; 2) a proposed telecommunications services franchise agreement between the City of New York and Stealth Communications Services, LLC; 3) a proposed information services franchise agreement between the City of New York and United Federal Data of New York, LLC; and 4) a proposed telecommunications services franchise agreement between the City of New York and United Federal Data of

New York, LLC. The proposed franchise agreements authorize the franchisees to install, operate and maintain facilities on, over and under the City's inalienable property to provide either information services or telecommunications services as defined in the respective franchise agreements. The proposed franchise agreements have a term ending June 30, 2020, subject to possible renewal to December 1, 2027, and compensation to the City will begin, at 20 cents per linear foot in Manhattan and 15 cents per linear foot in other boroughs, escalating two cents a quarter thereafter, subject to certain minimum payments.

A copy of the proposed franchise agreements may be viewed at The Department of Information Technology and Telecommunications, 2 Metrotech Center, 4th Floor, Brooklyn, New York 11201, commencing January 18, 2013 through Monday, February 11, 2013, between the hours of 9:30 A.M. and 3:30 P.M., excluding Saturdays, Sundays and holidays. Hard copies of the proposed franchise agreements may be obtained, by appointment, at a cost of \$.25 per page. All payments shall be made at the time of pickup by check or money order made payable to the New York City Department of Finance. The proposed franchise agreements may also be obtained in PDF form at no cost, by email request. Interested parties should contact Roxanne Chambers at (212) 788-6610 or by email at RChambers@doitt.nyc.gov.

NOTE: Individuals requesting sign language interpreters at the public hearing should contact the Mayor's Office of Contract Services, Public Hearing Unit, 253 Broadway, 9th Floor, New York, New York 10007, (212) 788-7490, no later than SEVEN (7) BUSINESS DAYS PRIOR TO THE PUBLIC HEARING. TDD users should call Verizon relay service.

The Hearing may be cable cast on NYCMedia channels.

j18-f11

## LABOR RELATIONS

#### DEFERRED COMPENSATION PLAN

■ MEETING

The New York City Deferred Compensation Plan Board will hold its next meeting on Wednesday, February 6, 2013 from 10:00 A.M. to 12:00 P.M. The meeting will be held at 40 Rector Street, 4th Floor, NYC.

**f4-6** 

# LANDMARKS PRESERVATION COMMISSION

■ PUBLIC HEARINGS

NOTICE IS HEREBY GIVEN THAT PURSUANT to the provisions of 3020 of the New York City Charter and Chapter 3 of Title 24 of the Administrative Code of the City of New York (Sections 25-303 and 25-313) that on **Tuesday**, **February 12, 2013 at 9:30 A.M.,** at the Landmarks Preservation Commission will conduct a *public hearing* in the Public Meeting Room of the Landmarks Preservation Commission, located at The Municipal Building, 1 Centre Street, 9th Floor North, City of New York with respect to the following proposed Landmark and Landmark Site. Any person requiring reasonable accommodation in order to participate in the hearing should call or write the Landmarks Preservation Commission, [Municipal Building, 1 Centre Street, 9th Floor North, New York, NY 10007, (212) 669-7700] no later than five (5) business days before the hearing. There will also be a public meeting on that day.

# ITEM TO BE HEARD

# BOROUGH OF MANHATTAN

PUBLIC HEARING ITEM NO.1

BIALYSTOKER HOME, 228-230 East Broadway, Manhattan. Landmark Site: Borough of Manhattan Tax Map Block 315, Lot 45 [Community District 3]

[Community District 3]

j28-f11

NOTICE IS HEREBY GIVEN that pursuant to the provisions of Title 25, chapter 3 of the Administrative Code of the City of New York (Sections 25-307, 25-308, 25,309, 25-313, 25-318, 25-320) (formerly Chapter 8-A, Sections 207-6.0, 207-7.0, 207-12.0, 207-17.0, and 207-19.0), on Tuesday, **February 5, 2013** at **9:30 A.M.** in the morning of that day, a public hearing will be held in the Conference Room at 1 Centre Street, 9th Floor, Borough of Manhattan with respect to the following properties and then followed by a public meeting. Any person requiring reasonable accommodation in order to participate in the hearing or attend the meeting should call or write the Landmarks Commission no later than five (5) business days before the hearing or meeting.

CERTIFICATE OF APPROPRIATENESS BOROUGH OF QUEENS 13-8666 - Block 8031, lot 1– 600 West Drive - Douglaston Historic District An altered Greek Revival style house, built in 1819 and converted to a clubhouse, with additions built in 1917 and 1921. Application to modify a railing and install a barrier free access lift. Community District 11.

# CERTIFICATE OF APPROPRIATENESS

BOROUGH OF BROOKLYN 13-6468 - Block 2557, lot 13–74 Kent Street – Eberhard Faber Pencil Company Historic District

A German Renaissance Revival style factory building built c. 1904-08. Application is to alter the facade and construct a rooftop addition. Zoned M1-1. Community District 1.

CERTIFICATE OF APPROPRIATENESS BOROUGH OF BROOKLYN 13-9538 – Block 30, lot 1-55-57 Pearl Street – DUMBO Historic District An early 20th century garage building. Application is to demolish the building and construct a new building. Zoned M1-4/R8A. Community District 2.

CERTIFICATE OF APPROPRIATENESS BOROUGH OF BROOKLYN 13-9147 – Block 238, lot 81 Pierrepont Street – Brooklyn Heights Historic District A brick apartment house with neo-Gothic style features designed by Caughey & Evans and built in 1924. Application is to legalize the replacement of windows without Landmarks Preservation Commission permits, and replace additional windows. Community District 2.

#### CERTIFICATE OF APPROPRIATENESS

BOROUGH OF BROOKLYN 13-7791- Block 221, lot 18-68 Cranberry Street – Brooklyn Heights Historic District An Anglo-Italianate style rowhouse built in 1852. Application is to demolish a rear addition and construct a new rear addition. Zoned R7-1. Community District 2.

# CERTIFICATE OF APPROPRIATENESS

BOROUGH OF BROOKLYN 12-6510 – Block 2090, lot 16-239 Carlton Avenue – Fort Greene Historic District A Greek Revival style rowhouse built circa 1845. Application is to construct a rear yard addition and excavate a portion of the rear yard. Zoned R6B. Community District 2.

# CERTIFICATE OF APPROPRIATENESS

BOROUGH OF BROOKLYN 13-6863 – Block 1159, lot 19-256 Prospect Place – Prospect Heights Historic District A Romanesque Revival style rowhouse built. c. 1882. Application is to construct rooftop and rear yard additions. Zoned R6B. Community District 3.

#### CERTIFICATE OF APPROPRIATENESS

BOROUGH OF MANHATTAN 13-7939 - Block 172, lot 5–372 Broadway - Tribeca East Historic District An Italianate style store and loft building built in 1852-54. Application is to construct a rooftop addition, alter the lotline facade and fire-escapes, and install storefront infill. Zoned C6-4A. Community District 1.

#### CERTIFICATE OF APPROPRIATENESS

BOROUGH OF MANHATTAN 13-8752 – Block 552, lot 16-74 Washington Place – Greenwich Village Historic District A Transitional Greek Revival Italianate style townhouse built in 1853, altered with the addition of a 4th floor and studio window. Application is to construct rooftoop and rear yard additions, excavate the cellar and rear yard and replace a window. Zoned R7-2. Community District 2.

## CERTIFICATE OF APPROPRIATENESS

BOROUGH OF MANHATTAN 13-8241 – Block 574, lot 23-42 West 11th Street - Greenwich Village Historic District A Greek Revival style house designed by James Harriot and built in 1840-41 with an addition built by Paul Rudolf in the 1970s. Application is to construct a rooftop addition, rebuild the existing rear extension, and excavate the cellar and rear yard. Zoned R6QH. Community District 2.

## CERTIFICATE OF APPROPRIATENESS

BOROUGH OF MANHATTAN 13-8840 – Block 646, lot 57-425 West 13th Street – Gansevoort Market Historic District A neo-Renaissance style warehouse building designed by Hans E. Meyen and built in 1901-02. Application is to install storefront infill and signage. Community District 2.

# CERTIFICATE OF APPROPRIATENESS

BOROUGH OF MANHATTAN 13-8921 – Block 462, lot 23-117 2nd Avenue – East Village/Lower East Side Historic District

A rowhouse originally built c. 1842-43, altered in the Queen Anne style in 1883, and further altered in 1910 with the installation of a two-story storefront. Application is to replace storefront infill. Community District 3.

# CERTIFICATE OF APPROPRIATENESS

BOROUGH OF MANHATTAN 13-7744 – Block 1399, lot 47-138 East 65th Street – Upper East Side Historic District Extension

A rowhouse built in 1870-71 and altered in the Colonial Revival style by Samuel Edson Gage in 1906. Application is to alter the front and rear facades and excavate part of the rear yard. Zoned R8B. Community District 8.

# CERTIFICATE OF APPROPRIATENESS

BOROUGH OF MANHATTAN 13-6612 – Block 1386, lot 58-22 East 72nd Street – Upper East Side Historic District A neo-Renaissance style rowhouse designed by Rose & Stone and built in 1893-94. Application is to legalize the installation of rooftop mechanical equipment without Landmarks Preservation Commission permits. Community District 8.

#### CERTIFICATE OF APPROPRIATENESS BOROUGH OF MANHATTAN 13-7626 – Block 1381, lot 50-

789 Madison Avenue - Upper East Side Historic District An Italianate/neo-Grec style rowhouse designed by F.S. Barus, and altered in 1909 by Albro and Lindeberg to accommodate a two-story commercial storefront extension. Application is to install new storefront infill and awnings at the upper floors. Zoned C5-1. Community District 8.

# CERTIFICATE OF APPROPRIATENESS

BOROUGH OF MANHATTAN 13-6260 – Block 1408, lot 71-791 Park Avenue – Upper East Side Historic District A Classicizing Art Deco style apartment building designed by George and Edward Blum and built in 1924-25. Application is to replace through-wall HVAC units. Community District 8.

j23-f5

# TRANSPORTATION

PUBLIC HEARINGS

NOTICE IS HEREBY GIVEN, pursuant to law, that the following proposed revocable consents, have been scheduled for a public hearing by the New York City Department of Transportation. The hearing will be held at 55 Water Street, 9th Floor, Room 945 commencing at 2:00 P.M. on Wednesday, February 13, 2013. Interested parties can obtain copies of proposed agreements or request sign-language interpreters (with at least seven days prior notice) at 55 Water Street, 9th Floor SW, New York, NY 10041, or by calling (212) 839-6550.

 $\pmb{\#1}$  In the matter of a proposed revocable consent authorizing

555 West 25th Street Associates, LLC to continue to maintain and use a stoop on the north side of West 25th Street, between Tenth and Eleven Avenues, in the Borough of Manhattan. The proposed revocable consent is for a term of ten years from July 1, 2012 to June 30, 2022 and provides among other terms and conditions for compensation payable to the city according to the following schedule:

For the period July 1, 2012 to June 30, 2013 - \$ 991 For the period July 1, 2013 to June 30, 2014  $\,$  -  $\,$  \$1,019 For the period July 1, 2014 to June 30, 2015 - \$1,047 For the period July 1, 2015 to June 30, 2016 - \$1,075 For the period July 1, 2016 to June 30, 2017 - \$1,103For the period July 1, 2017 to June 30, 2018 - \$1,131 For the period July 1, 2018 to June 30, 2019 - \$1,159 For the period July 1, 2019 to June 30, 2020 - \$1,187 For the period July 1, 2020 to June 30, 2021 - \$1,215 For the period July 1, 2021 to June 30, 2022 - \$1,243

the maintenance of a security deposit in the sum of \$2,500 and the insurance shall be in the amount of One Million Dollars (\$1,000,000) per occurrence, and Two Million Dollars (\$2,000,000) aggregate.

#2 In the matter of a proposed revocable consent authorizing Bruno Lane Homeowners Association Inc. to continue to maintain and use a force main, together with a manhole, under and along Joline Avenue, between Bruno Lane and Hylan Boulevard, in the Borough of Staten Island. The proposed revocable consent is for a term of ten years from July 1, 2012 to June 30, 2022 and provides among other terms and conditions for compensation payable to the city according to the following schedule:

For the period July 1, 2012 to June 30, 2013 - \$10,105 For the period July 1, 2013 to June 30, 2014 - \$10,387 For the period July 1, 2014 to June 30, 2015 - \$10,669 For the period July 1, 2015 to June 30, 2016 - \$10,951 For the period July 1, 2016 to June 30, 2017 - \$11,233 For the period July 1, 2017 to June 30, 2018 - \$11,515 For the period July 1, 2018 to June 30, 2019 - \$11,797 For the period July 1, 2019 to June 30, 2020 - \$12,079 For the period July 1, 2020 to June 30, 2021 - \$12,361 For the period July 1, 2021 to June 30, 2022 - \$12,643

the maintenance of a security deposit in the sum of \$20,000 and the insurance shall be in the amount of One Million Dollars (\$1,000,000) per occurrence, and Two Million Dollars (\$2,000,000) aggregate.

#3 In the matter of a proposed revocable consent authorizing Joshua Weinstein to continue to maintain and use a fenced-in area and a stair on the east sidewalk of West End Avenue, in the Borough of Manhattan. The proposed revocable consent is for a term of ten years from July 1, 2012 to June 30, 2022 and provides among other terms and conditions for compensation payable to the City according to the following schedule:

For the period from July 1, 2012 to June 30, 2022 - \$25/annum

the maintenance of a security deposit in the sum of \$3,000 and the insurance shall be the amount of One Million Dollars (1,000,000) per occurrence, and Two Million Dollars (\$2,000,000) aggregate.

#4 In the matter of a proposed revocable consent authorizing Neal A. Shear and Jacqueline Shear to continue to maintain and use a fenced-in area on the north sidewalk of East 83rd Street, west of Madison Avenue, in the Borough of Manhattan. The proposed revocable consent is for a term of ten years from July 1, 2012 to June 30, 2022 and provides among others terms and condition for compensation payable to the city according to the following schedule:

For the period July 1, 2012 to June 30, 2013 - \$161For the period July 1, 2013 to June 30, 2014 - \$166 For the period July 1, 2014 to June 30, 2015 - \$171 For the period July 1, 2015 to June 30, 2016 - \$176 For the period July 1, 2016 to June 30, 2017 - \$181 For the period July 1, 2017 to June 30, 2018 - \$186 For the period July 1, 2018 to June 30, 2019 - \$191 For the period July 1, 2019 to June 30, 2020 - \$196 For the period July 1, 2020 to June 30, 2021 - \$201 For the period July 1, 2021 to June 30, 2022 - \$206

the maintenance of a security deposit in the sum of \$3,000 and the insurance shall be in the amount of One Million Dollars (\$1,000,000) per occurrence, and Two Million Dollars (\$2,000,000) aggregate.

#5 In the matter of a proposed revocable consent authorizing New York University to continue to maintain and use a pedestrian ramp on the south sidewalk of Stuyvesant Street, north of East 9th Street, in the Borough of Manhattan. The proposed revocable consent is for a term of ten years from July 1, 2012 to June 30, 2022 and provides among others terms and conditions for compensation payable to the city according to the following schedule:

For the period from July 1, 2012 to June 30, 2022 - \$25/annum

The maintenance of a security deposit in the sum of \$4,000 and the insurance shall be in the amount of One Million  $Dollars\ (\$1,\!000,\!000)\ per\ occurrence,\ and\ Two\ Million\ Dollars$ (2,000,000) aggregate.

#6 In the matter of a proposed revocable consent authorizing New York University to continue to maintain and use two (2) conduits under, across and along East 12th Street, east of Fifth Avenue, and ducts in the existing facilities of the Empire City Subway Company, in the Borough of Manhattan. The proposed revocable consent is for a term of ten years from July 1, 2012 to June 30, 2022 and provides among others terms and conditions for compensation payable to the city according to the following schedule:

For the period July 1, 2012 to June 30, 2013 - \$33,647 For the period July 1, 2013 to June 30, 2014 - \$34,568 For the period July 1, 2014 to June 30, 2015 - \$35,525 For the period July 1, 2015 to June 30, 2016 - \$36,464 For the period July 1, 2016 to June 30, 2017 - \$37,403 For the period July 1, 2017 to June 30, 2018 - \$38,342 For the period July 1, 2018 to June 30, 2019 - \$39,281 For the period July 1, 2019 to June 30, 2020 - \$40,220 For the period July 1, 2020 to June 30, 2021 - \$41,159 For the period July 1, 2021 to June 30, 2022 - \$42,098

The maintenance of a security deposit in the sum of \$44,000 and the insurance shall be in the amount of One Million Dollars (\$1,000,000) per occurrence, and Two Million Dollars (2,000,000) aggregate.

j24-f13

# PROPERTY DISPOSITION

## CITYWIDE ADMINISTRATIVE SERVICES

# CITYWIDE PURCHASING

NOTICE

The Department of Citywide Administrative Services, Office of Citywide Purchasing is currently selling surplus assets on the internet. Visit

http://www.publicsurplus.com/sms/nycdcas.ny/browse/home. To begin bidding, simply click on 'Register' on the home page. There are no fees to register. Offerings may include but are not limited to: office supplies/equipment, furniture, building supplies, machine tools, HVAC/plumbing/electrical equipment, lab equipment, marine equipment, and more. Public access to computer workstations and assistance with placing bids is available at the following locations:

- DCAS Central Storehouse, 66-26 Metropolitan Avenue, Middle Village, NY 11379 DCAS, Office of Citywide Purchasing, 1 Centre Street,
- 18th Floor, New York, NY 10007.

jy24-d1

## POLICE

OWNERS ARE WANTED BY THE PROPERTY CLERK DIVISION OF THE NEW YORK CITY POLICE DEPARTMENT.

The following listed property is in the custody, of the Property Clerk Division without claimants. Recovered, lost, abandoned property, property obtained from prisoners, emotionally disturbed, intoxicated and deceased persons; and property obtained from persons incapable of caring for

Motor vehicles, boats, bicycles, business machines, cameras, calculating machines, electrical and optical property, furniture, furs, handbags, hardware, jewelry, photographic equipment, radios, robes, sound systems, surgical and musical instruments, tools, wearing apparel, communications equipment, computers, and other miscellaneous articles.

# **INQUIRIES**

Inquiries relating to such property should be made in the Borough concerned, at the following office of the Property Clerk.

# FOR MOTOR VEHICLES

(All Boroughs):

- College Auto Pound, 129-01 31 Avenue, College Point, NY 11354, (718) 445-0100
- Gowanus Auto Pound, 29th Street and 2nd Avenue, Brooklyn, NY 11212, (718) 832-3852
- Erie Basin Auto Pound, 700 Columbia Street, Brooklyn, NY 11231, (718) 246-2029

# FOR ALL OTHER PROPERTY

- Manhattan 1 Police Plaza, New York, NY 10038, (212) 374-4925.
- Brooklyn 84th Precinct, 301 Gold Street,
- Brooklyn, NY 11201, (718) 875-6675.
- Bronx Property Clerk 215 East 161 Street, Bronx, NY 10451, (718) 590-2806.
- Queens Property Clerk 47-07 Pearson Place,
- Long Island City, NY 11101, (718) 433-2678. Staten Island Property Clerk - 1 Edgewater
- Plaza, Staten Island, NY 10301, (718) 876-8484.

# PROCUREMENT

"Compete To Win" More Contracts! Thanks to a new City initiative - "Compete to Win" - the NYC Department of Small Business Services offers a new set of FREE services to help create more opportunities for minority and women-owned businesses to compete, connect and grow their business with the City. With NYC Construction Loan, Technical Assistance, NYC Construction Mentorship, Bond Readiness, and NYC Teaming services, the City will be able to help even more small businesses than before.

● Win More Contracts at nyc.gov/competetowin

"The City of New York is committed to achieving excellence in the design and construction of its capital program, and building on the tradition of innovation in architecture and engineering that has contributed to the City's prestige as a global destination. The contracting opportunities for construction/construction services and construction-related services that appear in the individual agency listings below reflect that commitment to excellence."

## **CITYWIDE ADMINISTRATIVE SERVICES**

■ SOLICITATIONS

Goods

TRUCK, 4X4 CREW CAB PLATFORM W/CRANE - DEP -Competitive Sealed Bids – PIN# 8571300043 – DUE 02-26-13 AT 10:30 A.M. – A copy of the bid can be downloaded from the City Record Online site at

http://a856-internet.nyc.gov/nycvendoronline/home.asp. Enrollment is free. Vendors may also request the bid by contacting Vendor Relations via email at dcasdmssbids@dcas.nyc.gov by telephone at (212) 669-8610 or by fax at (212) 669-7603.

Use the following address unless otherwise specified in notice, to secure, examine or submit bid/proposal documents, vendor pre-qualification and other forms; specifications/blueprints; other information; and for opening and reading of bids at date and time specified above.

Department of Citywide Administrative Services,

1 Centre Street, 18th Floor, New York, NY 10007.

Joseph Vacirca (212) 669-8616; Fax: (212) 669-7581;

jvacirca@dcas.nyc.gov

CITYWIDE PURCHASING

SOLICITATIONS

 $Services\ (Other\ Than\ Human\ Services)$ 

#### PUBLIC SURPLUS ONLINE AUCTION - Other -PIN# 0000000000 - DUE 12-31-14.

Use the following address unless otherwise specified in notice, to secure, examine or submit bid/proposal documents, vendor pre-qualification and other forms; specifications/blueprints; other information; and for opening and reading of bids at date

other information, and for opening and reading of blus and time specified above.

Department of Citywide Administrative Services,

66-26 Metropolitan Avenue, Queens Village, NY 11379.

Donald Lepore (718) 417-2152; Fax: (212) 313-3135;

dlepore@dcas.nyc.gov

s6-f25

#### MUNICIPAL SUPPLY SERVICES

AWARDS

Goods

TELECOMMUNICATIONS SOLUTIONS - NYPD -Intergovernmental Purchase - PIN# 8571300221 AMT: \$104,464.98 - TO: Corporate Computer Solutions Inc., 55 Halstead Avenue, Harrison, NY 10528. OGS Contr. PT64525.

Suppliers wishing to be considered for a contract with the Office of General Services of New York State are advised to contact the Procurement Services Group, Corning Tower, Room 3711, Empire State Plaza, Albany, NY 12242 or by phone: 518-474-6717.

AIR COMPRESSORS, PORTABLE – Emergency Purchase – PIN# 8571300210 – AMT: \$392,940.00 – TO: Lapietra Machinery and Equipment Rental, Inc., 5320 3rd Avenue, Brooklyn, New York 11220. Emergency Procurement for the rental of heavy duty equipment and vehicles to support citywide operations due to the effects of Hurricane Sandy.

TRUCK, MOBILE COMMAND CENTER (DSNY) – Emergency Purchase – PIN# 8571300193 – AMT: \$316,501.00 – TO: LDV Inc., 180 Industrial Drive, Burlington, WI 53105. Emergency Procurement for heavy duty equipment and vehicles to support citywide operations during Hurricane

BARRICADES, STEEL, CROWD CONTROL (RE-AD)

- Competitive Sealed Bids - PIN# 8571300014 
AMT: \$502,014.60 - TO: Sonco Worldwide, Inc., 5000 Windom Road, Bladensburg, MD 20710.

HP PERIPHERALS AND STORAGE - QDA -Intergovernmental Purchase - PIN# 8571300206 -AMT: \$137,411.49 – TO: Comport Consulting Corp., 78 Orchard Street, Ramsey, NJ 07446. OGS Contr. PT63224.

Suppliers wishing to be considered for a contract with the Office of General Services of New York State are advised to contact the Procurement Services Group, Corning Tower, Room 3711, Empire State Plaza, Albany, NY 12242 or by phone: 518-474-6717.

■ VENDOR LISTS

Goods

**EQUIPMENT FOR DEPARTMENT OF SANITATION –** In accordance with PPB Rules, Section 2.05(c)(3), an acceptable brands list will be established for the following equipment for the Department of Sanitation:

- A. Collection Truck Bodies
- B. Collection Truck Cab Chassis
- $C.\ Major\ Component\ Parts\ (Engine,\ Transmission,\ etc.)$

Applications for consideration of equipment products for inclusion on the acceptable brands list are available from: Mr. Edward Andersen, Procurement Analyst, Department of Citywide Administrative Services, Office of Citywide Procurement, 1 Centre Street, 18th Floor, New York, NY 10007. (212) 669-8509.

j2-d31

# COMPTROLLER

# INFORMATION SYSTEMS

■ INTENT TO AWARD

Services (Other Than Human Services)

OAISIS/DISASTER RECOVERY MAINTENANCE -Negotiated Acquisition – Available only from a single source - PIN# 01513BIS001 – DUE 02-19-13 AT 5:00 P.M. – The New York City Office of the Comptroller is seeking to enter into negotiations with Northrop Grumman Systems Corporation to provide maintenance services on the agency's critical application, OAISIS, and its remote disaster recovery (DR) site and technical environment. The Comptroller's OAISIS and DR systems are currently maintained by Northrop Grumman Systems Corporation. Northrop created the OAISIS application and its highly customized modules, and provides the needed expertise to continue maintaining and managing its operation and replication. Contract term from January 1, 2013 through December 31, 2017.

Any firm which believes it can provide these required services in a future procurement is invited to express interest via email to BIS – Solicitations@comptroller.nyc.gov by February 19, 2013 at 5:00 P.M.

Use the following address unless otherwise specified in notice, to secure, examine or submit bid/proposal documents, vendor pre-qualification and other forms; specifications/ blueprints; other information; and for opening and reading of

bids at date and time specified above. Comptroller's Office, 1 Centre Street, New York, NY 10007. Caroline Wisniewski (212) 669-8218; Fax: (212) 815-8507;

f1-7

#### **DESIGN & CONSTRUCTION**

#### CONTRACTS

■ SOLICITATIONS

Construction / Construction Services

RECONSTRUCTION OF WEST 215TH STEP STREET -Competitive Sealed Bids - PIN# 85013B0047 DUE 03-06-13 AT 11:00 A.M. – Project No.: HWM215 E-PIN: 85013B0047 DDC PIN: 8502012HW0053C NYSDOT PIN: X550.56

A deposit of \$35.00 made payable to New York City Dept. of Design and Construction is required to obtain contract plans and documents. The deposit must be made in the form of a company check, certified check or money order, no cash accepted. Refunds will be made only for contract documents that are returned with a receipt and in the original condition.

Each bid submitted must be accompanied by a certified check for not less than 5 percent of the amount of the bid or a bid bond for not less than 10 percent of the amount of the bid.

This Project is Federally aided and is subject to the provision of Title 23, U.S. code, as amended, and applicable New York State Statutes. In compliance with these provisions, the minimum wages to be paid laborers and mechanics are included in wage schedules that are set in the bid documents.

Disadvantaged Business Enterprises (DBE) will be afforded full opportunity to submit bids and the City of New York hereby notifies all bidders that it will affirmatively insure that any contract entered into pursuant to this advertisement will be awarded to the lowest responsible bidder without discrimination on the basis of race, color, sex, sexual orientation, national origin, age or place of residence. Prospective bidder's attention is directed to the requirements of Attachment "A" thru "Q" in Volume 3 of the contract. DBE goals can be found on Attachment "H" pages A2-H1 thru A2-H2. The schedule of proposed DBE participation is to be submitted by the apparent low bidder within 7 business days after the date of the opening of bids.

Non-compliance with the 7 day submittal requirement, the stipulations of Schedule "H" or submittal of bids in which any of the prices for lump sum or unit items are significantly unbalanced to the potential detriment of the Department may be cause for a determination of non-responsiveness and the rejection of the bid. The award of this contract is subject to the approval of the New York City Department of Design and Construction and the New York State Department of Transportation.

DBE Goals: 13 percent

Agency Contact Person: Lorraine Holley (718) 391-2601 NOTE: Bid Documents are available for downloading at: http://www.nyc.gov/buildnyc

Use the following address unless otherwise specified in notice, to secure, examine or submit bid/proposal documents, vendor pre-qualification and other forms; specifications/ blueprints; other information; and for opening and reading of bids at date and time specified above.

Department of Design and Construction, 30-30 Thomson Avenue, 1st Floor, Long Island City, NY 11101. Ben Perrone (718) 391-2614; Fax: (718) 391-2615.

#### ECONOMIC DEVELOPMENT CORPORATION

# CONTRACTS

■ SOLICITATIONS

Goods & Services

GREEN INFRASTRUCTURE, DESIGN SERVICES -Request for Proposals – PIN# 5332-2 – DUE 03-01-13 AT 4:00 P.M. - NYČEDC is seeking a consultant or consultant team to provide design services for green infrastructure in the Newtown Creek combined sewer overflow (CSO) Tributary areas NCB-015. The purpose of this project is to support New York City Department of Environmental Protection's (NYCDEP) Green Infrastructure Program and to deliver green infrastructure capital projects. These capital projects, primarily Right of Way Bioswales (ROWB), are to be implemented in target areas in order to comply with state and federal regulations regarding water quality attainment and mitigation of CSOs, and in connection with replacement projects that will defer consent order capital obligations of 'grey" infrastructure projects that would otherwise cost several hundred million dollars.

• GREEN INFRASTRUCTURE. CONSTRUCTION MANAGEMENT SERVICES – Request for Proposals – PIN# 5332-1 – DUE 03-01-13 AT 4:00 P.M. - NYCEDC is seeking a consultant or consultant team to provide

construction management services for green infrastructure in the Fresh Creek, Jamaica Bay, and Newtown Creek combined sewer overflow (CSO) Tributary areas 26W-003and NCB-015. The purpose of this project is to support New York City Department of Environmental Protection's (NYCDEP) Green Infrastructure Program and to deliver green infrastructure capital projects. These capital projects, primarily Right of Way Bioswales (ROWB), are to be implemented in target areas in order to comply with state and federal regulations regarding water quality attainment and mitigation of CSOs, and in connection with replacement projects that will defer consent order capital obligations of 'grey" infrastructure projects that would otherwise cost several hundred million dollars.

NYCEDC plans to select a consultant on the basis of factors stated in the RFP, which include, but are not limited to: the quality of the proposal, experience of key staff identified in the proposal, experience and quality of any subcontractors proposed, demonstrated successful experience in performing services similar to those encompassed in the RFP, and the proposed fee.

This project has Minority and Women Owned Business Enterprise ("M/WBE") participation goals and all respondents will be required to submit an M/WBE Utilization Plan with their response. To learn more about NYCEDC's M/WBE program visit

http://www.nycedc.com/opportunitymwdbe. For the list of companies who have been certified with the New York City Department of Small Business Services as M/WBE, please go to the www.nyc.gov/buycertified.

NYCEDC established the Kick Start Loan programs for Minority, Women and Disadvantaged Business Enterprise (M/W/DBE) interested in working on NYCEDC construction projects. Kick Start Loans facilitates financing for short-term mobilization needs such as insurance, labor, supplies and equipment. Bidders/subcontractors are strongly encouraged to visit the NYCEDC website at

www.nycedc.com/opportunitymwdbe to learn more about the program.

An optional informational, pre-proposal session will be held on Monday, February 11, 2013 at 9:00 A.M. at NYCEDC. Those who wish to attend should RSVP by email to GreenInfrastructureCMRFP@nycedc.com on or before February 8, 2013.

Respondents may submit questions and/or request clarifications from NYCEDC no later than 4:00 P.M. on Friday, February 15, 2013. Answers to all questions will be posted by Friday, February 22, 2013, to www.nycedc.com/RFP.

Please submit five (5) sets of your proposal.

Use the following address unless otherwise specified in notice, to secure, examine or submit bid/proposal documents, vendor pre-qualification and other forms; specifications/ blueprints; other information; and for opening and reading of bids at date and time specified above.

Economic Development Corp., 110 William Street, 6th Floor, New York, NY 10038. Maryann Catalano (212) 312-3969;  $Fax: (212)\ 312\text{-}3918;\ GreenInfrastructure CMRFP@nycedc.com$ 

# **EDUCATION**

# CONTRACTS AND PURCHASING

■ INTENT TO AWARD

 $Human \, / \, Client \, \, Services$ 

NEGOTIATED SERVICES - Other - PIN# E1627040 -DUE 02-19-13 AT 5:00 P.M. - The Department of Education (DOE), Division of Contracts and Purchasing, has been asked for approval to enter into a contract with Cornell University (Cornell), for a term of 7/1/12 through 6/30/13, at a total contract cost not-to-exceed \$16,000. Cornell will provide professional development training and re-certification in Therapeutic Crisis Intervention (TCI) to District 75 staff. In addition, Cornell provides TCI Train-the-Trainer sessions that culminates in TCI Certification from Cornell. TCI certified trainers are then used by District 75 to provide turnkey instruction to District 75 staff. Other organizations interested in providing these services to the DOE are invited to indicate their ability to do so in writing to Jay G. Miller at 65 Court Street, Room 1201, Brooklyn, New York 11201.

Use the following address unless otherwise specified in notice, to secure, examine or submit bid/proposal documents, vendor pre-qualification and other forms; specifications/ blueprints; other information; and for opening and reading of bids at date and time specified above.

Department of Education, 65 Court Street, Room 1201, Brooklyn, NY 11201. Vendor Hotline (718) 935-2300; vendorhotline@schools.nyc.gov

# **ENVIRONMENTAL PROTECTION**

AGENCY CHIEF CONTRACTING OFFICER

■ INTENT TO AWARD

Services (Other Than Human Services)

PROCESSING AND BENEFICIAL REUSE OF NYC **DEP BIOSOLIDS** – Government to Government -PIN# 82613T0009 - DUE 02-19-13 AT 4:00 P.M. - DEP, Bureau of Water Supply intends to enter into a Government to Government procurement Agreement with Passaic Valley Sewerage Commissioners for 1361-PVSC for Processing and Beneficial Reuse of NYC DEP Biosolids. PVSC is in a unique position in that it has a dock to accommodate barging services and an existing dewatering facility with excess capacity. PVSC has performed this type of work for a number of governmental entities including NYCDEP. It has all the necessary permits in place for operation, sewer discharge and biosolids land application. It is the only entity capable of offering this level of service such as beneficial use of biosolids in the disposing of sewage sludge, dewatering and processing

of NYCDEP biosolids to a Class A product and providing all required testing and regulatory reporting. Any firm which believes it can also provide the required service in the future is invited to so indicated by letter.

Use the following address unless otherwise specified in notice, to secure, examine or submit bid/proposal documents, vendor pre-qualification and other forms; specifications/ blueprints; other information; and for opening and reading of bids at date and time specified above. Department of Environmental Protection,

59-17 Junction Blvd., 17th Floor, Flushing, NY 11373. Debra Butlien (718) 595-3423; Fax: (718) 595-3208; dbutlien@dep.nyc.gov

**f4-8** 

## **HEALTH AND HOSPITALS** CORPORATION

The New York City Health and Hospitals Corporation is regularly soliciting bids for supplies and equipment at its Central Purchasing Offices, 346 Broadway, New York City, Room 516, for its Hospitals and Diagnostic and Treatment Centers. All interested parties are welcome to review the bids that are posted in Room 516 weekdays between 9:00 a.m. and 4:30 p.m. For information regarding bids and the bidding process, please call (212) 442-4018.

j1-d31

## INFORMATION TECHNOLOGY AND **TELECOMMUNICATIONS**

SOLICITATIONS

 $Services\ (Other\ Than\ Human\ Services)$ 

ENTERPRISE-WIDE STANDBY INFORMATION TECHNOLOGY AND TELECOMMUNICATION CONSULTING SERVICES (ITCS) – Negotiated Acquisition – DUE 02-11-13 AT 3:00 P.M. – PIN# 8581100022001N002; PIN# 8581100023001N002;  $PIN\#\ 85811O0024001N002;\ PIN\#\ 85811O0025001N002;$ PIN# 85811O0026001N002; PIN# 85811O0027001N002;  $PIN\#\ 85811O0028001N002;\ PIN\#\ 85811O0029001N002;$ PIN# 85811O0030001N002; PIN# 85810O0040001N003;

DoITT intends to enter into negotiations with the following ten (10) vendors to provide Enterprise-Wide Standby Information Technology and Telecommunication Consulting Services (ITCS):

Computer Task Group (CTG), Comsys, GCOM, Kforce, PruTech Solutions, PSI International, Inc., Trigyn Technologies, Inc., Universal Technologies, Rangam and

Any firm which believes it can provide the required service in the future is invited to express interest via email to acco@doitt.nyc.gov by February 11, 2013 at 3:00 P.M.

The services cannot be timely procured through competitive sealed bidding or competitive sealed proposals. DoITT is utilizing the Negotiated Acquisition Extension procurement source method to provide the services in order to continue to provide uninterrupted service.

Use the following address unless otherwise specified in notice, to secure, examine or submit bid/proposal documents, vendor pre-qualification and other forms; specifications/ blueprints; other information; and for opening and reading of bids at date and time specified above. Department of Information Technology and

Telecommunications, 255 Greenwich Street, 9th Floor, New York, NY 10007. Margaret Budzinska (212) 788-6510; Fax: (347) 788-4080; mbudzinska@doitt.nyc.gov

f1-7

AWARDS

Services (Other Than Human Services)

REMOVAL AND STORAGE OF PUBLIC PAY **TELEPHONE** – Competitive Sealed Bids PIN# 85811B0003001 – AMT: \$315,959.74 – TO: Ziba Construction, 4 University Place, Great Neck, NY 11020.

# SCHOOL CONSTRUCTION AUTHORITY

SOLICITATIONS

 $Construction \, / \, Construction \, \, Services$ 

**WINDOW REPLACEMENT** – Competitive Sealed Bids – PIN# SCA13-14613D-1 – DUE 02-20-13 AT 10:00 A.M. P.S. 754 (Bronx). Project Range: \$5,720,000.00 \$6,030,000.00. Non-refundable Bid Document Charge: \$100.00, certified check or money order only. Make payable to the New York City School Construction Authority. Bidders must be prequalified by the SCA.

Use the following address unless otherwise specified in notice, to secure, examine or submit bid/proposal documents, vendor pre-qualification and other forms; specifications/ blueprints; other information; and for opening and reading of bids at date and time specified above.

School Construction Authority, 30-30 Thomson Avenue,
Procurement Department, 1st Floor, Long Island City, NY
11101. Ekoko Omadeke (718) 752-5854; Fax: (718) 472-0477;

eomadeke@nycsca.org

# YOUTH AND COMMUNITY **DEVELOPMENT**

INTENT TO AWARD

Human/Client Services

**FY2013 CHARTER SCHOOLS** – Negotiated Acquisition – DUE 02-12-13 AT 5:00 P.M. – In accordance with Section

3-04(a) of the Procurement Policy Board Rules, the Department of Youth and Community Development's (DYCD) intent to enter into contract negotiations with the providers listed below to operate the New York City Charter Schools. The term of the contract shall be from 7/1/12 to 6/30/13.

260130002282 - \$89,318.00 Beginning with Children Charter School 2 11 Barlett Street, Brooklyn, New York 11206

260130002301 - \$119,034.00 Brooklyn Success Academy Charter School 2 211 Throop Avenue, Brooklyn, New York 11206

260130002302 - \$119,034.00 Brooklyn Success Academy Charter School 3 284 Baltic Street, Brooklyn, New York 11201

260130002303 - \$119,034.00 Brooklyn Success Academy Charter School 4 183 South 3rd Street, Brooklyn, New York 11211

260130002283 - \$90,100.00 Central Queens Academy Charter School 55-30 Junction Boulevard, Elmhurst, New York 11373

260130002284 - \$100,266.00 Children's Aid Society 105 East 22nd Street, New York, New York 10010

260130002285 - \$98,844.00 Democracy Prep 3 Charter School 250 West 127th Street, New York, New York 10027

260130002286 - \$144,840.00 Explore Exceed Charter School 443 St. Marks Avenue, Brooklyn, New York 11238

260130002289 - \$90,100.00 HEKETI COMMUNITY CHARTER SCHOOL 423 E 138th Street, Bronx, New York 10454

260130002290 - \$93,228.00 Icahn Charter School 6 1701 Fulton Avenue, Bronx, New York 10457

260130002291 - \$86,190.00 KIPP NYC Washington Heights Academy 1 Charter School 21 Jumel Place, New York, New York 10032

260130002292 - \$100,616.00 Launch Expeditionary Learning Charter School 1580 Dean Street, Brooklyn, New York 11213

260130002293 - \$88,536.00 Manhattan Charter School 2 220 Henry Street, New York, New York 10002

260130002294 - \$95,300.00 Mott Hall Charter School 1260 Franklin Avenue, Bronx, New York 10456

260130002295 - \$92,446.00 Neighborhood Charter School of Harlem 132 West 124th Street, New York, New York 10027

260130002296 - \$122,250.00 New Dawn Charter Transfer High School 424 Hoyt Street, Brooklyn, New York 11217

260130002297 - \$110,375.00 New Visions Charter High School for Adv. Math and Science 900 Tinton Avenue, Bronx, New York 10456

 $260130002298-\$110,\!375.00$  New Visions Charter High School for the Humanities 2 455 Southern Boulevard, Bronx, New York 10455

260130002299 - \$122,250.00 ROADS Charter School 1 1495 Herkimer Street, Brooklyn, New York 11233

260130002300 - \$122,250.00 ROADS Charter School 2 1010 Reverend James A. Polite Avenue, Bronx, New York 10459

260130002304 - \$109,476.00 Tech International Charter School 3120 Corlear Avenue, Bronx, New York 10463

260130002305 - \$102,300.00 URBAN DOVE CHARTER SCHOOL 300 Willoughby Avenue, Brooklyn, New York 11205

260130002287 - \$90,100.00 Family Life Academy Charter School 2 14 W 170th Street, Bronx, New York 10452

260130002288 - \$109,650.00 Global Community Charter School 250 Riverside Drive, New York, New York 10025

The ad is for informational purposes only organizations interested in receiving additional information regarding these services are invited to do so by writing to Mr. Michael Owh, General Council, at the Department of Youth and Community Development, 156 William Street New York, NY 10038, (212) 442-5980.

Use the following address unless otherwise specified in notice, to secure, examine or submit bid/proposal documents, vendor pre-qualification and other forms; specifications/ blueprints; other information; and for opening and reading of bids at date and time specified above. Department of Youth and Community Development, 156 William Street, 2nd Floor, New York, NY 10038. Michael Owh (212) 442-5982; Fax: (212) 676-8129; mowh@dycd.nyc.gov

# **SPECIAL MATERIALS**

### CITY PLANNING COMMISSION

■ NOTICE

#### CONDITIONAL NEGATIVE DECLARATION

Project Identification CEQR No. 12DCP094Q ULURP No. 120209MMQ SEQRA Classification: Unlisted Lead Agency City Planning Commission 22 Reade Street New York, NY 10007 Contact: Robert Dobruskin (212) 720-3423

## Name, Description and Location of Proposal

Beach 12th Street Demapping

The applicant, Bnos Bais Yaakov of Far Rockaway, proposes a city map amendment involving the elimination, discontinuance and closing (i.e. demapping) of Beach 12th Street between Frisco Avenue and Caffrey Avenue (the "Subject Street"), and the conveyance of the portion of Beach 12th Street in city ownership to the adjoining property owner (Bnos Bais Yaakov of Far Rockaway). The project is located in the Far Rockaway neighborhood in Queens Community District 14. The Subject Street is comprised of Block 15584p/o Lots 16 and 52, and Block 15585 p/o Lots 11, 16 and 33. Different portions of the Subject Street are owned by three separate parties, the Applicant, the City of New York and a private owner. The City owns approximately 5,053 square feet of the eastern portion of the Subject Street adjacent to Frisco Avenue, while the private landowner of Lot 33 (on Block 15585) owns 942 square feet of the western portion of the Subject Street. The Applicant owns approximately 14,571 square feet of the northern portion of the Subject Street.

The proposed project site (Block 15584, Lots 16, 50, 52, 56 and Block 15585, Lots 11, 16), is bounded by Beach 9th Street on the East, Mott Avenue on the West, Frisco Avenue on the North and Caffrey Avenue on the South. The proposed action would facilitate a proposal by the applicant to replace existing modular classrooms with a permanent school building in the portion of the applicant's property that is currently encumbered by the mapped street. The proposed building would be located on portions of Lot 11 and 16 on Block 15585, and portions of Lots 52 and 56 on Block 15584.

The proposed project would include the replacement of approximately 8,600 square foot of temporary classroom facilities with a permanent facility that would be approximately 60,000 square feet. This would result in a net increment of up to 240 additional students. The acquisition of the city owned portion of the mapped street would result in an increase in lot area of the applicant's property.

The affected area is currently zoned R4A, which permits one-and two-family detached houses at a maximum FAR of 0.9, which includes a 0.15 attic allowance. Community facilities are permitted at an FAR of 2.0. The minimum lot size is 2,850 square feet and the minimum lot width is 30 feet. The maximum building height is 35 feet with a maximum perimeter wall height of 21 feet. The front yard must be a minimum of 10 feet and must be as deep as an adjacent front yard, but it shall not exceed the depth of 20 feet. Two side yards, each a minimum of 2 feet and totaling a minimum of 10 feet are required. One parking space is required for each dwelling unit. Parking must be located in the driveway alongside the lot ribbon if the lot is less than 35 feet wide. If the lot is 35 feet or wider, a garage is permitted within the house, provided the driveway is at least 18 feet long.

Absent the proposed action, the existing temporary classrooms would be removed and the existing high school capacity would be accommodated through a re-allocation of space within the existing building and through temporary facilities on portions of the site not located within the bed of the mapped street. The existing school would continue to operate with 723 elementary school students and 120 high school students. The proposed project is expected to be completed by 2015.

To avoid any potential significant adverse impacts with respect to hazardous materials and air quality, the Mapping Agreement between the applicant and the City of New York in connection with the proposed demapping shall set forth the environmental requirements outlined below concerning the applicant's properties at Block 15584, Lots 50, 52, 56 and Block 15584 Lots 11, 16.

# The environmental requirements for hazardous materials are as follows:

# Task 1 - Sampling Protocol

The applicant must submit to the Department of Environmental Protection (DEP) for review and approval, a Phase 1 of the site.

If site sampling is necessary, a soil and groundwater testing protocol including a description of methods and a site map with all sampling locations clearly and precisely represented must be submitted to DEP. No sampling program should begin until written approval of a protocol is received from DEP. The number and location of sample sites should be selected to adequately characterize the site, the specific source of suspected contamination (i.e., petroleum based contamination or non-petroleum based contamination) and

the remainder of the site's condition. The characterization should be complete enough to determine what remediation strategy (if any) is necessary after review of sampling data. Guidelines and criteria for selecting sampling locations and collecting samples are provided by DEP upon request.

#### Task 2 - Remediation Determination and Protocol

A written report with findings and a summary of the data must be submitted to DEP after completion of the testing phase and laboratory analysis for review and approval. After receiving such tests results, a determination will be made by DEP if the results indicate that remediation is necessary.

If DEP determines that no remediation is necessary, written notice shall be given by DEP.

If based on the test results, DEP concludes that remediation is required; a remediation plan must be prepared and submitted to DEP for review and approval. The applicant must complete such remediation when and as determined necessary by DEP. The applicant should then provide proper documentation, including an engineering certification, that the work has been satisfactorily completed.

A DEP-approved construction-related health and safety plan would be implemented during excavation and construction activities to protect workers and the community from potentially significant adverse impacts associated with contaminated soil and/or groundwater. This Plan would be submitted to DEP with the remediation plan for review and approval prior to implementation.

The environmental requirements, as set forth in the Mapping Agreement, would preclude the potential for significant adverse air quality impacts related to heating and hot water systems (HVAC) emissions. As noted above, the environmental requirements for air quality would apply to the following properties:

Projected Development Site Block 15584, Lots 50, 52, 56 and Block 15584 Lots 11, 16.

The environmental requirements for air quality are as follows:

Block 15584, Lots 50, 52, 56 and Block 15584 Lots 11, 16 (Projected Development Site): Any new residential and/or commercial development on the above-referenced properties must ensure that the heating, ventilating and air conditioning stack(s) will use exclusively natural gas as the type of fuel for space heating and hot water (HVAC) systems to avoid any potential significant adverse air quality impacts.

With the above environmental requirements ensured through the Mapping Agreement, no significant air quality or hazardous materials impacts are expected as a result of the proposed action.

# Statement of No Significant Effect:

The Environmental Assessment and Review Division of the Department of City Planning, on behalf of the City Planning Commission, has completed its technical review of the Environmental Assessment Statement, dated January 18, 2013, prepared in connection with the ULURP Application (Nos. 120209MMQ). The City Planning Commission has determined that the proposed action will have no significant effect on the quality of the environment, once it is modified as follows:

- 1. The applicant agrees to prepare a Phase II Environmental Assessment Statement (ESA), hazardous materials sampling protocol and health and safety plans, which would be submitted to the Department of Environmental Protection (DEP) for approval. The applicant agrees to test and identify any potential hazardous material impact pursuant to the approved sampling protocols and, if any such impact is found, submit a hazardous material remediation plan including a health and safety plan to DEP for approval. If necessary, remediation measures would be undertaken pursuant to the remediation plans. These requirements will be embodied in the Mapping Agreement to be executed in connection with the demapping.
- 2. The applicant agrees that any new residential and/or commercial development on the above-referenced properties must ensure that the heating, ventilating and air conditioning stack(s) will use exclusively natural gas as the type of fuel for space heating and hot water (HVAC) systems to avoid any potential significant adverse air quality impacts. These requirements will be embodied in the Mapping Agreement to be executed in connection with the demapping.

# **Supporting Statement:**

The above determination is based on an environmental assessment which finds that:

A Phase I Environmental Site Assessment (ESA) was prepared for the project site. The Phase I ESA was reviewed by DEP's Office of Environmental Planning and Assessment, and pursuant to a letter dated September 13, 2012 a Phase II Environmental Site Assessment (ESA), hazardous materials sampling protocol and health and safety plan were recommended due to the potential presence of hazardous materials on the site as a result of past on-site and/or surrounding area land uses. As such, the applicant agrees that the Mapping Agreement will ensure that a detailed Phase II testing would occur, and hazardous materials sampling protocol including a health and safety plan would be prepared, and is binding upon the property's successors and assigns. The environmental requirements set forth in the Mapping Agreement will serve as a mechanism to assure the potential for hazardous material contamination that may

**f**5

exist in the subsurface soils and groundwater on the project site would be characterized prior to any site disturbance (i.e., site grading, excavation, demolition, or building construction). Consequently, no significant adverse impacts related to hazardous materials will occur.

- 2. The environmental requirements that will be set forth in the Mapping Agreement for hazardous materials will ensure that the proposed action will not result in significant adverse impacts due to hazardous materials.
- 3. The environmental requirements that will be set forth in the Mapping Agreement for air quality will ensure that the proposed action will not result in significant adverse impacts due to air quality.
- No other significant adverse effects on the 4. environment which would require an Environmental Impact Statement are foreseeable.

It is fully agreed and understood that if the foregoing conditions not fully incorporated into the proposed action, this Conditional Negative Declaration shall become null and void. In such event, the applicant shall be required to prepare a Draft Environmental Impact Statement before proceeding further with said proposal.

Should you have any questions pertaining to this Conditional Negative Declaration, you may contact Munmun Parmar at (212) 720-3524.

This Conditional Negative Declaration has been prepared in accordance with Article 8 of the Environmental Conservation Law 6NYCRR part 617.

I, the Undersigned, as the applicant or authorized representative for this proposal, hereby affix my signature in acceptance of the above conditions to the proposed action.

#### COLLECTIVE BARGAINING

■ NOTICE

#### NOTICE OF PETITION REQUESTING AN AMENDMENT TO CERTIFICATION

This notice acknowledges that the New York City Office of Collective Bargaining is in receipt of the Petition Requesting an Amendment to Certification described below:

**DATE:** January 17, 2013 **DOCKET #:** AC-72-13

PETITIONER: Civil Service Bar Association 216 West 14th Street, New York, NY 10011

**RECEIVED:** Petition Requesting an Amendment to Certification

AMENDMENT REQUESTED:

Add title Assistant Advocate to Certification No. CWR-44/67

Police Department of the City of New York, One Police Plaza, New York, NY

BOARD OF CERTIFICATION

Karine Spencer DIRECTOR OF REPRESENTATION

TERRENCE A 9POLL

9POLL

9POLL

9POLL

9POLL

9POLL

THERESA L

BEAUVAIS I

SABRINA

MONIQUE

CHERIE

MELODY

RAVEN

SHAMELIA

JAMES

#### OFFICE OF THE MAYOR

NOTICE

PROV

YES

YES

YES

YES

YES

YES

YES

APPOINTED

APPOINTED

APPOINTED

APPOINTED

APPOINTED

EFF DATE

01/01/12

01/01/13

01/01/13

01/01/13

01/01/13

01/01/12

01/01/13

#### PROCLAMATION OF ELECTION

As a result of James Sanders, Jr. accepting a seat in the New

BROWN

BROWN

BRUCELY

BRYANT

BURGESS

BURTON

BUTLER

CLARKE

CLAUSELL

COLLINS

CORTES

COX

COVINGTON

COVINGTON

CROCKER

CRUMBS

CRUZ

CRUZ

CRUZ

CRUZ

CRUZ

CUEVAS

CUMMINGS JR

DAEDALUS

DAVIS

DAVIS

DAVIS

DAVIS

DAVIS

DAVIS

DAWAN

DELFI

DELFINO

DENEGRI

01/01/13

01/01/12

01/01/13

YES

YES

YES

DEL RASARIO

COLON JR

BURROUGHS

York State Senate, effective January 1, 2013, and his resignation from the City Council, a vacancy has been created in the seat he has held as a Council Member for the thirty-first Council district. Accordingly, pursuant to the authority vested in me by Section 25(b)(1) and 25(b)(6) of the New York City Charter, I hereby proclaim that a special election shall be held in the thirty-first district on February 19, 2013 to elect a council member to serve until December 31, 2013. Pursuant to Section 25(b)(7) of the Charter, nomination of candidates in this election shall be by independent nominating petition.

DATED: January 3, 2013

Michael R. Bloomberg Mayor

j7-f19

#### OFFICE OF CONTRACT SERVICES

NOTICE

Notice of Intent to Issue New Solicitation Not Included in FY 2013 Annual Contracting Plan and Schedule

NOTICE IS HEREBY GIVEN that the Mayor will be issuing the following solicitation not included in the FY 2013 Annual Contracting Plan and Schedule that is published pursuant to New York City Charter § 312(a):

Agency: Law Department

Nature of services sought: Standard litigation-related court reporting services for preparation of deposition transcripts used in civil litigation.

Start date of the proposed contract: 10/15/2013

End date of the proposed contract: 10/14/2016

\$1.0000

\$1.0000

\$1.0000

\$1.0000

\$1.0000

\$1.0000

\$1.0000

\$1.0000

\$1.0000

\$1.0000

\$1.0000

\$1.0000

\$1.0000

\$1.0000

\$1.0000

\$1.0000

\$1.0000

\$1.0000

\$1.0000

\$1.0000

\$1.0000

Method of solicitation the agency intends to utilize: Request for Proposal

Personnel in substantially similar titles within agency: None Headcount of personnel in substantially similar titles within

APPOINTED

YES

YES

# CHANGES IN PERSONNEL

CARL

JANETH

STEPHANI

MARITZA

BILAL

NAME

ABRAHIM

ACOSTA

ACOSTA

ADAMS

BRETON

BROADUS

BROWN

CARLOS

TANYA

ERIK

9POLL

9POLL

9POLL

\$1.0000

\$1.0000

\$1.0000

APPOINTED

APPOINTED

APPOINTED

ACHAIBAR

ABDUL WAHHAB

ACOSTA-BELL

BOARD OF ELECTION POLL WORKERS FOR PERIOD ENDING 01/19/12

\$1,0000

\$1,0000

\$1,0000

\$1.0000

\$1.0000

	FOR FERT	OD ENDING 01/1	0/13
	TITLE		
	_NUM_	SALARY	ACTION
FARRAH M	9POLL	\$1.0000	APPOINTED
SHAREEDA	9POLL	\$1.0000	APPOINTED

9POLL

9POLL

9POLL

9POLL

9POLL

P

ADAMS	RILAL		ALOPP	\$1.0000	APPOINTED	YES	01/01/13
ADAMS	NIA	L	9POLL	\$1.0000	APPOINTED	YES	01/01/13
ADAMS	ROXANNE		9POLL	\$1.0000	APPOINTED	YES	01/01/13
ADAMS II	EDWARD	S	9POLL	\$1.0000	APPOINTED	YES	01/01/13
ADEBANJO	BLESSING	м	9POLL	\$1.0000	APPOINTED	YES	01/01/13
AIGBE	OKENFE		9POLL	\$1.0000	APPOINTED	YES	01/01/12
AKHTAR	AYESHA		9POLL	\$1.0000	APPOINTED	YES	01/01/12
AKHTER	SALINA		9POLL	\$1.0000	APPOINTED	YES	01/01/13
AKINBOYE	GRACE		9POLL	\$1.0000	APPOINTED	YES	01/01/12
AKTER	KANIS		9POLL	\$1.0000	APPOINTED	YES	01/01/13
AKTER	SALMA		9POLL	\$1.0000	APPOINTED	YES	01/01/13
ALBARRACIN	MARIA		9POLL	\$1.0000	APPOINTED	YES	01/01/13
ALFREDO	VALENCIA		9POLL	\$1.0000	APPOINTED	YES	01/01/13
ALI AZAM	MOHAMMED		9POLL	\$1.0000	APPOINTED	YES	01/01/13
ALLEYNE	RUTH	М	9POLL	\$1.0000	APPOINTED	YES	01/01/13
ALVAREZ	ELIZABET		9POLL	\$1.0000	APPOINTED	YES	01/01/12
ALVAREZ	JEANNETT		9POLL	\$1.0000	APPOINTED	YES	01/01/13
				•			
AMADIZ	ALAN		9POLL	\$1.0000	APPOINTED	YES	01/01/13
ANDERSON	LASHAWN	М	9POLL	\$1.0000	APPOINTED	YES	01/01/13
ANNOR	LISA	E	9POLL	\$1.0000	APPOINTED	YES	01/01/13
ANTWI	YVONNE		9POLL	\$1.0000	APPOINTED	YES	01/01/12
APONTE	RAFAEL		9POLL	\$1.0000	APPOINTED	YES	01/01/13
ARAPI	SOKOL		9POLL	\$1.0000	APPOINTED	YES	01/01/13
ARMSTRONG	TIFFANY	D	9POLL	\$1.0000	APPOINTED	YES	01/01/12
ARNAU	GILDA		9POLL	\$1.0000	APPOINTED	YES	01/01/12
ASHBY	RONELL		9POLL	\$1.0000	APPOINTED	YES	01/01/13
		Y		\$1.0000			01/01/12
AU	KIT	ĭ	9POLL	•	APPOINTED	YES	
AVILA	LIZZETH		9POLL	\$1.0000	APPOINTED	YES	01/01/13
AYENSA	SIRA		9POLL	\$1.0000	APPOINTED	YES	01/01/13
BABAR	MADIHA		9POLL	\$1.0000	APPOINTED	YES	01/01/13
BABLINGTON	STACEY	A	9POLL	\$1.0000	APPOINTED	YES	01/01/13
BAH	BAILOR		9POLL	\$1.0000	APPOINTED	YES	01/01/13
BAIK	SOON	H	9POLL	\$1.0000	APPOINTED	YES	01/01/13
BANFIELD	AUDREY	E	9POLL	\$1.0000	APPOINTED	YES	01/01/13
BANNON	GRACE		9POLL	\$1.0000	APPOINTED	YES	01/01/13
BARKER	KAREN		9POLL	\$1.0000	APPOINTED	YES	01/01/13
BARNES	MELISSA		9POLL	\$1.0000	APPOINTED	YES	01/01/13
		_					
BARNES	WHITTNEY		9POLL	\$1.0000	APPOINTED	YES	01/01/13
BARRETTE	ROSELYNE	Y	9POLL	\$1.0000	APPOINTED	YES	01/01/13
BATTLE	TRINA		9POLL	\$1.0000	APPOINTED	YES	01/01/13
BECK	EUNICE		9POLL	\$1.0000	APPOINTED	YES	01/01/13
BELL	NADIA	M	9POLL	\$1.0000	APPOINTED	YES	01/01/12
BELL	SAKINAH	L	9POLL	\$1.0000	APPOINTED	YES	01/01/13
BELLO	LIZBETH		9POLL	\$1.0000	APPOINTED	YES	01/01/13
BENNETT	CAROL	L	9POLL	\$1.0000	APPOINTED	YES	01/01/13
BENNETT	EMANUEL	А	9POLL	\$1.0000	APPOINTED	YES	01/01/13
BENTLEY	EVADNEY	L	9POLL	\$1.0000	APPOINTED	YES	01/01/12
BERLACK	DELORES	J	9POLL	\$1.0000	APPOINTED	YES	01/01/12
		Ü					01/01/12
BETHEA	HEZEKIYA		9POLL	\$1.0000	APPOINTED	YES	
BISHOP	MARCIA	A	9POLL	\$1.0000	APPOINTED	YES	01/01/12
BLANCHETTE	TYNNETTE	D	9POLL	\$1.0000	APPOINTED	YES	01/01/13
BLIDGEN	SATYDRA	N	9POLL	\$1.0000	APPOINTED	YES	01/01/13
BOBB-RODNEY	ALLISON		9POLL	\$1.0000	APPOINTED	YES	01/01/13
BOBYN	EDWIN		9POLL	\$1.0000	APPOINTED	YES	01/01/13
BOBYN	ELIZABET		9POLL	\$1.0000	APPOINTED	YES	01/01/13
BONDS	YVETTE	R	9POLL	\$1.0000	APPOINTED	YES	01/01/12
BONILLA	BEVERLY		9POLL	\$1.0000	APPOINTED	YES	01/01/13
BOWEN	SYMONE	N	9POLL	\$1.0000	APPOINTED	YES	01/01/13
BOWMAN	SHAKENYA		9POLL	\$1.0000	APPOINTED	YES	01/01/13
		ш					01/01/12
BOYCE	DARNLEY	Н	9POLL	\$1.0000	APPOINTED	YES	
BOYD	CAROLYN		9POLL	\$1.0000	APPOINTED	YES	01/01/13
BRAHAM	SHARON	J	9POLL	\$1.0000	APPOINTED	YES	01/01/12
BRAITHWAITE-HAR			9POLL	\$1.0000	APPOINTED	YES	01/01/13
BRERETON	LENORE		9POLL	\$1.0000	APPOINTED	YES	01/01/12
DDEMON	CARTOG		ODOLL	41 0000	ADDOTMED	TTDC	01/01/12

TAHESHA CALDWELL LINDA 9POLL JUANITA CAMARA IYLEEN 9POLL CAMBRELEN LOUCHEN CANCEL CARMEN 9POLL RUTH CARAMBOT CARMEN Α 9POLL MARISA Α CARRADINE RAMSEY 9POLL CARRUTHERS AMANDA CASTILLO MOISES CASTRO **JEFFREY** CAVALLING GARY CHAMBERS PAUL CHAVEZ EDWIN CHEHELI MONA JUN HONG PEI FANG CHETRAM CHRISTIN CHOUDHURY SHAMMI KIBRIA CHUMPITAZ PAUL ASHLEY CIPOLLARO MICHAEL F CLARKE MERCIER

OTHNIEL SHANEIKA S TIFFANI S QUINHONE S KRISTOPH SUSAN RAMON COOPER-STEELEY LINDA CARMEN RICHARD DIANE KATHEREE SONDRA REGINA ROSA ELIZABET ERIKA HERIBERT JOEL MYRNA NORMA STEVEN WINSTON CRUZ JIMENEZ GEURY EDNA JUANA VELTON

DONALD

CHANDRA

JASMINER

LOU-ANN

MARY

NIKKI

REJINA

LLIANA

MILAGROS

GIANCARL

NUNZIA T

9POLL

\$1.0000 APPOINTED 9POLL \$1.0000 APPOINTED APPOINTED \$1.0000 9POLL \$1.0000 APPOINTED \$1.0000 APPOINTED 9POLL \$1.0000 APPOINTED APPOINTED \$1.0000 APPOINTED 9POLL \$1.0000 APPOINTED \$1.0000 9POLL \$1.0000 APPOINTED APPOINTED \$1.0000 9POLL \$1.0000 APPOINTED \$1.0000 APPOINTED \$1.0000 APPOINTED APPOINTED APPOINTED 9POLL \$1.0000 \$1.0000 APPOINTED 9POLL \$1.0000 APPOINTED APPOINTED \$1.0000 9POLL \$1.0000 APPOINTED APPOINTED 9POLL \$1.0000 9POLL \$1.0000 APPOINTED \$1.0000 APPOINTED \$1.0000 9POLL APPOINTED \$1.0000 APPOINTED 9POLL \$1.0000 APPOINTED \$1.0000 APPOINTED \$1.0000 9POLL APPOINTED APPOINTED \$1.0000 9POLL \$1.0000 APPOINTED \$1.0000 APPOINTED \$1.0000 9POLL APPOINTED APPOINTED \$1.0000 9POLL \$1.0000 APPOINTED \$1.0000 APPOINTED \$1.0000 CLAUDETT M 9POLL APPOINTED APPOINTED \$1.0000 LASHAWN M 9POLL \$1.0000 APPOINTED \$1.0000 APPOINTED 9POLL \$1.0000 APPOINTED APPOINTED 9POLL \$1.0000 9POLL \$1.0000 APPOINTED 9POLL \$1.0000 APPOINTED 9POLL \$1.0000 APPOINTED

\$1.0000

\$1.0000

APPOINTED

APPOINTED

● f5 01/01/13 01/01/13 01/01/13 01/01/13

01/01/13

01/01/12

01/01/12

01/01/13

01/01/13

01/01/13

01/01/13

01/01/13

01/01/12

01/01/13

01/01/13

01/01/13

01/01/13

01/01/13

01/01/13

01/01/12

01/01/13

01/01/13

01/01/13

01/01/13

01/01/12

01/01/12

01/01/13

01/01/13

01/01/13

01/01/13

01/01/13

01/01/13

01/01/13

01/01/13

01/01/13

01/01/13

01/01/13

01/01/13

01/01/13

01/01/13

01/01/13

01/01/12

01/01/13

01/01/13

01/01/13

01/01/13

01/01/12

01/01/12

01/01/13

01/01/13

01/01/12

01/01/13

01/01/13

01/01/12

01/01/13

01/01/13

01/01/12

01/01/13

01/01/13

01/01/13

01/01/12

01/01/12

01/01/12

01/01/12

01/01/13

01/01/13

01/01/12

01/01/13

01/01/13

01/01/13

01/01/13

01/01/12

01/01/13

01/01/12

01/01/12

01/01/13

01/01/13

01/01/13

01/01/13

01/01/13

10202111,1	EBRUAR	Y 5, 20	013			Ine CIII	RECURD						398
DEPOOL	MICKY	9POLL	\$1.0000	APPOINTED	YES	01/01/12	JAMES	JENNIFER J	9POLL	\$1.0000	APPOINTED	YES	01/01/13
DEVORE	TRACY	9POLL	\$1.0000	APPOINTED	YES	01/01/12	JARRETT	KIMANI A	9POLL	\$1.0000	APPOINTED	YES	01/01/13
DIXON DOLMA	LESURMA S PEMPA	9POLL 9POLL	\$1.0000 \$1.0000	APPOINTED APPOINTED	YES YES	01/01/13 01/01/13	JEFFERS JEFFREY	LANNITA NAMIAN	9POLL 9POLL	\$1.0000 \$1.0000	APPOINTED APPOINTED	YES YES	01/01/12 01/01/13
DONG	NANCHUN	9POLL	\$1.0000	APPOINTED	YES	01/01/13	JENG	SUSAN I	9POLL	\$1.0000	APPOINTED	YES	01/01/13
DOUMBIA DOWNING	MAHNOUGN DENISE	9POLL 9POLL	\$1.0000 \$1.0000	APPOINTED APPOINTED	YES YES	01/01/13 01/01/12	JIMENEZ JOHNSON	RAMON E ANTHONY	9POLL 9POLL	\$1.0000 \$1.0000	APPOINTED APPOINTED	YES YES	01/01/13 01/01/12
DOXEN	GERALDIN	9POLL	\$1.0000	APPOINTED	YES	01/01/13	JOHNSON	LONNIE	9POLL	\$1.0000	APPOINTED	YES	01/01/12
DOZIER DUBOSE	MARGARET LAKESHA	9POLL	\$1.0000 \$1.0000	APPOINTED APPOINTED	YES YES	01/01/13 01/01/13	JONES	ERIC WALTER E	9POLL 9POLL	\$1.0000 \$1.0000	APPOINTED	YES	01/01/1: 01/01/1:
DUKE	CHARLES	9POLL 9POLL	\$1.0000	APPOINTED	YES	01/01/13	JONES JORDAN	NATEKA	9POLL	\$1.0000	APPOINTED APPOINTED	YES YES	01/01/1
DUNWELL	DENNIS B		\$1.0000	APPOINTED	YES	01/01/13	JOSE	QUINTERO	9POLL	\$1.0000	APPOINTED	YES	01/01/1
EALEY EDWARDS	KANESHA K. MELAN	9POLL 9POLL	\$1.0000 \$1.0000	APPOINTED APPOINTED	YES YES	01/01/12 01/01/13	KADIR KHAN	DEBBIE A ASAD V	9POLL 9POLL	\$1.0000 \$1.0000	APPOINTED APPOINTED	YES YES	01/01/1: 01/01/1:
EDWARDS	SYNTHIA Y		\$1.0000	APPOINTED	YES	01/01/12	KHAN	FOUZIA	9POLL	\$1.0000	APPOINTED	YES	01/01/1
EDWARDS	VINCENT A		\$1.0000	APPOINTED	YES	01/01/13	KHAN	MOHAMMAD	9POLL	\$1.0000	APPOINTED	YES	01/01/1
EDWARDS ELEY	VIVIAN EDWUANA R	9POLL 9POLL	\$1.0000 \$1.0000	APPOINTED APPOINTED	YES YES	01/01/13 01/01/13	KHATUN KIM	ASMA SUK HWAN	9POLL 9POLL	\$1.0000 \$1.0000	APPOINTED APPOINTED	YES YES	01/01/1 01/01/1
ELIAS	FAQIR S	9POLL	\$1.0000	APPOINTED	YES	01/01/13	KING	EVAN	9POLL	\$1.0000	APPOINTED	YES	01/01/1
ELLISTON ELLZEY	TAMARA G ANDREW E		\$1.0000 \$1.0000	APPOINTED APPOINTED	YES YES	01/01/12 01/01/13	KIRKLAND KNIGHTS	ANTOINET STEPHANI A	9POLL 9POLL	\$1.0000 \$1.0000	APPOINTED APPOINTED	YES YES	01/01/1: 01/01/1:
ELMORE	KENYATTA J		\$1.0000	APPOINTED	YES	01/01/13	KNOX	ROBERT C	9POLL	\$1.0000	APPOINTED	YES	01/01/12
ENEKWECHI	CHUKWUDI	9POLL	\$1.0000	APPOINTED	YES	01/01/13	KOWARD	SHELBY	9POLL	\$1.0000	APPOINTED	YES	01/01/1
ERVIN ESPINOSA	KIRK R MAYRA M		\$1.0000 \$1.0000	APPOINTED APPOINTED	YES YES	01/01/13 01/01/12	LAGOA LAKHANA	JESSICA S MUHDDESA	9POLL 9POLL	\$1.0000 \$1.0000	APPOINTED APPOINTED	YES YES	01/01/1: 01/01/1:
ESTERAS	MARIA V		\$1.0000	APPOINTED	YES	01/01/13	LALIN	DIANA	9POLL	\$1.0000	APPOINTED	YES	01/01/1
EVANS-SAUNDERS FABRO	PATRICE M PAUL M		\$1.0000 \$1.0000	APPOINTED APPOINTED	YES YES	01/01/13 01/01/13	LAMPON LANE	NICHOLAS J HOLLY C	9POLL 9POLL	\$1.0000 \$1.0000	APPOINTED APPOINTED	YES YES	01/01/1 01/01/1
FALCONE	BARBARA A		\$1.0000	APPOINTED	YES	01/01/13	LARANCUENT	HECTOR	9POLL	\$1.0000	APPOINTED	YES	01/01/1
FAN FARLEY	HUA OZZIE	9POLL 9POLL	\$1.0000 \$1.0000	APPOINTED APPOINTED	YES YES	01/01/13 01/01/12	LARSEN LAU	CHARLENE CHEE	9POLL 9POLL	\$1.0000 \$1.0000	APPOINTED APPOINTED	YES YES	01/01/1: 01/01/1:
FEARON	VICTORIA M		\$1.0000	APPOINTED	YES	01/01/12	LAWRENCE	JONATHAN A	9POLL	\$1.0000	APPOINTED	YES	01/01/1
FELIU	CINTHYA V		\$1.0000	APPOINTED	YES	01/01/13	LAWRENCE	MERCEDES E	9POLL	\$1.0000	APPOINTED	YES	01/01/1
FELIZ FERGUSON	YAMILKA SANDRA	9POLL 9POLL	\$1.0000 \$1.0000	APPOINTED APPOINTED	YES YES	01/01/13 01/01/12	LEE LEE	DAE S EMILY	9POLL 9POLL	\$1.0000 \$1.0000	APPOINTED APPOINTED	YES YES	01/01/1 01/01/1
FERNANDEZ	MARTHA H	9POLL	\$1.0000	APPOINTED	YES	01/01/13	LEE	JOSEPHIN	9POLL	\$1.0000	APPOINTED	YES	01/01/1
FERRER FITZGERALD	ALEXANDR PATRICIA	9POLL 9POLL	\$1.0000 \$1.0000	APPOINTED APPOINTED	YES YES	01/01/13 01/01/13	LEE LEE	RAYMOND SONDRA J	9POLL 9POLL	\$1.0000 \$1.0000	APPOINTED APPOINTED	YES YES	01/01/1: 01/01/1:
FITZGERALD FITZPATRICK	PATRICIA DENISE	9POLL 9POLL	\$1.0000 \$1.0000	APPOINTED APPOINTED	YES YES	01/01/13 01/01/13	LEE LEE	SONDRA J VIRGINIA	9POLL 9POLL	\$1.0000 \$1.0000	APPOINTED APPOINTED	YES YES	01/01/1
FLEMINA	ELISHA	9POLL	\$1.0000	APPOINTED	YES	01/01/13	LEMONS	BARBARA E	9POLL	\$1.0000	APPOINTED	YES	01/01/1
FLORES FOGLE	JENNIFER STEPHANI	9POLL 9POLL	\$1.0000 \$1.0000	APPOINTED APPOINTED	YES YES	01/01/12 01/01/13	LENNON LEOI CHIN	THAIS LEE HA	9POLL 9POLL	\$1.0000 \$1.0000	APPOINTED APPOINTED	YES YES	01/01/1 01/01/1
FOLKS	JOHN F	9POLL	\$1.0000	APPOINTED	YES	01/01/12	LEUNG	ROGER K	9POLL	\$1.0000	APPOINTED	YES	01/01/1
FOREMAN-SMITH	BONITA M		\$1.0000	APPOINTED	YES	01/01/12	LEUNG	YUK WAH	9POLL	\$1.0000	APPOINTED	YES	01/01/1
FORTI JR. FOSTER	FRANK SHERICE V	9POLL 9POLL	\$1.0000 \$1.0000	APPOINTED APPOINTED	YES YES	01/01/12 01/01/13	LEWIS LEWIS	DELENE D THANDEKA A	9POLL 9POLL	\$1.0000 \$1.0000	APPOINTED APPOINTED	YES YES	01/01/1: 01/01/1:
FOUGERE	ANGELICA K	9POLL	\$1.0000	APPOINTED	YES	01/01/12	LI	DONG MIN	9POLL	\$1.0000	APPOINTED	YES	01/01/1
FOWLER FOX	DANISHA E BARBARA J	9POLL 9POLL	\$1.0000 \$1.0000	APPOINTED APPOINTED	YES YES	01/01/13 01/01/13	LIN LITTLE	HONG DESTINY J	9POLL 9POLL	\$1.0000 \$1.0000	APPOINTED APPOINTED	YES YES	01/04/1: 01/01/1:
FRANCE	WAYNE	9POLL	\$1.0000	APPOINTED	YES	01/01/13	LIU	CHAOYI	9POLL	\$1.0000	APPOINTED	YES	01/01/1
FRIMPONG	JOSEPH	9POLL	\$1.0000	APPOINTED	YES	01/01/12	LLANOS	PAMELA	9POLL	\$1.0000	APPOINTED	YES	01/01/1
FULTON GAJJAR	ROBERTA DEEPAK P	9POLL 9POLL	\$1.0000 \$1.0000	APPOINTED APPOINTED	YES YES	01/01/12 01/01/13	LOCKRIDGE LONDONO	TYRONE A ROSALISA E	9POLL 9POLL	\$1.0000 \$1.0000	APPOINTED APPOINTED	YES YES	01/01/1: 01/01/1:
GALLARDO	MIGDALIA	9POLL	\$1.0000	APPOINTED	YES	01/01/13	LOPEZ	JONATHAN	9POLL	\$1.0000	APPOINTED	YES	01/01/1
GALLIMORE GAMBRELL	DONALD R QUASHI	9POLL 9POLL	\$1.0000 \$1.0000	APPOINTED APPOINTED	YES YES	01/01/13 01/01/12	LORIENT LOVELACE	HERIKA PAULINE	9POLL	\$1.0000 \$1.0000	APPOINTED APPOINTED	YES YES	01/01/13 01/01/13
GARAY	JASMINE M		\$1.0000	APPOINTED	YES	01/01/12	LUO	YANLI	9POLL 9POLL	\$1.0000	APPOINTED	YES	01/01/13
GARCIA	DESTINA	9POLL	\$1.0000	APPOINTED	YES	01/01/13	LUTCHMAN	CINDY	9POLL	\$1.0000	APPOINTED	YES	01/01/1
GARCIA GARCIA	KELVIN MARIO	9POLL 9POLL	\$1.0000 \$1.0000	APPOINTED APPOINTED	YES YES	01/01/13 01/01/12	LYNCH MA	CRYSTAL A CHIENLIN	9POLL 9POLL	\$1.0000 \$1.0000	APPOINTED APPOINTED	YES YES	01/01/12 01/01/13
GARDNER	INA	9POLL	\$1.0000	APPOINTED	YES	01/01/13	MADERA	MYRIAM	9POLL	\$1.0000	APPOINTED	YES	01/01/13
GARLAND	SABRINA S		\$1.0000	APPOINTED	YES	01/01/12	MAHMUD	FERDOUSI A		\$1.0000	APPOINTED	YES	01/01/13 01/01/13
GENAO GERMAN	SHARA STEFANI I	9POLL 9POLL	\$1.0000 \$1.0000	APPOINTED APPOINTED	YES YES	01/01/13 01/01/12	MANZUETA MARCH	ISAMAR FLORINE	9POLL 9POLL	\$1.0000 \$1.0000	APPOINTED APPOINTED	YES YES	01/01/1
GIBBS	STARR W		\$1.0000	APPOINTED	YES	01/01/13	MARGARIN	EDUARDO E	9POLL	\$1.0000	APPOINTED	YES	01/01/1
GIBBS GIDDINS	TAWANA K SOPHIE	9POLL 9POLL	\$1.0000 \$1.0000	APPOINTED APPOINTED	YES YES	01/01/12 01/01/13	MARON MARTE	EBONY ASHLEY V	9POLL 9POLL	\$1.0000 \$1.0000	APPOINTED APPOINTED	YES YES	01/01/1 01/01/1
GLASPIE	ELMIRA	9POLL	\$1.0000	APPOINTED	YES	01/01/12	MARTIN	WILLIAM M	9POLL	\$1.0000	APPOINTED	YES	01/01/1
GLASSMAN	ROBERT N		\$1.0000	APPOINTED	YES	01/01/13	MATTHEWS	SERENA	9POLL	\$1.0000	APPOINTED	YES	01/01/1
GLOVER GOETHE	ROBERT L GEORGIAN	9POLL 9POLL	\$1.0000 \$1.0000	APPOINTED APPOINTED	YES YES	01/01/12 01/01/12	MAZILU MCCANTS	STEFAN LAAGESHA T	9POLL 9POLL	\$1.0000 \$1.0000	APPOINTED APPOINTED	YES YES	01/01/1: 01/01/1:
GOLD	JUDITH	9POLL	\$1.0000	APPOINTED	YES	01/01/13	MCCARROLL	MARIA P	9POLL	\$1.0000	APPOINTED	YES	01/01/1
GOLDSTEIN GOMEZ	RANDI HERMINIA R	9POLL 9POLL	\$1.0000 \$1.0000	APPOINTED APPOINTED	YES YES	01/01/12 01/01/13	MCCONER MCDONALD	RON-DAMI S LESLIE C	9POLL 9POLL	\$1.0000 \$1.0000	APPOINTED APPOINTED	YES YES	01/01/1: 01/01/1:
GOMEZ	JENNIFER E		\$1.0000	APPOINTED	YES	01/01/13	MCDONOUGH	SHAYNA M		\$1.0000	APPOINTED	YES	01/01/1
GONZALEZ	CARMEN L		\$1.0000	APPOINTED	YES	01/01/13	MCKAY	WHITNEY	9POLL	\$1.0000	APPOINTED	YES	01/01/1
GONZALEZ GONZALEZ	EMILY JOHNNY	9POLL 9POLL	\$1.0000 \$1.0000	APPOINTED APPOINTED	YES YES	01/01/13 01/01/13	MCKNIGHT MCLEAN	DEBRA L CARMEN N	9POLL 9POLL	\$1.0000 \$1.0000	APPOINTED APPOINTED	YES YES	01/01/13 01/01/13
GONZALEZ	JOSEFINA D		\$1.0000	APPOINTED	YES	01/01/12	MCMANUS	SHANDRA	9POLL	\$1.0000	APPOINTED	YES	01/01/1
GONZALEZ GONZALEZ	KATRINA N VERONICA	9POLL 9POLL	\$1.0000 \$1.0000	APPOINTED APPOINTED	YES YES	01/01/12 01/01/13	MCNAIR MCNEIL	SHAIASIA M BRANDY H	9POLL 9POLL	\$1.0000 \$1.0000	APPOINTED APPOINTED	YES YES	01/01/1: 01/01/1:
GOULDSTEELE	JAMELLE C		\$1.0000	APPOINTED	YES	01/01/13	MCNEIL	CHARLENE R	9POLL	\$1.0000	APPOINTED	YES	01/01/1
GRAHAM	ALEXANDE O		\$1.0000	APPOINTED	YES	01/01/13	MCRAE	DSHEA A	9POLL	\$1.0000	APPOINTED	YES	01/01/12
GRANT GRANT JR	CHANTEL ROBIN	9POLL 9POLL	\$1.0000 \$1.0000	APPOINTED APPOINTED	YES YES	01/01/13 01/01/12	MEDELIN MEDINA	KATHY ERIC	9POLL 9POLL	\$1.0000 \$1.0000	APPOINTED APPOINTED	YES YES	01/01/1: 01/01/1:
GREENE	YOLANDA	9POLL	\$1.0000	APPOINTED	YES	01/01/12	MEDINA	HERIBERT	9POLL	\$1.0000	APPOINTED	YES	01/01/1
GREY GROSS	ALYS A SHARON R	9POLL 9POLL	\$1.0000 \$1.0000	APPOINTED APPOINTED	YES YES	01/01/13 01/01/13	MEDINA MEDINA	JOSHUA MARIA	9POLL 9POLL	\$1.0000 \$1.0000	APPOINTED APPOINTED	YES YES	01/01/1 01/01/1
GUTIERREZ	EDUARDO F	9POLL	\$1.0000	APPOINTED	YES	01/01/13	MENA	ALEXIS C	9POLL	\$1.0000	APPOINTED	YES	01/01/1
GUTIERREZ HAGAN	MARIA C MABLE	9POLL 9POLL	\$1.0000 \$1.0000	APPOINTED APPOINTED	YES YES	01/01/13 01/01/13	MERCADO MERCED	MARIA A CARMEN M	9POLL 9POLL	\$1.0000 \$1.0000	APPOINTED APPOINTED	YES YES	01/01/1 01/01/1
HAGAN HAMILTON	MABLE CARMEN C		\$1.0000 \$1.0000	APPOINTED	YES YES	01/01/13	MERCED MERZIER	JAMESON	9POLL	\$1.0000 \$1.0000	APPOINTED	YES YES	01/01/1
HAMILTON	JULISA	9POLL	\$1.0000	APPOINTED	YES	01/01/13	MILLER	FREDERIC	9POLL	\$1.0000	APPOINTED	YES	01/01/1
HARRY HART	CHANEL PETER H	9POLL 9POLL	\$1.0000 \$1.0000	APPOINTED APPOINTED	YES YES	01/01/13 01/01/13	MITCHELL MITCHELL	LORIE NATASHA	9POLL 9POLL	\$1.0000 \$1.0000	APPOINTED APPOINTED	YES YES	01/01/1 01/01/1
HASKINS	LETICIA R	9POLL	\$1.0000	APPOINTED	YES	01/01/12	MITCHELL	OMAR C	9POLL	\$1.0000	APPOINTED	YES	01/01/1
HASSAN	NAZMUL	9POLL	\$1.0000	APPOINTED	YES	01/01/12	MITCHELL	TYESHA	9POLL	\$1.0000	APPOINTED	YES	01/01/1
HE HE	KENT MIKE	9POLL 9POLL	\$1.0000 \$1.0000	APPOINTED APPOINTED	YES YES	01/01/13 01/01/13	MITU MOBLEY	MITA B GERALD	9POLL 9POLL	\$1.0000 \$1.0000	APPOINTED APPOINTED	YES YES	01/01/1 01/01/1
HERNANDEZ	RHONDA	9POLL	\$1.0000	APPOINTED	YES	01/01/12	MOLINA	JORGE B	9POLL	\$1.0000	APPOINTED	YES	01/01/1
HERNANDEZ HILL	SALLY FLORENCE	9POLL 9POLL	\$1.0000 \$1.0000	APPOINTED APPOINTED	YES YES	01/01/12 01/01/12	MOODY MORALES	MOLLY A MARION D	9POLL 9POLL	\$1.0000 \$1.0000	APPOINTED APPOINTED	YES YES	01/01/1 01/01/1
HO	JENNEY	9POLL	\$1.0000	APPOINTED	YES	01/01/12	MOREAU	ELIZABET	9POLL	\$1.0000	APPOINTED	YES	01/01/1
HODGE		9POLL	\$1.0000	APPOINTED	YES	01/01/12	MOREAU	MICHAELL	9POLL	\$1.0000	APPOINTED	YES	01/01/1
HOLLAND HOLLEY	DONALD N ADAMA	9POLL 9POLL	\$1.0000 \$1.0000	APPOINTED APPOINTED	YES YES	01/01/13 01/01/13	MOREIRA MORGAN	MARIA ANNEMARI Y	9POLL 9POLL	\$1.0000 \$1.0000	APPOINTED APPOINTED	YES YES	01/01/1 01/01/1
HOLLY	ANDRE J	9POLL	\$1.0000	APPOINTED	YES	01/01/13	MORGAN MORGAN	RAQUEL F	9POLL	\$1.0000 \$1.0000	APPOINTED	YES	01/01/1
HOSSAIN HU	NURUN N DAJING	9POLL 9POLL	\$1.0000 \$1.0000	APPOINTED APPOINTED	YES YES	01/01/13 01/01/13	MORRIS	LINDA	9POLL	\$1.0000	APPOINTED	YES	01/01/1
HUANG	ANNI	9POLL	\$1.0000	APPOINTED	YES	01/01/13	MORTLEY-ESPINOZ MUHAMMAD		9POLL	\$1.0000 \$1.0000	APPOINTED	YES	01/01/1
HURST	SEAN	9POLL	\$1.0000	APPOINTED	YES	01/01/13	MUHAMMAD MUNOZ	KAREEM A JESSIKA	9POLL 9POLL	\$1.0000 \$1.0000	APPOINTED APPOINTED	YES YES	01/01/1 01/01/1
	YAMIR SAMUEL	9POLL 9POLL	\$1.0000 \$1.0000	APPOINTED APPOINTED	YES YES	01/01/13 01/01/13	MURNIK	GRACIELA	9POLL	\$1.0000	APPOINTED	YES	01/01/1
	GEORGINA	9POLL	\$1.0000	APPOINTED	YES	01/01/13	MURPHY MURRAY	DONNA M BRYAN C	9POLL 9POLL	\$1.0000 \$1.0000	APPOINTED APPOINTED	YES YES	01/01/1 01/01/1
INNOCENT IRIZARRY		9POLL	\$1.0000	APPOINTED	YES	01/01/12	NAKARMI	RABIN C	9POLL	\$1.0000	APPOINTED	YES	01/01/1
INNOCENT IRIZARRY ISAAC	JOSEFINA	T	\$1.0000	APPOINTED	YES YES	01/01/12 01/01/13	NEBLETT	YOLANDA N	9POLL	\$1.0000	APPOINTED	YES	01/01/1
INNOCENT IRIZARRY ISAAC ISAAC	JOSEFINA NAOMI MOHAMMED N	9POLL 9POLL	\$1.0000	APPOINTED	~	,				+= 0000			01/01/1
INNOCENT IRIZARRY ISAAC ISAAC ISLAM ISLAM	NAOMI MOHAMMED N RUMA	9POLL 9POLL	\$1.0000 \$1.0000	APPOINTED	YES	01/01/12	NEISWENTER NELSON	RANDY ALEXXIS N	9POLL	\$1.0000 \$1.0000	APPOINTED APPOINTED	YES	
INNOCENT IRIZARRY ISAAC ISAAC ISLAM ISLAM ISLAM	NAOMI MOHAMMED N RUMA SK MD A	9POLL 9POLL 9POLL	\$1.0000 \$1.0000	APPOINTED APPOINTED	YES YES	01/01/13	NEISWENTER NELSON NEWTON	RANDY ALEXXIS N ERNEST	9POLL 9POLL 9POLL	\$1.0000 \$1.0000 \$1.0000	APPOINTED APPOINTED APPOINTED	YES YES YES	01/01/1
INNOCENT IRIZARRY ISAAC ISAAC ISLAM ISLAM ISLAM IZZO	NAOMI MOHAMMED N RUMA	9POLL 9POLL 9POLL 9POLL	\$1.0000	APPOINTED	YES		NELSON NEWTON NICHOLSON	ALEXXIS N ERNEST SHANDRA	9POLL 9POLL 9POLL	\$1.0000 \$1.0000 \$1.0000	APPOINTED APPOINTED APPOINTED	YES YES YES	01/01/13 01/01/13 01/01/13
INNOCENT IRIZARRY ISAAC ISAAC ISLAM ISLAM ISLAM IZZO JACKSON JAGANA	NAOMI MOHAMMED N RUMA SK MD A MICHELLE A TOMEKO C FATOUMAT	9POLL 9POLL 9POLL 9POLL 9POLL 9POLL	\$1.0000 \$1.0000 \$1.0000 \$1.0000 \$1.0000	APPOINTED APPOINTED APPOINTED APPOINTED APPOINTED	YES YES YES YES	01/01/13 01/01/12 01/01/12 01/01/12	NELSON NEWTON	ALEXXIS N ERNEST SHANDRA	9POLL 9POLL 9POLL 9POLL	\$1.0000 \$1.0000	APPOINTED APPOINTED	YES YES	01/01/12 01/01/13 01/01/12 01/01/12 01/01/13
IGUALAS INNOCENT IRIZARRY ISAAC ISAAC ISLAM ISLAM ISLAM IZZO JACKSON JAGANA JAGANA JAGANA JAMES	MOHAMMED N RUMA SK MD A MICHELLE A TOMEKO C	9POLL 9POLL 9POLL 9POLL 9POLL	\$1.0000 \$1.0000 \$1.0000 \$1.0000	APPOINTED APPOINTED APPOINTED APPOINTED	YES YES YES YES	01/01/13 01/01/12 01/01/12	NELSON NEWTON NICHOLSON NIETO	ALEXXIS N ERNEST SHANDRA MARIA D	9POLL 9POLL 9POLL 9POLL	\$1.0000 \$1.0000 \$1.0000 \$1.0000	APPOINTED APPOINTED APPOINTED APPOINTED	YES YES YES YES	01/01/3 01/01/3 01/01/3

# **READER'S GUIDE**

The City Record (CR) is published each business day and includes notices of proposed New York City procurement actions, contract awards, and other procurement-related information. Solicitation notices for most procurements valued at or above \$100,000 for information technology and for construction and construction related services, above \$50,000 for other services, and above \$25,000 for other goods are published for at least one day. Other types of procurements, such as sole source, require notice in The City Record for five consecutive days. Unless otherwise specified, the agencies and offices listed are open for business Monday through Friday from 9:00 A.M. to 5:00 P.M., except on legal holidays.

#### NOTICE TO ALL NEW YORK CITY CONTRACTORS

The New York State Constitution ensures that all laborers, workers or mechanics employed by a contractor or subcontractor doing public work are to be paid the same wage rate that prevails in the trade where the public work is being done. Additionally, New York State Labor Law §§ 220 and 230 provide that a contractor or subcontractor doing public work in construction or building service must pay its employees no less than the prevailing wage. Section 6-109 (the Living Wage Law) of the New York City Administrative Code also provides for a "living wage", as well as prevailing wage, to be paid to workers employed by City contractors in certain occupations. The Comptroller of the City of New York is mandated to enforce prevailing wage. Contact the NYC Comptroller's Office at www.comptroller.nyc.gov, and click on Prevailing Wage Schedules to view rates.

# CONSTRUCTION/CONSTRUCTION SERVICES OR CONSTRUCTION-RELATED SERVICES

The City of New York is committed to achieving excellence in the design and construction of its capital program, and building on the tradition of innovation in architecture and engineering that has contributed to the City's prestige as a global destination.

## VENDOR ENROLLMENT APPLICATION

New York City procures approximately \$17 billion worth of goods, services, construction and construction-related services every year. The NYC Procurement Policy Board Rules require that agencies primarily solicit from established mailing lists called bidder/proposer lists. Registration for these lists is free of charge. To register for these lists, prospective suppliers should fill out and submit the NYC-FMS Vendor Enrollment application, which can be found online at www.nyc.gov/selltonyc. To request a paper copy of the application, or if you are uncertain whether you have already submitted an application, call the Vendor Enrollment Center at (212) 857-1680.

# SELLING TO GOVERNMENT TRAINING WORKSHOP

New and experienced vendors are encouraged to register for a free training course on how to do business with New York City. "Selling to Government" workshops are conducted by the Department of Small Business Services at 110 William Street, New York, NY 10038. Sessions are convened on the second Tuesday of each month from 10:00 A.M. to 12:00 P.M. For more information, and to register, call (212) 618-8845 or visit www.nyc.gov/html/sbs/nycbiz and click on Summary of Services, followed by Selling to Government.

# PRE-QUALIFIED LISTS

New York City procurement policy permits agencies to develop and solicit from pre-qualified lists of vendors, under prescribed circumstances. When an agency decides to develop a pre-qualified list, criteria for pre-qualification must be clearly explained in the solicitation and notice of the opportunity to pre-qualify for that solicitation must be published in at least five issues of the CR. Information and qualification questionnaires for inclusion on such lists may be obtained directly from the Agency Chief Contracting Officer at each agency (see Vendor Information Manual). A completed qualification questionnaire may be submitted to an Agency Chief Contracting Officer at any time, unless otherwise indicated, and action (approval or denial) shall be taken by the agency within 90 days from the date of submission. Any denial or revocation of pre-qualified status can be appealed to the Office of Administrative Trials and Hearings (OATH). Section 3-10 of the Procurement Policy Board Rules describes the criteria for the general use of pre-qualified lists. For information regarding specific pre-qualified lists, please visit www.nyc.gov/selltonyc.

# NON-MAYORAL ENTITIES

The following agencies are not subject to Procurement Policy Board Rules and do not follow all of the above procedures: City University, Department of Education, Metropolitan Transportation Authority, Health & Hospitals Corporation, and the Housing Authority. Suppliers interested in applying for inclusion on bidders lists for Non-Mayoral entities should contact these entities directly at the addresses given in the Vendor Information Manual.

#### PUBLIC ACCESS CENTER

The Public Access Center is available to suppliers and the public as a central source for supplier-related information through on-line computer access. The Center is located at 253 Broadway, 9th floor, in lower Manhattan, and is open Monday through Friday from 9:30 A.M. to 5:00 P.M., except on legal holidays. For more information, contact the Mayor's Office of Contract Services at (212) 341-0933 or visit www.nyc.gov/mocs.

# ATTENTION: NEW YORK CITY MINORITY AND WOMEN-OWNED BUSINESS ENTERPRISES

Join the growing number of Minority and Women-Owned Business Enterprises (M/WBEs) that are competing for New York City's business. In order to become certified for the program, your company must substantiate that it: (1) is at least fifty-one percent (51%) owned, operated and controlled by a minority or woman and (2) is either located in New York City or has a significant tie to New York City's business community. To obtain a copy of the certification application and to learn more about this program, contact the Department of Small Business Services at (212) 513-6311 or visit www.nyc.gov/sbs and click on M/WBE Certification and Access.

#### PROMPT PAYMENT

It is the policy of the City of New York to pay its bills promptly. The Procurement Policy Board Rules generally require that the City pay its bills within 30 days after the receipt of a proper invoice. The City pays interest on all late invoices. However, there are certain types of payments that are not eligible for interest; these are listed in Section 4-06 of the Procurement Policy Board Rules. The Comptroller and OMB determine the interest rate on late payments twice a year: in January and in July.

#### PROCUREMENT POLICY BOARD RULES

The Rules may also be accessed on the City's website at www.nyc.gov/selltonyc  $\,$ 

#### COMMON ABBREVIATIONS USED IN THE CR

The CR contains many abbreviations. Listed below are simple explanations of some of the most common ones appearing in the CR:

ACCO	Agency Chief Contracting Officer
AMT	Amount of Contract
CSB	Competitive Sealed Bid including multi-step
CSP	Competitive Sealed Proposal including multi-ste
CR	The City Record newspaper
DP	Demonstration Project
DUE	Bid/Proposal due date; bid opening date
$\mathbf{EM}$	Emergency Procurement
FCRC	Franchise and Concession Review Committee
IFB	Invitation to Bid
IG	Intergovernmental Purchasing
LBE	Locally Based Business Enterprise
M/WBE	Minority/Women's Business Enterprise
NA	Negotiated Acquisition
OLB	Award to Other Than Lowest Responsive
	Bidder/Proposer
PIN	Procurement Identification Number
PPB	Procurement Policy Board
PQL	Pre-qualified Vendors List
RFEI	Request for Expressions of Interest
RFI	Request for Information
RFP	Request for Proposals
RFQ	Request for Qualifications
SS	Sole Source Procurement

# KEY TO METHODS OF SOURCE SELECTION

CSB

ST/FED Subject to State and/or Federal requirements

The Procurement Policy Board (PPB) of the City of New York has by rule defined the appropriate methods of source selection for City procurement and reasons justifying their use. The CR procurement notices of many agencies include an abbreviated reference to the source selection method utilized. The following is a list of those methods and the abbreviations used:

Competitive Sealed Bidding including multi-step

	Special Case Solicitations/Summary of
	Circumstances:
CSP	Competitive Sealed Proposal including multi-step
CP/1	Specifications not sufficiently definite
CP/2	Judgement required in best interest of City
CP/3	Testing required to evaluate
CB/PQ/4	
CP/PQ/4	CSB or CSP from Pre-qualified Vendor List/
	Advance qualification screening needed
DP	Demonstration Project
SS	Sole Source Procurement/only one source
RS	Procurement from a Required Source/ST/FED
NA	Negotiated Acquisition
	For ongoing construction project only:
NA/8	Compelling programmatic needs
NA/9	New contractor needed for changed/additional
	work
NA/10	Change in scope, essential to solicit one or limited

number of contractors

NA/11	Immediate successor contractor required due to
	termination/default
	For Legal services only:
NA/12	Specialized legal devices needed; CSP not
	advantageous
WA	Solicitation Based on Waiver/Summary of
	Circumstances (Client Services / CSB or CSP only)
WA1	Prevent loss of sudden outside funding
WA2	Existing contractor unavailable/immediate need
WA3	Unsuccessful efforts to contract/need continues
IG	Intergovernmental Purchasing (award only)
IG/F	Federal
IG/S	State
IG/O	Other
$\mathbf{EM}$	Emergency Procurement (award only):
	An unforeseen danger to:
EM/A	Life
EM/B	Safety
EM/C	Property
EM/D	A necessary service
AC	Accelerated Procurement/markets with significant
	short-term price fluctuations
SCE	Service Contract Extension/insufficient time;
	necessary service; fair price
	$Award\ to\ Other\ Than\ Lowest\ Responsible\ \&$
	Responsive Bidder or Proposer/Reason
	(award only)
OLB/a	anti-apartheid preference
OLB/b	local vendor preference
OLB/c	recycled preference

#### HOW TO READ CR PROCUREMENT NOTICES

 $OLB/d \quad other: (specify)$ 

Procurement notices in the CR are arranged by alphabetically listed Agencies, and within Agency, by Division if any. The notices for each Agency (or Division) are further divided into three subsections: Solicitations, Awards; and Lists & Miscellaneous notices. Each of these subsections separately lists notices pertaining to Goods, Services, or Construction.

Notices of Public Hearings on Contract Awards appear at the end of the Procurement Section.

At the end of each Agency (or Division) listing is a paragraph giving the specific address to contact to secure, examine and/or to submit bid or proposal documents, forms, plans, specifications, and other information, as well as where bids will be publicly opened and read. This address should be used for the purpose specified unless a different one is given in the individual notice. In that event, the directions in the individual notice should be followed.

The following is a SAMPLE notice and an explanation of the notice format used by the CR.

# SAMPLE NOTICE:

# POLICE

# DEPARTMENT OF YOUTH SERVICES

■ SOLICITATIONS

Services (Other Than Human Services)

BUS SERVICES FOR CITY YOUTH PROGRAM – Competitive Sealed Bids – PIN# 056020000293 – DUE 04-21-03 AT 11:00 A.M.

Use the following address unless otherwise specified in notice, to secure, examine or submit bid/proposal documents, vendor pre-qualification and other forms; specifications/blueprints; other information; and for opening and reading of bids at date and time specified above.

NYPD, Contract Administration Unit, 51 Chambers Street, Room 310, New

NYPD, Contract Administration Unit, 51 Chambers Street, Room 310, N York, NY 10007. Manuel Cruz (646) 610-5225.

101k, 141 10001. Manuel Cruz (040) 0	ro-5225.
ITEM	EXPLANATION
POLICE DEPARTMENT	Name of contracting agency
DEPARTMENT OF YOUTH SERVICES	Name of contracting division
■ SOLICITATIONS	Type of Procurement action
Services (Other Than Human Services)	Category of procurement
BUS SERVICES FOR CITY YOUTH PROGRAM	Short Title
CSB	Method of source selection
PIN # 056020000293	Procurement identification number
DUE 04-21-03 AT 11:00 am	Bid submission due 4-21-03 by 11:00 am; bid opening date/time is the same.
Use the following address unless otherwise specified in notice, to secure, examine or submit bid/proposal documents; etc.	Paragraph at the end of Agency Division listing providing Agency contact information
	NYPD, Contract Administration Unit 51 Chambers Street, Room 310 New York, NY 10007. Manuel Cruz (646) 610-5225.
•	Indicates New Ad
m27-30	Date that notice appears in The City

Record