

THE CITY RECORD

Official Journal of The City of New York



VOLUME CXXXVIII NUMBER 117

FRIDAY, JUNE 17, 2011

PRICE \$4.00

TABLE OF CONTENTS
PUBLIC HEARINGS & MEETINGS
City Council
City Planning Commission1400
Community Boards1400
Economic Development Corporation 1400
Employees' Retirement System
Landmarks Preservation Commission1400
Rent Guidelines Board
PROPERTY DISPOSITION
Citywide Administrative Services 1401

Municipal Supply Services
Sale by Auction
Police
PROCUREMENT
Administration for Children's Services .1402
Chief Medical Examiner
Agency Chief Contracting Officer1402
Citywide Administrative Services1402
Agency Chief Contracting Officer1402
Municipal Supply Services
Vendor Lists
Design and Construction1402

Employees' Retirement System1402
Environmental Protection1402
Health and Hospitals Corporation \dots .1402
Health and Mental Hygiene1402
Agency Chief Constructing Officer 1402
Homeless Services
Contracts and Procurement
Housing Authority
Purchasing1403
Purchasing

I	Contracts
	Juvenile Justice
	Office of the Mayor1403
	Central Insurance Program
	Parks and Recreation1403
	Contract Administration1403
	AGENCY PUBLIC HEARINGS
	Design and Construction
	Health and Mental Hygiene
	Homeless Services
	Sanitation1404
	SPECIAL MATERIALS
	Citywide Administrative Services1404
	Housing Preservation and Development 1404

THE CITY RECORD

MICHAEL R. BLOOMBERG, Mayor

EDNA WELLS HANDY, Commissioner, Department of Citywide Administrative Services, **ELI BLACHMAN,** Editor of The City Record.

Published Monday through Friday, except legal holidays by the Department of Citywide Administrative Services of the City of New York under Authority of Section 1066 of the New York City Charter.

Subscription–\$500 a year; daily, \$4.00 a copy (\$5.00 by mail) POSTMASTER: Send address changes to THE CITY RECORD, 1 Centre Street, Room 2208, New York, N.Y. 10007 - 1602

Editorial Office 1 Centre Street, Room 2208 New York N.Y. 10007-1602 Telephone (212) 669-8252

Subscription Changes/Information 1 Centre Street, Room 2208 New York N.Y. 10007-1602 Telephone (212) 669-8252

The City of New York Home Page provides Internet access via the world wide web to THE DAILY CITY RECORD http://www.nyc.gov/cityrecord

Periodicals Postage Paid at New York, N.Y.

PUBLIC HEARINGS AND MEETINGS

See Also: Procurement; Agency Rules

CITY COUNCIL

■ PUBLIC HEARINGS

NOTICE IS HEREBY GIVEN THAT the Council has scheduled the following public hearings on the matters indicated below:

The Subcommittee on Zoning and Franchises will hold a public hearing on the following matters in the Council Committee Room, 250 Broadway, 16th Floor, New York City, New York 10017, commencing at 9:30 A.M. on Tuesďáy, June 21, 2011:

LA ESQUINA

MANHATTAN CB - 2 20115455 TCM

Application pursuant to Section 20-226 of the Administrative Code of the City of New York, concerning the petition of 114 Kenmare Associates, LLC, d/b/a La Esquina, for a revocable consent to continue to maintain and operate an unenclosed sidewalk café located at 114 Kenmare Street.

BETEL

MANHATTAN CB - 2

20105551 TCM

Application pursuant to Section 20-226 of the Administrative Code of the City of New York, concerning the petition of BMT Operations, LLC, d/b/a Betel, for a revocable consent to modify, maintain and operate an unenclosed sidewalk café located at 49 Grove Street.

PERCY'S TAVERN

MANHATTAN CB - 3

20115563 TCM

Application pursuant to Section 20-226 of the Administrative Code of the City of New York, concerning the petition of Steelbar 180 Incorporated, d/b/a Percy's Tavern, for a revocable consent to establish, maintain and operate an unenclosed sidewalk café located at 210 Avenue A.

DA SILVANO

MANHATTAN CB - 2

20115581 TCM

Application pursuant to Section 20-226 of the Administrative Code of the City of New York, concerning the petition of Da Silvano Corp., for a revocable consent to continue to maintain and operate an unenclosed sidewalk café located at 260 Sixth Avenue.

SOLOW CENTER

QUEENS CB - 7

C 070210 ZMQ

Application submitted by Mark E. Solow pursuant to Sections 197-c and 201 of the New York City Charter for an amendment of the Zoning Map, Section No. 10a:

changing from an M1-1 district to an R6 District 1. property bounded by a line 100 feet northerly of Northern Boulevard, a line 100 feet easterly of Prince Street, Northern Boulevard, and Prince Street: and

establishing within the proposed R6 District a C2-2 District bounded by a line 100 feet northerly of Northern Boulevard, a line 100 feet easterly of Prince Street, Northern Boulevard, and Prince Street;

as shown on a diagram (for illustrative purposes only) dated January 3, 2011, and subject to the conditions of CEQR Declaration E-269.

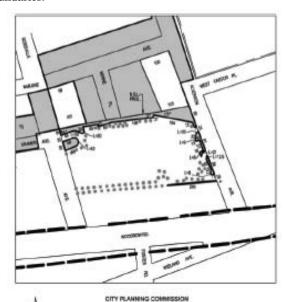
WOODROW PLAZA REZONING STATEN ISLAND CB - 3


C 080482 ZMR

Application submitted by Ottavio Savo and Leonello Savo & Woodrow Plaza, LLC pursuant to Sections 197-c and 201 of the New York City Charter for an amendment of the Zoning Map, Section No. 33a, by establishing within an existing R3X District a C2-2 District bounded by a line 100 feet southerly of the former southerly street line of Spar Avenue, a line 440 feet easterly of Rossville Avenue, Woodrow Road and Rossville Avenue, as shown in a diagram (for illustrative purposes only) dated February 28, 2011, and subject to the conditions of CEQR Declaration E-275.

WOODROW PLAZA TEXT AMENDMENT STATEN ISLAND CB - 3 N 080483 ZRR

Application submitted by Ottavio Savo and Leonello Savo & Woodrow Plaza, LLC, pursuant to Section 201 of the New York City Charter, for an amendment of the Zoning Resolution of the City of New York, concerning the Special South Richmond Development District (Article X, Chapter 7) Appendix A, relating to modification of designated open space boundaries.





164TH STREET REZONING

C 090347 ZMQ

Application submitted by J & H Management Corporation, pursuant to Sections 197-c and 201 of the New York City Charter for an amendment of the Zoning Map, Section No. $14\mathrm{c},$ establishing within an existing R3-2 District a C1-2 District bounded by a line 150 feet southerly of 69th Avenue, a line midway between 164th Street and 165th Street, a line 290 feet southerly of 69th Avenue, and 164th Street, as shown on a diagram (for illustrative purposes only) dated January 24, 2011.

LINDEN BOULEVARD REZONING **QUEENS CB - 13** C 100342 ZMQ

Application submitted by Jamaica Associates, Inc. pursuant to Sections 197-c and 201 of the New York City Charter for an amendment of the Zoning Map, Section No. 19a, by establishing within an existing R3-2 District a C1-3 District bounded by a line 100 feet northerly of Linden Boulevard, a line 80 feet easterly of 226th Street, Linden Boulevard, and 226th Street, as shown on a diagram (for illustrative purposes only) dated January 3, 2011, and modified by the City Planning Commission on May 25, 2011 and subject to the conditions of CEQR Declaration E-270.

SUNNYSIDE/WOODSIDE REZONING **QUEENS CB - 2** C 110207 ZMQ

Application submitted by the Department of City Planning pursuant to Sections 197-c and 201 of the New York City Charter for an amendment of the Zoning Map, Section Nos.

- eliminating from within an existing R5 District a C1-2 District bounded by:
 - a line 150 feet northerly of Queens Boulevard, 41st Street, Queens Boulevard, 40th Street, a line 150 southerly of Queens Boulevard, and a line midway between 39th Place and 39th Street:
 - a line 150 feet northerly of 47th Avenue, b. 40th Street, 47th Avenue, and a line midway between 39th Place and 39th Street:
 - a line 150 northwesterly of Greenpoint Avenue, 42nd Street, Greenpoint Avenue, 43rd Street, 47th Avenue, a line 150 feet southeasterly of Greenpoint Avenue, 48th Avenue, and 41st Street;
 - a line 150 feet northerly of 48th Avenue, d. 44th Street, 48th Avenue, and 43rd Street; and
 - 47th Avenue, 48th Street, a line 150 feet southerly of 47th Avenue, and 47th Street;
- 2. eliminating from within an existing R6 District a C1-2 District bounded by a line 150 feet northeasterly of 39th Avenue, a line midway between 61st Street and 62nd Street, a line 150 feet northerly of Roosevelt Avenue, 63rd Street, a line 150 northeasterly of 39th Avenue, 65th Street, a line 150 feet southerly of Roosevelt Avenue, a line 150 feet southeasterly of 61st Street, Woodside Avenue, 60th Street, Roosevelt Avenue, 59th Street, a line 150 feet northwesterly of Roosevelt Avenue, the northeasterly boundary line of the Long Island Railroad right-of-way (Main Line), and 61st Street:
- 3. eliminating from within an existing R7-1 District a C1-2 District bounded by:
 - a line 150 feet northerly of Queens Boulevard, 44th Street, Queens Boulevard, and 41st Street; and
 - b. a line 150 feet northerly of 47th Avenue, 44th Street, 47th Avenue, and 43rd Street;
- 4. eliminating from within an existing R5 District a

- C2-2 District bounded by Queens Boulevard, 41st Street, a line 150 feet southerly of Queens Boulevard, and 40th Street;
- 5. eliminating from within an existing R6 District a C2-2 District bounded by:
 - a. a line 150 feet northerly of 43rd Avenue, 52nd Street, a line 150 feet northwesterly of Roosevelt Avenue, Skillman Avenue, 55th Street, Roosevelt Avenue, 43rd Avenue, 51st Street, Roosevelt Avenue, 50th Street, 43rd Avenue, and a line midway between 50th Street and 49th Street:
 - b. Woodside Avenue, 58th Street, a line 150 feet northeasterly of Woodside Avenue, 59th Street, Roosevelt Avenue, and 57th Street; and
 - c. a line 100 feet northerly of Roosevelt
 Avenue, 69th Street, 38th Avenue, a line
 100 feet easterly of 69th Street, a line 100
 feet northerly of Roosevelt Avenue, 70th
 Street and its northerly centerline
 prolongation, a line 150 feet southerly of
 Roosevelt Avenue, 65th Place, and 65th
- 6. eliminating from within an existing R7-1 District a C2-2 District bounded by:
 - a. Queens Boulevard, 44th Street, a line 150 feet southerly of Queens Boulevard, and 41st Street; and
 - b. 43rd Avenue, 50th Street, a line 100 feet northwesterly of Roosevelt Avenue, and a line midway between 50th Street and 49th Street:
- 7. changing from an R7-1 District to an R4 District property bounded by Skillman Avenue -L. Mumford Way, 48th Street, a line 190 feet southerly of 43rd Avenue, a line midway between 48th Street and 47th Street, a line 200 feet northerly of Queens Boulevard, and a line 72 feet westerly of 47th Street;
- 8. changing from a C4-2 District to an R4 District property bounded by a line 200 feet northerly of Queens Boulevard, a line midway between 47th Street and 48th Street, a line 96 feet northerly of Queens Boulevard, 47th Street, a line 45 feet northerly of Queens Boulevard, and a line 72 feet westerly of 47th Street:
- 9. changing from an M1-1 District to an R4 District property bounded by a line 100 feet northerly of 39th Avenue Middleburg Avenue, 48th Street, 39th Avenue Middleburg Avenue, and a line 200 feet westerly of 48th Street;
- 10. changing from an R4 District to an R4-1 District property bounded by the northerly boundary line of the Long Island Rail Road Railroad right-of-way (Main Line), a line 125 feet westerly of 54th Street, a line 100 feet northerly of 39th Avenue, 55th Street and its northerly centerline prolongation, the northeasterly boundary line of the Long Island Rail Road Railroad right-of-way (Main Line), 57th Street, a line 100 feet southerly of 39th Avenue, a line midway between 57th Street and 58th Street, a line 500 feet southerly of 39th Avenue, a line midway between 54th Street and 55th Street, and Woodside Avenue:
- 11. changing from an R6 District to an R4-1 District property bounded by:
 - a. 37th Avenue, 64th Street, a line 100 feet northerly of 39th Avenue, and a line midway between 62nd Street and 61st Street; and
 - b. a line perpendicular to the easterly street line of 63rd Street distant 100 feet southerly (as measured along the street line) from the point of intersection of the southerly street line of Roosevelt Avenue and the easterly street line of 63rd Street, a line midway between 63rd Street and 64th Street, a line 100 feet southerly of Roosevelt Avenue, a line 530 feet northerly of Woodside Avenue, 65th Place, a line 240 feet southerly of Roosevelt Avenue, 67th Street, a line 390 feet northerly of Woodside Avenue, a line midway between 65th Place and Burrough Place, a line 110 feet northerly of Woodside Avenue, 64th Street, Trimble Road, and 63rd Street:
- 12. changing from an R4 District to an R5B District property bounded by:
 - a line 380 feet southerly of 39th Avenuea. Middleburg Avenue, a line midway between 49th Street - Heiser Street and 50th Street, a line 100 feet southerly of 39th Avenue-Middleburg Avenue, 50th Street, a line 150 feet southerly of 39th Avenue- Middleburg Avenue, a line midway between 50th Street and 51st Street, a line 100 feet southerly of 39th Avenue - Middleburg Avenue, 51st Street, a line 250 feet northerly of Skillman Avenue, a line midway between 51st Street and 52nd Street, a line 320 feet northerly of Skillman Avenue, 52nd Street, a line 100 feet northerly of Skillman Avenue, and 49th Street; and
 - b. Barnett Avenue, a line 100 feet easterly of 52nd Street, a line 100 feet northerly of 39th Avenue, Woodside Avenue, a line midway between 54th Street and 55th Street, a line 500 feet southerly of 39th Avenue, a line midway between 57th Street and 58th Street, a line 100 feet southerly of 39th Avenue, the

- northeasterly boundary line of the Long Island Rail Road Railroad right-of-way (Main Line), a line 150 feet northerly of Roosevelt Avenue, a line 150 feet northerly of Woodside Avenue, 58th Street, Woodside Avenue, 57th Street, Roosevelt Avenue, Skillman Avenue, 54th Street, 39th Drive, 52nd Street, 39th Avenue, and 52nd Street;
- 13. changing from an R5 District to an R5B District property bounded by:
 - a. Skillman Avenue, 40th Street, a line 200 feet northerly of 43rd Avenue, 39th Place, a line 125 feet southerly of 43rd Avenue, and a line midway between 39th Place and 39th Street;
 - b. a line 100 feet southerly of Queens Boulevard, 50th Street, 47th Avenue, and 49th Street; and
 - c. a line 100 feet southerly of 37th Avenue, 61st Street, a line 100 feet northerly of Roosevelt Avenue, the northeasterly boundary line of the Long Island Rail Road Railroad right-of-way (Main Line), 58th Street, 38th Avenue, and a line midway between 57th Street and 58th Street:
- 14. changing from an R6 District to an R5B District property bounded by a line 150 feet northerly of Woodside Avenue, a line 150 feet northerly of Roosevelt Avenue, the northeasterly boundary line of the Long Island Rail Road Railroad right-of-way (Main Line), a line 100 feet northerly of Roosevelt Avenue, a line perpendicular to the easterly street line of 60th Street distant 150 feet northerly (as measured along the street line) from the point of intersection of the easterly street line of 60th Street and the northerly street line of Roosevelt Avenue, 60th Street, a line perpendicular to the westerly street line of 60th Street distant 100 feet northerly (as measured along the street line) from the point of intersection of the westerly street line of 60th Street and the northerly street line of Roosevelt Avenue, a line midway between 59th Street and 60th Street, a line 100 feet northerly of Roosevelt Avenue, 59th Street, a line 100 feet northerly of Woodside Avenue, and 58th Street;
- 15. changing from an R7-1 District to an R5B District property bounded by Skillman Avenue-Lewis Mumford Way, a line 72 feet westerly of 47th Street, a line 100 feet southerly of Skillman Avenue Lewis Mumford Way, and 43rd Street;
- 16. changing from an R4 District to an R5D District property bounded by:
 - a. a line 175 feet northerly of Skillman Avenue, a line midway between 48th Street-Gosman Avenue and 49th Street -Heiser Street, Skillman Avenue, and 48th Street-Gosman Avenue; and
 - b. a line 100 feet northerly of Skillman Avenue, 52nd Street, Skillman Avenue, and a line midway between 50th Street and 51th Street;
- 17. changing from an R5 District to an R5D District property bounded by:
 - a. a line 100 feet southerly of Queens
 Boulevard, a line midway between 41st
 Street and 40th Street, 47th Avenue, 41st
 Street, a line 200 feet southerly of 47th
 Avenue, 40th Street, 47th Avenue, and a
 line midway between 39th Place and 39th
 Street; and
 - b. a line 100 feet southeasterly of Greenpoint Avenue, 44th Street, 48th Avenue, and 43rd Street;
- 18. changing from an R6 District to an R5D District property bounded by:
 - a. Skillman Avenue, the southerly centerline prolongation of 54th Street, a line 100 feet northwesterly of Roosevelt Avenue, 52nd Street, a line 65 feet northerly of 43rd Avenue, a line 100 feet westerly of 52nd Street, a line 100 feet southerly of Skillman Avenue, and a line 100 feet easterly of 51st Street;
 - b. 37th Avenue, a line midway between 61st Street and 62nd Street, a line 100 feet northerly of 39th Avenue, 64th Street, 37th Avenue, the northeasterly boundary line of the New York Conn. Rail Road Railroad right-of-way, a line 100 feet northerly of Roosevelt Avenue, 65th Street, a line 100 feet northerly of 39th Avenue, a line midway between 64th Street and 65th Street, 39th Avenue, 64th Street, a line 100 feet northerly of Roosevelt Avenue, and 61st Street; and
 - c. a line 100 feet southerly of Roosevelt
 Avenue, the northeasterly boundary line
 of the New York Conn. Rail Road Railroad
 right-of-way, Woodside Avenue, 64th
 Street, a line 110 feet northerly of
 Woodside Avenue, a line midway between
 65th Place and Burrough Place, a line 390
 feet northerly of Woodside Avenue, 67th
 Street, a line 240 feet southerly of
 Roosevelt Avenue, 65th Place, and a line
 530 feet northerly of Woodside Avenue;
- 19. changing from an R7-1 District to an R5D District property bounded by:
 - a. Skillman Avenue, a line midway between 49th Street and 50th Street, 43rd Avenue, and 48th Street; and

- b. a line 100 feet northerly of Skillman Avenue, 54th Street, Skillman Avenue, and 52nd Street;
- 20. changing from an R5 District to an R6A District property bounded by:
 - a. a line 100 feet southerly of Queens
 Boulevard, 41st Street, 47th Avenue, and
 a line midway between 41st Street and
 40th Street; and
 - b. 47th Avenue, 48th Street, a line 100 feet southerly of Queens Boulevard, 49th Street, a line 300 feet southerly of 47th Avenue, 48th Street, a line 100 feet southerly of 47th Avenue, 44th Street, a line 100 feet southeasterly of Greenpoint Avenue, 43rd Street, 48th Avenue, 40th Street, a line 200 feet southerly of 47th Avenue, and 41st Street;
- 21. changing from an R7-1 District to an R6A District property bounded by a line 100 feet southerly of Queens Boulevard, 44th Street, 47th Avenue, and 41st Street;
- 22. changing from a C4-2 District to an R6A District property bounded by a line 100 feet southerly of Queens Boulevard, Greenpoint Avenue, 48th Street, 47th Avenue, and 44th Street;
- 23. changing from an M1-1 District to an R6A District property bounded by Barnett Avenue, a line 200 feet westerly of 48th Street, and 39th Avenue Middleburg Avenue;
- 24. changing from an R4 District to an R7A District property bounded by a line 175 feet northerly of Skillman Avenue, 49th Street Heiser Street, a line 100 feet northerly of Skillman Avenue, a line midway between 50th Street and 51st Street, Skillman Avenue, and a line midway between 48th Street Gosman Avenue and 49th Street Heiser Street:
- 25. changing from an R5 District to an R7A District property bounded by Skillman Avenue, 41st Street, a line 100 feet northerly of Queens Boulevard, a line midway between 39th Place and 39th Street, a line 125 feet southerly of 43rd Avenue, 39th Place, a line 200 feet northerly of 43rd Avenue, and 40th Street;
- 26. changing from an R6 District to an R7A District property bounded by Skillman Avenue, a line 100 feet easterly of 51st Street, a line 100 feet southerly of Skillman Avenue, a line 100 feet westerly of 52nd Street, 43rd Avenue, a line midway between 49th Street and 50th Street, a line 100 feet southerly of Skillman Avenue, and 51st Street;
- 27. changing from an R7-1 District to an R7A District property bounded by:
 - a. Skillman Avenue, 43rd Street, a line 100 feet southerly of Skillman Avenue-Lewis Mumford Way, a line 72 feet westerly of 47th Street, a line 200 feet northerly of Queens Boulevard, 44th Street, a line 100 feet northerly of Queens Boulevard, and 41st Street;
 - b. 43rd Avenue, 50th Street, a line 100 feet northwesterly of Roosevelt Avenue, a line 100 feet northerly of Queens Boulevard, 48th Street, a line 200 feet northerly of Queens Boulevard, a line midway between 47th Street and 48th Street, a line 190 feet southerly of 43rd Avenue, and 48th Street; and
 - c. Skillman Avenue, 51st Street, a line 100 feet southerly of Skillman Avenue, and a line midway between 49th Street and 50th Street:
- 28. changing from a C4-2 District to an R7A District property bounded by:
 - a. a line 200 feet northerly of Queens
 Boulevard, a line 72 feet westerly of 47th
 Street, a line 100 feet northerly of Queens
 Boulevard, and 44th Street; and
 - b. a line 200 feet northerly of Queens Boulevard, 48th Street, a line 100 feet northerly of Queens Boulevard, and a line midway between 47th Street and 48th Street:
- 29. changing from an R5 District to an R7X District property bounded by a line 100 feet northerly of Queens Boulevard, 41st Street, a line 100 feet southerly of Queens Boulevard, and a line midway between 39th Place and 39th Street;
- 30. changing from an R7-1 District to an R7X District property bounded by a line 100 feet northerly of Queens Boulevard, 44th Street, a line 100 feet southerly of Queens Boulevard, and 41st Street;
- 31. changing from a C4-2 District to a C4-5X District property bounded by a line 100 feet northerly of Queens Boulevard, a line 72 feet westerly of 47th Street, a line 45 feet northerly of Queens Boulevard, 47th Street, a line 96 feet northerly of Queens Boulevard, a line midway between 47th Street and 48th Street, a line 100 feet northerly of Queens Boulevard, 48th Street, Greenpoint Avenue, a line 100 feet southerly of Queens Boulevard, and 44th Street;
- 32. changing from a C8-1 District to a C4-5X District property bounded by Queens Boulevard, 50th Street, a line 100 feet southerly of Queens Boulevard, and 48th Street;
- 33. establishing within an existing R4 District a C1-3
 District bounded by 39th Avenue -Middleburg
 Avenue, 51st Street, a line 100 feet southerly of

39th Avenue - Middleburg Avenue, and a line midway between 51st Street and 50th Street;

- 34. establishing within a proposed R5D District a C1-3 District bounded by:
 - a line 100 feet northerly of 47th Avenue, 40th Street, 47th Avenue, and a line midway between 39th Place and 39th Street:
 - b. a line 100 feet northerly of 48th Avenue, a line midway between 43rd Street and 44th Street, 48th Avenue, and 43rd Street;
 - a line 100 feet northerly of Skillman c. Avenue, a line midway between 51st Street and 52nd Street, Skillman Avenue, and a line midway between $50 \mathrm{th}$ Street and 51st Street;
 - a line 100 feet northerly of 39th Avenue, a d. line midway between 61st Street and 62nd Street, 39th Avenue, and 61st Street;
 - a line 100 feet northerly of 39th Avenue, 64th Street, 39th Avenue, and 63rd Street;
 - f. a line 100 feet northerly of Woodside Avenue, 68th Street, Woodside Avenue, 67th Street; and
 - a line 100 feet northerly of Woodside Avenue, 70th Street, Woodside Avenue, g. and 69th Street:

41.

- 35. establishing within an existing R6 District a C1-3District bounded by the northeasterly boundary line of the Long Island Rail Road Railroad right-of-way (Main Line), Woodside Avenue, and the southerly centerline prolongation of 62nd Street;
- establishing within a proposed R6A District a C1-3 36. District bounded by:
 - a line 100 feet northerly of 47th Avenue, 43rd Street, 47th Avenue, and 42nd
 - a line 170 feet northerly of 47th Avenue, a line midway between 47th Street and b. 48th Street, a line 100 feet northerly of 47th Avenue, 48th Street, a line 100 feet southerly of 47th Avenue, 47th Street, 47th Avenue, 46th Street, a line 100 feet northerly of 47th Street, and a line midway between 46th Street and 47th Street;
- 37. establishing within a proposed R7A District a C1-3District bounded by:
 - a line 100 feet northerly of 43rd Avenue, a line midway between 44th Street and a. 45th Street, a line 100 feet southerly of 43rd Avenue, 44th Street, a line 50 feet southerly of 43rd Avenue, 43rd Street, a line 150 feet southerly of 43rd Avenue, 42nd Street, a line 100 feet southerly of 43rd Avenue, 41st Street, 43rd Avenue, and 44th Street;
 - b. 43rd Avenue, 46th Street, a line 100 feet southerly of 43rd Avenue, and 45th Street;
 - a line 100 feet northerly of Skillman c. Avenue, 49th Street, Skillman Avenue, and a line midway between 48th Street -Gosman Avenue and 49th Street - Heiser Street; and
 - a line 100 feet northerly of Skillman d. Avenue, a line midway between 51st Street and 50th Street, Skillman Avenue, and 50th Street;
- establishing within a proposed R5B District a C1-4 District bounded by a line 125 feet northerly of Woodside Avenue, 59th Street, a line 100 feet 38. northerly of Woodside Avenue, and a line midway between 59th Street and 58th Street;
- establishing within a proposed R5D District a C1-4 39. District bounded by:
 - a line 75 feet northerly of 43rd Avenue, 49th Street, a line 100 feet northerly of 43rd Avenue, a line midway between 50th Street and 49th Street, 43rd Avenue, and a line midway between 49th Street and 48th Street;
 - b. 39th Avenue, a line midway between 61st Street and 62nd Street, 280 feet southerly of 39th Avenue, 62nd Street, a line 100 feet northerly of Roosevelt Avenue, and 61st Street:
 - 39th Avenue, 64th Street, a line 100 feet c. northerly of Roosevelt Avenue, and a line midway between 63rd Street and 62nd Street: and
 - 38th Avenue, a line 100 feet easterly of d. 69th Street, a line 100 feet northerly of Roosevelt Avenue, and 69th Street;
- 40. establishing within an existing R6 District a C1-4 District bounded by:
 - 43rd Avenue, 51st Street, Roosevelt Avenue, and 50th Street;
 - b. a line 65 feet northerly of 43rd Avenue, 52nd Street, a line 100 feet northwesterly of Greenpoint Avenue, the southerly centerline prolongation of 54th Street, Skillman Avenue, 55th Street, Roosevelt Avenue, 43rd Avenue, and a line 100 feet westerly of 52nd Street; and

- Woodside Avenue, 58th Street, a line 100 feet northerly of Woodside Avenue, 59th Street, a line 100 feet northerly of Roosevelt Avenue, a line midway between 59th Street and 60th Street, a line perpendicular to the westerly street line of 60th Street distant 100 feet northerly (as measured along the street line) from the point of intersection of the northerly street line of Roosevelt Avenue and the westerly street line of 60th Street, 60th Street, a line perpendicular to the easterly street line of 60th Street distant 150 feet distant northerly (as measured along the street line) from the point of intersection of the northerly street line of Roosevelt Avenue and the easterly street line of 60th Street, a line 100 feet northerly of Roosevelt Avenue, 64th Street, 39th Avenue, a line midway between 64th Street and 65th Street, a line 100 feet northerly of 39th Avenue, 65th Street, a line 100 feet northerly of Roosevelt Avenue, 70th Street and its northerly prolongation, a line 100 feet southerly of Roosevelt Avenue, a line midway between 64th Street and 63rd Street, a line perpendicular to the easterly street line of 63rd Street distant 100 feet southerly (as measured along the street line) from the point of intersection of the southerly street line of Roosevelt Avenue and the easterly street line of 63rd Street, 63rd Street, a line 100 feet southerly of Roosevelt Avenue, a line 150 feet westerly of 61st Street, Woodside Avenue, Roosevelt Avenue, and 57th Street;
- establishing within a proposed R6A District a C1-4 District bounded by a line 145 feet northerly of 48th Avenue, 41st Street, a line perpendicular to the easterly street line of 41st Street distant 125 feet northerly (as measured along the street line) from the point of intersection of the easterly street line of 41st Street and the northwesterly street line of Greenpoint Avenue, a line midway between 41st Street and 42nd Street, a line perpendicular to the westerly street line of 42nd Street distant 105 feet northerly (as measured along the street line) from the point of intersection of the westerly street line of 42nd Street and the northwesterly street line of Greenpoint Avenue, 42nd Street, Greenpoint Avenue, 43rd Street, a line 100 feet northerly of 47th Avenue, a line 100 feet northwesterly of Greenpoint Avenue, a line midway between 44th Street and 45th Street, a line 100 feet southerly of Queens Boulevard, 45th Street, a line 100 feet northwesterly of Greenpoint Avenue, a line midway between 45th Street and 46th Street, a line 100 feet southerly of Queens Boulevard, Greenpoint Avenue, 48th Street, a line 150 feet southeasterly of Greenpoint Avenue, a line midway between 47th Street and 48th Street, a line perpendicular to the easterly street line of 47th Street distant 190 feet southerly (as measured along the street line) from the point of intersection of the easterly street line of 47th Street and the southeasterly street line of Greenpoint Avenue, 47th Street, a line perpendicular to the easterly street line of 46th Street distant 75 feet southerly (as measured along the street line) from the point of intersection of the easterly street line of 46th Street and the southeasterly street line of Greenpoint Avenue 46th Street, 47th Avenue, 45th Street, a line 100 feet southerly of 47th Avenue, 44th Street, a line 100 feet southerly of 47th Avenue, 44th Street, a line 100 feet southeasterly from Greenpoint Avenue, 43rd Street, a line perpendicular to the westerly street line of 43rd Street distant 150 feet southerly for meaning the street line) from the resist. (as measured along the street line) from the point of intersection of the westerly street line of 43rd Street and the southeasterly street line of Greenpoint Avenue, a line midway between 43rd Street and 42nd Street, a line perpendicular to the easterly street line of 42nd Street distant 75 feet southerly (as measured along the street line) from the point of intersection of the easterly street line of 42nd Street and the southeasterly street line of Greenpoint Avenue, 42nd Street, 48th Avenue, and a line midway between 41st Street and 40th Street;
- establishing within a proposed R7A District a C1-4 District bounded by: 42.
 - a line 100 feet northerly of 43rd Avenue, 50th Street, a line 100 feet northwesterly of Roosevelt Avenue, a line midway between 50th Street and 49th Street, a line 75 feet southerly of 43rd Avenue, 19th Street, 43rd Avenue, and a li midway between 49th Street and 50th Street: and
 - a line 65 feet northerly of 43rd Avenue, a line 100 feet westerly of 52nd Street, 43rd b. Avenue, and 51st Street; and
- establishing within a proposed R7X District a C1-4 District bounded by a line 100 feet northerly of Queens Boulevard, 44th Street, a line 100 feet southerly of Queens Boulevard, and a line midway 43. between 39th Place and 39th Street;

as shown on a diagram (for illustrative purposes only) dated February 28, 2011 and subject to the conditions of CEQR Declaration E-272.

SUNNYSIDE/WOODSIDE REZONING

QUEENS CB - 2 N 110208 ZRQ
Application submitted by the Department of City Planning pursuant to Section 201 of the New York City Charter, for an amendment of the Zoning Resolution of the City of New York, concerning Appendix F (Inclusionary Housing Designated Areas), relating to the extension of the Inclusionary Housing Program to proposed R7X and C4-5X districts.

Matter in <u>underline</u> is new, to be added; Matter in strikeout is to be deleted; Matter with ## is defined in Section 12-10;

* * indicates where unchanged text appears in the Zoning

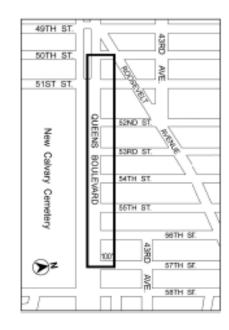
APPENDIX F **Inclusionary Housing Designated Areas**

Queens

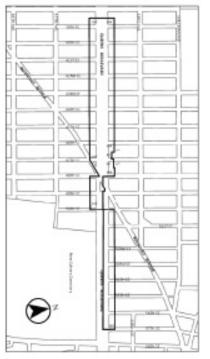
Queens Community District 2

In the R7X Districts within the areas shown on the following

Map 1 – (Existing map 1 to be deleted)



 $\underline{\text{Map 1}}$ - (NEW Map 1, Showing the Extension of the Existing Inclusionary Housing District)



Portion of Community District 2, Queens

SUNNYSIDE/WOODSIDE REZONING

QUEENS CB - 2 N 110209 ZRQ

Application submitted by the Department of City Planning pursuant to Section 201 of the New York City Charter, for an amendment of the Zoning Resolution of the City of New York, concerning Article 1, Chapter 4 (Sidewalk Café Regulations), relating to the types of sidewalk cafés permitted along portions of Skillman Avenue and Queens Boulevard located in Community District 2, Queens.

Matter in <u>underline</u> is new, to be added; Matter in strikeout is old, to be deleted; Matter within # # is defined in Section 12-10; * indicates where unchanged text appears in the Zoning Resolution (1/10/80)

Article 1 - General Provisions

Chapter 4

Sidewalk Cafe Regulations

14-41

Locations Where Certain Sidewalk Cafes Are Not **Permitted**

No #enclosed# or #unenclosed sidewalk cafes# shall be permitted on any of the following #streets#, portions of #streets# and areas, except that #small sidewalk cafes# may be permitted pursuant to the provisions of Section 14-43 (Locations Where Only Small Sidewalk Cafes Are Permitted).

Queens:

82nd Street - from 34th Avenue to 41st Avenue Austin Street - from Yellowstone Boulevard to Ascan Avenue Junction Boulevard - from Northern Boulevard to 41st

Roosevelt Avenue - from Union Street to Prince Street. Skillman Avenue- from 43rd Street to 56th Street

Locations Where Enclosed Sidewalk Cafes Are Not Permitted

Permitted

Locations Where Only Small Sidewalk Cafes Are

#Small sidewalk cafes# may be located wherever #sidewalk cafes# are permitted, pursuant to Section 14-011 (Sidewalk cafe locations). In addition, only #small sidewalk cafes# shall be allowed on the following #streets#, subject to the underlying zoning.

Queens:

Queens Boulevard-from a line 100 feet west of 39th Place to 48th Street

Skillman Avenue- from 45th Street to a line 100 feet east of 46th Street, south side only

Skillman Avenue- from 48th Street to 52nd Street

#Small sidewalk cafes# are not allowed on 14th Street #Small sidewalk cafes# are not allowed on 86th Street within the #Special Madison Avenue District.

The Subcommittee on Landmarks, Public Siting and Maritime Uses will hold a public hearing in the Council Committee Room, 250 Broadway, 16th Floor, New York City, New York 10007, commencing at 11:00 A.M. on Tuesday, June 21, 2011.

The Subcommittee on Planning, Dispositions and Concessions will hold a public hearing in the Council Committee Room, 250 Broadway, 16th Floor, New York City, New York 10007, commencing at 1:00 P.M. on Tuesday, June 21, 2011.

CITY PLANNING COMMISSION

■ PUBLIC HEARINGS

NOTICE IS HEREBY GIVEN THAT RESOLUTIONS Have been adopted by the City Planning Commission Scheduling public hearings on the following matters to be held at Spector Hall, 22 Reade Street New York, New York, on Wednesday, June 22, 2011 at 10:00 A.M.

BOROUGH OF MANHATTAN No. 1 WILLIS AVENUE BRIDGE

CD 11
C 100385 MMM
IN THE MATTER OF an application, submitted by the
Department of Transportation and the Department of Small
Business Services, pursuant to Sections 1302, 197-c and 199
of the New York City Charter, and Section 5-430 et seq., of the New York City Administrative Code for an amendment to the City Map involving:

- The modification of the lines and grades of the Willis Avenue Bridge, Harlem River Drive, and Marginal Street, Wharf or Place*;
- The elimination of an elevated public highway; and The delineation of bridge approach ramps,

Borough of Manhattan, in accordance with Map No. 30216 dated January 24, 2011 and signed by the Borough President

*This change to Marginal Street, Wharf or Place, where such Marginal Street, Wharf or Place is shown on any existing plans for the waterfront or portion thereof, shall be incorporated into the City Map.

YVETTE V. GRUEL, Calendar Officer City Planning Commission
22 Reade Street, Room 2E, New York, New York 10007
Telephone (212) 720-3370 j9-22

COMMUNITY BOARDS

■ PUBLIC HEARINGS

PUBLIC NOTICE IS HEREBY GIVEN THAT the following matters have been scheduled for public hearing by Community Boards:

BOROUGH OF QUEENS

COMMUNITY BOARD NO. 08 - Monday, June 20, 2011, 7:30 P.M., Community Board 8 Office, 197-15 Hillside Avenue,

Public Hearing:

Fiscal Year 2013 Capital and Expense, New Budget Requests.

PUBLIC NOTICE IS HEREBY GIVEN THAT the following matters have been scheduled for public hearing by Community Boards:

BOROUGH OF THE BRONX

COMMUNITY BOARD NO. 12 - Thursday, June 23, 2011 at 6:00 P.M., Community Board 12 Offices, 4101 White Plains Road, Bronx, NY

#110384ZMX Williamsbridge/Baychester Rezoning

A Public Hearing regarding the zoning map amendment to change approximately 181 blocks in the Williamsbridge and ter neighborhoods, the rezoning area is generally bounded by the Bronx River to the west, Grenada Place, Needham Avenue, Marrola Pl. and the New England Thruway to the east, east 233rd Street to the north and East Gun Hill Rd. and Lurting, Givan and Hammersley Avenues to the south.

☞ j17-23

ECONOMIC DEVELOPMENT **CORPORATION**

NOTICE

CORRECTED NOTICE OF PUBLIC HEARING.

Notice of a Real Property Acquisitions And Dispositions Public Hearing to be held on Wednesday, June 29, 2011, at 22 Reade Street, 2nd Floor Conference Room, Borough of Manhattan, commencing at 10:00 AM.

Pursuant to Urban Development Corporation Act ("UDC Act") §14(2), notice is hereby given that the City of New York ("City") owns the fee estate of certain real property located at 640 West 130th Street, New York, New York (Block 1997, Lot 6 on the Tax Map for the Borough of Manhattan) (the "Site").

Pursuant to the UDC Act §14(2), the New York State Urban Development Corporation d/b/a Empire State Development Corporation ("ESDC"), a public benefit corporation and political subdivision of the State of New York has (i) requested that the City convey ownership of the Site to ESDC, and (ii) certified that the conveyance is necessary or convenient for ESDC's purposes, in connection with ESDC's

implementation of the Columbia University Educational Mixed-Use Development Land Use Improvement and Civic Project Modified General Project Plan dated December 18, 2008 (the "Project")

The City will convey the Site to ESDC pursuant to a bargain and sale deed for **Ten Dollars (\$10.00)**. In furtherance of ESDC's implementation of the Project, ESDC will convey the Site to The Trustees of Columbia University in the City of New York, for such uses that are permitted and consistent with the goals and objectives of the Project.

PLEASE TAKE NOTICE that a public hearing will be held on Wednesday, June 29, 2011 at 22 Reade Street, 2nd Floor Conference Room, Manhattan at 10:00 a.m., or as soon thereafter as the matter may be reached on the calendar, at which time and place those wishing to be heard will be given an opportunity to be heard concerning the proposed transfers pursuant to UDC Act §14(2).

Individuals requesting sign language interpreters should contact the Mayor's Office of Contract Services, Public Hearings Unit, 253 Broadway, Room 915, New York, New York 10007, (212) 788-7490, no later than seven (7) business days prior to the public hearing. TDD users should call Verizon relay services.

☞ j17

EMPLOYEES' RETIREMENT SYSTEM

■ INVESTMENT MEETING

Please be advised that the next Investment Meeting of the Board of Trustees of the New York City Employees' Retirement System has been scheduled for Tuesday, June 21, 2011 at 9:30 A.M. to be held at the New York City Employees' Retirement System, 335 Adams Street, 22nd Floor, Boardroom, Brooklýn, NY 11201-3751.

LANDMARKS PRESERVATION COMMISSION

■ PUBLIC HEARINGS

TUESDAY, June 28, 2011

NOTICE IS HEREBY GIVEN THAT PURSUANT to the provisions of 3020 of the New York City Charter and Chapter 3 of Title 24 of the Administrative Code of the City of New York (Sections 25-303 and 25-313) that on **Tuesday, June** 28, 2011 at 9:00 A.M., at the Landmarks Preservation Commission will conduct a *public hearing* in the Public Meeting Room of the Landmarks Preservation Commission, located at The Municipal Building, 1 Centre Street, 9th Floor North, City of New York with respect to the following proposed Landmark and Landmark Site. Any person requiring reasonable accommodation in order to participate in the hearing should call or write the Landmarks
Preservation Commission, [Municipal Building, 1 Centre
Street, 9th Floor North, New York, NY 10007, (212) 669-7700] no later than five (5) business days before the hearing. There will also be a public meeting on that day.

ITEMS TO BE HEARD

Item No. 1

LP-2477

150 CAROLL STREET HOUSE, 150 Caroll Street, Bronx.

Landmark Site: Borough of the Bronx Tax Map Block 5642,

Item No. 2 LP-2487

PUBLIC SCHOOL 17, 190 Fordham Street, Bronx.

Landmark Site: Borough of the Bronx, Tax Map Block 5643,

Lots 1001-1018

Item No. 3

LP-2479
CAPTAIN JOHN H. STAFFORD HOUSE, 95 Pell Place, Bronx.
Landmark Site: Borough of the Bronx Tax Map Block 5626, Lot 221

Item No. 4

SAMUEL H. AND MARY T. BOOTH HOUSE, 30 Centre Street, Bronx Landmark Site: Borough of the Bronx Tax Map Block 5626,

Lot 414

Item No. 5

LP-2476 ST. CASIMIR ROMAN CATHOLIC CHURCH (LATER THE PAUL ROBESON THEATRE), 40 Greene Avenue (aka 40-44 Greene Avenue), Brooklyn.

Landmark Site: Borough of Brooklyn Tax Map Block 1957,

Item No. 6

32 DOMINICK STREET HOUSE, Manhattan.

Landmark Site: Borough of Manhattan Tax Map Block 578,

Item No. 7 LP-2481

34 DOMINICK STREET HOUSE, Manhattan.

Landmark Site: Borough of Manhattan Tax Map Block 578, Lot 63

Item No. 8 LP-2482

36 DOMINICK STREET HOUSE, Manhattan. Landmark Site: Borough of Manhattan Tax Map Block 578, Lot 62

Item No. 9

38 <u>DOMINICK STREET HOUSE</u>, Manhattan. *Landmark Site*: Borough of Manhattan Tax Map Block 578,

Item No. 10

LP-2485 <u>THE JAMES R. WHITING HOUSE,</u> 22 East Broadway,

Landmark Site: Borough of Manhattan tax Map Block 281,

Item No. 11 LP-2486

310 SPRING STREET HOUSE, 310 Spring Street,

Landmark Site: Borough of Manhattan Tax Map Block 594, Lot 34

Item No. 12 LP-2413 339 GRAND STREET HOUSE, 339 Grand Street (aka 57

Ludlow Street), Manhattan.

Landmark Site: Borough of Manhattan Tax Map Block 309,

Item No. 13

LP-2473 $\underline{\mathsf{DANIEL}}\ \underline{\mathsf{ELDRIDGE}}\ \underline{\mathsf{HOUSE}}, 87\text{-}61\ 111\mathrm{th}\ \mathsf{Street}, \mathsf{Queens}$ Landmark Site: Borough of Queens Tax Map Block 9301, Lot 101

EAST NEW YORK SAVINGS BANK, PARKWAY BRANCH, 1123A Eastern Parkway (aka 1117 Eastern Parkway (display address) and 270-278 Utica Avenue), Brooklyn. Landmark Site: Borough of Brooklyn Tax Map Block 1390,

Item No. 15

WILLIAM T. and MARY MARCELLITE GARNER MANSION, 355 Bard Avenue (aka 345-355 Bard Avenue), Staten Island. Landmark Site: Borough of Staten Island Tax Map Block

102, Lot 1 in part

1:45 P.M.

Item No. 16 PROPOSED WEST END-COLLEGIATE HISTORIC DISTRICT EXTENSION, Manhattan LP-2462

Boundary Description

Area I Area I of the proposed West End-Collegiate Historic District Extension consists of the property bounded by a line beginning at the southeast corner of West 77th Street and Riverside Drive, easterly along the southern curbline of West 77th Street to a point on a line extending southerly from the eastern property line of 323-327 West 77th Street, northerly along said line and the eastern property line of 323-327 West 77th Street, westerly along part of the porthern property line 77th Street, westerly along part of the northern property line of 323-327 West 77th Street, northerly along the eastern property line of 53-54 Riverside Drive (aka 324-340 West 78th Street) to the southern curbline of West 78th Street, easterly along the southern curbline of West 78th Street, a point on a line extending southerly from the eastern property line of 317-331 West 78th Street, northerly along said line and the eastern property line of 317-331 West 78th Street, easterly along the southern property lines of 302-306 West 79th Street and 391-393 West End Avenue (aka 300 West 79th Street) to the western curbline of West End Avenue 79th Street) to the western curbline of West End Avenue, southerly along the western curbline of West End Avenue. easterly along the southern curbline of West 77th Street to a point on a line extending northerly from the eastern property line of 262 West 77th Street, northerly along said line to the northern curbline of West 77th Street, easterly along the northern curbline of West 77th Street, northerly along the western curbline of Broadway, westerly along the southern curbline of West 79th Street and southerly along the eastern curbline of Riverside Drive to the point of beginning.

Area II of the proposed West End-Collegiate Historic District Extension consists of the property bounded by a line beginning at the northeast corner of Riverside Drive and West 74th Street, extending southerly along the eastern curbline of Riverside Drive to the southern curbline of West 72nd Street, westerly along the southern curbline of West 72nd Street to a point on a line extending northerly from the western property line of 344 West 72nd Street (aka 353-357 West 71st Street), southerly along said line and the western property lines of 344 West 72nd Street (aka 353-357 West 71st Street) and 350-352 West 71st Street, easterly along the southern property lines of 350-352 West 71st Street through 342-344 West 71st Street, northerly along the eastern property line of 342-344 West 71st Street to the northern curbline of West 71st Street, westerly along the northern curbline of West 71st Street to a point on a line extending southerly from part of the eastern property line of 344 West 72nd Street (aka 353-357 West 71st Street), northerly along said line and part of the eastern property line of 344 West 72nd Street (aka 353-357 West 71st Street), easterly along part of the southern property line of 340-342 West 72nd Street and the southern property lines of 338 through 310-318 West 72nd Street, southerly along part of the western property lines of 251-255 West End Avenue through 241-247 West End Avenue (aka 301-303 West 71st Street) to the northern curbline of West 71st Street, westerly along the northern curbline of West 71st Street to a point on a line extending northerly from the western property line of 229-235 West End Avenue (aka 300-308 West 71st Street), 235 West End Avenue (aka 300-308 West 71st Street), southerly along said line and the western property line of 229-235 West End Avenue (aka 300-308 West 71st Street), easterly along part of the southern properly line of 229-235 West End Avenue (aka 300-308 West 71st Street), southerly along the western property line of 301-303 West 70th Street (aka 221-227 West End Avenue) to the northern curbline of West 70th Street, easterly along the northern curb line of West 70th Street to a point on a line extending southerly from the eastern property line of 211 West 70th Street, northerly along said line and the eastern property line of 211 West 70th Street, westerly along part of the northern property line of 211 West 70th Street, northerly along the eastern property line of 211 West 70th Street, northerly along the eastern property line of 212 West 71st Street to the northern curbline of West 71st Street, easterly along the northern curbline of West 71st Street to a point on a line extending southerly from part of the eastern property line of 213 West 71st Street, northerly along said line and northerly, westerly, and northerly along the eastern property line of 213 West 71st Street, westerly along the northern property lines of 213 through part of 217 West 71st Street, northerly along the eastern property line of 214 West 72nd Street to the southern curbline of West 72nd Street, westerly along the southern curbline of West 72nd Street to a point on a line extending southerly from the eastern property line of 233 West 72nd Street, northerly along said line and the eastern property line of 233 West 72nd Street, easterly along part of the southern property line of Lot 43, northerly and easterly along part of the eastern property line of Lot 43, easterly along the southern property line of 232 West 73rd Street, northerly along the eastern property line of 232 West 73rd Street to the southern curbline of West 73rd Street, westerly along the southern curbline of West 73rd Street to a line extending southern curbline of West 73rd Street to a line extending southerly from the eastern property line of 251 West 73rd Street, northerly along said line and the eastern property lines of 251 West 73rd Street and 232 West 74th Street to the northern curbline of West 74th Street, easterly along the northern curbline of West 74th Street to a point on a line extending southerly from the eastern property line of 231 West 74th Street, northerly along said line and the eastern property lines of 231 West 74th Street and 228 West 75th Street to the northern curbline of West 75th Street, easterly along the northern curbline of West 75th Street, northerly along the western curbline of Broadway to point on a line extending easterly from the northern property line of 2169 Broadway (aka 235-241 West 76th Street), westerly along said line and the northern property line of 2169 Broadway (aka 235-241 West 76th Street), southerly along the western property line of 2169 Broadway (aka 235-241 West 76th Street) to the northern curbline of West 76th Street,

westerly along the northern curbline of West 76th Street, southerly along the western curbline of West End Avenue, westerly along the northern curbline of West 75th Street to point on a line extending northerly from the western property line of 302-304 West 75th Street, southerly along said line and the western property line of 302-304 West 75th Street, easterly along the southern property line of 302-304 West 75th Street, southerly along part of the western property line of 301-311 West End Avenue (aka 301 West 74th Street) to the northern curbline of West 74th Street, and westerly along the northern curbline of West 74th Street, to the point of beginning.

j13-27

NOTICE IS HEREBY GIVEN that pursuant to the provisions of Title 25, chapter 3 of the Administrative Code of the City of New York (Sections 25-307, 25-308, 25,309, 25-313, 25-318, 25-320) (formerly Chapter 8-A, Sections 207-6.0, 207-7.0, 207-12.0, 207-17.0, and 207-19.0), on Tuesday, **June 21, 2011 at 9:30 A.M.** in the morning of that day, a public hearing will be held in the Conference Room at 1 Centre Street, 9th Floor, Borough of Manhattan with respect to the following properties and then followed by a public meeting. Any person requiring reasonable accommodation in order to participate in the hearing or attend the meeting should call or write the Landmarks Commission no later than five (5) business days before the hearing or meeting.

CERTIFICATE OF APPROPRIATENESS BOROUGH OF QUEENS 07-9284 - Block 8162, lot 120-32-11 Douglas Road – Douglaston Historic District A vacant lot. Application is to construct a new house. Zoned R1-2. Community District 11.

CERTIFICATE OF APPROPRIATENESS BOROUGH OF QUEENS 11-8151 - Block 8064, lot 76-29 Center Drive, aka 236-02-236-12 Forest Road, 29 237th Street, 38-01 Cedar Lane - Douglaston Historic District A Greek Revival/Italianate style freestanding house, with attached garage, built circa 1848-1850. Application is to enlarge the garage, construct a driveway, change masonry openings, extend a porch, replace railings, and alter a cupola. Zoned R1-2. Community District 11.

CERTIFICATE OF APPROPRIATENESS BOROUGH OF BROOKLYN 11-7865 - Block 20, lot 6-25 Jay Street, aka 19-27 Jay Street - DUMBO Historic District

A Renaissance Revival style factory building designed by Flemer & Koehler and built in 1892. Application is to construct a rooftop addition. Zoned MX-2/R-8A. Community District 2.

CERTIFICATE OF APPROPRIATENESS BOROUGH OF BROOKLYN 11-6732 - Block 2090, lot 45-232 Adelphi Street - Fort Greene Historic District A Gothic Revival style church designed by Marshall and Walters and built in 1888. Application is to replace the roofs. Community District 2.

CERTIFICATE OF APPROPRIATENESS BOROUGH OF BROOKLYN 11-6497 - Block 195, lot 63-143 Bergen Street - Boerum Hill Historic District An Italianate style rowhouse built in 1871-73. Application is to legalize excavation and work at the rear facade in noncompliance with Landmarks Preservation Commission permits. Zoned C-4. Community District 2.

CERTIFICATE OF APPROPRIATENESS BOROUGH OF BROOKLYN 11-9075 - Block 236, lot 71-9 College Place, aka 1-23 College Place - Brooklyn Heights Historic District

Four commercial garage buildings built in the early 20th Century. Application is to maintain temporary signage for up to one year. Zoned R7-1. Community District 2.

CERTIFICATE OF APPROPRIATENESS BOROUGH OF BROOKLYN 12-0458 - Block 270, lot 20-141 State Street - Brooklyn Heights Historic District An Anglo-Italianate style rowhouse built in 1859. Application is to alter the roofline and construct a roof deck. Community District 2.

CERTIFICATE OF APPROPRIATENESS BOROUGH OF BROOKLYN 11-8530 - Block 262, lot 31-96 Joralemon Street - Brooklyn Heights Historic District An altered Greek Revival style rowhouse built in 1846. Application is to alter the roofline and rear facade. Community District 2.

CERTIFICATE OF APPROPRIATENESS BOROUGH OF BROOKLYN 11-7642 - Block 1079, lot 49-627 3rd Street - Park Slope Historic District A neo-Renaissance style rowhouse, designed by Axel S. Hedman, and built in 1910. Application is to construct a rooftop addition, and modify the rear facade and front areaway. Zoned R7B. Community District 6.

CERTIFICATE OF APPROPRIATENESS BOROUGH OF BROOKLYN 11-8498 - Block 8775, lot 41-1901 Emmons Avenue - F.W.I.L. Lundy Brothers Restaurant-Individual Landmark

A Spanish Colonial Revival style restaurant building designed by Bloch & Hesse and built in 1934. Application is to legalize the installation of mechanical units and a sidewalk without Landmarks Preservation Commission permits, to construct a wall, and install a sidewalk canopy. Community District 15.

CERTIFICATE OF APPROPRIATENESS BOROUGH OF MANHATTAN 11-9171 - Block 47, lot 1-120 Broadway - Equitable Building-Individual Landmark A Beaux-Arts style office building designed by E.R. Graham and built in 1913-15. Application is to alter and install new storefront infill. Community District 1.

BINDING REPORT

BOROUGH OF MANHATTAN 11-7774 - Block 122, lot 1-City Hall - City Hall- Individual Landmark-African Burial Ground and Commons Historic District.

A Federal style government building designed by Mangin and McComb and built between 1802 and 1811. Application is to install mechanical equipment. Community District 1.

CERTIFICATE OF APPROPRIATENESS BOROUGH OF MANHATTAN 12-0400 - Block 15, lot 7502-19 West Street, aka 20 West Street - Downtown Athletic Club An Art-Deco style skyscraper designed by Starrett and Van Vleck and built in 1929-30. Application is to install signage and a fenced-off play area at the entrance plaza on Washington Street. Community District 1. CERTIFICATE OF APPROPRIATENESS BOROUGH OF MANHATTAN 11-8103 - Block 210, lot 19-302 Canal Street - Tribeca East Historic District An Italianate style store and loft building, designed by Trench & Snook and built in 1851-52. Application is to install new storefront infill and replace windows. Community District 1.

CERTIFICATE OF APPROPRIATENESS BOROUGH OF MANHATTAN 11-7015 - Block 474, lot 9-463 Broome Street - SoHo-Cast Iron Historic District A store building designed by Henry Fernbach and built in 1867. Application is to remove a skylight at the rear extension. Community District 2.

CERTIFICATE OF APPROPRIATENESS BOROUGH OF MANHATTAN 11-4401 - Block 535, lot 7501-2-6 West 4th Street, aka 693-697 Broadway - NoHo Historic District

A Beaux-Arts style store and office building, designed by William C. Frohne and built in 1908. Application is to install storefront infill and signage. Community District 2.

CERTIFICATE OF APPROPRIATENESS BOROUGH OF MANHATTAN 11-0464 - Block 506, lot 16-30 Charlton Street - Charlton-King-Vandam Historic District An eclectic Georgian style apartment building built in 1927. Application is to legalize facade alterations, and the installation of windows, light fixtures, and intercom boxes all without Landmarks Preservation Commission permits, and to install through-wall air conditioning units. Community District 2.

CERTIFICATE OF APPROPRIATENESS BOROUGH OF MANHATTAN 11-7758 - Block 616, lot 27-1 Jane Street, aka 115-119 Greenwich Avenue - Greenwich Village Historic District

An apartment building designed by Charles Kreymborg and built in 1938-39. Application is to replace windows. Community District 2.

CERTIFICATE OF APPROPRIATENESS BOROUGH OF MANHATTAN 11-6923 - Block 590, lot 34-7 Cornelia Street - Greenwich Village Historic Extension II A residential building with a commercial ground floor built c.1873 with major alterations completed in 1944 and 2007-09. Application is to install a bracket sign. Zoned R6. Community District 2.

CERTIFICATE OF APPROPRIATENESS BOROUGH OF MANHATTAN 11-6403 - Block 591, lot 53 108 7th Avenue South - Greenwich Village Historic District A commercial building designed by William H. Kaiser and built in 1925. Application is to reconstruct the facade. Community District 2.

CERTIFICATE OF APPROPRIATENESS BOROUGH OF MANHATTAN 11-9104 - Block 587, lot 52-45 Barrow Street - Greenwich Village Historic District A late Federal style rowhouse built in 1828. Application is to legalize the installation of a stoop gate without Landmarks Preservation Commission permits. Community District 2.

CERTIFICATE OF APPROPRIATENESS BOROUGH OF MANHATTAN 11-8939 - Block 592, lot 82-13-15 Sheridan Square - Greenwich Village Historic District A apartment house with neo-Federal style details designed by John Wooley and built in 1924. Application is to alter the marquee. Community District 2.

CERTIFICATE OF APPROPRIATENESS BOROUGH OF MANHATTAN 11-8409 - Block 611, lot 21-137 7th Avenue South, aka 137-141 7th Avenue South -Greenwich Village Historic District A commercial building with storefronts designed by Charles

A commercial building with storefronts designed by Charles A. Platt Partners and built in 1999. Application is to alter the front facade, install signage, an awning, and exterior lighting. Community District 2.

CERTIFICATE OF APPROPRIATENESS BOROUGH OF MANHATTAN 11-8108 - Block 631, lot 42-527 Hudson Street - Greenwich Village Historic District A vernacular building built in 1858. Application is to reconstruct the facade. Community District 2.

CERTIFICATE OF APPROPRIATENESS BOROUGH OF MANHATTAN 12-0349 - Block 718, lot 1-400 West 21st Street - Chelsea Historic District An ensemble of English Collegiate Gothic style buildings built between 1883-1902, designed primarily by Charles Coolidge Haight. Application is to construct a new building, and to alter window openings on the West Building. Zoned R7B/C2-5. Community District 4.

CERTIFICATE OF APPROPRIATENESS BOROUGH OF MANHATTAN 11-8491 - Block 646, lot 57-421 West 13th Street - Gansevoort Market Historic District A neo-Renaissance style warehouse building, designed by Hans E. Meyen and built in 1901-02. Application is to legalize the installation of a bracket sign, illuminated signage and exterior lighting without Landmarks Commission permits. Community District 4.

CERTIFICATE OF APPROPRIATENESS BOROUGH OF MANHATTAN 11-5872 - Block 856, lot 14-21 East 26th Street - Madison Square North Historic District A neo-Classical style office and showroom building designed by Treanor & Fatio and built in 1924. Application is to construct a rooftop addition, alter the front and rear facades, install a railing and install lighting. Zoned C5-2. Community District 5.

CERTIFICATE OF APPROPRIATENESS BOROUGH OF MANHATTAN 11-9095 - Block 1186, lot 72-305 West 78th Street - West End-Collegiate Historic District A Flemish Renaissance Revival style rowhouse designed by Frederick B. White and built in 1885-86. Application is to construct a rooftop addition. Zoned R10A. Community District 7.

CERTIFICATE OF APPROPRIATENESS BOROUGH OF MANHATTAN 11-4862 - Block 777, lot 7-51 West 83rd Street - Upper West Side/Central Park West Historic District

An Anglo-Italianate style rowhouse built in 1847. Application is to construct rear yard and rooftop additions, and excavate the rear yard. Zoned R8D. Community District 7.

CERTIFICATE OF APPROPRIATENESS BOROUGH OF MANHATTAN 11-7054 - Block 1208, lot 43-22 West 95th Street - Upper West Side/Central Park West Historic District

A Renaissance Revival style rowhouse, designed by Martin V. B. Ferdon and built in 1892. Application is legalize the

installation of window guards without Landmarks Preservation Commission permits. Community District 7.

CERTIFICATE OF APPROPRIATENESS

BOROUGH OF MANHATTAN 12-0513 - Block 1376, lot 15-680 Madison Avenue - Upper East Side Historic District A neo-Georgian style apartment building, designed by K. B. Norton, and built in 1950-51. Application is to construct rooftop and rear additions, alter the facade, replace windows, construct a new building and establish a master plan governing the installation of storefront infill, signage and awnings. Zoned C6-6. Community District 8.

CERTIFICATE OF APPROPRIATENESS BOROUGH OF MANHATTAN 11-8794 - Block 1377, lot 24-27 East 62nd Street - Upper East Side Historic District An apartment building with neo-Renaissance style details, designed by Lawlor and Haase and built in 1912-1913. Application is to construct a rooftop addition. Zoned R8B. Community District 8.

CERTIFICATE OF APPROPRIATENESS BOROUGH OF MANHATTAN 11-9057 - Block 25, lot 25-163 East 73rd Street - Individual Landmark A late Romanesque Revival style carriage house designed by Thomas Rae and built in 1896-97. Application is to construct a rooftop addition and reconstruct the rear facade. Zoned R8B. Community District 8.

j7-21

RENT GUIDELINES BOARD

NOTICE

NOTICE IS HEREBY GIVEN THAT THE NEW YORK CITY RENT GUIDELINES BOARD will hold a public hearing on Monday, June 20, 2011 at the "Great Hall" at Cooper Union, 7 East 7th Street at the corner of 3rd Avenue, New York, NY 10003 to consider public comments concerning rent adjustments for renewal leases for apartments, lofts, hotels and other housing units subject to the Rent Stabilization Law of 1969 and the Emergency Tenant Protection Act of 1974. These adjustments will affect renewal leases commencing between October 1, 2011 through September 30, 2012. Public comments regarding proposed rent adjustments for rent stabilized apartments, lofts, and hotels (including class A and class B hotels, SROs, rooming houses and lodging houses) will begin at 10:00 A.M. on Monday, June 20, 2011. Registration of speakers is required and pre-registration is now being accepted and is advised. Pre-registration requests for the hearing must be received before 1:00 P.M. on Friday, June 17, 2011. For further information and to pre-register for the public hearing call the Board at (212) 385-2934 or write to the Rent Guidelines Board, 51 Chambers Street, Room 202, New York, NY 10007. Persons who request that a sign language interpreter or other form of reasonable accommodation for a disability be provided at the hearing are requested to notify Ms. Charmaine Superville at the above address by **June 8, 2011** by 4:30 P.M.

Proposed rent guidelines for all of the above classes of stabilized housing units were adopted on May 3, 2011 and published in the City Record on May 13, 2011. Copies of the proposed guidelines are available from the Rent Guidelines Board staff office at the above listed address and at the Board's website: housingnyc.com.

j8-17

PROPERTY DISPOSITION

CITYWIDE ADMINISTRATIVE SERVICES

MUNICIPAL SUPPLY SERVICES

SALE BY AUCTION

PUBLIC AUCTION SALE NUMBER 11001-P

NOTICE IS HEREBY GIVEN of a public auction of City fleet vehicles consisting of cars, vans, light duty vehicles, trucks, heavy equipment and miscellaneous automotive equipment to be held on Wednesday, July 6, 2011 (SALE NUMBER 11001-P). Viewing is on auction day only from 8:30 A.M. until 9:00 A.M. The auction begins at 9:00 A.M.

LOCATION: 570 Kent Avenue, Brooklyn, NY (in the Brooklyn Navy Yard between Taylor and Clymer Streets.)

A listing of vehicles to be offered for sale in the next auction can be viewed on our website, on the Friday prior to the sale date at: http://www.nyc.gov/autoauction or http://www.nyc.gov/autoauctions

Terms and Conditions of Sale can also be viewed at this site.

For further information, please call (718) 417-2155 or

j14-jy6

POLICE

(718) 625-1313.

OWNERS ARE WANTED BY THE PROPERTY CLERK DIVISION OF THE NEW YORK CITY POLICE DEPARTMENT.

The following listed property is in the custody, of the Property Clerk Division without claimants.

Recovered, lost, abandoned property, property obtained from prisoners, emotionally disturbed, intoxicated and deceased persons; and property obtained from persons incapable of caring for themselves.

Motor vehicles, boats, bicycles, business machines cameras, calculating machines, electrical and optical property, furniture, furs, handbags, hardware, jewelry, photographic equipment, radios, robes, sound systems, surgical and musical instruments, tools, wearing apparel, communications equipment, computers, and other miscellaneous articles.

INQUIRIES

Inquiries relating to such property should be made in the Borough concerned, at the following office of the Property Clerk.

FOR MOTOR VEHICLES

(All Boroughs):

- College Auto Pound, 129-01 31 Avenue, College Point, NY 11354, (718) 445-0100
- Gowanus Auto Pound, 29th Street and 2nd Avenue, Brooklyn, NY 11212, (718) 832-3852 Erie Basin Auto Pound, 700 Columbia Street,
- Brooklyn, NY 11231, (718) 246-2029

FOR ALL OTHER PROPERTY

- Manhattan 1 Police Plaza, New York, NY 10038, (212) 374-4925.
- Brooklyn 84th Precinct, 301 Gold Street, Brooklyn, NY 11201, (718) 875-6675. Bronx Property Clerk 215 East 161 Street,
- Bronx, NY 10451, (718) 590-2806.
- Queens Property Clerk 47-07 Pearson Place, Long Island City, NY 11101, (718) 433-2678.
- Staten Island Property Clerk 1 Edgewater Plaza, Staten Island, NY 10301, (718) 876-8484.

j1-d31

PROCUREMENT

"The City of New York is committed to achieving excellence in the design and construction of its capital program, and building on the tradition of innovation in architecture and engineering that has contributed to the City's prestige as a global destination. The contracting opportunities for construction/construction services and construction-related services that appear in the individual agency listings below reflect that commitment to excellence."

ADMINISTRATION FOR CHILDREN'S **SERVICES**

SOLICITATIONS

Human/Client Services

NON-SECURE DETENTION GROUP HOMES Negotiated Acquisition – Judgment required in evaluating proposals - PIN# 06811N0004 – DUE 05-31-13 AT 2:00 P.M. The Administration for Children's Services, Division of Youth and Family Justice is soliciting applications from organizations interested in operating non-secure detention group homes in New York City. This is an open-ended solicitation; applications will be accepted on a rolling basis until 2:00 P.M. on 5/31/13.

Use the following address unless otherwise specified in notice, to secure, examine or submit bid/proposal documents, vendor pre-qualification and other forms; specifications/ blueprints; other information; and for opening and reading of bids at date and time specified above.

3dd at date and time specified above. Administration for Children's Services, 150 William Street, 9th Floor, New York, NY 10038. Patricia Chabla (212) 341-3505; Fax: (212) 341-3625; patricia.chabla@dfa.state.ny.us

j1-n14

CHIEF MEDICAL EXAMINER

AGENCY CHIEF CONTRACTING OFFICER

■ AWARDS

Services (Other Than Human Services)

PROVIDE DEVELOPMENT, ENHANCEMENT AND MAINTENANCE SERVICES FOR CRITICAL OCME
APPLICATIONS – Renewal – PIN# 81609S0006CNVR001 –
AMT: \$1,900,000.00 – TO: ICRA Sapphire Inc., 101 Merritt
Blvd., Trumbull, CT 06611.

CITYWIDE ADMINISTRATIVE **SERVICES**

AGENCY CHIEF CONTRACTING OFFICER

AWARDS

Construction / Construction Services

ELECTRICAL UPGRADE, BRONX FAMILY COURT -Competitive Sealed Bids – PIN# 85610B0017 – AMT: \$15,794,000.00 – TO: Kanta Electric, Inc., 34-21 56th Street, Woodside, NY 11377-2121. This procurement is subject to goals for project participation by minority, and women owned business enterprises, as required by Local Law 129. This contract is subject to the Project Labor Agreement entered into by the City and the Building and Construction Trade Council of Greater New York.

MUNICIPAL SUPPLY SERVICES

AWARDS

Goods

NYS CONTR FOR DELL PCS - D.O.C. Intergovernmental Purchase – PIN# 8571100753 – AMT: \$303,912.00 – TO: Dell Marketing LP, One Dell Way, RR8-07, Round Rock, TX 78682. NYS Contract #PT65340.

Suppliers wishing to be considered for a contract with the Office of General Services of New York State are advised to contact the Procurement Services Group, Corning Tower, Room 3711, Empire State Plaza, Albany, NY 12242 or by phone: 518-474-6717.

■ VENDOR LISTS

ACCEPTABLE BRAND LIST – In accordance with PPB Rules, Section 2-05(c)(3), the following is a list of all food items for which an Acceptable Brands List has been

- 1. Mix, Biscuit AB-14-1:92
- 2. Mix, Bran Muffin AB-14-2:91 3. Mix, Corn Muffin AB-14-5:91 4. Mix, Pie Crust AB-14-9:91
- Mixes, Cake AB-14-11:92A Mix, Egg Nog AB-14-19:93 Canned Beef Stew AB-14-25:97
- 8. Canned Ham Shanks AB-14-28:91 9. Canned Corned Beef Hash AB-14-26:94 10. Canned Boned Chicken AB-14-27:91
- 11. Canned Corned Beef AB-14-30:91 12. Canned Ham, Cured AB-14-29:91 13. Complete Horse Feed Pellets AB-15-1:92
- 14. Canned Soups AB-14-10:92D 15. Infant Formula, Ready to Feed AB-16-1:93 16. Spices AB-14-12:95
- 17. Soy Sauce AB-14-03:94 18. Worcestershire Sauce AB-14-04:94

Application for inclusion on the above enumerated Acceptable Brand Lists for foods shall be made in writing and addressed to: Purchase Director, Food Unit, Department of Citywide Administrative Services, Division of Municipal Supp Services, 1 Centre Street, 18th Floor, New York, NY 10007, (212) 669-4207.

EQUIPMENT FOR DEPARTMENT OF SANITATION –

In accordance with PPB Rules, Section 2.05(c)(3), an acceptable brands list will be established for the following equipment for the Department of Sanitation:

- A. Collection Truck Bodies
 B. Collection Truck Cab Chassis
- C. Major Component Parts (Engine, Transmission, etc.)

Applications for consideration of equipment products for inclusion on the acceptable brands list are available from: Vendor Relations, Department of Citywide Administrative Services, Division of Municipal Supply Services, 1 Centre Street, 18th Floor, New York, NY 10007. (212) 669-8610.

OPEN SPACE FURNITURE SYSTEMS - CITYWIDE – ${\rm In}$ accordance with PPB Rules, Section 2.05(c)(3), an Acceptable Brands List, #AB-17W-1:99, has been established for open space furniture systems.

Application for consideration of product for inclusion on this acceptable brands list shall be made in writing and addressed to: Vendor Relations, Department of Citywide Administrative Services, Division of Municipal Supply Services, 1 Centre Street, 18th Floor, New York, NY 10007, (212) 669-8610.

j5-d31

DESIGN & CONSTRUCTION

AWARDS

CONSTRUCTION OF STORM SEWERS EXTENSION AND APPURTENANCES IN 120TH AVENUE BETWEEN 140TH STREET AND 142ND PLACE (IN HIAWATHA AVENUE), QUEENS – Competitive Sealed Bids – PIN# 8502011SE0017C – AMT: \$2,858,936.77 – TO: Maspeth Supply Co., LLC, 55-14 48th Street, Maspeth,

NY 11378. Project ID: SÉQ200512.

• CONSTRUCTION OF STORM SEWERS AND APPURTENANCES IN 182ND STREET BETWEEN HILLSIDE AVENUE AND 90TH AVENUE, QUEENS -Competitive Sealed Bids – PIN# 85011B0114001 AMT: \$1,731,961.00 – TO: ADC Construction LLC, 58-08 48th Street, Maspeth, NY 11378. Project ID: SEQ200536. DDC PIN: 8502011SE0015C.

☞ j17

EMPLOYEES' RETIREMENT SYSTEM

■ AWARDS

MICROSOFT LICENSES CONTRACT -

Intergovernmental Purchase - PIN# 0090610201101 -AMT: \$226,822.04 - TO: Dell Marketing LP, 850 Asbury Drive, Buffalo Grove, 1L 60089. Contractor to provide Microsoft Licenses for NYCERS' continued use of Microsoft

operating systems and applications.

• IT CONSULTANT CONTRACT – Intergovernmental Purchase – PIN# 0090610201102 – AMT: \$130,000.00 – TO: SVAM International, Inc., 233 East Shore Road, Suite 201, Great Neck, NY 11023. IT Consultant contract for JAVA Developer bought of NYS

OGS backdrop contract.

Services (Other Than Human Services)

FILENET WORKFLOW DEVELOPER IT CONSULTANT CONTRACT – Intergovernmental Purchase – PIN# 0090613201101 – AMT: \$160,000.00 – TO: Technofina Services, 45 W. 34th Street, Ste. 803, New York, NY 10001. For the completion of NYCERS' ongoing FileNet project. Bid for contracting services from NYS OGS Contract.

☞ j17

ENVIRONMENTAL PROTECTION

■ INTENT TO AWARD

Goods

EV. ENERGY MAP INTELLIGENCE SOFTWARE -Sole Source – Available only from a single source -PIN# 2DEP0002 – DUE 07-01-11 AT 11:00 A.M. – The Department of Environmental Protection intends to enter into a sole source agreement with Ventyx for their Velocity Suite solution software. Any firm which believes it can also

provide the required software is invited to do so indicate by letter or e-mail. Please respond no later than Friday, July 1, 2011 at 11:00 A.M. to attention of Ira M. Elmore, Deputy Agency Chief Contracting Officer.

Use the following address unless otherwise specified in notice, to secure, examine or submit bid/proposal documents, vendor pre-qualification and other forms; specifications/ blueprints; other information; and for opening and reading of bids at date and time specified above. Department of Environmental Protection, 59-17 Junction Blvd., 17th Floor, Flushing, NY 11373. JIra Elmore (718) 595-3259; Fax; (718) 595-3295;

j13-17

HEALTH AND HOSPITALS CORPORATION

The New York City Health and Hospitals Corporation is regularly soliciting bids for supplies and equipment at its Central Purchasing Offices, 346 Broadway, New York City, Room 516, for its Hospitals and Diagnostic and Treatment Centers. All interested parties are welcome to review the bids that are posted in Room 516 weekdays between 9:00 a.m. and 4:30 p.m. For information regarding bids and the bidding process, please call (212) 442-4018.

j1-d31

■ SOLICITATIONS

ielmore@dep.nyc.gov

 $Construction \ / \ Construction \ Services$

ELMHURST HOSPITAL CENTER ED CHEST PAIN **PROJECT** – Competitive Sealed Bids – PIN# 33201103 DUE 07-27-11 AT 1:30 P.M. – One General Construction Contract will be issued for this project. The G.C. Contract will include other three trades (Electrical Work, Mechanical Work, and Plumbing Work).

Contract #1 - General Construction Work (\$1.71M - \$2.09M) Goals: 16 percent MBE, 4 percent WBE. Bid document is available at a non-refundable fee of \$50.00 per set, company check or money order. Mandatory pre-bid

meetings are scheduled for Tuesday, July 5, 2011 and Wednesday, July 6, 2011 at 10:00 A.M. on both dates, at Elmhurst Hospital Center, 79-01 Broadway, Elmhurst, New York 11373, Main Building Room BB-11, Each pre-bid conference will be followed by a walk-through. All prospective interested bidders must attend at least one of these meetings in order to submit a bid.

Technical questions must be submitted in writing, by email or fax, directed to Emmanuel Obadina using obadinae@nychhc.org or fax (212) 442-3851 no later than five (5) calendar days before bid opening.

Requires Trade Licenses (where applicable) under Article 15A of the State of New York. Please see above for the M/WBE goals that applies to each Contract. These goals apply to any bid submitted of \$100,000 or more. Bidders not complying with these terms may have their bids declared non-responsive.

Use the following address unless otherwise specified in notice, to secure, examine or submit bid/proposal documents, vendor pre-qualification and other forms; specifications/ blueprints; other information; and for opening and reading of bids at date and time specified above.

Health and Hospitals Corporation, 346 Broadway, 12 West, New York, NY 10013. Emmanuel Obadina (212) 442-3680;

HEALTH AND MENTAL HYGIENE

AGENCY CHIEF CONTRACTING OFFICER

Fax: (212) 442-3851; Obadinae@nychhc.org

■ SOLICITATIONS

Human/Client Services

NEW YORK/NY III SUPPORTED HOUSING ${\bf CONGREGATE}-{\bf Competitive\ Sealed\ Proposals-Judgment}$

required in evaluating proposals -PIN# 81608P0076300R0X00-R – DUE 09-18-12 AT 4:00 P.M. – The Department is issuing a RFP to establish 3,000 units of citywide supportive housing in newly constructed or rehabilitated single-site buildings for various homeless populations pursuant to the New York III Supported Housing agreement. The subject RFP will be open-ended and proposals will be accepted on an on-going basis. The RFP is available on-line at

http://www.nyc.gov/html/doh/html/acco/acco-rfp-nynycongregate-20070117-form.shtml. A pre-proposal conference was held on March 6, 2007 at 2:00 P.M. at 125 Worth Street, 2nd Floor Auditorium, New York, N.Y. Any questions regarding this RFP must be sent in writing in advance to Contracting Officer at the above address or e-mailed to the above address All proposals must be hand delivered at the Agency Chief Contracting Officer, Gotham Center, CN#30A, 42-09 28th Street, 17th Floor, Queens, NY 11101-4132, no later than September 18, 2012

As a minimum qualification requirement for (1) the serious and persistent mentally ill populations, the proposer must be incorporated as a not-for-profit organization, and (2) for the young adult populations, the proposer must document site control and identify the source of the capital funding and being used to construct or renovate the building.

Use the following address unless otherwise specified in notice, to secure, examine or submit bid/proposal documents, vendor pre-qualification and other forms; specifications/ blueprints; other information; and for opening and reading of bids at date and time specified above. Health and Mental Hygiene, ACCO, Gotham Center, CN#30A, 42-09 28th Street, 17th Floor, Queens, NY 11101-4132. Huguette Beauport (347) 396-6633; hbeaupor@health.nyc.gov

a6-s17

■ AWARDS

 $Human \, / \, Client \, \, Services$

VOCATIONAL REHABILITATION - Renewal -PIN# 09AC00920R1X00 – AMT: \$2,763,045.00 – TO: Employment Program for Recovered Alcoholics, Inc., 261 West 35th Street, 9th Floor, New York, NY 10001.

◆ HOUSING FOR PERSONS AT RISK - Renewal - PIN# 08PO022502R2X00 - AMT: \$1,809,554.00 - TO: Common Ground Community HDFC, 505 Eighth Avenue, 15th Floor, New York, NY 10018.

☞ j17

INFANT MORTALITY REDUCTION INITIATIVE BP/City Council Discretionary – PIN# 11FN081401R0X00 – AMT: \$218,650.00 – TO: The Bronx Health Link, Inc., 851 Grand Concourse, Bronx, NY 10451.

HOMELESS SERVICES

CONTRACTS AND PROCUREMENT

SOLICITATIONS

Human / Client Services

CORRECTION: TRANSITIONAL RESIDENCES FOR HOMELESS/DROP-IN CENTERS - Competitive Sealed Proposals - Judgment required in evaluating proposals -PIN# 071-00S-003-262Z - DUE 06-27-11 AT 10:00 A.M. -CORRECTION: The Department of Homeless Services is soliciting proposals from organizations interested in developing and operating transitional residences for homeless adults and families including the Neighborhood Based Cluster Residence and drop-in centers for adults. This is an open-ended solicitation; there is no due date for

Use the following address unless otherwise specified in notice, to secure, examine or submit bid/proposal documents, vendor pre-qualification and other forms; specifications/ blueprints; other information; and for opening and reading of bids at date and time specified above. Department of Homeless Services, 33 Beaver Street, 13th Floor, New York, NY 10004.

Marta Zmoira (212) 361-0888, mzmoira@dhs.nyc.gov

j6-20

HOUSING AUTHORITY

PURCHASING

SOLICITATIONS

Goods

SCO-FURNISHING RANGES AND OVEN PARTS -Competitive Sealed Bids – SCO# 28394 AS – DUE 07-07-11

Use the following address unless otherwise specified in notice, to secure, examine or submit bid/proposal documents, vendor pre-qualification and other forms; specifications/ blueprints; other information; and for opening and reading of bids at date and time specified above.

Housing Authority, 23-02 49th Avenue, 5th Floor SCOD Long Island City, NY 11101. Bid documents available via internet ONLY:

 $http: \textit{l/www.nyc.gov/html/nycha/html/business/goods_materials.shtml.}$ Atul Shah (718) 707-5450.

SCO-FURNISHING VARIOUS ELECTRICAL ITEMS -Competitive Sealed Bids - SCO# 28386,1 AS - DUE 07-06-11 AT 10:40 A.M.

• SCO-FURNISHING ELECTRICAL FUSES, TIES AND CONNECTORS - Competitive Sealed Bids -SCO# 28388 AS - DUE 07-06-11 AT 10:45 A.M.

Use the following address unless otherwise specified in notice, to secure, examine or submit bid/proposal documents, vendor pre-qualification and other forms; specifications/ blueprints; other information; and for opening and reading of bids at date and time specified above.

Housing Authority, 23-02 49th Avenue, 5th Floor SCOD Long Island City, NY 11101. Bid documents available via internet ONLY:

http://www.nyc.gov/html/nycha/html/business/goods_materials.shtml. Atul Shah (718) 707-5450.

SCO-FURNISHING ELECTRICAL WIRING ITEMS -Competitive Sealed Bids - SCO# 28402 AS - DUE 07-07-11 AT 10:55 A.M.

Use the following address unless otherwise specified in notice, to secure, examine or submit bid/proposal documents, vendor pre-qualification and other forms; specifications/ blueprints; other information; and for opening and reading of bids at date and time specified above.

Housing Authority, 23-02 49th Avenue, 5th Floor SCOD Long Island City, NY 11101. Bid documents available via internet ONLY:

http://www.nyc.gov/html/nycha/html/business/goods_materials.shtml. Atul Shah (718) 707-5450.

SCO_CUSTOM PRE-FINISHED PLYWOOD -

Competitive Sealed Bids – RFQ# 28390 WL – DUE 07-14-11 AT 10:35 A.M.

Use the following address unless otherwise specified in notice, to secure, examine or submit bid/proposal documents, vendor pre-qualification and other forms; specifications/ blueprints; other information; and for opening and reading of bids at date and time specified above.

Housing Authority, 23-02 49th Avenue, 5th Floor SCOD Long Island City, NY 11101. Bid documents available via internet ONLY:

 $http: \\ lwww.nyc.gov I html/nycha I html/business \\ lgoods_materials.shtml.$ Wayne Lindenberg (718) 707-5464.

HOUSING PRESERVATION & DEVELOPMENT

MAINTENANCE

SOLICITATIONS

Services (Other Than Human Services)

BEVERAGE VENDING MACHINE CONCESSION -Competitive Sealed Bids – PIN# 806101000765 – DUE 07-06-11 AT 11:00 A.M. – Beverage Vending Machine Concession to be operated at HPD Offices, 100 Gold Street, New York, NY and 516 Bergen Street, Brooklyn, N.Y. Ten (10) machines will be required at 100 Gold Street and two (2) machines will be required at 516 Bergen Street.

Bid packages will be available to prospective bidders at NO CHARGE during the hours of 9:00 A.M. to 12:00 P.M. and 2:00 P.M. to 4:00 P.M., Monday thru Friday, excluding City

People with disabilities requiring special accommodations to pick up the solicitation documents are advised to call Diane Faulkner, (212) 863-7078/7723, so that the necessary arrangements can be made.

The proposed concession shall be subject to all provisions as may be required by Federal, State, and Local Statutes, Rules and Regulations.

Use the following address unless otherwise specified in notice, to secure, examine or submit bid/proposal documents, vendor pre-qualification and other forms; specifications/ blueprints; other information; and for opening and reading of bids at date and time specified above.

Housing Preservation and Development, 100 Gold Street, Room 6-M3, New York, NY 10038.

Brian Saunders (212) 863-6590; contracts@hpd.nyc.gov

HUMAN RESOURCES ADMINISTRATION

CONTRACTS

■ SOLICITATIONS

Human/Client Services

MEDICAID CONSUMER ASSISTANCE SERVICES $\begin{array}{l} \textbf{PROJECT} - \text{Negotiated Acquisition} - \text{Judgment required in} \\ \text{evaluating proposals} - \text{PIN\# } 06912\text{H}078900 - \text{DUE } 06\text{-}29\text{-}11 \end{array}$ AT 2:00 P.M. - Assist select Medicaid managed care enrollees understand and access their benefits and assist Medicaid consumers with renewal-particularly using ACCESS NYC for

Use the following address unless otherwise specified in notice, to secure, examine or submit bid/proposal documents, vendor pre-qualification and other forms; specifications/ blueprints; other information; and for opening and reading of bids at date and time specified above.

Human Resources Administration, 180 Water Street, 14th Floor, New York, NY 10038. Adrienne Williams (212) 331-3453; Fax: (212) 331-5993;

williamsadri@hra.nyc.gov

JUVENILE JUSTICE

SOLICITATIONS

Human/Client Services

PROVISION OF NON-SECURE DETENTION GROUP $\begin{array}{l} \textbf{HOMES}-\text{Negotiated Acquisition}-\text{Judgment required in} \\ \text{evaluating proposals}-\text{PIN#}~13010\text{DJJ}000-\text{DUE}~06\text{-}30\text{-}11 \end{array}$ AT 5:00 P.M. - ACS Division of Youth and Family Justice is soliciting applications from organizations interested in operating non-secure detention group homes in New York City. This is an open-ended solicitation; applications will be accepted on a rolling basis until 5:00 P.M. on 6/30/11.

Use the following address unless otherwise specified in notice, to secure, examine or submit bid/proposal documents, vendor pre-qualification and other forms; specifications/ blueprints; other information; and for opening and reading of

bids at date and time specified above.

Department of Juvenile Justice, 150 William Street, 9th Floor,
New York, NY 10038. Patricia Chabla (212) 341-3505, fax: (212) 341-3625, Patricia.chabla@dfa.state.ny.us

d15-j29

OFFICE OF THE MAYOR

CENTRAL INSURANCE PROGRAM

■ INTENT TO AWARD

Services (Other Than Human Services)

CASUALTY/PROPERTY BROKERAGE SERVICES -Negotiated Acquisition - PIN# 00207X0005CNVN001 DUE 06-27-11 AT 11:00 A.M. - The Agency is seeking to extend Citywide Central Insurance Program (CIP) broker insurance contract in order to send out a competitive procurement.

Use the following address unless otherwise specified in notice, to secure, examine or submit bid/proposal documents, vendor pre-qualification and other forms; specifications/ blueprints; other information; and for opening and reading of bids at date and time specified above.

Mayor's Office of Contract Services, 253 Broadway, 9th Floor, New York, NY 10007. Lisa Flores (212) 788-0088 Fax: (212) 788-0052; LFlores@cityhall.nyc.gov

☞ j17

PARKS AND RECREATION

CONTRACT ADMINISTRATION

■ SOLICITATIONS

Construction / Construction Services

PLANTING OF NEW AND REPLACEMENT OF STREET TREES IN MANHATTAN AND THE BRONX -Competitive Sealed Bids – PIN# 8462011C000C10 -DUE 07-11-11 AT 10:30 A.M. - The Bronx and Manhattan, known as Contract #CNYG-1311 PLaNYC. EP: 84611B0208.

Bid documents are available for a fee of \$25.00 in the Blueprint Room, Room #64, Olmsted Center, from 8:00 A.M. to 3:00 P.M. The fee is payable by company check or money order to the City of NY, Parks and Recreation. A separate check/money order is required for each project. The Company name, address and telephone number as well as the project contract number must appear on the check/money order. Bidders should ensure that the correct company name, address, telephone and fax numbers are submitted by your company/messenger service when picking up bid documents.

Use the following address unless otherwise specified in notice, to secure, examine or submit bid/proposal documents, vendor pre-qualification and other forms; specifications/ blueprints; other information; and for opening and reading of bids at date and time specified above.

Parks and Recreation, Olmsted Center, Room 64, Flushing Meadows Corona Park, Flushing, NY 11368. Juan Alban (718) 760-6771, Juan.Alban@parks.nyc.gov

☞ j17

AGENCY PUBLIC HEARINGS ON CONTRACT AWARDS

NOTE: Individuals requesting Sign Language Interpreters should contact the Mayor's Office of Contract Services, Public Hearings Unit, 253 Broadway, 9th Floor, New York, N.Y. 10007, (212) 788-7490, no later than SEVEN (7) BUSINESS DAYS PRIOR TO THE PUBLIC HEARING. TDD users should call Verizon relay services.

DESIGN AND CONSTRUCTION

PUBLIC HEARING

NOTICE IS HEREBY GIVEN that a Contract Public Hearing will be held on Thursday, June 30, 2011, in Spector Hall, 22 Reade Street, Main Floor, Borough of Manhattan, commencing at 10:00 A.M. on the following:

IN THE MATTER of a proposed contract between the Department of Design and Construction of the City of New York and URS Corporation - New York, 1 Penn Plaza, Suite 610, New York, NY 10119, HWMP2020, Design Services for the Reconstruction of 9th Avenue/Gansevoort Area, Borough of Manhattan. The contract amount shall be \$1,798,482.00. The contract term shall be 730 Consecutive Calendar Days from the date of registration. PIN#: 8502011HW0029P; E-PIN#: 85011P0012001.

The proposed consultant has been selected by Competitive Sealed Proposal Method, pursuant to Section 3-03 of the Procurement Policy Board Rules.

A draft copy of the proposed contract is available for public inspection at the Department of Design and Construction, Professional Contracts Section, 30-30 Thomson Avenue, Fourth Floor, Long Island City, New York 11101, from June 17, 2011 to June 30, 2011, excluding Saturdays, Sundays and Holidays, from 9:00 A.M. to 4:00 P.M. Contact Carlo Di Fava at (718) 391-1541.

HEALTH AND MENTAL HYGIENE

■ PUBLIC HEARING

NOTICE IS HEREBY GIVEN that a Contract Public Hearing will be held on Thursday, June 30, 2011, in Spector Hall, 22 Reade Street, Main Floor, Borough of Manhattan, commencing at 10:00 A.M. on the following:

IN THE MATTER of a proposed contract between the Department of Health and Mental Hygiene and the Contractor listed below, to assist the Contractor to purchase an MRI and related equipment for patient diagnosis and treatment services. The contract term shall be from August 9, 2010 to August 8, 2015 with no options to renew.

CONTRACTOR/ADDRESS

Albert Einstein College of Medicine of Yeshiva University 1300 Morris Park Avenue, Bronx, NY 10461

E-PIN# 81611L0301001 PIN# 09CO132901R0X00 **Amount** \$2,000,000

The proposed contractor is being funded through City Council Discretionary Funds Appropriation, pursuant to Section 1-02 (e) of the Procurement Policy Board Rules.

A draft copy of the proposed contract is available for public inspection at the New York City Department of Health and Mental Hygiene, Office of the Agency Chief Contracting Officer, 42-09 28th Street, CN #30A, Long Island City, NY 11101-4132, from June 17, 2011 to June 30, 2011, excluding Studies Studies and Helidays from 1000 A M and 400 RN Saturdays, Sundays and Holidays, from 10:00 A.M. and 4:00 P.M.

HOMELESS SERVICES

PUBLIC HEARING

NOTICE IS HEREBY GIVEN that a Contract Public Hearing will held on Thursday, June 30, 2011, in Spector Hall, 22 Reade Street, Main Floor, Borough of Manhattan, commencing at 10:00 A.M. on the following:

IN THE MATTER of a proposed contract between the Department of Homeless Services (DHS) and FJC Security Services Inc., located at 275 Jericho Turnpike, Floral Park, NY 11001, to extend unarmed security guard services at DHS facilities in Bronx and Manhattan. The contract amount is \$18,004,136,18. The term of the contract will be from July 1, 2011 to June 30, 2012. E-PIN#: 07109X0004CNVN003.

The proposed contractor has been selected by Negotiated Acquisition Extension, pursuant to Section 3-04 (b)(2)(iii) of the Procurement Policy Board Rules.

A draft copy of the proposed contract is available for public inspection at the Department of Homeless Services, 33

Beaver Street, New York, NY 10004, from June 17, 2011 to June 30, 2011, excluding Saturdays, Sunday and Holidays, from $9:00~\rm{A.M.}$ to $5:00~\rm{P.M.}$

IN THE MATTER of a proposed contract between the Department of Homeless Services (DHS) and FJC Security Services Inc., located at 275 Jericho Turnpike, Floral Park, NY 11001, to extend unarmed security guard services at DHS facilities in Brooklyn and Queens. The contract amount is \$11,685,373.95. The term of the contract will be from July 1, 2011 to June 30, 2012. E-PIN#: 07111N0002001.

The proposed contractor has been selected by Negotiated Acquisition Extension, pursuant to Section 3-04 (b)(2)(iii) of the Procurement Policy Board Rules.

A draft copy of the proposed contract is available for public inspection at the Department of Homeless Services, 33 Beaver Street, New York, NY 10004, from June 17, 2011 to June 30, 2011, excluding Saturdays, Sunday and Holidays, from 9:00 A.M. to 5:00 P.M.

☞ j17

SANITATION

PUBLIC HEARING

NOTICE IS HEREBY GIVEN that a Contract Public Hearing will be held on Thursday, June 30, 2011, in Spector Hall, 22 Reade Street, Main Floor, Borough of Manhattan, commencing at 10:00 A.M. on the following:

IN THE MATTER of a proposed contract between the Department of Sanitation, Bureau of Long-Term Export and United States Department of Agriculture Animal and Plant Health Inspection Service, Wildlife Services ("USDA"), 1930 Route 9, Castleton, New York 12033, for North Shore Marine Transfer Station Wildlife Management Services. The term of the contract shall be four (4) years from date of Notice to Proceed, with no renewal options. The contract amount shall not exceed \$700,000. PIN#: 82711RR00038.

The proposed contract is Government-to-Government, pursuant to Section 3-13 of the Procurement Policy Board Rules.

A draft copy of the proposed contract is available for public inspection at the Department of Sanitation's Contract Division, 51 Chambers Street, 8th Floor, Room 806, New York, NY 10007, Monday to Friday, from June 17, 2011 to June 30, 2011, excluding Holidays from 10:00 A.M. to 4:00 P.M.

Anyone who wishes to speak at this public hearing should request to do so in writing. The written request must be received by the Agency within 5 business days after publication of this notice. Written requests should be sent to Ron Blendermann, Agency Chief Contracting Officer at DSNY 51 Chambers Street, Room 801, New York, NY 10007. If the Department of Sanitation receives no written request to speak within the prescribed time, DSNY reserves the right not to conduct the public hearing.

☞ j17

SPECIAL MATERIALS

CITYWIDE ADMINISTRATIVE SERVICES

NOTICE

JVN# 868/2011/87458

Deputy Commissioner (DCAS) M-8/ Chief Citywide Diversity and EEO Officer
Salary: \$98,234 - \$185,000

The New York City Department of Citywide Administrative Services (DCAS) seeks a qualified candidate to lead the Office of Citywide Diversity and Equal Employment Opportunity (OCDEEO). The selected candidate will serve in the in-house title of Chief Diversity and EEO Officer. Under general direction, with a great deal of latitude for independent initiative, judgment and decision making, the Chief Diversity and EEO Officer will be responsible for: designing, implementing and assessing diversity efforts citywide, assisting City agencies in identifying and developing diversity strategies and initiatives to improve recruitment and retention, creating and monitoring enforcement strategies with respect to promulgated policies and procedures; implementing Citywide EEO policies and procedures; providing guidance and advice to agency EEO personnel as necessary; overseeing the compilation of statistical reports required by various federal, state and local agencies, as well as other statistical reports requested by the Commissioner of DCAS and other senior-level officials; administering the training programs of the OCDEEO and identifying areas for training; and developing, conducting and participating in training and briefings designed for senior-level City officials on diversity and equal employment opportunities matters.

The candidate must have a demonstrated ability in the following areas: significant experience with a comprehensive knowledge of the federal, state and local laws and regulations relating to employment opportunities and discrimination; familiarity with investigatory practices and a working knowledge of mediation and alternate dispute practices.

Please visit www.nyc.gov/case for current employees for additional details on JVN 868/2011/87458 Deputy Commissioner (DCAS) M-8/ Chief Citywide Diversity and EEO Officer and search for Job ID#: 87458

The City of New York is an Equal Opportunity Employer

MUNICIPAL SUPPLY SERVICES

NOTICE

OFFICIAL FUEL PRICE SCHEDULE NO. 6693 FUEL OIL AND KEROSENE

CONTRACT NO.	ITEM NO.	FUEL/OIL TYPE		VENDOR	CHANGE	PRICE EFF. 6/13/2011
3087064	1.0	#1DULSB50	CITY WIDE BY TW	METRO FUEL OIL CORP.	0498 GAL.	4.3610 GAL.
3187221	1.0	#2	CITY WIDE BY DELIVERY	METRO FUEL OIL CORP.	+.0470 GAL.	3.1689 GAL.
3187221	4.0	#2 >=80%	CITY WIDE BY DELIVERY	METRO FUEL OIL CORP.	+.0470 GAL.	3.2341 GAL.
3187221	5.0	#2 B100 <=20%	CITY WIDE BY DELIVERY	METRO FUEL OIL CORP.	+.0470 GAL.	3.3586 GAL.
2887301	3.0	#2DLS	P/U	METRO FUEL OIL CORP.	+.0472 GAL.	3.3098 GAL.
2887105	1.0	#2DULS	CITY WIDE BY TW	SPRAGUE ENERGY CORP	+.0510 GAL.	3.3269 GAL.
2887105	1.1	#2DULS	P/U	SPRAGUE ENERGY CORP.	+.0510 GAL.	3.2919 GAL.
2887301	2.0	#2DULS	BARGE ST. GEORGE	METRO FUEL OIL CORP.	+.0510 GAL.	3.4066 GAL.
3187249	7.0	#2DULS >=80%	CITY WIDE BY DELIVERY	CASTLE OIL CORPORATION	N/A GAL.	3.3252 GAL.
3187249	8.0	#2DULS B100 <=20%		CASTLE OIL CORPORATION	N/A GAL.	3.4624 GAL.
3187249	9.0	#2DULS >=80%	P/U	CASTLE OIL CORPORATION	N/A GAL.	$3.2859 \mathrm{GAL}$.
3187249	10.0	#2DULS B100 <=20%	P/U	CASTLE OIL CORPORATION	N/A GAL.	3.4194 GAL.
3187252	15.0	#2DULS	BARGE M.T.F. 111 & ST.	METRO FUEL OIL CORP.	N/A GAL.	3.3293 GAL.
			GEORGE & WI			
2887087	8.0	#2DULSB20	P/U	METRO FUEL OIL CORP.	+.0120 GAL.	3.8805 GAL.
2887159	6.0	#2DULSB5	P/U	METRO FUEL OIL CORP.	+.0412 GAL.	3.4495 GAL.
3087065	2.0	#2DULSB50	CITY WIDE BY TW	SPRAGUE ENERGY CORP.		4.2003 GAL.
2887274	7.0	#2DULSDISP	DISPENSED	SPRAGUE ENERGY CORP.		3.6538 GAL.
2887052	2.0	#4	MANH	RAPID PETROLEUM	+.0762 GAL.	3.0300 GAL.
2887052	5.0	#4	BRONX	RAPID PETROLEUM	+.0762 GAL.	3.0334 GAL.
2887052	8.0	#4	BROOKLYN	RAPID PETROLEUM	+.0762 GAL.	3.0442 GAL.
2887052	14.0	#4	S.I.	RAPID PETROLEUM	+.0762 GAL.	3.0772 GAL.
2887053	11.0	#4	QUEENS	METRO FUEL OIL CORP.	+.0762 GAL.	3.0490 GAL.
2887052	3.0	#6	MANH	RAPID PETROLEUM	+.0957 GAL.	2.9680 GAL.
2887052	6.0	#6	BRONX	RAPID PETROLEUM	+.0957 GAL.	2.9680 GAL.
2887052	9.0	#6	BROOKLYN	RAPID PETROLEUM	+.0957 GAL.	2.9830 GAL.
2887052	15.0	#6	S.I.	RAPID PETROLEUM	+.0957 GAL.	3.0190 GAL.
2887054	12.0	#6	QUEENS	CASTLE OIL CORPORATION	+.0957 GAL.	2.9871 GAL.
2787347	1.0	JETA	FLOYD BENNETT	SPRAGUE ENERGY CORP	+.0441 GAL.	3.9390 GAL.

NOTE: Bio blends from contract 3187221 is calculated using weighted average of item 4 (# 2 Oil), no less than 80% and item 5 (B100), no more than 20%.

Bio blends from contract 3187249 is calculated using weighted average of #2DULS, no less than 80% and #2DULS B100, no more than 20%

Please note that the existing contract for #4 and #6 Heating Oil with Rapid Petroleum will be cancelled effective June 19, 2011 so please set up accounts with Castle Oil Corp. to begin scheduling deliveries for after June 20th. The contract's FMS# is 20111202941. The contract info is as follows: Jay Calderon - Phone: 914-381-6650 - Fax: 914-381-6601 - Email: jayc@castle.us. Jay will be able to speak with the agencies to set up PO's and to gather the appropriate information required for the individual locations.

OFFICIAL FUEL PRICE SCHEDULE NO. 6694 FUEL OIL, PRIME AND START

CONTRACT NO.	ITEM NO.	FUEL/C	OIL	VENDOR	CHANGE	PRICE EFF. 6/13/2011
3087154	1.0	#2	MANH	F & S PETROLEUM CORF	P. +.0470 GAL.	3.2527 GAL.
3087154	79.0	#2	BRONX	F & S PETROLEUM CORF	P. +.0470 GAL.	3.2527 GAL.
3087154	157.0	#2	BKLYN, QUEENS, SI	F & S PETROLEUM CORF	P. +.0470 GAL.	3.3327 GAL.
3087225	1.0	#4	CITY WIDE BY TW	METRO FUEL OIL CORP.		3.4781 GAL.
3087225	2.0	#6	CITY WIDE BY TW	METRO FUEL OIL CORP.	+.0957 GAL.	3.3731 GAL.

OFFICIAL FUEL PRICE SCHEDULE NO. 6695 FUEL OIL AND REPAIRS

CONTRACT NO.	ITEM NO.	FUEL/C	OIL	VENDOR	CHANGE	PRICE EFF. 6/13/2011
3087115	1.0	#2	MANH & BRONX	PACIFIC ENERGY	+.0470 GAL.	3.0781 GAL.
3087115	80.0	#2	BKLYN, QUEENS, SI	PACIFIC ENERGY	+.0470 GAL.	3.0833 GAL.
3087218	1.0	#4	CITY WIDE BY TW	PACIFIC ENERGY	+.0762 GAL.	3.4194 GAL.
3087218	2.0	#6	CITY WIDE BY TW	PACIFIC ENERGY	+.0957 GAL.	3.4260 GAL.

OFFICIAL FUEL PRICE SCHEDULE NO. 6696 GASOLINE

CONTRACT NO.	ITEM NO.	FUEL/C	OIL	VENDOR	CHANGE	PRICE EFF. 6/13/2011
3187093	6.0	E85	CITY WIDE BY TW	SPRAGUE ENERGY CORI	P. +.0173 GAL.	2.8564 GAL.
2887274	6.0	PREM	CITY WIDE BY VEHICLE	SPRAGUE ENERGY CORI	P0060 GAL.	3.6333 GAL.
3187093	2.0	PREM	CITY WIDE BY TW	SPRAGUE ENERGY CORI	P0060 GAL.	3.2938 GAL.
3187093	4.0	PREM	P/U	SPRAGUE ENERGY CORI	P0060 GAL.	3.2147 GAL.
2887274	1.0	U.L.	MANH P/U BY VEHICLE	SPRAGUE ENERGY CORI	P0212 GAL.	3.5106 GAL.
2887274	2.0	U.L.	BX P/U BY VEHICLE	SPRAGUE ENERGY CORI	P0212 GAL.	3.4106 GAL.
2887274	3.0	U.L.	BR P/U BY VEHICLE	SPRAGUE ENERGY CORI	P0212 GAL.	$3.4106 \; \text{GAL}.$
2887274	4.0	U.L.	QNS P/U BY VEHICLE	SPRAGUE ENERGY CORI	P0212 GAL.	3.4106 GAL.
2887274	5.0	U.L.	S.I. P/U BY VEHICLE	SPRAGUE ENERGY CORI		$3.4106 \; \text{GAL}.$
3187093	1.0	U.L.	CITY WIDE BY TW	SPRAGUE ENERGY CORI	P0212 GAL.	3.0994 GAL.
3187093	3.0	U.L.	P/U	SPRAGUE ENERGY CORI	P0212 GAL.	3.0233 GAL.

● j17

HOUSING PRESERVATION & DEVELOPMENT

NOTICE

REQUEST FOR COMMENT REGARDING AN APPLICATION FOR A CERTIFICATION OF NO HARASSMENT

Notice Date: June 10, 2011

15 Brevoort Place, Brooklyn

j8-20

To: Occupants, Former Occupants, and Other Interested Parties

Property: Address A	pplicati	ion # Inquiry Period
70 West 119th Street, Manhattan 192 Lenox Avenue, Manhattan 354 West 123rd Street, Manhattan 24 West 123rd Street, Manhattan 310 West 137th Street, Manhattan 462 West 142nd Street, Manhattan 254 West 121st Street, Manhattan 133 West 118th Street, Manhattan	58/11 59/11 60/11 64/11	May 2, 2008 to Present May 3, 2008 to Present May 5, 2008 to Present May 9, 2008 to Present May 10, 2008 to Present May 11, 2008 to Present May 20, 2008 to Present May 23, 2008 to Present
155 Herkimer Street, Brooklyn 515 Monroe Street, Brooklyn 401 Grand Avenue, Brooklyn 341 Quincy Street, Brooklyn	54/11 56/11 61/11 62/11	May 2, 2008 to Present May 3, 2008 to Present May 11, 2008 to Present May 17, 2008 to Present

65/11 May 23, 2008 to Present

Authority: SRO, Administrative Code §27-2093

Before the Department of Buildings can issue a permit for the alteration or demolition of a single room occupancy multiple dwelling, the owner must obtain a "Certification of No Harassment" from the Department of Housing Preservation and Development ("HPD") stating that there has not been harassment of the building's lawful occupants during a specified time period. Harassment is conduct by an owner that is intended to cause, or does cause, residents to leave or otherwise surrender any of their legal occupancy rights. It can include, but is not limited to, failure to provide essential services (such as heat, water, gas, or electricity), illegally locking out building residents, starting frivolous lawsuits, and using threats or physical force.

The owner of the building identified above has applied for a Certification of No Harassment. If you have any comments or

evidence of harassment at this building, please notify HPD at CONH Unit, 100 Gold Street, 3rd Floor, New York, NY 10038 by letter postmarked not later than 30 days from the date of this notice or by an in-person statement made within the same period. To schedule an appointment for an in-person statement, please call (212) 863-5277, (212) 863-8211 or (212) 863-8298.

j14**-2**1

REQUEST FOR COMMENT REGARDING AN APPLICATION FOR A CERTIFICATION OF NO HARASSMENT

Notice Date: June 10, 2011

To: Occupants, Former Occupants, and Other Interested Parties

Property: AddressApplication #Inquiry Period639 10th Avenue, Manhattan66/11May 23, 1996 to Present

Authority: Special Clinton District, Zoning Resolution \$96-110

Before the Department of Buildings can issue a permit for the alteration or demolition of a multiple dwelling in certain areas designated in the Zoning Resolution, the owner must obtain a "Certification of No Harassment" from the Department of Housing Preservation and Development ("HPD") stating that there has not been harassment of the building's lawful occupants during a specified time period. Harassment is conduct by an owner that is intended to cause, or does cause, residents to leave or otherwise surrender any of their legal occupancy rights. It can include, but is not limited to, failure to provide essential services (such as heat, water, gas, or electricity), illegally locking out building residents, starting frivolous lawsuits, and using threats or physical force.

The owner of the building identified above has applied for a Certification of No Harassment. If you have any comments or evidence of harassment at this building, please notify HPD at CONH Unit, 100 Gold Street, 3rd Floor, New York, NY 10038 by letter postmarked not later than 30 days from the date of this notice or by an in-person statement made within the same period. To schedule an appointment for an inperson statement, please call (212) 863-5277, (212) 863-8211 or (212) 863-8298.

j14-21