
# THE CITY RECORD. OFFICIAL JOURNAL.

VOL. XII.

NEW YORK, MONDAY, AUGUST 4, 1884.

NUMBER 3,402.



APPROVED PAPERS.

Ordinances and Resolutions passed by the Common Council during the week ending August 2, 1884.

Resolved, That permission be and the same is hereby given to George B. Brown to remove the fire-hydrant now in front of No. 12 East Twenty-fourth street, to a position about eighteen inches east of its present location, the work to be done at his own expense, under the direction of the Commissioner of Public Works.

Adopted by the Board of Aldermen, July 21, 1884. Received from his Honor the Mayor, July 28, 1884, without his approval or objections thereto; therefore, as provided in section 75, chapter 410, Laws of 1882, the same became

Resolved, That permission be and the same is hereby given to James Everard to construct a vault in front of his premises, Nos. 8 to 16 East One Hundred and Thirty-third street, both inclu-sive, a distance of five (5) feet six (6) inches beyond the curb-line, and extending along One Hundred and Thirty-third street a distance of one hundred and thirty (130) feet, as shown on the annexed diagram, upon the payment of the usual fee, provided the work be done in a safe, durable and sub-stantial maner, and that the said James Everard stipulates with the Commissioner of Public Works to save the city harmless from any loss of damage that may occur during the progress or subsequent to the completion of the work, to be done at his own expense, under the direction of the Commissioner of Public Works ; such permission to continue only during the pleasure of the Common Council.

Adopted by the Board of Aldermen, July 21, 1884. Received from his Honor the Mayor, July 28, 1884, without his approval or objections thereto; therefore, as provided in section 75, chapter 410, Laws of 1882, the same became adopted.

Resolved, That an improved iron drinking-fountain, for man and beast, be placed on the side-walk near the curb-stone, in front of No. 745 Second avenue, under the direction of the Commis-sioner of Public Works.

Adopted by the Board of Aldermen, June 30, 1884.
 Received from his Honor the Mayor, July 15, 1884, with his objections thereto.
 In Board of Aldermen, July 28, 1884, taken up, reconsidered, as provided in section 75, chapter 410, Laws of 1882, and adopted, notwithstanding the objections of his Honor the Mayor, three-fourths of all the members elected voting in favor thereof.

Resolved, That John F. Gouldsbury be and is hereby appointed a Commissioner of Deeds in and for the City and County of New York, in place of John F. Gouldsbury, whose term of office expired July 27, 1884.

Adopted by the Board of Aldermen, July 28, 1884.

Resolved, That Edward G. Smith be and he is hereby appointed a Commissioner of Deeds in and for the City and County of New York, in place of Edward G. Smith, whose term of office has expired.

Adopted by the Board of Aldermen, July 28, 1884.

Resolved, That Louis V. Fugazy be and he is hereby reappointed a Commissioner of Deeds in and for the City and County of New York. Adopted by the Board of Aldermen, July 28, 1884.

Resolved, That Michael Angerman be and he is hereby reappointed a Commissioner of Deeds in and for the City and County of New York, in place of Michael Angerman, whose term of office has expired.

Adopted by the Board of Aldermen, July 28, 1884.

Resolved, That Thomas J. Curdy be and he is hereby reappointed a Commissioner of Deeds in and for the City and County of New York, whose term of office expired July 21, 1884. Adopted by the Board of Aldermen, July 28, 1884.

Resolved, That Siegmund Rothschild be and he is hereby reappointed a Commissioner of Deeds in and for the City and County of New York, in place of Siegmund Rothschild, whose term of office has expired.

Adopted by the Board of Aldermen, July 28, 1884.

Resolved, That Samuel Freeman be and he is hereby reappointed a Commissioner of Deeds in and for the City and County of New York, in place of Samuel Freeman, whose term of office has expired.

Adopted by the Board of Aldermen, July 28, 1884.

Resolved, That Joseph Weill be and he is hereby reappointed a Commissioner of Deeds in and for the City and County of New York, in place of Joseph Weill, whose term of office expired July 27, 1884.

Adopted by the Board of Aldermen, July 28, 1884.

Resolved, That Maurice Untermyer be and he is hereby appointed a Commissioner of Deeds in and for the City and County of New York, in place of William J. Plunkett, who failed to qualify. Adopted by the Board of Aldermen, July 28, 1884.

Resolved, That William J. Harvey be and he is hereby appointed a Commissioner of Deeds in and for the City and County of New York, in place of George F. Titus, whose term of office has expired.

Adopted by the Board of Aldermen, July 28, 1884.

Resolved, That the vacant lots on the southwest corner of Fourth avenue and Eightieth street be fenced in, under the direction of the Commissioner of Public Works; and that the accompanying ordinance therefor be adopted.

Adopted by the Board of Aldermen, July 21, 1884. Approved by the Mayor, July 28, 1884.

Resolved, That in the matter concerning the erection of the proposed monument or memorial to the late Peter Cooper, that his Honor Mayor Edson, General Egbert L. Viele and the Hon. Orlando B. Potter are hereby appointed an Executive Committee to proceed with the work of raising the necessary funds, with full power to make contracts and do all that may be required to erect said monument.

Adopted by the Board of Aldermen, July 28, 1884. Approved by the Mayor, July 29, 1884.

Resolved, That the Commission for lighting the city be and is hereby requested to cause the streets bounded by Fifty-second street, Fifty-ninth street, Seventy-second street and North river; also Seventy-second street and Ninety-second street, from the Central Park to North river, to be lighted with electric lights.

Adopted by the Board of Aldermen, July 28, 1884.
Received from his Honor the Mayor, July 29, 1884, without his approval or objections thereto: therefore, as provided in section 75, chapter 410, Laws of 1882, the same became adopted.

Resolved, That the Commission for lighting the city be and is hereby requested to cause Grand street, from the East river to Sullivan street, to be lighted with electric lights.

Adopted by the Board of Aldermen, July 28, 1884.
Received from his Honor the Mayor, July 29, 1884, without his approval or objections thereto; therefore, as provided in section 75, chapter 410, Laws of 1882, the same became adopted.

Resolved, That the Commission for lighting the city, viz., the Mayor, the Comptroller and the Commissioner of Public Works, be and is hereby requested to cause Christopher street, from West street to Sixth avenue ; Hudson street, from Houston street to Fourteenth street ; Thirteenth avenue, from Eleventh street to Fourteenth street; West street, from West Eleventh street to Fourteenth street, and Barrow street, from West street to Fourth street, to be lighted with electric lights.

Adopted by the Board of Aldermen, July 28, 1884. Received from his Honor the Mayor, July 29, 1884, without his approval or objections thereto; therefore, as provided in section 75, chapter 410, Laws of 1882, the same became adopted.

Resolved, That the Commission for lighting the city be and is hereby requested to cause Canal street, from Broadway to East Broadway, and Fourth avenue, from Fifth street to Fourteenth street, to be lighted with electric lights.

Adopted by the Board of Aldermen, July 28, 1884. Received from his Honor the Mayor, July 29, 1884, without his approval or objections thereto; therefore, as provided in section 75, chapter 410, Laws of 1882, the same became adopted.

Resolved, That the Commission for lighting the city be and is hereby requested to cause Whitehall street, from Bowling Green to the South Ferry ; Wall street, from Broadway to Wall Street Ferry ; Fulton street, from West street to Fulton Ferry ; Cortlandt street, from Broadway to the Cortlandt Street Ferry ; Liberty street, from Broadway to the ferry of the Central Railroad of New Jersey ; Washington street, from Fulton street to Battery place ; Broad street, from Wall to South street ; Chambers street, from the North to the East river ; Hudson street, from Chambers street to Canal street ; Desbrosses street, from Hudson street to the ferry ; and Canal street, from Broadway to West street, to be lighted with electric lights ; also Barclay street, from Broadway to West street.

Adopted by the Board of Aldermen, July 28, 1884, Received from his Honor the Mayor, July 29, 1884, without his approval or objections thereto; therefore, as provided in section 75, chapter 410, Laws of 1882, the same became adopted.

Resolved, That the Commission for lighting the streets of this city be and is hereby requested to cause Avenue A, from Tenth to Fourteenth street, and First avenue, from Eighth to Fourteenth street, to be lighted with electric lights; also Avenue B, from Tenth to Fourteenth street, and Avenue C, from Eleventh to Fourteenth street.

Adopted by the Board of Aldermen, July 28, 1884. Received from his Honor the Mayor, July 29, 1884, without his approval or objections thereto; therefore, as provided in section 75, chapter 410, Laws of 1882, the same became adopted.

Resolved, That the Commission for lighting the city be and is hereby requested to cause the streets bounded by Fortueth street, Fifty-second street, Seventh avenue and North river, to be lighted by electric lights.

Adopted by the Board of Aldermen, July 28, 1884. Received from his Honor the Mayor, July 29, 1884, without his approval or objections thereto; therefore, as provided in section 75, chapter 410, Laws of 1882, the same became adopted.

Resolved, That the Commission for lighting the city be and is hereby requested to cause Hud-son street, from Canal to Houston street; Varick street, from Canal to Carmine street, and Spring street, from Bowery to North river, to be lighted with electric lights.

Adopted by the Board of Aldermen, July 28, 1884. Received from his Honor the Mayor, July 29, 1884, without his approval or objections thereto; therefore, as provided in section 75, chapter 410, Laws of 1882, the same became adopted.

Resolved, That the Commission for lighting the city be and is hereby requested to cause Cath-arine street, from Chatham Square to the East river, to be lighted with electric lights.

Adopted by the Board of Aldermen, July 28, 1884. Received from his Honor the Mayor, July 29, 1884, without his approval or objections thereto; therefore, as provided in section 75, chapter 410, Laws of 1882, the same became adopted.

Resolved, That the Commission for lighting the city be and is hereby requested to cause the East river water-front, from Grand street to Fourteenth street, to be lighted with electric lights.

Adopted by the Board of Aldermen, July 28, 1884. Received from his Honor the Mayor, July 29, 1884, without his approval or objections thereto; therefore, as provided in section 75, chapter 410, Laws of 1882, the same became adopted.

### 1742

## THE CITY RECORD.

AUGUST 4, 1884.

Resolved, That the Commission for lighting the city be and is hereby requested to cause Hous-ton street, from the East river to the North river, to be lighted with electric lights.

Adopted by the Board of Aldermen, July 28, 1884.
Received from his Honor the Mayor, July 29, 1884, without his approval or objections thereto; therefore, as provided in section 75, chapter 410, Laws of 1882, the same became adopted.

Resolved, That the Commission for lighting the city be and is hereby requested to cause Greenwich avenue, from Sixth avenue to Eighth avenue, to be lighted with electric lights.

Adopted by the Board of Aldermen, July 28, 1884. Received from his Honor the Mayor, July 29, 1884, without his approval or objections thereto; therefore, as provided in section 75, chapter 410, Laws of 1882, the same became adopted.

Resolved, That the Commission for lighting the city be and is hereby requested to cause "Para-dise Park," and Centre street, from Chambers to Broome street, to be lighted with electric lights.

Adopted by the Board of Aldermen, July 28, 1884. Received trom his Honor the Mayor, July 29, 1884, without his approval or objections thereto; therefore, as provided in section 75, chapter 410, Laws of 1882, the same became adopted.

Resolved, That the Commission for lighting the city be and is hereby requested to cause Avenues B and D, from Houston street to Fourteenth street, to be lighted with electric lights.

Adopted by the Board of Aldermen, July 28, 1884. Received from his Honor the Mayor, July 29, 1884, without his approval or objections thereto; therefore, as provided in section 75, chapter 410, Laws of 1882, the same became adopted for the section 75, chapter 410, Laws of 1882, the same became adopted.

Resolved, That permission be and the same is hereby given to Nicholas Murphy to lay a cross-walk across Stone street, opposite No. 6, the work done at his own expense, under the direction of the Commissioner of Public Works; such permission to continue only during the pleasure of the Common Council.

Adopted by the Board of Aldermen, July 28, 1884. Approved by the Mayor, August 1, 1884.

Resolved, That permission be and the same is hereby given to George Waddingham to regulate, grade, set curb and gutter stones and flag the sidewalk in front of his property on Tinton avenue, beginning at the corner of One Hundred and Sixty-fifth street, and extending on Tinton avenue about 145 feet, the work done at his own expense, under the direction of the Commissioners of the Depart-ment of Public Parks ; such permission to continue only during the pleasure of the Common ment or Council.

Adopted by the Board of Aldermen, July 28, 1884. Approved by the Mayor, August 1, 1884.

Whereas, The remains of the late J. A. McGahan, the brilliant and distinguished journalist and

Whereas, The remains of the late J. A. McGahan, the brilliant and distinguished journalist and war correspondent, are now on their way to this country from Europe ; and Whereas, It was through him that the Turkish atrocities in Bulgaria were first made known to the world with the result of accomplishing Bulgarian independence ; and Whereas, It is but fit and proper that suitable honor should be paid to the memory of so noble a friend to humanity and so fearless and gifted a writer ; therefore Resolved, That the Governor's Room, in the City Hall be placed at the disposal of his friends in order that the remains of the distinguished journalist may lie in state preparatory to their removal for final interment.

Adopted by the Board of Aldermen, July 28, 1884. Approved by the Mayor, August 1, 1884.

Resolved, That a lamp-post be erected and a boulevard-lamp be placed thereon and lighted in front of No. 120 Nassau street, under the direction of the Commissioner of Public Works. Adopted by the Board of Aldermen, July 28, 1884. Approved by the Mayor, August 1, 1884.

Resolved, That three lamp-posts be erected, and lamps placed thereon and lighted, on the side of New Church street, between Thames and Rector streets, under the direction of the imissioner of Public Works. vest

Adopted by the Board of Aldermen, July 28, 1884. Approved by the Mayor, August 1, 1884.

Resolved, That Warren street, from Kailroad avenue to Weeks street, be regulated and graded, under the direction of the Commissioners of the Department of Public Parks; and that the accompanying ordinance therefor be adopted.

Adopted by the Board of Aldermen, July 28, 1884. Approved by the Mayor, August 1, 1884.

Resolved, That the roadway of St. Nicholas place, from the south curb-line of One Hundred and Fifty-fifth street to the intersection of St. Nicholas place with the roadway of Avenue St. Nicholas, as laid out on the map or plan passed by the Board of Aldermen, April 4, 1882, and approved by the Mayor, April 11, 1882, except such portion of the said roadway as may be paved under resolution approved by the Mayor, December 18, 1852, permitting certain parties to pave St. Nicholas place with Macadam pavement, from the centre of One Hundred and Fiftieth street to the centre of One Hundred and Fifty-first street, be paved with Macadam pavement with Telford foundation, except that the gutter be paved four feet wide with trap-block pavement and that the space included between the line of the gutter nearest the centre of the avenue, and the crosswalk at the intersecting streets be also paved with trap-block pavement ; and it is also Resolved, That crosswalks be laid across the intersecting streets, the work to be done under the direction of the Commissioner of Public Works ; and that the accompanying ordinance therefor be adopted.

Adopted by the Board of Aldermen, July 28, 1884. Approved by the Mayor, August 1, 1884.

Resolved, That West End avenue, from Seventy-second street to its intersection with the Bou-levard, be regulated, graded, curb-stones set and sidewalks flagged a space four feet wide, where not already done, under the direction of the Commissioner of Public Works ; and that the accompany-ing ordinance therefore be adopted.

Adopted by the Board of Aldermen, July 28, 1884 Approved by the Mayor, August 1, 1884.


Resolved, That the second floor of the building known as "Manhattan Hall," located on the west side of Eighth avenue, near the corner of Fifty-fourth street, known as Nos. 915, 917 and 919 Eighth avenue and No. 305 West Fifty-fourth street, be and is hereby designated as the place for holding the District Court of the City of New York for the Eleventh Judical District, created by chapter 286, Laws of 1884; and the Justice of said Court, when elected, are hereby directed to occupy said premises or so much thereof as may be required for said Court, for the purposes aforesaid, and the Commissioners of the Sinking Fund are hereby requested, and, so far as the Common Council has the power, authorized and directed, to lease the whole or so much of the said "Hall" as may be required for the use and accommodation of the said Court.

Adopted by the Board of Aldermen, July 21, 1884. Received from his Honor the Mayor, August 1, 1884, without his approval or objections thereto; therefore, as provided in section 75, chapter 410, Laws of 1882, the same became adopted.

FRANCIS J. TWOMEY, Clerk of the Common Council.

## HEALTH DEPARTMENT.

Births \* reported during the week ending July 26, 1884.



Marriages \* reported during the week ending July 26, 1884.

COLOR NATIVITY CONDITION SECOND MARR PIRST THIRD WHITER NATIV TOTAL BORT: TOT TON Female. Female. Female. Female. Female. Female. Female Punale Female. Female. Male. 161 147 62 76 2 2 28 1 223 221 221 ... 192 196 25 2 I

\* The returns of births, marriages, and still-births are incomplete


Nativity of those who were Married, and the Parents of the Births and Still-Births, for the week ending July 26, 1884, and those who Died (actual mortality), week ending July 19, 1884.

SED.		De.	ATHS.	Bis	THS.	MARI	RIAGES.	STILL.	BIRTHS.
NATIVITY OF DECEASED.	Country.	Nativity of Father.	Nativity of Mother.	Nativity of Father.	Nativity of Mother.	Nativity of Groom.	Nativity of Bride.	Nativity of Father.	Nativity of Mother.
4	Austria	22	23	6	6	6	5	1	
2	British America	3	5	18	4	3	2		
13 5 89	England	31	24	18	24	8	7		3
5	France	9			5	3 56	3	I	Ĩ
110	Germany Ireland	240	229	175	145	50	57	21	15
119	Italy	225	220	71	10	10	48	9	8
I	Poland	20	*4	20	10	54		3	2
2	Scotland	11	ŝ		17	-		I	1
	Switzerland		2	7	3			**	
612	United States	183	215	193	240	3 62	76		
1	Unknown or not stated	76	75	10				15	23 1
I	West Indies	2	2	3	2			3	
10	Other countries	33	31	60	53	16	12		

Still-Births reported during the week ending July 26, 1884.

		Sex.		Co	LOR.		N	ATIV	ITY (	DF				PEI	dons	OF L	TER	-GE	STAT	ION.		
						F,	ATHE	R.	M	OTHE	R.					MON	тн.					po
TOTAL.	Male.	Female.	Not stated.	White.	Colored.	Native.	Foreign.	Not stated.	Native.	Foreign.	Not stated.	i	2	3	4	5	6	7	8	9	10	Unknown or not stated
57	38	81	1	57		15	39	3	23	33	1		1	1	2	2	5	9	10	27		

Deaths reported during the week ending July 26, 1884.



## AUGUST 4, 1884.

## THE CITY RECORD.

## SANITARY BUREAU, SEVENTH DIVISION-VITAL STATISTICS.

REPORTED MORTALITY \* for the week ending July 26, 1884, together with the ACTUAL MORTALITY for the week ending July 19, 1884.

W. DE F. DAY, M. D., Sanitary Superintendent and Register: SIR-There were 888 deaths reported to have occurred in this city during the week ending Saturday, July 26, 1884, which is an increase of 18, as compared with the number reported the preceding week, and 112 more than were reported during the corresponding week of the year 1883. The actual mortality for the week ending July 19, 1884, was 867, which is 2.2 above the average for the corresponding week for the past five years, and represents an annual death-rate of 33.15 per 1,000 persons living, the population estimated at 1,357,837.

Table showing the Reported Mortality for the week ending July 26, 1884, and the Actual Number of Deaths each day, from the Principal Causes, with the Ages of Decedents, for the week ending July 19, 1884.

METEOROLOGY.	Week ending July 26.	Week ending July 19.		A	CTUA	L NU	MBEI	ROF		week	corre-	corre-	s week									Ace	BY	Unir											EX.
Mean temperature (Fahr.) for the week was. " reading of barometer " " humidity for the week was Number of miles traveled by the wind was Total rain-fall, in inches, for the week	29.816 55	70.1 29.697 56 1,216 1.08		T	HE V	ACH Veek y, Ju	END	ING		during the	ths for the	Deaths in the corre- the past five years.	11	-	1	1	I	1	1	-		101				_		_		-		1	_	-	EX.
	s reported week end- 0, 1884.	s reported week end- 0, 1884.				DAT	Е.			al Mortality ily 19, 1884.	nber of Dea week of 188	mber of week of 1	Death-rate per r, ilation estimated a	year.					5 years.														2		
CAUSES OF DEATH.	Total Deaths during the w ing July 26, 1	Total Deaths during the w ing July 19,	July 13.	July 14.	July 15.	July 16.	July 17.	July 18.	July 19.	Total Actual ending July	Actual nun sponding	Average nu sponding	Annual De (populati	Under 1 ye	I to 2.	2 to 3.	3 to 4.	4 to 5.	Total under	5 to 10.	10 to 15.	15 to 20.	20 to 25.	25 to 30.	30 to 35.	35 to 40.	40 to 45.	45 to 5o.	50 to 55.	55 to 6o.	6a to 65.	65 to 70.	70 and over	Male.	Female.
Total Deaths from all Causes		870	119	118	116	125	127	128	134	867	837	864.8	33.15		74 6t	21	13	10	519	22	5		21			24		25	28		28	21	41	442	425
Total Zymotic Diseases Total Constitutional Diseases		403	62	59	54 28	57	52 28	58 26	52 29	394 168	412	423.8	15.00		0T 3	13	8 I	6	347	12	I	28	I	I	I	3	2	8	38	4	48	5	7	196	198
Total Local Diseases		159 239	30	14 35	20	25	37		39	233		227.6			12	6	4	3	50 90	36		8	6		13 10	6	17					4	4 21	74	94 108
Total Developmental Diseases	255 60	47	5	6	7	7	IO	34 8	10	53	20	38.8			I		1	1	32			2	2	2		I					3	2	7	27	26
Deaths by Violence	15	22	4	4	I	4		2	4	19	33	29.0								I	I	I		I	2	3	2	1	2	I			2	16	3
Small-pox	••	**	1						8		18	1.8			16																				100
Measles Scarlatina.	33	31	6	4	2	4	3	7		34 11	10	17.8			IO	4	2	I	34	**	**	••											••	25	9
Diphtheria	01 01	11 15		"I	2	1 1	35	2	**	15	II	18.6			3	4	i	3	II	3 4	::					2					**			6	5
Membranous Croup	9	15	3 2		1.	2	I		ī	6	7	7.4			3		3		6														**	9	3
Whooping Cough	14	10	ĩ		3	2	I	I	3	II	II	9.2	.42	7	3		1		10	I							31							4	7
Erysipelas	5	I				I	I		**	2	2	2.0							I									••			I			I	Í
Typhus Fever		T	**			I	++			I		1.2														••				••	**	**		I	
Yellow Fever		**	**									5.6	.19						"i	**		••						••	••	**	••	**	15		
Typhoid Fever Cerebro-Spinal Fever Remittent, Intermittent, Typho-Malarial, Congestive and Simple Continued Fevers.	10 5	5	2	::	·	·		1 I		3	4	5.6	.11		T		1		2	·:-		I	I						••	1	••		**	3	2
Remittent, Intermittent, Typho-Malarial,	2	3								-		3														•• }					••	**	**	2	-
Congestive and Simple Continued Fevers.	11	8	r	2			2	I	1	7	11	12.4	.27	I	I	I	20		3							I		T	r			I.		2	5
Puerperal Diseases	11	5	I	**		I	2	4	x	.9	7	5.6	+34		**							2	2	2		1	2						** 1		0
Diarrhœal Diseases	252	295	44	48	44	41	32	42	35	286	315	315.2			33	3		I	260	3	1	I	••			T	I		2	3	3	4	7	136	150
Inanition, Want of Breast Milk, etc	46	8	3	3			2	1	Ť	9	0 3	7.2		9			**	**	9		**	**			••		**	11				**		2	7
Rheumatism and Gout	4	3	·:- 1	1	**	**				ĩ	3	3.6					12			**					1	1	••		••	••	×			1	I
Cancer	15	10	3	3	3	2	3	3	I	181	13	12.8				1.1								τ		2	2	<b>T</b>	2		2		2		11
Phthisis Pulmonalis	IOI	84	9	5	19	16	18	15	20	102	IOI	91.2					I		5	1						9	14	7	6	7	6	3		48	54
Bronchitis	13 38	16	5	4	I	I	2	3	3	19	II	15.2		6	3	I	I		11	44	I	1				I	I		I				3	II	8
Pneumonia		34	2	5	6	6	4	3	7	33	23 25	27.4	1.26	10	4	r	1	2	18	I		••	2		2		2	2	1	**	I	**	2	20	13
Heart Diseases	29 2	19	4	4	2	3	3	2 I	7	23	-5 I	23.0	·95							2	I	2	1		1	I	T	3	5	x	2	2	I	14	11
Marasmus-Tabes Mesenterica and Scrofula	43	39	4	6	5	5	5	5	8	38	22	24.4	1.45		3			I	38								â   .				. 1				22
Hydrocephalus and Tubercular Meningitis.	12	14	i		I	2	2	2		8	6	12.8	·31 .69	5		2			7	I														5	3
Meningitis and Encephalitis	19	17	3	2		2	2	4	5	18	23	17.8			**	2	I		13	I			I.			2				Σ.				IO	8
Convulsions Direct Effect of Solar Heat	4		I	3		T	1			6	10	14.8	.23	3	3	**	12		6							•	3 .			• •				2	4
Apoplery	2 13	I	*: 1	I	 I	**		"I	I	11	8	8.6	.42	· *		::	1		I	**									T ·	2 '	· · ·		1	26	12
Apoplexy All Diseases of the Brain and Nervous System	57	14 54	17	10	3	300	7	8	9		67	71.4	1.99	18	4	2	2		26	 I					i ·				T			4	4		5 21
Cirrhosis of Liver and Hepatitis	7	10	2	I		2	2	I		52 8	9	5.6	.31																			ī	I	2	6
Enteritis, Gastro-Enteritis, Peritonitis, and																																			1
Gastritis	33 48	35	2	4	3	5	6	6	4	30	37	32.0 28.6	1.15	22	I	1	**		24		I			1.								••			16
Bright's Disease and Nephritis	48	40	3	5	6	3	7	8	7	39	22 I	4.2	1.49	1 2	**	••		I	2	I		••				2	3	6	5		2	3	5	19	20
Premature and Preternatural Births	4 27	3 22	3	1 4	4	1	5	4	5	25	13	16.4	.95	25			**		3 25						:1:				•	1		** 1	**	-6	2
Surgical Operations	1	**	3								Ĩ	.2							->							: []						11			3
Deaths by Suicide	4	5		2		I			I	4	4	3.8	.15																				I	3	I
Deaths by Drowning	4	4	3					I		4	9	7.2	.15																					4	
(Under I vear)	360	420	55	60	58	59		6 <b>r</b>		398	356	383.4	15.22																						
Deaths in Children 2 years	433 480	489	69 76	72 76	58 63 65	72 84	60	70	09			486.4	18.16			••																			
( " 5 years	480	540	70	70	05	64	69	75	74	519	479	343.0	19.85		**	**				**							1. 1.								

\* Refers to the number of death certificates received.

	Area	N.	TINA Fev Fev Oth	YOL ER, D ER, I IER I	RK IPHT TVPI DIARI ZYMO	DEA HERLI HUS RHCEA TIC I	FRO THS A, C FEVI L M/ DISEA	FROM ROUP ER, LADI SES.	MAL	ALL-H HOOM	OX, ING FE BRO-S	MEA Cou VERS PINA	SLES, GH, S, PI L FE	SCA TYP UERP VER,	HOID ERAL AND	Causes.	exclusive of those in Public Institutions,	Wards), Census of 1880.	
WARDS.	IN ACRES.	Small-pox.	Measles.	Scarlatina.	Diphtheria.	Croup.	Whooping Cough.	Typhus Fever.	Typhoid Fever.	Malarial Fevers.	Puerperal Fever.	All Diarrhocal Diseases.	Cerebro-Spinal Fever.	Other Zymotic Diseases	Total Deaths from Zymotic Diseases.	Total Deaths from all (	Total Deaths, exclusiv those i	Total Population (in W	Remarks.
econd hird fifh xth ighth ighth inth eventh	154 81 95 83 168 86 198 183 322 110 196		·····2411212			··· ··· ···						2 : : 26 2 0 2 14 10 2 14 14			4  5 10 7 15 5 17 28 17	8 1 2 14 15 19 30 16 37 44 39	7 1 14 14 18 30 16 34 44 33	1,039 1,608 3,582 21,015 16,134 20,193 50,066 35,880 54,593 47,553 68,779	Castle Garden and Emigrant Depot, 1: U. S. Marine Hospital (Bedloe's Island), -; First Precinct Statuon, Twenty-seventh Precinct Station, -; House of Relief, réo Chambers street, -; Newsboys' Lodgings, Fourth Precinct Station, -; Mission Home, -; St. James' Home, -; Salber Home, -, Fifth Precinct Station, -; Thinty Informary, 50 Varies street, :, N. V. Dispensary, City Prison, :; Home of Industry, -; Centre Street Dispensary, N. V. Dispensary, -, - Eighth Precinct Station, -; Debarda Day Nursery, -; Nursery and Child's Protectory, East Broadway, - Eighth Precinct Station, -; Debarda Day Nursery, -; Nursery and Child's Protectory, East Broadway, - Eighth Precinct Station, -; Debarda Day Nursery, -; St. Clement's Mission, -; Jefferson Market Prison, -, Essex Street Prison, -; Tenth Precinct Station, -; Ludlow Street Jail, - Reception Hospital, 5; Bleventh Precinct Station, -; Soldiers' Retreat, -; N. Y. City Asylum for the Insane, 5; Colored Orphan Asylum, -; Ward's Island, z; Blooming's Bloomingdale Lunatic
velfth	5,504.13		4	1	2	1	3		1	1		41		5	59	124	82	81,802	Insane, 5: Colored Orphan Asylum, -; Ward's Island, 2; Kandall's Island, 22: Bloomingdie Lunatic Asylum, -; SL Joseph's Asylum, -; House of Refuge, -; House of Mercy, -; Lidot Asylum, Randall's Island, -: Union Home and School, -; House of Good Shepherd, -; Deaf and Dumb Asylum, -; N.Y. Juvenile Asylum, -; Homeopathic Hospital, 6: Home for Aged and Infirm Hebrews, -; Sheltering Arms, -; St. Luke's Home, -; Magdalene Convent, -; St. Joseph's Hospital, 3: Old Ladies' Home,
hirteenth fiteenth xteenth yventeenth ighteenth	107 96 198 348.77 331 449.89		4 1 2 1				1700					10 5 11 10 30 15			14 7 12 12 34 18	27 14 22 23 64 33	27 14 22 22 64 29	37.797 30,172 31,873 52,186 104,895 66,610	R. C. Orphan Asylum, -; Lying-in-Asylum, -; Fourteenth Precinct Station, -; House of Mercy, Midnight Mission, -: N. Y. Juvenile Asylum, -; Mission of Immondulty Viscient, Efforenth Persident Station
ineteenth	1,480.60		7	I	2		I		3			49	x	2	66	153	101	158,108	<ul> <li>Samarian Home for the Aged, -: St. Joseph's Home for the Aced, -: Frem: Hospial, :: House for the bland Home of the Holy Comfort, -: Eye and Eur Infirmary, -: Sventement Precinct Station,</li></ul>
ventieth	444						1					11		I	14	42	41	86,023	Infirmary, -; Baptist Home, -; Dominican Convent, -; Presbyterian Home,
venty-first	411									I		10		2	13	49	24	66,538	(Bellevue Hospital, 24; in Ambulances, -; Ophthalmic Hospital, -; Peabody Home for the Aged, -; St.)
enty-second	1,529.42		2	3			1		1	1		14		2	24	56	52	111,605	Roosevelt Hospital, 3: Old Ladies' Home,1: New York Infant Asylum, -; Twenty-second Precinct Station,-;
	4,267.023				I		2					6			9	22	21	28,338	Thirty-third Precinct Station, -: Old Gentlemen Unsectarian Home -: St. Vincent de Paul's Nursery, t
and the second	8,050.323											4			4	13	9	13,288	[ House of Rest for Consumptives, 4: Home for Incurables, -; Thirty-fourth Precinct Station, -; Thirty- fifth Precinct Station, -; Peabody Home, -; St. Stephen's Home, -; St. Joseph's Institute for Deaf Mutes, -)
Totals	24.803.156		34		15	6		-	5	7		286	3	15	394	G67	719	1,206,577	Total mortality in Public Institutions

1743

1744

### EXECUTIVE DEPARTMENT.

## MAYOR'S OFFICE, NEW YORK, May 8, 1884.

NEW YORK, May 5, 1584. 1 In pursuance of the ordinances, approved April 30, 1877, and June 1, 1877, each of which is entitled "An ordinance to prevent the danger of hydrophobia to any of the inhabitants of the City of New York," notice is hereby given that all dogs found at large in the City of New York on and after June 1, 1584, contrary to such ordi-nances will be seized and disposed of as provided therein.

therein. The Dog Pound at the foot of Sixteenth street, East river, is hereby designated as the place where dogs so captured must be delivered to the Keeper thereof. The pound will be open from eight o'clock A. M. until five o'clock r. M. daily, Sundays excepted, on and after the first day of June next. FRANKLIN EDSON, Mayor.

## MAYOR'S OFFICE-BUREAU OF LICENSES, NEW YORK CITY, August 2, 1884.

Number of licenses issued and amounts received therefor for the week ending Friday, August 1, 1884 :

DATE.	NUMBER OF LICENSES.	AMOUNT.					
26, 1884	10	\$517 25					
28, "	. 63	155 00					
29, "	31	8o 50					
30, "	41	639 00					
31, "	. 34	55 25					
st I, "	30	87 75					
Totals	. 209	\$1,534 75					

Mayor's Marshal.

### OFFICIAL DIRECTORY.

STATEMENT OF THE HOURS DURING WHICH all the Public Offices in the City are open for business, all the Public Offices in the City are open for busin and at which each Court regularly opens and adjourn well as of the places where such offices are kept and Courts are held; together with the heads of Departm and Courts.

Resolved, That in consideration of the extreme heat of the weather, and the fact that very little, if any, business is transacted in the public offices after 12 o'clock, M. on Saturdays, during the summer season, the various public offices of the city, except those specially by law required memory of the second the second the second second regime month of June, July and August, 1884, Adopted by the Board of Aldermen, May 19, 1884, Approved by the Mayor, June 2, 1884, FP AVCIS L TWOMPEY FRANCIS J. TWOMEY, Clerk Common Council.

EXECUTIVE DEPARTMENT. Mayor's Office. NO. 6 City Hall, 10 A. M. 10 3 F. M. FRANKLIN EDSON, Mayor ; William E. Lucas, ecretary ; Augustus Walsh, Chief Clerk. Mayor's Marshal's Office. Nayor F Sarpad & Office. No. City Hall, 9.4. M. to 4.F. M. George A. McDermorr, Forst Marshal. *Permit Bureau Office.* No. 13½ City Hall, 9.4 M. to 4.F. M. HENRY WOLTMAN, Registrar.

COMMISSIONERS OF ACCOUNTS. No. 7 County Court-house, 9 A. M. to 4 P. Geo. Edwin Hill, Andrew B. Martin,

AOUEDUCT COMMISSIONERS. Room 78, Tribune Building, 9 A. M. to 5 P. M. THE MAYOR, President ; JAMES W. MCCULLOH, Sec-retary ; BENJAMIN S. CHURCH, Chief Engineer.

LEGISLATIVE DEPARTMENT. Office of Clerk of Common Council. No. 8 City Hall, 10 A. M. to 4 F. M. WILLIAM P. KIRK, President Board of Aldermen. FRANCIS J. TWOMEY, Clerk Common Council. City Library. No. 12 City Hall, 10 A. M. 10 4 P. M.

Commissioner's Office. No. 77 Chambers street, o. A. M. to a F. M. HURBET O. THOMYSON, Commissioner's FREDERICK H. HAMLIN, Deputy Commissioner. DEPARTMENT OF PUBLIC WORKS.

Bureau of Chief Engineer No. 31 Chambers street, 9 A. M. to 4 P. M ISAAC NEWTON, Chief Engineer.

Bureau of Water Register. No. 31 Chambers street, 9 A. M. to 4 P. M. JOHN H. CHAMBERS, Register. Bureau of Street Improvements.

No. 31 Chambers street, 9 A. M. to 4 P. M. GE A. JEREMIAH, Superintendent.

Engineer in Charge of Sewers. No. 31 Chambers street, 9 A. M. to 4 P. M. STEPHENSON TOWLE, Engineer-in-Charge. Bureau of Repairs and Supplies.

No. 31 Chambers street, 9 A. M. to 4 P. M THOMAS H. MCAVOV, Superintendent.

Bureau of Water Purveyor. No. 31 Chambers street, 9 A. M. to 4 P. M. DAVID L. SMITH, Water Purveyor.

Вичеан of Lamps and Gas. No. 31 Chambers street, 9 л. м. to 4 Р. м. Sтернен McCorenice, Superintendent. Bureau of Streets.

No. 31 Chambers street, 9 A M. to 4 P. M. JAMES J. MOONEY, Superintendent.

## THE CITY RECORD.

Bureau of Incumbrances. No. 31 Chambers street, 9 A. M. to 4 P. M JOSEPH BLUMENTHAL, Superintendent. Keeper of Buildings in City Hall Park. MARTIN J. KEESE, City Hall.

FINANCE DEPARTMENT.

Comptroller's Office. Nos. 19 and 20 New County Court-house, 9 A. M. to 4 P. M. S. HASTINGS GRANT, Comptroller; RICHARD A. STORKS, Deputy Comptroller. Auditing Bureau.

Muditing Bureau. No. 19 New County Court-house, 9 A. M. to 4 P. M. WM. J. LYO. Auditor of Accounts. DAVID E. AUSTEN, Assistant Auditor.

Bureau for the Collection of Assessments and Arrears of Taxes and Assessments and of Water Rents.

No. 5 New County Court-house, 9 A. M. to 4 P. M. ARTEMAS S. CADY, Collector of Assessments and Clerk of Arrears. Bureau for the Collection of City Revenues and of Markets.

No. 6 New County Court-house, 9 A. M. to 4 P. M FRANCIS TOMES, Collector of the City Revenue Superintendent of Markets.

Bureau for the Collection of Taxes. First floor Brown-stone Building, City Hall Park. MARTIN T. McMAHON, Receiver of Taxes : ALFRED VIEDENERG, Deputy Receiver of Taxes.

Bureau of the City Chamberlain No. 18 New County Court-house, q A. M. 10 4 F. M. HENRY B. LAIDLAW, City Chamberlain. Office of the City Paymaster.

Room 1, New County Court-house, 9 A. M. to 4 P. M. MOOR FALLS, City Paymaster.

LAW DEPARTMENT.

LAW DEPARTMENT. Office of the Connect to the Corporation. Staats Zeitung Building, third floor, 9 a. M. to 5 F. M. aturdays, 9 A. M. to 4 F. M. E. HERRY LACOME, Counsel to the Corporation INDREW T. CAMPBELL, Chief Clerk.

Cffice of the Public Administrator. No. 49 Beckman street, 9 A.M. to 4 P.M. ALGERNON S. SULLIVAN, Public Administrator Office of the Corporation Attorney.

No. 49 Beekman street, 9 A. M. to 4 P. M. WILLIAM A. BOYD, Corporation Attorney.

POLICE DEPARTMENT.

Central Office. No. 300 Mulberry street, 9 A. M. to 4 P. M. STEPHEN B. FRENCH, President: SETH C. HAWLEY, Chief Clerk ; JOHN J. O'BRIEN, Chief Burcau of Elections.

DEPARTMENT OF CHARITIES AND CORREC-TION.

Central Office. No. 66 Third avenue, corner Eleventh street, 8.30 A. M to 5.30 P. M. JACOB HESS, President, GEORGE F. BRITTON, Secre-tary.

FIRE DEPARTMENT.

Office hours for all except where otherwise noted from A. M. to 4 P. M. Saturdays, to 3 P. M. *Headquarters*. Nos. 153 and 157 Mercer street. CORNELIUS VAN COTT. President ; CARL JUSSEN, Sec-eary.

retary. Bureau of Chief of Department. CHARLES O. SHAY, Chief of Department.

Bureau of Inspector of Combustibles. PETER SEERY, Inspector of Combustibles. Bureau of Fire Marshal.

GEORGE H. SHELDON, Fire Marshal. Bureau of Inspection of Buildings. WM. P. ESTERBROOK, Inspector of Buildings.

Attorney to Department. WM. L. FINDLEY, Nos. 155 and 157 Mercer street

Fire Alarm Telegraph. J. ELLIOT SMITH, Supernitendent of Telegraph, Nos. 755 and 157 Mercer street. Central Office Fire Alarm Telegraph open at ali hours.

Repair Shops. Nos. 128 and 130 West Third street. JOHN CASTLES, FOREMAN-in-Charge, 8 A. M. to 5 P. M.

ggth street, between gth and roth avenues. SEPH Street, between gth and roth avenues. SEPH SHEA, Foreman-in-Charge. pen at all hours.

HEALTH DEPARTMENT. No. 307 Mott street, 9 A. M. to 4 F. M. Alexander Shaler, President; Emmons Clark, cretary.

DEPARTMENT OF PUBLIC PARKS. No. 36 Union Square, 9 A. M. OBLEC FARMS. No. 36 Union Square, 9 A. M. OA F. M. EDBERT L. VIELE, President . EDWARD P. BARKER, Scretary. *Util and Topographical Office.* Arsenal, edit street and starwence, 9 A. M. to 3 p. M. Office of Superintendent of 23a and 24th Wards.

145th street and 3d avenue, 9 A. M. to 5 F. M.

DEPARTMENT OF DOCKS. Nos. 117 and 119 Duane street, 9 A. M. to 4 P. M LUCIUS J. N. STARK, President; JOHN T. CUMING, Secretary. Office hours from  $g \in M$ . to  $g \neq M$ . daily, except Satur-days; on Saturdays as follows: from September 15 to June 15, from  $g \in M$ . to  $g \in M$ . from June 15 to Septem-ber 15, from  $g \in M$ . to a M.

DEPARTMENT OF TAXES AND ASSESSMENTS. Startz elium Building, Tryon Row, 9 A.M. 104 P.M. Saturdays, 9 r.M. THOMAS B. ASTEN, President; FLOVD T. SMITH, Secretary

Office Bureau Collection of Arrears of Personal Taxes Brown-stone Building, City Hall Park, 9 A. M. to 4 F. M. CHARLES S. BEARDSLEY, Attorney; WILLIAM COM-ERFORD, Clerk.

DEPARTMENT OF STREET CLEANING. and 32 Park Row, "World" Building, Roo

37 and 38 Park Row, "World" Building, Rooms 8 and 9, 9 A. M. to 4 P. M. JAMES S. COLEMAN, Commissioner: A. H. ROGERS, Deputy Commissioner: M. J. MORRISSON, Chief Clerk.

BOARD OF ASSESSORS. Office, City Hall, Room No. 125, 9 A. M. to 4 P. M. JOHN R. LYDECKER, Chairman; WM. H. JASPER, Secretary.

AUGUST 4, 1884.

DEPARTMENT OF DOCKS, 117 AND 119 DUANE STREET, NEW YORK CITY.

DEPARTMENT OF DOCKS.

NOTICE TO MARINERS IN THE PORT OF NEW YORK, PILOTS, AND ALL OTHERS TO WHOM IT MAY CONCERN.

PLEASE TAKE NOTICE THAT THIS DEPART-ment has placed off the Battery and south of Pier, new r, North river, two wooden floats or buoys, cubical in shape, six feet on each side, painted black, and anchored on a line bearing S. 7½° east from southwest correr of Pier, new 1, North river, the first float being anchored about 200 feet and the second about 335 feet distant therefrom.

out 200 rea reefrom. By order of the Board. JOHN T. CUMING, Secretary.

WANTED-AN ASSISTANT ENGINEER, ONE conversant with Whar and Pier Construction in all its details preferred. Apply, with references as to ability, etc., to the Department of Docks, Nos. 117 and 19 Duane street, New York.

DEPARTMENT OF PUBLIC PARKS.

PUBLIC NOTICE IS HEREBY GIVEN THAT the several plans, as presented to the Department of Public Parks, for the erection of a bridge over the Harlem river above the High Bridge, are now on exhi-bition at the offices of the Department, 50 Union Square. All persons interested in these plans and the erection of the proposed bridge are invited to examine the same. By order of the Department of Public Parks.

FIRE DEPARTMENT.

HEADQUARTERS FIRE DEPARTMENT, CITY OF NEW YORK, 155 & 157 MERCER STREET, 155 WE YORK, NOV. 21, 1883. NOTICE IS HEREBY GIVEN THAT THE Board of Commissioners of this Department will business. By order at

DEPARTMENT OF PUBLIC CHAR-ITIES AND CORRECTION.

DEPARTMENT OF PUBLIC CHARITIES AND CORRECTION, 1 No. 66 THIRD AVENUE.

TO CONTRACTORS.

PROPOSALS FOR GROCERIES, DRY GOODS, AND PAINT.

SEALED BIDS OR ESTIMATES FOR FURNISH-

GROCERIES.

Ing GROCERIES.
 4,000 pounds Dairy Butter, sample on exhibition, Thursday, August 4, 1884.
 500 poet Regs. all to be candled.
 500 pounds net per barrel.
 500 pounds net per barrel.
 500 pounds ent per barrel.
 500 pounds.
 500 constant enter barrel.
 500 pounds.
 500 pounds

PAINTS.

000 pounds pure White Lead, ground in oil, and equal to Atlantic Mills, 40-1005, 80-308, 80-258.

DRY GOODS. 15,000 yards Brown Muslin. 2,000 yards Light Calico. 100 gross Cotton Laces. 25 dozen Spool Cotton, No. 50. 24 dozen Shoe Brushes. 40 gross Matches.

CORNELIUS VAN COTT, President. HENRY D. PURROY, RICHARD CROKER, Commissioners

By order of

CARL JUSSEN, Secretary.

CITV OF NEW YORK, DEPARTMENT OF PUBLIC PARKS, 36 UNION SQUARE, April 4, 1884.

E. P. BARKER,

BOARD OF EXCISE.

Corner Bond street and Bowery, 9 A. M. to 4 P. M. Nicholas Haughton, President; John K. Perley, Secretary and Chief Clerk.

SHERIFF'S OFFICE. Nos. 3 and 4 New County Court-house, 9 A. M. to 4 P. M. ALEXANDER V. DAVIDSON, Sheriff : JOEL O. STEVENS, Under Sheriff : DAVID MCGONIGAL, Order Arrest Clerk,

REGISTER'S OFFICE. East side City Hall Park, 9 A. M. to 4 P. M. JOHN REILLY, Register; J. FAIRFAX MCLAUGHLIN Deputy Register.

COMMISSIONER OF JURORS. No. 17 New County Court-house, 9 A.M. to 4 P. M. GEORGE CAULFIELD, Commissioner ; JAMES E. CONNER, Deputy Commissioner.

COUNTY CLERK'S OFFICE. Nos. 7 and 8 New County Court-house, 9 A.M. 10 4 P.M. PATRICK KEENAN, County Clerk; H. S. BRATTIE, Deputy County Clerk.

DISTRICT ATTORNEY'S OFFICE. Second floor, Brown-stone Building, City Hall Park, 9 A. N. to 4 P. M. PERER, DUNNY, District Attorney; HUGH DONNELLY, Chiet Clerk.

THE CITY RECORD OFFICE. And Bureau of Printing, Stationery, and Blank Books. No. 2 City Hall, 8 A.M. to 5r. M., except Saturdays, on which days 8 A.M. to 3 r. M., except Saturdays, on "TH" MAS COSTIGAN, Supervisor : R. P. H. ABELL, Book-heneror.

CORONERS' OFFICE.

Nos. 13 and 15 Chatham street, 8 a. M. to 5 p. M. Sun-days and Holidays, 8 a. M. to 10 30 p. M. PHILLI MERICE, FERDINAND LEVY, BERNARD F MAR-TIN and WILLIAM H. KENNEDY, Coroners . JOHN T. TOAL, Cleft of the Board of Coroners.

### SUPREME COURT.

SUPREME COURT. Second Borr, New County Court-house, 10½ A. M. to 3 F. M General Term, Room No. 9. Special Term, Room No. 10. Chambers, Room No. 17. Circuit, Part II., Room No. 13. Circuit, Part II., Room No. 13. Circuit, Part III., Room No. 15. Judges Private Chambers, Room No. 15. Moan Davis, Chief Justice: PATEICK KEENAN, Clerk.

### SUPERIOR COURT.

SUPERIOR COURT. Third floor, New County Court-house, 11 A. M. General Term, Room No. 33. Chambers, Room No. 33. Chambers, Room No. 33. Part L, Room No. 34. Part L, Room No. 35. Part J, Room No. 35. Judges 'Private Chambers, Room No. 30. Naturalization Bureau, R Jon

COURT OF COMMON PLEAS. Third floor, New County Court-house, 11 A. M. Assignment Bureau, Room No. 23, 9 A. M. to 4 P. M. Clerk's Office, Room No. 22, 9 A. M. to 4 P. M. General Term, Room No. 24, 11 o'clock A. M. to ad-urpropert Journment. Special Term, Room No. 21, 11 o'clock A. M. to adjourn-ment. Chambers, Room No. 21, 10.30 o'clock A. M. to ad-

Channers, Room No. 25, 16 30 GUOCK A. M. to adjournment. Part I., Room No. 25, 11 o'clock A. M. to adjournment. Part II., Room No. 26, 11 o'clock A. M. to adjournment. Part III., Room No. 27, 11 o'clock A. M. to adjournment. Naturalization Bureau, Room No. 23, 9 A. M. to 4. M. CHARLES P. DALY, Chief Justice; NATHANIBL JARVIS. ., Chief Clerk. Ir.

### COURT OF GENERAL SESSIONS.

COURT OF GENERAL SESSIONS. No. 32 Chambers street. Parts I. and II. Court opens at rt o'clock A. M. FREURENCE SAVTH, Recorder ; HENRY A. GLORE-SLERVE and RUPES B. CONNO, Judges of the said Court. Terms, first Menday each month. JOIN SYARKS, Clerk. Office, Room No. 11, 10 A. M. till F. M.

### CITY COURT .- CITY HALL.

General Term, Room No. 30. Trial Term, Part L, Room No. 30. Part III, Room No. 15. Specal Term, Chambers, Room No. 37, 107.5 M, 104.F.M. Grenk Office, Room No. 16, City Hall, 9.4. M, 104.F.M. Grenk Office, Room No. 16, City Hall, 9.4. M, 104.F.M.

### OYER AND TERMINER COURT.

New County Court-base, second floor, southeast cor-ner, Room No. 13. Court opens at ro\$/ o'clock a. M. Cleck's Office, Brown-stome Building, City Hall Park, second floor, northwest corner, Room No. 11, ro A. M. ill a F. M.

<text><text><text><text><text><text><text><text><text> COURT OF SPECIAL SESSIONS. At Tombs, corner Franklin and Centre streets, Daily at 10:30 A.M., excepting Saturday, Clerk's Office, Tombs, DISTRICT CIVIL COURTS

First District—First, Second, Third, and Fifth Wards, uthwest corner of Centre and Chambers streets. Michaen. Norros, Justice. Clerk's office open from 9 A. M. to 4 F. M.

Second District—Fourth, Sixth, and Fourteenth Wards orner of Pearl and Centre streets, 9 A. M. to 4 P. M. CHARLES M. CLANCY, Justice.

Third District-Ninth and Fifteenth Wards, southwest corner Sixth avonue and West Tenth street. Court open daily (Sundays and legal holidays excepted, from 9 A. M. 560 Key W. PARKEN, Justice.

Fourth District—Tenth and Seventeenth Wards, No. 30 First street, cor. Second avenue. Court opens, 9 A. M. daily; continues to close of business. ALFRED STRCKLER, Justice.

<text><text><text><text><text><text><text><text>

tion of the Commissioners of Automation Correction. The form of the agreement, including specifications, and showing the manner of payment, can be obtained at the office of the Department.

he office of the Department. Dated New York, August 4, 1884. JACOB HESS. HERRY H. PORTER, THOMAS S. BRENNAN, Commissioners of the Department of Public Charrites and Correction

DEPARTMENT OF PUBLIC CHARITIES AND CORRECTION No. 66 THIRD AVENUE, NEW YORK, August 1, 1884.

INW TORK, AUGUST, 1834. ) IN ACCORDANCE WITH AN ORDINANCE OF the Common Council, "In relation to the burial of strangers or unknown persons who may die in any of the public institutions of the City of New York," the Com-missioners of Public Charities and Correction report as follows:

missioners of Public Charities and Correction report as follows: At Workhouse, Blackwell's Island—John Gilson; com-mitted July 7, 188,. At Homeopathic Hospital, Ward's Island—Pasquah Faro; aged as years; 5 feet z inches high; black eyes hack vest, gray pants, brogan shoes, cloth cap. black vest, gray pants, brogan shoes, cloth cap. Thomas Masterson; aged do years; 5 feet z inches high; brown hair and eyes. Had on when admitted black suit of clothes, congress gaiters, brown Derby hat. Charles Bohensky; aged 77 years; 5 feet z inches high; gray hair; blue eyes. By order,

By order,

G. F. BRITTON, Secretary.

## DEFARTMENT OF PUBLIC CHARITIES AND CORRECTION, No. 66 THIRD AVENUE, New York, July 19, 1884.

I N ACCORDANCE WITH AN ORDINANCE OF the Common Council, "In relation to the burial or strangers or unknown persons who may die in any of the public institutions of the City of New York," the Com-missioners of Public Charities and Correction report as

At Charity Hospital, Blackwell's Island-Mary Kelly ; aged 45 years : 5 feet 5 inches high ; gray hair and eyea. Had on when admitted brown waist, white and black skirt, black felt hat.

coat, calico sacque. Margaret Peaser, allas Flayer; agod 50 years; 5 feet 3 inches high; gray eyes and hair. At Homesopathic Hospital, Ward's Island-Raphael Johia; aged yy years; 5 feet 3 inches high; brown eyes, black hair. Had on when admitted blue flannel coat and pants, dark mused weat, blue hat.

pans, cars mixed vest, blue hat. John Dugan ; aged 52 years ; 5 feet 3 inches high ; gray eyes, sandy hair. Had on when admitted check jumper, black pants and vest, brogan shoes, black hat. Thomas McGinnis ; aged 60 years ; 5 feet 3 inches high ; gray hair, brown eyes. Had on when admitted brown mixed cost and vest, black pants, Congress gaiters, black Derby hat:

Derby hat. Edward O'Brien; s ged 68 years; ş feet 6 inches high; blue eyeş; sandy hair. Had on when admitted brown ceat, dar vext, gray pants, Corgress gaiters, black hat. At Branch Lunatic Asylum, Hart's Island—Ettel Berman ; aged 4 ş years. Nothing known of their friends or relatives. Browter

By order.

G. F. BRITTON, Secretary.

## DEPARTMENT OF TAXES AND ASSESSMENTS.

THE CITY

DEPARTMENT OF TAXES AND ASSESSMENTS, COMMISSIONERS' OFFICE, New York, July 7, 1884. PUBLIC NOTICE IS HEREBY GIVEN BY THE Commissioners of Taxes and Assessments that the assessment rolls of real and personal estate in said city, for the year 1884, have been finally completed and have been delivered to the Board of Aldermen of said city, and that such assessment rolls will remain ocen to public in-spection, in the office of the clerk of said Board of Alder-men, for a period of fifteen days from the date of this notice.

THOMAS B. ASTEN, EDWARD C. DONNELLY, THOMAS L. FEITNER, isioners of Taxes and Assessments Commiss

## DEPARTMENT OF PUBLIC WORKS.

DEPARTMENT OF PUBLIC WORKS, COMMISSIONER'S OFFICE, ROOM 6, NO. 31 CHAMBERS STREET, NEW YORK, July 30, 1884.

### TO CONTRACTORS.

BIDS OR ESTIMATES, INCLOSED IN A SEALED envelope, with the title of the work and the name of the bidder indorsed thereon, also the number of the work as in the advertisement, will be received at this office until Tuesday. August 12, 1884, at 12 o'clock w, at which place and hour they will be publicly opened by the head of the Department and read, for the fol-lowing:

No. 1. SEWER IN FIRST AVENUE, between Forty-eighth and Forty-ninth streets.
 No. 2. SEWERS IN BEEKMAN PLACE, between Forty-ninth and Filty-first streets.

Forty-ninth and Fifty-first streets.
No. 3. SEWER IN EIGHTEENTH STREET, be-tween Second and Third avenues, from end of present sewer east of Third avenue.

SEWER IN FIFTY-NINTH STREET, between Eighth avenue and end of present sewer cast of Eighth avenue.

No. 5. SEWERS IN EIGHTY-FOURTH STREET, between Tenth and Riverside avenues. No. 6. SEWERS IN EIGHTY-EIGHTH STREET, between Madison and Fitth avenues, and in MADISON AVENUE, between Eighty-sev-enth and Ninety-first streets. No. 7. SEWER IN NINETY-SEVENTH STREET, between Third and Fourth avenues, from end of the first street of Lexington avenue.

No. 8. SEWER IN ONE HUNDRED AND FIRST STREET, between Ninth avenue and Manhat

tan avenue. No. 9. SEWER IN ONE HUNDRED AND TWEN TIETH STREET, between Sixth and Seventh

No. 10. SEWER IN ONE HUNDRED AND TWEN-TY-THIRD STREET, between Ninth and Manhaitan avenues

Manhattan avenues. Hund And No. 11. SEWER IN ONE HUNDRED AND THIR-TY-FOURTH STREET, between Seventh avenue and summit west of Seventh avenue. No. 12. SEWER IN ONE HUNDRED AND FORTY-FIRST STREET, between Avenue St. Nicho-las and Tenth avenue.

las and Tentn avenue.
No. 13. Completing unfinished SEWER IN ONE HUN-DRED AND FORTY-FIRST STREET, be-tween Boulevard and Diagonal avenue. tween Boulevard and Diagonal avenue. No. 14. SEWER IN ONE HUNDRED AND FORTY-SIXTH STREET, between Avenue St. Nich-olas and Tenth avenue.

<text><text><text><text><text><text><text><text>

DEPARTMENT OF PUBLIC WORKS, SSIONER'S OFFICE, NO. 31 CHAMBERS ST., NEW YORK, July 28, 1884. Сомм

RECORD.

DUBLIC NOTICE IS HEREBY GIVEN THAT a petition of the property-owners, with map and plan, for changing the grande of "Eightieth street, be-tween Madison and Fourth avenues," is now pending before the Common Council. All persons interested in the above change of grade, and having objections thereto, are requested to present the same in which go to the unstanding the same in which go to be unstanding the same showing the present and proposed grades can be seen at Room 7, No. 31 Chambers street.

FRED. H. HAMLIN, Deputy and Acting Commissioner of Public Works

## DEPARTMENT OF PUBLIC WORKS, Commissionre's Office, No. 31 Chambers Street, New York, Nov. 1, 1883.

No. 34 Chambers Stream, New York, Now 1, 1983.) Public Norther, IS HEREBY Given To her work Giv Consolidated Act of 188, among the matching of the Circle Act of 188, among her matching the first of the set of 188, among her matching the set of the set of 188, among her matching the set of the set of 188, among her matching the set of the set of 188, among her matching the set of the set of 188, among her matching the set of the set of 188, among her matching the set of the set of 188, among her set of the set of the set of 188, among her set of the set of the set of 188, among her set of the set of the set of 188, among her set of the set of 188, and 188, among her set of the set of 188, and 188, among her set of the set of 188, and 188, and 188, among her set of the set of 188, and 188, and 188, boarding-houses, her set of the set of 188, and 188, set of 188, set of 188, and 188, and 18

HUBERT O. THOMPSON, Commissioner of Public Works.

### FINANCE DEPARTMENT.

PROPOSALS FOR \$1,180,000 STOCKS AND BONDS OF THE CITY OF NEW YORK, EXEMPT FROM CITY AND COUNTY TAXATION.

SEALED PROPOSALS WILL BE RECEIVED BY the Comptroller of the City of New York, at his office, unit Monday, the rath day of August, 1884, at two o'clock r. M., when they will be publicly opened in the presence of the Commissioners of the Sinking Fund, or such of them as shall attend, as provided by law, for the whole or any part of the following Stocks and Bonds of the City of New York, which shall be

### EXEMPT FROM TAXATION

<text><text><text><text><text><text><text><text><text><text>

All of the said stocks and bonds will be

EXEMPT FROM TAXATION

by the City and County of New York, but not from taxation for State purposes, as authorized by an Ordi-nance of the Common Council, approved by the Mayor October 2, 1880, and directed by resolutions of the Commissioners of the Sinking Fund, as provided by Section 137 of the New York City Consolidation Act of 1885.

Section 13 of the New York City Consolidation Act of 1882. Section 136 of said Consolidation Act of 1882 provides that "the Comptroller, with the approval of the Comptone Section 1982. The section of the Sinking Fund, shall determine the space of the Sinking Fund, shall be accepted, and you the payment into the City Treasury of the amounts what, If any part of said proposals, shall be accepted to them as the section of the Sinking Fund, shall be accepted and you the payment into the City Treasury of the amounts within the section of the Sinking Fund, shall be accepted to them at their part value of the same." These persons whose bids are accepted with the City Chamberlain the amount of the stocks or bonds awarded to them at their part value, together with the premium thereon, within three ways after notice of such acceptance of the Stocks and Bonds of the City of New York," and each proposal should also be inclosed in a second envelope, adversed to the Comproller of the Comptoller of th

S. HASTINGS GRANT, Comptroller

## CITY OF NEW YORK-FINANCE DEPARTMENT, ) COMPTROLLER'S OFFICE, July 30, 1884.

# CITY OF NEW YORK, FINANCE DEPARTMENT, COMPTROLLER'S OFFICE, July 30, 1884.

1745

NOTICE TO PROPERTY-OWNERS.

IN PURSUANCE OF SECTION 997 OF THE "New York City Consolidation Act of 1887," the Comptroller of the City of New York hereby gives public totice to all persons, owners of property affected by the assessment list for the opening and extension of West Fourteenth street, which was confirmed by the spreme Court, July 21, 1894, and entered on the 3gh ay of July, 1884, in the Record of Titles of Assessments and Arrears of Taxes and Assessments and of Water Fents," that unless the annount assessed for benefit on any version of property shall be paid within sativ days after collected thereon as provided in section, interest will be collected thereon as provided in section 2000 and 1800 work City Consolidation Act of 1882." Seessment shall remain unpaid for the said Record of satisfy after the date of entry thereof in the said Record of subject on the date of seven per centum per annum, to sates the room the date of such entry to the date of asyments of the of seven per centum per annum, to assessment and Clerk of Arrears at the "thereas the subscription and the for the of advent period of a sixty and after the faite of seven per centum per annum, to asyment."

payment." The above assersment is payable to the Collector of Assessments and Clerk of Arrears, at the "Bureau for the Ablestim or Assersment and Arrears of Targe boars of 2, A.M. and a lay apyment" mode there us, on or before October 3, 184, will be exempt from inter-tor a days of interest at the rate of seven per cent, per to a charge of interest at the rate of seven per cent, per annum from the date of entry in the Record of Titles of Assessments in said Bureau to the atte of payment. CHARTNOC CRANT

S. HASTINGS GRANT Comptr

roller.

NOTICE OF POSTPONEMENT OF SALE OF LANDS AND TENEMENTS FOR UNPAID ASSESSMENTS FOR OPEN-ING, WIDENING, EXTENDING AND STRAIGHTENING ROADS, STREETS, AVENUES, PARKS, AND PUBLIC PLACES. PLACES.

PURSUANT TO SECTION 928 OF THE NEW York City Consolidation Act of 1882, the Comprod-lar of the City of New York gives public notice that the set at Policic Auction of Lands and tenements in said the set of the City of New York gives public notice that the end at the set of the set of the set of the set with a set of the set of the set of the set with a set of the set of

S. HASTINGS GRANT, Comptroller.

S. HASTINGS GRANT, Comptroller

CITY OF NEW YORK-FINANCE DEPARTMENT, COMPTROLLER'S OFFICE, April 30, 1884.

### REAL ESTATE RECORDS.

THE ATTENTION OF LAWYERS, REAL Estate Owners, Monetary Institutions engaged in making leans upon real estate, and all who are interested cost of examinations and the scatche, is for reducing the official Indices of Records, containing all recorded trans-fers of real estate in the City of New York from r653 to s87, prepared under the direction of the Commissioners of Records. Grantors, grantees, suits in equity, insolvents' and Sheriff's sales, in 61 volumes, full bound, price. \$100 Official indices of Records, containing all records of Sheriff's sales, in 61 volumes, full bound, price. \$100 Official states, in the quirty, insolvents' and Sheriff's sales, in 61 volumes, full bound, price. \$100 Official bound be addressed to "Mr. Stephen Angell, Comptroller's Office, New Court-house." Scatter States of the Stephen Stephen Stephen Stephen To Stephen Stephen Stephen Stephen Stephen Stephen Orders should be addressed to "Mr. Stephen Angell, Comptroller's Office, New Court-house."

THE CITY RECORD. COPIES OF THE CITY RECORD CAN BE obtained at No. 2 City Hall (northwest corner basement). Price three cents each.

BOARD OF STREET OPENING AND IMPROVEMENT.

AND IMPROVEMENT. NOTICE IS HEREBY GIVEN, IN ACCORD-mance with the provisions of section tog of chapter 335 of the Laws of r872, entitled "An act to reorganize the local government of the City of New York," passed April 30, 1873, and of chapter 360 of the Laws of 1883, and of all other provisions of law relating thereto, that the Board of Street Opening and Improvement deem it to be for the public interest to alter the map or plan of the City of New York, by closing One Hundred and Fifty-turth street, between the westerly line of Ninth avenue bounded and described as follows, viz. Beginning at a point in the easterly line of Ninth avenue, distant one enudred and interty-nine fect ten inches (190 '00') north-erly from the northerly line of One Hundred and Fifty-bird street, thence westerly and parallel with said street two hundred and twenty feet one and one-half inch (200 '15'') to the easterly and or all blows sixty. The follows inter of Ninth avenue; thence separity two hundred meshal makes (or '16''), thence easterly two hundred into of Ninth avenue; thence separity is an of age into (50'') to the point or place of beginning. And that they propose to alter the map or plan of and the two hundred and tweet are and some pair of beginning.

And that they propose to alter the map or plan of said city by closing said street, as above-mentioned and described. And that such proposed action of said Board has been duly laid before the Board of Aldermen of the City of New York.

une 26, 1884. FRANKLIN EDSON, Mayor; S. HASTINGS GRANT, Comptroller; HUBERT O. THOMPSON, Commissioner of Public Works; ECBERT L. VIELE, sident of the Department of Public Parks; W. P. KIRK, President of the Board of Aldermen; Board of Street Opening and Improvement. Bergey, Secretary.

Dated June 26, 188

ARTHUR BERRY, Secretary.

## POLICE DEPARTMENT.

## Police Department of the City of New York, 300 Mulmerry Street, New York, July 23, 1884.

New York, July 23, 184. ) PUBLIC NOTICE IS HEREBY GIVEN THAT two horses, the property of this Department, will be sold at public auction, on Tuesday, August 5, 188, at to o'clock A. w., at the stables of Van Tassel & Kearney, Anctioneers, No. 110 East Thirteenth street. By order of the Board.

S. C. HAWLEY, Chief Clerk

Chert Cherk. POLICE DEPARTMENT-CITY OF NEW YORE, OFFICE OF THE PROPERTY CLEEK (ROOM NO. 39), NO. 300 MULBEREW STREET, NEW YORK, 1884. OWNERS WANTED BY THE PROPERTY Vork, No. 300 Mulberry street, ROOM NO. 39, for the tollowing property, now in his custody, without claim-mass: Boals, rope, iron lead, male and female clothing, boots, shoes, wine, blankets, dimmonds, canaded goods, higtors, etc., also small amount money taken from prisoners and found by partolinen of this Department JOHN F. HARRIOT, Property Clerk

## HEALTH DEPARTMENT.

HEALTH DEPARTMENT OF THE CITY OF New YORK, No. 301 MOTT STREET, New York, July 23, 1884.

HEATH DEFANCES IN THE THE TARGET STREET. No. 20 MOTT STREET. New YORK, July 23, 183, 1 AT A MEETING OF THE ROARD OF HEALTH of the Health Department of the City of New York, bld at its office on the 2sd day of July, 183, the intervention of the state of the State of July, 183, the intervention of the State of State of State may be the Health Department, the following additional the state of the state of the State of July, 183, the intervention of the State of State of State the State of State of State of State of State State of the State of the State of State of State State of the State of State of State of State of State state of State of State of State of State of State state of State of State of State of State of State state of State of State of State of State of State state of State of State of State of State of State state of State of State of State of State of State of State state of State of State of State of State of State state of State of State of State of State of State state of State of State of State of State of State of State state of State of State of State of State of State of State state of State of State of State of State of State State of State of State of State of State of State State of State of State of State of State of State State of State of State of State of State of State State of State State of State of

EMMONS CLARK, Secretary.

### BOARD OF EDUCATION.

BOARD OF EDUCATION. Schutch PROPOSALS WILL BE RECEIVED BY the duiting Committee of the Board of Education forces, New York City, until a o'clock s.a. on Vednes-dense of the second, third and fourth flows of the schut he hird day of September, e83, for lighting, by he was a Grammar Schut and fourth flows of the schut he was a formmar Schut and fourth flows of the schut he was a former and schut and fourth flows of the schut he was a for the fourth flows of the schut he was a for the fourth flows of the schut he was a for the fourth flows of the schut he was a for the fourth flows of the schut he was a for the fourth flows of the schut he was a for the fourth flow Schut and the fourth he was a for the fourth flow of the schut he was a for the fourth flow of the schut he was a for the fourth flow of the fourth he was a for the fourth flow of the fourth he was a for the fourth flow of the fourth he was a for the fourth flow of the fourth he was a for the fourth flow of the fourth he was a for the fourth flow of the fourth he was a for the fourth flow of the fourth he was a for the fourth flow of the fourth he fourth of the fourth flow of the fourth her necessary appendages to light as a foresaid the schut her measury appendages to light as aforesaid the schut her measury appendages to light as aforesaid the schut her measury appendages to light as aforesaid the schut her measury appendages to light as aforesaid the schut her measury appendages to light as aforesaid the schut her measury appendages to light as aforesaid the schut her measury appendages to light as aforesaid the schut her measury appendages to light as aforesaid the schut her measury appendages to light as a coresaid for the schut her measury appendages to light as a core the boaler, or any measure and the particular times to be so her measure appendages the particular times to be so her measure appendages the particular times of the particular times to be designed and the cost the recefor bar her measure appe

The light to be furnished to be of the most improved wind, the boiler to be of a pattern and make to be approved of by the Committee, the materials furnished to be of the best quality and the work to be done in the best workmanlike manner, the materials as well as the sufficiency of the light to be subject to the approval of the Committee.

The guarantee to be subject to the approval of the Committee. Each proposal shall include a guarantee that the light shall work suffactorily, as sforesaid, and that if it does not work to the satisfactorily as aforesaid, and that if it does not work to the satisfaction of the Committee after thirty days' trial, the plant will be removed, without cost to the Board, by the party putting in the same, the building to be placed in the same condition in which it was before the inroduction of such light. The guarantee to contun also a condition that the Board shall be kept safe and harmless from all suits for cause whatever, the guarantee to be signed by two good and sufficient sureties, whose names and addresses shall be given in the proposal; such sureties to be approved of by the Board.

sufficient sureties, whose hause given in the proposal; such survities to be approved as the proposal; such survities to be approved as "The babling will be open Tuesdays and Fridays, from ten o'dick A M, to two o'dock n.M., until Sop-tember 3, to enable parties cessing to bid to inspect said building for the purpose of ascentaning the number of lights required, and for the other purposes aforesaid. HENRY SCHMITT, W. B. WALLAFE, W. B. WELCH, M. J. WELCH, Auditing Committee. D. Uneverta, Clerk.

LAWRENCE D. KIERNAN, Clerk. Dated New York, July 22, 1884

### JURORS.

## NOTICE

IN RELATION TO JURORS FOR STATE COURTS.

 COURTS.

 And the construction of the const

age, summer absentees, persons temporarily ill, and United States and Dustrict Court jurors are not exempt. Every man must attend to his own notee. It is a mis-demeanor to give any jury paper to another to answer. It is also pursishable by fine or imprisonment to give or receive any present or bribe, directly or indirectly, in relation to a jury service, or to withhold any paper or more active to the estatement, and every case will be fully prosecuted. GEORGE CAULETLY GEORGE CAULFIELD, Commissioner of Jurors, Room 17, New County Court-hou

THE CITY

### SUPPEME COUPT

In the matter of the application of the Commissioners of the Department of Public Parks, for and in behalf of the Mayor, Aldermen and Commonaly of the City of New York, relative to acquiring title, wherever the same has not been heretofore acquired, to that part of Tremont avenue (although not yet named by proper authority), extending from Aqueduct avenue to Bos-ton road, in the Twenty-fourth Ward of the City of New York, as the same has been heretofore laid out and designated as a first-class street or road by said Department.

Department. WINSUGATION TO THE STATUTES IN SUCH A statistical of the statistical of the

### PARCEL "A."

PARCEL "A." Beginning at a point on the western line of Jerome avenue, distant 44.08 feet north of the first angle in Jerome avenue north of East One Hundred and Seventy-seventh street, or Waverly street; J. Thence northeasterly along the western line of Jerome avenue for 190,7 feet; C. Thence southwesterly tangent to the preceding course on the arc of a circle of 80 feet radius and having its centre west of said course for 93.48 feet to a point of reverse curve; J. Thence northwesterly to the left on the arc of a circle whose radius is 780 feet for 309.08 feet to a point of reverse curve;

<text><text><text><text><text><text><text><text><text><text><text>

ment. PURSUANT TO THE STATUTES IN SUCH and and provided, notice is hereby given for the State of New York, at a Special Term of said fourt-house, in the City of New York, on Friday, the ard day of august, 184, at the opening of the Court on that day of august, 184, at the opening of the Court on that day of August, 184, at the opening of the Court on that the court of the State of the Court on that and the second second second second second day of august, 184, at the opening of the Court on that the court of the second second second second day of August, 184, at the opening of the Court on that the add Assessment in the show-sentiled matter. The second second second second second second second second mature and Assessment in the show-sentiled matter. The second second second second second second second mature and the buildings thereon and the Capput features there to alwayer. Alderers a Burnside avenue, extending freet or avenue, known as Burnside avenue, extending freet of avenue, known as Burnside avenue, as the first buildings the Department of Public Parks, being the following described lows, pieces or parcels of land, vir. DATE: "A."

Beginning at a point on the eastern side of Jerome ave-nue, distant 45:38 feet north of the first angle in Jerome avenue north of East One Hundred and Seventy-seventh street, or Waverly street: . Thence southeasterly on a line forming an angle of 85° 46' 36' southwesterly with the eastern line of Jerome avenue for 67.06 feet : . Thence southeasterly deflecting to the right 13° 22' of the feet 1

PARCEL "A."
 Beginning at a point in the western side of Jerome avenue, distant 1,337,90 feet north of the first angle in Jerome avenue orth of East One Hundred and Seventy-seventh street, or Waverly street:
 I. Thence north-severly along the western line of Jerome avenue for 20.28 plet;
 Thence apoint plet;
 Thence apoint or re;
 Thence automation of the right westerly for a street of the preceding course whose radius is 30 test for 4.4 feet to a point of compound curve ;
 Thence curving to the right northerly on the arc of a circle whose radius is 30 feet, for 4,35 feet;
 Thence northerly on the northern prolongation of the radius of the preceding course draw through its northern extremity for 66 feet;
 Thence deflecting to the left 90<sup>2</sup> southwesterly for 40.48 feet to a point of curve;

Thence seatching to the probability of the proceeding course for for the procession of th

to. Thence easterly to the right on an arc of a circle tangent to the preceding course and whose radius is as feet for a for 3 feet to a point of compound curve : 11. Thence southeasterly to the right on an arc of a circle whose radius is to feet for 13.9.95 feet to the wester line of Webster avenue : 13. Thence deflecting to the left 90° westerly for 80 feet : 13. Thence deflecting to the left 90° westerly for 80 feet :

AUGUST 4, 1884.

RECORD.

avenue for aro teer, 13. Theore deflecting to the left 90° westerly or-feet; 14. Thence deflecting to the right 16° 34' .05' westerly for 80.15 feet; 15. Thence southerly on the arc of a circle whose radius is 450 feet and lies in the western prolongation of the preceding course for 146.04 feet to a point of compound precedin is 450 ites and ites in the western promogation of the preceding course for 146.04 feet to a point of compound curve; 16. Thence westerly to the right on an arc of a circle whose radius is 30 feet for 58 3-10 feet to a point of reverse curve.

<section-header><text><text><text><text><text><text><text><text><text><text><text><text><text><text><text><text><text><text>

16. Thence westerly to the right off an act of a circle whose radius is 30 bet for 55 3-to feet to a point of reverse curve;
17. Thence northwesterly on an arc of a circle whose radius is 35 bet for 55 and a point of reverse curve;
19. Thence westerly to the left on the prolongation of the radius of the preceding course to fo feet;
20. Thence westerly to the left on the prolongation of the radius of the preceding course for 66 feet;
21. Thence westerly to the left on the prolongation of the radius is 15 soft feet for 34 soft feet.
22. Thence westerly to the left on the prolongation of the receding to the left on the arc of a circle whose radius lies in the prolongation of the radius of the preceding course for 65 feet;
22. Thence southwesterly to the left on the arc of a circle whose radius lies in the prolongation of the preceding course for 56 feet;
23. Thence southwesterly to the left on the prolongation of the radius of the preceding to the right 37 14' 44' northwesterly for 63.soft feet.
25. Thence deflecting to the left as 2 a '4' westerly for 63.soft feet to the eastern line of Jerome avenue is 56.soft feet to the eastern line of Jerome avenue is 20.TRCL\* C.<sup>10</sup>

FARCH "C."
 Beginning at a point on the western line of the Southern ern Boulevard, distant 2,000 at feet northerly from the northwestern corner of Boston road and the Southern Boulevard, measured along the western line of the Southern Boulevard is a straight of 20,24 feet is . Thence running northeasterly along the western line of the Southern Boulevard for 20,24 feet is . Thence westerly along the arc of a circle, which is tangent to the preceding course, and whose centre lies search feet to a point of reverse curve; . Thence westerly along the arc of a circle whose radius is ritable feet for 90,2,7 feet: . Thence westerly along a line tangent to the preced-ing course for 8,26 feet; . Thence deflecting to the left of a rad, rad, westerly for soc3 feet; . Thence deflecting to the right of 4 rad, westerly for size 10 feet deflecting to the right of 2 rad, westerly for size for editing to the right of 2 rad, westerly for size for editing to the right of 2 rad, westerly for size for editing to the right of 2 rad, westerly for size for editing to the right of 2 rad, westerly for size for editing to the right of 2 rad, westerly for size for editing to the right of 2 rad, or westerly for size for editing to the left 65 rad, or westerly for size for editing to the left 65 rad, or westerly for size for editing to the left 65 rad, or westerly for size for the examen line of Websier avanue;

t; deflecting to the left of 52 of westerly for o the eastern line of Webster avenue; e southerly along the eastern line of Webster

<text><text><text><text><text><text><text><text><text><text><text><text><text><text><text><text> To. Thence write 33 where 53 are 53 to 53 to

12. Thence deflecting to the right  $g\beta^{5}$  45' 49'' southerly for  $3_{2,3}$  jete diffecting to the left  $g\beta^{3}$  45' 49'' easterly for 1.005 s.7 feet: 14. Thence deflecting to the left  $\sigma^{5}$   $\alpha 4'$  ta'' easterly for  $\delta_{0,3}$  3'' to the deflecting to the right  $\sigma^{5}$   $\alpha 4'$  ta'' easterly for 0' or 1, 5j feet : 15. Thence deflecting to the right  $\sigma^{5}$   $\alpha 4'$  ta'' easterly for 0' or 1, 5j feet : 16. Thence easterly along the arc of a circle tangent to the precedug course whose centre lies northerly from the course and is 1, 201. of feet for 357.49 feet to a point of reverse curve j.

becomes an even service to the right on the arc of a circle, vs. Turning asservice to the right on the arc of a circle, whose radius is 95 feet for co.s. feet; it3. Thence southeasterly on a tangent to the preced-ing course 2.42.89 feet to the point of beginning.

### PARCEL "D."

PARCEL "D." Beginning at a point on the easterly line of the South-erly Boulevard, distant r, ryst as reet northerly from the northeastern corner of Boston road and Southern Boule-vard, measured along the eastern line of the Southern B. Tritice southeasterly along a line forming an angle of fast as a fast in the

There is necessarily along the eastern line of the Southern Boulevard: . Thence southeasterly along a line forming an angle of 55' 37' 58' to the southeast with the eastern line of the Southern Boulevard for 1,537,79 feet to the western . Thence northwaterly along the western line of the Boston road for 85,65 feet; . Thence deflecting to the left ris<sup>50</sup> 51' of `north-westerly for 1,659,0 feet to the Southern Boulevard ; . Thence southerly along the eastern line of the Southern Boulevard for 82,34 feet to the point of begin-ning.

In the matter of the application of the Commissioners of the Department of Public Parks for and on behalf of the Mayor, Aldermen and Commonity of the City same has not been hereofoquing title, o that were the same has not been hereofoquing title, o that were the Burnside avenue, lathough not yet named by proper authority, extending from Sedgwick avenue to Web-ster avenue, in the Twenty-fourth Ward of the City of New York, as the same has been hereofore laid out and designated as a first-class street or road by said Depart-ment.

PARCEL "A."

<text><text><text><text><text>

avenue for 1235 feer;
3. Thence deflecting to the right 90° westerly for 80 feet;
10. Thence deflecting to the le't northerly on the arc of a fibe preceder centre lies an the western prolongation of better to a point of compound curve;
4.3. Thence curving to the le't northerly on the arc of a fibe preceder centre lies an the western prolongation of the preceder compound curve;
4.3. Thence curving to the left westerly on the arc of a circle whose radius is 38 feet for 87, rf feet;
1.4. Thence curving to the right northeasterly on the arc of a circle whose curve gurse drawn through its western extremity for 50 feet;
1.5. Thence curving to the left northeasterly on the arc of a circle whose curve drawn through a whose radius is 2,00 feet for 3,35 feet to a point of curve;
1.5. Thence curving to the left northeasterly on the arc of a circle whose radius is 160 feet for 7,17 feet;
1.6. Thence curving to the left northey on the arc of a circle whose radius is 2,56 feet for 7,17 feet;
1.5. Thence curving to the left northey on the arc of a circle whose radius is 2,56 feet for 7,17 feet;
1.6. Thence curving to the left northey on the arc of a circle whose radius is 2,56 feet for 7,17 feet;
1.6. Thence curving to the left northey on the arc of a circle whose radius is 3,56 feet for 7,17 feet;
1.7. Thence westerly on the western prolongation of the radius of the preceding course drawn through its western extremity for 60 feet;

PARCEL "B."

 DEK, July 26, 1884.
 E. HENRY LACOMBE, Counsel to the Corporation, 2 Tryon Row, New York City. Dated NEW YORK

18. Thence curving to the left northerly on the arc of a circle whose centre lies in the western prolongation of the preceding course and whose radius is noo feet for 19, 50 feet; and the preceding course for 708,93 feet; and the tage 34'of' westerly for 32:75 feet; arc thence deflecting to the left 30° 34'of' westerly for 32:75 feet; arc thence deflecting to the left 30° 12' 35'' northerly for 59,144 feet; arc table deflecting to the left 80° 12' 35'' northwesterly for 89,07 feet to the point of beginning. Dated Naw York, July 30th, 1884. E. HENRY LACOMBE, Course to the Comparisoners of a try on Row, New York City. To the matter of the spatiation of the Commissioners of the commissioners of the commissioners of the commissioners of the spatiation of the commissioners of t

a Tryon Row, New York City. In the matter of the application of the Commissioners of the Dapartment of Public Parks, for and on behalt or the Mayor, Aldermen and Commonally of the City of New York, relative to acquiring title, wherever the same has not been heretofore acquired, to that part of Prospect avenue (although not yet named by proper authority) commencing at Westchester avenue and running to its intersection with the west line of Southern Boulevard, in the Twenty-Lind Ward in the City of New York, as the same has been heretofore laid out Denartment as a first-class street or road by said Denartment.

Department. URSUGATOR TO THE STATUTES IN SUCH and application will be made to the Supreme Court of the state of the supreme of the court of the state of the state of the supreme of the court of the the state of the suprement of Commissioners of Estimate and the suprement of Commissioners of the state of the suprement of the suprement of the court of the the suprement the suprement of Commissioners of the suprement the suprement of the suprement suprement of the suprement of the suprement of the suprement suprement of the suprement of the suprement of the suprement suprement of the suprement of the suprement of the suprement suprement of the suprement of the suprement of the suprement suprement of the suprement of the suprement of the suprement suprement of the suprement of the suprement of the suprement suprement of the suprement of the suprement of the suprement suprement of the suprement of the suprement of the suprement suprement of the suprement of the suprement of the suprement suprement of the suprement of the suprement of the suprement of the suprement suprement of the suprement of

### -----

PARCE. "A." Beginning at the intersection of the western line of the Southern Boulevard and the southern line or East. One Hundred and Forty-nink street.-T. Thence running northwesterly along the southern line of suid East One Hundred and Forty-nink street for

There are the last one trainfer and rough only much site to x. Thene deflecting to the left  $8_0^2$  50' 43' southerly for ray 3 feet to the western line of the Southern Boule-vard; 3. Thence northeasterly along the western line of the Southern Boulevard for 44,2.20 feet to the point of begin-ning.

ning. FARCEL "B." Beginning at the intersection of the western line of the Southern Boulevard with the northern line of East One Hadden and Forty and street. I. There are the street of the street of tay of the street of the street of the street of tay of the street of the street of the street of the street of tay of the street of the street of the street of the street of tay of the street of the street of the street of the street of tay of the street of the street of the street of the street of tay of the street of

Thence deflecting to the left ov 14' 51" northerly for

69.24 feet; 4. Thence deflecting to the right 2° 32' 17" northerly for 1,164.51 feet to the southern line of Westchester

for 1,104.51 test to the southern line of vest-factor avenue: avenue:  $\delta = 0$  the contribution of the southern line of West-factor avenue for  $ir_{1,25}$  test;  $\delta$ . Thence deflecting to the left of  $32^{\circ}$  og' southerly for 1,227,45 feet;  $\delta$ . Thence deflecting to the left  $i^{\circ} 32^{\circ}$  og' southerly for 1,425,23 feet;  $\delta$ . Thence deflecting to the left  $i^{\circ} 43^{\circ}$  rg' southerly for 1,425,23 feet;  $\delta$ . Thence deflecting to the left  $i^{\circ} \delta 2^{\circ}$  og' southerly for 1,425,23 feet;  $\delta$ . Thence deflecting to the left  $i^{\circ} \delta 2^{\circ}$  og' southest-following a long the western line of the Southern  $\delta$ . Thence  $\delta 2^{\circ}$  for  $\delta 2^{\circ}$  southern  $\delta 2^{\circ}$  the southern  $\delta 2^{\circ}$  of  $\delta 2^{\circ}$  southern

Boulevard ; to Thence along the western line of the Southern Boulevard southwesterly for 0.98 feet to the point of begin-

Dated New York, July 26, 1884. E. HENRY LACOMBE, Counsel to the Corporation, 2 Tryon Row, New York City.

In the matter of the application of the Commissioners of the Department of Public Parks, for and in behalt of the Mayor, Aldermen and Commosily of the City of New York, relative to acquiring title, wherever the same has not been heretofore acquired, to that part of North Third avenue although not yet named by proper authority, from the Twenty-third Ward of the City of New York, as the same has been heretofore laid out and designated as a first-class street or road by said Department.

<text><text><text><text><text><text><text><text><text>

11. Thence deflecting to the left 90° northwesterly for 20 feet. 12. Thence deflecting to the right 90° northerly for 130 feet. 12. Thence deflecting to the right 90° northerly for 130 feet.
13. Thence deflecting to the right 90° southeasterly for 23.93 feet.
14. Thence deflecting to the left 78° 29' 33° northea terly for 123.65 fe t.
15. Thence curving to the left northerly on the arc of a circle tangent to the preceding course whose radius is 50 feet for 13.50 feet.
16. Thence easterly on a line forming an angle of 191° 29' graves to the north with the radius of the preceding course whose radius course whose radius for 10° 20' graves the north with the radius of the preceding course of the north with the radius of the or so 10° 20' graves the deflecting to the left 90° 10° 31° southeasterly for 18. Thence deflecting to the left 90° southeasterly for 3/43 feet.

THE CITY

westerly for 199,14 feet. 18. Thence deflecting to the left 90° southeasterly for 19. Thence deflecting to the right southwesterly 83° 19. Thence deflecting to the left 34° 48° 23' southeast-erly for 1,25.6 feet. 21. Thence deflecting to the left 34° 48° 23' southeast-erly for 7,25.8 spicet. 22. Thence deflecting to the left 34° 54° 57' south-easterly for 62.9.9 feet. 23. Thence southwesterly on a line tangent to the pre-tion of the preceding course whose radius is 18° feet 24. Thence southwesterly on a line tangent to the pre-ceding course for 1,792.12 feet. 25. Thence deflecting to the left 4° 2a' 2a' south-westerly for 3,50.70 feet. 25. Thence deflecting to the left 1° 30' 34'' south-westerly for 3,55 feet. 26. Thence deflecting to the right 1° 30' 34'' south-westerly for 5,95 feet. 27. Thence deflecting to the right 7° 63' 36'.5'' westerly 26. Thence deflecting to the left 98° 3a' 36.3'' westerly 26. Thence deflecting to the left 98° 3a' 36.3'' westerly

westerly for gg.os as a set of the right 176° 33° 06.3° norm-erly nor 5.05 feet. 38. Thence deflecting to the left 98° 3a° 36.3° westerly for 9.36 feet. 39. Thence deflecting to the left 27° 17' 50° southwest-right for 0.57 feet. 30. Thence deflecting to the right 28° 49' 03' westerly, for 30.58 feet to the point of beginning. Dated New York, July 26, 1584. E. HENRY LACOMBE. Counsel to the Corporation, Tryon Row, New York City.

In the matter of the application of the Commissioners of the Department of Public Parks, for and on behalt of the Mayor, Aldermen and Commonality of the City of New York, relative to acquiring title, wherever the same has not been heretofore acquired, to that part of a certain street or avenue known as Wales avenue (although not yet named by proper authority), com-mencing at Kelly street and running to its intersec-tion with the south line of Westchester avenue, in the Twenty-third Ward of the City of New York, as the same has been heretofore laid out and designated as a first-class street or road by said Department.

Inst-class street or road by sud Department.
PURSUANT TO THE STATUTES IN SUCH cases made and provided, notice is hereby given that an application will be made to the Supreme Court of the State of New York, at a Special Term of said Court, to be held at the Chamber Shereof, in the County Court-becord day of Arg sat, v&B, at the count of the State of New York, at a Special Term of said Court, and the Chamber Shereof, in the County Court-becord day of Arg sat, v&B, at the Chamber Commissioners of Estimate and Assessment in the above-entitled matter. The nature and extent of the improvement hereby intended is the Arg and the use of the public, to all the lands and premises, with the buildings thereon and the appartment of Arg and the strenge of the City of New York, for the use of the public, to all the lands and premises, with the buildings thereon and the appartment of a strenge of the City of New York, for the use of the public, to all the lands and premises, with the buildings thereon and the appartment of the strenge of the City of New York, for the use of the Gity of New York, as the ame has been heretofore laid out and designated as a first-class street or read by the Department of Public the appartment of Public the strenge of the arg for the southern side of Yeart or Concord and wenne with the southern side of Westchester avenue.
The endedlexing to the left for 30 stor 30 stor 10 stor

Thence deflecting to the betr yo art' 17" northerly for 2.0 feet;
 Thence deflecting to the left 120° 11' 17" northerly for 544,73 feet to the point of beginning. Dated, NEW YORK, July 26th, 1884.
 HENRY LACOMBE, Counsel to the Corporation, 2 Tryon Row, New York City.

In the matter of the application of the Commissioners of the Department of Public Parks, for and on behalf of the Mayor, Aldermen and Commonalty of the City of New York, relative to acquiring title, wherever the same has not been heretofore acquired, to that part of a certain street or avenue known as Thinn avenue (although not yet named by proper authority), com-mencing at Kelly street and running to its intersection with the south line of Westchester avenue, in the Twenty-third Ward of the City of New York, as the same has been heretofore laid out and designated as a first-class street or road by said Department.

<text><text><text><text><text><text><text><text>

In the matter of the application of the Department of Public Works, for and on behalf of the Mayor, Alder-mea and Commonalty of the City of New York, rela-tive to the opening of One Handred and Fortieth street, between Seventh and Eighth avenues.

RECORD.

street, between seventh and Eighth avenues. PURSUANT TO THE STATUTES IN SUCH of cases made and provided, notice is hereby given that an application will be made to the Supreme Court of the State of New York, at a Special Term of suid Court, house, in the City of New York, on Teday, the sed day of a soon thereafter as coursel can be heard thereon, for the appointment of Commissioners of Estimate and sessesment in the above-entitled matter. The nature and estent of the improvements hereby intended is the acquisition of tile, in the name and on behalf of the hydrogeneous the sesses of the City of New hereon and the appurtances thereby beinging, res-ulter of the opening of One Hundred and Fortieth hereon, and the appurtances there belonging, res-ting the the opening of One Hundred and Fortieth hereon and the appurtances there belonging, res-ting the sesses of the city of New hereon and the appurtances there belonging, res-ting the of the opening of One Hundred and Fortieth hereon, and the appurtances there belonging, res-ting the opening of One Hundred and Fortieth hereon and the appurtances there belonging, res-ting the opening of One Hundred and Fortieth hereon and the appurtances there belonging, res-ting the opening of One Hundred and Fortieth hereon and the appurtances there belonging, res-ting the opening of One Hundred and Fortieth here and the appurtances there here northered there here and the appurtance of the there anothered there and sing asid avenue 60 feet the bene westerly 75 feet on the assetty line of Eighth avenue; thence southered and the to be the discussed the theore and there and the to be avenue and Eighth avenue there anothered the assetty line of Eighth avenue; thence southered and the to be the discussed the theore anothered the assetty and parallel with avenue. Baset avenue and Eighth avenue; thence southered and the to be avenue and the theore anothered the theore and the to be the application the theore anothered theore anothered theore an

In the matter of the application of the Department of Public Works, for and on behalf of the Mayor, Alder-men and Commonalty of the City of New York, rela-tive to the opening of One Hundred and Fiftheth street, between Tenth avenue and Avenue St. Nicholas.

between Tenth avenue and Avenue St. Nicholas. PURSUANT TO THE STATUTES IN SUCH that an application will be made to the Supreme Court of be held at the Chambers thread, I are of and Court, to be held at the Chambers thread, I are of and Court, to be held at the Chambers thread, I are of and Court, to house, in the City of New York, on Friday, the twenty-second day of August, r88, at the opening of the Court or that day, or a soon threafter as coursel can be heard thread the chambers thread, I are the and the court of the tay, or a soon threafter as coursel can be heard thread the court of the improvements hereby intended the assessment in the above-enticed matter. The nature and extent of the improvements hereby intended the social stread of the tay of the court of the social stread of the tay of the to the tay required for the opening of One Hundred and Fiftieth here the tay of the tay of the to the the total threet, between Tenth avenue and Avenue St. Nicholas, in the City of New York, being the following described tor, piece or parcels of land, viz. = medimining at a point in the casterly line of Tenth avenue; of One Hundred and Fiftieth of One Hundred and Fiftieth threet, between Tenth avenue is the induced by line of One Hundred and Fiftieth threet of Avenue St. Nicholas; thence waterly line of One Hundred and Fiftieth threet of the opening of the threat the coulderly line of One Hundred and Fiftieth threat as a strent line of Tenth avenue; thence northerly along said line 6 to the application or bace of beginning. The New Yorks, July 26, 1884. ELENTY LACOMBES, Cannel to the Corporation, City. The man water of the application of the Department of

In the matter of the application of the Department of Public Works, for and on behalf of the Mayor, Alder-men and Commonalty of the City of New York, relative to the opening of One Hundred and Thirty-fourth street, between Twelith warenue and the Boulevard.

street, between Twelth avenue and the Louievard. PURSUANT TO THE STATUTES IN SUCH tasses made and provided, notice is hereby given by the state of New York, at a Special Term for Court of the State of New York, at a Special Term for Court of the state of New York, at a Special Term for Court of the state of New York, at a special Term for Court of the state of New York, at a special Term for Court of the state of New York, at a special Term for Court of the state of New York, at a special Term the above-entitled matter. The nature and extent of the improvements hereby intended is the acquisition of the improvements hereby intended is the securition of the improvements hereby intended is the securition of the improvements hereby intended is the special Term and the boulevard, in the City of New to Kather the State of the Mayor, Aldermen the following described low, pieces or par-terms, and the Boulevard, in the City of New to Kather the State to be the intervent street, between the following described low, pieces or par-terms, and the Boulevard, in the City of New to the other the streng terms of the other the following described low, pieces or par-terms, and the Boulevard, in the city of New to the other the special terms of the other the special terms of the Boulevard, in the city of New to the other the special terms of the special terms of the special terms of the Boulevard, in the city of New to the special terms of the Boulevard, in the special terms the special terms of the Boulevard, in the special terms the special terms of the Boulevard, in the special terms the special terms of the Boulevard, in the special terms the special terms of the Boulevard, in the special terms the special terms of the Boulevard, in the special terms the special terms of the Boulevard, in the special terms the special terms of the Boulevard. The special terms of the Boulevard, in the special terms the special terms of the special terms of the special terms the special terms of the spec

E. HENRY LACOMBE, Counsel to the Corporation, 2 Tryon Row, New York City.

In the matter of the application of the Commissioners of the Department of Public Parks, for and on behalf of the Mayor, Aldermen and Commonalty of the City ot New York, relative to acquiring title, wherever the same has not been heretolore acquired, to that part of Kelly street, although not yet named by proper author-ity, commencing at Wales avenue, and running to its intersection with the west line of Prospect avenue, in the Twenty-third Ward to the City of New York, as the same has been heretofore laid out and designated as a first-chass street or rout dy said Department.

PURSUANT TO THE STATUTES IN SUCH cases made and provided, notice is hereby given that an application will be made to the Supreme Court of the State of New York, at a Special Term of said Court, to be held at the Chambers thereof, in the County Court-be held at the Chambers thereof, in the County Court-ter and the City of New York, and Fnday, the 2ad day or as soon thereafter as counsel can be heard thereon, for the appointment of Commissioners of Estimate and As-sessment in the above-entitled matter. The nature and extent of the name and on behalf of the Mayor, for the use of the public, to all the lands and premises, while man and Commonality of the City of New York, for the use of the public, to all the lands and premises, venue, and Commonality of the City of New York, for the use of the public, to all the lands and premises, venue and rouming to its interaction with the yest line of Prospect avenue, in the Twenty-third Ward of the City of New York, as the same has been heretofore laid out and designated as a first-class street or road by the Department of Public Parks, being the following described lots, pieces or parcels of land, viz.

1747

PARCEL "A." Beginning at a point in the western side of Union (old Prospect) avenue distant op4.91 feet northerly from the northern side of East One Hundred and Forty-mith street, measured along the western line of Union avenue— 1. Thence running northerly along the western side of Prospect or Union avenue for 6 of set : 2. Thence deflecting to the left 89° 59' st" northwest-erly for 53.05 feet 1: 4. Thence deflecting to the left 80° 59' st" southerly for 50 feet : 4. Thence deflecting to the left 80° 59' st" southeasterly for 53.09 feet to the point of beginning.

for \$25.00 feet to the point of beginning." PARCE: "π.' Beginning at a point in the eastern side of Union (old Prospect) avenue, distant 594.9 feet northerly from the northern side of East One Hundred and Forty-ninth street, measured along the eastern line of Prospect or Union avenue-for 60 feet; a. Thence deflecting to the right 50° co' co' easterly for rooor feet; b. Thence deflecting to the right 50° co' rj" westerly for rooor feet to the point of beginning. Dated New York, July 26, 7884. E. HENRY LACOMBE, Counsel to the Corporation, a Tryon Row, New York City.

In the matter of the application of the Department of Public Works, for and in behalf of the Mayor, Alder-men and Commonalty of the City of New York, relative to the opening of One Hundred and Eighth street, between Eighth and Riverside avenues, in the City of New York.

<text><text><text><text><text><text><text>

leron, a motion win confirmed. Dated New York, July 25, 1884. WILLIAM H. BARKER, JOHN T. BOYD, JANES M. LYDDY, Commission

In the matter of the application of the Department of Public Works, for and in behalf of the Mayor, Alder-men and Commonaliy of the City of New York, relative to the opening of One Hundred and Sxah street, between Bodlovard and Riverside avenue, in the City of New York. <text><text><text><text><text><text> dred and Sixth streets, and parallel with One Hundred and Sixth street, to the point or place of beginning, except-ing therefrom all the streets and avenues within the said

ing therefore at the strets and stretch will be presented to the Supreme Court of the State of New York, at a Special Term thereof, to be held at the Chambers thereot, in the Courty Court-house, at the City Hall, in the City of New York, on the 19th day of September, 1884, at the opening of the Court on that day, and that then and there, or as soon thereafter as coursel can be heard thereon, a motion will be made that the said report be confirmed. Dated New York, July 24, 1884. 88, at tum. era da there, or me erad thereon, a motion will be e confirmed. Dated NEW YORK, July 24, 1584. GEO, W. MCLEAN, GEO, W. MCLEAN, THOMAS DUNLAP, PATRICK DALY, Commissioners.

In the matter of the application of the Department o Public Works, for and in behalf of the Mayor, Alder men and Commonaliy of the City of New York, rela tive to the opening of Ome Houdred and Seventh street between Eighth and Riverside avenues, in the City o New York.

<text><text><text><text><text><text>

e optimas erre, or as soon un-erre, a motion will be mate-infirmed Dated, New York, July 24, 1684. WILLIAM H. BARKER, JOHN WHALEN, PATRICK H. RVAN, Commissione

In the matter of the application of the Department of Public Works, for and in hebait of the Mayor, Aldermer and Common of One He Call and Nint Serk, relative to the Common of One He Call and Nint Serk, relative to Eighth and Riverside avenues, in the City of New York.

<text><text><text><text><text><text><text><text>

iere, o. a motion was sereon, a motion was sereon, a motion was some of the sereon and the sereo

In the matter of the application of the Department of Public Works, for and in behalf of the Mayor, Alder-men and Commonity of the City of New York, rela-tive to the opening of One Hundred and Forty-stret, between Seventh and Eighth avenues, in the City of New York.

<text><text><text><text><text>

said area. Fourth-That our report herein will be presented to the Supreme Court of the State of New York, at a Special Term thereof, to be held at the Chambers thereof, in the County Court-house, at the City Hall, in the City of New York, on the innecement day of Spectmeber, 1684, at the opening of the Court on that day, and that then and there, or as soon thereatter as counsel can be heard thereon, a motion will be made that the said report be confirmed. Dated, NEW YORK,

July 24, 1584. GEO. W. McLEAN, JOHN P. REED, Js., JOHN WHALEN, Commissioners. ARTHUR BERRY, Clerk.

In the matter of the application of the Department of Public Works, for and in behalf of the Mayor, Aldermen and Commonity of the City of New York, relative to Hoursening of Due Hundred and Fifth street, between the the strength of New York.

Monthly the costs, charges and expenses incurred by reacond the proceedings in the above-entitled matter, will be presented for taxation to one of the Justices of the Supreme Court, at the Chambers thereof in the Court of the City Hall, in the City of New York, on the fifth day of August, 1864, at ross of clock in the foremout of that day, or as soon thereafter at owned can be heard thereon, and that the said bill office of the Dual reprint has been deposited in the differ of the Dual reprint has been deposited in the differ of the Dual reprint has been deposited in the differ of the Dual reprint has been deposited in the differ of the Dual reprint has been deposited in the differ of the Dual reprint has been deposited in the differ of the Dual reprint has been deposited in the differ of the Dual reprint has been deposited in the differ of the Dual reprint has been deposited in the differ of the Dual reprint has been deposited in the differ of the Dual reprint has been deposited in the differ of the Dual reprint has been deposited in the differ of the Dual reprint has been deposited in the differ of the Dual reprint has been deposited in the differ of the Dual reprint has been deposited in the differ of the Dual reprint has been deposited in the differ of the Dual reprint has been deposited in the differ of the Dual reprint has been deposited in the differ of the Dual reprint has been deposited in the differ of the diffe

## ARTHUR BERNY, Clerk

In the matter of the application of the Department of Public Works, for and m behalf of the Mayor, Alder-men and Commonity of the City of New Vork, relative to the opening of Pleasant avenue, from One Hundred and Fourteenth street to One Hundred and Twenty-fourth street, in the City of New York.

NOTICE IS HEREBY GIVEN THAT THE BILL NOTICE IS HEREBY GIVEN THAT THE BILL of the costs, charges and expenses incurred by reason of the proceedings in the above-entitled matter, will be presented for axation to one of the Justices of the Supreme Court, at the Chambers thereoi in the Compy York, on the fifth day of August, 1884, at to 30 o'clock in the forenoon of that day, or as soon thereafter as courts charges and expenses has been deposited in the office of the Department of Public Works, tares to re-main for and during the space of ten days. Dated, NEW YORK, July 23, 1884. JOHN T. BOYD, GEO, W. MCLEAN, JOHN W HALEN, Commissioners.

ARTHUR BERRY, Clerk.

### NEW AQUEDUCT.

## NOTICE OF APPLICATION FOR APPRAISAL.

NOTICE OF APPLICATION FOR APPRAISAL. PUBLIC NOTICE IS HEREBY GIVEN, THAT IT is the intention of the Counsel to the Corporation of the city of New York to make application to the So-preme Court for the appointment of Commissioners of Approximation will be made at a Special Term of said Court-house in White Pains, Westchester County, on the age day of August, 188, at ta o'clock noon. The object of such application is to obtain an order of hours, to be held in the Second Judicial District, at the Court-house in White Pains, Westchester County, on the age day of August, 188, at ta o'clock noon. The object of such application is to obtain an order of work, and the other two of whom shall reside in the county in which the real estate hereinafter described is situated, as commissioners of appraisal to ascertain and appraise the compensation to be made to the owners and all persons interested in the real estate hereinafter de-sense indicated in chapter 490 of the Laws of 1882. The real estate sought to be taken or affected as afore-budged reverse and the dut outy of New 90 fork, and the situated, as proposed to be taken or affected as afore-budged reverse and the dut of two or of the such of the thereal estate sought to be taken or affected as afore-budged reverse and the dut of two or of the such of the situated in chapter and the situated as afore-budged reverse and the dut of two or affected the suffice in the cuty of New York, on the 9th day of July, 1884, the

other in the Register's office in the County of Westches-ter, on the roth day of July, 1884, and each bearing the following certificate: source the second second second second second vision of Counter and of the Laws of 1885, do hereby control that this is one of six similar mass propared in coordance with the requirements of second second second and further certify that the same has been adopted by us in the manner prescribed in such section, this 6th day of June, 1884. ERANKLIN EDSON Mayor

FRANKLIN EDSON, Mayor, S. HASTINGS GRANT, Comptroller, S HASTINGS GRANT, Computer, HUBERT O. THOMPSON, Commissioner of Public Works, JAMES C. SPENCER, WM. DOWD, C. C. BALDWIN, Commissioners.

<text><text><text><text><text><text>

### TEMPORARY EASEMENT.

TEMPORARY LASEMENT. It is also proposed to acquire the right to use and occupy the surface of certain real estate for the construc-tion and until the completion of the said Aqueduct. The boundaries and descriptions of said real estate are as follows, such real estate being colored on said maps in yillow :

The boundaries and deterptions of such real state are abilities, such real examples being colored on said maps in selfar: Trist-A strip of land 7 feet 6½ inches in width on each side of the centre line of the survey of said Aquedate the state of the centre line of the lands now owned or occupied by the New York Central and Hudson River Railroad Company, on the easterly bank of the Harlen river, and distant northerly on said railroad line 79Åy feet from the prolongation of the northerly line of a road or street from Sedgwick avenue to Commerce avenue thence running on a course of south 6% 30 east 494Åy feet to the northwesterly line of Sedgwick avenue; said strip containing 4Å area, more or less, and including within its bound, 54 and re-Sedmod-A strip of land described as follows, to wit: Beginning at a point on the boundary line between the lands now or formerly of Joseph Godwin and the lands of Lewis G. Morris, where said boundary line is inter-sected by the westerly line of Sedgwick avenue, as shown upon said maps, and running thence (1) south 63° of 30° cast 237Å feet; thence (3) south 43° 47° west 20Åy feet; thence 13° 55° cast 20Åy feet to the place of beginning ; and strip of land containing 40° acces, more or less, and strip of land containing 40° acces, more or less, and and then bound and the strip of land strength and boundary line is inter-sected by the westerly line of Sedgwick avenue, as shown upon said maps, and running thence (1) south 5° of 30° cast 33° 55° cast 20Åy feet to the place of beginning ; and strip of land containing 40° acces, more or less, and in the land and containing 40° acces, more or less, and in the land and containing 40° acces, more or less, and the strip of land containing 40° acces, more or less, and strip of land containing 40° acces, more or less, and

including within its boundaries the parcels num reservedy as and ay. This degraming at a point on the northerly line of the Fordham Landing road, which point is distant north-westerly 1:75, fest from the northwest corner of the lodge dwelling house of Mrs. Sarah Cammann, as shown on said maps, thence running (1) south  $33^{\circ0}$  ay's west 53,76, feet; thence (2) north  $36^{\circ0}$  a's cast  $23^{\circ0}_{10}$  feet; thence (4) north  $38^{\circ0}$  a's cast,  $346^{\circ0}_{10}$  feet; thence (4) south  $38^{\circ0}$  a' cast  $23^{\circ0}_{10}$  feet; for (1) south  $38^{\circ0}_{10}$  arcs, more or less, and including within its boundaries the parcel beginning; said strip, of land containing  $38^{\circ0}_{10}$  arcs, more or less, and including within its boundaries the parcels numbered, respectively, 42, 43, and 44. TUNNEL SITES.

Better and the server of the server of said Aquedue server and distant software and the server of said aquedue server and server the server server

<text><text><text><text><text><text><text><text><text>