


THE CITY RECOR

Official Journal of The City of New York



VOLUME CXXXVIII NUMBER 26

TUESDAY, FEBRUARY 8, 2011

PRICE	\$4.00

TABLE OF CONTENTS
PUBLIC HEARINGS & MEETINGS
Banking Commission
Queens Borough President
City Council
City Planning Commission
Civilian Complaint Review Board 278
Community Boards
Employees' Retirement System
Franchise and Concession Review
Committee
Landmarks Preservation Commission 278

Transportation
COURT NOTICE
Supreme Court
Richmond County
See Court Notice Maps
PROPERTY DISPOSITION
Police
PROCUREMENT
Chief Medical Examiner
Agency Chief Contracting Officer283
Citywide Administrative Services283
Municipal Supply Services283
Vendor Lists

Comptroller
Bureau of Asset Management 283
Design and Construction
Contract Section
Health and Hospitals Corporation 284
Health and Mental Hygiene284
Agency Chief Contracting Officer284
Homeless Services
Office of Contracts and Procurement 284
Housing Authority
Purchasing Division
Juvenile Justice
Parks and Recreation
Revenue and Concessions

Police
Contract Administration Unit 284
School Construction Authority
Contract Administration284
Contract Services
AGENCY PUBLIC HEARINGS
Health and Mental Hygiene285
SPECIAL MATERIALS
City Planning
Collective Bargaining285
Changes in Personnel
READERS GUIDE 288

THE CITY RECORD

MICHAEL R. BLOOMBERG, Mayor

EDNA WELLS HANDY, Commissioner, Department of Citywide Administrative Services. **ELI BLACHMAN,** Editor of The City Record.

Published Monday through Friday, except legal holidays by the Department of Citywide Administrative Services of the City of New York under Authority of Section 1066 of the New York City Charter.

Subscription–\$500 a year; daily, \$4.00 a copy (\$5.00 by mail)

Periodicals Postage Paid at New York, N.Y. POSTMASTER: Send address changes to THE CITY RECORD, 1 Centre Street, Room 2208, New York, N.Y. 10007 - 1602

Editorial Office 1 Centre Street, Room 2208 New York N.Y. 10007-1602 Telephone (212) 669-8252

Subscription Changes/Information 1 Centre Street, Room 2208 New York N.Y. 10007-1602 Telephone (212) 669-8252

The City of New York Home Page provides Internet access via the WORLD WIDE WEB to solicitations and awards http://www.nyc.gov/cityrecord

Inc., d/b/a Pepe Gallo, to establish, maintain and operate an unenclosed sidewalk café located at 253 Tenth Avenue.

PUBLIC HEARINGS AND MEETINGS

See Also: Procurement; Agency Rules

BANKING COMMISSION

MEETING

PLEASE TAKE NOTICE THAT THERE WILL BE a meeting of the Banking Commission on Tuesday, February 15, 2011 at 2:00 P.M. in the Executive Conference Room at 66 John Street, 12th Floor, Manhattan.

QUEENS BOROUGH PRESIDENT

PUBLIC HEARINGS

In accordance with Section 241 of the New York City Charter, The Queens Borough Board will hold a public hearing on Wednesday, February 23rd, 2011, starting at 9:30 A.M. The hearing will be held in Room 200 in Queens Borough Hall, 120-55 Queens Boulevard, Kew Gardens.

This hearing is to obtain the views and recommendations of the community boards within the borough, residents of the borough and others with substantial interests in the borough on the proposals contained in the preliminary budget and on the capital and service needs of the borough.

Those wishing to testify can register to speak by calling (718) 286-2900 between the hours of 9:00 A.M. and 5:00 P.M. until Tuesday, February 22nd at 5:00 P.M. After that time, speakers will be added to the end of the list, on a first come first served basis. Thirty copies of the your written testimony must be provided at the time of the hearing.

CITY COUNCIL

■ PUBLIC HEARINGS

NOTICE IS HEREBY GIVEN THAT the Council has scheduled the following public hearings on the matters

The Subcommittee on Zoning and Franchises will hold a public hearing on the following matters in the Council Committee Room, 250 Broadway, 16th Floor, New York City, New York 10007, commencing at 9:30 A.M. on Tuesday, February 8, 2011:

PEPE GALLO

MANHATTAN CB - 4

Application pursuant to §20-226 of the Administrative Code of the City of New York, concerning the petition of Sonny Lou,

20105632 TCM

LA BONBONNIERE

MANHATTAN CB - 2 20115241 TCM

Application pursuant to §20-226 of the Administrative Code of the City of New York, concerning the petition of C & O Coffee Shop, Inc., d/b/a La Bonbonniere, to continue to maintain and operate an unenclosed sidewalk café located at 28 Eighth

CANZ BAR

QUEENS CB - 1

20115286 TCQ Application pursuant to §20-226 of the Administrative Code of the City of New York, concerning the petition of Canz Suffolk 1 Inc., d/b/a Canz Bar, to establish, maintain and operate an unenclosed sidewalk café located at 40-11 30th Avenue

APPLEBEE'S NEIGHBORHOOD BAR & GRILL MANHATTAN CB - 10

Application pursuant to §20-226 of the Administrative Code of the City of New York, concerning the petition of Harlem Apple, LLC, d/b/a/ Applebee's Neighborhood Bar & Grill, to establish, maintain and operate an unenclosed sidewalk café

The Subcommittee on Planning, Dispositions and Concessions will hold a public hearing on the following matters in the Council Committee Room, 250 Broadway, 16th Floor, New York City, New York 10007, commencing at 1:00 P.M. on Tuesday, February 8, 2011.

HARLEN PARK HOUSES PLAN AND PROJECT MANHATTAN CB - 10

Application submitted by the Department of Housing Preservation and Development pursuant to the New York Private Housing Finance Law for approval of a modification to a Plan and Project for property located at Block 1736/Lot 1, Council District 9, Borough of Manhattan.

HARLEN PARK HOUSES CONVEYANCE **MANHATTAN CB - 10** 20115XXX HAM

Application submitted by the Department of Housing Preservation and Development pursuant to the New York Private Housing Finance Law for the approval of a conveyance from the current owner to the new owner for property located at Block 1736/part of Lot 1, Council District 9, Borough of Manhattan.

CITY PLANNING COMMISSION

■ PUBLIC HEARINGS

NOTICE IS HEREBY GIVEN THAT RESOLUTIONS Have been adopted by the City Planning Commission Scheduling public hearings on the following matters to be held at Spector Hall, 22 Reade Street New York, New York, on Wednesday, February 16, 2011 at 10:00 A.M.

BOROUGH OF THE BRONX No. 1 EAST CLARKE PLACE

C 110162 HAX CD 4 IN THE MATTER OF an application submitted by the Department of Housing Preservation and Development (HPD) pursuant to Article 16 of the General Municipal Law of New

- the designation of property located at 12 East Clarke Place and 27 East 169th Street (Block 2839, Lots 10 and 36) as an Urban Development Action Area; and
- 2. an Urban Development Action Area Project for such area:

CD 6

to facilitate development of an 11-story building and a 13story building with a total of approximately 108 dwelling

BOROUGH OF BROOKLYN No. 2

CARROLL STREET REZONING

C 090225 ZMK

IN THE MATTER OF an application submitted by the Center for Negative Thinking LLC pursuant to Sections 197-c and 201 of the New York City Charter for an amendment of the Zoning Map, Section No 16a, changing from an M1-1 District to an R6B District property bounded by a line 100feet southwesterly of President Street, a line 240 feet northwesterly of Columbia Street, Carroll Street, and a line 375 feet northwesterly of Columbia Street, as shown on a diagram (for illustrative purposes only) dated October 25, 2010 and subject to the conditions of CEQR Declaration E-263.

20/30 CARROLL STREET REZONING C 110118 ZMK

IN THE MATTER OF an application submitted by the NYC Department of City Planning pursuant to Sections 197-c and 201 of the New York City Charter for an amendment of the Zoning Map, Section No 16a, changing from an M1-1 District to an R6B District property bounded by Carroll Street, a line 260 feet northwesterly of Columbia Street, a line midway between Carroll Street and Summit Street, and a line 380 feet northwesterly of Columbia Street, as shown on a diagram (for illustrative purposes only) dated October 25, 2010 and subject to the conditions of CEQR Declaration E-264.

No. 4

542-556 HOWARD AVENUE REZONING C 070579 ZMK

IN THE MATTER OF an application submitted by S& H Glazer Bros., Inc. pursuant to Sections 197-c and 201 of the New York City Charter for an amendment of the Zoning Map, Section No. 17b:

- changing from a C8-2 District to an R6A District 1. property bounded by Eastern Parkway, Howard Avenue, and Pitkin Avenue; and
- establishing within the proposed R6A District ${\bf a}$ C2-4 District bounded by Eastern Parkway, Howard Avenue, and Pitkin Avenue;

as shown on a diagram (for illustrative purposes only) dated November 15, 2010, and subject to the conditions of CEQR Declaration E-260.

BOROUGH OF MANHATTAN No. 5 C6-3A TEXT AMENDMENT

N 110167 ZRM

IN THE MATTER OF an application submitted by the Department of City Planning, the Office of the Manhattan Borough President, and Community Board 1, Manhattan pursuant to Section 201 of the New York City Charter, for an amendment of the Zoning Resolution of the City of New York, concerning Section 111-20 (Special Bulk Provisions for Area A1 through A7) relating to the Special Tribeca Mixed Use District in Community District 1, in the Borough of Manhattan.

Matter in underline is new, to be added Matter in strikeout is old, to be deleted Matter within # # is defined in Section 12-10 *** indicates where unchanged text appears in the Zoning

ARTICLE XI: SPECIAL PURPOSE DISTRICTS CHAPTER 1: SPECIAL TRIBECA MIXED USE DISTRICT

SPECIAL BULK PROVISIONS FOR AREAS A1 THROUGH A7

d) Areas A4, A5, A6 and A7

Except as set forth herein, the #bulk# regulations of the underlying district shall apply.

Height and setback regulations, as set forth in Section 35-24, shall be modified, as follows:

Area	Minimum base height (in ft.)	Maximum base height (in ft.)	Maximum #building# height (in ft.)
A4	60	70	140
A5	60	70	110
A6	60	85	120
A7	60	85	120

In For any #building# or portion thereof located within Area A4, a penthouse portion of a #building#, not exceeding ten feet in height, may be constructed within Area A4 above the maximum #building# height, provided that such penthouse portion is set back at least 25 feet from any #narrow street#. However, for any #building# or portion thereof located both within Area A4 and within an Historic District designated by the Landmarks Preservation Commission, the underlying height and setback regulations of Section 35-24 shall apply, except that the maximum height of such #buildings# or portions thereof shall be 160 feet and the 10 foot penthouse allowance set forth in this paragraph (1) shall not apply.

In Area A4, the provisions of this paragraph, (d) (1), shall not apply to any #building# located in Historic Districts designated by the Landmarks Preservation Commi

* * * Nos. 6, 7 & 8 9-17 SECOND AVENUE No. 6

CD 3 C 110140 HAM IN THE MATTER OF an application submitted by the Department of Housing Preservation and Development

- 1) pursuant to Article 16 of the General Municipal Law of New York State for:
 - the designation of property located at 9-17 Second Avenue (Block 456, Lots 27, 28, a) and 29); as an Urban Development Action Area; and
 - an Urban Development Action Area Project for such area; and b)
- 2) pursuant to Section 197-c of the New York City Charter for the disposition of such property, to a developer to be selected by HPD;

to facilitate the development of a 12-story mixed-use building with approximately 79 residential units.

No. 7

CD 3 C 110141 PQM

IN THE MATTER OF an application submitted by the New York City Department of Housing Preservation and Development, pursuant to Section 197-c of the New York City Charter for the acquisition of property located at 9-17 Second Avenue (Block 456, lots 27 and 28).

CD 3 N 110165 ZRM

IN THE MATTER OF an application submitted by the Department of City Planning pursuant to Section 201 of the New York City Charter, for an amendment of the Zoning Resolution of the City of New York, concerning the Inclusionary Housing Program.

Matter in underline is new, to be added Matter in strikeout is old, to be deleted Matter within # # is defined in Section 12-10 *** indicates where unchanged text appears in the Zoning

23-962

Additional requirements for homeownership affordable housing

The additional requirements of this Section shall apply to #homeownership affordable housing# on a #generating site# for the entire #regulatory period#.

 $(\underline{\mathbf{f}})$ Optional provisions for certain #new construction homeownership affordable housing#

> In Community District 3, Borough of Manhattan, #HPD# may modify the requirements for #new construction homeownership affordable housing# to facilitate #development# on a site that has been disposed of pursuant to Article 16 of the General Municipal Law as set forth in this paragraph (f), <u>inclusive</u>.

- #HPD# may permit a #household# to (1) occupy a #new construction homeownership affordable housing unit# as rental #affordable housing# if:
 - (i) no more than 120 days prior to the #regulatory agreement

date#, such #household# occupied a #dwelling unit# or #rooming unit# in a #building# located within on the #zoning lot# of such #new construction homeownership affordable housing#, pursuant to a lease or occupancy agreement to which one or more members of such #household# was a party or pursuant to a statutory tenancy; <u>and</u>

- (ii) no more than 120 days prior to the #regulatory agreement date#, the average rent for all occupied #dwelling units# or #rooming units# in such #building# did not exceed 30 percent of the #low income limit# divided by 12; and
- (iii) after the #regulatory agreement date#, such #building# is demolished and replaced with "new construction homeownership affordable housing#.
- (2)#HPD# may permit a #household# that is not an #eligible buyer#, but that meets the requirements of paragraph (f)(1) of this section, to purchase a #new $\underline{construction\ homeownership\ affordable}$ housing unit# at #sale#, provided that such #household# is a #low income household#, #moderate income household# or #middle income household#, as applicable.

Where a #new construction homeownership affordable housing unit# is purchased at a nominal price, the #appreciated price# for such #homeownership affordable housing unit# shall be the product of the #initial price# of such #homeownership affordable housing unit# and the #appreciation index# applicable at #resale# as specified in the #guidelines#.

- Special requirements for #homeownership (fg)preservation affordable housing#
- Special requirements for #homeownership (gh)substantial rehabilitation affordable housing#

BOROUGH OF QUEENS Nos. 9 & 10 162ND STREET DEMAPPING

* * *

No. 9 C 100228 MMQ IN THE MATTER OF an application submitted by the

Department of Housing Preservation and Development, pursuant to Sections 197-c and 199 of the New York City Charter and Section 5-430 et seq. of the New York City Administrative Code, for an amendment to the City Map involving:

- the elimination, discontinuance and closing of 162nd Street between 86th Avenue and Glenn Avenue; and
- the modification of grades necessitated thereby,

including authorization for any acquisition or disposition of real property related thereto, in accordance with Map No. 5011, dated July 9, 2010 and signed by the Borough President.

No. 10

C 100229 HAQ

 ${\bf IN} {\bf \ THE \ MATTER \ OF}$ an application submitted by the Department of Housing Preservation and Development (HPD):

- pursuant to Article 16 of the General Municipal 1) Law of New York State for:
 - a) the designation of property located at 161-79 86th Street (Block 9774, Lots 165, 167); as an Urban Development Action Area: and
 - an Urban Development Action Area b) Project for such area; and
- 2) pursuant to Section 197-c of the New York City Charter for the disposition of such property.

to facilitate the disposition of the property through HPD's Asset Sales Program.

No. 11 COMMUNITY BOARD 6 OFFICE SPACE **CD** 6 N 110203 PXQ

IN THE MATTER OF a Notice of Intent to acquire office space submitted by the Department of Citywide Administrative Services, pursuant to Section 195 of the New York City Charter for use of property located at 104-01 Metropolitan Avenue (Block 3240, Lot 41) (Queens Community Board 6

BOROUGH OF THE BRONX No. 12 NYPD ENFORCEMENT OPERATIONS OFFICE SPACE

N 110204 PXX IN THE MATTER OF a Notice of Intent to acquire office

space submitted by the Department of Citywide Administrative Services, pursuant to Section 195 of the New York City Charter for use of property located at 516 East Tremont Avenue (Block 2924, Lot 20) and 4231 Third Avenue (Block 3043, Lot 67) (NYPD Parking Enforcement District, Bronx Enforcement Operations offices and parking lot).

YVETTE V. GRUEL, Calendar Officer **City Planning Commission** 22 Reade Street, Room 2E New York, New York 10007 Telephone (212) 720-3370

f3-16

CIVILIAN COMPLAINT REVIEW **BOARD**

■ PUBLIC MEETING

The Civilian Complaint Review Board's monthly public meeting has been scheduled for Wednesday, February 9, 2011 at 10:00 A.M. at 40 Rector Street, 2nd Floor, New York, NY 10006. Photo ID is required to enter the building.

COMMUNITY BOARDS

■ PUBLIC HEARINGS

PUBLIC NOTICE IS HEREBY GIVEN THAT the following matters have been scheduled for public hearing by Community Boards:

BOROUGH OF QUEENS

COMMUNITY BOARD NO. 07 - Monday, February 14, 2011 at 7:00 P.M., Union Plaza Care Center, 33-23 Union Street,

#C 100457ZMQ

154th Street Rezoning IN THE MATTER OF an application submitted by 10-24 Associates, LLC, pursuant to Sections 197-c and 201 of the New York City Charter for an amendment of the Zoning Map; changing from an R2A district to an R3-1 district property.

PUBLIC NOTICE IS HEREBY GIVEN THAT the following matters have been scheduled for public hearing by Community Boards:

BOROUGH OF QUEENS

COMMUNITY BOARD NO. 07 - Monday, February 14, 2011, 7:00 P.M., Union Plaza Care Center, 33-23 Union Street, Flushing, NY

BSA# 156-03-BZ

Location: 135-35 Northern Boulevard, Flushing - RKO Keith's Action requested; is an amendment of a previously approved variance on December 13, 2005, to construct a 17-story mixed commercial/community facility and residential building in an R6/C2-2 zone.

● f8-14

EMPLOYEES' RETIREMENT SYSTEM

■ INVESTMENT MEETING

Please be advised that the next Investment Meeting of the Board of Trustees of the New York City Employees' Retirement System has been scheduled for Thursday, February 10, 2011 at 9:30 A.M. to be held at the New York City Employees' Retirement System, 335 Adams Street, 22nd Floor, Boardroom, Brooklyn, NY 11201-3751. f3-9

FRANCHISE AND CONCESSION **REVIEW COMMITTEE**

MEETING

PUBLIC NOTICE IS HEREBY GIVEN THAT the Franchise and Concession Review Committee will hold a Public Meeting on Wadnasday Fahruary 9, 2011 at 2:30 P.M. at 22 Raada Street, Spector Hall, Borough of Manhattan.

NOTE: Individuals requesting Sign Language Interpreters should contact the Mayor's Office of Contracts Services. Public Hearings Unit, 253 Broadway, 9th Floor, New York, NY 10007, (212) 788-7490, no later than SEVEN (7) BUSINESS DAYS PRIOR TO THE PUBLIC MEETING. TDD users should call Verizon relay service.

j31-f9

LANDMARKS PRESERVATION **COMMISSION**

■ PUBLIC HEARINGS

NOTICE IS HEREBY GIVEN that pursuant to the provisions of Title 25, chapter 3 of the Administrative Code of the City of New York (Sections 25-307, 25-308, 25,309, 25-313, 25-318, 25-320) (formerly Chapter 8-A, Sections 207-6.0, 207-7.0, 207-12.0, 207-17.0, and 207-19.0), on Tuesday, February 15, 2011 at 9:30 A.M. in the morning of that day, a public hearing will be held in the Conference Room at 1 Centre Street, 9th Floor, Borough of Manhattan with respect to the following properties and then followed by a public meeting. Any person requiring reasonable accommodation in order to participate in the hearing or attend the meeting should call or write the Landmarks Commission no later than five (5) business days before the hearing or meeting.

BINDING REPORT

BOROUGH OF BROOKLYN 11-1195 - Block 1183, lot 2-2 Eastern Parkway - Brooklyn Public Library - Individual

A Modern Classical style Library designed by Alfred Morton Githens and Francis Keally and built in 1935-41. Application is to install a rooftop generator and cooling tower. Community District 8.

CERTIFICATE OF APPROPRIATENESS BOROUGH OF BROOKLYN 11-3218 - Block 301, lot 15-24 Verandah Place - Cobble Hill Historic District A brick house built c.1862. Application is to install rooftop mechanical equipment. Community District 6.

CERTIFICATE OF APPROPRIATENESS BOROUGH OF BROOKLYN 10-8326 - Block 1063, lot 7-75 7th Avenue, aka 180 Berkeley Place - Park Slope Historic District

A Romanesque Revival style apartment house designed by M.J. Morrill and built in 1888. Application is to install an exhaust duct and new storefront infill. Community District 6.

CERTIFICATE OF APPROPRIATENESS BOROUGH OF MANHATTAN 11-5830 - Block 149, lot 7-87 Chambers Street - Tribeca South Historic District A vacant lot. Application is to construct a new building. Zoned C6-3A/TMU. Community District 1.

BINDING REPORT

BOROUGH OF MANHATTAN 09-2216 - Block 178, lot 7502-211-215 West Broadway, aka 120-124 Franklin Street Tribeca East Historic District

A neo-Grec style store and loft building, designed by Schweitzer & Diemer and built in 1901. Application is to replace entrance infill and install an intercom pedestal. Community District 1.

CERTIFICATE OF APPROPRIATENESS BOROUGH OF MANHATTAN 11-5404 - Block 178, lot 22-5 White Street - Tribeca East Historic District An Italianate and Second Empire style store and loft building designed by Isaac F. Duckworth and built in 1868. Application is to install new storefront infill, signage and lighting and to replace the loading platform.

CERTIFICATE OF APPROPRIATENESS BOROUGH OF MANHATTAN 11-4713 - Block 502, lot 38-167 Spring Street - SoHo-Cast Iron Historic District

Zoned TMU C6-2A. Community District 1.

Extension A Romanesque Revival style warehouse building, designed by Franklin Baylies, and built in 1989. Application is to replace windows. Community District 2.

CERTIFICATE OF APPROPRIATENESS BOROUGH OF MANHATTAN 11-5320 - Block 619, lot 74-75 Christopher Street, aka 116-18 7th Avenue and, aka 218-224 West 4th Street - Greenwich Village Historic District A commercial building designed by Phelps Barnum and built in 1932. Application is to install storefront infill. Community District 2.

CERTIFICATE OF APPROPRIATENESS BOROUGH OF MANHATTAN 11-4764 - Block 643, lot 70-81 Horatio Street - Greenwich Village Historic District A rowhouse designed by William Grant and built in 1870. Application is to construct a stair bulkhead and roof deck. Community District 2.

CERTIFICATE OF APPROPRIATENESS BOROUGH OF MANHATTAN 11-5917 - Block 607, lot 27-122-132 West 12th Street - Greenwich Village Historic District

An apartment house designed by H. I. Feldman and built in 1940-1941. Application is to construct a rear addition. Zoned R6. Community District 2.

CERTIFICATE OF APPROPRIATENESS BOROUGH OF MANHATTAN 11-4284 - Block 823, lot 76 -62 West 22nd Street - Ladies' Mile Historic District A converted dwelling, built in 1849. Application is to install storefront infill and signage. Community District 5.

CERTIFICATE OF APPROPRIATENESS BOROUGH OF MANHATTAN 11-4825 - Block 698, lot 18-515-519 West 26th Street - Chelsea West Historic District A vernacular style factory building designed by Abraham Ratner and built in 1921; and a daylight factory building designed by Rouse & Goldstone and built in 1911. Application is to replace windows and install mechanical equipment within window openings. Community District 4.

CERTIFICATE OF APPROPRIATENESS BOROUGH OF MANHATTAN 11-5223 - Block 1270, lot 29-7 West 54th Street - Phillip and Carrie Lehman House-Individual Landmark

A Beaux-Arts style townhouse designed by John H. Duncan and built in 1899-1900. Application is to install railings at the front areaway. Community District 4.

CERTIFICATE OF APPROPRIATENESS BOROUGH OF MANHATTAN 11-5447 - Block 1128, lot 1-329 Columbus Avenue - Upper West Side/Central Park West Historic District

A Renaissance Revival style apartment building designed by Lamb & Rich built in 1895-98. Application is to install signage. Community District 7.

CERTIFICATE OF APPROPRIATENESS BOROUGH OF MANHATTAN 11-5308 - Block 1244, lot 26-326 West 80th Street - Riverside Drive-West 80th Street Historic District

An Elizabethan Renaissance Revival style town house, designed by Clarence True, and built in 1898-99. Application is to construct a rooftop addition. Zoned R10A. Community District 7.

CERTIFICATE OF APPROPRIATENESS BOROUGH OF MANHATTAN 11-4175 - Block 1204, lot 1151 West 90th Street - Upper West Side/Central Park West Historic District A Renaissance Revival style rowhouse designed by Henry Andersen and built in 1893-94. Application is to replace windows, demolish portions of the rear extension and alter the rear facade. Community District 7.

CERTIFICATE OF APPROPRIATENESS BOROUGH OF MANHATTAN 114481 - Block 1841, lot 49-134 Manhattan Avenue - Manhattan Avenue Historic District

A Queen Anne and Romanesque Revival style rowhouse designed by C.P.H. Gilbert and built in 1886-87. Application is to construct a stair bulkhead. Community District 7.

CERTIFICATE OF APPROPRIATENESS BOROUGH OF MANHATTAN 11-6081 - Block 1841, lot 48-

136 Manhattan Avenue - Manhattan Avenue Historic District

A Queen Anne and Romanesque Revival style rowhouse designed by C.P.H. Gilbert and constructed in 1886-87. Application is to construct a rooftop addition and alter the rear facade. Community District 7.

CERTIFICATE OF APPROPRIATENESS BOROUGH OF MANHATTAN 11-1047 - Block 1416, lot 8-215 East 61st Street - Treadwell Farm Historic District A rowhouse designed by A. & S. Bussell and built in 1875 and later altered. Application is to construct a rear yard addition, replace windows and alter the facade. Zoned R8B. Community District 8.

CERTIFICATE OF APPROPRIATENESS BOROUGH OF MANHATTAN 11-5560 - Block 1504, lot 5-1 East 92nd Street - Carnegie Hill Historic District A neo-Renaissance style rowhouse designed by A. B. Ogden & Sons and built in 1890-91. Application is to replace windows. Community District 8.

BINDING REPORT

BOROUGH OF MANHATTAN 11-5813 - Block 1850, lot 1-Morningside Park, West 123rd Street Playground-Morningside Park - Scenic Landmark

A playground constructed in 1935, and redesigned in 1941 and 1992, within a public park designed in 1873 and revised in 1887, by Frederick Law Olmsted, Calvert Vaux, Jacob Wrey Mould, Julius Munckwitz, and Montgomery A. Kellogg. Application is to modify an existing playground, replace fencing and alter pathways. Community District 9.

f1-15

TRANSPORTATION

■ PUBLIC HEARINGS

RESCHEDULED HEARING

COMMUTER VAN SERVICE AUTHORITY APPLICATION Bronx/Manhattan

Notice is hereby given that the Department of Transportation is rescheduling a commuter van service authority public hearing that had been scheduled for Thursday, January 27, 2011 but was cancelled because of the weather. The Hearing has been rescheduled to Friday, February 18, 2011 and will be held at the Manhattan Borough President's Office, One Centre Street, 19th Floor South, New York, NY 10007 from 2:00 P.M. - 4:00 P.M.

The applicant, Heng Tong Transportation, Inc., proposes to operate a van service in the Boroughs of The Bronx and Manhattan. They can be reached at 126-13 11th Avenue, 2nd Floor, College Point, NY 11356. The applicant is proposing to use 15 van(s) daily to provide this service 16 hours a day.

Written comments in support or in opposition to this application may be sent to Ms. Dorothy Szorc at the New York City Department of Transportation, Division of Planning and Sustainability, 55 Water Street – 9th Floor, New York, NY 10041 no later than February 18, 2011. Any written comments received after this date may not be considered. Those opposing the application must clearly specify why the proposed additional van service will not meet present and/or future public convenience and necessity.

f1-8

1.

COURT NOTICE

SUPREME COURT

NOTICE

RICHMOND COUNTY **A PART 74** NOTICE OF PETITION INDEX NUMBER (CY) 4002/11

In the Matter of the Application of the CITY OF NEW YORK, relative to acquire title in fee simple to all or parts of,

ALBEE AVENUE

from Amboy Road to approximately 155 feet north of Amboy Road,

AMBOY ROAD

from Alvine Avenue to approximately 20 feet east of Poillon Avenue,

ANNADALE ROAD

from Amboy Road to Approximately 104 feet northeast of Furman Street,

COMMUNITY LANE

from Amboy Road to approximately 10 feet south of Amboy

FURMAN STREET

from Annadale Road to approximately 18 feet southeast of Annadale Road,

PHILIP AVENUE

from Amboy Road to approximately 10 feet south of Amboy

POILLON AVENUE

from Annadale Road to approximately 97 feet southeast of Annadale Road, $_$

POILLON AVENUE

from Amboy Road to approximately 8 feet south of Amboy

in the Borough of Staten Island, City of State of New York

PLEASE TAKE NOTICE that the Corporation Counsel of the City of New York intends to make application to the Supreme Court of the State of New York, Richmond County, IA Part 74, for certain relief.

The application will be made at the following time and place: At 360 Adams Street, 5th Floor, Room 538 in the Borough of Brooklyn, City and State of New York, on February 24, 2011 at 2:30 P.M., or as soon thereafter as counsel can be heard.

The application is for an order:

- 1) authorizing the City to file an acquisition map in the Office of the Clerk of Richmond County;
- directing that upon the filing of said map, title to the property sought to be acquired shall vest in the City;
- providing that just compensation therefor be ascertained and determined by the Supreme Court without a jury; and
- providing that notices of claim must be served and filed within one calendar year from the vesting date.

The City of New York, in this proceeding, intends to acquire title in fee simple to all or parts of certain real property, where not heretofore acquired for the reconstruction of roadways, including the installation of traffic lights, sidewalks, and pedestrian ramps, in the Borough of Staten Island, City and State of New York.

The description of the real property to be acquired is as

In the matter of describing the metes and bounds of certain parcels of land located in the bed of Amboy Road (80 feet wide) between Alvine Avenue (80 feet wide) and Pillon Avenue (80 feet wide) and Annadale Road (80 feet wide) between Amboy Road (80 feet wide) and Pine Terrace (80 feet wide), in which all streets mentioned are as laid out on the "City Map" of the City of New York, Borough of Staten Island, follows:

DAMAGE PARCEL 1 PART OF LOT 111 IN BLOCK 6511

Beginning at the northeastern corner of Lot 111, Block 6511;

- Running thence southeasterly, for 5.05 feet to an 1. angle point;
- 2. Thence continuing southwesterly, forming an interior angle of 82 degrees 11 minutes 42 seconds with the last mentioned course, for 112.22 feet to an angle point;
- Thence continuing northerly, forming an interior 3. angle of 90 degrees 31 minutes 13 seconds with the last mentioned course, for 5.00 feet to an angle Thence continuing northeasterly, forming an
- interior angle of 89 degrees 28 minutes 47 seconds with the last mentioned course, for 111.58 feet to the point of place of beginning. This damage parcel consists of a portion of tax lot 111 in

Staten Island tax block 6511 as shown on the "tax map" of the City of New York, Borough of Staten Island, as said "tax map" existed on December 7, 2008, and comprises an area of 559.5 square feet or 0.0128 acres.

DAMAGE PARCEL 2 PART OF LOT 30 IN BLOCK 6469

Beginning at the northwestern corner of Lot 30, Block 6469;

- 1. Running thence southeasterly, for 132.42 feet to an angle point;
- 2. Thence continuing southerly, forming an interior angle of 108 degrees 18 minutes 54 seconds with the last mentioned course, for 7.92 feet to an angle
- 3. Thence continuing northwesterly, forming an interior angle of 71 degrees 16 minutes 02 seconds with the last mentioned course, for 53.34 feet to a point of curvature;
- 4. Thence continuing westerly, on the arc of a circle, curving to the left, the radius of which is 300.00 feet, for 67.02 feet to a point.
- Thence continuing northwesterly, forming an 5. interior angle of 124 degrees 30 minutes 31 seconds with the tangent of the last mentioned course, for 20.63 feet to the point or place of beginning.

This damage parcel consists of a portion of tax lot 30 in Staten Island tax block 6469 as shown on the "tax map" of the City of New York, Borough of Staten Island, as said "tax map" existed on December 7, 2008, and comprises an area of 1,109.6 square feet or 0.0255 acres.

DAMAGE PARCEL 3 PART OF LOT 37 IN BLOCK 6469Beginning at the northwestern corner of Lot 37, Block 6469;

Running thence southeasterly, for 29.50 feet to an angle point;

- Thence continuing southerly, forming an interior angle of 127 degrees 45 minutes 13 seconds with the last mentioned course, for 10.71 feet to an angle
- Thence continuing northwesterly, forming an 3. interior angle of 50 degrees 36 minutes 56 seconds with the last mentioned course, for 33.58 feet to an
- Thence continuing northerly, forming an interior 4. angle of 109 degrees 56 minutes 46 seconds with the last mentioned course, for 7.92 feet to the point or place of beginning.

This damage parcel consists of a portion of tax lot 37 in Staten Island tax block 6469 as shown on the "tax map" of the City of New York, Borough of Staten Island, as said "tax map" existed on December 7, 2008, and comprises an area of 249.8 square feet or 0.0057 acres.

DAMAGE PARCEL 4

PART OF LOT 39 IN BLOCK 6469 Beginning at the northwestern corner of Lot 39, Block 6469;

- 1. Running thence easterly, for 43.00 feet to an angle
- 2. Thence continuing southerly, forming an interior angle of 127 degrees 45 minutes 13 seconds with the last mentioned course, for 13.84 feet to an angle
- Thence continuing westerly, forming an interior 3. angle of 48 degrees 27 minutes 27 seconds with the last mentioned course, for 31.69 feet to an angle point:
- Thence continuing westerly, forming an interior angle of 182 degrees 09 minutes 28 seconds with the last mentioned course, for 13.30 feet to an angle
- Thence continuing northerly, forming an interior 5. angle of 129 degrees 23 minutes 05 seconds with the last mentioned course, for 10.71 feet to the point or place of beginning.

This damage parcel consists of a portion of tax lot 39 in Staten Island tax block 6469 as shown on the "tax map" of the City of New York, Borough of Staten Island, as said "tax map" existed on December 7, 2008, and comprises an area of 409.5 square feet or 0.0094 acres.

DAMAGE PARCEL 5

PART OF LOT 43 IN BLOCK 6469 Beginning at the northwestern corner of Lot 43, Block 6469;

- Running thence southeasterly, for 115.10 feet to an 1. angle point;
- 2. Thence continuing southerly, forming an interior angle of 127 degrees 45 minutes 15 seconds with the last mentioned course, for 24.00 feet to an angle
- 3. Thence continuing northwesterly, forming an interior angle of 48 degrees 27 minutes 25 seconds with the last mentioned course, for 121.59 feet to an angle point;
- Thence continuing northerly, forming an interior angle of 131 degrees 32 minutes 33 seconds with the last mentioned course, for 13.84 feet to the point or place of beginning.

This damage parcel consists of a portion of tax lot 43 in Staten Island tax block 6469 as shown on the "tax map" of the City of New York, Borough of Staten Island, as said "tax map" existed on December 7, 2008, and comprises an area of 1,722.0 square feet or 0.0395 acres.

DAMAGE PARCEL 6 PART OF LOT 46 IN BLOCK 6469

Beginning at the northwestern corner of Lot 46, Block 6469;

- Running thence southeasterly, for 171.79 feet to an 1. angle point;
- Thence continuing southerly, forming an interior 2. angle of 128 degrees 32 minutes 03 seconds with the last mentioned course, for 19.01 feet to an angle
- Thence continuing westerly, forming an interior 3. angle of 74 degrees 04 minutes 27 seconds with the last mentioned course, for 26.99 feet to an angle
- 4. Thence continuing northerly, forming an interior angle of 105 degrees 23 minutes 34 seconds with the last mentioned course, for 12.20 feet to an angle
- 5. Thence continuing westerly, forming an interior angle of 240 degrees 02 minutes 18 seconds with the last mentioned course, for 12.94 feet to an angle point;
- Thence continuing westerly, forming an interior 6. angle of 177 degrees 45 minutes 41 seconds with the last mentioned course, for 53.71 feet to an angle
- 7. Thence continuing westerly, forming an interior angle of 172 degrees 29 minutes 48 seconds with the last mentioned course, for 44.12 feet to an angle
- Thence continuing westerly, forming an interior 8. angle of 179 degrees 27 minutes 03 seconds with the last mentioned course, for 26.65 feet to an angle point;
- 9. Thence continuing westerly, forming an interior angle of 173 degrees 00 minutes 50 seconds with the last mentioned course, for 1.42 feet to an angle point;
- 10. Thence continuing northerly, forming an interior angle of 131 degrees 32 minutes 35 seconds with the last mentioned course, for 24.00 feet to the point or place of beginning.

This damage parcel consists of a portion of tax lot 46 in Staten Island tax block 6469 as shown on the "tax map" of the City of New York, Borough of Staten Island, as said "tax map" existed on December 7, 2008, and comprises an area of 3,553.2 square feet or 0.0816 acres.

DAMAGE PARCEL 7 PART OF LOT 1 IN BLOCK 6247

Beginning at the southeastern corner of Lot 1, Block 6247;

- Running thence westerly, for 20.37 feet to an angle point:
- 2. Thence continuing westerly, forming an interior angle of 174 degrees 33 minutes 06 seconds with the last mentioned course, for 39.67 feet to an angle
- Thence continuing northwesterly, forming an 3. interior angle of 176 degrees 45 minutes 56 seconds with the last mentioned course, for 50.25 feet to an angle point;
- Thence continuing northwesterly, forming an 4. interior angle of $\overline{179}$ degrees $\overline{11}$ minutes $\overline{07}$ seconds with the last mentioned course, for 45.34 feet to an angle point;
- Thence continuing northerly, forming an interior 5. angle of 132 degrees 00 minutes 20 seconds with the last mentioned course, for 6.16 feet to an angle
- Thence continuing southeasterly, forming an 6. interior angle of $\overline{47}$ degrees 59 minutes $\overline{00}$ seconds with the last mentioned course, for 61.27 feet to an angle point;
- Thence continuing southeasterly, forming an 7. interior angle of 176 degrees 59 minutes 38 seconds with the last mentioned course, for 53.86 feet to an
- Thence continuing easterly, forming an interior 8. angle of 176 degrees 21 minutes 06 seconds with the last mentioned course, for 10.64 feet to an angle
- 9. Thence continuing easterly, forming an interior angle of 181 degrees 01 minutes 09 seconds with the last mentioned course, for 1.58 feet to an angle
- Thence continuing easterly, forming an interior 10. angle of 175 degrees 23 minutes 43 seconds with the last mentioned course, for 26.65 feet to an angle
- Thence continuing southeasterly, forming an 11. interior angle of 121 degrees 46 minutes 36 seconds with the last mentioned course, for 8.91 feet to the point or place of beginning.

This damage parcel consists of a portion of tax lot 1 in Staten Island tax block 6247 as shown on the "tax map" of the City of New York, Borough of Staten Island, as said "tax map" existed on December 7, 2008, and comprises an area of 837.1 square feet or 0.0192 acres.

DAMAGE PARCEL 8 PART OF LOT 10 IN BLOCK 6247

Beginning at the southeastern corner of Lot 1, Block 6247;

- 1. Running thence westerly, for 205.99 feet to an angle point;
- 2. Thence continuing northerly, forming an interior angle of 54 degrees 22 minutes 03 seconds with the last mentioned course, for 5.68 feet to an angle point;
- 3. Thence continuing easterly, forming an interior angle of 125 degrees 37 minutes 17 seconds with the last mentioned course, for 198.56 feet to an
- Thence continuing southeasterly, forming an 4. interior angle of 132 degrees 01 minutes 00 seconds with the last mentioned course, for 6.16 feet to the point or place of beginning.

This damage parcel consists of a portion of tax lot 10 in Staten Island tax block 6247 as shown on the "tax map" of the City of New York, Borough of Staten Island, as said "tax map" existed on December 7, 2008, and comprises an area of 930.4 square feet or 0.0214 acres.

DAMAGE PARCEL 9 PART OF LOT 20 IN BLOCK 6247

Beginning at the southeastern corner of Lot 20, Block 6247;

- Running thence northwesterly, for 114.36 feet to an 1. angle point;
- 2. Thence continuing northerly, forming an interior angle of 67 degrees 30 minutes 11 seconds with the last mentioned course, for 183.61 feet to an angle
- Thence continuing easterly, forming an interior 3. angle of 88 degrees 52 minutes 41 seconds with the last mentioned course, for 13.54 feet to an angle point;
- Thence continuing southerly, forming an interior angle of 56 degrees 50 minutes 14 seconds with the last mentioned course, for 16.85 feet to an angle point;
- 5. Thence continuing southerly, forming an interior angle of 215 degrees 56 minutes 55 seconds with the last mentioned course, for 125.92 feet to a point of curvature;
- Thence continuing southerly, on the arc of a circle, 6. curving to the right, the radius of which is 28.26 feet, for 32.14 feet to a point of compound curvature:
- Thence continuing southerly, on the arc of a circle, 7. curving to the right, the radius of which is 10.00 feet, for 8.49 feet to a point tangency;
- Thence continuing southeasterly, for 83.10 feet to 8. an angle point;
- 9. Thence continuing southwesterly, forming an interior angle of 51 degrees 25 minutes 09 seconds with the last mentioned course, for 10.79 feet to the point or place of beginning.

This damage parcel consists of a portion of lot 20 in Staten Island tax block 6247 as shown on the "tax map" of the City of New York, Borough of Staten Island, as said "tax map" existed on December 7, 2008, and comprises an area of 2,087.3 square feet or 0.0479 acres.

DAMAGE PARCEL 10 PART OF LOT 29 IN BLOCK 6247 Beginning at the northeastern corner of Lot 29, Block 6247;

- Running thence southeasterly, for 14.67 feet to an angle point;
- 2. Thence continuing southwesterly, forming an interior angle of 92 degrees 30 minutes 09 seconds with the last mentioned course, for 87.04 feet to an angle point;
- Thence continuing northwesterly, forming an 3. interior angle of 87 degrees 29 minutes 41 seconds with the last mentioned course, for 13.54 feet to an angle point;
- 4. Thence continuing northeasterly, forming an interior angle of 93 degrees 14 minutes 50 seconds with the last mentioned course, for 87.10 feet to the point or place of beginning;

This damage parcel consists of a portion of tax lot 29 in Staten Island tax block 6247 as shown on the "tax map" of the City of New York, Borough of Staten Island, as said "tax map" existed on December 7, 2008, and comprises an area of 1,226.9 square feet or 0.0282 acres.

DAMAGE PARCEL 11 PART OF LOT 34 IN BLOCK 6247

Beginning at the northeastern corner of Lot 34, Block 6247;

- 1. Running thence southeasterly, for 15.32 feet to an
- 2. Thence continuing southwesterly, forming an interior angle of 92 degrees 30 minutes 22 seconds with the last mentioned course, for 50.04 feet to an angle point;
- Thence continuing westerly, forming an interior 3. angle of 87 degrees 29 minutes 51 seconds with the last mentioned course, for 14.67 feet to an angle point;
- 4. Thence continuing northeasterly, forming an interior angle of 93 degrees 14 minutes 40 seconds with the last mentioned course, for 50.07 feet to the point or place of beginning.

This damage parcel consists of a portion of tax lot 34 in Staten Island tax block 6247 as shown on the "tax map" of the City of New York, Borough of Staten Island, as said "tax map" existed on December 7, 2008, and comprises an area of 749.8 square feet or 0.0172 acres.

DAMAGE PARCEL 12 PART OF LOT 37 IN BLOCK 6247

Beginning at the northeastern corner of Lot 37, Block 6247;

- Running thence southeasterly, for 15.97 feet to an 1. angle point;
- Thence continuing southeasterly, forming an 2. interior angle of 92 degrees 30 minutes 19 seconds with the last mentioned course, for 50.04 feet to an angle point;
- Thence continuing westerly, forming an interior 3. angle of 87 degrees 29 minutes 40 seconds with the last mentioned course, for 15.32 feet to an angle
- Thence continuing northerly, forming an interior 4. angle of 93 degrees 14 minutes 51 seconds with the last mentioned course, for 50.07 feet to the point or place of beginning.

This damage parcel consists of a portion of tax lot 37 in Staten Island tax block 6247 as shown on the "tax map" of the City of New York, Borough of Staten Island, as said "tax map" existed on December 7, 2008, and comprises an area of 782.2 square feet or 0.0180 acres.

DAMAGE PARCEL 13 PART OF LOT 40 IN BLOCK 6247

Beginning at the northeastern corner of Lot 40, Block 6247;

- Running thence southeasterly, for 18.32 feet to an 1.
- angle point; Thence continuing southwesterly, forming an 2.
- interior angle of 116 degrees 52 minutes 48 seconds with the last mentioned course, for 22.19 feet to an angle point; Thence continuing northwesterly, forming an 3.
- interior angle of 87 degrees 29 minutes 41 seconds with the last mentioned course, for 15.97 feet to an angle point; Thence continuing northeasterly, forming an 4.
- interior angle of 93 degrees 14 minutes 51 seconds with the last mentioned course, for 29.77 feet to the point or place of beginning.

This damage parcel consists of a portion of tax lot 40 in Staten Island tax block 6247 as shown on the "tax map" of the City of New York, Borough of Staten Island, as said "tax map" existed on December 7, 2008, and comprises an area of 418.7 square feet or 0.0096 acres.

DAMAGE PARCEL 14 PART OF LOT 37 IN BLOCK 6247

Beginning at the southeastern corner of Lot 37, Block 6247;

- Running thence southwesterly, for 19.86 feet to an angle point;
- Thence continuing northwesterly, forming an 2. interior angle of 64 degrees 30 minutes 10 seconds with the last mentioned course, for 48.10 feet to an angle point;
- Thence continuing southeasterly, forming an 3. interior angle of 24 degrees 22 minutes 31 seconds with the last mentioned course, for 43.43 feet to the point or place of beginning.

This damage parcel consists of a portion of tax lot 37 in Staten Island tax block 6247 as shown on the "tax map" of the City of New York, Borough of Staten Island, as said "tax map" existed on December 7, 2008, and comprises an area of 431.1 square feet or 0.0099 acres.

DAMAGE PARCEL 15

PART OF LOT 21 IN BLOCK 6246

Beginning at the southeastern intersection of Annadale Road and Poillon Avenue;

1. Running thence northwesterly, for 24.85 feet to an

- angle point
- 2. Thence continuing northeasterly, forming an interior angle of 117 degrees 37 minutes 22 seconds with the last mentioned course, for 48.06 feet to an angle point;
- 3. Thence continuing southeasterly, forming an interior angle of 89 degrees 58 minutes 41 seconds with the last mentioned course, for 22.09 feet to an angle point;
- 4. Thence continuing southwesterly, forming an interior angle of 89 degrees 57 minutes 03 seconds with the last mentioned course, for 59.57 feet to the point or place of beginning.

This damage parcel consists of a portion of tax lot 21 in Staten Island tax block 6246 as shown on the "tax map" of the City of New York, Borough of Staten Island, as said "tax map" existed on December 7, 2008, and comprises an area of 1,187.1 square feet or 0.0273 acres.

DAMAGE PARCEL 16 PART OF LOT 30 IN BLOCK 6246

Beginning at the southwestern intersection of Annadale Road and Furman Street;

- 1. Running thence southwesterly, for 115.43 feet to an angle point;
- 2. Thence continuing northwesterly, forming an interior angle of 90 degrees 02 minutes 57 seconds with the last mentioned course, for 22.09 feet to an angle point;
- 3. Thence continuing northeasterly, forming an interior angle of 90 degrees 01 minutes 19 seconds with the last mentioned course, for 128.05 feet to an angle point;
- 4. Thence continuing southeasterly, forming an interior angle of 75 degrees 39 minutes 47 seconds with the last mentioned course, for 27.77 feet to an angle point.
- 5. Thence continuing southwesterly, forming an interior angle of 89 degrees 24 minutes 29 seconds with the last mentioned course, for 6.74 feet to an angle point;
- 6. Thence continuing northwesterly, forming an interior angle of 90 degrees 29 minutes 48 seconds with the last mentioned course, for 3.03 feet to an the point or place of beginning.

This damage parcel consists of a portion of tax lot 30 in Staten Island tax block 6246 as shown on the "tax map" of the City of New York, Borough of Staten Island, as said "tax map" existed on December 7, 2008, and comprises an area of 2,802.3 square feet or 0.0643 acres.

DAMAGE PARCEL 17 PART OF LOT 108 IN BLOCK 6245

Beginning at the southeastern intersection of Annadale Road and Furman Street;

- 1. Running thence northwesterly, for 8.54 feet to an angle point;
- 2. Thence continuing northeasterly, forming an interior angle of 105 degrees 58 minutes 23 seconds with the last mentioned course, for 104.02 feet to an angle point;
- 3. Thence continuing southeasterly, forming an interior angle of 74 degrees 01 minutes 37 seconds with the last mentioned course, for 8.73 feet to an angle point;
- 4. Thence continuing southwesterly, forming an interior angle of 105 degrees 52 minutes 27 seconds with the last mentioned course, for 103.97 feet to the point or place of beginning.

This damage parcel consists of a portion of tax lot 108 in Staten Island tax block 6245 as shown on the "tax map" of the City of New York, Borough of Staten Island, as said "tax map" existed on December 7, 2008, and comprises an area of 863.8 square feet or 0.0198 acres.

DAMAGE PARCEL 18 PART OF LOT 222 IN BLOCK 6249 Beginning at the southeastern corner of Lot 222, Block 6249;

- 1. Running thence southwesterly, for 4.71 feet to an
- 2. Thence continuing southwesterly, forming an interior angle of 179 degrees 09 minutes 57 seconds with the last mentioned course, for 103.81 feet to an
- 3. Thence continuing northwesterly, forming an interior angle of 72 degrees 21 minutes 17 seconds with the last mentioned course, for 22.36 feet to an angle point;
- 4. Thence continuing northeasterly, forming an interior angle of 107 degrees 35 minutes 30 seconds with the last mentioned course, for 9.67 feet to an angle point.
- 5. Thence continuing southeasterly, forming an interior angle of 89 degrees 56 minutes 17 seconds with the last mentioned course, for 3.43 feet to an angle point;
- 6. Thence continuing northeasterly, forming an interior angle of 270 degrees 00 minutes 00 seconds with the last mentioned course, for 97.50 feet to an angle point;
- 7. Thence continuing southeasterly, forming an interior angle of 72 degrees 58 minutes 43 seconds with the last mentioned course, for 18.42 feet to the point or place of beginning.

This damage parcel consists of a portion of tax lot 222 in Staten Island tax block 6249 as shown on the "tax map" of the City of New York, Borough of Staten Island, as said "tax map" existed on August 17, 2009, and comprises an area of 1,962.7 square feet or 0.0451 acres.

DAMAGE PARCEL 19
PART OF LOT 174 IN BLOCK 6249
Beginning at the eastern most corner of Lot 174, Block 6249;

- Running thence southwesterly, for 31.50 feet to an angle point;
- 2. Thence continuing northwesterly, forming an interior angle of 72 degrees 21 minutes 15 seconds with the last mentioned course, for 22.39 feet to an angle point;
- 3. Thence continuing northeasterly, forming an interior angle of 107 degrees 35 minutes 42 seconds with the last mentioned course, for 31.49 feet to an angle point:
- 4. Thence continuing southeasterly, forming an interior angle of 72 degrees 24 minutes 30 seconds with the last mentioned course, for 22.36 feet to the point or place of beginning.

This damage parcel consists of a portion of tax lot 174 in Staten Island tax block 6249 as shown on the "tax map" of the City of New York, Borough of Staten Island, as said "tax map" existed on August 17, 2009, and comprises an area of 671.6 square feet or 0.0154 acres.

DAMAGE PARCEL 20 PART OF LOT 214 IN BLOCK 6249

Beginning at the southeastern corner of Lot 214, Block 6249;

- Running thence southwesterly, for 158.96 feet to an angle point;
- 2. Thence continuing northwesterly, forming an interior angle of 72 degrees 21 minutes 09 seconds with the last mentioned course, for 18.05 feet to a point;
- 3. Thence continuing northeasterly on the arc of a circle curving to the left, the radius of which is 2,634.48 feet, the tangent of which forms an interior angle of 106 degrees 03 minutes 54 seconds with the last mentioned course, for 91.28 feet to a point;
- 4. Thence continuing northeasterly, forming an interior angle of 179 degrees 34 minutes 26 seconds with the tangent of the last mentioned course, for 55.65 feet to an angle point;
- 5. Thence continuing northwesterly, forming an interior angle of 271 degrees 08 minutes 14 seconds with the last mentioned course, for 5.48 feet to an angle point;
- 6. Thence continuing northeasterly, forming an interior angle of 87 degrees 13 minutes 18 seconds with the last mentioned course, for 12.96 feet to an angle point;
- 7. Thence continuing northeasterly, forming an interior angle of 181 degrees 36 minutes 45 seconds with the last mentioned course, for 0.50 feet to an angle point:
- 8. Thence continuing southeasterly, forming an interior angle of 72 degrees 25 minutes 46 seconds with the last mentioned course, for 22.39 feet to a the point or place of beginning.

This damage parcel consists of a portion of tax lot 214 in Staten Island tax block 6249 as shown on the "tax map" of the City of New York, Borough of Staten Island, as said "tax map" existed on August 17, 2009, and comprises an area of 2,668.6 square feet or 0.0613 acres.

DAMAGE PARCEL 21

PART OF LOT 207 IN BLOCK 6249 Beginning at the southwestern corner of Lot 207, Block 6249;

- Running thence northwesterly, for 19.09 feet to an angle point;
- 2. Thence continuing northeasterly, forming an interior angle of 105 degrees 28 minutes 16 seconds with the last mentioned course, for 138.22 feet to an angle point;
- 3. Thence continuing southeasterly, forming an interior angle of 74 degrees 31 minutes 18 seconds with the last mentioned course, for 18.05 feet to an angle point;
- 4. Thence continuing southwesterly, forming an interior angle of 105 degrees 53 minutes 41 seconds with the last mentioned course, for 138.50 feet to the point or place of beginning.

This damage parcel consists of a portion of tax lot 207 in Staten Island tax block 6249 as shown on the "tax map" of the City of New York, Borough of Staten Island, as said "tax map" existed on August 17, 2009, and comprises an area of 2,473.6 square feet or 0.0568 acres.

$\begin{array}{c} \text{DAMAGE PARCEL 22} \\ \text{PART OF LOT 200 IN BLOCK 6249} \end{array}$

Beginning at the northeastern intersection of Hoda Place and Annadale Road;

- 1. Running thence northeasterly, for 2.51 feet to an angle point;
- 2. Thence continuing southeasterly, forming an interior angle of 92 degrees 53 minutes 12 seconds with the last mentioned course, for 7.07 feet to an angle point:
- 3. Thence continuing northeasterly, forming an interior angle of 266 degrees 26 minutes 32 seconds with the last mentioned course, for 42.87 feet to an angle point;
- 4. Thence continuing southeasterly, forming an interior angle of 74 degrees 41 minutes 19 seconds with the last mentioned course, for 19.09 feet to an angle point.
- 5. Thence continuing southwesterly, forming an interior angle of 105 degrees 53 minutes 40 seconds with the last mentioned course, for 54.20 feet to an angle point:
- 6. Thence continuing northwesterly, forming an interior angle of 92 degrees 58 minutes 29 seconds with the last mentioned course, for 35.29 feet to an angle point;
- 7. Thence continuing northeasterly, forming an interior angle of 90 degrees 00 minutes 00 seconds with the last mentioned course, for 15.03 feet to an

- angle point
- 8. Thence continuing southeasterly, forming an interior angle of 89 degrees 49 minutes 51 seconds with the last mentioned course, for 10.18 feet to the point or place of beginning.

This damage parcel consists of a portion of tax lot 200 in Staten Island tax block 6249 as shown on the "tax map" of the City of New York, Borough of Staten Island, as said "tax map" existed on August 17, 2009, and comprises an area of 1,339.5 square feet or 0.0308 acres.

DAMAGE PARCEL 23

PART OF LOT 200 IN BLOCK 6249 Beginning at the southern intersection of Hoda Place and

- Running thence northeasterly, for 1.07 feet to an
- angle point;

 Thence continuing northwesterly, forming an interior angle of 272 degrees 53 minutes 12 seconds with the last mentioned course, for 7.15 feet to an angle point;
- 3. Thence continuing northeasterly, forming an interior angle of 90 degrees 00 minutes 00 seconds with the last mentioned course, for 15.00 feet to an angle point;
- 4. Thence continuing southeasterly, forming an interior angle of 90 degrees 00 minutes 00 seconds with the last mentioned course, for 33.73 feet to an angle point.
- 5. Thence continuing southwesterly, forming an interior angle of 87 degrees 01 minutes 31 seconds with the last mentioned course, for 28.26 feet to an angle point;
- 6. Thence continuing northwesterly, forming an interior angle of 74 degrees 06 minutes 20 seconds with the last mentioned course, for 20.28 feet to an angle point:
- 7. Thence continuing northeasterly, forming an interior angle of 105 degrees 18 minutes 41 seconds with the last mentioned course, for 5.70 feet to an angle point.
- 8. Thence continuing northwesterly, forming an interior angle of 274 degrees 21 minutes 58 seconds with the last mentioned course, for 6.33 feet to the point or place of beginning.

This damage parcel consists of a portion of tax lot 200 in Staten Island tax block 6249 as shown on the "tax map" of the City of New York, Borough of Staten Island, as said "tax map" existed on August 17, 2009, and comprises an area of 700.6 square feet or 0.0161 acres.

DAMAGE PARCEL 24 PART OF LOT 38 IN BLOCK 6249

Beginning at the southeastern corner of Lot 38, Block 6249;

- 1. Running thence southwesterly, for 59.46 feet to an angle point;
- 2. Thence continuing northwesterly, forming an interior angle of 86 degrees 18 minutes 24 seconds with the last mentioned course, for 20.19 feet to an angle point;
- 3. Thence continuing northeasterly, forming an interior angle of 93 degrees 06 minutes 36 seconds with the last mentioned course, for 63.72 feet to an angle point;
- 4. Thence continuing southeasterly, forming an interior angle of 74 degrees 41 minutes 19 seconds with the last mentioned course, for 20.28 feet to the point or place of beginning.

This damage parcel consists of a portion of tax lot 40 in Staten Island tax block 6249 as shown on the "tax map" of the City of New York, Borough of Staten Island, as said "tax map" existed on August 17, 2009, and comprises an area of 1,222.2 square feet or 0.0281 acres.

DAMAGE PARCEL 25 PART OF LOT 33 IN BLOCK 6249

Beginning at the southeastern corner of Lot 33, Block 6249;

- 1. Running thence southeasterly, for 78.97 feet to an angle point;
- 2. Thence continuing northwesterly, forming an interior angle of 80 degrees 17 minutes 27 seconds with the last mentioned course, for 21.24 feet to an angle point:
- 3. Thence continuing northeasterly, forming an interior angle of 99 degrees 07 minutes 34 seconds with the last mentioned course, for 76.70 feet to an angle point;
- 4. Thence continuing southeasterly, forming an interior angle of 86 degrees 53 minutes 24 seconds with the last mentioned course, for 20.19 feet to the point or place of beginning.

This damage parcel consists of a portion of tax lot 33 in Staten Island tax block 6249 as shown on the "tax map" of the City of New York, Borough of Staten Island, as said "tax map" existed on August 17, 2009, and comprises an area of 1,599.7 square feet or 0.0367 acres.

DAMAGE PARCEL 26 PART OF LOT 30 IN BLOCK 6249 the southeastern corner of Lot 30. Block 62

Beginning at the southeastern corner of Lot 30, Block 6249;

- 1. Running thence southwesterly, for 26.61 feet to an angle point;
- 2. Thence continuing southwesterly, forming an interior angle of 175 degrees 30 minutes 12 seconds with the last mentioned course, for 23.40 feet to an angle point:
- 3. Thence continuing northwesterly, forming an interior angle of 84 degrees 47 minutes 16 seconds with the last mentioned course, for 19.89 feet to an angle point;
- 4. Thence continuing northeasterly, forming an interior angle of 99 degrees 07 minutes 34 seconds with the last mentioned course, for 50.16 feet to an angle point;

5. Thence continuing southeasterly, forming an interior angle of 80 degrees 52 minutes 26 seconds with the last mentioned course, for 21.24 feet to the point or place of beginning.

This damage parcel consists of a portion of tax lot 30 in Staten Island tax block 6249 as shown on the "tax map" of the City of New York, Borough of Staten Island, as said "tax map" existed on August 17, 2009, and comprises an area of 1,042.9 square feet or 0.0239 acres.

DAMAGE PARCEL 27 PART OF LOT 25 IN BLOCK 6249

Beginning at the southeastern corner of Lot 25, Block 6249;

- 1. Running thence southwesterly, for 51.67 feet to an angle point:
- 2. Thence continuing southwesterly, forming an interior angle of 175 degrees 23 minutes 11 seconds with the last mentioned course, for 36.45 feet to an angle point:
- 3. Thence continuing northwesterly, forming an interior angle of 84 degrees 30 minutes 16 seconds with the last mentioned course, for 11.04 feet to an angle point;
- 4. Thence continuing northeasterly, forming an interior angle of 104 degrees 01 minutes 23 seconds with the last mentioned course, for 88.07 feet to an angle point;
- 5. Thence continuing southeasterly, forming an interior angle of 80 degrees 52 minutes 26 seconds with the last mentioned course, for 19.89 feet to the point or place of beginning.

This damage parcel consists of a portion of tax lot 25 in Staten Island tax block 6249 as shown on the "tax map" of the City of New York, Borough of Staten Island, as said "tax map" existed on August 17, 2009, and comprises an area of 1,421.6 square feet or 0.0326 acres.

DAMAGE PARCEL 28 PART OF LOT 21 IN BLOCK 6249

Beginning at the southeastern corner of Lot 21, Block 6249;

- 1. Running thence southwesterly, for 17.89 feet to an angle point;
- 2. Thence continuing southwesterly, forming an interior angle of 163 degrees 38 minutes 20 seconds with the last mentioned course, for 57.11 feet to an angle point;
- 3. Thence continuing northeasterly, forming an interior angle of 03 degrees 50 minutes 51 seconds with the last mentioned course, for 44.50 feet to an angle point;
- 4. Thence continuing northeasterly, forming an interior angle of 201 degrees 02 minutes 28 seconds with the last mentioned course, for 30.64 feet to an angle point:
- 5. Thence continuing southeasterly, forming an interior angle of 75 degrees 58 minutes 37 seconds with the last mentioned course, for 11.04 feet to the point or place of beginning.

This damage parcel consists of a portion of tax lot 21 in Staten Island tax block 6249 as shown on the "tax map" of the City of New York, Borough of Staten Island, as said "tax map" existed on August 17, 2009, and comprises an area of 307.0 square feet or 0.0070 acres.

ROADWAY PARCEL

Beginning at the northwestern intersection of Alvine Avenue and Amboy Road;

- 1. Running thence northeasterly, for 281.11 feet to an angle point;
- 2. Thence continuing northwesterly, forming an interior angle of 297 degrees 58 minutes 58 seconds with the last mentioned course, for 1.47 feet to an angle point:
- 3. Thence continuing northeasterly, forming an interior angle of 63 degrees 23 minutes 16 seconds with the last mentioned course, for 38.04 feet to an angle point;
- 4. Thence continuing northwesterly, forming an interior angle of 266 degrees 08 minutes 08 seconds with the last mentioned course, for 167.56 feet to an angle point:
- 5. Thence continuing northeasterly, forming an interior angle of 90 degrees 10 minutes 20 seconds with the last mentioned course, for 80.00 feet to an angle point:
- 6. Thence continuing southeasterly, forming an interior angle of 89 degrees 49 minutes 44 seconds with the last mentioned course, for 148.52 feet to an angle point;
- 7. Thence continuing northeasterly, forming an interior angle of 275 degrees 34 minutes 55 seconds with the last mentioned course, for 60.29 feet to an angle point:
- 8. Thence continuing northeasterly, forming an interior angle of 179 degrees 59 minutes 49 seconds with the last mentioned course, for 20.10 feet to an angle point:
- 9. Thence continuing northeasterly, forming an interior angle of 180 degrees 00 minutes 16 seconds with the last mentioned course, for 40.19 feet to an angle point;
- 10. Thence continuing northeasterly, forming an interior angle of 179 degrees 59 minutes 54 seconds with the last mentioned course, for 62.57 feet to an angle point:
- 11. Thence continuing southeasterly, forming an interior angle of 101 degrees 04 minutes 22 seconds with the last mentioned course, for 11.50 feet to an angle point;
- 12. Thence continuing northeasterly, forming an interior angle of 258 degrees 57 minutes 31 seconds with the last mentioned course, for 75.00 feet to an angle point;
- 13. Thence continuing northeasterly, forming an interior angle of 183 degrees 50 minutes 52 seconds

- with the last mentioned course, for 44.50 feet to an angle point;
- 14. Thence continuing northeasterly, forming an interior angle of 201 degrees 02 minutes 28 seconds with the last mentioned course, for 314.98 feet to an angle point;
- 15. Thence continuing northwesterly, forming an interior angle of 274 degrees 21 minutes 58 seconds with the last mentioned course, for 6.33 feet to an angle point:
- 16. Thence continuing northeasterly, forming an interior angle of 86 degrees 18 minutes 17 seconds with the last mentioned course, for 1.07 feet to an angle point;
- 17. Thence continuing northwesterly, forming an interior angle of 272 degrees 53 minutes 12 seconds with the last mentioned course, for 7.15 feet to an angle point:
- 18. Thence continuing northeasterly, forming an interior angle of 90 degrees 00 minutes 00 seconds with the last mentioned course, for 15.00 feet to an angle point;
- 19. Thence continuing southeasterly, forming an interior angle of 90 degrees 00 minutes 00 seconds with the last mentioned course, for 42.04 feet to an angle point;
- 20. Thence continuing northeasterly, forming an interior angle of 265 degrees 49 minutes 37 seconds with the last mentioned course, for 30.08 feet to an angle point;
- 21. Thence continuing northwesterly, forming an interior angle of 274 degrees 10 minutes 23 seconds with the last mentioned course, for 44.23 feet to an angle point;
- 22. Thence continuing northeasterly, forming an interior angle of 90 degrees 00 minutes 03 seconds with the last mentioned course, for 15.03 feet to an angle point:
- 23. Thence continuing southeasterly, forming an interior angle of 89 degrees 49 minutes 51 seconds with the last mentioned course, for 10.18 feet to an angle point;
- 24. Thence continuing northeasterly, forming an interior angle of 267 degrees 16 minutes 56 seconds with the last mentioned course, for 2.51 feet to an angle point:
- 25. Thence continuing southeasterly, forming an interior angle of 92 degrees 53 minutes 12 seconds with the last mentioned course, for 7.07 feet to an angle point;
- 26. Thence continuing northeasterly, forming an interior angle of 266 degrees 26 minutes 32 seconds with the last mentioned course, for 42.87 feet to an angle point;
- 27. Thence continuing northeasterly, forming an interior angle of 182 degrees 08 minutes 44 seconds with the last mentioned course, for 138.22 feet to a point:

28.

- Thence continuing northeasterly, on the arc of a circle curving to the left, the radius of which is 2,634.48 feet, the tangent of which forms an interior angle of 180 degrees 36 minutes 11 seconds with the last mentioned course, for 91.28 feet to a point;
- 29. Thence continuing northeasterly, forming an interior angle of 179 degrees 34 minutes 26 seconds with the tangent of the last mentioned course, for 55.65 feet to an angle point;
- 30. Thence continuing northwesterly, forming an interior angle of 271 degrees 08 minutes 14 seconds with the last mentioned course, for 5.48 feet to an angle point;
- 31. Thence continuing northeasterly, forming an interior angle of 87 degrees 13 minutes 18 seconds with the last mentioned course, for 12.96 feet to an angle point:
- 32. Thence continuing northeasterly, forming an interior angle of 181 degrees 36 minutes 45 seconds with the last mentioned course, for 41.66 feet to an angle point;
- 33. Thence continuing southeasterly, forming an interior angle of 89 degrees 56 minutes 17 seconds with the last mentioned course, for 3.43 feet to an angle point;
- 34. Thence continuing northeasterly, forming an interior angle of 270 degrees 00 minutes 00 seconds with the last mentioned course, for 97.50 feet to an angle point;
- 35. Thence continuing southeasterly, forming an interior angle of 72 degrees 58 minutes 43 seconds with the last mentioned course, for 18.42 feet to an angle point;
- 36. Thence continuing southwesterly, forming an interior angle of 107 degrees 58 minutes 15 seconds with the last mentioned course, for 4.71 feet to an angle point;
- 37. Thence continuing southeasterly, forming an interior angle of 246 degrees 20 minutes 17 seconds with the last mentioned course, for 38.26 feet to an angle point;
 38. Thence continuing southeasterly, forming an
- interior angle of 186 degrees 48 minutes 03 seconds with the last mentioned course, for 8.73 feet to an angle point;

 39. Thence continuing southwesterly, forming an
- with the last mentioned course, for 103.97 feet to an angle point;

 40. Thence continuing southeasterly, forming an interior angle of 254 degrees 0.7 minutes 22 greends.

interior angle of 105 degrees 52 minutes 27 seconds

- interior angle of 254 degrees 07 minutes 32 seconds with the last mentioned course, for 34.95 feet to an angle point;

 41. Thence continuing southwesterly, forming an
- 1. Thence continuing southwesterly, forming an interior angle of 89 degrees 30 minutes 13 seconds with the last mentioned course, for 60.00 feet to an angle point;
- 42. Thence continuing northwesterly, forming an interior angle of 90 degrees 29 minutes 48 seconds

- with the last mentioned course, for 3.03 feet to an angle point;
- 43. Thence continuing southwesterly, forming an interior angle of 284 degrees 21 minutes 40 seconds with the last mentioned course, for 175.00 feet to an angle point;
- 44. Thence continuing southeasterly, forming an interior angle of 242 degrees 26 minutes 55 seconds with the last mentioned course, for 138.97 feet to an angle point;
- 45. Thence continuing southwesterly, forming an interior angle of 89 degrees 58 minutes 13 seconds with the last mentioned course, for 80.00 feet to an angle point;
- 46. Thence continuing northwesterly, forming an interior angle of 90 degrees 01 minutes 47 seconds with the last mentioned course, for 103.59 feet to an angle point;
- 47. Thence continuing southwesterly, forming an interior angle of 296 degrees 52 minutes 53 seconds with the last mentioned course, for 209.31 feet to an angle point;
- 48. Thence continuing southwesterly, forming an interior angle of 144 degrees 19 minutes 53 seconds with the last mentioned course, for 16.85 feet to an angle point;
- 49. Thence continuing southwesterly, forming an interior angle of 215 degrees 56 minutes 55 seconds with the last mentioned course, for 125.92 feet to point of tangency;
- 50. Thence continuing southwesterly, on the arc of a circle, curving to the left, the radius of which is 28.26 feet, for 32.14 feet to a point of compound curvature:
- 51. Thence continuing southeasterly, on the arc of a circle, curving to the left, the radius of which is 10.00 feet, for 8.49 feet to a point of curvature;
- 52. Thence continuing southeasterly, forming a tangent with the last mentioned course, for 83.10 feet to an angle point;
- 53. Thence continuing southwesterly, forming an interior angle of 51 degrees 24 minutes 37 seconds with the last mentioned course, for 5.11 feet to an angle point;
- 54. Thence continuing southeasterly, forming an interior angle of 305 degrees 37 minutes 49 seconds with the last mentioned course, for 259.82 feet to an angle point;
- 55. Thence continuing southeasterly, forming an interior angle of 183 degrees 00 minutes 22 seconds with the last mentioned course, for 53.86 feet to an angle point:
- 56. Thence continuing southeasterly, forming an interior angle of 183 degrees 38 minutes 54 seconds with the last mentioned course, for 10.64 feet to an angle point:
- 57. Thence continuing southeasterly, forming an interior angle of 181 degrees 01 minutes 09 seconds with the last mentioned course, for 1.58 feet to an angle point;
- 58. Thence continuing southeasterly, forming an interior angle of 184 degrees 36 minutes 17 seconds with the last mentioned course, for 26.65 feet to an angle point;
- 59. Thence continuing northwesterly, forming an interior angle of 301 degrees 46 minutes 36 seconds with the last mentioned course, for 19.02 feet to an angle point:
- 60. Thence continuing northeasterly, forming an interior angle of 68 degrees 39 minutes 01 seconds with the last mentioned course, for 85.89 feet to an angle point;
- 61. Thence continuing southeasterly, forming an interior angle of 111 degrees 20 minutes 59 seconds with the last mentioned course, for 22.09 feet to an angle point:
- 62. Thence continuing northeasterly, forming an interior angle of 265 degrees 59 minutes 29 seconds with the last mentioned course, for 20.13 feet to an angle point:
- 63. Thence continuing southeasterly, forming an interior angle of 77 degrees 44 minutes 11 seconds with the last mentioned course, for 60.30 feet to an angle point;
- 64. Thence continuing southwesterly, forming an interior angle of 98 degrees 57 minutes 36 seconds with the last mentioned course, for 3.21 feet to an angle point;
- 65. Thence continuing southeasterly, forming an interior angle of 278 degrees 45 minutes 35 seconds with the last mentioned course, for 6.28 feet to an angle point;
- 66. Thence continuing southwesterly, forming an interior angle of 74 degrees 36 minutes 26 seconds with the last mentioned course, for 82.98 feet to an angle point;
- 67. Thence continuing northwesterly, forming an interior angle of 105 degrees 23 minutes 34 seconds with the last mentioned course, for 12.20 feet to an angle point;
- 68. Thence continuing northwesterly, forming an interior angle of 240 degrees 02 minutes 18 seconds with the last mentioned course, for 12.94 feet to an angle point;
- 69. Thence continuing northwesterly, forming an interior angle of 177 degrees 45 minutes 41 seconds with the last mentioned course, for 53.71 feet to an angle point:
- 70. Thence continuing northwesterly, forming an interior angle of 172 degrees 29 minutes 48 seconds with the last mentioned course, for 44.12 feet to an angle point;
- 71. Thence continuing northwesterly, forming an interior angle of 179 degrees 27 minutes 03 seconds with the last mentioned course, for 26.65 feet to an angle point:
- 72. Thence continuing northwesterly, forming an interior angle of 173 degrees 00 minutes 50 seconds

- with the last mentioned course, for 154.70 feet to an angle point;
- 73. Thence continuing northwesterly, forming an interior angle of 182 degrees 09 minutes 28 seconds with the last mentioned course, for 46.88 feet to an angle point;
- 74. Thence continuing northwesterly, forming an interior angle of 181 degrees 12 minutes 48 seconds with the last mentioned course, for 53.34 feet to a point of tangency;
- Thence continuing northwesterly, on the arc of a 75. circle, curving to the left, the radius of which is 300.00 feet, for 188.85 feet to a point of curvature;
- Thence continuing southeasterly, forming an 76. interior angle of 282 degrees 17 minutes 01 seconds with the tangent of the last mentioned course, for 6.77 feet to an angle point;
- 77. Thence continuing southwesterly, forming an interior angle of 86 degrees 08 minutes 28 seconds with the last mentioned course, for 60.14 feet to an angle point;
- Thence continuing northwesterly, forming an 78. interior angle of 93 degrees 51 minutes 32 seconds with the last mentioned course, for 10.03 feet to an
- Thence continuing southwesterly, forming an 79. interior angle of 266 degrees 01 minutes 50 seconds with the last mentioned course, for 200.48 feet to an angle point;
- 80. Thence continuing southeasterly, forming an interior angle of 273 degrees 58 minutes 10 seconds with the last mentioned course, for 9.72 feet to an angle point;
- 81. Thence continuing southwesterly, forming an interior angle of 82 degrees 04 minutes 38 seconds with the last mentioned course, for 60.58 feet to an
- Thence continuing northwesterly, forming an 82. interior angle of 97 degrees 55 minutes 24 seconds with the last mentioned course, for 5.53 feet to an angle point;
- Thence continuing southwesterly, forming an 83. interior angle of 266 degrees 01 minutes 50 seconds with the last mentioned course, for 38.99 feet to an angle point;
- Thence continuing southwesterly, forming an 84. interior angle of 175 degrees 51 minutes 53 seconds with the last mentioned course, for 75.16 feet to an
- Thence continuing northwesterly, forming an 85. interior angle of 97 degrees 44 minutes 50 seconds with the last mentioned course, for 9.58 feet to an angle point;
- Thence continuing southwesterly, forming an 86. interior angle of 262 degrees 11 minutes 42 seconds with the last mentioned course, for 112.22 feet to an angle point;
- 87. Thence continuing northwesterly, forming an interior angle of 90 degrees 31 minutes 13 seconds with the last mentioned course, for 5.00 feet to an angle point;
- 88. Thence continuing southwesterly, forming an interior angle of 269 degrees 28 minutes 47 seconds with the last mentioned course, for 82.92 feet to an angle point;
- 89. Thence continuing northwesterly, forming an interior angle of 90 degrees 00 minutes 00 seconds with the last mentioned course, for 49.44 feet to the point of beginning.

This parcel comprised an area of 164,829.0 square feet or 3.784 acres.

Surveys, maps or plans of the property to be acquired are on file in the office of the Corporation Counsel of the City of New York, 100 Church Street, New York, New York 10007.

PLEASE TAKE FURTHER NOTICE THAT, pursuant to EDPL § 402(B)(4), any party seeking to oppose the acquisition must interpose a verified answer, which must contain specific denial of each material allegation of the petition controverted by the opponent, or any statement of new matter deemed by the opponent to be a defense to the proceeding. Pursuant to CPLR 403, said answer must be served upon the office of the Corporation Counsel at least seven (7) days before the date that the petition is noticed to be heard.

January 11, 2011, New York, New York MICHAEL A. CARDOZO Corporation Counsel of the City of New York 100 Church Street, Rm 5-241 New York, New York 10007 Tel. (212) 788-0705

SEE MAPS ON BACK PAGES

j28-f10

PROPERTY DISPOSITION

POLICE

OWNERS ARE WANTED BY THE PROPERTY CLERK DIVISION OF THE NEW YORK CITY POLICE DEPARTMENT.

The following listed property is in the custody, of the Property Clerk Division without claimants.

Recovered, lost, abandoned property, property obtained from prisoners, emotionally disturbed, intoxicated and deceased persons; and property obtained from persons incapable of caring for themselves

Motor vehicles, boats, bicycles, business machines, cameras, calculating machines, electrical and optical property, furniture, furs, handbags, hardware, jewelry, photographic equipment, radios, robes, sound systems, surgical and musical instruments, tools, wearing apparel, communications equipment, computers, and other miscellaneous articles.

INQUIRIES

Inquiries relating to such property should be made in the Borough concerned, at the following office of the Property Clerk.

FOR MOTOR VEHICLES

- (All Boroughs):
 * College Auto Pound, 129-01 31 Avenue College Point, NY 11354, (718) 445-0100
- Gowanus Auto Pound, 29th Street and 2nd Avenue, Brooklyn, NY 11212, (718) 832-3852 Erie Basin Auto Pound, 700 Columbia Street, Brooklyn, NY 11231, (718) 246-2029

FOR ALL OTHER PROPERTY

- Manhattan 1 Police Plaza, New York, NY 10038, (212) 374-4925.
- Brooklyn 84th Precinct, 301 Gold Street, Brooklyn, NY 11201, (718) 875-6675. Bronx Property Clerk 215 East 161 Street,
- Bronx, NY 10451, (718) 590-2806. Queens Property Clerk 47-07 Pearson Place, Long Island City, NY 11101, (718) 433-2678.
 - Staten Island Property Clerk 1 Edgewater Plaza, Staten Island, NY 10301, (718) 876-8484.

j1-d31

PROCUREMENT

"The City of New York is committed to achieving excellence in the design and construction of its capital program, and building on the tradition of innovation in architecture and engineering that has contributed to the City's prestige as a global destination. The contracting opportunities for construction/construction services and construction-related services that appear in the individual agency listings below reflect that in the individual agency listings below reflect that commitment to excellence.

CHIEF MEDICAL EXAMINER

AGENCY CHIEF CONTRACTING OFFICER

■ AWARDS

Services (Other Than Human Services)

ELEVATOR MAINTENANCE AND REPAIR SERVICES – Competitive Sealed Bids – PIN# 81609ME0001 – AMT: \$212,900.00 – TO: Brink Elevator Corp., 4822 3rd Ave., Brooklyn, NY 11220.

● f8

CITYWIDE ADMINISTRATIVE

SERVICES MUNICIPAL SUPPLY SERVICES

■ AWARDS

Goods

- CUTTING MACHINE PLASMA Competitive Sealed Bids PIN# 8571000778 AMT: \$320,317.00 TO: Praxair Distribution Mid Atlantic, LLC dba GTS Welco, 425 Avenue P, Newark, NJ 07105.

 WIRE, ELECTRICAL, INSULATED RE-AD Competitive Sealed Bids PIN# 8571000907 AMT: \$827,400.00 TO: Kelley and Hayes Electrical Supply of Long Island, 66 Southern Blvd., Nesconset, NY 11767.

 SURGICAL TAPE, CLOTH RE-AD Competitive Sealed Bids PIN# 8571000016 AMT: \$356,400.00 TO: MMS East LLC. 145 Huguenot Street, Suite 108. New
- TO: MMS East LLC, 145 Huguenot Street, Suite 108, New Rochelle, NY 10801
- ASTHMA MANAGEMENT DEVICES AND ACCESSORIES – Competitive Sealed Bids – PIN# 8571000441 – AMT: \$259,750.00 – TO: Martab Medical, 300 State Route 17 South, Ste. F, Mahwah, NJ

- TO: Universal Coffee Corp., 123 47th Street, P.O. Box 320187, Brooklyn, NY 11232.

 BEVERAGES, SPORTS DRINKS AND WATER DOC
- COMMISSARY Competitive Sealed Bids PIN# 857900745 AMT: \$392,380.00 TO: UL Brao Inc., 1016 East 87th Street, Brooklyn, NY 11236
- SOUP, INSTANT FOR D.O.C. COMMISSARY -Competitive Sealed Bids - PIN# 8571100082 AMT: \$94,350.00 - TO: Regal Trading Inc., 2975 Westchester Avenue, Purchase, NY 10577.

 • PORTION CONTROL ITEMS - DJJ - Competitive
- Sealed Bids PIN# 8571100374 AMT: $$2,339.1\hat{5}$ TO: Mivila Corp. dba Mivila Foods, 226 Getty Ave., Patterson, NJ 07503.
- GRP: FORD TRACTORS Competitive Sealed Bids -PIN# 8571100163 - AMT: \$550,000.00 - TO: Malvese Equipment Co., Inc., 1 Henrietta Street, Hicksville, NY
- RADIOS: PERSONAL AM/FM (DOC) Competitive Sealed Bids – PIN# 8571000724 – AMT: \$156,450.00 TO: Atlantic Beverage Co., Inc., 3775 Park Avenue, Edison, NJ 08820.

NYS CONTR FOR IBM TIVOLI SOFTWARE - OPA $\begin{array}{l} Intergovernmental~Purchase-PIN\#~8571100491-AMT:~\$551,557.00-TO:~IBM~Corp.,~590~Madison~Avenue,\\ 16th~Fl.,~Drop~6518,~NY,~NY~10022.~NYS~Contract~\#PT64366. \end{array}$

Suppliers wishing to be considered for a contract with the Office of General Services of New York State are advised to contact the Procurement Services Group, Corning Tower, Room 3711, Empire State Plaza, Albany, NY 12242 or by phone: 518-474-6717.

■ VENDOR LISTS

Goods

ACCEPTABLE BRAND LIST - In accordance with PPB Rules, Section 2-05(c)(3), the following is a list of all food items for which an Acceptable Brands List has been established.

- Mix, Biscuit AB-14-1:92 Mix, Bran Muffin AB-14-2:91 Mix, Corn Muffin AB-14-5:91
- Mix, Pie Crust AB-14-9:91 Mixes, Cake AB-14-11:92A

- Mix, Egg Nog AB-14-11:92A Mix, Egg Nog AB-14-19:93 Canned Beef Stew AB-14-25:97 Canned Ham Shanks AB-14-28:91 Canned Corned Beef Hash AB-14-26:94

- 10. Canned Boned Chicken AB-14-27:91
 11. Canned Corned Beef AB-14-30:91
 12. Canned Ham, Cured AB-14-29:91
 13. Complete Horse Feed Pellets AB-15-1:92
 14. Canned Soups AB-14-10:92D
- 15. Infant Formula, Ready to Feed AB-16-1:93
- 16. Spices AB-14-12:95 17. Soy Sauce AB-14-03:94

18. Worcestershire Sauce - AB-14-04:94

Application for inclusion on the above enumerated Acceptable Brand Lists for foods shall be made in writing and addressed to: Purchase Director, Food Unit, Department of Citywide Administrative Services, Division of Municipal Supply Services, 1 Centre Street, 18th Floor, New York, NY 10007,

j5-d31

EQUIPMENT FOR DEPARTMENT OF SANITATION –

In accordance with PPB Rules, Section 2.05(c)(3), an acceptable brands list will be established for the following equipment for the Department of Sanitation:

A. Collection Truck Bodies

(212) 669-4207.

- B. Collection Truck Cab Chassis
- C. Major Component Parts (Engine, Transmission, etc.)

Applications for consideration of equipment products for inclusion on the acceptable brands list are available from: Vendor Relations, Department of Citywide Administrative Services, Division of Municipal Supply Services, 1 Centre Street, 18th Floor, New York, NY 10007. (212) 669-8610.

j5-d31

OPEN SPACE FURNITURE SYSTEMS - CITYWIDE - In accordance with PPB Rules, Section 2.05(c)(3), an Acceptable Brands List, #AB-17W-1:99, has been established for open space furniture systems.

Application for consideration of product for inclusion on this acceptable brands list shall be made in writing and addressed to: Vendor Relations, Department of Citywide Administrative Services, Division of Municipal Supply Services, 1 Centre Street, 18th Floor, New York, NY 10007, (212) 669-8610.

j5-d31

COMPTROLLER

BUREAU OF ASSET MANAGEMENT

SOLICITATIONS

 $Services\ (Other\ Than\ Human\ Services)$

PRIVATE EQUITY INVESTMENT CONSULTANT **SERVICES** – Negotiated Acquisition

PIN# 01511813900ZQ - DUE 02-22-11 AT 4:00 P.M. - This is a notice of a proposed negotiated acquisition for Private Equity Investment Consultant Services for the NYC Employees' Retirement System ("NYCERS" or the "System") and such additional Systems as may elect to participate (the "Systems"). The Systems need to ensure that the Systems have the services of a qualified professional consultant with respect to upcoming private markets investment opportunities. This solicitation is necessary to ensure the proper diversification of the Systems' assets in a timely manner. The projected term of the contract(s) to be awarded through this procurement is 4/1/2011 through 3/31/2015 with options to renew for up to an additional three years. Qualified firms should express their interest in writin later than February 22, 2011 and should contact Ms. Evelyn Dresler, Office of the NYC Comptroller, Bureau of Asset Management, One Centre Street, Room 650, New York, NY

This solicitation is necessary to ensure the proper diversification of the Systems' assets in a timely manner.

Use the following address unless otherwise specified in notice, to secure, examine or submit bid/proposal documents, vendor pre-qualification and other forms; specifications/ blueprints; other information; and for opening and reading of bids at date and time specified above. Comptroller's Office, 1 Centre Street, Room 650, New York, NY 10007. Evelyn Dresler (212) 669-8235,

bamcontracts@comptroller.nyc.gov

f7-11

DESIGN & CONSTRUCTION

CONTRACT SECTION

SOLICITATIONS

 $Construction \ / \ Construction \ Services$

CONSTRUCTION OF STORM SEWERS AND APPURTENANCES IN 58TH AVENUE BETWEEN 146TH ST. AND 150TH ST., QUEENS - Competitive Sealed Bids – PIN# 85011B0075 – DUE 03-02-11 AT 11:00 A.M. - PROJECT NO.: SEQ200457/DDC PIN: 8502011SE0019C. Vendor Source ID#: 72770.

• CONSTRUCTION OF SANITARY AND STORM SEWERS AND APPURTENANCES IN 58TH AVENUE BETWEEN 187TH ST. AND 188TH ST., QUEENS Competitive Sealed Bids - PIN# 85011B0071 -

DUE 03-04-11 AT 11:00 A.M. -PROJECT NO.: SEQ002626/DDC PIN: 8502011SE0007C.

Vendor Source ID#: 72769. • CONSTRUCTION OF COMBINED SEWERS AND APPURTENANCES IN 55TH STREET BETWEEN 12TH AVE. AND NEW UTRECHT. AVE., BROOKLYN -

Competitive Sealed Bids - PIN# 85011B0080 -DUE 03-08-11 AT 11:00 A.M. - PROJECT NO.: SEK002341/DDC PIN: 8502010SE0035C. Vendor Source ID#: 72768.

Experience Requirements. Bid documents are available at: http://www.nyc.gov/buildnyc

These bid solicitations include M/WBE participation goal(s) for subcontracted work. For the M/WBE goals, please visit our website at www.nyc.gov/buildnyc see "Bid Opportunities.' For more information about M/WBE certification, please call 311 or go to www.nyc.gov/getcertified.

Use the following address unless otherwise specified in notice, to secure, examine or submit bid/proposal documents, vendor pre-qualification and other forms; specifications/ blueprints; other information; and for opening and reading of bids at date and time specified above. Bid Document Deposit - \$35.00 per set. Company check or money order only. No cash accepted. Late bids will not be accepted. Department of Design and Construction 30-30 Thomson Avenue, 1st Floor, Long Island City, NY 11101. Ben Perrone (718) 391-2614, fax: (718) 391-2615.

HEALTH AND HOSPITALS CORPORATION

The New York City Health and Hospitals Corporation is regularly soliciting bids for supplies and equipment at its Central Purchasing Offices, 346 Broadway, New York City, Room 516, for its Hospitals and Diagnostic and Treatment Centers. All interested parties are welcome to review the bids that are posted in Room 516 weekdays between 9:00 a.m. and 4:30 p.m. For information regarding bids and the bidding process, please call (212) 442-4018.

j1-d31

SOLICITATIONS

Goods

GBS SCREENING MEDIUM AND FLUID THIOGLYCOLLATE - Competitive Sealed Bids -PIN# QHN2011-1063EHC - DUE 02-24-11 AT 2:00 P.M.

Use the following address unless otherwise specified in notice, to secure, examine or submit bid/proposal documents, vendor pre-qualification and other forms; specifications/ blueprints; other information; and for opening and reading of bids at date and time specified above.

Queens Health Network, 82-68 164th Street, "S" Building, Jamaica, NY 11432. Margaret Palma (718) 883-6000, palmam@nychhc.org

HEALTH AND MENTAL HYGIENE

SOLICITATIONS

Services (Other Than Human Services)

MAINTENANCE EMERGENCY DIESEL GENERATOR AND AUTOMATIC TRANSFER SWITCH – Competitive Sealed Bids – PIN# 10MI027700R0X00-R – DUE 03-02-11 AT 11:00 A.M. – The Department of Health and Mental Hygiene (DOHMH) seeks an American Power Conversion Corporation (APC) Licensed Field Service Technician for Software Proprietorship who is also an APC Factory Authorized Certified and APC Product Manufacturer Certified vendor, to furnish all labor and materials necessary and required to provide Maintenance Services for the Emergency Diesel Generator (EDG) and Automatic Transfer Switch (ATS) on an as needed basis.

Any questions regarding this solicitation can be addressed in writing to the Contracting Officer.

Use the following address unless otherwise specified in notice, to secure, examine or submit bid/proposal documents, vendor pre-qualification and other forms; specifications/ blueprints; other information; and for opening and reading of bids at date and time specified above. Health and Mental Hygiene, 22 Cortlandt Street, 28th Floor,

New York, NY 10013. Stacy Wu (212) 313-6868, fax: (212) 313-5290, swu@health.nyc.gov ACCO, 93 Worth Street, Room 812, New York, NY 10013.

AGENCY CHIEF CONTRACTING OFFICER

■ SOLICITATIONS

Human/Client Services

NEW YORK/NY III SUPPORTED HOUSING

CONGREGATE - Competitive Sealed Proposals - Judgmentrequired in evaluating proposals -

PIÑ# 81608PO076300R0X00-R - DUE 03-22-12 AT 4:00 P.M. - The Department is issuing a RFP to establish 3,000 units of citywide supportive housing in newly constructed or rehabilitated single-site buildings for various homeless populations pursuant to the New York III Supported Housing agreement. The subject RFP will be open-ended and proposals will be accepted on an on-going basis. The RFP is available on-line at

http://www.nyc.gov/html/doh/html/acco/acco-rfp-nynycongregate-20070117-form.shtml. A pre-proposal conference was held on

March 6, 2007 at 2:00 P.M. at 125 Worth Street, 2nd Floor Auditorium, New York, N.Y. Any questions regarding this RFP must be sent in writing in advance to Contracting Officer at the above address or fax to (212) 219-5865. All proposals must be hand delivered at the Agency Chief Contracting Officer, 93 Worth Street, Room 812, New York, NY 10013, no later than March 22, 2012.

As a minimum qualification requirement for (1) the serious and persistent mentally ill populations, the proposer must be incorporated as a not-for-profit organization, and (2) for the young adult populations, the proposer must document site control and identify the source of the capital funding and being used to construct or renovate the building.

Use the following address unless otherwise specified in notice, to secure, examine or submit bid/proposal documents, vendor pre-qualification and other forms; specifications/ blueprints; other information; and for opening and reading of bids at date and time specified above.

Health and Mental Hygiene, 93 Worth Street, Room 812 New York, NY 10013. Huguette Beauport (212) 219-5883, fax: (212) 219-5890, hbeaupor@health.nyc.gov

01 - m21

HOMELESS SERVICES

OFFICE OF CONTRACTS AND PROCUREMENT

■ SOLICITATIONS

Human/Client Services

CORRECTION: TRANSITIONAL RESIDENCES FOR HOMELESS/ DROP-IN CENTERS – Competitive Sealed Proposals - Judgment required in evaluating proposals -PIN# 071-00S-003-262Z - DUE 06-27-11 AT 10:00 A.M. CORRECTION: The Department of Homeless Services is soliciting proposals from organizations interested in developing and operating transitional residences for homeless adults and families including the Neighborhood Based Cluster Residence and drop-in centers for adults. This is an open-ended solicitation; there is no due date for

Use the following address unless otherwise specified in notice, to secure, examine or submit bid/proposal documents, vendor pre-qualification and other forms; specifications/ blueprints; other information; and for opening and reading of bids at date and time specified above

 $Department\ of\ Homeless\ Services,\ 33\ Beaver\ Street,$ 13th Floor, New York, NY 10004.

Marta Zmoira (212) 361-0888, mzmoira@dhs.nyc.gov

j6-20

HOUSING AUTHORITY

PURCHASING DIVISION

■ SOLICITATIONS

SCO_LATCHSET AND LOCKSET (ANSI GRADE 3) - Competitive Sealed Bids - RFQ# 27767 MF - DUE 03-02-11 AT 10:35 A.M.

Goods

Use the following address unless otherwise specified in notice, to secure, examine or submit bid/proposal documents, vendor pre-qualification and other forms; specifications/blueprints; other information; and for opening and reading of bids at date and time specified above.

 $Housing\ Authority,\ 23\ \bar{\ }02\ 49th\ Avenue,\ 5th\ Floor\ SCOD$ Long Island City, NY 11101. Bid documents available via internet ONLY:

 $http://www.nyc.gov/html/nycha/html/business/goods_materials.$ shtml Marjorie Flores (718) 707-5460.

☞ f8

JUVENILE JUSTICE

SOLICITATIONS

Human/Client Services

PROVISION OF NON-SECURE DETENTION GROUP $\begin{array}{l} \textbf{HOMES} - \text{Negotiated Acquisition} - \text{Judgment required in} \\ \text{evaluating proposals} \cdot \text{PIN\# } 13010 \text{DJJ} 000 - \text{DUE } 06\text{-}30\text{-}11 \end{array}$ AT 5:00 P.M. – ACS Division of Youth and Family Justice is soliciting applications from organizations interested in operating non-secure detention group homes in New York City. This is an open-ended solicitation; applications will be accepted on a rolling basis until 5:00 P.M. on 6/30/11.

Use the following address unless otherwise specified in notice, to secure, examine or submit bid/proposal documents, vendor pre-qualification and other forms; specifications/ blueprints; other information; and for opening and reading of bids at date and time specified above.

Department of Juvenile Justice, 150 William Street, 9th Floor, New York, NY 10038. Patricia Chabla (212) 341-3505, fax: (212) 341-3625, Patricia.chabla@dfa.state.ny.us

d15-j29

PARKS AND RECREATION

REVENUE AND CONCESSIONS

■ SOLICITATIONS

Services (Other Than Human Services)

OPERATION OF A FREE CONCERT SERIES AND A MAXIMUM OF SIX (6) KIOSKS - Competitive Sealed Proposals – Judgment required in evaluating proposals -PIN# X39-OB-O-2011 - DUE 03-14-11 AT 3:00 P.M. - At the Main Stage in the lower plaza of the Orchard Beach Main Pavilion, located in Pelham Bay Park, Bronx.

There will be a recommended on-site proposer meeting and site tour on Wednesday, February 23, 2011 at 12:00 P.M. We will be meeting at the proposed concession site (Block #5650 and Lot #1), which is located in front of the Main Pavilion stage area, Pelham Bay Park, Bronx. If you are considering

responding to this RFP, please make every effort to attend this recommended meeting and site tour.

TELECOMMUNICATION DEVICE FOR THE DEAF (TDD) 212-504-4115

 $Use \ the \ following \ address \ unless \ otherwise \ specified \ in$ notice, to secure, examine or submit bid/proposal documents, vendor pre-qualification and other forms; specifications/ blueprints; other information; and for opening and reading of bids at date and time specified above.

Parks and Recreation, The Arsenal-Central Park 830 Fifth Avenue, Room 407, New York, NY 10021. Alexander Han (212) 360-1397, fax: (212) 360-3434, alexander.han@parks.nyc.gov

f7-18

RENOVATION, OPERATION AND MAINTENANCE OF A SNACK BAR - Competitive Sealed Proposals - Judgmentrequired in evaluating proposals - PIN# X39-B-SB-2011 -DUE 03-09-11 AT 3:00 P.M. - At Orchard Beach, Pelham Bay Park, Bronx.

There will be a recommended proposer meeting and site tour on Wednesday, February 23, 2011 at 11:00 A.M. We will be meeting at the proposed concession site (Block #5650 and Lot #1), which is located at Section 7 of the Orchard Beach Main Pavilion in Pelham Bay Park, Bronx (Licensed Premises). We will be meeting in front of the Orchard Beach Main Pavilion. If you are considering responding to this RFP, please make every effort to attend this recommended meeting and site tour.

TELECOMMUNICATION DEVICE FOR THE DEAF (TDD)

Use the following address unless otherwise specified in notice, to secure, examine or submit bid/proposal documents, vendor pre-qualification and other forms; specifications/ blueprints; other information; and for opening and reading of bids at date and time specified above.

Parks and Recreation, The Arsenal-Central Park, 830 Fifth Avenue, Room 407, New York, NY 10021. Alexander Han (212) 360-1397, fax: (212) 360-3434, a lex and er. han @parks.nyc.gov

f2-15

POLICE

CONTRACT ADMINISTRATION UNIT

SOLICITATIONS

Construction Related Services

BID EXTENSION: LEAD AND ASBESTOS ABATEMENT – Competitive Sealed Bids – PIN# 05611B0001 – DUE 02-11-11 AT 11:00 A.M. – BID EXTENSION: The New York City Police Department seeks a vendor for furnishing all labor and material. For the firing range conversion at the 122nd Precinct Station House. Mandatory pre-bid conferences was held 10:00 A.M. on Wednesday, January 19, 2011 at 122nd Precinct Station Wednesday, January 19, 2011 at 122nd Precinct Station House, 2320 Hylan Boulevard, New Dorp., New York 10306. This procurement is subject to the Project Labor Agreement ("PLA") entered into between the City and the Building and Construction Trades Council of Greater New York ("BCTC") affiliated Local Unions. This procurement is subject to participation goals for MBEs and/or WBEs as required by Local Law 129 of 2005.

 $\it Use the following address unless otherwise specified in$ notice, to secure, examine or submit bid/proposal documents, vendor pre-qualification and other forms; specifications/ blueprints; other information; and for opening and reading of bids at date and time specified above.

Police Department, 51 Chambers Street, Room 310, New York, NY 10007. Stephanie Gallop (646) 610-5225, stephanie.gallop@nypd.org

SCHOOL CONSTRUCTION AUTHORITY

CONTRACT ADMINISTRATION

■ SOLICITATIONS

Construction / Construction Services

PARAPETS/EXT. MASONRY/ROOFS - Competitive Sealed Bids – PIN# SCA11-13287D-1 – DUE 03-01-11 AT 12:00 P.M. – PS/IS 194 (Bronx). Project Range: \$2,520,000.00 to \$2,660,000.00. Non-refundable bid documents charge: \$100.00, certified check or money order only. Make checks payable to the New York City School Construction Authority.

Use the following address unless otherwise specified in notice, to secure, examine or submit bid/proposal documents, vendor pre-qualification and other forms; specifications/ blueprints; other information; and for opening and reading of

bids at date and time specified above. School Construction Authority, 30-30 Thomson Avenue Long Island City, NY 11101. Rookmin Singh (718) 752-5843 rsingh@nycsca.org

CONTRACT SERVICES

SOLICITATIONS

rforde@nycsca.org

Construction / Construction Services

LIGHTING FIXTURES REPLACEMENT – Competitive Sealed Bids - PIN# SCA11-13896D-1 - DUE 03-01-11 AT 11:30 A.M. – PS 3 (Staten Island). Project Range: \$1,540,000.00 to \$1,622,000.00. Non-refundable document fee \$100.00.

Use the following address unless otherwise specified in notice, to secure, examine or submit bid/proposal documents, vendor pre-qualification and other forms; specifications/ blueprints; other information; and for opening and reading of bids at date and time specified above.

School Construction Authority, 30-30 Thomson Avenue, First Floor, Long Island City, NY 11101. Ricardo Forde (718) 752-5288, fax: (718) 472-0477,

AGENCY PUBLIC HEARINGS ON CONTRACT AWARDS

NOTE: Individuals requesting Sign Language Interpreters should contact the Mayor's Office of Contract Services, Public Hearings Unit, 253 Broadway, 9th Floor, New York, N.Y. 10007, (212) 788-7490, no later than SEVEN (7) BUSINESS DAYS PRIOR TO THE PUBLIC **HEARING. TDD users should call Verizon relay** services.

HEALTH AND MENTAL HYGIENE

■ PUBLIC HEARINGS

NOTICE IS HEREBY GIVEN that a Contract Public Hearing will be held on Thursday, February 17, 2011, in Spector Hall, 22 Reade Street, Main Floor, Borough of Manhattan, commencing at 10:00 A.M. on the following:

IN THE MATTER of a proposed contract between the Department of Health and Mental Hygiene and the Contractor listed below, to provide Bed Bug guidelines and protocol development. The contract term shall be from July 1, 2010 to June 30, 2011.

CONTRACTOR/ADDRESS

Fund For Public Health in New York, Inc. 291 Broadway, New York, NY 10007

PIN# 11AA050901R0X00 **AMOUNT** \$276,730

E-PIN# 81611L0027001

The proposed contractor is being funded through City Council Discretionary Funds Appropriation, pursuant to Section 1-02 (e) of the Procurement Policy Board Rules.

A draft copy of the proposed contract is available for public inspection at the New York City Department of Health and Mental Hygiene, Office of Contracts, 93 Worth Street, Room 812, New York, NY 10013, from February 8, 2011 to February 17, 2011, excluding Weekends and Holidays, from 10:00 A.M. to 4:00 P.M.

Anyone who wishes to speak at this public hearing should request to do so in writing. The written request must be received by the Agency within 5 business days after publication of this notice. Written requests to speak should be sent to Celloy Williams, Procurement Analyst at the Department of Health and Mental Hygiene, ACCO's Office, 93 Worth Street, Room 812, New York, NY 10013 or cwillia1@health.nyc.gov. If DOHMH receives no written request to speak within the prescribed time, DOHMH reserves the right not to conduct the public hearing.

TITLE

NUM

9POLL

9POLL

SPECIAL MATERIALS

CITY PLANNING

NOTICE

Department of Housing Preservation and Development Substantial Amendment to the 2010 Consolidated Plan 15-day Public Comment Period Addendum - Neighborhood Stabilization Program -Round 3

Pursuant to the Dodd-Frank Wall Street Reform and Consumer Protection Act (Dodd-Frank Act) regulation Sec. 1497(a) the City of New York announces the 15-day public comment period for the substantial amendment to the 2010 Consolidated Plan: Addendum - Neighborhood Stabilization Program - Round 3 (NSP-3).

The Public Comment period will begin Thursday, February 10 and end Thursday, February 24, 2011.

The Neighborhood Stabilization Program (NSP) was created by Congress to provide grants to States and localities for the redevelopment of foreclosed and abandoned homes and residential properties. The grants are intended to prevent further declines in neighborhoods most severely impacted by foreclosures.

The City of New York is expected to receive \$9,787,800 in NSP-3 funds which must be used to undertake any or all of the following eligible activities:

- establish financing mechanisms for purchase and redevelopment of foreclosed upon homes and residential properties, including such mechanisms as soft-seconds, loan loss reserves, and sharedequity loans for low- and moderate-income homebuyers;
- purchase and rehabilitate homes and residential properties that have been abandoned or foreclosed upon, in order to sell, rent, or redevelop such homes and properties
- establish land banks for homes that have been foreclosed upon;
 - demolish blighted structures; and
- redevelop demolished or vacant properties.

Under existing U.S. Department of Housing and Urban Development (HUD) Consolidated Plan citizen participation regulations, substantial amendments to an approved Plan are required to undergo a 30-day comment period. However, in order to expedite the localities receiving the funds, Congress has waived this regulation and requires the Program to undergo only a 15-day public review period instead.

All comments received at the end of the comment period (close of business) will be summarized and the City's

12/10/10

PROV

YES

APPOINTED

APPOINTED

OGARRO

OKEKE

JUANITA

Α 9POLL

ADAEZE

ANA

PAUL

9POLL

9POLL

С

\$1.0000

\$1.0000

APPOINTED

APPOINTED

YES

YES

12/10/10

12/10/10

responses incorporated into the 2010 Consolidated Plan amendment addendum for submission to HUD. The City of New York must submit the amendment by March 1, 2011 in order to be eligible to receive its allocation

Copies of the 2010 Consolidated Plan - Addendum: Neighborhood Stabilization Program Round 3 (NSP-3) will be made available at: The City Planning Bookstore, 22 Reade Street, New York, NY (Monday 12:00 P.M. to 4:00 P.M., Tuesday thru Friday 10:00 A.M. to 1:00 P.M).

In addition, on Thursday, February 10, 2011 an Adobe PDF version of the amendment will be available for free downloading from the internet via both the Department of Housing Preservation and Development's and the Department of City Planning's websites at: www.nyc.gov/hpd and www.nyc.gov/planning, respectively.

Question & comments may be directed to: Arden Sokolow. Director of Distressed Asset Finance

NYC Dept. of Housing Preservation and Development 100 Gold Street, Room 9S-7, New York, NY 10038 Phone: 212-863-6196, Email: sokolowa@hpd.nyc.gov

The City of New York:

Amanda M. Burden, FAICP, Director, Department of City Planning Rafael E. Cestero, Commissioner, Department of Housing Preservation and Development

COLLECTIVE BARGAINING

NOTICE

NOTICE OF AMENDED CERTIFICATION

This notice is to acknowledge that the Board of Certification has issued an Order Amending Certification as follows:

DATE: January 31, 2011 **DOCKET#:** AC-34-07

DECISION NUMBER: 4 OCB2d 7 (BOC 2011)

EMPLOYERS:

The City of New York, represented by the Office of Labor Relations, 40 Rector Street, 4th Floor, New York, NY 10006

The New York City Housing Authority 250 Broadway, New York, NY 10007

CERTIFIED/RECOGNIZED BARGAINING REPRESENTATIVE:

District Council 37, AFSCME, AFL-CIO 125 Barclay Street., New York, NY 10007

\$1.0000

\$1.0000

AMENDMENT:

Certification No. 46C-75 has been amended to add the following title/code:

Added: Customer Information Representative, Levels I, II, and III (Title Code No. 60888)

APPOINTED

APPOINTED

12/10/10

12/10/10

YES

CHANGES IN PERSONNEL

SCHERRIE R

ELIZABET

NAME

LLEWELLYN LOPEZ

NILES NORAT

NUNEZ

ODEYEMI

NICOLAS

BOARD OF ELECTION POLL WORKERS FOR PERIOD ENDING 01/07/11

\$1.0000 \$1.0000

LOPEZ	EDITABLE		ЭРОПП	\$1.0000	AFFOINIED	IES	12/10/10
LOPEZ-INFANTE	YENNY	Α	9POLL	\$1.0000	APPOINTED	YES	12/10/10
LORENZO	JESSICA		9POLL	\$1.0000	APPOINTED	YES	12/10/10
LUCAS	REGINA		9POLL	\$1.0000	APPOINTED	YES	12/10/10
LUCAS	TRACIE	K	9POLL	\$1.0000	APPOINTED	YES	12/10/10
LYLES	TERRIE	L	9POLL	\$1.0000	APPOINTED	YES	12/10/10
MABRY	JEAN		9POLL	\$1.0000	APPOINTED	YES	12/10/10
MAHABIR	RUPATEE		9POLL	\$1.0000	APPOINTED	YES	12/10/10
MALDONADO	ADELA		9POLL	\$1.0000	APPOINTED	YES	12/10/10
MALLISON HARDY	VALERIE	L	9POLL	\$1.0000	APPOINTED	YES	12/10/10
MALONE	MARY	_	9POLL	\$1.0000	APPOINTED	YES	12/10/10
MARCELLIN	BARBARAN		9POLL	\$1.0000	APPOINTED	YES	12/10/10
MARCELO	EULALIA	I	9POLL	\$1.0000	APPOINTED	YES	12/10/10
		_					
MARRERO	CATHERIN		9POLL	\$1.0000	APPOINTED	YES	12/10/10
MARTHONE	PATRICIA		9POLL	\$1.0000	APPOINTED	YES	12/10/10
MARTIN	NATALIA	M	9POLL	\$1.0000	APPOINTED	YES	12/10/10
MARTIN	TEISHA	M	9POLL	\$1.0000	APPOINTED	YES	12/10/10
MARTINEZ	LUZ		9POLL	\$1.0000	APPOINTED	YES	12/10/10
MARTINEZ	YADIRA		9POLL	\$1.0000	APPOINTED	YES	12/10/10
MARTINO	ANDREA		9POLL	\$1.0000	APPOINTED	YES	12/10/10
MASSEY	SHARON		9POLL	\$1.0000	APPOINTED	YES	12/10/10
MATHERSON	THERESA	M	9POLL	\$1.0000	APPOINTED	YES	12/10/10
MATTHEWS	CYNTHIA		9POLL	\$1.0000	APPOINTED	YES	12/10/10
MATTIS	MIRIAM		9POLL	\$1.0000	APPOINTED	YES	12/10/10
MAYERS	KRYSTAL	K	9POLL	\$1.0000	APPOINTED	YES	12/10/10
MAYNARD	TIFFANY	L	9POLL	\$1.0000	APPOINTED	YES	12/10/10
MAZZIO	JENNIFER		9POLL	\$1.0000	APPOINTED	YES	12/10/10
MC DONALD	DWIGHT	0	9POLL	\$1.0000	APPOINTED	YES	12/10/10
MC MILLER	ETHEL		9POLL	\$1.0000	APPOINTED	YES	12/10/10
MCBRIDE	RONALD		9POLL	\$1.0000	APPOINTED	YES	12/10/10
MCCARTHY	THOMAS		9POLL	\$1.0000	APPOINTED	YES	12/10/10
MCCLAIN	YVETTE		9POLL	\$1.0000	APPOINTED	YES	12/10/10
		3.6					
MCCLINTON	RAYMOND	M	9POLL	\$1.0000	APPOINTED	YES	12/10/10
MCEWAN	JEAN	В	9POLL	\$1.0000	APPOINTED	YES	12/10/10
MCINNIS	THELMA		9POLL	\$1.0000	APPOINTED	YES	12/10/10
MCLAUGHLIN	PATRICIA	_	9POLL	\$1.0000	APPOINTED	YES	12/10/10
MCLEAN	KATHERIN	J	9POLL	\$1.0000	APPOINTED	YES	12/10/10
MCMILLAN	JUNE		9POLL	\$1.0000	APPOINTED	YES	12/10/10
MCNEIL	SHAKHARA	T	9POLL	\$1.0000	APPOINTED	YES	12/10/10
MELENDEZ	VANESSA		9POLL	\$1.0000	APPOINTED	YES	12/10/10
MELVIN-DEWEES	CHRISTIN		9POLL	\$1.0000	APPOINTED	YES	12/10/10
MENDES	FRANCIS		9POLL	\$1.0000	APPOINTED	YES	12/10/10
MIDDLETON	LAVERNE		9POLL	\$1.0000	APPOINTED	YES	12/10/10
MIDDLETON	YULETTE		9POLL	\$1.0000	APPOINTED	YES	12/10/10
MILEY	BENITA		9POLL	\$1.0000	APPOINTED	YES	12/10/10
MILLER	DANTE		9POLL	\$1.0000	APPOINTED	YES	12/10/10
MILLER	ELLA		9POLL	\$1.0000	APPOINTED	YES	12/10/10
MILLER	VALERIE		9POLL	\$1.0000	APPOINTED	YES	12/10/10
MITCHELL	TOBIAS	W	9POLL	\$1.0000	APPOINTED	YES	12/10/10
MOLLEY	EZI	м	9POLL	\$1.0000	APPOINTED	YES	12/10/10
MONCION	CELESTE	A	9POLL	\$1.0000	APPOINTED	YES	12/10/10
MONTOUTE	SHEILA	R		\$1.0000		YES	12/10/10
		А	9POLL		APPOINTED		
MOORE	JOANN	77	9POLL	\$1.0000	APPOINTED	YES	12/10/10
MORA	ANGELA	V	9POLL	\$1.0000	APPOINTED	YES	12/10/10
MORRIS	KENNETH		9POLL	\$1.0000	APPOINTED	YES	12/10/10
MULLANE	DIANE	_	9POLL	\$1.0000	APPOINTED	YES	12/10/10
MURRAY	ASHA-KIM		9POLL	\$1.0000	APPOINTED	YES	12/10/10
NATT	LENA	J	9POLL	\$1.0000	APPOINTED	YES	12/10/10
NATT	WILLENA	E	9POLL	\$1.0000	APPOINTED	YES	12/10/10
NEELY	BERNICE	M	9POLL	\$1.0000	APPOINTED	YES	12/10/10
NEWTON	DOMELIA	E	9POLL	\$1.0000	APPOINTED	YES	12/10/10

\$1.0000 \$1.0000 \$1.0000 \$1.0000

\$1.0000

\$1.0000

9POLL 9POLL

9POLL

9POLL

9POLL

ADLERETT C PATRICIA H

HERBERT A

OLUMUYIW

JUDY

APPOINTED APPOINTED

APPOINTED

APPOINTED APPOINTED

YES YES

YES

YES

YES

12/10/10 12/10/10 12/10/10

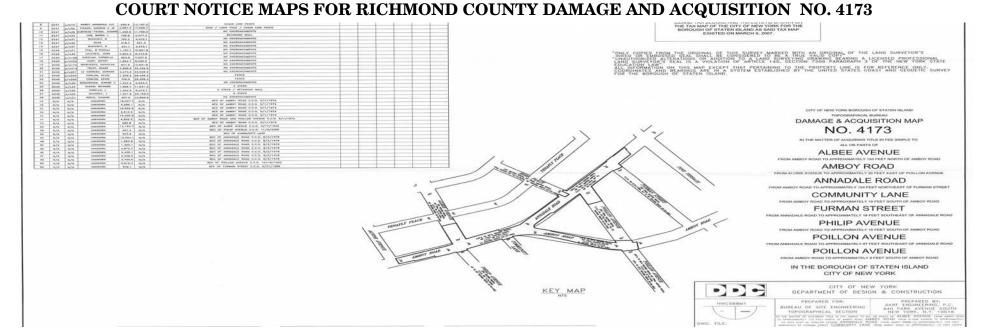
12/10/10

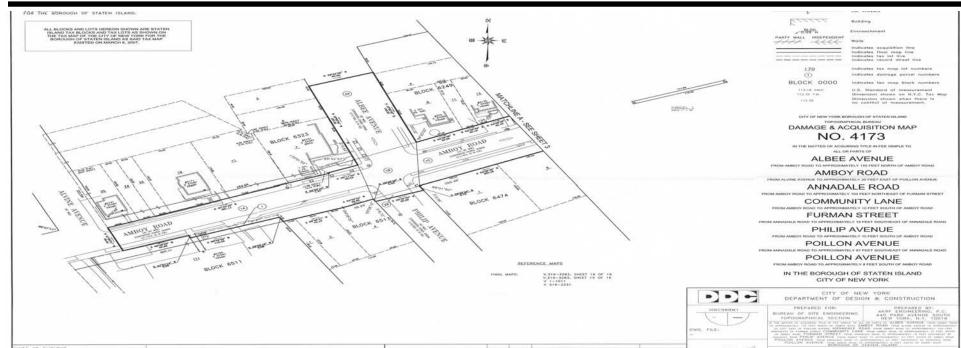
12/10/10

ROLAND

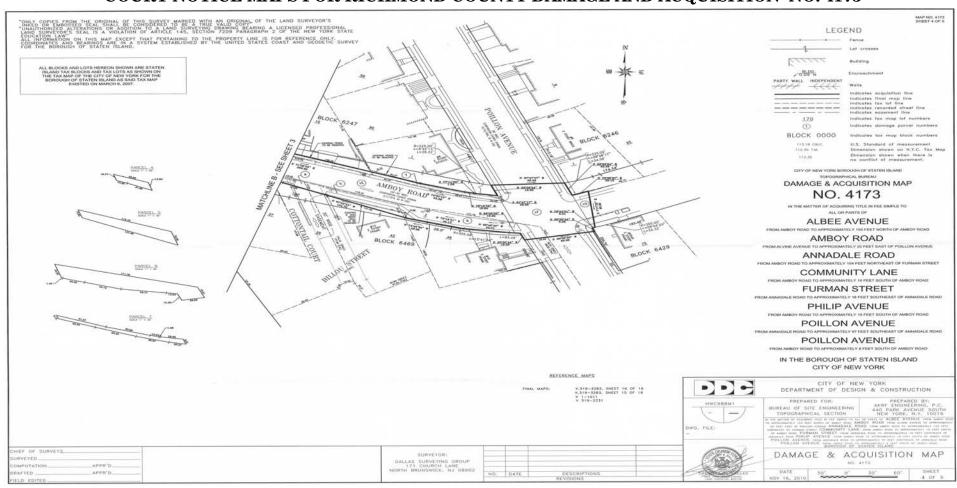
-1	OKEKE	ADAEZE	Α	3 LOPP	\$1.0000	APPOINTED	IES	12/10/10
1	OKEKE	CECILIA	I	9POLL	\$1.0000	APPOINTED	YES	12/10/10
1	ONANUGA	TAJUDEEN	0	9POLL	\$1.0000	APPOINTED	YES	12/10/10
1	OREFICE	DENISE	M	9POLL	\$1.0000	APPOINTED	YES	12/10/10
1	ORTIZ	BRENDA	D	9POLL	\$1.0000	APPOINTED	YES	12/10/10
1	ORTIZ	DORIS		9POLL	\$1.0000	APPOINTED	YES	12/10/10
1	OSEI	AGNES		9POLL	\$1.0000	APPOINTED	YES	12/10/10
1	OVERTON	ANDREA	D	9POLL	\$1.0000	APPOINTED	YES	12/10/10
1	OWENS	ARTHUR	ō	9POLL	\$1.0000	APPOINTED	YES	12/10/10
1	OWENS	DENISE	•	9POLL			YES	12/10/10
1					\$1.0000	APPOINTED		
1	OWENS	PRECIOUS	_	9POLL	\$1.0000	APPOINTED	YES	12/10/10
1	OWENS	SHIRL	L	9POLL	\$1.0000	APPOINTED	YES	12/10/10
1	OWOLABI	GEORGE	0	9POLL	\$1.0000	APPOINTED	YES	12/10/10
1	OWULADE	TOLULOPE	A	9POLL	\$1.0000	APPOINTED	YES	12/10/10
1	PAEZ	IVAN		9POLL	\$1.0000	APPOINTED	YES	12/10/10
1	PARKER	GLENN		9POLL	\$1.0000	APPOINTED	YES	12/10/10
1	PARKER	JAMES		9POLL	\$1.0000	APPOINTED	YES	12/10/10
1	PARKER	TASHA		9POLL	\$1.0000	APPOINTED	YES	12/10/10
1	PATTERSON	NOLAN	E	9POLL	\$1.0000	APPOINTED	YES	12/10/10
1	PEARSON	JOHN	н	9POLL	\$1.0000	APPOINTED	YES	12/10/10
1	PELCHAR	FRANCYNE		9POLL	\$1.0000	APPOINTED	YES	12/10/10
1								
1	PEREZ	MIGDALI		9POLL	\$1.0000	APPOINTED	YES	12/10/10
1	PEREZ	MIRIAM		9POLL	\$1.0000	APPOINTED	YES	12/10/10
1	PEREZ	REGINA	М	9POLL	\$1.0000	APPOINTED	YES	12/10/10
1	PEREZ	SHIRLEY		9POLL	\$1.0000	APPOINTED	YES	12/10/10
1	PERRYMAN	SABRINA	P	9POLL	\$1.0000	APPOINTED	YES	12/10/10
1	PETERS	MARJORIE	R	9POLL	\$1.0000	APPOINTED	YES	12/10/10
1			-					
1	PETERSEN	ANNA MAR		9POLL	\$1.0000	APPOINTED	YES	12/10/10
1	PFEFFER	CHAIM		9POLL	\$1.0000	APPOINTED	YES	12/10/10
1	PHILLIPS	SCHINA		9POLL	\$1.0000	APPOINTED	YES	12/10/10
1	PIERRE	JOSUE		9POLL	\$1.0000	APPOINTED	YES	12/10/10
1							YES	
1	PINKHASOV	BORIS		9POLL	\$1.0000	APPOINTED		12/10/10
1	POGLODEK	CHARLES		9POLL	\$1.0000	APPOINTED	YES	12/10/10
1	POPE	TANYA		9POLL	\$1.0000	APPOINTED	YES	12/10/10
1	PORTER	LEROY	J	9POLL	\$1.0000	APPOINTED	YES	12/10/10
1	POWELL	KALELE	М	9POLL	\$1.0000	APPOINTED	YES	12/10/10
1		OWEN		9POLL				
1	PRICE		J		\$1.0000	APPOINTED	YES	12/10/10
1	PRIETO	LACY	J	9POLL	\$1.0000	APPOINTED	YES	12/10/10
1	PRIOLEAU	JOSEPH		9POLL	\$1.0000	APPOINTED	YES	12/10/10
1	PURSOO	AIDEN	M	9POLL	\$1.0000	APPOINTED	YES	12/10/10
1	PYNE	AMBER	L	9POLL	\$1.0000	APPOINTED	YES	12/10/10
1	QUASHIE	JOY		9POLL	\$1.0000	APPOINTED	YES	12/10/10
1		EDA	I	9POLL			YES	
1	RAMOS				\$1.0000	APPOINTED		12/10/10
1	RAMOS	ESMERALD	С	9POLL	\$1.0000	APPOINTED	YES	12/10/10
1	RAMOS	RAYMOND		9POLL	\$1.0000	APPOINTED	YES	12/10/10
1	RAMSEY	JANINA		9POLL	\$1.0000	APPOINTED	YES	12/10/10
1	RASHEED	LADAWN	N	9POLL	\$1.0000	APPOINTED	YES	12/10/10
1	RASIN	CHRISTOP		9POLL	\$1.0000	APPOINTED	YES	12/10/10
1								
1	REEVES	IMOGENE	_	9POLL	\$1.0000	APPOINTED	YES	12/10/10
1	REYNOLDS	KEISHA	A	9POLL	\$1.0000	APPOINTED	YES	12/10/10
1	RICE-DANIELS	JOANN		9POLL	\$1.0000	APPOINTED	YES	12/10/10
1	RICH	TARNESHA		9POLL	\$1.0000	APPOINTED	YES	12/10/10
1	RICHARDS	SHEILA	м	9POLL	\$1.0000	APPOINTED	YES	12/10/10
1			1.1				YES	
1	RICHARDSON	LOVE	_	9POLL	\$1.0000	APPOINTED		12/10/10
1	RIVERA	ANGEL	R	9POLL	\$1.0000	APPOINTED	YES	12/10/10
1	RIVERA	COREY	R	9POLL	\$1.0000	APPOINTED	YES	12/10/10
1	RIVERA	ELIZABET		9POLL	\$1.0000	APPOINTED	YES	12/10/10
1	RIVERA	MIRIAM		9POLL	\$1.0000	APPOINTED	YES	12/10/10
1	ROBERSON	KIM	D	9POLL	\$1.0000	APPOINTED	YES	12/10/10
1	ROBERTS	ANTONIO		9POLL	\$1.0000	APPOINTED	YES	12/10/10
ı	ROBERTS	JENNIFER	Þ	9POLL	\$1.0000	APPOINTED	YES	12/10/10
1								
ı	ROBINSON	ETHEL	L	9POLL	\$1.0000	APPOINTED	YES	12/10/10
1	ROBINSON	JOYCE		9POLL	\$1.0000	APPOINTED	YES	12/10/10
1	ROBINSON	PETER		9POLL	\$1.0000	APPOINTED	YES	12/10/10
1	ROBINSON	TAMARA	R	9POLL	\$1.0000	APPOINTED	YES	12/10/10
1	ROBLES	JULIET		9POLL	\$1.0000	APPOINTED	YES	12/10/10
1	RODRIGUEZ	FRANCISC		9POLL	\$1.0000	APPOINTED	YES	12/10/10
1	RODRIGUEZ	SIXTO	F	9POLL	\$1.0000	APPOINTED	YES	12/10/10
1	ROGERS	CHERYL	D	9POLL	\$1.0000	APPOINTED	YES	12/10/10
- 1								, _ , _ ,

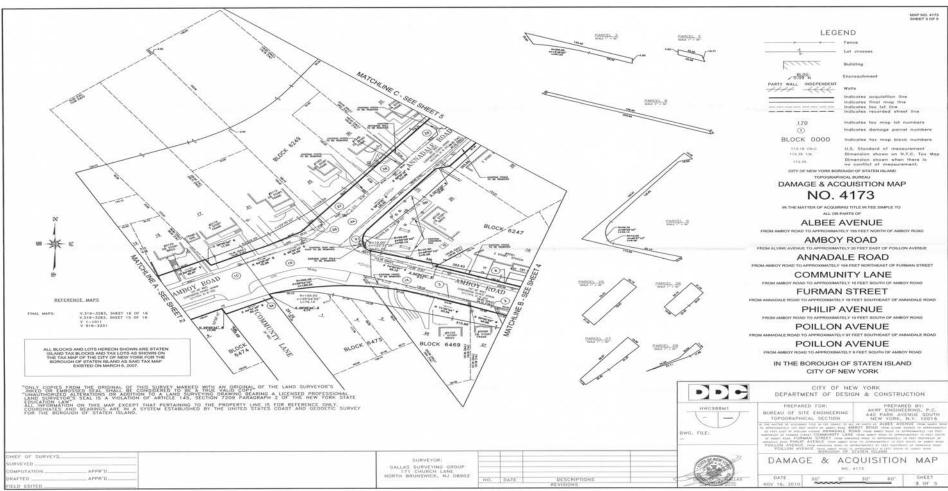
ROMEO	NICOLE L 9POLL	\$1.0000	APPOINTED	YES	12/10/10	THOMAS	ANDREA C	9POLL	\$1.0000	APPOINTED	YES	12/10/10
ROSA	BRUNILDA 9POLL	\$1.0000	APPOINTED	YES	12/10/10	THOMPSON	DEVON	9POLL	\$1.0000	APPOINTED	YES	12/10/10
ROSENBERG	DYLAN G 9POLL	\$1.0000	APPOINTED	YES	12/10/10	THOMPSON	VERNA E	9POLL	\$1.0000	APPOINTED	YES	12/10/10
ROSS	LAVONE 9POLL	\$1.0000	APPOINTED	YES	12/10/10	THOMPSON	WILMA	9POLL	\$1.0000	APPOINTED	YES	12/10/10
ROZIER	ALMA C 9POLL	\$1.0000	APPOINTED	YES	12/10/10	THOMPSON FACEY	SHANIQUA A	9POLL	\$1.0000	APPOINTED	YES	12/10/10
RUFFIN	JAMES P 9POLL	\$1.0000	APPOINTED	YES	12/10/10	TIMOTHY	DEBBIE C	9POLL	\$1.0000	APPOINTED	YES	12/10/10
RUIZ	DAYANA 9POLL	\$1.0000	APPOINTED	YES	12/10/10	TORRES	NANCY	9POLL	\$1.0000	APPOINTED	YES	12/10/10
RUIZ	MIGDALIA 9POLL	\$1.0000	APPOINTED	YES	12/10/10	TSUI	ANTHONY K		\$1.0000	APPOINTED	YES	12/10/10
SABELLA	ISABELLE 9POLL	\$1.0000	APPOINTED	YES	12/10/10	UMARANIKAR	AMITA	9POLL	\$1.0000	APPOINTED	YES	12/10/10
SABINI	SANDRA 9POLL	\$1.0000	APPOINTED	YES	12/10/10	UNDERWOOD	MARKESHA	9POLL	\$1.0000	APPOINTED	YES	12/10/10
SALAZAR	EMILIO 9POLL	\$1.0000	APPOINTED	YES	12/10/10	UNDERWOOD	MARSHA	9POLL	\$1.0000	APPOINTED	YES	12/10/10
SALINERO	CAMILLE 9POLL	\$1.0000	APPOINTED	YES	12/10/10	UPSON	SHARON	9POLL	\$1.0000	APPOINTED	YES	12/10/10
SAMUELSON	ARTHUR 9POLL	\$1.0000	APPOINTED	YES	12/10/10	VALACH	GEORGE V	9POLL	\$1.0000	APPOINTED	YES	12/10/10
SANTOS	JOSE 9POLL	\$1.0000	APPOINTED	YES	12/10/10	VALDEZ	WILLY G	9POLL	\$1.0000	APPOINTED	YES	12/10/10
SANTOS	ORCHID M 9POLL	\$1.0000	APPOINTED	YES	12/10/10	VALDEZ	YANIQUE	9POLL	\$1.0000	APPOINTED	YES	12/10/10
SANTOS	TANISHA L 9POLL	\$1.0000	APPOINTED	YES	12/10/10	VALENTIN	AURORA	9POLL	\$1.0000	APPOINTED	YES	12/10/10
SANTOS SAUNDERS	VICTOR 9POLL NORMA 9POLL	\$1.0000 \$1.0000	APPOINTED APPOINTED	YES YES	12/10/10 12/10/10	VALERIO VALLE	EVELYN RONALD	9POLL 9POLL	\$1.0000 \$1.0000	APPOINTED APPOINTED	YES YES	12/10/10 12/10/10
SAUNDERS	RHONDA J 9POLL	\$1.0000	APPOINTED	YES	12/10/10	VALLEY			\$1.0000	APPOINTED	YES	12/10/10
SCARBORO	DERBA 9POLL	\$1.0000	APPOINTED	YES	12/10/10	VARELA	WILTON A CARLOS	9POLL	\$1.0000	RESIGNED	YES	12/10/10
SCARBORO	KARRIE M 9POLL	\$1.0000	APPOINTED	YES	12/10/10	VARELA VEGA	PATRICIA	9POLL	\$1.0000	APPOINTED	YES	12/19/10
SCHOENBAUM	SUSAN D 9POLL	\$1.0000	APPOINTED	YES	12/10/10	VIALET	CHERYL	9POLL	\$1.0000	APPOINTED	YES	12/10/10
SCHUSSLER	JONATHAN 9POLL	\$1.0000	APPOINTED	YES	12/10/10	VILLALOBOS	ANA	9POLL	\$1.0000	APPOINTED	YES	12/10/10
SEATON	DUANE P 9POLL	\$1.0000	APPOINTED	YES	12/10/10	VITA	MATTIE	9POLL	\$1.0000	APPOINTED	YES	12/10/10
SEECHAN	HELENA 9POLL	\$1.0000	RESIGNED	YES	12/12/10	VOYTICKY	FRANCIS J	9POLL	\$1.0000	APPOINTED	YES	12/10/10
SEMEXANT	HERMANIE M 9POLL	\$1.0000	APPOINTED	YES	12/12/10	WADE	TAMIKA Y	9POLL	\$1.0000	APPOINTED	YES	12/10/10
SERA	MARY ANN E 9POLL	\$1.0000	APPOINTED	YES	12/10/10	WAKEFIELD	MELISSA	9POLL	\$1.0000	APPOINTED	YES	12/10/10
SHIM	LORRAINE 9POLL	\$1.0000	APPOINTED	YES	12/10/10	WALDRON JR	KEVIN	9POLL	\$1.0000	APPOINTED	YES	12/10/10
SHULMAN	RUTH A 9POLL	\$1.0000	APPOINTED	YES	12/10/10	WALKER	CARLOTTA A	9POLL	\$1.0000	APPOINTED	YES	12/10/10
SIEROTOWICZ	MARIA 9POLL	\$1.0000	APPOINTED	YES	12/10/10	WALKER	DARLENE	9POLL	\$1.0000	APPOINTED	YES	12/10/10
SIGLER	TARIG X 9POLL	\$1.0000	APPOINTED	YES	12/10/10	WALKER	LINDA	9POLL	\$1.0000	APPOINTED	YES	12/10/10
SIME	ELVIRA 9POLL	\$1.0000	APPOINTED	YES	12/10/10	WALKER	STEPHEN	9POLL	\$1.0000	APPOINTED	YES	12/10/10
SIMMONS	CHARLES 9POLL	\$1.0000	APPOINTED	YES	12/10/10	WALTHALL	SHEILAH	9POLL	\$1.0000	APPOINTED	YES	12/10/10
SIMON	RONDA 9POLL	\$1.0000	APPOINTED	YES	12/10/10	WASHINGTON	JEANNIE	9POLL	\$1.0000	APPOINTED	YES	12/10/10
SIMPSON	SHAWANA E 9POLL	\$1.0000	APPOINTED	YES	12/10/10	WASHINGTON	TRACEY	9POLL	\$1.0000	APPOINTED	YES	12/10/10
SIMPSON VADNOS	VERNA 9POLL	\$1.0000	APPOINTED	YES	12/10/10	WATKINS	BRENDA C	9POLL	\$1.0000	APPOINTED	YES	12/10/10
SINGH	VIVENDRA 9POLL	\$1.0000	APPOINTED	YES	12/10/10	WATKINS	LOUISA	9POLL	\$1.0000	APPOINTED	YES	12/10/10
SINGLETON	CHRISTIN 9POLL	\$1.0000	APPOINTED	YES	12/10/10	WEAVER	KEITH C	9POLL	\$1.0000	APPOINTED	YES	12/10/10
SINGLETON	JOANN 9POLL	\$1.0000	APPOINTED	YES	12/10/10	WEBSTER	JULIET	9POLL	\$1.0000	APPOINTED	YES	12/10/10
SIVELS	PERCIE V 9POLL	\$1.0000	APPOINTED	YES	12/10/10	WEBSTER	MANON	9POLL	\$1.0000	APPOINTED	YES	12/10/10
SKINNER	BRYAN A 9POLL	\$1.0000	APPOINTED	YES	12/10/10	WEEKES	DEXTER N	9POLL	\$1.0000	APPOINTED	YES	12/10/10
SKINNER	ERNEST M 9POLL	\$1.0000	APPOINTED	YES	12/10/10	WEEMS	MELVIN	9POLL	\$1.0000	APPOINTED	YES	12/10/10
SKINNER	GLORIA S 9POLL	\$1.0000	APPOINTED	YES	12/10/10	WHITE	MELANIE M	9POLL	\$1.0000	APPOINTED	YES	12/10/10
SLATER	KIM K 9POLL	\$1.0000	APPOINTED	YES	12/10/10	WHITEHURST	RONALD	9POLL	\$1.0000	APPOINTED	YES	12/10/10
SMALLS	ISAIAH 9POLL	\$1.0000	APPOINTED	YES	12/10/10	WHITFIELD	DAWN M	9POLL	\$1.0000	APPOINTED	YES	12/10/10
SMALLS	SHANIC 9POLL	\$1.0000	APPOINTED	YES	12/10/10	WILLIAMS	EILEEN	9POLL	\$1.0000	APPOINTED	YES	12/10/10
SMART	HORASHIO A 9POLL	\$1.0000	APPOINTED	YES	12/10/10	WILLIAMS	ESSIE L	9POLL	\$1.0000	APPOINTED	YES	12/10/10
SMITH	DORINA U 9POLL	\$1.0000	APPOINTED	YES	12/10/10	WILLIAMS	GLORIA J	9POLL	\$1.0000	APPOINTED	YES	12/10/10
SMITH	DWAYNE E 9POLL	\$1.0000	APPOINTED	YES	12/10/10	WILLIAMS	LEETONIA	9POLL	\$1.0000	APPOINTED	YES	12/10/10
SMITH	ELIZABET M 9POLL JASON A 9POLL	\$1.0000 \$1.0000	APPOINTED	YES YES	12/10/10	WILLIAMS	LLOYD E	9POLL	\$1.0000	APPOINTED	YES YES	12/10/10
SMITH		\$1.0000	APPOINTED	YES	12/10/10 12/10/10	WILLIAMS	MARION	9POLL 9POLL	\$1.0000	APPOINTED	YES	12/10/10 12/10/10
SMITH SMITH	KESHIA A 9POLL LOYNETT M 9POLL	\$1.0000	APPOINTED APPOINTED	YES	12/10/10	WILLIAMS WILLIAMS	MARY MYRON D	9POLL	\$1.0000 \$1.0000	APPOINTED APPOINTED	YES	12/10/10
SMITH	LYDIA T 9POLL	\$1.0000	APPOINTED	YES	12/10/10	WILLIAMS	NIVA R	9POLL	\$1.0000	APPOINTED	YES	12/10/10
SMITH	MARIA 9POLL	\$1.0000	APPOINTED	YES	12/10/10	WILLIAMS	PORSCHA C	9POLL	\$1.0000	APPOINTED	YES	12/10/10
SMITH	MATTIE M 9POLL	\$1.0000	APPOINTED	YES	12/10/10	WILLIAMS	SHAKEEMA Y	9POLL	\$1.0000	APPOINTED	YES	12/10/10
SMITH	SANDRA A 9POLL	\$1.0000	APPOINTED	YES	12/10/10	WILLIAMS	SHAWTINA D	9POLL	\$1.0000	APPOINTED	YES	12/10/10
SMITH	TAMARA 9POLL	\$1.0000	APPOINTED	YES	12/10/10	WILLIAMS	TANISHA	9POLL	\$1.0000	APPOINTED	YES	12/10/10
SMITH	TERESIA 9POLL	\$1.0000	APPOINTED	YES	12/10/10	WILSON	ALFRED	9POLL	\$1.0000	APPOINTED	YES	12/10/10
SMITH-BROWN	TONI M 9POLL	\$1.0000	APPOINTED	YES	12/10/10	WILSON	GERALDIN	9POLL	\$1.0000	APPOINTED	YES	12/10/10
SOLOMON	BRENDA E 9POLL	\$1.0000	APPOINTED	YES	12/10/10	WILSON	ROSALIND	9POLL	\$1.0000	APPOINTED	YES	12/10/10
SOLTAN	KATHLEEN 9POLL		APPOINTED	YES	12/10/10	WINLEY	TANYA	9POLL	\$1.0000	APPOINTED	YES	12/10/10
SOSTRE	PEDRO 9POLL	\$1.0000	APPOINTED	YES	12/10/10	WOOD	VICTOR L		\$1.0000	APPOINTED	YES	12/10/10
SPANN	TYRONE 9POLL		APPOINTED	YES	12/10/10	WOODRUFF	LESLIE A	9POLL	\$1.0000	APPOINTED	YES	12/10/10
SPARROW	LATASHA 9POLL	\$1.0000	APPOINTED	YES	12/10/10	WOODS	DARRYL C	9POLL	\$1.0000	APPOINTED	YES	12/10/10
SPENCE	CHRISTIN J 9POLL		APPOINTED	YES	12/10/10	WOODS	KENNETH	9POLL	\$1.0000	APPOINTED	YES	12/10/10
SPENCER	JENNIE F 9POLL	\$1.0000	APPOINTED	YES	12/10/10	WOODS		9POLL	\$1.0000	APPOINTED	YES	12/10/10
SPRINGS	ERICKA 9POLL	\$1.0000	APPOINTED	YES	12/10/10	WOOLRIDGE	PATRICIA A	9POLL	\$1.0000	APPOINTED	YES	12/10/10
SQUARE	KASHMERE T 9POLL	\$1.0000	APPOINTED	YES	12/10/10	WRIGHT	EPHRAIM	9POLL	\$1.0000	APPOINTED	YES	12/10/10
STACY	JANICE M 9POLL	\$1.0000	APPOINTED	YES	12/10/10	WRIGHT	MAXINE C	9POLL	\$1.0000	APPOINTED	YES	12/10/10
STARKE	MUHAMMAD 9POLL	\$1.0000	APPOINTED	YES	12/10/10	WRIGHT	SHIANNE T	9POLL	\$1.0000	APPOINTED	YES	12/10/10
STATUTO	KIM 9POLL		APPOINTED	YES	12/10/10	WRIGHT	WILLIAM P	9POLL	\$1.0000	APPOINTED	YES	12/10/10
STEINBERG	ALEXA R 9POLL	\$1.0000	APPOINTED	YES	12/10/10	YOON	JOON HEE	9POLL	\$1.0000	APPOINTED	YES	12/10/10
STEPHENSON	SANDRA K 9POLL	\$1.0000	APPOINTED	YES	12/10/10	YOUNG	CAROLYN	9POLL	\$1.0000	APPOINTED	YES	12/10/10
STEWART	MILLICEN 9POLL	\$1.0000	APPOINTED	YES	12/10/10	ZHANG	MING	9POLL	\$1.0000	APPOINTED	YES	12/10/10
STEWART	SHARON 9POLL	\$1.0000	APPOINTED	YES	12/10/10	ZIMMERMAN	GERALDIN	9POLL	\$1.0000	APPOINTED	YES	12/10/10
STONE	ANDRE O 9POLL	\$1.0000	APPOINTED	YES	12/10/10	ZIMMERMAN	MARTHA E	9POLL	\$1.0000	APPOINTED	YES	12/10/10
SUN	GRACE M 9POLL	\$1.0000	APPOINTED	YES	12/10/10				:	>		
TAVAREZ	DENICE 9POLL	\$1.0000	APPOINTED	YES	12/10/10	1			TY COLLEGE (BRON			
TAYLOR	GARY 9POLL	\$1.0000	APPOINTED	YES	12/10/10				RIOD ENDING 01/07	//11		
TAYLOR	LEON E 9POLL	\$1.0000	APPOINTED	YES	12/10/10	l		TITLE				
TEMPLE	THERESA C 9POLL		APPOINTED	YES	12/10/10	NAME		NUM	SALARY	ACTION	PROV	EFF DATE
TEPEDINO	MICHAEL 9POLL	\$1.0000	APPOINTED	YES	12/10/10	MCINTOSH	EBONY 2	04867	\$33023.0000	APPOINTED	YES	12/12/10
TESTA	CHRISTIN E 9POLL	\$1.0000	APPOINTED	YES	12/10/10							☞ f8
THOMAS	AMEKA D 9POLL	\$1.0000	APPOINTED	YES	12/10/10							~ 10
						•						

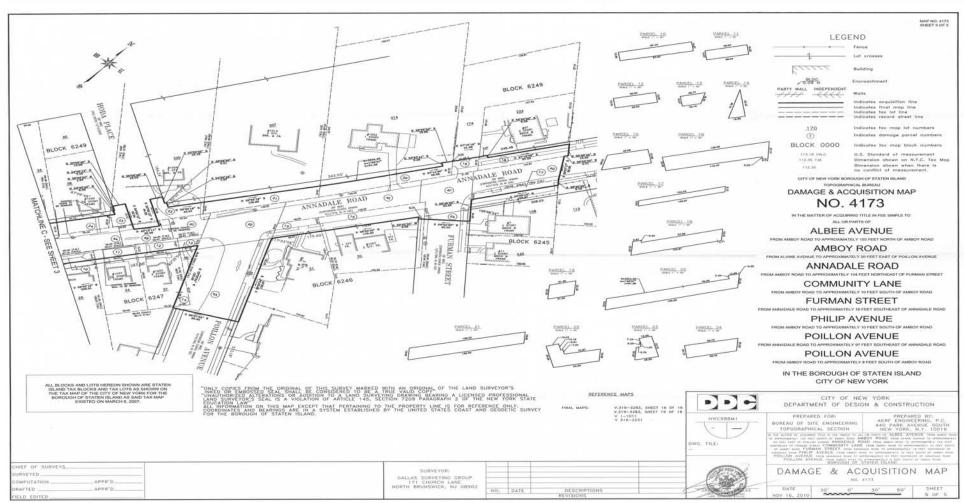




COURT NOTICE MAPS FOR RICHMOND COUNTY DAMAGE AND ACQUISITION NO. 4173







READER'S GUIDE

The City Record (CR) is, published each business day and includes notices of proposed New York City procurement actions, contract awards, and other procurement-related information. Solicitation notices for most procurements valued at or above \$100,000 for information technology and for construction and construction related services, above \$50,000 for other services, and above \$25,000 for other goods are published for at least one day. Other types of procurements, such as sole source, require notice in the City Record for five consecutive days. Unless otherwise specified, the agencies and offices listed are open for business Mondays thru Fridays from 9:00 A.M. to 5:00 P.M. except legal holidays.

NOTICE TO ALL NEW YORK CITY CONTRACTORS

The New York State Constitution ensures that all laborers. workers or mechanics employed by a contractor or subcontractor doing public work are to be paid the same wage rate that prevails in the trade where the public work is being done. Additionally, New York State Labor Law §§ 220 and 230 provide that a contractor or subcontractor doing public work in construction or building service must pay its employees no less than the prevailing wage. Section 6-109 (the Living Wage Law) of the New York City Administrative Code also provides for a "living wage", as well as prevailing wage, to be paid to workers employed by City contractors in certain occupations. The Comptroller of the City of New York is mandated to enforce prevailing wage. Contact the NYC Comptrollers Office at www.comptroller.nyc.gov, click on Labor Law Schedules to view rates

New York City's "Burma Law" (Local Law No. 33 of 1997) No Longer to be Enforced. In light of the United States Supreme Court's decision in **Crosby v. National Foreign** Trade Council, 530 U.S. 363 (2000), the City has determined that New York City's Local Law No. 33 of 1997 (codified in Administrative Code Section 6-115 and Charter Section 1524), which restricts City business with banks and companies doing business in Burma, is unconstitutional. This is to advise, therefore, that the language relating to Burma contained in existing New York City contracts may

CONSTRUCTION/CONSTRUCTION SERVICES OR CONSTRUCTION RELATED SERVICES

The City of New York is committed to achieving excellence in the design and construction of its capital program, and building on the tradition of innovation in architecture and engineering that has contributed to the City's prestige as a global destination.

VENDOR ENROLLMENT APPLICATION

New York City procures approximately \$7 billion worth of goods, services, construction and construction-related services every year. The NYC Procurement Policy Board Rules require that agencies primarily solicit from established mailing lists called bidder/proposer lists. To register for these lists--free of charge-, prospective suppliers should fill out and submit the NYC-FMS Vendor Enrollment application.

- Online at http://nyc.gov/selltonyc
- To request a hardcopy application, call the Vendor Enrollment Center at (212) 857-1680.

Attention Existing Suppliers:

Even if you already do business with NYC agencies, be sure to fill out an application. We are switching over to citywide, centralized Bidders Lists instead of the agency-specific lists previously used to issue notices about upcoming contract opportunities. To continue receiving notices of New York City contract opportunities, you must fill out and submit a NYC-FMS Vendor Enrollment application.

If you are uncertain whether you have already submitted an application, call us at (212) 857-1680.

SELLING TO GOVERNMENT TRAINING WORKSHOP

New and experienced vendors are encouraged to register for a free training course on how to do business with New York City. "Selling to Government" workshops are conducted by the Department of Small Business Services, 110 William Street, New York, NY 10038. Morning and afternoon sessions are convened on the first Tuesday of each month. For more information, and to register, call (212) 618-8845.

PRE-QUALIFIED LIST

New York City procurement policy permits agencies to develop and solicit from pre-qualified lists of vendors, under prescribed circumstance. When it is decided by an agency to develop a pre-qualified list, criteria for pre-qualification must be clearly explained in the solicitation and notice of the opportunity to pre-qualify for that solicitation must be published in at least five issues of the CR.

Information and qualification questionnaires for inclusion on such list may be obtained directly from the Agency Chief Contracting Officer at each agency, (see Vendor Information Manual). A completed qualification Questionnaire may be submitted to the Chief Contracting Officer at any time, unless otherwise indicated and action (approval or denial) shall be taken by the agency within 90 days from the date of submission. Any denial or revocation of pre-qualified status can be appealed to the Office of Administrative Trials and Hearings, (OATH), Section 3-11 of the Procurement Policy Board Rules describes the criteria for the general use of prequalified lists.

NON-MAYORAL ENTITIES

The following agencies are not subject to Procurement Policy Board rules and do not follow all of the above procedures: City University, Department of Education, Metropolitan Transportation Authority, Health & Hospitals Corporation, Housing Authority. Suppliers interested in applying for inclusion on bidders list should contact these entities directly (see Vendor Information Manual) at the addresses given.

PUBLIC ACCESS CENTER

The Public Access Center is available to suppliers and the public as a central source for supplier-related information through on-line computer access. The Center is located at 253 Broadway, 9th floor, in lower Manhattan, and is open Monday through Friday from 10:00 A.M to 3:00 P.M. For information, contact the Mayor's Office of Contract Services at (212) 788-0010.

ATTENTION: NEW YORK CITY MINORITY AND WOMEN OWNED BUSINESS ENTERPRISES

Join the growing number of Minority and Women Owned Business Enterprises (M/WBEs) that are competing for New York City's business. In order to become certified for the program, your company must substantiate that it: (1) is at least fifty-one percent (51%) owned, operated and controlled by a minority or woman and (2) is either located in New York City or has a significant tie to New York City's business community. To obtain a copy of the certification application and to learn more about the program, contact the New York City Department of Small Business Services, 110 William Street, 2nd Floor, New York, New York 10038 (212) 513-6311.

PROMPT PAYMENT

It is the policy of the City of New York to pay its bills promptly. The Procurement Policy Board Rules generally require that the City pay its bills within 30 days after the receipt of a proper invoice. The City now pays interest on all late invoices. The grace period that formerly existed was eliminated on July 1, 2000. However, there are certain types of payments that are not eligible for interest. These are listed in Section 4-06 of the Procurement Policy Board Rules. The Comptroller and OMB determine the interest rate on late payments twice a year, in January and in July.

PROCUREMENT POLICY BOARD RULES

The Rules may also be accessed on the City Website, http://nyc.gov/selltonyc

COMMON ABBREVIATIONS USED IN THE CR

The CR contains many abbreviations. Listed below are simple explanations of some of the most common ones appearing in the CR:

- T
AB Acceptable Brands List
ACAccelerated Procurement
AMTAmount of Contract
BLBidders List
CSBCompetitive Sealed Bidding
(including multi-step)
CB/PQCB from Pre-qualified Vendor List
CPCompetitive Sealed Proposal
(including multi-step)
CP/PQCP from Pre-qualified Vendor List
CRThe City Record newspaper
DADate bid/proposal documents available
DUEBid/Proposal due date; bid opening date
EMEmergency Procurement
IGIntergovernmental Purchasing
LBELocally Based Business Enterprise
M/WBEMinority/Women's Business Enterprise
NANegotiated Acquisition
EMEmergency Procurement IGIntergovernmental Purchasing LBELocally Based Business Enterprise M/WBEMinority/Women's Business Enterprise

NOTICE....Date Intent to Negotiate Notice was published OLB..... .Award to Other Than Lowest Responsible &

Responsive Bidder/Proposer PIN.....Procurement Identification Number

PPB.....Procurement Policy Board PQ.....Pre-qualified Vendors List

RS.....Source required by state/federal law or grant SCE.....Service Contract Short-Term Extension

DP.....Demonstration Project SS.....Sole Source Procurement

ST/FED.....Subject to State &/or Federal requirements

KEY TO METHODS OF SOURCE SELECTION

The Procurement Policy Board (PPB) of the City of New York has by rule defined the appropriate methods of source selection for City procurement and reasons justifying their use. The CR procurement notices of many agencies include an abbreviated reference to the source selection method utilized. The following is a list of those methods and the abbreviations used:

CSB.....Competitive Sealed Bidding

(including multi-step)

 $Special\ Case\ Solicitations/Summary\ of\ Circumstances:$

CPCompetitive Sealed Proposal (including multi-step)

CP/1Specifications not sufficiently definite ${
m CP/2}$ Judgement required in best interest of City CP/3Testing required to evaluate

CB/PQ/4 CP/PQ/4CB or CP from Pre-qualified Vendor List/

Advance qualification screening needed DP.....Demonstration Project

SS.....Sole Source Procurement/only one source RS.....Procurement from a Required Source/ST/FED NA.....Negotiated Acquisition

For ongoing construction project only: NA/8.....Compelling programmatic needs

NA/9.....New contractor needed for changed/additional

NA/10......Change in scope, essential to solicit one or limited number of contractors

NA/11.....Immediate successor contractor required due to termination/default

For Legal services only:

NA/12.....Specialized legal devices needed; CP not advantageous

WASolicitation Based on Waiver/Summary of Circumstances (Client Services/BSB or CP

WA1Prevent loss of sudden outside funding WA2Existing contractor unavailable/immediate need WA3Unsuccessful efforts to contract/need continues

IGIntergovernmental Purchasing (award only)

IG/F....Federal

IG/S.....State IG/OOther

EMEmergency Procurement (award only) An unforeseen danger to:

EM/A....Life

EM/B.....Safety

EM/C.....Property

EM/D.....A necessary service

ACAccelerated Procurement/markets with significant short-term price fluctuations

SCE.....Service Contract Extension/insufficient time; necessary service; fair price

 $Award\ to\ Other\ Than\ Lowest\ Responsible\ \&\ Responsive$ Bidder or Proposer/Reason (award only)

OLB/a.....anti-apartheid preference

OLB/b.....local vendor preference

OLB/c....recycled preference OLB/d.....other: (specify)

HOW TO READ CR PROCUREMENT NOTICES

Procurement Notices in the CR are arranged by alphabetically listed Agencies, and within Agency, by Division if any. The notices for each Agency (or Division) are further divided into three subsections: Solicitations, Awards; and Lists & Miscellaneous notices. Each of these subsections separately lists notices pertaining to Goods, Services, or Construction.

Notices of Public Hearings on Contract Awards appear at the end of the Procurement Section. At the end of each Agency (or Division) listing is a paragraph giving the specific address to contact to secure, examine and/or to submit bid or proposal documents, forms, plans, specifications, and other information, as well as where bids will be publicly opened and read. This address should be used for the purpose specified UNLESS a different one is given in the individual notice. In that event, the directions in the individual notice should be followed. The following is a SAMPLE notice and an explanation of the notice format used by the CR.

SAMPLE NOTICE:

POLICE

DEPARTMENT OF YOUTH SERVICES

SOLICITATIONS

 $Services\ (Other\ Than\ Human\ Services)$

BUS SERVICES FOR CITY YOUTH PROGRAM - Competitive Sealed Bids- PIN# 056020000293 - DUE 04-21-03 AT 11:00 A.M.

Use the following address unless otherwise specified in notice, to secure, examine or submit bid/proposal documents, vendor pre-qualification and other forms; specifications/blueprints; other information; and for opening and reading of bids at date and time specified above

NYPD, Contract Administration Unit, 51 Chambers Street, Room 310, New York, NY 10007. Manuel Cruz (646) 610-5225.

☞ m27-30

ITEM

POLICE DEPARTMENT

DEPARTMENT OF YOUTH SERVICES ■ SOLICITATIONS Services (Other Than

Human Services

BUS SERVICES FOR CITY YOUTH PROGRAM PIN # 056020000293 DUE 04-21-03 AT 11:00 am

Use the following address unless otherwise specified in notice, to secure, examinesubmit bid/proposal documents; etc.

EXPLANATION

Name of contracting division

Type of Procurement action

Category of procurement

Short Title

Method of source selection Procurement identification number Bid submission due 4-21-03 by 11:00 am; bid opening date/time is the same

Paragraph at the end of Agency Division listing giving contact information, or submit bid/information or and Agency Contact address

NYPD, Contract Administration Unit 51 Chambers Street, Room 310 New York, NY 10007. Manuel Cruz (646) 610-5225.

Indicates New Ad

Date that notice appears in City Record

NUMBERED NOTES

m27-30

Numbered Notes are Footnotes. If a Numbered Note is referenced in a notice, the note so referenced must be read as part of the notice. 1. All bid deposits must be by company certified check or money order made payable to Agency or Company.