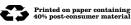


THE CITY RECORD

Official Journal of The City of New York



VOLUME CXXXVI NUMBER 60

MONDAY, MARCH 30, 2009

PRICE \$4.00

TABLE OF CONTENTS
PUBLIC HEARINGS & MEETINGS
Board Meetings1141
Queens Borough President1141
Staten Island Borough President1141
City Council
City University
City Planning Commission
Community Boards1155
Design and Construction
Franchise and Concession Review
Committee
In Rem Foreclosure Release Board 1155
Landmarks Preservation Commission1155

Transportation
PROPERTY DISPOSITION
Citywide Administrative Services $\dots 1156$
Division of Municipal Supply Services 1156
Police1156
Auction
PROCUREMENT
Aging1157
City University
Citywide Administrative Services $\dots .1157$
$Division\ of\ Municipal\ Supply\ Services\ .\ .1157$
<i>Vendor Lists</i>
Correction
Central Office of Procurement
Design and Construction
Agency Chief Contracting Officer1157

Education
Division of Contracts and Purchasing 1157
Environmental Protection
Bureau of Water Supply
Health and Hospitals Corporation 1158
Health and Mental Hygiene
Office of Operations
Homeless Services
Office of Contracts and Procurement1158 $$
Housing Authority
Human Resources Administration 1158
Office of Management and Budget 1158

Parks and Recreation
Contract Administration
Revenue and Concessions
School Construction Authority
$Contract\ Administration\ \dots 1159$
Bureau of Contracts Services
Triborough Bridge and Tunnel
Authority
SPECIAL MATERIALS
Housing Preservation and Development 1159
Housing Preservation and Development 1159 Changes in Personnel
3
Changes in Personnel
Changes in Personnel

THE CITY RECORD

MICHAEL R. BLOOMBERG, Mayor

MARTHA K. HIRST, Commissioner, Department of Citywide Administrative Services. ELI BLACHMAN, Editor of The City Record.

Published Monday through Friday, except legal holidays by the Department of Citywide Administrative Services of the City of New York under Authority of Section 1066 of the New York City Charter.

Subscription-\$500 a year; daily, \$4.00 a copy (\$5.00 by mail) POSTMASTER: Send address changes to THE CITY RECORD, 1 Centre Street, Room 2208, New York, N.Y. 10007 - 1602

Periodicals Postage Paid at New York, N.Y.

Editorial Office 1 Centre Street, Room 2208 New York N.Y. 10007-1602

Telephone (212) 669-8252

Subscription Changes/Information 1 Centre Street, Room 2208 New York N.Y. 10007-1602 Telephone (212) 669-8252

The City of New York Home Page provides Internet access via the WORLD WIDE WEB to solicitations and awards http://www.nyc.gov/cityrecord

PUBLIC HEARINGS AND MEETINGS

See Also: Procurement; Agency Rules

BOARD MEETINGS

■ NOTICE OF MEETINGS

City Planning Commission

Meets in Spector Hall, 22 Reade Street, New York, New York 10007, twice monthly on Wednesday, at 10:00 A.M., unless otherwise ordered by the Commission.

City Council

Meets by Charter twice a month in Councilman's Chamber, City Hall, Manhattan, New York 10007, at 1:30 P.M.

Contract Awards Public Hearing

Meets in Spector Hall, 22 Reade Street, Main Floor, Manhattan, weekly, on Thursday, commencing 10:00 A.M., and other days, times and location as warranted.

Design Commission

Meets in City Hall, Third Floor, Manhattan, New York 10007 on the second Monday of the month, except August. For changes in the schedule, copies of monthly agendas, or additional information, please call (212) 788-3071 or visit our web site at nyc.gov/artcommission

Department of Education

Meets in the Hall of the Board for a monthly business meeting on the Third Wednesday, of each month at 6:00 P.M. The Annual Meeting is held on the first Tuesday of July at 10:00

Board of Elections

32 Broadway, 7th floor, New York, NY 10004, on Tuesday, at 1:30 P.M. and at the call of the Commissioner

Environmental Control Board

Meets at 66 John Street, 10th floor, conference room, New York, NY 10038 at 9:15~A.M., once a month at the call of the

Board of Health

Meets in Room 330, 125 Worth Street, Manhattan, New York 10013, at 10:00 A.M., at the call of the Chairman.

Health Insurance Board

Meets in Room 530, Municipal Building, Manhattan, New York 10007, at call of the Chairman.

Board of Higher Education

Meets at 535 East 80th Street, Manhattan, New York 10021, at 5:30 P.M., on fourth Monday in January, February, March, April, June, September, October, November and December. Annual meeting held on fourth Monday in May.

Citywide Administrative Services

Division Of Citywide Personnel Services will hold hearings as needed in Room 2203, 2 Washington Street, New York, N.Y.

Commission on Human Rights

Meets on 10th floor in the Commission's Central Office, 40 Rector Street, New York, New York 10006, on the fourth Wednesday of each month, at 8:00 A.M.

In Rem Foreclosure Release Board

Meets in Spector Hall, 22 Reade Street, Main Floor, Manhattan, Monthly on Tuesdays, commencing 10:00 A.M., and other days, times and location as warranted.

Franchise And Concession Review Committee Meets in Spector Hall, 22 Reade Street, Main Floor, Manhattan, Monthly on Wednesdays, Commencing 2:30 P.M., and other days, times and location as warranted.

Real Property Acquisition And Disposition

Meets in Spector Hall, 22 Reade Street, Main Floor, Manhattan, bi-weekly, on Wednesdays, Commencing 10:00 A.M., and other days, times and location as warranted.

Landmarks Preservation Commission

Meets in the Hearing Room, Municipal Building, 9th Floor North, 1 Centre Street in Manhattan on approximately three Tuesday's each month, commencing at 9:30 A.M. unless otherwise noticed by the Commission. For current meeting dates, times and agendas, please visit our website at www.nyc.gov/landmarks.

Employees' Retirement System
Meets in the Boardroom, 22nd Floor, 335 Adams Street,
Brooklyn, New York 11201, at 9:30 A.M., on the third
Thursday of each month, at the call of the Chairman.

Housing Authority
Board Meetings will be held every other Wednesday at 10:00
A.M. (unless otherwise noted) in the Board Room on the 12th Floor of 250 Broadway. These meetings are open to the public. Pre-registration of speakers is required. Those who wish to register must do so at least forty-five (45) minutes before the scheduled Board Meeting. Comments are limited to the items on the agenda. Speakers will be heard in the order of registration. Speaking time will be limited to three (3) minutes. The public comment period will conclude upon all speakers being heard or at the expiration of thirty (30) minutes allotted by law for public comment, whichever occurs

For Board Meeting dates and times, and/or additional information, please visit our website at nyc.gov/nycha or contact us at (212) 306-6088. Copies of the agenda can be picked up at the Office of the Secretary at 250 Broadway, 12th floor, New York, New York, no earlier than 3:00 P.M. on the Friday before the upcoming Wednesday Board Meeting. Any person requiring a reasonable accommodation in order to participate in the Board Meeting, should contact the Office of the Secretary at (212) 306-6088 no later than five (5) business days before the Board Meeting.

Parole Commission

Meets at its office, 100 Centre Street, Manhattan, New York 10013, on Thursday, at 10:30 A.M.

Board of Revision of Awards Meets in Room 603, Municipal Building, Manhattan, New York 10007, at the call of the Chairman.

Board of Standards and Appeals

Meets at 40 Rector Street, 6th Floor, Hearing Room "E" on Tuesdays at 10:00 A.M. Review Sessions begin at 9:30 A.M. and are customarily held on Mondays preceding a Tuesday public hearing in the BSA conference room on the 9th Floor of 40 Rector Street. For changes in the schedule, or additional information, please call the Application Desk at (212) 513-4670 or consult the bulletin board at the Board's Offices, at 40 Rector Street, 9th Floor.

Tax Commission

Meets in Room 936, Municipal Building, Manhattan, New York 10007, each month at the call of the President

QUEENS BOROUGH PRESIDENT

■ PUBLIC HEARINGS

NOTICE IS HEREBY GIVEN THAT a Public Hearing will be held by the Borough President of Queens, Helen Marshall, on Thursday, April 2, 2009 at 10:30 A.M., in the Borough Presidents Conference Room located at 120-55 Queens Boulevard, Kew Gardens, New York 11424, on the following

NOTE: Individuals requesting Sign Language Interpreters should contact the Borough President's Office, (718) 286-2860, TDD users should call (718) 286-2656, no later than FIVE BUSINESS DAYS PRIOR TO THE PUBLIC HEARING.

CD 03 - BSA #94-58-BZ - IN THE MATTER of an application submitted by Vassalotti Associates, on behalf of 31-02 68th Realty Corporation, pursuant to Sections 11-411 of the NYC Zoning Resolution, to extend the term of variance for an additional ten (10) years for an existing gasoline station in an R4 zoning district located at 31-02 68th Street, Block 1138, Lot 27, Zoning Map 9d, Jackson Heights, Borough of Queens.

CD06 - ULURP #C090283 ZMQ - IN THE MATTER of an application submitted by the Department of City Planning, pursuant to Section 197-c and 201 of New York City Charter, for an amendment of the Zoning Map, from an R1-2 district to an R1-2A district, an area bounded by a line midway between 66th Avenue, and 66th Road, 110th Street, 67th Road, 112th Street, the easterly centerline prolongation line of 67th Drive, the southwesterly service road of the Grand Central Parkway, the easterly centerline prolongation of 72nd Avenue, a line 425 feet northeasterly of 112th Street, a line midway between 72nd Avenue and 72nd Road, 112th Street, 71st Avenue, 110th Street, 70th Road and 108th Street, zoning map 14a, Forest Hills, Borough of Queens.]

m27-a2

STATEN ISLAND BOROUGH PRESIDENT

PUBLIC MEETING

NOTICE OF PUBLIC MEETING of the Staten Island Borough Board at 5:30 P.M. on Wednesday, April 1, 2009 in Borough Hall - Stuyvesant Place, Conference Room 122, Staten Island, New York 10301.

m24-a1

CITY COUNCIL

PUBLIC HEARING

NOTICE IS HEREBY GIVEN THAT the Council has scheduled the following public hearings on the matters indicated below:

The Subcommittee on Zoning and Franchises will hold a public hearing on the following matters in the 16thFloor Hearing Room, 250 Broadway, New York City, New York 10007, commencing at 9:30 A.M. on Tuesday, March 31, 2009:

405-427 WEST 53RD STREET GARAGE MANHATTAN CB-4 C 070305 ZSM

Application submitted by 405 West 53rd Development Group, LLC pursuant to Sections 197-c and 201 of the New York City Charter for the grant of a special permit pursuant to Sections 96-111 and 13-561 of the Zoning Resolution of the City of New York to allow an unattended accessory off-street parking garage with a maximum capacity of 37 spaces on portions of the ground floor and cellar of a proposed residential building on property located at 405-427 West 53rd Street (Block 1063, Lot 17), in a C6-2 District, within the Special Clinton District.

BICYCLE PARKING

N 090191 ZRY

CITYWIDE Application submitted by the Department of City Planning

pursuant to Section 201 of the New York City Charter for an amendment of the Zoning Resolution of the City of New York, concerning the establishment of regulations pertaining to indoor, secure bicycle parking.

Matter in <u>underline</u> is new, to be added; Matter in strikeout is to be deleted: Matter with # # is defined in Section 12-10; * indicates where unchanged text appears in the **Zoning Resolution**

Article I Chapter 1

Title, Establishment of Controls and Interpretation of

<u>11-337</u> Building permits issued and applications filed before (date of enactment)

If, before (date of enactment), a building permit has been lawfully issued authorizing construction on a #zoning lot#, the provisions of N090191 ZRY, pertaining to bicycle parking, shall not apply.

If, on or before November 17, 2008, an application for a special permit or variance is pending before the Board of Standards and Appeals or an authorization or special permit from the City Planning Commission has been certified or referred to authorize construction on a #zoning lot#, the provisions of N090191 ZRY, pertaining to bicycle parking, shall not apply.

For hospitals, if, before (date of enactment), an application for a special permit or variance is pending before the Board of Standards and Appeals or an authorization or special permit from the City Planning Commission has been filed to authorize construction on a #zoning lot#, the provisions of N090191 ZRY, pertaining to bicycle parking, shall not apply.

Chapter 2

Construction of Language and Definitions

DEFINITIONS

Words in the text or tables of this Resolution which are #italicized# shall be interpreted in accordance with the provisions set forth in this Section.

Floor area (4/16/08)

However, the #floor area# of a #building# shall not include: #cellar# space, except where such space is used for dwelling purposes. #Cellar# space used for retailing shall be included for the purpose of calculating requirements for #accessory# off-street parking spaces, #accessory# bicycle parking spaces and #accessory# off-street loading berths;

Article II Chapter 3

Bulk Regulations for Residential Buildings in Residence Districts

Permitted Obstructions in Open Space

R1 R2 R3 R4 R5 R6 R7 R8 R9 R10

In the districts indicated, the following shall not be considered obstructions when located in any #open space# required on a #zoning lot#, except that no portion of such #open space# which is also a required #yard# or #rear yard equivalent#, or is needed to satisfy the minimum required area or dimensions of a #court#, may contain any obstructions not permitted in such #yard#, #rear yard equivalent# or #court#:

- Driveways, private streets, open #accessory# off-(c) street parking spaces, unenclosed #accessory# bicycle parking spaces or open #accessory# offstreet loading berths, provided that the total area occupied by all these items does not exceed the percent of the total required #open space# on the #zoning lot#, as follows:
 - (1) 50 percent in R1, R2, R3, R6, R7, R8, R9 or R10 Districts; and
 - (2) $66\ percent$ in R4 or R5 Districts;

Permitted Obstructions in Required Yards or Rear Yard Equivalents

In all #Residence Districts#, the following shall not be considered obstructions when located within a required #yard# or #rear yard equivalent#:

In any #yard# or #rear yard equivalent#: (a)

> Parking spaces for automobiles or bicycles, offstreet, open, #accessory#, within a #side# or #rear yard#;

Parking spaces, off-street, open, within a #front yard#, that are #accessory# to a #residential building# where:

- in R2X, R3, R4 and R5 Districts, no more (1) than two parking spaces are required, provided such spaces are located in a permitted #side lot ribbon#;
- (2) in R3, R4 and R5 Districts, more than two parking spaces are required, provided such spaces meet all the requirements of paragraph (b) of Section 25-621 (Location of parking spaces in certain districts) and the screening requirements of Section 25-66.

However, no such parking spaces shall be permitted in any #front yard# within a R1, R2 other than R2X, R4B, R5B or R5D District, and no such required spaces shall be permitted in any #front yard# within any R1, R2, R3, R4A or R4-1 District within a #lower density growth management area#.

In any #rear yard# or #rear yard equivalent#: (b)

> Parking spaces, off-street, #accessory#, for automobiles or bicycles, provided that:

the height of a #building# used for such purposes, if #accessory# to a #single-# or #two-family residence#, shall not exceed

one #story# and, if located in an R1 District, such #building# may not be nearer than five feet to a #rear lot line# or #side lot line#. In R2A Districts, detached garages shall be included in #lot

- (2)if #accessory# to any other kind of #residential building#, the height of such #accessory building# shall not exceed six feet above #curb level# in R3, R4 or R5 Districts, or fourteen feet above #curb level# in R6, R7, R8, R9 or R10 Districts;
 - enclosed #accessory# parking spaces for bicycles shall be #accessory# to a #residence# other than a #single-# or #two-family residence#, attached to a #building#, and the area dedicated to such spaces shall not exceed the area of bicycle parking spaces permitted to be excluded from #floor area# pursuant to Section 25-85 (Floor Area Exemption).

Article II Chapter 4

Bulk Regulations for Community Facility Buildings in **Residence Districts**

Permitted Obstructions in Required Yards or Rear **Yard Equivalents**

In all #Residence Districts#, the following shall not be considered obstructions when located within a required #yard# or #rear yard equivalent#:

In any #yard# or #rear yard equivalent#: ${\displaystyle \ ^{*}\ ^{*}\ ^{*}}$ (a)

> Parking spaces for automobiles or bicycles, offstreet, open, #accessory#;

(b) In any #rear yard# or #rear yard equivalent#:

> Any #building# or portion of a #building# used for #community facility uses#, including #accessory# parking spaces for bicycles within such #building#, provided that the height of such #building# shall not exceed one #story#, nor in any event 23 feet above #curb level#, and further provided that the area within such #building# dedicated to #accessory# parking spaces for bicycles shall not exceed the area permitted to be excluded from #floor area# pursuant to Section 25-85 (Floor Area Exemption). However, the following shall not be permitted obstructions:

Article II

Chapter 5

Accessory Off-Street Parking and Loading Regulations

GENERAL PURPOSES AND DEFINITIONS

25-01

General Purposes

The following regulations on permitted and required accessory off-street parking spaces and accessory bicycle parking spaces are adopted in order to provide needed space off the streets for parking in connection with new residences, to reduce traffic congestion resulting from the use of streets as places for storage of automobiles, to protect the residential character of neighborhoods, to provide for a higher standard of residential development within the City, and thus to promote and protect public health, safety and general welfare.

Applicability

Except as otherwise provided in this Section, the regulations of this Chapter on permitted or required #accessory# offstreet parking spaces and #accessory# bicycle parking spaces apply to #residences#, #community facility uses# or #commercial uses#, as set forth in the provisions of the various Sections.

25-80

BICYCLE PARKING

R1 R2 R3 R4 R5 R6 R7 R8 R9 R10

In all districts, as indicated, bicycle parking spaces shall be provided in accordance with the requirements set forth in this Section, inclusive, as a condition precedent to the #use# of such #development#, #enlargement#, #dwelling unit#, conversion, #group parking facility# or open parking area.

The provisions of this Section 25-80, inclusive, shall apply to: #developments#;

- #enlargements# that increase the #floor area# within a #building# by 50 percent or more; #dwelling units# created by conversions of non-
- #residential floor area#; new #dwelling units# in #residential buildings# or (d) #building segments# constructed after (date of
- enactment); (e) new enclosed #accessory group parking facilities# with 35 or more automobile parking spaces; and (f) open parking areas #accessory# to #commercial# or #community facility uses# that contain 18 or more automobile parking spaces or are greater than

6,000 square feet in area.

In addition, the provisions of Section 25-85 (Floor Area Exemption) shall apply to all #buildings# as set forth therein. The number of #accessory# bicycle parking spaces provided pursuant to this Section, the total of the area, in square feet, of bicycle parking spaces and the total of any area, in square feet, excluded from #floor area# for such spaces shall be noted on the Certificate of Occupancy.

Required Bicycle Parking Spaces

25-811

Enclosed bicycle parking spaces R1 R2 R3 R4 R5 R6 R7 R8 R9 R10

In all districts, as indicated, enclosed #accessory# bicycle parking spaces shall be provided for at least that amount specified for the applicable #use# set forth in the table below. For the purposes of calculating the number of required bicycle parking spaces, any fraction of a space 50 percent or greater shall be counted as an additional space. For #residences#, the #accessory# bicycle parking requirement shall be calculated separately for separate #buildings# or #building segments#.

Where any #building# or #zoning lot# contains two or more #uses# having different bicycle parking requirements as set forth in the following table, the bicycle parking requirements for each type of #use# shall apply to the extent of that #use#.

Where an enclosed #accessory group parking facility# is provided, the required number of bicycle parking spaces for the #use# to which such facility is #accessory# shall be the amount set forth for such #use# in the table below, or one for every10 automobile parking spaces that are enclosed within a #building or other structure# or located on the roof of a #building#, whichever will require a greater number of bicycle parking spaces.

REQUIRED BICYCLE PARKING SPACES FOR

RESIDENTIAL OR COMMUNITY FACILITY USES

Type of #Use#

Bicycle Parking Spaces Required in Relation to **Specified Unit of Measurement**

FOR RESIDENTIAL USES

Use Group 1	None required
Use Group 2	1 per 2 #dwelling units#
#Non-profit residences for the elderly# or #dwelling units# for the elderly as specified in paragraph (d) of Section 25-25	1 per 10,000 square feet of #floor area#

elderly# or #dwelling units# for the elderly as specified in paragraph (d) of Section 25-25	of #floor area#
FOR COMMUNITY FACILITY USES*	
College or #school# student dormitories or fraternity and sorority student houses	1 per 2,000 square feet of #floor area#
Colleges, universities, or seminaries (a) Classrooms, laboratories, student centers or offices	1 per 5,000 square feet of #floor area#**
(b) Theaters, auditoriums, gymnasiums or stadiums	1 per 20,000 square feet of #floor area#**
Libraries, museums or non-commercial art galleries	1 per 20,000 square feet of #floor area#
Monasteries, convents or novitiates; houses of worship, rectories or parish houses; Use Group 4B	None required
All other Use Group 3 and Use Group 4 #uses# not otherwise listed in this table	1 per 10,000 square feet of #floor area#

 $\underline{\ ^*\ \texttt{\#Non-profit\ hospital\ staff\ dwellings\#\ shall\ be\ subject\ to\ the}}$ requirements for Use Group 2 #residential uses#. * Up to half of these spaces may be provided as unenclosed bicycle parking spaces pursuant to the requirements of Section 25-83 (Restrictions on Operation, Size and Location of Enclosed Bicycle Parking Spaces).

However, the bicycle parking requirements set forth in the above table shall be waived for bicycle parking spaces that are #accessory# to:

- #residential buildings# or #residential building (a) segments# containing 10 #dwelling units# or less; colleges, universities, or seminaries where the number of required bicycle parking spaces is six or college or #school# student dormitories or fraternity (c)
- and sorority student houses where the number of required bicycle parking spaces is five or less; or all other # community facility uses# not otherwise listed in the above table where the number of required bicycle parking spaces is three or less.

25-812

Unenclosed bicycle parking spaces

R1 R2 R3 R4 R5 R6 R7 R8 R9 R10

In all districts, as indicated, for open parking areas #accessory# to #community facility uses# that contain 18 or more spaces or are greater than 6,000 square feet in area, which meet the applicability standards of Section 25-67 (Parking Lot Landscaping), unenclosed #accessory# bicycle parking spaces shall be provided as follows:

One bicycle parking space shall be provided for every ten vehicle parking spaces, up to 200 vehicle parking spaces. Thereafter, one bicycle parking space shall be provided for every 100 vehicle parking spaces. Fractions equal to or greater than one-half resulting from this calculation shall be considered to be one bicycle space.

- (b) Each bicycle rack shall allow for the bicycle frame and at least one wheel to be locked to the rack. If bicycles can be locked to each side of the rack without conflict, each side may be counted toward a required space. Thirty inches of maneuverable space shall be provided between parallel bicycle racks and a 96 inch wide aisle shall be provided between bicycle rack areas.
- c) Bicycle racks shall be provided within 50 feet of a main entrance of a #building# and a minimum of 24 inches from any wall. However, if more than 40 bicycle parking spaces are required, 50 percent of such spaces may be provided at a distance of up to 100 feet from the main entrance of a #building#. Department of Transportation bicycle racks provided on a fronting sidewalk may be counted toward this requirement, provided such racks meet the standards of this paragraph, (c).

25-82

Authorization for Reduction of Spaces R1 R2 R3 R4 R5 R6 R7 R8 R9 R10

In all districts, as indicated, the City Planning Commission may authorize a reduction in the number of required bicycle parking spaces set forth in Section 25-811 (Enclosed bicycle parking spaces), or a waiver of all such spaces, upon finding there are subsurface conditions, below-ground infrastructure or other site planning constraints that would make accommodating such bicycle parking spaces on or below the first #story# of the #building# infeasible. The Commission may request reports from licensed engineers or registered architects in considering such reduction.

25-83

Restrictions on Operation, Size and Location of Enclosed Bicycle Parking Spaces R1 R2 R3 R4 R5 R6 R7 R8 R9 R10

In all districts, as indicated, all #accessory# bicycle parking spaces shall be provided on the same #zoning lot# as the #building# or #use# to which such spaces are #accessory#, except as provided in Section 25-84 (Certification for Off-Site Bicycle Parking Spaces).

All enclosed #accessory# bicycle parking spaces shall be surrounded on all sides by a solid enclosure, except where a parking garage is open at the sides, and covered by a roof for weather protection. Each bicycle space shall adjoin a rack or similar system for securing the bicycle. Bicycle parking spaces shall be located in an area secured by a lock or similar means, or adjoin a securely anchored rack to which the bicycle frame and at least one wheel can be locked. Fifteen square feet of area shall be provided for each bicycle space. However, the area for each bicycle space may be reduced by up to nine square feet per bicycle if the Commissioner of Buildings certifies that a layout has been submitted to adequately accommodate the specified number of bicycles.

A plaque shall be placed at the exterior of the entry to the bicycle parking area, outside any locked door, with lettering at least three-quarter inches in height stating "Bicycle Parking."

For colleges, universities, or seminaries, one-half of required enclosed #accessory# bicycle parking spaces may be provided as open unenclosed spaces, provided that such spaces meet the standards of Section 25-812 (Unenclosed bicycle parking spaces), paragraph (b).

All bicycle parking spaces which are #accessory# to #residences# shall be made available for the storage and independent access of the bicycles used by the occupants of such #residences#.

All required bicycle parking spaces which are #accessory# to a #community facility use# shall be made available for the storage and independent access of the bicycles used by the employees of such #use#, except that bicycle parking spaces #accessory# to colleges or universities shall be accessible to all authorized users of such #building#, and that bicycle parking spaces #accessory# to #community facilities# with sleeping accommodations may be accessible to the occupants of such facility.

Bicycle spaces may be located in a room secured by a lock or similar means, provided that access is through a commonly accessible area and access is made available to eligible users

25-84

Certification for Off-Site Bicycle Parking Spaces R1 R2 R3 R4 R5 R6 R7 R8 R9 R10

In all districts, as indicated, for colleges, universities, seminaries, hospitals and related facilities, except animal hospitals, #accessory# bicycle parking spaces required pursuant to Section 25-811 (Enclosed bicycle parking spaces) may be provided on a #zoning lot# other than the same #zoning lot# as the #use# to which such spaces are #accessory#, provided that the Chairperson of the City Planning Commission certifies to the Department of Buildings that all such bicycle parking spaces are:

- (a) located on a #zoning lot# not further than 1,000 feet from the nearest boundary of the #zoning lot# occupied by the #use# to which they are #accessory#; or within a subsurface parking and other service facility that serves multiple #zoning lots#, including the #zoning lot# occupied by the #use# to which they are #accessory#; and
- (b) subject to deed restrictions filed in an office of record, binding the owner and his heirs and assigns to maintain the required number of spaces as accessible throughout the life of the #use# generating the #accessory# bicycle parking spaces.

A plaque shall be placed within 30 feet of a #building#

entrance, with lettering at least three-quarter inches in height stating "Bicycle Parking" followed by information directing users to the address of the off-site location.

The number of off-site #accessory# bicycle parking spaces provided pursuant to this Section and the area of such bicycle parking spaces, in square feet, shall be noted on the Certificate of Occupancy for both the #building# in which the off-site bicycle parking spaces are located, and the #building# to which such bicycle parking spaces are #accessory#.

25-85

Floor Area Exemption

R1 R2 R3 R4 R5 R6 R7 R8 R9 R10

In all districts, as indicated, space provided for enclosed #accessory# bicycle parking spaces pursuant to the standards of this section shall be excluded from the definition of #floor area#, provided that:

- (a) the space excluded from #floor area# does not exceed an amount equal to 15 square feet multiplied by the number of required spaces, or if spaces are waived pursuant to paragraphs (a), (b), (c) or (d) of Section 25-811 (Enclosed bicycle parking spaces), the number that would have been required but for the waiver; and
- (b) the #accessory# bicycle parking spaces provided
 meet the standards for required bicycle parking of
 Section 25-83 (Restrictions on Operation, Size and
 Location of Enclosed Bicycle Parking Spaces).

Notwithstanding the provisions of paragraph (a) of this section, for the following #uses#, the amount of space that may be excluded from the definition of #floor area# shall not exceed an amount equal to 15 square feet multiplied by the number of spaces set forth in the table below.

MAXIMUM BICYCLE PARKING SPACES EXCLUDED FROM #FLOOR AREA#

Maximum Bicycle Parking Spaces Excluded from #Floor Area# in Relation to Specified Unit of Measurement

Type of #Use#

FOR RESIDENTIAL USES

#Non-profit residences for the elderly# 1 per 2,000 square feet or #dwelling units# for the elderly as specified in paragraph (d) of Section 25-25

FOR COMMUNITY FACILITY USES*

Philanthropic or non-profit institutions with sleeping accommodations

1 per 2,000 square feet of #floor area#

Proprietary, non-profit or voluntary hospitals and related facilities, except animal hospitals 1 per 5,000 square feet of #floor area#

However, in no event shall this Section apply to #single-# or #two-family residences#; and in no event shall this Section apply to #accessory# bicycle parking spaces provided off-site pursuant to Section 25-84 (Certification for Off-Site Bicycle Parking Spaces).

Space provided for #accessory# bicycle parking spaces within an #accessory group parking facility# shall not be counted as #floor area# provided that the surrounding #group parking facility# is not #floor area#.

25-86

Waiver or Reduction of Spaces for Subsidized Housing R1 R2 R3 R4 R5 R6 R7 R8 R9 R10

In all districts, as indicated, except in the Special Southern Hunters Point District, the number of required bicycle parking spaces set forth in Section 25-811 (Enclosed bicycle parking spaces) may be reduced or waived by the Commissioner of Buildings, provided that the Commissioner of the Department of Housing Preservation and Development has submitted a letter certifying that:

- at least 50 percent of the #dwelling units# in the #building# or #building segment# will be income restricted pursuant to the provisions of Section 23-90 (Inclusionary Housing Program) or pursuant to the terms of a grant, loan or subsidy from any federal, state or local agency or instrumentality, including, but not limited to, the disposition of real property for less than market value, purchase money financing, construction financing, permanent financing, the utilization of bond proceeds and allocations of low income housing tax credits. An exemption or abatement of real property taxes shall not qualify as a grant, loan or subsidy for the purposes of this paragraph;
- (b) there is insufficient space within the #building# to accommodate the required number of bicycle parking spaces on or below the first #story# of the #building#, including within an enclosed #accessory group parking facility#,
- (c) if permitted automobile parking spaces are provided, the required bicycle spaces cannot be accommodated within an enclosed #group parking facility# by reconfiguring automobile parking spaces or removing three or fewer permitted automobile parking spaces;
- (d) additional space cannot reasonably be constructed

based on the amount of subsidy available to the project; and

(e) the number of required bicycle parking spaces is being reduced by the minimum amount necessary to address these limitations.

Article III

Chapter 3

Bulk Regulations for Commercial or Community Facility Buildings in Commercial Districts

33-23

Permitted Obstructions in Required Yards or Rear Yard Equivalents

In all #Commercial Districts#, the following shall not be considered obstructions when located within a required #yard# or #rear yard equivalent#:

(a) In any #yard# or #rear yard equivalent#:

Parking spaces <u>for automobiles or bicycles</u>, offstreet, open, #accessory#;

(b) In any #rear yard# or #rear yard equivalent#:

Parking spaces <u>for automobiles or bicycles</u>, offstreet, #accessory# provided that the height of an #accessory building# used for such purposes and located in a required #rear yard# or #rear yard equivalent# shall not exceed 23 feet above #curb level#;

* * *

Article III Chapter 6

Accessory Off-Street Parking and Loading Regulations * * * 36-01 General Purposes

The following regulations on permitted and required accessory off-street parking spaces and #accessory# bicycle parking spaces are adopted in order to provide parking spaces off the streets sufficient to give necessary access to developing centers of commerce outside the high density central areas, to reduce traffic congestion caused by parking on the streets, to prevent substantial amounts of traffic from circulating in and parking on residential streets surrounding commercial centers, to provide for a higher standard of commercial development within the City and thus to promote and protect public health, safety and general welfare.

36-02

Applicability of District Regulations

Except as otherwise provided in this Section, the regulations of this Chapter on permitted and required #accessory# off-street parking spaces and #accessory# bicycle parking spaces apply to #residences#, #community facility uses# or #commercial uses#, as set forth in the provisions of the various Sections. In addition, the regulations of this Chapter, or of specified Sections thereof, also apply in other provisions of this Resolution where they are incorporated by cross reference.

36-70 BICYCLE PARKING

$\underline{\text{C1 C2 C3 C4 C5 C6 C7 C8}}$

In all districts, as indicated, bicycle parking spaces shall be provided in accordance with the requirements set forth in this Section, inclusive, as a condition precedent to the #use# of such #development#, #enlargement#, #dwelling unit#, conversion, #group parking facility# or open parking area. In all districts, as indicated, the provisions of this Section 36-70, inclusive, shall apply to:

(a) #developments#;

(b) #enlargements# that increase the #floor area#
within a #building# by 50 percent or more;
(c) #dwelling units# created by conversions of non-

#residential floor area#;
(d) new #dwelling units# in #residential buildings# or
#building segments# constructed after (date of

enactment);
(e) new enclosed #accessory group parking facilities#
with 35 or more automobile parking spaces; and

(f) open parking areas #accessory# to #commercial# or #community facility uses# that contain 18 or more automobile parking spaces or are greater than 6,000 square feet in area.

In addition, the provisions of Section 36-75 (Floor Area Exemption) shall apply to all #buildings# as set forth therein. Bicycle parking spaces shall be provided in accordance with the requirements set forth in this Section, inclusive, as a condition precedent to the #use# of such #development#, #enlargement#, conversion, #group parking facility# or open parking area.

The number of #accessory# bicycle parking spaces provided pursuant to this Section, the total of the area, in square feet, of bicycle parking spaces and the total of any area, in square feet, excluded from #floor area# for such spaces shall be noted on the Certificate of Occupancy.

36-71

Required Bicycle Parking Spaces

36-711

Enclosed bicycle parking spaces C1 C2 C3 C4 C5 C6 C7 C8

In all districts, as indicated, enclosed #accessory# bicycle parking spaces shall be provided for at least that amount specified for the applicable #use# set forth in the table below.

For the purposes of calculating the number of required bicycle parking spaces, any fraction of a space 50 percent or greater shall be counted as an additional space. For #residences#, the #accessory# bicycle parking requirement

shall be calculated separately for separate #buildings# or #building segments#.

Where any #building# or #zoning lot# contains two or more #uses# having different bicycle parking requirements as set forth in the following table, the bicycle parking requirements for each type of #use# shall apply to the extent of that #use#.

Where an enclosed #accessory group parking facility# is provided, the required number of bicycle parking spaces for the #use# to which such facility is #accessory# shall be the amount set forth for such #use# in the table below, or one for every 10 automobile parking spaces that are enclosed within a #building or other structure# or located on the roof of a #building#, whichever will require a greater number of bicycle parking spaces.

REQUIRED BICYCLE PARKING SPACES FOR RESIDENTIAL, COMMUNITY FACILITY OR COMMERCIAL USES

Type of #Use#	Bicycle Parking Spaces Required in Relation to Specified Unit of Measurement					
FOR RESIDENTIAL USES						
Use Group 1	None required					
Use Group 2	1 per 2 #dwelling units#					
#Non-profit residences for the elderly# or #dwelling units# for the elderly as specified in paragraph (d) of Section 36-35	1 per 10,000 square feet of #floor area#					
FOR COMMUNITY FACILITY U	'SES*					
College or #school# student dormitories or fraternity and sorority student houses	1 per 2,000 square feet of #floor area#					
Colleges, universities, or seminar (a) Classrooms, laboratories, student centers or offices	ies 1 per 5,000 square feet of #floor area#**					
(b) Theaters, auditoriums, gymn or stadiums	asiums 1 per 20,000 square feet of #floor area#**					
Libraries, museums or non-comn art galleries	ercial 1 per 20,000 square feet of #floor area#					
Monasteries, convents or novitiat houses of worship, rectories or pa houses; Use Group 4B						
All other Use Group 3 and Use G #uses# not otherwise listed in thi						
FOR COMMERCIAL USES						
General retail or service #uses#. Groups 6A, 6C, 7B, 9A, 10A, 12B or 14A (except docks for vessels, than #gambling vessels#); Eating drinking establishments in all Us	13B of #floor area# other and					
Use Group 6B	1 per 7,500 square feet of #floor area#					
Use Group 5A, 6E, 7A, 7D, 8B, 12 eating and drinking establishmen 14B, 15A, 16B, or 16C; automobil establishments	nts), 13A of #floor area#					
Use Group 8A, 12A, theaters	1 per 20,000 square feet of #floor area#					
#Public parking garages#	1 per 10 automobile parking spaces					
Use Group 13A (except theaters), 16B, 16C, and all other #commer uses# not otherwise listed						

- * #Non-profit hospital staff dwellings# shall be subject to the requirements for UG 2 #residential uses#.
- ** Up to half of these spaces may be provided as unenclosed bicycle parking spaces pursuant to the requirements of Section 36-73 (Restrictions on Operation, Size and Location of Enclosed Bicycle Parking Spaces).

However, the bicycle parking requirements set forth in the above table shall be waived for bicycle parking spaces that are accessory to:

- #residential buildings# containing 10 #dwelling units# or less;
- colleges, universities, or seminaries where the number of required enclosed bicycle parking spaces is six or less;
- (c) college or #school# student dormitories or fraternity and sorority student houses where the number of required bicycle parking spaces is five or less; or
- all other #community facility# or #commercial uses# not otherwise listed in the above table where the number of required bicycle parking spaces is three or less.

Unenclosed bicycle parking spaces C1 C2 C3 C4 C5 C6 C7 C8

In all districts, as indicated, for open parking areas #accessory# to #commercial# or #community facility uses# that contain 18 or more spaces or are greater than 6,000 square feet in area, which meet the applicability standards of Section 37-91 (Applicability), unenclosed bicycle parking spaces shall be provided as follows:

- One bicycle parking space shall be provided for every ten vehicle parking spaces, up to 200 vehicle parking spaces. Thereafter, one bicycle parking space shall be provided for every 100 vehicle parking spaces. Fractions equal to or greater than one-half resulting from this calculation shall be considered to be one bicycle space.
- Each bicycle rack shall allow for the bicycle frame and at least one wheel to be locked to the rack. If bicycles can be locked to each side of the rack $\underline{without}\ conflict,\ each\ side\ may\ be\ counted\ toward\ a$ required space. Thirty inches of maneuverable space shall be provided between parallel bicycle racks and a 96 inch wide aisle shall be provided between bicycle rack areas.
- Bicycle racks shall be provided within 50 feet of a main entrance of a #building# and a minimum of 24 inches from any wall. However, if more than 40 bicycle parking spaces are required, 50 percent of such spaces may be provided at a distance of up to 100 feet from the main entrance of a #building#. <u>Department of Transportation bicycle racks</u> provided on a fronting sidewalk may be counted toward this requirement, provided such racks meet the standards of this paragraph, (c).

36-72 Authorization for Reduction of Spaces

C1 C2 C3 C4 C5 C6 C7 C8

C1 C2 C3 C4 C5 C6 C7 C8 In all districts, as indicated, the City Planning Commission may authorize a reduction in the number of required bicycle

parking spaces set forth in Section 36-711 (Enclosed bicycle parking spaces) or a waiver of all such spaces, upon finding there are subsurface conditions, below-ground infrastructure or other site planning constraints that would make accommodating such bicycle parking spaces on or below the first #story# of the #building# infeasible. The Commission may request reports from licensed engineers or registered architects in considering such reduction.

Restrictions on Operation, Size and Location of **Bicycle Parking Spaces**

In all districts as indicated, all #accessory# bicycle parking $\underline{spaces}\ \underline{shall}\ \underline{be}\ \underline{provided}\ \underline{on}\ \underline{the}\ \underline{same}\ \underline{\#zoning}\ \underline{lot}\underline{\#}\ \underline{as}\ \underline{the}$ #building# or #use# to which such spaces are #accessory#, except as provided in Section 36-74 (Certification for Off-Site Bicycle Parking Spaces).

All enclosed #accessory# bicycle parking spaces shall be surrounded on all sides by a solid enclosure, except where a parking garage is open at the sides, and covered by a roof for weather protection. Each bicycle space shall adjoin a rack or similar system for securing the bicycle. Bicycle parking spaces shall be located in an area secured by a lock or similar means, or adjoin a securely anchored rack to which the bicycle frame and at least one wheel can be locked. Fifteen square feet of area shall be provided for each bicycle space. However, the area for each bicycle space may be reduced by up to nine square feet per bicycle if the Commissioner of Buildings certifies that a layout has been submitted to adequately accommodate the specified number of bicycl

A plaque shall be placed at the exterior of the entry to the bicycle parking area, outside any locked door, with lettering at least three-quarter inches in height stating "Bicycle

All required bicycle parking spaces which are #accessory# to #residences# shall be made available for the storage and independent access of the bicycles used by the occupants of such #residences#.

All required bicycle parking spaces which are #accessory# to a #commercial# or #community facility use# shall be made available for the storage and independent access of the bicycles used by the employees of such #use#, except that bicycle parking spaces #accessory# to colleges or universities must be accessible to all authorized users of such #building#, and that bicycle parking spaces #accessory# to #community facilities# with sleeping accommodations may be accessible to the occupants of such facility.

Bicycle spaces may be located in a room secured by a lock, or similar means, provided that access is through a commonly accessible area and access is made available to eligible users on an equal basis.

For colleges, universities, or seminaries, one-half of required #accessory# bicycle parking spaces shall be permitted to be provided as open unenclosed

- spaces, provided that such spaces meet the standards of Section 36-712 (Unenclosed bicycle parking spaces), paragraph (b).
- (b) For #public parking garages#, the required information plaque shall be provided at each point of bicycle entry to the #public parking garage#, mounted with its center between four and six feet above the ground, directly visible and unobstructed from the #street#. The entry plaque shall contain:

a bicycle symbol which is 12 inches square in dimension with a highly contrasting background, as shown in this paragraph, (b). The symbol shall match exactly the symbol provided in the digital file at the Department of City Planning website (http://www.nyc.gov/[TBD]).



36-74 **Certification for Off-Site Bicycle Parking Spaces** C1 C2 C3 C4 C5 C6 C7 C8

In all districts, as indicated, for colleges, universities, seminaries, hospitals and related facilities, except animal hospitals, #accessory# bicycle parking spaces required pursuant to Section 36-711 (Enclosed bicycle parking spaces) may be provided on a #zoning lot# other than the same #zoning lot# as the #use# to which such spaces are #accessory#, provided that the Chairperson of the City Planning Commission certifies to the Department of Buildings that all such bicycle parking spaces are:

- located on a #zoning lot# not further than 1,000 feet from the nearest boundary of the #zoning lot# occupied by the #use# to which they are #accessory#; or within a subsurface parking and other service facility that serves multiple #zoning lots#, including the #zoning lot# occupied by the #use# to which they are #accessory#; and
- subject to deed restrictions filed in an office of record, binding the owner and his heirs and assigns to maintain the required number of spaces as accessible throughout the life of the #use# generating the #accessory# bicycle parking spaces.

A plaque shall be placed within 30 feet of an entrance of the #building#, with lettering at least three-quarter inches in height stating "Bicycle Parking" followed by information directing users to the address of the off-site location.

The number of off-site #accessory# bicycle parking spaces provided pursuant to this Section and the area of such bicycle parking spaces, in square feet, shall be noted on the Certificate of Occupancy for both the #building# in which the off-site bicycle parking spaces are located, and the #building# to which such bicycle parking spaces are #accessory#.

Floor Area Exemption C1 C2 C3 C4 C5 C6 C7 C8

In all districts, as indicated, space provided for enclosed #accessory# bicycle parking spaces pursuant to the standards of this section shall be excluded from the definition of #floor area#, provided that:

- the space excluded from #floor area# does not exceed an amount equal to 15 square feet multiplied by the number of required spaces, or if spaces are waived pursuant to paragraphs (a), (b), (c) or (d) of Section 36-711 (Enclosed bicycle parking spaces), the number that would have been required but for the waiver; and
- the #accessory# bicycle parking spaces provided meet the standards for required bicycle parking of (b) Section 36-73 (Restrictions on Operation, Size an Location of Bicycle Parking Spaces).

Notwithstanding the provisions of paragraph (a) of this section, for the following #uses#, the amount of space that may be excluded from the definition of #floor area# shall not exceed an amount equal to 15 square feet multiplied by the number of spaces set forth in the table below.

MAXIMUM BICYCLE PARKING SPACES EXCLUDED FROM #FLOOR AREA#

Type of #Use# **Maximum Bicycle Parking** Spaces Excluded from #Floor Area# in Relation to Specified Unit of Measurement

FOR RESIDENTIAL USES

#Non-profit residences for the elderly# or #dwelling units# for the elderly as specified in paragraph (d) of Section 36-35 1 per 2.000 square feet of #floor area#

FOR COMMUNITY FACILITY USES

Philanthropic or non-profit institutions with sleeping accommodations

1 per 2,000 square feet of #floor area#

Proprietary, non-profit or voluntary hospitals and related facilities, except animal hospitals

1 per 5,000 square feet of #floor area#

However, in no event shall this Section apply to #single-# or #two-family residences#; and in no event shall this Section apply to #accessory# bicycle parking spaces provided off-site pursuant to Section 36-74 (Certification for Off-Site Bicycle Parking Spaces).

Space provided for #accessory# bicycle parking spaces within an #accessory group parking facility# shall not be counted as #floor area# provided that the surrounding #group parking facility# is not #floor area#.

<u>36-76</u>

Waiver or Reduction of Spaces for Subsidized Housing C1 C2 C3 C4 C5 C6 C7 C8

In all districts, as indicated, except in the Special Willets Point District and the Special St. George District, the number of required bicycle parking spaces set forth in Section 36-711 (Enclosed bicycle parking spaces) may be reduced or waived by the Commissioner of Buildings, provided that the Commissioner of the Department of Housing Preservation and Development has submitted a letter certifying that:

- (a) at least 50 percent of the #dwelling units# in the #building# or #building segment# will be income restricted pursuant to the provisions of Section 23-90 (Inclusionary Housing Program) or pursuant to the terms of a grant, loan or subsidy from any federal, state or local agency or instrumentality, including, but not limited to, the disposition of real property for less than market value, purchase money financing, construction financing, permanent financing, the utilization of bond proceeds and allocations of low income housing tax credits. An exemption or abatement of real property taxes shall not qualify as a grant, loan or subsidy for the purposes of this paragraph;
- there is insufficient space within the #building# to accommodate the required number of bicycle parking spaces on or below the first #story# of the #building#, including within an enclosed #accessory group parking facility#,
- if permitted automobile parking spaces are provided, the required bicycle spaces cannot be accommodated within an enclosed #group parking facility# by reconfiguring automobile parking spaces or removing three or fewer permitted automobile parking spaces;
- (<u>d</u>) additional space cannot reasonably be constructed based on the amount of subsidy available to the project; and
- the number of required bicycle parking spaces is <u>(e)</u> being reduced by the minimum amount necessary to address these limitations.

Article III Chapter 7

Special Urban Design Regulations

37-96 **Bieyele Parking**

bicycle parking space shall be provided for vehicle parking spaces, up to 200 vehicle parking spaces. Thereafter, one bicycle parking space shall be provided for every 100 vehicle parking spaces. Fractions equal to or greater than one half resulting from this calculation shall be nsidered to be one bicycle space. Bicycle parking must be ovided in inverted "U" shaped parking racks. Each rack must be located within a two foot by six foot area on the #zoning lot#. Thirty inches of maneuverable space shall be provided between parallel bicycle racks and a 96 inch wide aisle shall be provided between bicycle rack areas. Each ra shall count towards two required spa

Bicycle racks shall be provided within 50 feet of a building's main entrance and a minimum of 24 inches from any wall. However, if more than 40 bicycle parking spaces are require 50 percent of such spaces may be provided at a distance of up to 100 feet from a building's main entrance. Department of Transportation bicycle racks provided on a fronting sidewalk may be counted toward this requirement.

37-9796

Modifications of Design Standards

37-971961

Modification of landscaping requirements

Modification of design requirements by authorization

Landscaping Selection Lists

37-981971

Selection list for perimeter trees

37-982972

Selection list for interior trees

37-983973

Selection list for ground covers and shrubs

Article IV Chapter 3 **Bulk Regulations**

43-23

Permitted Obstructions in Required Yards or Rear Yard Equivalents

In all #Manufacturing Districts#, the following shall not be considered obstructions when located within a required #yard# or #rear yard equivalent#:

In any #yard# or #rear yard equivalent#: (a)

> Parking spaces for automobiles or bicycles, offstreet, open, #accessory#;

In any #rear yard# or #rear yard equivalent#: (b)

> Parking spaces for automobiles or bicycles, offstreet, #accessory#, provided that the height of an #accessory building# used for such purposes and located in a required #rear yard# or #rear yard equivalent# shall not exceed 23 feet above #curb

Article IV

Accessory Off-Street Parking and Loading Regulations

BICYCLE PARKING

M1 M2 M3

In all districts, as indicated, the provisions of Section 36-70 (BICYCLE PARKING), inclusive, shall apply to all permitted #commercial# and #residential uses#. In addition, for #manufacturing uses#, #accessory# bicycle parking spaces shall be excluded from the definition of #floor area#, provided

- the space excluded from #floor area# does not exceed an amount equal to 15 square feet multiplied by one bicycle parking space per 10,000 square feet of #floor area#;
- the #accessory# bicycle parking spaces provided meet the standards for #accessory# bicycle parking of Section 36-73 (Restrictions on Operation, Size and Location of Bicycle Parking Spaces);

However, in no event shall #accessory# bicycle parking spaces be excluded from the definition of #floor area# in the case of #single-# or #two-family residences# or in the case of #accessory# bicycle parking spaces provided off-site pursuant to Section 36-74 (Certification for Off-Site Bicycle Parking

Space provided for #accessory# bicycle parking spaces within an #accessory group parking facility# shall not be counted as #floor area# provided that the surrounding #group parking facility# is not #floor area#.

The number of #accessory# bicycle parking spaces provided pursuant to this Section, the total of the area, in square feet, of bicycle parking spaces and the total of any area, in square feet, excluded from #floor area# for such spaces shall be noted on the Certificate of Occupancy.

Article VII Chapter 4

Special Permits by the City Planning Commission

Location of accessory parking spaces and loading berths

When a #general large-scale development# includes two or more #zoning lots#, the City Planning Commission may permit permitted or required #accessory# off-street parking spaces, bicycle parking spaces or loading berths to be located anywhere within a #general large-scale development# without regard for #zoning lot lines#, provided that the Commission shall find:

- such off-street parking spaces, bicycle parking spaces and loading berths will be conveniently located in relation to the #use# to which such spaces or berths are #accessory#;
- such location of off-street parking spaces, bicycle (b) parking spaces and loading berths will result in a better site plan; and
- such location of off-street parking spaces, bicycle parking spaces and loading berths will not unduly increase the number of spaces in any single #block#, draw excessive traffic through local #streets#, or otherwise adversely affect traffic conditions in the surrounding area.

Whenever required off-street parking spaces, bicycle parking spaces and loading berths are permitted to be located without regard for #zoning lot lines# in accordance with the provisions of this Section, the number of spaces required for each #building# shall be kept available for such #building# throughout its life.

Article VII

Chapter 8

Special Regulations Applying to Large-Scale **Residential Developments**

OFF-STREET PARKING REGULATIONS

Location of Accessory Parking Spaces

When a #large-scale residential development# includes, or will include after subdivision, two or more #zoning lots#, the City Planning Commission may, upon application, authorize permitted or required #accessory# off-street parking spaces or bicycle parking spaces to be located anywhere within the #development# without regard for #zoning lot lines#, provided that in each case the Commission shall make the following special findings:

that such off-street parking spaces or bicycle (a) parking spaces will be conveniently located in relation to the #use# or #uses# to which such spaces are #accessory#;

- that such location of the off-street parking spaces or (b) bicycle parking spaces will permit better site planning and will thus benefit both the owners, occupants, employees, customers, residents or visitors of the #development# and the City as a whole; and
- that such location of the off-street parking spaces or (c) bicycle parking spaces will not increase the number of spaces in any single #block# or the traffic drawn through any one or more of the nearby local #streets# in such measure as to affect adversely other #zoning lots# outside the #development# or traffic conditions in the surrounding area.

Whenever required off-street parking spaces or bicycle parking spaces are authorized to be located without regard for #zoning lot lines# in accordance with the provisions of this Section, the number of spaces required for each #building# or #use# shall be kept available for such #building# or #use# throughout its life. Whenever any #zoning lot# within such a #large-scale residential development# is subdivided into two or more #zoning lots#, such subdivision shall be subject to the provisions of Section 78-51 (General Provisions).

Article VII Chapter 9

Special Regulations Applying to Large-Scale **Community Facility Developments**

PARKING REGULATIONS

Location of Parking Spaces

When a #large-scale community facility development# includes two or more #zoning lots#, the City Planning Commission may, upon application authorize permitted or required #accessory# off-street parking spaces or bicycle parking spaces to be located anywhere within the #development# without regard for #zoning lot lines#, provided that in each case the Commission shall make the following

- (a) that such off-street parking spaces or bicycle parking spaces will be conveniently located in relation to the #use# or #uses# to which such spaces are #accessory#;
- that such location of the off-street parking spaces \underline{or} (b) bicycle parking spaces will permit better site planning and will thus benefit both the owners, occupants, employees, customers, residents, or visitors of the #development# and the City as a whole; and
- that such location of the off-street parking spaces or (c) bicycle parking spaces will not increase the number of spaces in any single #block# or the traffic drawn through any one or more of the nearby local #streets# in such measure as to affect adversely other #zoning lots# outside the #development# or traffic conditions in the surrounding area.

Whenever required off-street parking spaces or bicycle parking spaces are authorized to be located without regard for #zoning lot lines# in accordance with the provisions of this Section, the number of spaces required for each #building# or #use# shall be kept available for such #building# or #use# throughout its life.

Article IX - Special Purpose Districts Chapter 3 **Special Hudson Yards District**

Indoor Bicycle Parking

Within the #Special Hudson Yards District#, a designated area for bicycle parking shall be provided for #developments# or #enlargements# with a minimum #commercial floor area ratio# of 5.0. Such designated area shall be provided at a ratio of one square foot per 1,000 square feet of #floor area#, but in no event shall more than 400 square feet be required. Such facility shall be enclosed, accessible and secure. Up to 25 percent of the designated bicycle parking area may be used for facilities #accessory# to the bicycle parking area.

Article X - Special Purpose Districts Chapter 1 Special Downtown Brooklyn District

Indoor Bicycle Parking C6 1 C6 4 C6 5

In the districts indicated, a designated area for bievele parking shall be provided for commercial #developments# or #enlargements# with a minimum #floor area ratio# of 5.0. Such designated area shall be provided at a ratio of one square foot per 1,000 square feet of #floor area#, but in no event shall more than 400 square feet be required. Such facility shall be enclosed, accessible and secure. Up to 25 percent of the designated bicycle parking area may be used for #accessorv# facilities

Article XII - Special Purpose Districts Chapter 8

Special St. George District

128-054

Applicability of Article III, Chapter 6

The provisions of Section 36-76 (Waiver or Reduction of Spaces for Subsidized Housing) shall not apply in the #Special St. George District#.

128.57

Accessory Indoor Bicycle Parking

A designated area for #accessory# bicycle parking shall be

vided for #developments# or #enlargements# with #residential# or #commercial uses#. Such facility shall be enclosed, accessible and secure. The #floor area# of a #building# shall not include #accessory# bievele parking located below 33 feet., or #accessory# facilities, such as rs, showers and circulation space.

- For #residential developments# or #enlargements# with ten or more units per #building# or #building segment#, one bieyele parking space shall be provided for every two #dwelling units#, up to a maximum of 200 bicycle parking spaces.
- For commercial office #developments# or #enlargements# with 10,000 square feet or more office #floor area#, one bicycle parking space shall be provided for every 5,000 square feet of office space, up to a maximum of 200 bicycle parking
- For commercial #developments# or enlargements# with 10,000 square feet or more of retail or service #floor area#, one bicycle parking space shall be provided for every per 10,000 square feet of retail space, up to a maximum of 100 bicycle parking * * *

Article XI - Special Purpose Districts Chapter 7 Special Long Island City Mixed Use District

Indoor bicycle parking

A designated area for bicycle parking shall be provided in Areas A 1 and A 2 for commercial #developments# or #enlargements# with a minimum #floor area ratio# of 5.0. except where more than 50 percent of the #floor area# of such #development# or #enlargement# is occupied by a #use# listed in Use Groups 16 or 17. Such designated area shall be provided at a ratio of one square foot per 1,000 square feet of #floor area#. Such facility must be enclosed, accessible and secure. Up to 25 percent of the designated bicycle parking ea may be used for #accessory# facilities.

Article XII - Special Purpose Districts Chapter 4 **Special Willets Point District**

Applicability of Article III, Chapter 6

The provisions of Section 36-76 (Waiver or Reduction of Spaces for Subsidized Housing) shall not apply in the #Special Willets Point District#.

124-043**Applicability of Article VII, Chapter 3**

124-043044 Applicability of Article VII, Chapter 4

Indoor Bicycle Parking

Within the #Special Willets Point District#, a designated area for #accessory# bieyele parking shall be provided for all #developments# or #enlargements#. Such designated area shall be enclosed, accessible and secure, and excluded from the definition of #floor area#. #Accessory# facilities, such as lockers, showers and circulation space shall also be excluded from the definition of #floor area#.

- For #residential buildings# with ten or more #dwelling units#, one bieyele parking space shall be provided for every two #dwelling units#, up to a maximum of 200 bicycle parking spaces.
- For #developments# or #enlargements# with at least 10,000 square feet of Use Group 6B office #use#, one bicycle parking space shall be provided for every 5,000 square feet of such office #use#, up to a maximum of 200 bicycle parking spaces.
- For #developments# or #enlargements# with at least 10,000 square feet of Use Group 6A or 6C retail #use#, one bicycle parking space shall be provided for every 10,000 square feet of such #use#, up to a maximum of 100 bicycle parking spaces.

Article XII - Special Purpose Districts Chapter 5 Special Southern Hunters Point District

Applicability of Article II, Chapter 5

The provisions of Section 25-86 (Waiver or Reduction of Spaces for Subsidized Housing) shall not apply in the #Special Hunters Point District#.

Modification of Article VI, Chapter 2

125-56

Accessory Indoor Bicycle Parking

Within the #Special Southern Hunters Point District#, a designated area for #accessory# bicycle parking shall be provided for all #developments# or #enlargements#. Such designated area shall be enclosed, accessible and secure, and excluded from the definition of #floor area#, #Accessory# facilities, such as lockers, showers and circulation space shall also be excluded from the definition of #floor area#.

- For #residential buildings# with ten or more #dwelling units#, one bieyele parking space shall be provided for every two #dwelling units#, up to a maximum of 200 bieyele parking spe
- For #developments# or #enlargements# with at least 10,000 square feet of Use Group 6B office

#use#, one bicycle parking space shall be provided for every 5,000 square feet of such office #use#, up to a maximum of 200 bicycle parking space

For #developments# or #enlargements# with at least 10,000 square feet of Use Group 6A or 6C retail #use#, one bieyele parking space shall be provided for every 5,000 square feet of such #use#, up to a maximum of 100 bicycle parking spaces.

EASTERN RAIL YARDS TEXT AMENDMENT

MANHATTAN CB-4

N 090211 ZRM

Application submitted by RG ERY LLC, pursuant to Section 201 of the New York City Charter, for an amendment of the Zoning Resolution of the City of New York relating to Sections 93-514(a) (Eastern Rail Yards Subarea A1 Location of Buildings), 93-71 (Public Access Areas in the Eastern Rail Yards Subarea A1), 93-81 (Required and Permitted Parking) and 93-82 (Use and Location of Parking Facilities) in Community District 4.

Matter in <u>underline</u> is new, to be added; Matter in strikeout is old, to be deleted; Matter within # # is defined in Section 12-10; * indicates where unchanged text appears in the Zoning Resolution

Article IX Chapter 3

Special Hudson Yards District

Special Height and Setback Regulations in the Large Scale Plan Subdistrict A

93-514

Eastern Rail Yards Subarea A1 (a) Location of buildings

- #Buildings# shall be located only in the following
 - **(1)** east of the southerly prolongation of the eastern sidewalk widening line of **Hudson Boulevard East;**
 - west of the southerly prolongation of the (2)western sidewalk widening line of Hudson Boulevard West and within 220 feet of West $33^{\rm rd}$ Street; and
 - (3)for #buildings# containing only use Use Group 3 or 4, the footprint of such #buildings# at the level of the outdoor plaza required pursuant to paragraph (b) of Section 93-71 shall be west of the southerly prolongation of the eastern sidewalk widening line of Hudson Boulevard East and within 250 feet
 - **(3)** west of the southerly prolongation of the eastern sidewalk widening line of Hudson Boulevard East and within 220 feet of West 30th Street, provided that either:
 - #development# in such area <u>(i)</u> contains only #uses# in Use Groups 3 and 4; or
 - <u>(ii)</u> where #development# in such area includes #residential use#:
 - such #residential <u>(a)</u> use# is permitted only in a #building# located west of the southerly prolongation of the western sidewalk <u>widening line of</u> **Hudson Boulevard** West, and such #building# may also include #uses# in <u>Use Groups 3, 4, 6A</u> and 6C; and
 - <u>(b)</u> a #building# containing only #uses# in Use Groups 3 or 4 may be located not closer than 50 feet east of such prolongation.

93-71 Public Access Areas in the Eastern Rail Yards Subarea

Any #development# in the Eastern Rail Yards Subarea A1 shall provide public access areas in accordance with the following requirements:

Outdoor plaza (b) * * *

The retail and glazing requirements of Section 93-14 (Retail Continuity Along Designated Streets) shall apply to at least 70 percent of the length of all building walls facing each side of the outdoor plaza, except that such retail requirements shall not apply to any #building# containing only #uses# in <u>Use Group 3 or 4 located west of the southerly</u> prolongation of the eastern sidewalk widening line of Hudson Boulevard East and within 220 feet of West 30th Street.

(f) Connection to High Line

A publicly accessible connection between the High Line and the outdoor plaza shall be provided that has a minimum width, measured parallel to the High Line, of 80 feet. If covered, the average clear height of such connection shall be 60 feet. The retail and glazing requirements of Section 93-14 shall apply to at least 50 percent of the length of all building walls facing each side of such connection, except that such retail requirements shall not apply to any #building# containing only #uses# in Use Group 3 or 4 located west of the southerly prolongation of the eastern sidewalk widening line of Hudson Boulevard East and within 220 feet of West 30th Street.

93-80

OFF-STREET PARKING REGULATIONS

Required and Permitted Parking

All #developments# or #enlargements# on #zoning lots# greater than 15,000 square feet shall provide #accessory# parking spaces in accordance with the provisions of this Section. For #zoning lots# of 15,000 square feet or less, #accessory# parking spaces are permitted up to the maximum number allowed for required spaces as set forth in

- Except in the Eastern Rail Yards Subarea A1, for (a) #residences#, #accessory# off-street parking spaces shall be provided for at least 33 percent of the total number of dwelling units, except that where such #dwelling units# are government-assisted, pursuant to paragraph (e) of Section 25-25. #accessory# off-street parking spaces shall be provided for at least 25 percent of the total number of such #dwelling units#. In all areas, the total number of off-street parking spaces #accessory# to #residences# shall not exceed 40 percent of the total number of #dwelling units#. However, if the total number of #accessory# off-street parking spaces required for such use on the #zoning lot# is less than 15, no such spaces shall be required.
- (b) Except in the Eastern Rail Yards Subarea A1, for #commercial# and #community facility uses#, a minimum of 0.30 #accessory# off-street parking spaces shall be provided for each 1,000 square feet of #floor area# and not more than 0.325 off-street parking spaces shall be provided for every 1,000 square feet of #floor area#. If the total number of #accessory# off-street parking spaces required for such #uses# on the #zoning lot# is less than 40, no such spaces shall be required. No parking shall be required for houses of worship or #schools#.
- Except in the Eastern Rail Yards Subarea A1, the (c) required and permitted amounts of #accessory# offstreet parking spaces shall be determined separately for #residential#, #commercial# and #community facility uses#.
- In the Eastern Rail Yard Subarea A1, no <u>(d)</u> #accessory# off-street parking shall be required, and any #accessory# parking shall comply with the following provisions:
 - For #residences#, #accessory# off-**(1)** street parking spaces may be provided for not more than 40 percent of the total number of #dwelling units#.
 - For #commercial# and #community **(2)** facility use#, not more than 0.325 #accessory# off-street parking spaces may be provided for every 1,000 square feet of #floor area#, provided that in no event shall the number of off-street parking spaces #accessory# to #commercial# or #community facility use# exceed 350 spaces.
 - In no event shall the total number of **(3)** #accessory #off-street parking spaces for all #uses# exceed 1,000.
- (d)(e) The provisions of Sections 36-52 (Size and Location of Spaces) and 36-53 (Location of Access to the Street) shall apply to all permitted or required #accessory# off-street parking spaces.

93-82

Use and Location of Parking Facilities

Except as otherwise indicated, the provisions of this Section shall apply to all off-street Parking spaces within the #Special Hudson Yards District#.

All #accessory# off-street parking spaces may be made available for public use. However, any such space shall be made available to the occupant of a #residence# to which it is #accessory# within 30 days after written request therefore is made to the landlord. Furthermore, if #accessory# and public parking spaces are provided on the same #zoning lot#, all such spaces shall be located within the same parking facility. However, such regulations are modified in the following areas:

- in C1-7A Districts and in C2-5 Districts mapped within R8A Districts, all #accessory# off-street parking spaces shall be used exclusively by the occupants of the #residential development#, #enlargement# or conversion. Where a parking facility is located partially within a C2-5 District mapped within an R8A District and partially within another district, all such #accessory# off-street parking spaces may be made available for public use provided more than half of the floor space of the parking facility is located outside the C2-5 District mapped within an R8A District.
- in the Eastern Rail Yard Subarea 1, #use# of any #accessory# parking spaces shall be exclusively for #uses# located in the Subarea.

SIDEWALK BAR & RESTAURANT 20095066 TCM MANHATTAN CB - 3

* * *

Application pursuant to Section 20-226 of the Administrative Code of the City of New York, concerning the petition of EAE Corp., d/b/a Sidewalk Bar & Restaurant, to continue to maintain and operate an unenclosed sidewalk café at 94 Avenue A.

LA GOULUE RESTAURANT MANHATTAN CB - 8 20095084 TCM

Application pursuant to Section 20-226 of the Administrative Code of the City of New York, concerning the petition of La Goulue Restaurant, Inc., to continue to maintain and operate an unenclosed sidewalk café at 746 Madison Avenue.

SILVER MOON BAKERY

MANHATTAN CB - 7 20095069 TCM

Application pursuant to Section 20-226 of the Administrative Code of the City of New York, concerning the petition of Silver Moon Bakery, Inc., to continue to maintain and operate an unenclosed sidewalk café at 2740 Broadway.

The Subcommittee on Landmarks, Public Siting and Maritime Uses will hold a public hearing on the following matters in the 16th Floor Hearing Room, 250 Broadway, New York City, New York 10007, commencing at 11:00 A.M. on Tuesday, March 31, 2009:

275 MADISON AVENUE BUILDING MANHATTAN CB - 6 20095299 HKM (N 090290 HKM)

Designation (List No. 409/LP-2286) by the Landmarks Preservation Commission pursuant to Section 3020 of the New York City Charter of the landmark designation of 275 Madison Avenue Building, located at 275 Madison Avenue a.k.a. 273-277 Madison Avenue, 22-26 East 40th Street (Block 869, Lot 54), as an historic landmark.

NYPL - GEORGE BRUCE BRANCH MANHATTAN CB - 9 20095303 HKM (N 090288 HKM)

Designation (List No. 409/LP-2304) by the Landmarks Preservation Commission pursuant to Section 3020 of the New York City Charter of the landmark designation of the New York Public Library George Bruce Branch located at 518 West 125th Street, aka 518-520 Dr. Martin Luther King Jr. Boulevard (Block 1980, Lot 22), as an historic landmark.

NYPL - 125TH STREET BRANCH MANHATTAN CB - 11 20095304 HKM (N 090289 HKM)

Designation (List No. 409/LP-2305) by the Landmarks Preservation Commission pursuant to Section 3020 of the New York City Charter of the landmark designation of the New York Public Library 125th Street Branch, located at 224 East 125th Street (Block 1789, Lot 37), as an historic landmark.

ELSWORTH HOUSE

STATEN ISLAND CB - 3 20095305 HKR (N 090291 HKR)

Designation (List No. 409/LP-2249) by the Landmarks Preservation Commission pursuant to Section 3020 of the New York City Charter of the landmark designation of the John H. and Elizabeth J. Elsworth House, located at 90 Bayview Avenue (Block 6751, Lot 310), as an historic landmark.

HUBBARD HOUSE

BROOKLYN CB - 11 20095306 HKK (N 090292 HKK)

Designation (List No. 409/LP-2292) by the Landmarks Preservation Commission pursuant to Section 3020 of the New York City Charter of the landmark designation of the Hubbard House, located at 2138 McDonald Avenue (Block 7087, Lot 30), as an historic landmark.

1,100-SEAT HIGH SCHOOL

QUEENS CB - 5 20095400 SCQ

Application pursuant to Section 1732 of the New York School Construction Authority Act, concerning the proposed site selection for a new, approximately 1,100-Seat High School Facility in to be located at the northwest corner of 57th Avenue and 74th Street (Block 2803, Lot 1), in the Maspeth section of Queens, Community School District No. 24.

The Subcommittee on Planning, Dispositions and Concessions will hold a public hearing on the following matters in the 16th Floor Hearing Room, 250 Broadway, New York City, New York 10007, commencing at 1:00 P.M. on Tuesday, March 31, 2009:

THE GARVEY

C 090141 HAK **BROOKLYN CB-3** Application submitted by the Department of Housing

Preservation and Development (HPD):

- 1) pursuant to Article 16 of the General Municipal Law of New York State for:
 - the designation of property located at

1598, 1600, and 1602 Fulton Street (Block 1699, Lots 26-28), Site 17D of the Fulton Park Urban Renewal Area, as an Urban Development Action Area; and

- an Urban Development Action Area Project for such area; and
- pursuant to Section 197-c of the New York City Charter for the disposition of such property to a developer selected by HPD;

to facilitate development of a mixed-use building, tentatively known as the Garvey, with approximately 78 units and commercial space, to be developed under the Department of Housing Preservation and Development's Cornerstone Program.

THE BRADFORD

BROOKLYN CB-3

C 090142 HAK

Application submitted by the Department of Housing Preservation and Development (HPD):

- pursuant to Article 16 of the General Municipal Law of New York State for:
 - the designation of property located at 1560 Fulton Street (Block 1699, Lot 7), Site 17A of the Fulton Park Urban Renewal Area; 1562, 1564, and 1566 Fulton Street (Block 1699, Lots 8-10); 1568, 1570, 1572, 1574, and 1576 Fulton Street (Block 1699, Lots 11-15), Site 17B of the Fulton Park Urban Renewal Area; and 43 Albany Street (Block 1699, Lot 6), as an Urban Development Action Area;
 - d. an Urban Development Action Area Project for such area; and
- pursuant to Section 197-c of the New York City Charter for the disposition of property located at 1560 Fulton Street (Block 1699, Lot 7), Site 17A of the Fulton Park Urban Renewal Area; and 1568, 1570, 1572, 1574 and 1576 Fulton Street (Block 1699, Lots 11-15); Site 17B of the Fulton Park Urban Renewal Area; to a developer selected by

to facilitate development of a mixed-use building, tentatively known as the Bradford, with approximately 96 units and commercial space.

LOWER EAST SIDE GIRLS' CLUB MANHATTAN CB - 3 N 090252 HAM

Application submitted by the Department of Housing Preservation and Development (HPD):

- pursuant to Article 16 of the General Municipal Law of New York State for:
 - the designation of property located at 400-402 East 8th Street; 103, 101, and 97-99 Avenue D; 281 and 279 East 7th Street (Block 377, Lots 35, 41-43, and 47-48) as an Urban Development Action Area; and
 - b. an Urban Development Action Area Project for such area;

to facilitate the development of a 12-story mixed-use building, tentatively known as Lower East Side Girls Club, with approximately 78 residential units, retail and community facility space.

m25-31

HEARING BY THE COMMITTEE ON RULES, PRIVILEGES AND ELECTIONS

THE COMMITTEE ON RULES, PRIVILEGES AND ELECTIONS WILL HOLD A HEARING ON THURSDAY, APRIL 2, 2009, AT 10:30 A.M. IN THE COUNCIL CHAMBERS, CITY HALL, NEW YORK, NEW YORK 10007 ON THE FOLLOWING MATTER:

APPOINTMENT

• Preconsidered M, Malini Cadambi Daniel, candidate for itv Equal opointment by the Council to the New York (Employment Practices Commission pursuant to § 830 of the New York City Charter. If Ms. Cadambi Daniel is appointed, she will be eligible to serve for the remainder of a four-year term expiring on June 30, 2012.

AND SUCH OTHER BUSINESS AS MAY BE NECESSARY

A Calendar of speakers will be established in advance. Persons interested in being heard should write to the Honorable Christine C. Quinn, Speaker of the City Council, City Hall, New York, New York 10007, setting forth their name, representation and viewpoints.

> Michael M. McSweeney City Clerk, Clerk of the Council

> > m26-a2

CITY UNIVERSITY

■ PUBLIC HEARINGS

BOARD OF TRUSTEES

Annual Queens Borough Hearing on Monday, April 20, 2009, 5:00 P.M., Queens Borough Hall, 120-55 Queens Boulevard, Kew Gardens, New York 11424.

CITY PLANNING COMMISSION

PUBLIC HEARINGS

CD 9

NOTICE IS HEREBY GIVEN THAT RESOLUTIONS Have been adopted by the City Planning Commission scheduling public hearings on the following matters tobe held at Spector Hall, 22 Reade Street New York, New York, on Wednesday, April 1, 2009, commencing at 10:00 A.M.

BOROUGH OF THE BRONX No. 1 NORTH ZEREGA INDUSTRIAL SITE

C 090249 PPX

 ${\bf IN\ THE\ MATTER\ OF}$ an application submitted by the Department of Citywide Administrative Services (DCAS), pursuant to Section 197-c of New York City Charter, for the disposition of one (1) city-owned property located at Block 3838, p/o Lot 60, pursuant to zoning.

BOROUGH OF BROOKLYN No. 2 COLUMBIA STREET REZONING

C 070504 ZMK **CD** 6

IN THE MATTER OF an application submitted by Columbia Commercial Enterprises LLC pursuant to Sections 197-c and 201 of the New York City Charter for an amendment of the Zoning Map, Section No. 16a, by establishing within an existing R6 District a C2-3 District bounded by a line 100 feet northeasterly of Union Street, a line 100 feet northwesterly of Columbia Street, Union Street, and a line 150 feet northwesterly of Columbia Street, as shown on a diagram (for illustrative purposes only) dated December 15, 2008.

BOROUGH OF QUEENS Nos. 3 & 4 SPECIAL COLLEGE POINT DISTRICT No. 3

N 090318 ZRQ

IN THE MATTER OF an application submitted by the Economic Development Corporation pursuant to Section 201 of the New York City Charter for amendments of the Zoning Resolution of the City of New York, concerning the addition of Article XII, Chapter 6 (Special College Point District) and modifications of related sections,

Matter <u>underlined</u> is new, to be added; Matter within # # is defined in Section 12-10; Matter in strikeout is old, to be deleted: * * indicates where unchanged text appears in the Zoning Resolution

11-12

Establishment of Districts

In order to carry out the purposes and provisions of this Resolution, the following districts are hereby established:

Establishment of the Special Clinton District

In order to carry out the special purposes of this Resolution as set forth in Article IX, Chapter 6, the #Special Clinton District# is hereby established.

Establishment of the Special College Point District

 $\underline{\text{In order to carry out the special purposes of this } \ Resolution}$ as set forth in Article XII, Chapter 6, the #Special College Point District# is hereby established.

12-10

DEFINITIONS

Special Clinton District

The "Special Clinton District" is a Special Purpose District designated by the letters "CL" in which special regulations set forth in Article IX, Chapter 6, apply. The #Special Clinton District# appears on the #zoning maps# superimposed on other districts and its regulations supplement or supersede $\,$ those of the districts on which it is superimposed.

Special College Point District

The "Special College Point District" is a Special Purpose District designated by the letters "CP" in which special regulations set forth in Article XII, Chapter 6, apply. The #Special College Point District# appears on the #zoning maps# superimposed on other districts and its regulations supplement or supersede those of the districts on which it is superimposed.

All text is new; it is not underlined

Article XII - Special Purpose Districts

Chapter 6 **Special College Point District** 126-00 GENERAL PURPOSES

The "Special College Point District" established in this Resolution is designed to promote and protect the public health, safety and general welfare. These general goals include, among others, the following specific purposes, to:

- encourage and retain high performance manufacturing establishments in New York City;
- (b) maintain the high quality business campus environment with landscaped yards within the area known as the College Point Corporate Park; and

promote the most desirable use of land and thus conserve and enhance the value of land and buildings, and thereby protect the City's tax revenues.

126-01

General Provisions

The provisions of this Chapter shall apply to all #developments#, #enlargements#, alterations and changes of #use# within the #Special College Point District#. The regulations of all other Chapters of this Resolution are applicable, except as superseded, supplemented or modified by the provisions of this Chapter. In the event of a conflict between the provisions of this Chapter and other regulations of this Resolution, the provisions of this Chapter shall control.

126-02

District Plan and Map

The District Map is located within Appendix A of this Chapter and is hereby incorporated and made part of this Resolution. It is incorporated for the purpose of specifying locations where special regulations and requirements set forth in this Chapter apply.

Applicability of Article I, Chapter 1

Within the #Special College Point District#, Section 11-15 (Environmental Requirements) shall apply, except that prior to issuing a building permit for any #development#, or for an #enlargement#, #extension# or a change of #use#, on a lot that has an (E) designation for hazardous material contamination, noise or air quality, the Department of Buildings shall be furnished with a report from the Department of Environmental Protection (DEP) of the City of New York, stating:

- in the case of an (E) designation for hazardous (a) material contamination, that environmental requirements related to the (E) designation have been met for that lot; or
- in the case of an $\left(E\right)$ designation for noise or air (b) quality, that the plans and drawings for such #development# or #enlargement# will result in compliance with the environmental requirements related to the (E) designation.

126-10

SPECIAL USE REGULATIONS

The #use# regulations of the underlying district are modified as set forth in this Section, inclusive.

126-11

Recreational Uses

The regulations of Section 42-10 (USES PERMITTED AS-OF-RIGHT), shall be modified to allow the following uses asof-right within the #Special College Point District#:

From Use Group 4A:

Non-commercial recreation centers

From Use Group 4B:

Golf courses

Outdoor tennis courts or ice skating rinks, provided that all lighting shall be directed away from nearby #residential zoning

#Public parks#, playgrounds or private parks

From Use Group 4C: #Accessory uses#

126-12

Performance Standards

Section 42-20 (PERFORMANCE STANDARDS) shall be modified so that the performance standards of an M1 District apply throughout the #Special College Point District#.

126-13

Enclosure Regulations

The following provisions supersede Sections 42-41 (Enclosure of Commercial or Manufacturing Activities) and 42-42 (Enclosure or Screening of Storage).

All #commercial# or #manufacturing uses# established by a #development#, #enlargement#, #extension#, or change of #use#, including storage of materials or products, shall be subject to the provisions of this Section, inclusive. With respect to the #enlargement# or #extension# of an existing #use# or storage of materials or products, such provisions shall apply to the #enlarged# or #extended# portion of such #use# or storage.

However, these provisions shall not apply to open parking and loading areas as specifically provided in Sections 44-11 (General Provisions) and 44-51 (Permitted Accessory Off-Street Loading Berths).

126-131

Special enclosure regulations for specific uses

The following #uses#, including all storage of materials or products, shall be located within a #completely enclosed building#:

From Use Group 17 A:

Produce or meat markets, wholesale

From Use Group 18A:

Incineration or reduction of garbage, offal or dead animals Radioactive waste disposal services involving the handling or storage of

radioactive waste Sewage disposal plants Stock yards or slaughtering of animals or poultry

Dumps, marine transfer stations for garbage or slag piles

Electric power or steam generating plants

From Use Group 18B:

Explosives storage, when not prohibited by other ordinances

Junk or salvage establishments, including auto wrecking or similar establishments Scrap metal, junk, paper or rags storage, sorting, or baling

All #commercial# or #manufacturing uses# specified in this Section 126-131 shall be permitted, provided the Chairperson of the City Planning Commission certifies that such #uses# comply with the provisions of this Chapter. A site plan indicating the distribution of #bulk#, #uses#, planting areas and planting types shall be submitted to the Commission. Such submission shall be referred to the applicable Community Board for review and comment for a period of no less than 30 days prior to such certification.

126-132

Enclosure regulations in the M1-1 district

All #uses#, except storage of materials or products, shall be located within #completely enclosed buildings#; however, #commercial uses# may be located within #buildings# which are #completely enclosed# except for store fronts or store windows which may be opened to serve customers outside the #building#. Recreational uses permitted pursuant to Section 126-11 (Recreational Uses) shall be permitted as open or enclosed #uses#.

126-133

Enclosure regulations in the M2-1 district near residence districts

All #uses#, except storage of materials or products, within 300 feet of a #Residence District# boundary shall be located within #completely enclosed buildings#; however, #commercial uses# may be located within #buildings# which are #completely enclosed# except for store fronts or store windows which may be opened to serve customers outside the #building#. Recreational uses permitted pursuant to Section 126-11 (Recreational Uses) shall be permitted as open or enclosed #uses#.

126-134

Enclosure of storage in the M1-1 district near residence districts

All storage of materials or products within 200 feet of a #Residence District# boundary shall be located within #completely enclosed buildings#.

Screening of storage in the M2-1 district near residence districts

Within 200 feet of a #Residence District# boundary, open storage of materials or products shall be permitted only if effectively screened by a solid wall or fence (including solid entrance and exit gates) at least eight feet in height.

In addition, such solid wall or fence:

- (a) shall not be located within a #front yard#;
- (b) shall be maintained in good condition at all times;
- shall have no #signs# hung or attached thereto (c) other than those permitted in Section 42-52(Permitted Signs).

126-136

Screening of storage

At a distance greater than 200 feet from a #Residence District# boundary, the open storage of materials or products, where permitted, shall be screened from all adjoining #zoning lots#, including #zoning lots# situated across a #street#, by either:

- a strip at least four feet wide, densely planted with (a) shrubs or trees which are at least four feet high at the time of planting and which are of a type which may be expected to form a year-round dense screen at least six feet high within three years; or
- (b) a wall or barrier or uniformly painted fence of fireresistant material, at least six feet but not more than eight feet above finished grade. Such wall, barrier, or fence may be opaque or perforated, provided that not more than 50 percent of the face is open.

In addition, such screening provided pursuant to paragraphs

- shall not be located within a #front yard#;
- (2)shall be maintained in good condition at all times:
- (3)may be interrupted by normal entrances or exits; and
- shall have no #signs# hung or attached thereto (4)other than those permitted in Section 42-52 (Permitted Signs).

126-14

Sign Regulations

Within the #Special College Point District#, no #advertising signs# shall be permitted. #Signs# may be #illuminated# but not #flashing#. The provisions of Section 32-67 (Special Provisions Applying Along District Boundaries) shall not apply for #zoning lots# with frontage on the Whitestone

No #sign# displayed from the wall of a #building or other structure# shall extend above the parapet wall or roof of such #building or other structure#, and no #signs# shall be permitted on the roof of any #building#.

Special sign regulations in the M2-1 district

In the M2-1 District, only non-#illuminated signs# and #signs with indirect illumination# are permitted. The surface area of all #signs# on a #zoning lot# shall be limited to:

- one #sign# displayed from the wall of a #building#(a) limited to 1.5 square feet of #surface area# for each linear foot of #street wall# or 150 square feet, whichever is less, and further provided that such #signs# shall not exceed a height of 8 feet, and shall not extend to a height greater than 20 feet above #curb level#; and
- (b) one #sign# not affixed to a #building# limited to one square foot of #surface area# for each 200 square feet of #street wall# or 30 square feet, whichever is less, and further provided that such #signs# shall not exceed a height of five feet above #curb level#.

126-20

SPECIAL BULK REGULATIONS

The #bulk# regulations of the underlying district are modified as set forth in this Section, inclusive.

126-21

Street Tree Planting

Within the #Special College Point District#, all #developments#, or #enlargements# of 20 percent or more in #floor area#, shall provide #street# trees in accordance with Section 26-41 (Street Tree Planting). In addition, any #building# where 20 percent or more of the #floor area# is converted from a #manufacturing use# to a #commercial# or #community facility use# shall provide #street# trees in accordance with Section 26-41. The #street# frontage used to calculate the number of required trees may exclude the # street # frontage occupied by curb cuts serving # uses # listedin Use Groups 16B, 16C, 16D, 17 and 18.

126-22

Floor Area Ratio

Within the #Special College Point District#, the #floor area ratio# permitted for #commercial#, #community facility# or #manufacturing uses#, separately or in combination, shall be

However, within the M2-1 District south of 30th Avenue and its prolongation:

- (a) for portions of #zoning lots# within 600 feet of College Point Boulevard, where such #zoning lot# has frontage on College Point Boulevard, or
- for #zoning lots# with frontage on the Whitestone (b) Expressway,

the maximum #floor area ratio# for #commercial#, #community facility# or #manufacturing uses#, separately or in combination, shall be as permitted in the underlying district.

126-23

Modification of Yard Regulations

Minimum required front yards

 $\# Front \ yards \# \ shall \ be \ provided \ with \ a \ depth \ of \ 15 \ feet,$

- #zoning lots# with frontage along the Whitestone Expressway, where #front yards# shall be provided with a depth of 20 feet; and
- (b) #corner lots#, where one front yard may have a depth of 10 feet.

Minimum required side yards

#Side yards# shall be provided with a width of 10 feet.

Special provisions along district boundaries

The following regulations shall supplement the provisions of Section 43-30 (Special Provisions Applying along District Boundaries). '

- Sections 43-301 (Required yards along district boundary coincident with side lot line of zoning lot in an R1, R2, R3, R4 or R5 District) and 43-303 (Required yards along district boundary coincident with side lot line of zoning lot in a Manufacturing District) shall be modified so that an open area not higher than #curb level# and at least 20 feet wide shall be provided within the #Manufacturing District# on any #zoning lot# which is within 25 feet of a #residence district#.
- (b) Within the areas depicted on the Special College Point District Map as 60-foot buffer areas, an open area not higher than #curb level# and at least 60 feet wide, or where such open area is adjacent to a #street#, a #front yard# not higher than #curb level# at least 60 feet in depth, shall be provided within the #Manufacturing District#. Such open area shall not be used for #accessory# off-street parking, #accessory# off-street loading, or for storage or processing of any kind.
- (c) All open areas required pursuant to this Section and Section 43-30 shall be planted, except at entrances to and exits from the #building# and except for access driveways to #accessory# parking and loading areas. In addition, except within #front

yards#, there shall be a planting strip at least four feet wide, along the portion of the #lot line# adjoining the #Residence District#, complying with the provisions applicable to Section 126-136 $(Screening\ of\ storage),\ provided\ that\ paragraph\ (b)$ of Section 126-136 shall not be a permitted form of screening.

126-234

Planting requirement in front yards

 $\#Front\ yards\#$ shall be planted, except at entrances to and exits from the #building# and except for access driveways to #accessory# parking and loading areas. #Front yards# shall not be used for #accessory# off-street parking, #accessory# off-street loading, or for storage or processing of any kind.

126-235

Storage of materials within yards

Within #side# and #rear yards#, the maximum height of the open storage of materials, where permitted, shall be 12 feet.

Height and Setback Regulations

Within the #Special College Point District#, the height and setback regulations of an M1-1 district shall apply.

However, within the M2-1 district south of 30th Avenue and its prolongation:

- (a) for portions of #zoning lots# within 600 feet of College Point Boulevard, where such #zoning lot# has frontage on College Point Boulevard, or
- for #zoning lots# with frontage on the Whitestone (b) Expressway,

the height and setback regulations shall be as permitted in the underlying district.

SPECIAL OFF-STREET PARKING AND LOADING REGULATIONS

The off-street parking and loading regulations of the underlying district are modified as set forth in this Section, inclusive.

126-31

Parking Regulations

- (a) #Accessory# off-street parking shall not be permitted within a required #front yard#.
- The provisions of Section 44-21 (General (b) Provisions) pertaining to #accessory# off-street parking spaces for #commercial uses# shall be modified as follows:

Hotels, for the #floor area# used for sleeping accommodations shall be required to provide one parking space per two guest rooms or suites, and for the #floor area# used for meeting halls, auditoriums, eating or drinking places, wedding chapels or banquet halls, or radio or television studios shall be required to provide one parking space per four persons rated capacity

Places of Assembly, for #uses# in parking requirement category D in Use Group 6, 8, 9, 10 or 12, or when permitted by special permit, shall be required to provide one parking space per four persons rated capacity

- For #commercial uses# within the Commercial (c) Areas identified on the Special College Point District Map, the parking requirements of a C4-1 district shall apply.
- Section 37-90 (Parking Lots) shall apply to all (d) #developments# and #enlargements#, as defined in that Section, that provide an open parking area #accessory# to #manufacturing uses# in Use Group 17. Perimeter landscaping required pursuant to Section 37-921 may overlap with required #yards# provided pursuant to Section 126-23 (Modification of Yard Regulations).
- The provisions of Section 44-23 (Waiver of Requirements for Spaces Below Minimum Number) shall only apply to #zoning lots# existing both on (date of adoption) and on the date of application for a building permit.

126-32

Loading Regulations

- Off-street loading berths shall not be permitted between a #street wall# and a #street line#.
- (b) All open off-street loading berths shall be screened from all adjoining #zoning lots# pursuant to the standards of Section 44-585 (Screening).

126-33

Curb Cut Restrictions on 15th Avenue

Within the #Special College Point District#, curb cuts shall be prohibited on 15th Avenue.

However, where permitted or required #accessory# off-street parking and loading requirements apply in a location where such curb cuts are prohibited, a curb cut may be allowed, provided that the City Planning Commission certifies to the Commissioner of Buildings that such #zoning lot# has access to the #street# only through such prohibited location and that such curb cut shall be no greater than 20 feet in width.

An application to the City Planning Commission for certification respecting such curb cut shall be accompanied by a site plan drawn to a scale of at least one sixteenth inch to a foot, showing the size and location of the proposed curb cut.

SPECIAL APPROVALS

126-41

Modification of Planting Requirements

The requirements of Section 126-234 (Planting requirement) and paragraph (c) of Section 126-233 (Special provisions along district boundaries) may be waived in whole or in part if the Commissioner of Buildings certifies that such requirements are unfeasible due to unique geological conditions such as excessive subsurface rock conditions, underground municipal infrastructure, or a City, State or Federal mandated brownfield remediation that requires the site to be capped.

Such waiver shall be based on a report prepared by a licensed engineer that such conditions exist.

126-42

Authorization for Reduction of Required Parking

Within the Commercial Areas identified on the Special College Point District Map, the Commission may authorize a reduction of the parking requirement of Section 44-21 (General Provisions) and paragraphs (b) and (c) of Section 126-31 (Parking Regulations) by an amount not to exceed 50 percent, provided that the Commission finds that the proposed parking is sufficient for the #use# proposed.

Special Permit to Modify Use or Bulk Regulations

For any #development#, #enlargement#, alteration or change of #use# on a #zoning lot# within the #Special College Point District#, the City Planning Commission may permit modification of the #use# or #bulk# regulations, except #floor area ratio# provisions, provided the Commission shall find that such:

- modification will aid in achieving the general purposes and intent of the Special District;
- (b) #use# modification is necessary for, and the only practicable way to achieve, the programmatic requirements of the #development#;
- #bulk# modifications will enhance the distribution (c) of #bulk# on the #zoning lot#;
- #bulk# modifications will permit adequate access of (d) light and air to surrounding #streets# and properties; and
- (e) #development# or #enlargement# will relate harmoniously to the character of the surrounding

The Commission may prescribe appropriate conditions and safeguards to minimize adverse effects on the character of the surrounding area.

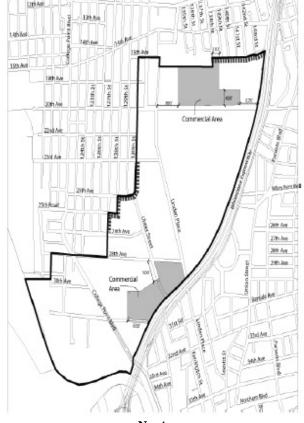
Appendix A Special College Point District Map

Appendix: Special College Point District

Special College Foint District

IIIIII 60 wda buffer

CD 7



No. 4

C 090319 ZMQ

 ${\bf IN} {\bf \ THE \ MATTER \ OF}$ an application submitted by the Economic Development Corporation pursuant to Sections 197-c and 201 of the New York City Charter for an amendment of the Zoning Map, Section Nos. 7b & 10a:

changing from an M3-1 District to an M1-1 District property bounded by a line perpendicular to the southwesterly street line of Ulmer Street distant 500 feet southeasterly (as measured along the street line) from the point of intersection of the southerly street line of 28th Avenue and the southwesterly street line of Ulmer Street, the

centerline of former 131st Street, 31st Avenue, and a line perpendicular to the northerly street line of $% \left\{ 1\right\} =\left\{ 1\right$ 31st Avenue distant 650 feet westerly (as measured along the street line) from the point of intersection of the northwesterly street line of Whitestone Expressway and the northerly street line of 31^{st}

- changing from an M1-1 District to an M2-1 District 2. property bounded by:
 - $20\mathrm{th}$ Avenue, a line $700~\mathrm{feet}$ a. northwesterly of Whitestone Expressway, a line 600 feet northeasterly of Linden Place, a line 400 feet northwesterly of Whitestone Expressway, 28th Avenue and its easterly centerline prolongation, 127th Street and its southerly centerline prolongation, the centerline of former 25th Road, the centerline of former 128th Street, 25th Avenue, and 130th Street;
 - 28th Avenue, a line 160 feet northeasterly b. of College Point Boulevard, 30th Avenue and its easterly and westerly centerline prolongations, the centerline of former 119th Street, a line 100 feet southerly of 29th Avenue, and 120th Street; and
 - $31 \mathrm{st}$ Avenue, the northwesterly service c. road of the Whitestone Expressway, and the centerline of former 131st Street;
- 3. changing from an M3-1 District to an M2-1 District property bounded by 28th Avenue, Ulmer Street, a line perpendicular to the southwesterly street line of Ulmer Street distant 500 feet southeasterly (as measured along the street line) from the point of intersection of the southerly street line of 28th Avenue and the southwesterly street line of Ulmer Street, a line perpendicular to the northerly street line of 31st Avenue distant 650 feet westerly (as measured along the street line) from the point of intersection of the northwesterly street line of Whitestone Expressway and the northerly street line of 31st Avenue, 31st Avenue, the centerline of former 131st Street, the northwesterly service road of the Whitestone Expressway, College Point Boulevard, the northwesterly service road of the Whitestone Expressway, a U.S. Pierhead and Bulkhead Line, a U.S. Pierhead Line, 29th Avenue and its westerly centerline prolongation, 119th Street, the centerline of former 119th Street and its northwesterly prolongation, 30th Avenue and its westerly and easterly centerline prolongations, and a line 160 feet northeasterly of College Point Boulevard; and
- establishing a Special College Point District bounded by 15th Avenue and its easterly centerline prolongation, the easterly street line of 132nd Street, the southerly boundary line of Frank Golden Memorial Park, the westerly street line of former 138th Street, the westerly street line of 138th Street, 15th Avenue and its westerly centerline prolongation, the northwesterly service road of Whitestone Expressway, College Point Boulevard, the northwesterly service road of Whitestone Expressway, a U.S. Pierhead and Bulkhead Line, a U.S. Pierhead Line, 29th Avenue and its westerly centerline prolongation, 119th Street, a line 100 feet southerly of 29th Avenue, 120th Street, 28th Avenue, 127th Street and its southerly centerline prolongation, the centerline of former 25th Road, the centerline of former 128th Street, 25th Avenue, and 130th Street;

Borough of Queens, Community District 7, as shown on a diagram (for illustrative purposes only), dated February 17, 2009.

BOROUGH OF STATEN ISLAND No. 5

CROSS ACCESS CONNECTION TEXT CHANGE N 090185 ZRR CD 1, 2, 3 IN THE MATTER OF an Application submitted by the

Department of City Planning pursuant to Section 201 of the New York City Charter, for an amendment to the Zoning Resolution of the City of New York, relating to Article III, Chapter 6, (Cross Access Connections in the Borough of Staten Island), Article IV, Chapter 4 (Cross Access Connections in the Borough of Staten Island), Article X, Chapter 7 (Planting and screening for open parking areas) concerning establishment of Cross Access Connections in the Borough of Staten Island:

Matter in <u>underline</u> is new, to be added; Matter in strikeout is to be deleted; Matter with # # is defined in Section 12-10; * indicates where unchanged text appears in the **Zoning Resolution**

Article III

Chapter 6

Accessory Off-Street Parking and Loading Regulations

36-50

ADDITIONAL REGULATIONS FOR PERMITTED OR REQUIRED ACCESSORY OFF-STREET PARKING SPACES

36-58

Parking Lot Maneuverability and Curb Cut Regulations

 $C1\ C2\ C3\ C4\ C5\ C6\ C7\ C8$

Parking Lot Maneuverability (b) All open parking areas shall comply with the maneuverability standards set forth in the following table.

В

C

D

Α

Angle of Park	Minimum length	Minimum Width	Minimum Aisle Travel Lane	Minimum Turnaround	
0*	8'-6"	20'-0"	13'-2"	NA	
0**	8'-6"	20'-0"	23'-3"	NA	
45	17'-1"	8'-6"	12'-10"	18'-0"	
50	17'-8"	8'-6"	13'-2"	17'-6"	
55	18'-1"	8'-6"	13'-7"	17'-3"	
60	18'-5"	8'-6"	14'-6"	17'-0"	
65	18'-7"	8'-6"	15'-4"	17'-3"	
70	18'-8"	8'-6"	16'-5"	17'-6"	
75	18'-7"	8'-6"	17'-10"	18'-0"	
90	18'-0"	8'-6"	22'-0"	22'-0"	

- * Figures given are for one-way traffic
- ** Figures given are for two-way traffic

Cross Access Connections in the Borough of Staten <u>Island</u>

C4-1 C8

In the Borough of Staten Island, in the districts indicated, existing or new open parking lots adjacent to one another on the same or separate #zoning lots# shall be required to provide vehicular passageways between such open parking lots. Such vehicular passageways are hereinafter referred to as "cross access connections", and shall be provided in accordance with the requirements of this Section .

Applicability and location

Cross access connections shall be required for:

- #developments# where at least 70 percent or more <u>(a)</u> of the #floor area# on the #zoning lot# is occupied by a #commercial# or #community facility use# with an open parking lot that has 18 or more #accessory# parking spaces or is greater than 6,000 square feet in area;
- <u>(b)</u> #enlargements# on a #zoning lot# with an open parking lot that has 18 or more #accessory# parking spaces or is greater than 6,000 square feet in area; or
- <u>(c)</u> #zoning lots# where the number of parking spaces $\underline{\texttt{\#accessory\# to \#commercial\# or \#community facility}}$ uses# is increased and such increase results in at least 18 parking spaces or more than 6,000 square feet of open parking lot area.

Such #developments#, #enlargements# or #zoning lots# shall provide a cross access connection at each #zoning lot line#, or other boundary between properties on the same #zoning lot#, that is contiguous for a distance of at least 60 feet with an adjoining #zoning lot# or boundary between separate parking lots on the same #zoning lot#, within a C4-1, C8 or Manufacturing District.

All cross access connections shall be shown on the site plan required pursuant to Section 36-58 (Parking Lot Maneuverability and Curb Cut Regulations), certified pursuant to Section 36-592 and constructed at the time of #development#, #enlargement# or increase in the number of parking spaces.

Certification of cross access connections

No excavation, foundation or building permit shall be issued for any #development# or #enlargement# requiring a cross access connection, and no certificate of occupancy shall be amended for any increase in the number of parking spaces requiring a cross access connection until the Chairperson of the City Planning Commission certifies to the Department of Buildings that each required cross access connection:

- is a minimum of 22 feet in width as measured along a #lot line# or boundary between separate properties when located on the same #zoning lot#, and at least 23 feet from any #street line#;
- <u>(b)</u> is an extension of a travel lane of the subject open parking lot and;
 - aligns with any previously certified cross access connection for an adjacent open parking lot, or
 - where no previously certified cross access connection exists for an adjacent open parking lot, aligns to the maximum extent practicable with a travel lane in such adjacent open parking lot.
- <u>(c)</u> has a grade not greater than 15 percent;
- (<u>d</u>) is placed in an area that is not blocked by an existing #building or other structure# that is within 50 feet of the #lot line# or other boundary of the subject property;#
- is placed in an area that will not require the <u>(e)</u> removal of significant natural features such as wetlands or trees with a caliper of six inches or more, on the same #zoning lot# or adjacent #zoning

Furthermore, an easement through all required cross access

connections for vehicular and pedestrian passage between and among adjacent parking lots, in a form acceptable to the Department of City Planning, shall be recorded in the Office of the Richmond County Clerk. An easement so recorded shall not become effective unless and until a corresponding easement has been recorded against an adjacent property, whether on the same or adjacent #zoning lot#, pursuant to this Section. Accordingly, if an easement pursuant to this Section has previously been recorded against any adjacent property, the subject easement shall be effective immediately $\underline{upon\ recordation}.\ Nothing\ herein\ shall\ be\ construed\ to\ limit$ the ability of a property owner or lessee to prohibit parking by non-customers

The Chairperson may relocate a previously-certified cross access connection where such new location is acceptable to the owners of both properties and such connection complies with all requirements of this Section.

The Chairperson, however, shall certify to the Department of Buildings that a cross access connection shall be waived along a #lot line#, or other boundary between separate parking lots when located on the same #zoning lot#, due to the presence of:

- grade changes greater than 15 percent; (1)
- (2)#buildings or other structures# located within 50 feet of the subject #zoning lot# or property, or
- (3)wetlands or trees with a caliper of six inches or more,

and no alternate location along such #lot line# or other boundary between properties exists.

No screening or landscaping along a #lot line# shall be required in the connection area, and, upon the effective date of the easement, if such cross access connection is in a location that contained required parking spaces, such connection shall be counted as three required parking spaces.

36-593

Authorizations for waivers or modifications of cross access connections

The City Planning Commission may authorize modifications or waivers of the requirements of Section 36-59, inclusive, provided the Commission finds that:

- due to the irregular shape of the #zoning lot# or the location of connections along other #lot lines# or boundaries between properties on the same #zoning lot#, it is not possible to design a complying parking lot with a complying cross access connection; or
- site planning constraints necessitate the placement of a new or enlarged #building# against a #lot line# or other boundary between properties that precludes a cross access connection along such #lot line# or boundary, and no other site plan is feasible.

The Commission may request reports from licensed engineers or landscape architects in considering such modifications or waivers.

Article IV

Chapter 4

Accessory Off-Street Parking and Loading Regulations

ADDITIONAL REGULATIONS FOR PERMITTED OR REQUIRED OFF-STREET PARKING SPACES

<u>44-49</u>

Cross Access Connections in the Borough of Staten <u>Island</u>

M1 M2 M3

In the Borough of Staten Island, in the districts indicated, existing or new open parking lots adjacent to one another on the same or separate #zoning lots# shall be required to provide vehicular passageways between such open parking lots. Such vehicular passageways are hereinafter referred to as "cross access connections", and shall be provided in accordance with the requirements of this Section.

44-491

Applicability and location

Cross access connections shall be required for:

- #developments# where at least 70 percent or more of the #floor area# on the #zoning lot# is occupied by a #commercial or community facility use# containing an open parking lot that has 18 or more #accessory# parking spaces or is greater than 6,000 square feet in area; or
- #enlargements# on a #zoning lot# with an open parking lot that has 18 or more #accessory# parking spaces or is greater than 6,000 square feet in area; or
- #zoning lots# where the number of parking spaces #accessory# to #commercial# or #community facility uses# is increased and such increase results in at least 18 parking spaces or more than 6,000 square feet of open parking lot area.

Such #developments#, #enlargements# or #zoning lots# shall provide a cross access connection at each #zoning lot line# or other boundary between properties that is coincident, for a contiguous distance of at least 60 feet, with an adjoining $\underline{\texttt{\#zoning lot#}} \text{ or other property on the same } \\ \underline{\texttt{\#zoning lot#}}$ within a C4-1, C8 or Manufacturing District.

All cross access connections shall be shown on the site plan required pursuant to Section 44-47 (Parking Lot

Maneuverability and Curb Cut Regulations), certified pursuant to Section 44-492 and constructed at the time of #development#, #enlargement# or increase in the number of parking spaces.

Certification of cross access connections

No excavation, foundation or building permit shall be issued for any #development# or #enlargement# requiring a cross access connection, and no certificate of occupancy shall be amended for any increase in the number of parking spaces requiring a cross access connection until the Chairperson of the City Planning Commission certifies to the Department of Buildings that each required cross access connection:

- is a minimum of 22 feet in width as measured along <u>(a)</u> a #lot line# or boundary between separate properties when located on the same #zoning lot#, and at least 23 feet from any #street line#;
- <u>(b)</u> is an extension of a travel lane of the subject open parking lot and;
 - aligns with any previously certified cross access connection for an adjacent open parking lot, or
 - (2)where no previously certified cross access $\underline{connection\ exists\ for\ an\ adjacent\ open}$ parking lot, aligns to the maximum extent practicable with a travel lane in such adjacent open parking lot.
- <u>(c)</u> has a grade not greater than 15 percent;
- <u>(d)</u> is placed in an area that is not blocked by an existing #building or other structure# that is within 50 feet of the #lot line# or other boundary of the subject property;
- is placed in an area that will not require the <u>(e)</u> removal of significant natural features such as wetlands or trees with a caliper of six inches or more, on the same #zoning lot# or adjacent #zoning

Furthermore, an easement through all required cross access connections for vehicular and pedestrian passage between and among adjacent parking lots, in a form acceptable to the Department of City Planning, shall be recorded in the Office of the Richmond County Clerk. An easement so recorded shall not become effective unless and until a corresponding easement has been recorded against an adjacent property, whether on the same or adjacent #zoning lot#, pursuant to this Section. Accordingly, if an easement pursuant to this Section has previously been recorded against any adjacent property, the subject easement shall be effective immediately upon recordation. Nothing herein shall be construed to limit the ability of a property owner or lessee to prohibit parking by non-customers.

The Chairperson may relocate a previously-certified cross access connection where such new location is acceptable to the owners of both properties and such connection complies with all requirements of this Section.

The Chairperson, however, shall certify to the Department of Buildings that a cross access connection shall be waived along a #lot line#, or other boundary between separate parking lots when located on the same #zoning lot#, due to the presence of:

- grade changes greater than 15 percent;
- #buildings or other structures# located within 50 feet of the subject #zoning lot# or property, or
- wetlands or trees with a caliper of six inches or

and no alternate location along such #lot line# or other boundary between properties exists.

No screening or landscaping along a #lot line# shall be required in the connection area, and, upon the effective date of the easement, if such cross access connection is in a location that contained required parking spaces, such connection shall be counted as three required parking s

44-493

Authorization for modification or waiver of cross access connections

The City Planning Commission may authorize modifications or waivers of the requirements of Section 44-49, inclusive, provided the Commission finds that:

- due to the irregular shape of the #zoning lot# or the location of connections along other #lot lines# or other boundaries between properties, it is not possible to design a parking lot with a complying cross access connection; or
- site planning constraints necessitate the placement of a new or #enlarged building# against a #lot line# or other boundary between properties that precludes a cross access connection along such #lot line# or boundary, and no other site plan is feasible.

The Commission may request reports from licensed engineers or landscape architects in considering such modifications or waivers.

ARTICLE X

Chapter 7

Special South Richmond Development District

SPECIAL USE, BULK AND PARKING REGULATIONS

107-483

Planting and screening for open parking areas

Screening requirements (b)

The parking area shall be screened from all adjoining #zoning lots# or #streets# by a perimeter landscaped area at least seven four feet in width, and all adjoining #streets# by a perimeter landscaped area at least seven feet in width. Such perimeter landscaped area may be interrupted only by vehicular entrances and exits. Sidewalks that provide a direct connection between the public sidewalk and a pedestrian circulation route within the parking area may also interrupt a perimeter landscaped area.

All screening areas shall comply with the provisions of paragraphs (a), (b) and (c) of Section 37-921 (Perimeter landscaping), except that the number of trees shall be as set forth in this Section.

In addition, such screening shall be maintained in good condition at all times and may be interrupted by normal entrances and exits.

BOROUGH OF THE BRONX Nos. 6, 7 & 8 LOWER CONCOURSE REZONING No. 6

CD 1 C 090166 MMX

IN THE MATTER OF an application, submitted by the Department of City Planning and the Department of Parks & Recreation, pursuant to Sections 197-c and 199 of the New York City Charter, for an amendment to the City Map

- the establishment of a waterfront Park in an area bounded by Major Deegan Boulevard, the Harlem River, and the extensions of East 144th Street and East 146th Street;
- and any acquisition or disposition of real property related thereto,

in accordance with Map No. 13124 dated January 29, 2009 and signed by the Borough President.

Resolution for adoption scheduling April 1, 2009 for a public hearing.

No. 7

CD 1 N 090302 ZRX

IN THE MATTER OF an application submitted by the Department of City Planning pursuant to Section 201 of the New York City Charter, for an amendment of the Zoning Resolution of the City of New York, relating to Article VI, Chapter 2 (Special Regulations Applying in the Waterfront Area); Article VIII, Chapter 7 establishing the Special Harlem River Waterfront District; and Article XII, Chapter 3 (Special Mixed Use District) specifying a Special Mixed Use District (MX-13) and amending related sections of the Zoning Resolution, Community District 1, Borough of The Bronx.

Matter in <u>underline</u> is new, to be added; Matter in strikeout is to be deleted; Matter with # # is defined in Section 12-10; * indicates where unchanged text appears in the Zoning Resolution

Article I **General Provisions**

Chapter 1

Title, Establishment of Controls and Interpretation of Regulations

Establishment of Districts

Establishment of the Special Grand Concourse Preservation District

Establishment of the Special Harlem River Waterfront District

In order to carry out the special purposes of this Resolution as set forth in Article VIII Chapter 7, the #Special Harlem River Waterfront District# is hereby established.

Chapter 2

Construction of Language and Definitions

12-10 **DEFINITIONS**

Special Harlem River Waterfront District The "Special Harlem River Waterfront District" is a Special Purpose District designated by the letter "HRW" in which special regulations set forth in Article IX Chapter 7 apply. The #Special Harlem Waterfront District# appears on the #zoning maps# superimposed on other districts and its regulations supplement and supersede those of the districts on which it is superimposed.

Article II

Residence District Regulations

Chapter 3

Bulk Regulations for Residential Buildings in Residence Districts

23-144

In designated areas where the Inclusionary Housing Program is applicable

In #Inclusionary Housing designated areas#, as listed in the following table, the maximum permitted #floor area ratios# shall be as set forth in Section 23-942 (In Inclusionary Housing designated areas). The locations of such districts are specified in Section 23-922 (Inclusionary Housing designated areas).

Zoning District

R7X

Community District 1, Bronx	R6A, R7-2, R7A, R7X,
•	<u>R8A</u>
Community District 1, Brooklyn	R6 R6A R6B R7A
Community District 2, Brooklyn	R7A
Community District 3, Brooklyn	R7D
Community District 7, Brooklyn	R8A
Community District 6, Manhattan	R10
Community District 7, Manhattan	R9A

23-90

INCLUSIONARY HOUSING

Community District 2, Queens

Community District

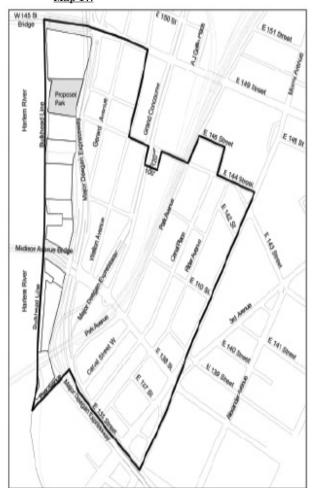
23-922

Inclusionary housing designated areas

The Inclusionary Housing Program shall apply in the following areas:

<u>(17)</u>

In Community District 1, in the Borough of the Bronx, in the R6A, R7-2, R7A, R7X and R8A Districts within the areas shown on the following <u>Map 17:</u>



Map 17. Portion of Community District 1,

Article IV **Manufacturing District Regulations**

Chapter 2 **Use Regulations**

42-10

USES PERMITTED AS-OF-RIGHT

Use Groups 3A, 6A, 6B, 6D, 6F, 7B, 7C, 7D, 7E, 8, 9B, 9C, 10A, 10B, 10C, 11, 12A, 12C, 12D, 12E, 13, 14 and 16

Use Group 3A shall be limited to Museums that are ancillary to existing Motion Picture Production Studios or Radio or Television Studios, provided they are located within 500 feet of such studios and do not exceed 75,000 square feet of #floor area#.

Use Groups 6A except that foodstores, including supermarkets, grocery stores, or delicatessen stores, shall be limited to 10,000 square feet of #floor area# per establishment, 6B, 6D, 6F, 7B, 7C, 7D, 7E, 8, 9B, 9C, 10A, 10B, 10C, 11, 12A, 12C, 12D, 12E, 13, 14 and 16 as set forth in Sections 32-15 to 32-23, inclusive, and Section 32-25. However, in Community District 1, in the Borough of the Bronx, in M1-4 Districts, foodstores, including supermarkets, grocery stores, or delicatessen stores, shall not be limited as

to #floor area# per establishment.

* * * Article VI

Special Regulations Applicable to Certain Areas

Chapter 2

Special Regulations Applying in the Waterfront Area

62-80

WATERFRONT ACCESS PLANS

62-82

Borough of The Bronx

The following Waterfront Access Plans are hereby $\underline{established\ within\ the\ Borough\ of\ the\ Bronx.\ All\ applicable}$ provisions of Article VI, Chapter 2, remain in effect within the areas delineated by such plans, except as expressly set forth otherwise in the plans:

<u>BX-1</u>: Harlem River, in the #Special Harlem River Waterfront District#, as set forth in Section 87-60 (Harlem River Waterfront Access Plan).

Note: All text in Article VIII, Chapter 7 is new; it is not underlined.

Article VIII

87-00

Special Purpose Districts

Chapter 7

GENERAL PURPOSES

Special Harlem River Waterfront District

The "Special Harlem River Waterfront District" established in this Resolution is designed to promote and protect public health, safety and general welfare. These general goals include, among others, the following specific purposes:

- maintain and reestablish physical and visual public access to and along the waterfront;
- (b) create a lively and attractive built environment that will provide amenities and services for the use and enjoyment of area residents, workers and
- promote the pedestrian orientation of ground floor (c) uses in appropriate locations, and thus safeguard a traditional quality of higher density areas of the
- (d) encourage well-designed new development that complements the built character of the neighborhood:
- take advantage of the Harlem River waterfront and (e) provide an open space network comprised of parks, public open space and public access areas;
- provide flexibility of architectural design within (f) limits established to assure adequate access of light and air to streets and public access areas, and thus to encourage more attractive and economic building forms: and
- promote the most desirable use of land and building (g) development in accordance with the District Plan for the Harlem River Waterfront.

87-01

General Provisions

In harmony with the general purpose and intent of this Resolution and the general purposes of the $\#Special\ Harlem$ River Waterfront District#, the regulations of the #Special Harlem River Waterfront District # shall apply to all #developments#, #enlargements#, alterations and changes of #use# within the #Special Harlem River Waterfront District#, except as otherwise provided in this Chapter. The regulations of all other Chapters of this Resolution are applicable, except as superseded, supplemented or modified by the provisions of this Chapter. In the event of a conflict between the provisions of this Chapter and other regulations of this Resolution, the provisions of this Chapter shall control.

87-02

District Plan and Maps

The regulations of this Chapter are designed to implement the #Special Harlem River Waterfront District# Plan as set forth in the Appendix to this Chapter. The plan area has been divided into parcels consisting of tax blocks and lots as established on (effective date of amendment), as follows:

Parcel 1:	Block 2349, Lot 112
Parcel 2:	Block 2349, Lot 100
Parcel 3:	Block 2349, Lots 46 & 47
Parcel 4:	Block 2349, Lot 38
Parcel 5:	Block 2349, Lot 15
Parcel 6:	Block 2349, Lot 3
Parcel 7:	Block 2323, Lot 43
Parcel 8:	Block 2349, Lot 28
Parcel 9:	Block 2323, Lots 13 & 18

The District Plan includes the following mans:

District Flan inch	udes the following maps:
Map 1	#Special Harlem River Waterfron
	District# and Parcels
Map 2	Waterfront Access Plan: Public
	Access Elements

87-03

Applicability of Article I, Chapter 1

Within the #Special Harlem River Waterfront District#,

Section 11-15 (Environmental Requirements) shall apply, except that prior to issuing a building permit for any #development#, or for an #enlargement#, #extension# or a change of #use#, on a lot that has an (E) designation for hazardous material contamination, noise or air quality, the Department of Buildings shall be furnished with a report from the Department of Environmental Protection of the City

- (a) in the case of an (E) designation for hazardous material contamination, that environmental requirements related to the (E) designation have been met for that lot; or
- in the case of an (E) designation for noise or air (b) quality, that the plans and drawings for such #development# or #enlargement# will result in compliance with the environmental requirements related to the (E) designation.

Applicability of Article VI, Chapter 2

Parcels 1, 2, 3 and 4, as shown on Map 1 (Special Harlem River District and Parcels) shall be considered #waterfront zoning lots#, notwithstanding the mapping of any #streets# on such parcels after (effective date of amendment).

SPECIAL USE REGULATIONS

The #use# regulations of the underlying districts are modified in Sections 87-11 through 87-26, inclusive.

As used in this Section, "ground floor level" shall mean the finished floor level within five feet of an adjacent public sidewalk or any other #publicly accessible open area#.

87-11

Location of Commercial Space

The provisions of Section 32-422 (Location of floors occupied by non-residential uses) shall apply to all #mixed buildings# and are hereby modified to permit #residential uses# on the same #story# as a non-#residential use# provided no access exists between such #uses# at any level containing #residences# and provided any non-#residential uses# are not located directly over any #residential use#. However, such non-#residential uses# may be located over a #residential use# by authorization of the City Planning Commission upon a finding that sufficient separation of #residential uses# from non-#residential uses# exists within the #building#.

Streetscape Regulations

(a) Ground floor #use#

All #uses# shall have a depth of at least 25 feet from #building walls# facing a #shore public walkway#, #park# or #upland connection#. Lobbies and entrances may not occupy more than 20 feet or 25 percent of the such #building wall# width, whichever is less. The level of the finished ground floor shall be located not higher than two feet above nor lower than two feet below the as-built level of the adjacent public sidewalk or other #publicly accessible open area#.

For #buildings# on Parcels 1 through 6 that face a #shore public walkway#, #park# or #upland connection#, not less than 20 percent of the ground floor level #floor area# of such portions of #buildings#, to a depth of 25 feet shall consist of #uses# from Use Groups 6A, 6C, 6F, 8A, 8B and 10A, as set forth in Article III, Chapter 2.

(b) Transparency

Any #building wall# containing ground floor level $\,$ #commercial# and #community facility uses# that faces a #shore public walkway#, #park# or #upland connection# shall be glazed with transparent materials which may include show windows, glazed transoms or glazed portions of doors. Such glazing shall occupy at least 70 percent of the area of each such ground floor level #building wall#, measured to a height of 10 feet above the level of the adjoining public sidewalk or other #publicly accessible open area# or #base plane#, whichever is higher. Not less than 50 percent of the area of each such ground floor level #building wall# shall be glazed with transparent materials and up to 20 percent of such area may be glazed with translucent materials.

Security Gates (c)

All security gates that are swung, drawn or lowered to secure commercial or community facility premises shall, when closed, permit visibility of at least 75 percent of the area covered by such gate when viewed from the #street# or #publicly accessible open area#, except that this provision shall not apply to entrances or exits to parking

87-20 SPECIAL FLOOR AREA REGULATIONS

The #Special Harlem River Waterfront District# shall be an #Inclusionary Housing designated area#, pursuant to Section 12-10 (DEFINITIONS), for the purpose of making the Inclusionary Housing Program regulations of Section 23-90 (INCLUSIONARY HOUSING), inclusive, applicable as modified within the Special District.

87-21

Special Residential Floor Area Regulations

The base #floor area ratio# for any #zoning lo# containing #residences# shall be 3.0. Such base #floor area ratio# may be increased to a maximum of 4.0 through the provision of

#lower income housing# pursuant to the provisions for #Inclusionary Housing designated areas# in Section 23-90 (INCLUSIONARY HOUSING), except that the height and setback regulations of paragraph (b) of Section 23-942 (In Inclusionary Housing designated areas) shall not apply. In lieu thereof, the height and setback regulations of this Chapter shall apply.

Special Retail Floor Area Requirement

For each square foot of commercial #floor area# in a #building# from the #uses# listed in paragraph (a) of this Section, an equal or greater amount of #residential#, #community facility# or #commercial floor area# from #uses# listed in paragraph (b) of this Section shall be provided.

(a)

Use Groups 6A and 6C, except for: Docks for ferries, other than #gambling vessels#, limited to an aggregate operational passenger load, per #zoning lot#, of 150 passengers per half hour, and Docks for water taxis with vessel capacity limited to 99 passengers, and Docks or mooring facilities for noncommercial pleasure boats;

The following from Use Group 10:

Carpet, rug, linoleum or other floor covering stores, with no limitation on #floor area# per establishment Clothing or clothing accessory stores, with no limitation on #floor area# per establishment

Department stores Dry goods or fabric stores, with no limitation on #floor area# per

Carpet, rug, linoleum or other floor covering stores, with no limitation on #floor area# per establishment Clothing or clothing accessory stores, with no limitation on #floor area# per

establishment Department stores Dry goods or fabric stores, with no limitation on #floor area# per establishment

The following from Use Group 12:

Billiard parlor or pool halls Bowling alleys or table tennis halls, with no limitation on number of bowling lanes per establishment Eating or drinking establishments with entertainment and a capacity of more than 200 persons, or establishments of

The following retail establishments:

any capacity with dancing

Antique stores Art gallery, commercial Book stores Candy or ice cream stores Cigar and tobacco stores Delicatessen stores Drug stores Gift shops Jewelry or art metal craft shops Music stores Photographic equipment stores Record stores Stationery stores Toy stores

All #residential uses# in Use Groups 1 and 2

All #community facility uses# from Use Group 3, 4A, and 4B, except cemeteries

All #commercial uses# from Use Groups 5A, 6B and

However, the City Planning Commission may authorize a modification or waiver of this provision upon finding that such #building# includes:

- a superior site plan that enables safe and efficient pedestrian connectivity to and between establishments and #publicly accessible open areas#:
- (2)a superior parking and circulation plan that reduces conflicts between pedestrian and vehicular traffic, minimizes open parking lots, and limits conflicts between curb cuts;
- (3)a design that enhances and is integrated with #publicly accessible open areas# including provision of a public entrance fronting on a #waterfront public access area#;
- (4) a variety of retail establishments; and
- #uses# that do not unduly affect the #residential (5)uses# in the nearby area or conflict with future land use and development of adjacent areas.

The City Planning Commission may prescribe appropriate conditions and safeguards to minimize adverse effects of any such #uses# on #publicly accessible open areas#.

Special Floor Area Rules for Parcels Containing Newly **Mapped Streets**

In the event that #streets# are mapped on Parcels 1, 2, 3 and 4 after (effective date of amendment), the area within such #streets# may continue to be considered part of the #zoning lot# for the purposes of applying all #use# and #bulk#

regulations of the Zoning Resolution.

Maximum Width of Establishments

On Parcels 5 and 6, the width of any ground floor level #commercial# or #community facility# establishments facing a #shore public walkway#, #park# or #upland connection#, shall be limited to 60 feet.

87-25

Location of Building Entrances

On Parcels 1, 2, 3 and 4, the main front entrance of a #building#, as the term "main front entrance" is used in the New York City Fire Code, Section 502.1 (FRONTAGE SPACE), shall be located facing the #shore public walkway#. On Parcels 1, 3 and 4, such main front entrance of a #building# shall be located no less than 45 feet from an #upland connection# and, on Parcel 2, located no less than 95 feet from a #park#.

SPECIAL YARD REGULATIONS

Notwithstanding the provisions of Section 62-332 (Rear yards and waterfront yards), # waterfront yards# shall be raised to a level of two feet above the rail platform of the adjacent Oak Point Rail Line, except where deviation is required to meet the grade of an existing adjacent #street#. Underground #uses#, such as parking garages, shall not be allowed in #waterfront yards#.

Parcels 1, 2, 3 and 4 shall be considered #waterfront zoning lots#, notwithstanding any future action in which a #street# is mapped on such #zoning lots#.

87-40

SPECIAL HEIGHT AND SETBACK REGULATIONS

The underlying height and setback regulations shall not apply. In lieu thereof, the special height and setback regulations of this Section shall apply. The height of all #buildings or other structures# shall be measured from the #base plane#.

For the purposes of applying the #bulk# regulations of this Section 87-40, inclusive, a #shore public walkway#, #park#, #upland connection# or fire apparatus access road, as required by the New York City Fire Code, shall be considered a #street# and its boundary shall be considered a #street $\,$ line#.

Permitted Obstructions

The provisions of Section 33-42 (Permitted Obstructions) shall apply to all #buildings#, except that elevator or stair bulkheads, roof water tanks, cooling towers or other mechanical equipment (including enclosures), may penetrate a maximum height limit, provided that either:

- the product, in square feet, of the #aggregate width (a) of street walls# of such obstructions facing each #street# frontage, times their average height, in feet, shall not exceed a figure equal to eight times the width, in feet, of the #street wall# of the #building# facing such frontage; or
- the #lot coverage# of all such obstructions does not (b) exceed 20 percent of the #lot coverage# of the #building#, and the height of all such obstructions does not exceed 40 feet. In addition, dormers may penetrate a maximum base height in accordance with the provisions of paragraph (c) of Section 23-621 (Permitted obstructions in certain districts).

87-42

Street Wall Location and Building Base

#Street wall# location

The #street wall# of the #development# or #enlargement# shall be located within five feet of the #street line# and extend along the entire frontage of the #zoning lot#, except that:

- ground floor level recesses up to three feet (1) deep shall be permitted for access to building entrances; and
- (2)to allow for corner articulation, the #street wall# may be located anywhere within an area bounded by intersecting #street lines# and lines 15 feet from and parallel to such #street lines#; and
- for #buildings# that are required to locate (3)the main front entrance facing a #shore public walkway#, pursuant to Section 87-26 (Location of Building Entrances), no portion of the #street wall# containing such entrance shall be closer to the #shore public walkway# than the main front entrance; and
- (4)no portion of a #building# facing a #shore public walkway#, except on Parcel 1, shall exceed a width of 300 feet.
- (b) Minimum and Maximum Base Heights

The #street wall# of a #development# or #enlargement# shall rise without setback to a minimum base height of six #stories# or 60 feet, or the height of the #building#, whichever is less, and a maximum base height of eight #stories# or 85 feet, whichever is less, before a setback is required. However, on Parcels 5 and 6, for #street walls# facing a #shore public walkway#, the minimum base height shall be 20 feet and the maximum base height shall be four #stories# or 40 feet, whichever

is less, before a setback is required. Any portion of a #building or other structure# that does not exceed such maximum base heights shall hereinafter be referred to as a "building base".

All portions of #buildings# that exceed the maximum base heights set forth in this paragraph, (b), shall be set back from the #street wall# of the #building# at least ten feet along a #shore public walkway#, #park# and Exterior Street, and at least 15 feet along an #upland connection#.

For #developments# or #enlargements# that exceed a height of eight #stories# or 85 feet, except on Parcels 5, 6, 7 and 9, not more than 40 percent of the #aggregate width of street walls# facing a #shore public walkway# shall rise without setback to at least a height of six #stories# or 60 feet, whichever is less, and at least 40 percent of the #aggregate width of street walls# facing a #shore public walkway# shall rise without setback to at least a height of eight #stories# or 80 feet, whichever is less.

Above the level of the second #story#, up to 30 percent of the #aggregate width of street walls# may be recessed, provided no recesses are located within 15 feet of an adjacent #building# or within 30 feet of the intersection of two #street lines#, except where corner articulation is provided as set forth in paragraph (a)(1) of this Section.

(c) Transition heights

All #street walls#, except on Parcels 5 and 6, may rise to a maximum transition height of 115 feet, provided that, except on Parcel 7, not more than 60 percent of the #aggregate width of street walls# facing a #shore public walkway# exceeds a height of 85 feet. On Parcels 5 and 6, a #street wall# may rise to a maximum transition height of 85 feet, without limitation.

All portions of #buildings# that exceed the transition heights set forth in this paragraph, (c), shall comply with the tower provisions of 87-43 and

87-43 Towers

All #stories# of a #development# or #enlargement# located partially or wholly above the applicable transition height set forth in paragraph (b) of Section 97-42 shall be considered a "tower" and shall comply with the provisions of this Section. For #zoning lots# with less than 130,000 square feet of #lot area#, only one tower shall be permitted. For #zoning lots# with 130,000 square feet of #lot area# or more, not more than two towers shall be permitted.

(a) Maximum tower height

For #zoning lots# with 100,000 square feet of #lot area# or less, the maximum height of a #building# shall be 300 feet. The maximum height of #buildings# on #zoning lots# with more than 100,000 square feet of #lot area# shall be 400 feet; however, for #zoning lots# with two towers, such maximum #building# height of 400 feet shall apply to not more than one tower, a maximum #building# height of 260 feet shall apply to the second tower, and there shall be a height differential of at least 40 feet between both towers.

(b) Location rules for #zoning lots# abutting #parks#

> Where a tower is provided on a #zoning lot# that abuts a #park#, such tower shall be located within 85 feet of such #park#, and if two towers are provided on such #zoning lot#, the second tower shall be located within 45 feet of East 149th Street or an #upland connection#. Where two towers are provided on a #zoning lot# that abuts a #park#, the shorter of the towers shall be located closer to such #park#

(c) Maximum tower size

> The outermost walls of each #story# located ely above the applicable transition height shall be inscribed within a rectangle. The maximum length of any side of such rectangle shall be 135 feet. Each #story# of a tower located entirely above the applicable transition height shall not exceed a gross area of 8,800 square feet.

(d) Tower top articulation

> All #buildings# that exceed a height of 200 feet shall provide articulation in accordance with at least one of following provisions:

- (1) Setbacks on each tower face
 - (i) For #buildings# less than 260 feet in height, the highest three #stories#, or as many #stories# as are located entirely above a height of 200 feet, whichever is less, shall have a #lot coverage# of at least 50 percent of the #story# immediately below such #stories#, and a maximum #lot coverage# of 80 percent of the #story# immediately below such #stories#.
 - For #buildings# 260 feet or more (ii) in height, the highest four

#stories#, or as many #stories# as are located entirely above a height of 260 feet, whichever is less, shall have a #lot coverage# of at least 50 percent of the #story# immediately

below such #stories#, and a maximum #lot coverage# of 80 percent of the #story# immediately below such #stories#.

Such reduced #lot coverage# shall be achieved by one or more setbacks on each face of the tower, where at least one setback on each tower face has a depth of at least four feet, and a width that, individually or in the aggregate, is equal to at least 10 percent of the width of such respective tower face. For the purposes of this subparagraph (1), each tower shall have four tower faces, with each face being the side of a rectangle within which the outermost walls of the highest #story# not subject to the reduced #lot coverage# provisions have been inscribed. The required setbacks shall be measured from the outermost walls of the #building# facing each tower face. Required setback areas may overlap.

(2)Three setbacks facing Harlem River

> The upper #stories# of a tower shall provide setbacks with a minimum depth of 15 feet measured from the west facing wall of the #story# immediately below. Such setbacks shall be provided at the level of three different #stories#, or as many #stories# as are located entirely above a height of 230 feet, whichever is less. The lowest level at which such setbacks may be provided is 230 feet, and the highest #story# shall be located entirely within the eastern half of the

Design Requirements for Fire Apparatus Access Roads Where a fire apparatus access road is provided as required by the New York City Fire Code, such road shall comply with the following requirements.

- The width of a paved road bed shall be 34 feet, constructed to minimum Department of Transportation standards for public #streets#, including curbs and curb drops.
- Curbs shall be provided along each side of the entire length of such road.
- A minimum five-foot wide planting strip shall be (c) provided adjacent to and along the entire length of the required curb. Within the required planting strip, one tree of at least three inches in caliper shall be planted for every 25 feet of length of such planting strip. Driveways are permitted to traverse such planting strips, and utilities are permitted to be located within such planting strips.
- (d) A minimum 8 foot paved sidewalk shall be provided adjacent to and along the entire length of the required planting strip.
- (d) All such roads shall be constructed with lighting, signage and crosswalks to minimum Department of Transportation standards for public #streets#.

87-60 **Parking Regulations**

(2)

The following provisions shall apply to all parking facilities:

- All #accessory# off-street parking spaces may be made available for public use; any such space, however, shall be made available to the occupant of a #residence# to which it is accessory within 30 days after written request therefore is made to the
- The off-site spaces provisions of Sections 36-42 and 36-43 shall not apply. In lieu thereof, all permitted or required off-#street# parking spaces may be provided on a #zoning lot# other than the same #zoning lot# to which such spaces are #accessory#, provided the lot to be used for parking is within the #Special Harlem River Waterfront District#.
- All off-street parking spaces shall be located within (c) facilities that, except for entrances and exits, are:
 - entirely below the level of any #street# or #publicly accessible open area# upon which such facility, or portion thereof,
 - located at every level above-grade, behind commercial, community facility or #residential floor area# with a minimum depth of 25 feet as measured any #building wall# facing a #shore public walkway#, so that no portion of such parking facility is visible from the #shore public walkway#. All such parking facilities shall be exempt from the definition of #floor area#. In addition, on Parcel 1, the ground floor of a portion of a #building# facing Exterior Street shall be occupied to a depth of 25 feet with #commercial#, #community facility# or #residential floor area# so that no portion of such parking facility is visible from

Exterior Street. On Parcel 6, the ground floor of a portion of a #building# within 60 feet of the intersection of Exterior Street and 138th Street shall be occupied to a depth of 25 feet with #commercial#, #community facility# or #residential floor area# so that no portion of such parking facility is visible from such portion of Exterior Street or 138th Street.

- (d) The provisions of this paragraph (d) shall apply to any portion of a parking facility that abuts an exterior #building wall#.
 - any non-horizontal parking deck (1) structures are not visible from the exterior of the #building# in elevation
 - (2)opaque materials are located on the exterior #building# wall between the bottom of the floor of each parking deck and no less than three feet above such deck; and
 - (3) a total of at least 50 percent of such exterior building wall with adjacent parking spaces consists of opaque materials which may include #signs#, graphic or sculptural art, or living plant material.
- Any roof of a facility containing off-street parking (e) spaces, not otherwise covered by a #building#, which is larger than 400 square feet shall be landscaped. Up to five percent of such roof area may be used for mechanical equipment, provided that such mechanical equipment is screened from view by a fence which is at least 75 percent opaque or by at least three feet of dense planting. Up to 25 percent of such roof area may be accessible solely from an adjacent #dwelling unit# and the remaining roof area shall be accessible for the recreational use of the occupants of the building in which it is located. Hard surfaced areas shall not cover more than 60 percent of such roof area.

87-61

Curb Cut Restrictions

On Parcels 1, 2, 3 and 4, as indicated on Map 1 in the Appendix to this Chapter, no curb cuts shall be provided facing a #shore public walkway# and, further, on Parcel 2, no curb cuts shall be provided facing a #park#.

87-70 HARLEM RIVER WATERFRONT ACCESS PLAN

Map 2 (Waterfront Access Plan: Public Access Elements) in the Appendix to this Chapter shows the boundaries of the area comprising the Harlem River Waterfront Access Plan and the location of certain features mandated or permitted by the Plan.

Public Access Provisions by Parcel

The provisions of Sections 62-41 (Requirements for Waterfront Public Access) and 62-42 (Requirements for Visual Corridors), shall apply as follows:

- (a) #Shore public walkways#
 - (1) The #shore public walkway# shall be constructed at an elevation of two feet above the highest level of the Oak Point Rail Link.
 - A dead-end fire apparatus access road (2) turnaround, as defined in the New York City Fire Code Section 503.2.5 (Deadends), may by certification extend into a designated #shore public walkway# as set forth in Section 87-73 (Certification to Allow Fire Apparatus Access Road Turnaround in Shore Public Walkways).
- (b) #Upland connections#

#Upland connections# shall be located on Parcels 3, 4 and 6, as designated on Map 2 in the Appendix to this Chapter.

The provisions of Sections 62-41 (Requirements for Waterfront Public Access) are modified as follows:

- Parcel 3 may provide the #upland connection# at either of the two optional locations indicated on Map 2 in the Appendix to this Chapter.
- (2)The required width for an #upland connection# on Parcel 6, as indicated on Map 2, is reduced to 12 feet. Such #upland connection# shall be subject only to the applicable pedestrian path
- (c) Supplemental public access areas

#Supplemental public access areas# pursuant to this Plan shall be provided on Parcels 1 and 2, as indicated on Map 2 in the Appendix to this Chapter, however, the requirement may be waived by certification by the Chairperson of the City Planning Commission as set forth in Section 87-72 (Certification to Waive Supplemental Public Access Area Requirement).

Visual Corridors (d)

#Visual corridors# shall be located within Parcels 1 and 4, and the #park#, as indicated on Map 2 in the Appendix to this Chapter.

87-72

Certification to Waive Supplemental Public Access Area Requirement

For Parcels 1 and 2, the requirement to provide a designated #supplemental public access area#, as indicated on Map 2 in the Appendix to this Chapter, may be waived by the Chairperson of the City Planning Commission upon finding that:

- (a) the site plan includes a vehicular connection through the #zoning lot# pursuant to the design guidelines set forth in Section 87-50 (Design Requirements for Fire Apparatus Access Roads); and
- (b) a declaration of restrictions has been provided pursuant to Section 87-74 (Declaration of Restrictions); and
- (c) the design meets all applicable connection requirements set forth in Section 87-76 (Connection with adjacent zoning lots); and
- (d) such a connection either:
 - $\begin{array}{ll} \text{(1)} & \quad \text{on Parcel 1, provides a vehicular} \\ & \quad \text{connection between East 149}^{\text{th}} \text{ Street and} \\ & \quad \text{Exterior Street; or} \end{array}$
 - (2) on Parcel 2, provides a bidirectional connection between Exterior Street at its intersection with East 144th Street and the southernmost #lot line# of the #development#.

87-73 Certification to Allow Fire Apparatus Access Road Turnaround in Shore Public Walkways

On Parcels 2, 3 and 4, a dead-end fire apparatus access road turnaround, as defined in the New York City Fire Code Section 503.2.5 (Dead-ends), may by certification, extend into the designated #shore public walkway#, provided that:

- (a) a declaration of restrictions has been provided pursuant to Section 87-74; and
- (b) a fire apparatus access road abutting the shared #zoning lot line# between the #development# seeking certification under this section and Parcels 2, 3 or 4 does not exist; and
- (c) the following connection requirements are met:
 - (1) On Parcel 1, the fire apparatus access road shall serve as a connection along all #buildings# on such Parcel along the #shore public walkway# and #park#. Such road shall provide for a vehicular connection between East 149th Street and Exterior Street; or
 - (2) On Parcels 2, 3 and 4, the fire apparatus access road shall serve as a segment of a bidirectional loop road along the #shore public walkway# on such Parcels, providing a connection to Exterior Street at the northeast corner of Parcel 2 and a connection to Exterior Street at the southeast corner of Parcel 4.

Such turnaround shall have a diameter of 70 feet and be located at the end of the fire apparatus access road, abutting the adjacent #lot line#. At no point may the turnaround extend into the #shore public walkway# for a distance greater than 23 feet. Sidewalks shall not be required adjacent to the turnaround. The portion of the turnaround that lies within a #shore public walkway# shall remain clear of obstacles, shall be composed of permeable materials, and shall meet all applicable requirements set forth in the New York City Fire Code Section 503.1.1 (Fire apparatus access roads). In addition, the roadbed material of a fire apparatus access road leading to a vehicular turnaround may be extended into the turnaround provided the area of the turnaround paved with such material is not wider than the roadbed leading to the turnaround. The remaining portions of the turnaround shall be paved with distinct materials to facilitate pedestrian usage. In addition, the level of the area within the turnaround shall be raised to be flush of the level of adjoining sidewalks.

Declaration of Restrictions

For any fire apparatus access road proposed for certification pursuant to Sections 87-72 or 87-73, a declaration of restrictions shall be provided to guarantee the construction, improvement, operation, maintenance and repair of such road, to guarantee that such road remains open, unobstructed and accessible to all members of the public, except as necessary to avoid public dedication, and to ensure compliance with all applicable provisions. Such declaration of restrictions shall be prepared in a form acceptable to the Department of City Planning, shall be filed and duly recorded in the Borough Office of the Register of the City of New York and indexed against the property. Filing and recording of the declaration of restrictions shall be a precondition for the Chairperson's certification under Section 87-72 and 87-73, where applicable.

For certifications proposed pursuant to Section 87-73, at the time a declaration of restrictions has been provided by the adjacent #development#, pursuant to this section, permitting

vehicular connection between #zoning lots#, the #zoning lot# containing a previously constructed fire apparatus access turnaround shall be responsible for the following actions on the portion of the connection on such #zoning lot#:

- (a) deconstructing the fire apparatus access road turnaround; and
- (b) re-landscaping the area that had extended into the #shore public walkway#, so as to create the conditions of the immediately surrounding #shore public walkway#, which may include any combination of tree planting, laying sod, removing pavers, or any other required landscaping action; and
- (c) extending all required sidewalks that had remained short of the #lot line# to the shared #lot line# to connect to the required adjacent sidewalks and enable pedestrian movement across #developments#; and
- (d) complying with all applicable waterfront rules, street regulations and the New York City Fire Code.

87-75 Applicability of waterfront regulations

In the event that #streets# are mapped on Parcels 1, 2, 3 and 4 after (effective date of amendment), the area within such #streets# may continue to be considered part of the #zoning lot# for the purposes of applying all waterfront regulations of the Zoning Resolution.

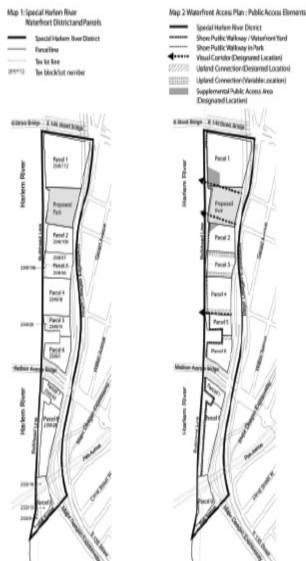
87-76 Connection with adjacent zoning lots

The following provisions apply to #developments# pursuing certification pursuant to either Section 87-72 (Certification to Waive Supplemental Public Access Area Requirement) or Section 87-73 (Certification to Allow Fire Apparatus Access Road Turnaround in Shore Public Walkways).

On each of Parcels 2, 3 and 4, and only among Parcels 2, 3 and 4, a #development# shall provide a connection for bidirectional vehicular travel at an adjacent #zoning lot line# if such adjacent #zoning lot# has previously constructed a connection that terminates at the shared #lot line#. Any connection of fire apparatus access roads across a shared #zoning lot line# must meet the grade of and maintain the street width of the existing adjacent private street. In addition to such physical shared #lot line# connection, a private road declaration shall be provided pursuant to the provisions of Section 87-74 of this Chapter. A connection need not be opened unless and until such declaration of restrictions, in accordance with 87-74, has been recorded against the adjacent #zoning lot#.

When no connection for vehicular travel terminating at the opposite side of a shared #zoning lot line# exists, one may, by certification pursuant to Section 87-73, construct a dead-end fire apparatus access road turnaround that may extend into the designated #shore public walkway#. Such certification is also contingent upon providing a declaration of restrictions, in accordance with Section 87-74.

APPENDIX



Note: Only underlined text is new in the following Section.

Article XII - Special Purpose Districts

Chapter 3
Special Mixed Use District

123-66

Height and Setback Regulations

* 123-662

All buildings in Special Mixed Use Districts with R6, R7, R8, R9 and R10 District designations

TABLE B

* * *

In addition, in #Special Mixed-Use District# 13 in the Borough of The Bronx, at least 70 percent of the #aggregate width of street walls# shall be located within eight feet of the #street line# and shall extend to at least the minimum base height specified for the applicable district as set forth in Table B above, or the height of the #building#, whichever is less. The remaining 30 percent of the #aggregate width of street walls# may be located beyond eight feet of the #street line#. Existing #buildings# may be vertically #enlarged# by up to one #story# or 15 feet without regard to the #street wall# location provisions of this paragraph.

123-90

SPECIAL MIXED USE DISTRICTS SPECIFIED

The #Special Mixed Use District# is mapped in the following areas:

#Special Mixed Use District# - 13: (effective date) Lower Concourse, Bronx

The #Special Mixed Use District# - 13 is established in the Lower Concourse in The Bronx as indicated on the #zoning maps#.

No. 8

C 090303 ZMX

IN THE MATTER OF an application submitted by the Department of City Planning pursuant to Sections 197-c and 201 of the New York City Charter for an amendment of the Zoning Map, Section No. 6a:

- changing from an M2-1 District to an R7-2 District property bounded by a line 190 feet southerly of a park* and its easterly prolongation, Major Deegan Expressway, Park Avenue and its northeasterly and southwesterly prolongations, and a U.S. Pierhead and Bulkhead Line;
- 2. changing from an M1-2 District to a C4-4 District property bounded by East 149th Street, Morris Avenue, East 144th Street, Canal Place, East 146th Street, Park Avenue, East 144th Street, and the easterly street line of former Anthony J. Griffin Place and its northerly and southerly prolongations;
- 3. changing from an M2-1 District to a C4-4 District property bounded by:
 - a. East 149th Street, Major Deegan
 Boulevard, the northerly boundary of a
 park* and its easterly and westerly
 prolongations, and a U.S. Pierhead and
 Bulkhead Line; and
 - b. the southerly boundary line of a park* and its easterly and westerly prolongations, Major Deegan Expressway, a line 190 feet southerly of a park* and its easterly prolongation, and a U.S. Pierhead and Bulkhead Line;
- 4. changing from an M1-2 District to a C6-2A District property bounded by East 144th Street, Grand Concourse, a line 120 feet southerly of East 144th Street, a line 100 feet easterly of Grand Concourse, the easterly prolongation of the southerly street line of East 140th Street, the westerly boundary line of the Metro North Rail Road (Harlem Division) right-of-way, East 138th Street, Major Deegan Boulevard, a line 100 feet northerly of East 138th Street, and Walton Avenue;
- 5. changing from an M2-1 District to a C6-2A District property bounded by a line 100 feet northerly of East 138th Street, Major Deegan Boulevard, East 138th Street, and Major Deegan Expressway;
- 6. changing from an M1-2 District to an M1-4 District property bounded by:
 - a line 75 feet southwesterly of East 138th Street, a line 100 feet northwesterly of Third Avenue, East 136th Street, and Rider Avenue; and
 - East 138th Street, Park Avenue and its southwesterly centerline prolongation, and an easterly service road of the Major Deegan Expressway;
- 7. changing from an M2-1 District to an M1-4 District property bounded by a line 75 feet southwesterly of East 138th Street, Rider Avenue and its southwesterly centerline prolongation, East 135th Street, the northeasterly centerline prolongation of Park Avenue, Major Deegan Expressway, East 138th Street, an easterly service road of the Major Deegan Expressway, Park Avenue and its southwesterly centerline prolongation, a line 300 feet southwesterly of East 138th Street, and Canal Place;

- changing from an M1-2 District to an M1-4/R6A District property bounded by:
 - East 146th Street, Canal Place, East a. 144th Street, Rider Avenue, a line 150 feet southerly of East 140th Street, Canal Place, East 144th Street, and Park Avenue; and
 - a line 200 feet southerly of East 144th b. Street, Walton Avenue, a line 100 feet northerly of East 138th Street, Major Deegan Boulevard, and Gerard Avenue and its southerly centerline prolongation;
- changing from an M2-1 District to an M1-4/R6A 9. District property bounded by the westerly centerline prolongation of East 140th Street, Major Deegan Boulevard, a line 100 feet northerly of East 138th Street, and Major Deegan Expressway;
- changing from an R6 District to an M1-4/R7A 10. District property bounded by East 142nd Street, Morris Avenue, East 140th Street, and Rider Avenue;
- changing from an M1-2 District to an M1-4/R7A 11. District property bounded by:
 - East 144th Street, Morris Avenue, East a. 142nd Street, and Rider Avenue;
 - East 140th Street, Morris Avenue, a line b. 100 feet northeasterly of East 138th Street, and Rider Avenue; and
 - a line 75 feet southwesterly of 138th Street, Lincoln Avenue, Major Deegan Expressway, Rider Avenue and its southwesterly centerline prolongation, East 136th Street, and a line 100 feet northwesterly of Third Avenue;
- changing from an M1-2 District to an M1-4/R7X 12. District property bounded by Park Avenue, a line 150 feet northeasterly of East 138th Street, Canal Place, a line 100 feet northeasterly of East 138th Street, Morris Avenue, Third Avenue, Lincoln Avenue, a line 75 feet southwesterly of East 138th Street, Rider Avenue, and East 138th Street;
- changing from an M2-1 District to an M1-4/R7X 13. District property bounded by Park Avenue, East 138th Street, Rider Avenue, a line 75 feet southwesterly of East138th Street, Canal Place, and a line 300 feet southwesterly of East 138th
- 14. changing from a C4-4 District to an M1-4/R8A District property bounded by East 149th Street, Walton Avenue, a line midway between East 144th Street and East 146th Street, and Gerard Avenue;
- changing from an M1-2 District to and M1-4/R8A 15. District property bounded by East 149th Street, Gerard Avenue, a line midway between East 144th Street and East 146th Street, Walton Avenue, a line 200 feet southerly of East 144th Street, Gerard Avenue and its southerly centerline prolongation, and Major Deegan Boulevard;
- changing from an M2-1 District to an M1-4/R8A 16. District property bounded by Major Deegan Boulevard, the westerly centerline prolongation of East 140th Street, and Major Deegan Expressway;
- 17. establishing within a proposed R7-2 District a C2-4 District bounded by a line 190 feet southerly of a park*, Major Deegan Expressway, Park Avenue and its southwesterly and northeasterly centerline prolongations, and a U.S. Pierhead and Bulkhead
- establishing a Special Harlem River Waterfront 18. District (HRW) bounded by East 149th Street, Major Deegan Expressway, Park Avenue and its southwesterly and northeasterly centerline prolongations, and a U.S. Pierhead and Bulkhead
- establishing a Special Mixed Use District (MX-13) 19. bounded by:
 - East 149th Street, Walton Avenue, a line 100 feet northerly of East 138th Street, Major Deegan Expressway, Major Deegan Boulevard, the easterly centerline prolongation of East 149th Street, and the southerly centerline prolongation of River Avenue; and
 - East 146th Street, Canal Place, East b. 144th Street, Morris Avenue, Third Avenue, Lincoln Avenue, Major Deegan Expressway, Rider Avenue and its southwesterly centerline prolongation, East 136th Street, a line 100 feet northwesterly of Third Avenue, a line 75 feet southwesterly of East 138th Street, Canal Place, a line 300 feet southwesterly of East 138th Street, Park Avenue, East 138th Street, Park Avenue, a line 150 feet northeasterly of East 138th Street, Canal Place, a line 100 feet northeasterly of East 138th Street, Rider Avenue, a line 150 feet southwesterly of East 140th Street, Canal Place, East 144th Street, and Park Avenue;

Borough of the Bronx, Community District 1, as shown on a diagram (for illustrative purposes only), dated February 2, 2009, and subject to the conditions of CEQR Declaration

*Note: a park is proposed to be established under a concurrent related application C 090166 MMX for a change in the City Map.

NOTICE

On Wednesday, April 1, 2009, at 10:00 A.M., in Spector Hall, at the Department of City Planning, 22 Reade Street, in Lower Manhattan, a public hearing is being held by the City Planning Commission in conjunction with the above ULURP hearing to receive comments related to a Draft Environmental Impact Statement (DEIS) concerning adoption of zoning map and text amendments and amendments to the City Map for an area encompassing approximately 30 blocks, located in Community District 1 in the South Bronx. The proposed rezoning area is currently zoned M1-2, M2-1, C4-4 and R6. The proposed action would rezone the area to C4-4, C6-2A, M1-4/R8A, M1-4/R7X, M1-4/R7A, M1-4/R6A, M1-2, M1-4, and R7-2/C2-4. The proposed zoning text amendments would include zoning text amendments to establish a Special Mixed-Use District (MX), modify food store regulations within M1-4 districts in Bronx Community District 1, and make the provisions of the Inclusionary Housing program applicable within the proposed rezoning area. Text amendments are also proposed to establish a waterfront access plan and special district in the area located along the Harlem River waterfront within the proposed rezoning area. Comments are requested on the DEIS and will be accepted until Monday, April 13,

This hearing is being held pursuant to the State Environmental Quality Review Act (SEQRA) and City Environmental Quality Review (CEQR), CEQR No. 08DCP071X.

YVETTE V. GRUEL, Calendar Officer **City Planning Commission** 22 Reade Street, Room 2E New York, New York 10007 Telephone (212) 720-3370

m19-a1

COMMUNITY BOARDS

■ PUBLIC HEARINGS

PUBLIC NOTICE IS HEREBY GIVEN THAT the following matters have been scheduled for public hearing by Community Boards:

BOROUGH OF QUEENS

COMMUNITY BOARD NO. 8 - Thursday, April 2, 2009 at 7:30 P.M., Beacon 168, Parsons J.H.S. - Auditorium, 158-40 76th Road , Flushing, NY

BSA# 24-09-BZ

78-10 164th Street- Meadow Park Rehabilitation and Health Care Center LLC

This application is filed pursuant to Section 72-21 of the Zoning Resolution of the City of New York, the application seeks to permit the construction of a three-story addition to the existing health care facility located in an R3-2 zoning

m27-a2

DESIGN & CONSTRUCTION

■ PUBLIC HEARINGS

PLEASE TAKE NOTICE, that in accordance with Section 201-204 (inclusive) of the New York State Eminent Domain Procedure Law ("EDPL"), a public hearing will be held by the New York City Department of Design and Construction, on behalf of the Čity of New York in connection with the acquisition of certain properties for roadway reconstruction including sewers, water mains, traffic lights, sidewalk, and pedestrian ramps at certain portions of Barnes Avenue from Tilden Street to East 222nd Street (Capital Project HWX647B) - Borough of The Bronx.

The time and place of the hearing is as follows:

Monday, April 20, 2009 10:00 A.M. DATE:

TIME:

LOCATION: Community Board No.12 4101 White Plains Road Bronx, NY 10466

The purpose of this hearing is to inform the public of the proposed acquisition of certain street beds and adjacent properties and to review the public use to be served by the project and the impact on the environment and residents. The scope of this Capital Project entails roadway reconstruction including the installation of sewers, water mains, traffic lights, sidewalk, and pedestrian ramps, etc.

The properties proposed to be acquired are located in the borough of the Bronx as follows:

Barnes Avenue from Tilden Street to East 222nd Street as shown on Damage and Acquisition Map No. 12520, dated

The properties affected include the following areas as shown on the Tax Map of the City of New York for the borough of

- Block 4668, part of Lots 1, 7, 8, 9, 10, 11;
- Block 4671, part of Lots 31, 32, 33, 51;
 Block 4672, part of Lots 39, 40, 42, 138; and
 Bed of Street for Barnes Avenue from Tilden Street to East 222nd Street.

There are no proposed alternate locations.

Any person in attendance at this meeting shall be given a reasonable opportunity to present oral or written statements

and to submit other documents concerning the proposed acquisition. Each speaker shall be allotted a maximum of five (5) minutes. In addition, written statements may be submitted to the General Counsel at the address stated below, provided the comments are received by 5:00 P.M. on April 27, 2009 (5 working days from public hearing date).

NYC Department of Design and Construction Office of General Counsel, 4th Floor 30-30 Thomson Avenue Long Island City, NY 11101

Please note: Those property owners who may subsequently wish to challenge condemnation of their property via judicial review may do so only on the basis of issues, facts and objections raised at the public hearing.

☞ m30-a3

FRANCHISE AND CONCESSION **REVIEW COMMITTEE**

MEETING

PUBLIC NOTICE IS HEREBY GIVEN THAT the Franchise and Concession Review Committee will hold a Public Meeting at 2:30 P.M., on Wednesday, April 8, 2009 at 22 Reade Street, 2nd Floor Conference Room, Borough of Manhattan.

NOTE: Individuals requesting Sign Language Interpreters should contact the Mayor's Office of Contracts Services, Public Hearings Unit, 253 Broadway, 9th Floor, New York, NY 10007, (212) 788-7490, no later than SEVEN (7) BUSINESS DAYS PRIOR TO THE PUBLIC MEETING. TDD users should call Verizon relay service.

IN REM FORECLOSURE RELEASE **BOARD**

MEETING

PUBLIC NOTICE IS HEREBY GIVEN THAT The In Rem Foreclosure Release Board will meet on Wednesday, April 1, 2009 at 9:30 A.M., 22 Reade Street, 2nd Floor Conference Room, Borough of Manhattan.

NOTE: Individuals requesting Sign Language Interpreters should contact the Mayor's Office of Contract Services, Public Hearings Unit, 253 Broadway, 9th Floor, New York, New York 10007, (212) 788-7490, no later than SEVEN (7) BUSINESS DAYS PRIOR TO THE PUBLIC MEETING. TDD users should call Verizon relay services.

m24-a1

LANDMARKS PRESERVATION COMMISSION

PUBLIC HEARINGS

NOTICE IS HEREBY GIVEN that pursuant to the provisions of Title 25, chapter 3 of the Administrative Code of the City of New York (Sections 25-307, 25-308, 25,309, 25-313, 25-318, 25-320) (formerly Chapter 8-A, Sections 207-6.0, 207-7.0, 207-12.0, 207-17.0, and 207-19.0), on Tuesday, April 07, 2009 at 9:30 A.M. in the morning of that day, a public hearing will be held in the Conference Room at 1 Centre Street, 9th Floor, Borough of Manhattan with respect to the following properties and then followed by a public meeting. Any person requiring reasonable accommodation in order to participate in the hearing or attend the meeting should call or write the Landmarks Commission no later than five (5) business days before the hearing or meeting.

CERTIFICATE OF APPROPRIATENESS BOROUGH OF MANHATTAN 09-6355 - Block 221, lot 35-12-16 Vestry Street, aka 440-444 Canal Street - Tribeca

North Historic District A late nineteenth century commercial style warehouse with Romanesque Revival style elements designed by Charles

Haight and built in 1882-83, and altered in 1925 with a new Canal Street façade. Application is to replace windows. CERTIFICATE OF APPROPRIATENESS

BOROUGH OF MANHATTAN 09-4018 - Block 181, lot 18-177 Franklin Street - Tribeca West Historic District A neo-Grec style store and loft building designed by Robert Callick and built in 1890. Application is to install storefront infill.

CERTIFICATE OF APPROPRIATENESS BOROUGH OF MANHATTAN 09-7418 - Block 498, lot 27-101 Spring Street - SoHo-Cast Iron Historic District A cast iron store building with Classical and neo-Grec style details designed by N. Whyte and built in 1870-1871. Application is to install rooftop mechanical equipment, and modify storefront infill. Zoned M1-5B.

MODIFICATION OF USE AND BULK BOROUGH OF MANHATTAN 09-7415 - Block 498, lot 27-101 Spring Street - SoHo-Cast Iron Historic District A cast iron store building with Classical and neo-Grec style details designed by N. Whyte and built in 1870-1871. Application is to request that the Landmarks Preservation Commission issue a report to the City Planning Commission relating to an application for a Modification of Use pursuant to Section 74-711 of the Zoning Resolution. Zoned M1-5B.

CERTIFICATE OF APPROPRIATENESS BOROUGH OF MANHATTAN 09-7589 - Block 474, lot 14-53 Mercer Street - SoHo-Cast Iron Historic District A brick store and loft building built in 1868. Application is to remove a fire-escape and install new storefront infill.

MODIFICATION OF USE AND BULK BOROUGH OF MANHATTAN 09-7274 - Block 474, lot 14-53 Mercer Street - SoHo-Cast Iron Historic District A brick store and loft building built in 1868. Application is to request that the Landmarks Preservation Commission issue a report to the City Planning Commission relating to an application for a Modification of Use pursuant to Section 74-711 of the Zoning Resolution. Zoned M1-5B.

CERTIFICATE OF APPROPRIATENESS BOROUGH OF MANHATTAN 09-6813 - Block 506, lot 12-40 Charlton Street- Charlton - King - Vandam Historic

A Gothic style school building built in the 1920s. Application is to construct a barrier-free access ramp.

CERTIFICATE OF APPROPRIATENESS

BOROUGH OF MANHATTAN 09-7107 - Block 642, lot 1-113 Jane Street - American Seamen's Friend Society Sailor's Home-Individual Landmark

A neo-Classical style building designed by William A. Boring and built in 1907-08. Application is to construct rooftop additions. Zoned C6-2.

CERTIFICATE OF APPROPRIATENESS

BOROUGH OF MANHATTAN 08-8507 - Block 635, lot 37-113-115 Bank Street - Greenwich Village Historic District A pair of three-story houses built in 1857 and later converted for industrial use. Application is to enlarge a rooftop addition, install a chimney, and enlarge the areaway. Zoning R6.

CERTIFICATE OF APPROPRIATENESS

BOROUGH OF MANHATTAN 09-5877 - Block 743, lot 83-156 9th Avenue - Chelsea Historic District

A vernacular style rowhouse with a ground floor storefront built in 1852. Application is to replace storefront infill.

CERTIFICATE OF APPROPRIATENESS

BOROUGH OF MANHATTAN 09-7587 - Block 1121, lot 25- $15~\mathrm{West}$ 68th Street - Upper West Side/Central Park West

A Beaux Arts style rowhouse designed by Buchman & Fox and built in 1909-10. Application is to modify a window opening to accommodate an at-grade entrance.

MODIFICATION OF USE AND BULK

BOROUGH OF MANHATTAN 09-3804 - Block 1121, lot 25-15 West 68th Street - Upper West Side/Central Park West Historic District

A Beaux Arts style rowhouse designed by Buchman & Fox and built in 1909-10. Application is to request that the Landmarks Preservation Commission issue a report to the City Planning Commission relating to an application for a Modification of Use pursuant to Section 74-711 of the Zoning Resolution. Zoned R8B.

CERTIFICATE OF APPROPRIATENESS

BOROUGH OF MANHATTAN 08-8278 - Block 1205, lot 29-315 Central Park West - Upper West Side/Central Park West Historic District

A neo-Renaissance style apartment building designed by Schwartz and Gross and built in 1912-13. Application is to construct a barrier-free access ramp.

CERTIFICATE OF APPROPRIATENESS

BOROUGH OF MANHATTAN 09-6640 - Block 1202, lot 41-22 West 89th Street - Upper West Side/Central Park West Historic District

A Renaissance Revival style rowhouse designed by Gilbert A. Schellenger and built in 1894. Application is to construct a rear yard addition and relocate a window. Zoned R7-2.

CERTIFICATE OF APPROPRIATENESS

BOROUGH OF MANHATTAN 09-6320 - Block 1380, lot 23-753-759 Madison Avenue, aka 27-31 East 65th Street - Upper East Side Historic District

An apartment building designed by Anthony M. Pavia and built in 1959. Application is to legalize the installation of a storefront without Landmarks Preservation Commission permits and the installation of a storefront in non-compliance with Certificate of No Effect 08-8604.

CERTIFICATE OF APPROPRIATENESS

BOROUGH OF MANHATTAN 09-5983 - Block 1404, lot 9-117 -119 East 69th Street - Upper East Side Historic District A neo-Georgian style townhouse designed by Julius F. Gaynor and built in 1928-29. Application is to modify the rear

CERTIFICATE OF APPROPRIATENESS

BOROUGH OF MANHATTAN 08-1195 - Block 1393, lot 33-878-888 Park Avenue, aka 61-71 East 78th Street - Upper East Side Historic District

A neo-Tudor style apartment building designed by Schwartz & Gross and built in 1926-1927. Application is to legalize the installation of through-the-wall air conditioners without Landmarks Preservation Commission permits.

CERTIFICATE OF APPROPRIATENESS

BOROUGH OF MANHATTAN 09-6711 - Block 1505, lot 11-17 East 93rd Street - Carnegie Hill Historic District A Renaissance Revival style rowhouse designed by William Graul built in 1891-92, altered by Harry Silverman in 1939. Application is to alter the fenestration and areaway, replace windows, and construct rear yard and rooftop additions Zoned R-8B [LH-1A].

CERTIFICATE OF APPROPRIATENESS

BOROUGH OF MANHATTAN 08-2731 - Block 2059, lot 156-466 West 145th Street - Hamilton Heights Historic District Extension

A Renaissance Revival style rowhouse designed by G. A. Schellenger and built in 1896. Application is to alter the areaway and entrance to accommodate a barrier-free access

CERTIFICATE OF APPROPRIATENESS BOROUGH OF MANHATTAN 09-4201 - Block 2067, lot 10-

469 West 152nd Street - Hamilton Heights/Sugar Hill Northwest Historic District

A Renaissance Revival style apartment house designed by John P. Leo and built in 1895. Application is to legalize the installation of windows without Landmarks Preservation Commission permits.

CERTIFICATE OF APPROPRIATENESS

BOROUGH OF BROOKLYN 09-6846 - Block 230, lot 15-112 Hicks Street - Brooklyn Heights Historic District An eclectic style rowhouse built between 1880-1899. Application is to construct a rear yard addition. Zoned R6, LH-1.

CERTIFICATE OF APPROPRIATENESS

BOROUGH OF BROOKLYN 09-7534 - Block 145, lot 35-503 Fulton Street - Offerman Building-Individual Landmark A Romanesque Revival style commercial building designed by Peter J. Lauritzen and built between 1890 and 1893, with later alterations by Morris Lapidus in 1947. Application is to install storefront infill, lighting, and a marquee and to construct rooftop additions. Zoned C6-4.5.

CERTIFICATE OF APPROPRIATENESS

BOROUGH OF BROOKLYN 09-6886 - Block 2119, lot 10-301 Cumberland Street - Fort Greene Historic District A Moorish Revival style apartment house built circa 1920. Application is to legalize painting the door and window enframements, altering the areaway, and installing a door and awning, all without Landmarks Preservation Commission permits.

CERTIFICATE OF APPROPRIATENESS

BOROUGH OF BROOKLYN 09-3772 - Block 1915, lot 47-254 Clinton Avenue - Clinton Hill Historic District Originally a 19th century rowhouse, altered as a one-story institutional building by Henry McGill in 1940. Application is to demolish the existing building and construct a new gymnasium building. Zoned R6B.

m25-a7

TRANSPORTATION

■ PUBLIC HEARINGS

Notice is hereby given, pursuant to law, that the following proposed revocable consents, have been scheduled for a public hearing by the New York City Department of Transportation. The hearing will be held at 40 Worth Street, Room 814 commencing at 2:00 P.M. on Wednesday, April 15, 2009. Interested Parties can obtain copies of proposed agreements or request sign-language interpreters (with at least seven days prior notice) at 40 Worth Street, 9th Floor South, New York, NY 10013, or by calling (212) 442-8040.

#1 In the matter of a proposed revocable consent authorizing Museum of Arts and Design to construct, maintain and use 4 benches on the south sidewalk of Columbus Circle and 3 benches on the west sidewalk of Broadway at 2 Columbus Circle, in the Borough of Manhattan. The proposed revocable consent is for a term of ten years from the Date of Approval by the Mayor to June 30, 2019 and provides, among other terms and conditions, for compensation payable to the City according to the following schedule:

From the Approval Date to June 30, 2019 - \$1050/annum

the maintenance of a security deposit in the sum of \$2,000, and the filing of an insurance policy in the minimum amount of 250,000/1,000,000 for bodily injury and property damage for each occurrence in the aggregate amount of \$100,000.

#2 In the matter of a proposed revocable consent authorizing 712 St. Nicholas Company Inc. to continue to maintain and use a fenced-in area on the east sidewalk of St. Nicholas Avenue, north of $145^{\hbox{th}}$ Street, in the Borough of Manhattan. The proposed revocable consent is for a term from July 1, 2009 to June 30, 2019 and provides, among other terms and conditions, for compensation payable to the City according to the following schedule:

For the period July 1, 2008 to June 30, 2019 - \$25/annum

the maintenance of a security deposit in the sum of \$2,000, and the filing of an insurance policy in the minimum amount of \$250,000/\$1,000,000 for bodily injury and property damage for each occurrence in the aggregate amount of \$100,000

#3 In the matter of a proposed revocable consent authorizing Joseph Jaffoni and Gerri Ann Stern Jaffoni to continue to maintain and use a stoop and a fenced-in area on the north sidewalk of West 12th Street, between Greenwich Street and Hudson Street, in the Borough of Manhattan. The proposed revocable consent is for a term of ten years from July 1, 2009 to June 30, 2019 and provides, among other terms and conditions, for compensation payable to the City according to the following schedule:

For the period July 1, 2009 to June 30, 2019 - \$25/annum

the maintenance of a security deposit in the sum of \$2,000, and the filing of an insurance policy in the minimum amount of \$250,000/\$1,000,000 for bodily injury and property damage for each occurrence in the aggregate amount of \$100,000.

#4 In the matter of a proposed revocable consent authorizing American International Realty Corp. to continue to maintain and use a bridge over and across Pine Street, near Pearl Street, in the Borough of Manhattan. The proposed revocable consent is for a term of ten years from July 1, 2009 to June 30, 2019 and provides, among other terms and conditions, for compensation payable to the City according to the following schedule:

For the period July 1, 2009 to June 30, 2010 - \$25,116 For the period July 1, 2010 to June 30, 2011 - \$25,848

```
For the period July 1, 2011 to June 30, 2012 - $26,580
For the period July 1, 2012 to June 30, 2013 - $27,312
For the period July 1, 2013 to June 30, 2014 - $28,044
For the period July 1, 2014 to June 30, 2015 - $28,776
For the period July 1, 2015 to June 30, 2016 - $29,508
For the period July 1, 2016 to June 30, 2017 - \$30,240
For the period July 1, 2017 to June 30, 2018 - $30,972
For the period July 1, 2018 to June 30, 2019 - $31,704
```

the maintenance of a security deposit in the sum of \$31,789, and the filing of an insurance policy in the minimum amount $% \left(1\right) =\left(1\right) \left(1\right)$ of \$1,250,000/\$5,000,000 for bodily injury and property damage for each occurrence in the aggregate amount of

#5 In the matter of a proposed revocable consent authorizing Two Little Hens Ltd. to maintain and use two benches on the west sidewalk of 8th Avenue, north of 12th Street, in the Borough of Brooklyn. The proposed revocable consent is for a term of ten years from July 1, 2009 to June 30, 2019 and provides, among other terms and conditions, for compensation payable to the City according to the following schedule:

For the period July 1, 2009 to June 30, 2019 - \$300/annum

the maintenance of a security deposit in the sum of \$300, the filing of an insurance policy in the minimum amount of 250,000, 1,000,000 for bodily injury and property damage for each occurrence in the aggregate amount of \$100,000.

m25-a15

PROPERTY DISPOSITION

CITYWIDE ADMINISTRATIVE SERVICES

DIVISION OF MUNICIPAL SUPPLY SERVICES

AUCTION

PUBLIC AUCTION SALE NUMBER 09001 - S & T

NOTICE IS HEREBY GIVEN of a bi-weekly public auction of City fleet vehicles consisting of cars, vans, light duty vehicles, trucks, heavy equipment and miscellaneous automotive equipment to be held on Wednesday, April 1, 2009 (SALE NUMBER 09001-T). This auction is held every other Wednesday unless otherwise notified. Viewing is on auction day only from 8:30 A.M. until 9:00 A.M. The auction begins at

NOTE: The auction scheduled for Wednesday, March 18, 2009 (Sale Number 09001-S) has been cancelled.

LOCATION: 570 Kent Avenue, Brooklyn, NY (in the Brooklyn Navy Yard between Taylor and Clymer Streets).

A listing of vehicles to be offered for sale in the next auction can be viewed on our web site, on the Friday prior to the sale date at: http://www.nyc.gov/auctions

Terms and Conditions of Sale can also be viewed at this site. For further information, please call (718) 417-2155 or (718) 625-1313.

m5-a1

POLICE

OWNERS ARE WANTED BY THE PROPERTY CLERK DIVISION OF THE NEW YORK CITY POLICE DEPARTMENT.

The following listed property is in the custody, of the Property Clerk Division without claimants.

Recovered, lost, abandoned property, property obtained from prisoners, emotionally disturbed, intoxicated and deceased persons; and property obtained from persons incapable of caring for themselves.

Motor vehicles, boats, bicycles, business machines, cameras, calculating machines, electrical and optical property, furniture, furs, handbags, hardware, jewelry, photographic equipment, radios, robes, sound systems, surgical and musical instruments, tools, wearing apparel, communications equipment, computers, and other miscellaneous articles.

Inquiries relating to such property should be made in the Borough concerned, at the following office of the Property Clerk.

FOR MOTOR VEHICLES

(All Boroughs):

- College Auto Pound, 129-01 31 Avenue, College Point, NY 11354, (718) 445-0100
- Gowanus Auto Pound, 29th Street and 2nd Avenue, Brooklyn, NY 11212, (718) 832-3852
- Erie Basin Auto Pound, 700 Columbia Street, Brooklyn, NY 11231, (718) 246-2029

FOR ALL OTHER PROPERTY

- Manhattan 1 Police Plaza, New York, NY
 - 10038, (212) 374-4925.
- Brooklyn 84th Precinct, 301 Gold Street, Brooklyn, NY 11201, (718) 875-6675.

- Bronx Property Clerk 215 East 161 Street, Bronx, NY 10451, (718) 590-2806.
- Queens Property Clerk 47-07 Pearson Place,
- Long Island City, NY 11101, (718) 433-2678. Staten Island Property Clerk - 1 Edgewater Plaza, Staten Island, NY 10301, (718) 876-8484.

j1-d31

AUCTION

PUBLIC AUCTION SALE NUMBER 1155

NOTICE IS HEREBY GIVEN of a ONE (1) day public auction of unclaimed salvage vehicles, motorcycles, automobiles, trucks, and vans. Inspection day is April 6, 2009 from 10:00 A.M. - 2:00 P.M.

Salvage vehicles, motorcycles, automobiles, trucks and vans will be auctioned on April 7, 2009 at approximately 9:30 A.M.

Auction will be held at the Erie Basin Auto Pound, 700 Columbia Street (in Redhook area of B'klyn., 2 blocks from Halleck St.)

For information concerning the inspection and sale of these items, call the Property Clerk Division's Auction Unit information line (646) 610-4614.

m25-a7

PROCUREMENT

"The City of New York is committed to achieving excellence in the design and construction of its capital program, and building on the tradition of innovation to the City's prestige as a global destination. The contracting opportunities for construction/construction services and construction-related services that appear in the individual agency listings below reflect that committment to excellence."

AGING

AWARDS

Goods & Services

SERVICES FOR SENIOR CITIZENS - BP/City Council Discretionary – PIN# 12509DISC2X2 – AMT: \$16,875.00 – TO: South Side Community Mission, Inc., 280 Marcy Avenue, 3rd Fl., Brooklyn, NY 11211.

CITY UNIVERSITY

SOLICITATIONS

Services (Other Than Human Services)

INSTALLATION OF TWO LIEBERT 15 TON GLYCOL COOLED A/C UNITS – Competitive Sealed Bids PIN# 200902129007 – DUE 04-30-09 AT 2:30 P.M. – Mandatory site visit 4/21/09 at 10:30 A.M. Bidders must be an Authorized Liebert Installer and have at least two (2)

years of experience in HVAC installation. All work must be completed by June 30, 2009. Use the following address unless otherwise specified in notice, to secure, examine or submit bid/proposal documents,

vendor pre-qualification and other forms; specifications/ blueprints; other information; and for opening and reading of bids at date and time specified above. Kingsborough Community College, 2001 Oriental Boulevard, Room A207K, Brooklyn, NY 11235.

Robin Sutherland (718) 368-4649, rsutherland@kbcc.cuny.edu

☞ m30

CITYWIDE ADMINISTRATIVE

DIVISION OF MUNICIPAL SUPPLY SERVICES

SOLICITATIONS

Goods

SURGICAL TAPE, CLOTH RE-AD – Competitive Sealed Bids – PIN# 8570900957 – DUE 04-15-09 AT 10:30 A.M.

Use the following address unless otherwise specified in notice, to secure, examine or submit bid/proposal documents, vendor pre-qualification and other forms; specifications/ blueprints; other information; and for opening and reading of bids at date and time specified above.

Department of Citywide Administrative Services Office of Vendor Relations, 1 Centre Street, Room 1800 New York, NY 10007. Jeanette Megna (212) 669-8610.

GLOVES: EXAM, POWDER-FREE/FDNYEMS

Competitive Sealed Bids - PIN# 8570900882 - DUE 04-20-09 AT 10:30 A.M.

Use the following address unless otherwise specified in notice, to secure, examine or submit bid/proposal documents, vendor pre-qualification and other forms; specifications/ blueprints; other information; and for opening and reading of bids at date and time specified above.

Department of Citywide Administrative Services Office of Vendor Relations, 1 Centre Street, Room 1800 New York, NY 10007. Jeanette Megna (212) 669-8610. ■ VENDOR LISTS

ACCEPTABLE BRAND LIST – In accordance with PPB Rules, Section 2-05(c)(3), the following is a list of all food items for which an Acceptable Brands List has been established.

- Mix, Biscuit AB-14-1:92
- Mix, Bran Muffin AB-14-2:91 Mix, Corn Muffin AB-14-5:91 Mix, Pie Crust AB-14-9:91

- Mixes, Cake AB-14-11:92A Mix, Egg Nog AB-14-19:93 Canned Beef Stew AB-14-25:97
- Canned Ham Shanks AB-14-28:91 Canned Corned Beef Hash AB-14-26:94 Canned Boned Chicken AB-14-27:91
- 11. Canned Corned Beef AB-14-30:91 12. Canned Ham, Cured AB-14-29:91 13. Complete Horse Feed Pellets AB-15-1:92
- 14. Canned Soups AB-14-10:92D 15. Infant Formula, Ready to Feed AB-16-1:93 16. Spices AB-14-12:95

- 17. Soy Sauce AB-14-03:94 18. Worcestershire Sauce AB-14-04:94

Application for inclusion on the above enumerated Acceptable Brand Lists for foods shall be made in writing and addressed to: Purchase Director, Food Unit, Department of Citywide Administrative Services, Division of Municipal Suppl Services, 1 Centre Street, 18th Floor, New York, NY 10007. (212) 669-4207.

j4-jy17

EQUIPMENT FOR DEPARTMENT OF SANITATION -In accordance with PPB Rules, Section 2.05(c)(3), an acceptable brands list will be established for the following

equipment for the Department of Sanitation: A. Collection Truck Bodies B. Collection Truck Cab Chassis

C. Major Component Parts (Engine, Transmission, etc.)

Applications for consideration of equipment products for inclusion on the acceptable brands list are available from: Vendor Relations, Department of Citywide Administrative Services, Division of Municipal Supply Services, 1 Centre Street, 18th Floor, New York, NY 10007. (212) 669-8610.

j4-jy17

OPEN SPACE FURNITURE SYSTEMS - CITYWIDE - In accordance with PPB Rules, Section 2.05(c)(3), an Acceptable Brands List, #AB-17W-1:99, has been established for open space furniture systems.

Application for consideration of product for inclusion on this acceptable brands list shall be made in writing and addressed to: Vendor Relations, Department of Citywide Administrative Services, Division of Municipal Supply Services, 1 Centre Street, 18th Floor, New York, NY 10007, (212) 669-8610.

j4-jy17

CORRECTION

CENTRAL OFFICE OF PROCUREMENT

■ SOLICITATIONS

Services (Other Than Human Services)

SOFTWARE MAINTENANCE – Sole Source – Available only from a single source - PIN# 2-0405-0001/2009 DUE 04-22-09 AT 11:00 A.M.

Use the following address unless otherwise specified in notice, to secure, examine or submit bid/proposal documents, vendor pre-qualification and other forms; specifications blueprints; other information; and for opening and reading of bids at date and time specified above.

Department of Correction, 17 Battery Place, 4th Floor New York, NY 10004. Arnold E. Martin (212) 487-7311.

m26-a1

DESIGN & CONSTRUCTION

■ SOLICITATIONS

Construction / Construction Services

LNCEA09MP, THE NEW YORK PUBLIC LIBRARY -LIBRARY SERVICES CENTER - Sole Source - Available only from a single source - PIN# 8502009LN0007P -DUE 04-07-09 AT 4:00 P.M. - The Department of Design and Construction intends to enter into a sole source contract with The New York Public Library for the above project LNCEA09MP. The contractor must have unique knowledge of the site, and must guarantee the assumption of all costs above the estimated cost of construction. Any firm which believes that it is also qualified to provide these services or would like to provide such services in the future is invited to indicate by letter to: Department of Design and Construction, 30-30 Thomson Avenue, 5th Floor, Long Island City, New York 11101. Steven Wong, Program Director, (718) 391-2550, wongs@ddc.nyc.gov

m25-31

RECONSTRUCTION OF COLLAPSED OR OTHERWISE DEFECTIVE SANITARY, COMBINED OR STORM SEWERS, FORCE MAINS, DRAINAGE FACILITIES AND APPURTENANCES ON AN EMERGENCY BASIS IN ALL BOROUGHS - Request for Qualifications – PIN# 8502009SE0031C – DUE 05-04-09 AT 4:00 P.M. – PROJECT NO: SEC-20004N.

• RECONSTRUCTION AND REPLACEMENT OF

BROKEN WATER MAINS ON EMERGENCY BASIS, SYSTEM WIDE - Request for Qualifications -PIN# 8502009WM0015C - DUE 05-04-09 AT 4:00 P.M. -PROJECT NO: GE-348.

Request pre-qualification forms, in person, Mr. Gurdip Saini, P.E., Assistant Commissioner, Infrastructure/Design, Department of Design and Construction, 30-30 Thomson Avenue, 3rd Floor, Long Island City, NY 11101.

Use the following address unless otherwise specified in notice, to secure, examine or submit bid/proposal documents, vendor pre-qualification and other forms; specifications/ blueprints; other information; and for opening and reading of bids at date and time specified above.

Department of Design and Construction, 30-30 Thomson Avenue, 3rd Floor, Long Island City, NY 11101. Raj Bhatt (718) 391-2205.

m25-31

AGENCY CHIEF CONTRACTING OFFICER

SOLICITATIONS

Construction / Construction Services

LNCA09BPC, NYPL-BATTERY PARK BRANCH - Sole Source – Available only from a single source –
PIN# 8502009LN0008P – DUE 04-07-09 AT 4:00 P.M. – The
Department of Design and Construction intends to enter into
a sole source contract with The New York Public Library (NYPL) for the above project. The contractor must have unique knowledge of the site, and must guarantee the assumption of all costs above the estimated cost of construction. Any firm which believes that it is also qualified to provide these services or would like to provide such services in the future is invited to indicate by letter to: Department of Design and Construction, 30-30 Thomson Avenue, 5th Floor, Long Island City, New York 11101. Steven Wong, Program Director, (718) 391-2550, wongs@ddc.nyc.gov

m25-31

EDUCATION

DIVISION OF CONTRACTS AND PURCHASING

SOLICITATIONS

Goods & Services

<code>DUNNAGE RACKS</code> – Competitive Sealed Bids – PIN# Z0991040 – DUE 04-22-09 AT 5:00 P.M. – The DOE is seeking to contract with a responsible vendor to provide DUNNAGE RACKS as described in the item specification. The estimated usage is 500 units per year. The resulting contract will be for a period of up to 2 years or a maxmium dollar amount of \$99,999.00. If after two years have elapsed the maximum dollar amount has not been reached the contract may be extended for an additional period of up to 180 days or until the maximum dollar amount of \$99,999.00 has been reached. The awarded vendor will deliver the items to the DOE Warehouse located at 44-36 Vernon Blvd., Long Island City, NY 11101, on occasion the vendor will deliver the items to individual schools, at no additional charge. The price quoted in this OMA must include all costs associated wit providing and delivering the items. If you cannot download this OMA, please send an e-mail to

VendorHotline@schools.nyc.gov with the OMA number and title in the subject. For all questions related to this OMA, please send an e-mail to eginsberg@schools.nyc.gov with the OMA's number and title in the subject line of your e-mail.

Bid opening: Thursday, April 23rd, 2009 at 11:00 A.M. There is a non-refundable fee of \$50.00, which is payable by all major credit cards.

Use the following address unless otherwise specified in notice, to secure, examine or submit bid/proposal documents, vendor pre-qualification and other forms; specifications/ blueprints; other information; and for opening and reading of bids at date and time specified above.

Department of Education, 65 Court Street, Room 1201

Brooklyn, NY 11201. Vendor Hotline (718) 935-2300

vendor hot line @schools.nyc.gov

☞ m30

THERM AND HOLD UNITS - Competitive Sealed Bids -PIN# Z1022040 - DUE 04-23-09 AT 5:00 P.M. - The DOE is seeking to contract with a responsible vendor to provide THERM and HOLD UNITS as described in the item specification. The estimated usage is 10 full size and 10 half size units per year. The resulting contract will be for a period of up to 2 years or a maximum dollar amount of \$99,999.00. If after two years have elapsed the maximum dollar amount has not been reached the contract may be extended for an additional period of up to 180 days or until the maximum dollar amount of \$99,999.00 has been reached. The awarded vendor will deliver the items to individual schools. The price quoted in this OMA must include all costs associated with providing and delivering the items. If you cannot download this OMA, please send an e-mail to

VendorHotline@schools.nyc.gov with the OMA number and title in the subject. For all questions related to this OMA, please send an e-mail to eginsberg@schools.nyc.gov with the OMA's number and title in the subject line of your e-mail.

Bid Opening: Friday, April 24th, 2009 at 11:00 A.M. There is a non-refundable fee of \$50.00, which is payable by all major

Use the following address unless otherwise specified in notice, to secure, examine or submit bid/proposal documents, vendor pre-qualification and other forms; specifications/ blueprints; other information; and for opening and reading of bids at date and time specified above. Department of Education, 65 Court Street, Room 1201

Brooklyn, NY 11201. Vendor Hotline (718) 935-2300 vendor hot line @schools.nyc.gov

☞ m30

ENVIRONMENTAL PROTECTION

BUREAU OF WATER SUPPLY ■ SOLICITATIONS

Services (Other Than Human Services)

CAT-380: YEAR-ROUND SNOW REMOVAL AND SANDING AND MAINTENANCE – Government to Government – PIN# 82609WS00035 – DUE 04-10-09 AT 4:00 P.M. – DEP intends to enter into an Agreement with Ulster County for CAT-380: YEAR-ROUND SNOW REMOVAL and SANDING and MAINTENANCE. The county shall perform and/or coordinate the performance of road maintenance activities on certain roads and bridges around the City's reservoirs in the County, except as shall be part of any state route, year-round, whenever necessary to provide reasonable passage and movement of vehicles over such roads and bridges in a safe manner, as required of the City by the City Administrative Code and the MOA. Any firm which believes it can also provide the required service is invited to so, indicate by letter which must be received no later than April 10th 2009, at 4:00 P.M., at: Department of Environmental Protection, Agency Chief Contracting Officer, 59-17 Junction Blvd., 17th Floor, Flushing, New York 11373. Debra Butlien (718) 595-3423, Dbutlien@dep.nyc.gov

m25-31

HEALTH AND HOSPITALS CORPORATION

The New York City Health and Hospitals Corporation is regularly soliciting bids for supplies and equipment at its Central Purchasing Offices, 346 Broadway, New York City, Room 516, for its Hospitals and Diagnostic and Treatment Centers. All interested parties are welcome to review the bids that are posted in Room 516 weekdays between 9:00 a.m. and 4:30 p.m. For information regarding bids and the bidding process, please call (212) 442-3863.

j1-d31

■ SOLICITATIONS

 $Goods \ \& \ Services$

REPLACEMENT OF BOILER VALVE – Competitive Sealed Bids – PIN# 231-09-115 – DUE 04-24-09 AT 10:00 A.M. – Provide service and installation of a new valve on a Murray Iron Works Boiler located at Woodhull Medical and Mental Health Center, 760 Broadway, Brooklyn, NY 11206. To request a bid package at no charge, e-mail akihiko.hirao@woodhullhc.nychhc.org

Mandatory site visit scheduled on Thursday, April 15, 2009 at 10:00 A.M. at Woodhull Medical and Mental Health Center, 760 Broadway, Rm. 1BC04, Brooklyn, NY 11206. Site visit will start no later than 10:16 A.M.

Use the following address unless otherwise specified in notice, to secure, examine or submit bid/proposal documents, vendor pre-qualification and other forms; specifications/ blueprints; other information; and for opening and reading of bids at date and time specified above.

North Brooklyn Health Network, 100 North Portland Avenue, Rm. C-32, Brooklyn, NY 11205.

Akihiko Hirao (718) 260-7684,

akihiko.hirao@woodhullhc.nychhc.org

WATER RECIRCULATION PUMP - Competitive Sealed Bids - PIN# 000041209033 - DUE 04-30-09 AT 3:00 P.M. -Please be advised that two pre-bid meetings/site tours are scheduled at Coler Memorial Hospital, 900 Main Street, Roosevelt Island, New York, NY 10044 on April 21, 2009 at 11:00 A.M. or April 22, 2009 at 11:00 A.M. in the North Board Room, 1st Floor, Room B1-65. Attendance is mandatory, if not bid will be disqualified.

Technical questions must be submitted in writing by mail or fax no later than five (5) calendar days before bid opening date to Starr Kollore. Fax (212) 318-5253. For bid results, please call after 4:00 P.M. at (212) 318-4260.

This bid requires trade licenses (where applicable) under Article 15A of the State of New York, M/WBE goals to be applied to these contracts.

Use the following address unless otherwise specified in notice, to secure, examine or submit bid/proposal documents, vendor pre-qualification and other forms; specifications/ blueprints; other information; and for opening and reading of bids at date and time specified above.

Coler-Goldwater Memorial Hospital, 1 Main Street, Roosevelt Island, New York, NY 10044. Starr Kollore (212) 318-4260, starr.kollore@nychhc.org

Construction Related Services

RE-BID: WATER TANK REFURBISHING (ROOF TOP) - Competitive Sealed Bids - PIN# 21-09-063A - DUE 04-21-09 AT 2:00 P.M. - Voluntary pre-bid meeting and site tour is scheduled for April 10, 2009 at 11:00 A.M. in the Purchasing Department, Nurses Residence Bldg. #4, Room 7SN1, Jacobi Medical Center, 1400 Pelham Pkwy., Bronx, NY

Use the following address unless otherwise specified in notice, to secure, examine or submit bid/proposal documents, vendor pre-qualification and other forms; specifications/blueprints; other information; and for opening and reading of bids at date and time specified above.

Jacobi Medical Center, Purchasing Dept., Nurses Residence
Bldg. #4, 1400 Pelham Parkway South, Room 7S13, Bronx,

NY 10461. Bob Gopalan (718) 918-3991, bob.gopalan@nbhn.net

☞ m30

HEALTH AND MENTAL HYGIENE

OFFICE OF OPERATIONS

SOLICITATIONS

Services (Other Than Human Services)

ASBESTOS, LEAD AND MOLD CONSULTING -Competitive Sealed Bids – PIN# 09OO023400R0X00 – DUE 04-28-09 AT 1:00 P.M. – An experienced vendor is needed by the Department of Health and Mental Hygiene to furnish all labor, materials and equipment necessary and required to perform project monitoring and air and bulk sampling and analysis for asbestos, lead, and mold in accordance with all Local, State and Federal Laws, Rules and Regulations applicable to the work. The period of work for this contract shall commence upon written notice to proceed from the Commissioner of the DOHMH and continue for SIXTY (60) MONTHS or such previous time when the monies allocated for the work are exhausted. BIDS will be available for pick up starting March 30, 2009, at the address listed below, between the hours of 9:00 A.M. to 4:00 P.M. Please note Faxed/E-Mail Bids will not be accepted.

Use the following address unless otherwise specified in notice, to secure, examine or submit bid/proposal documents, vendor pre-qualification and other forms; specifications/ blueprints; other information; and for opening and reading of bids at date and time specified above. Health and Mental Hygiene, 125 Worth Street, Room 1012 New York, NY 10013. Amina Velazquez (212) 788-5309

avelazqu@health.nyc.gov ACCO, 93 Worth Street, Room 812, New York, NY 10013.

HOMELESS SERVICES

OFFICE OF CONTRACTS AND PROCUREMENT

■ SOLICITATIONS

Human / Client Service

TRANSITIONAL RESIDENCES FOR HOMELESS/ DROP-IN CENTERS – Competitive Sealed Proposals – Judgment required in evaluating proposals - PIN# 071-00S-003-262Z – DUE 06-25-10 AT 10:00 A.M. -The Department of Homeless Services is soliciting proposals from organizations interested in developing and operating transitional residences for homeless adults and families including the Neighborhood Based Cluster Residence and drop-in centers for adults. This is an open-ended solicitation; there is no due date for submission.

Use the following address unless otherwise specified in notice, to secure, examine or submit bid/proposal documents, vendor pre-qualification and other forms; specifications/ blueprints; other information; and for opening and reading of bids at date and time specified above

Department of Homeless Services, 33 Beaver Street 13th Floor, New York, NY 10004. Marta Zmoira (212) 361-0888, mzmoira@dhs.nyc.gov

j12-24

HOUSING AUTHORITY

■ SOLICITATIONS

Construction / Construction Services

REPLACEMENT OF STEAM CONTROL ZONE VALVE STATIONS – Competitive Sealed Bids – PIN# HE9000022 – DUE 04-13-09 AT 10:00 A.M. – Bid documents are available Monday through Friday, 9:00 A.M. to 4:00 P.M., for a \$25.00 fee in the form of a money order or certified check made payable to NYCHA.

Use the following address unless otherwise specified in notice, to secure, examine or submit bid/proposal documents, vendor pre-qualification and other forms; specifications/

blueprints; other information; and for opening and reading of bids at date and time specified above.

Housing Authority, 90 Church Street, 11th Floor, New York, NY 10007. Gloria Guillo, MPA, CPPO, (212) 306-3121, gloria.guillo@nycha.nyc.gov

☞ m30-a3

REPLACEMENT OF FIRE ALARM SYSTEM AT PATTERSON HOUSES (CHILDREN CENTER) – Competitive Sealed Bids – PIN# EL8016510 – DUE 04-13-09

AT 10:30 A.M. - Bid documents are available Monday through Friday, 9:00 A.M. to 4:00 P.M., for a \$25.00 fee in the form of a money order or certified check made payable to

Use the following address unless otherwise specified in notice, to secure, examine or submit bid/proposal documents, vendor pre-qualification and other forms; specifications/blueprints; other information; and for opening and reading of bids at date and time specified above.

Housing Authority, 90 Church Street, 11th Floor, New York, NY 10007, Gloria Guillo, MPA, CPPO, (212) 306-3121,

☞ m30-a3

HUMAN RESOURCES ADMINISTRATION

gloria.guillo@nycha.nyc.gov

AWARDS

Services (Other Than Human Services)

MESSENGER TRUCK SERVICES – Competitive Sealed Bids – PIN# 069093100004 – AMT: \$141,900.00 – TO: US Pack Courier Service Corp., 350 5th Avenue, Suite 2704, New York, NY 10118.

OFFICE OF MANAGEMENT AND BUDGET

■ AWARDS

Goods & Services

NYS 2008 AGGREGATE PURCHASE INITIATIVE -Intergovernmental Purchase – PIN# 002-09-0198238 – AMT: \$601,378.00 – TO: Hewlett Packard Company, 10810 Farnam Drive, Omaha, NE 68154. Suppliers wishing to be considered for a contract with the Office of General Services of New York State are advised to contact the Procurement Services Group, Corning Tower Room 3711, Empire State Plaza, Albany, NY 12242 or by phone: 518-474-6717.

PARKS AND RECREATION

CONTRACT ADMINISTRATION

■ SOLICITATIONS

Construction / Construction Services

RECONSTRUCTION OF THE PLAYGROUND (THE PEARLY GATES) AND COURT AREA – Competitive Sealed Bids – PIN# 8462009X170C01 – DUE 04-30-09 AT 10:30 A.M. – Located at the corner of Tratman and Saint Peter's Avenues, The Bronx, known as Contract #X170-508M. Vendor Source ID#: 58924.

This procurement is subject to participation goals for MBEs and/or WBEs as required by Local Law 129 of 2005. This contract is part of a multi-agency pilot program in which the City's Standard Construction Contract provisions concerning delay damages have been revised altering the allocation of the risk of project delays, to allow contractors appropriate compensation for certain delays that are reasonably considered to be the City's responsibility.

Bid documents are available for a fee of \$25.00 in the Blueprint Room, Room #64, Olmsted Center, from 8:00 AM to 3:00 PM. The fee is payable by company check or money order to the City of NY, Parks and Recreation. A separate check/money order is required for each project. The Company name, address and telephone number as well as the project contract number must appear on the check/money order. Bidders should ensure that the correct company name,

address, telephone and fax numbers are submitted by your company/messenger service when picking up bid documents.

Use the following address unless otherwise specified in notice, to secure, examine or submit bid/proposal documents, vendor pre-qualification and other forms; specifications/ blueprints; other information; and for opening and reading of bids at date and time specified above.

Parks and Recreation, Olmsted Center, Room 64 Flushing Meadows Corona Park, Flushing, NY 11368. Juan Alban (718) 760-6771, Juan.Alban@parks.nyc.gov Olmsted Center, Room 5, Design Conference Room

☞ m30

CONSTRUCTION OF EXHIBIT SPACE IN THE VISITOR'S CENTER IN CONFERENCE HOUSE PARK – Competitive Sealed Bids – PIN# 8462009R006C01 – DUE 04-30-09 AT 10:30 A.M. – Staten Island,

Flushing Meadows Corona Park, Flushing, NY 11368.

known as Contract #R006-106MA1.
Vendor Source ID#: 58925.

• RECONSTRUCTION OF THE BOARDWALK — Competitive Sealed Bids – PIN# 8462009Q162C01 – DUE 04-30-09 AT 10:30 A.M. - Located between Beach 9th and Beach 126th Streets at the Rockaways, Queens, known as Contract #Q162-109M. Vendor Source ID#: 58939. This contract is subject to Apprenticeship program

requirements.

A pre-bid meeting is schedule for Tuesday, April 14, 2009 at 1:00 P.M. at the Olmsted Center, Design Conference Room.

■ RECONSTRUCTION OF THE BOARDWALK AT CONEY ISLAND BEACH — Competitive Sealed Bids — PIN# 8462009B169C01 — DUE 04-30-09 AT 10:30 A.M. — Located South of Surf Avenue and Brightwater Court, between 37th and Corbin Place Breeklyne between 37th and Corbin Place, Brooklyn, known as Contract #B169-309M. Vendor Source ID#: 58940. This contract is subject to Apprenticeship program

A pre-bid meeting is schedule for Tuesday, April 14, 2009 at 1:00 P.M. at the Olmsted Center, Design Conference Room.

These procurements are subject to participation goals for MBEs and/or WBEs as required by Local Law 129 of 2005.

Bid documents are available for a fee of \$25.00 in the Blueprint Room, Room #64, Olmsted Center, from 8:00 A.M. of 3:00 P.M. The fee is payable by company check or money order to the City of NY, Parks and Recreation. A separate check/money order is required for each project. The Company name, address and telephone number as well as the project contract number must appear on the check/money order. Bidders should ensure that the correct company name, address tolophone and fax numbers are submitted by your address, telephone and fax numbers are submitted by your company/messenger service when picking up bid documents.

Use the following address unless otherwise specified in notice, to secure, examine or submit bid/proposal documents, vendor pre-qualification and other forms; specifications/ blueprints; other information; and for opening and reading of bids at date and time specified above.

Parks and Recreation, Olmsted Center, Room 64

Flushing Meadows Corona Park, Flushing, NY 11368. Juan Alban (718) 760-6771, Juan Alban@parks.nyc.gov Olmsted Center, Room 5, Design Conference Room Flushing Meadows-Corona Park, Flushing, NY 11368.

REVENUE AND CONCESSIONS

■ SOLICITATIONS

 $Services\ (Other\ Than\ Human\ Services)$

RENOVATION, OPERATION, AND MAINTENANCE OF THREE (3) SNACK BARS – Competitive Sealed Proposals – Judgment required in evaluating proposals - PIN# X39-SBS – DUE 04-13-09 AT 3:00 P.M. – Located at Orchard Beach, Pelham Bay Park, Bronx. TELECOMMUNICATION DEVICE FOR THE DEAF (TDD)

212-504-4115

Use the following address unless otherwise specified in notice, to secure, examine or submit bid/proposal documents, vendor pre-qualification and other forms; specifications/ blueprints; other information; and for opening and reading of bids at date and time specified above.

Parks and Recreation, The Arsenal-Central Park
830 Fifth Avenue, Room 407, New York, NY 10021.

Alexander Han (212) 360-1397, alexander.han@parks.nyc.gov

m20-a2

OPERATION OF A MODEL SAILBOAT RENTAL SERVICE - Competitive Sealed Proposals - Judgment

required in evaluating proposals - PIN# M10-15-SLB -DUE 05-01-09 AT 3:00 P.M. - At Conservatory Waters, Central Park, Manhattan.

Parks will hold a proposer meeting on Friday, April 17, 2009 at 11:00 A.M. at the proposal concession site, which is located adjacent to the Conservatory Waters sailboat pond inside Central Park at about East 74th Street

TELECOMMUNICATION DEVICE FOR THE DEAF (TDD) 212-504-4115

Use the following address unless otherwise specified in notice, to secure, examine or submit bid/proposal documents, vendor pre-qualification and other forms; specifications/ blueprints; other information; and for opening and reading of bids at date and time specified above.

Parks and Recreation, The Arsenal-Central Park 830 Fifth Avenue, Room 407, New York, NY 10021. Eve Mersfelder (212) 360-3407, eve.mersfelder@parks.nyc.gov

DEVELOPMENT, MAINTENANCE, AND OPERATION OF AN INDOOR TENNIS CONCESSION - Competitive Sealed Proposals - Judgment required in evaluating proposals - PIN# M10-IT - DUE 05-04-09 AT 3:00 P.M. - At Central Park

TELECOMMUNICATION DEVICE FOR THE DEAF (TDD) 212-504-4115

Use the following address unless otherwise specified in notice, to secure, examine or submit bid/proposal documents, vendor pre-qualification and other forms; specifications/ blueprints; other information; and for opening and reading of bids at date and time specified above.

Parks and Recreation, The Arsenal-Central Park
830 Fifth Avenue, Room 407, New York, NY 10021.

Glenn Kaalund (212) 360-1397, glenn.kaalund@parks.nyc.gov

m19-a1

OPERATION AND MAINTENANCE OF A FERRY

SERVICE – Competitive Sealed Proposals – Judgment required in evaluating proposals - PIN# M5-E-M – DUE 04-30-09 AT 1:00 P.M. – At Gangway Six in Battery Park, Manhattan.

Interested proposers are encouraged to attend the on-site proposer meeting and site tour on Monday, April 13, 2009 at 11:00 A.M. We will be meeting at the proposed concession site, which is located at Gangway Six, west of Castle Clinton, off the promenade of Battery Park, Manhattan. We will be meeting inside Battery Park on the promenade, in front of

TELECOMMUNICATION DEVICE FOR THE DEAF (TDD) 212-504-4115.

Use the following address unless otherwise specified in notice, to secure, examine or submit bid/proposal documents, vendor pre-qualification and other forms; specifications/

blueprints; other information; and for opening and reading of bids at date and time specified above.

Parks and Recreation, The Arsenal-Central Park
830 Fifth Avenue, Room 407, New York, NY 10021.

Gabrielle Ohayon (212) 360-1397, gabrielle.ohayon@parks.nyc.gov

m27-a9

SCHOOL CONSTRUCTION AUTHORITY

CONTRACT ADMINISTRATION

■ SOLICITATIONS

Construction / Construction Services

FLOOD ELIMINATION AND REPAIR STAIRWELL -Competitive Sealed Bids – PIN# SCA09-004456-1 – DUE 04-13-09 AT 10:00 A.M. – Stevenson H.S. (Bronx) Flood Elimination and Repair Stairwells. Project Range: \$2,230,000.00 to \$2,352,000.00. Non-refundable bid document charge: \$100.00, certified check or money order only. Make payable to the New York City School Construction Authority.
Bidders must be pre-qualified by the SCA.

INTERNET PROTOCOL DIGITAL VIDEO

SURVEILLANCE – Competitive Sealed Bids – PIN# SCA09-12603D-1 – DUE 04-15-09 AT 11:30 A.M. -Six Various Schools in Manhattan, Internet Protocol Digital Video Surveillance. Project Range: \$1,650,000.00 to \$1,733,000.00. Non-refundable bid document charge: \$100.00, York City School Construction Authority. Bidders must be pre-qualified by the SCA.

Use the following address unless otherwise specified in notice, to secure, examine or submit bid/proposal documents, vendor pre-qualification and other forms; specifications/ blueprints; other information; and for opening and reading of bids at date and time specified above.

School Construction Authority, 30-30 Thomson Avenue Long Island City, NY 11101. Anthony Largie (718) 752-5842 alargie@nycsca.org

FLOOR RECONSTRUCTION - Competitive Sealed Bids -PIN# SCA09-12382D-1 – DUE 04-15-09 AT 11:00 A.M. – PS 213 (Brooklyn). Project Range: \$1,060,000.00 to \$1,121,000.00. Non-refundable bid document charge: \$100.00, certified check or money order only. Make payable to the New York City School Construction Authority. Bidders must be pre-qualified by the SCA.

Use the following address unless otherwise specified in notice, to secure, examine or submit bid/proposal documents, vendor pre-qualification and other forms; specifications blueprints; other information; and for opening and reading of bids at date and time specified above.

School Construction Authority, 30-30 Thomson Avenue
Long Island City, NY 11101. Kevantae Idlett (718) 472-8360

kidlett@nycsca.org

m25-31

IP SURVEILLANCE CAMERA – Competitive Sealed Bids – PIN# SCA09-12291D-1 – DUE 04-14-09 AT 10:00 A.M. – Project Range: \$2,580,000.00 to \$2,713,000.00. NYC School Construction Authority, Plans Room Window, Room #1046, 30-30 Thomson Avenue, 1st Floor, Long Island City, New York 11101. Non-refundable bid document charge: \$100.00, certified check or money order only. Make payable to the New York City School Construction Authority. Bidders must be pre-qualified by the SCA.

Use the following address unless otherwise specified in notice, to secure, examine or submit bid/proposal documents, vendor pre-qualification and other forms; specifications/ blueprints; other information; and for opening and reading of bids at date and time specified above.

School Construction Authority, 30-30 Thomson Avenue Long Island City, NY 11101. Stacia Edwards (718) 752-5849 sedwards@nycsca.org

m26-a1

IP SURVEILLANCE CAMERA - Competitive Sealed Bids· PIN# SCA09-12295D-1 = DUE 04-13-09 AT 2:30 P.M. Project Range: \$1,950,000.00 to \$2,052,000.00. Nonrefundable bid document charge: \$100.00, certified check or money order only. Make payable to the New York City School Construction Authority. Bidders must be pre-qualified by the

Use the following address unless otherwise specified in notice, to secure, examine or submit bid/proposal documents, vendor pre-qualification and other forms; specifications/blueprints; other information; and for opening and reading of bids at date and time specified above.

School Construction Authority, 30-30 Thomson Avenue Long Island City, NY 11101. Stacia Edwards (718) 752-5849 sedwards@nycsca.org

m25-31

GYMNASIUM UPGRADE - Competitive Sealed Bids -PIN# SCA09-12371D-1 - DUE 04-14-09 AT 10:30 A.M. -Hillcrest High School (Queens). Project Range: \$1,870,000.00 to \$1,970,000.00. Non-refundable bid document charge: \$100.00, certified check or money order only. Make payable to the New York City School Construction Authority. Bidders must be pre-qualified by the SCA.

Use the following address unless otherwise specified in notice, to secure, examine or submit bid/proposal documents, vendor pre-qualification and other forms; specifications/ blueprints; other information; and for opening and reading of bids at date and time specified above.

School Construction Authority, 30-30 Thomson Avenue Long Island City, NY 11101. Rookmin Singh (718) 752-5843 rsingh@nycsca.org

EXTERIOR MASONRY/ELECTRICAL SYSTEMS -Competitive Sealed Bids – PIN# SCA09-12191D-1 – DUE 04-13-09 AT 10:00 A.M. – Project Range: \$2,740,000.00 to \$2,890,000.00. Non-refundable bid document charge: \$100.00, certified check or money order only. Make payable to the New York City School Construction Authority. Bidders must be pre-qualified by the SCA.

Use the following address unless otherwise specified in notice, to secure, examine or submit bid/proposal documents, vendor pre-qualification and other forms; specifications/ blueprints; other information; and for opening and reading of

bids at date and time specified above. School Construction Authority, 30-30 Thomson Avenue Long Island City, NY 11101. Stacia Edwards (718) 752-5849 sedwards@nycsca.org

m25-31

ELECTRICAL SYSTEMS - Competitive Sealed Bids -PIN# SCA09-12475D-1 – DUE 04-16-09 AT 11:30 A.M. – PS 112 (Bronx). Project Range: \$1,140,000.00 to

• REINFORCING SUPPORT ELEMENTS Competitive Sealed Bids – PIN# SCA09-12445D-1 – DUE 04-16-09 AT 2:30 P.M. - Health Professions and Human Services High School (Manhattan). Project Range: \$1,440,000.00 to \$1,520,000.00.

Non-refundable bid documents charge: \$100.00, certified check or money order. Make checks payable to the New York City School Construction Authority. Bidders must be prequalified by the SCA.

Use the following address unless otherwise specified in notice, to secure, examine or submit bid/proposal documents, vendor pre-qualification and other forms; specifications/ blueprints; other information; and for opening and reading of

bids at date and time specified above.
School Construction Authority, 30-30 Thomson Avenue
Long Island City, NY 11101. Rookmin Singh (718) 752-5843 rsingh@nycsca.org

☞ m30-a3

EXTERIOR MASONRY, PARAPETS AND ROOFS – Competitive Sealed Bids – PIN# SCA09-12220D-1 – DUE 04-16-09 AT 11:00 A.M. – School of the Future at MD Bacon, Exterior Masonry, Parapets and Roofs. Project Range: \$1,850,000.00 to \$1,950,000.00. Non-refundable bid document charge: \$100.00, certified check or money order only. Make payable to the New York City School Construction Authority. Bidders must be pre-qualified by the SCA.

Use the following address unless otherwise specified in notice, to secure, examine or submit bid/proposal documents, vendor pre-qualification and other forms; specifications/ blueprints; other information; and for opening and reading of bids at date and time specified above.

School Construction Authority, 30-30 Thomson Avenue Long Island City, NY 11101. Anthony Largie (718) 752-5842 alargie@nycsca.org m27-a2

IP SURVEILLANCE CAMERA – Competitive Sealed Bids – PIN# SCA09-12296D-1 – DUE 04-13-09 AT 12:30 P.M. – Four (4) Various Schools (Staten Island/Brooklyn). Project Range: \$1,250,000.00 to \$1,315,000.00. Non-refundable bid document charge: \$100.00, certified check or money order only. Make checks payable to the New York City School Construction Authority. Bidders must be pre-qualified by the

Use the following address unless otherwise specified in notice, to secure, examine or submit bid/proposal documents, vendor pre-qualification and other forms; specifications/ blueprints; other information; and for opening and reading of

bids at date and time specified above. School Construction Authority, 30-30 Thomson Avenue Long Island City, NY 11101. Stephanie Lyle (718) 752-5854, slyle@nycsca.org

m30-a3

TAMICKA

DEBORAH

52366

52366

S

Α

\$44691.0000

\$44691.0000

BUREAU OF CONTRACTS AND SERVICES

■ SOLICITATIONS

Construction / Construction Services

REMOVE AND INSTALL FLOORS - Competitive Sealed Bids – PIN# SCA09-12383D-1 – DUE 04-16-09 AT 3:00 P.M. – PS 273 (Brooklyn). Project Range: \$980,000.00 -\$1,040,000.00. Non-refundable bid document charge: \$100.00,

PAYNE

PRIDE

certified check or money order only. Make payable to the New York City School Construction Authority. Bidders must be pre-qualified by the SCA.

Use the following address unless otherwise specified in notice, to secure, examine or submit bid/proposal documents, vendor pre-qualification and other forms; specifications/ blueprints; other information; and for opening and reading of

bids at date and time specified above. School Construction Authority, 30-30 Thomson Avenue Long Island City, NY 11101. Lily Persaud (718) 752-5852 lpersaud@nycsca.org

☞ m30-a3

ELECTRICAL SYSTEMS UPGRADE – Competitive Sealed Bids – PIN# SCA09-12186D-1 – DUE 04-13-09 AT 11:00 A.M. – J.H.S. 232 (Brooklyn). Project Range: \$1,180,000.00 to \$1,250,000.00. Non-refundable bid document charge: \$100.00, certified check or money order only. Make payable to the New York City School Construction Authority. Bidders must be pre-qualified by the SCA.

Use the following address unless otherwise specified in notice, to secure, examine or submit bid/proposal documents, vendor pre-qualification and other forms; specifications/ blueprints; other information; and for opening and reading of

bids at date and time specified above. School Construction Authority, 30-30 Thomson Avenue Long Island City, NY 11101. Lily Persaud (718) 752-5852 lpersaud@nycsca.org

m25-31

TRIBOROUGH BRIDGE & TUNNEL AUTHORITY

SOLICITATIONS

Goods

 ${\bf GM}$ AUTO AND TRUCK PARTS – Competitive Sealed Bids – PIN# OP1418000000 – DUE 04-14-09 AT 3:00 P.M.

Use the following address unless otherwise specified in notice, to secure, examine or submit bid/proposal documents, vendor pre-qualification and other forms; specifications/ blueprints; other information; and for opening and reading of

bids at date and time specified above.

Triborough Bridge and Tunnel Authority, 3 Stone Street,
Bid Suite. Victoria Warren (646) 252-6101, vprocure@mtabt.org

☞ m30

SPECIAL MATERIALS

HOUSING PRESERVATION & DEVELOPMENT

NOTICE

OFFICE OF PRESERVATION SERVICES CERTIFICATION OF NO HARASSMENT UNIT

REQUEST FOR COMMENT ON APPLICATION FOR CERTIFICATION OF NO HARASSMENT PURSUANT TO LOCAL LAW 19 OF 1983

DATE OF NOTICE: March 27, 2009

OCCUPANTS, FORMER OCCUPANTS AND OTHER INTERESTED PARTIES OF TO:

Address Application # **Inquiry Period**

3 Hamilton Terrace, Manhattan 19/09 255 West 21st Street, Manhattan 20/09 256 West 97th Street, Manhattan 21/09 March 3, 2006 to Present March 3, 2006 to Present March 12, 2006 to Present 256 West 97th Street, Mannattan a/k/a 256-258 West 97th Street 2651 Broadway, Manhattan a/k/a 230 West 101st Street 875 Park Avenue, Manhattan 22/09 March 12, 2006 to Present 23/09 March 13, 2006 to Present

The Department of Housing Preservation and Development has received an application for a certification that during the inquiry period noted for the premises above, that \underline{no} harassment has occurred at such premises in the form of threats, use of physical force, deprivation of essential services such as heat, water, gas or electric, or by any other conduct intended to cause persons to vacate the premises or waive rights related to their occupancy. Upon the issuance of a Certification, an owner can legally convert the premises to non-single room occupancy use.

Comments as to whether harassment has occurred at the premises should be submitted to the Anti-Harassment Unit, 100 Gold Street, 3rd Floor, New York, NY 10038, by letter postmarked not later than 30 days from the date of this notice or by an in-person statement made within the same period. To schedule an appointment for an in-person statement call (212) 863-8272.

INCREASE

INCREASE

m27-a6

02/11/09

02/11/09

YES

YES

LATISHA 52366 02/11/09 REED \$44691.0000 INCREASE CHANGES IN PERSONNEL RODRIGUEZ CRYSTAL М 52366 \$44691.0000 INCREASE YES 02/11/09 02/11/09 ROLAND GIZELLE K 52366 \$44691.0000 INCREASE YES INCREASE 02/11/09 ROSADO NATALIA 52366 \$44691.0000 YES ADMIN FOR CHILDREN'S SVCS SAFFREY GEORGIA O 02/11/09 52366 \$44691.0000 INCREASE YES FOR PERIOD ENDING 02/20/09 SAHADEO 12/31/08 YASHWANT 60910 \$24.0700 APPOINTED NO SAKA OLUSHOLA O 52366 \$44691.0000 INCREASE YES 02/11/09 TITLE SANCHEZ RESTGNED 01/17/09 RENDA Α 52366 \$44691.0000 NO NUM EFF DATE NAME SALARY ACTION PROV 02/11/09 SAUNDERS KEYONA M 52366 \$44691.0000 INCREASE YES MCINTOSH ESTELLE 52633 \$65468.0000 DECREASE 01/20/09 NO SAUNDERS MARCELLA B 02/01/09 52366 \$47655.0000 RESIGNED YES \$44691.0000 RESIGNED 02/07/09 MOCLAIRE EILEEN 52366 YES 02/08/09 SAVARESE RONALD J 91212 \$32399.0000 APPOINTED NO MIGUELIN INCREASE 12/09/07 MONTERO 56056 \$32889.0000 YES SCOTT TANYA т 52313 \$59563.0000 INCREASE YES 07/22/07 MORENCY GERARD 91212 \$33695.0000 APPOINTED NO 02/08/09 NAUREEN K 52366 01/26/09 SHAIKH \$41151.0000 TERMINATED NO NOREEN APPOINTED YES 02/08/09 MULVANERTY 10032 \$115000.0000 R STMMONS 02/11/09 KIM s 52366 \$44691.0000 INCREASE YES 02/11/09 O'CONNOR JENNIFER M 52366 \$44691.0000 INCREASE YES 02/11/09 SISKO ROBERT G 1002A \$76570.0000 RESIGNED YES KENTNIA R \$44691.0000 INCREASE YES 02/11/09 OLIVERO 52366 ROBERT SISKO G 12627 \$63301.0000 RESIGNED NO 02/11/09 52370 \$65771.0000 RESIGNED 01/30/09 OWUSU KWAKU YES SMITH RHEA L 52366 \$44691.0000 INCREASE YES 02/11/09 OWUSU KWAKU 52367 \$53046.0000 RESIGNED NO 01/30/09 \$31614.0000 SOMAI SHEW P 70810 APPOINTED NO 12/03/08

THOMAS	MEREDITH R	30087	\$49169.0000	INCREASE	YES	12/21/08	CHARLES	VICTOR D	52316	\$60063.0000	INCREASE	NO	02/01/09
TIMMINS	ROBERT E	52366	\$44691.0000	INCREASE	YES	02/11/09	CHOUDHURY	MUSADDEQ A	10104	\$28368.0000	APPOINTED	NO	01/25/09
VELEZ	SAMANTHA L	52366	\$44691.0000	INCREASE	YES	02/11/09	COCCARO	VENECIA A	10104	\$30603.0000	APPOINTED	NO	02/01/09
WALDRON	TASHARA N	52366	\$42972.0000	RESIGNED	YES	09/27/08	COLEMAN	SARA E	52314	\$39585.0000	RESIGNED	NO	01/02/09
WHIGHAM	TERRENCE	91212	\$37259.0000	INCREASE	NO	02/08/09	COPPEX	GINETTE L	52316	\$46500.0000	INCREASE	YES	02/01/09
WHITAKER	PATRICIA K	52366	\$44691.0000	INCREASE	YES	02/11/09	COSTLEY	CHARLES G	31118	\$56064.0000	RESIGNED	NO	01/22/09
WHITE	AMY Y	52366	\$44691.0000	INCREASE	YES	02/11/09	COWELL	ANNAKAY 0	52314	\$34635.0000	APPOINTED	YES	02/01/09
WILLIAMS	CELENA A	52366	\$44691.0000	INCREASE	YES	02/11/09	CROSBY	SHIIA	10104	\$35194.0000	APPOINTED	NO	01/29/09
WILLIAMS	JAMAL D	52366	\$44691.0000	INCREASE	YES	02/11/09	CUEVAS	LUCAS	52316	\$46500.0000	INCREASE	YES	02/01/09
WILLIAMS	LATISHA B	52366	\$44691.0000	INCREASE	YES	02/11/09	CUNNINGHAM	ROBERT	52316	\$54500.0000	INCREASE	NO	02/01/09
WILLIAMS	TANYA E	52366	\$44691.0000	INCREASE	YES	02/11/09	DEJESUS	GINA M	30080	\$33717.0000	APPOINTED	NO	02/08/09
WILSON	JEROME J	52366	\$44691.0000	INCREASE	YES	02/11/09	DEL VALLE	ABRAHAM	80609	\$33322.0000	INCREASE	NO	02/08/09
WILSON	LAVERNE D	52366	\$44691.0000	INCREASE	YES	02/11/09	DELAJ	AJET	52314	\$34635.0000	APPOINTED	YES	02/01/09
WOODS	TANEQUA S	52366	\$44691.0000	INCREASE	YES	02/11/09	DELERME	EBONY F		\$28368.0000	APPOINTED	NO	01/25/09
WOODY	VANISHA C		\$44691.0000	INCREASE	YES	02/11/09	DEMORIZI	NILSA	10104	\$32623.0000	APPOINTED	NO	01/25/09
WRIGHT	KANTRA K		\$45822.0000	RESIGNED	NO	02/03/09	DIMINO	LISA	12627	\$63301.0000	INCREASE	YES	02/08/09
WU	SUXIAN	52366	\$44691.0000	INCREASE	YES	02/11/09	DONNO	FRANK	95679	\$138498.0000	RESIGNED	YES	02/01/09
ZHINDON	MIGUEL A	20246	\$34614.0000	DECREASE	YES	12/14/08	DONNO	FRANK	10026	\$66672.0000	RESIGNED	NO	02/01/09
							DURANT	PHILLIP	70810	\$32879.0000	APPOINTED	YES	11/23/08
			OF SOCIAL SERVIC				DURNEY	MARY	10026	\$115000.0000	INCREASE	NO	01/04/09
		FOR PERI	OD ENDING 02/20/	09			DURRANT	ЈОУ Н		\$46500.0000	INCREASE	YES	02/01/09
		TITLE					EBINUM	ABIGAIL	52314	\$39520.0000	RESIGNED	YES	01/04/09
NAME		NUM	SALARY	ACTION	PROV	EFF DATE	EDWARDS ESCAMILLE	DURON	70810	\$35350.0000	APPOINTED	NO	01/11/09 11/30/08
AARON	MARJORIE	10026	\$88465.0000	INCREASE	NO	02/01/09	EVANS	MADELEIN T TIFFANY C		\$71033.0000 \$52617.0000	INCREASE INCREASE	YES YES	02/08/09
ABE	BABATUND	52312	\$53908.0000	INCREASE	YES	02/03/08	EVANS	TIFFANY C		\$48227.0000	APPOINTED	NO	02/08/09
ABEGUNDE	RUFUS O	40502	\$52223.0000	INCREASE	YES	07/27/08	EZEFILI	IYEKEZE A		\$52223.0000	APPOINTED	NO	12/14/08
ADEOSUN	ADERONKE O	52314	\$32338.0000	APPOINTED	YES	02/01/09	EZROKH	ALEXANDE	52304	\$40745.0000	INCREASE	NO	09/28/08
ALEXANDER	SHAWNEEQ L	52316	\$46500.0000	INCREASE	YES	02/01/09	FANN	LATISHA M		\$35874.0000	DECREASE	NO	04/13/08
ALEXIS	MARIE B	52613	\$47623.0000	APPOINTED	NO	02/13/09	FEDEE	ROSENDA	52316	\$46500.0000	INCREASE	YES	02/01/09
ALI	CLIFF J	52314	\$34635.0000	APPOINTED	YES	02/01/09	FELLOWS	RICHARD	70810	\$29901.0000	APPOINTED	NO	06/24/07
AMBROSE	MATTHEW	95667	\$86070.0000	RESIGNED	YES	08/10/08	FLAHARTY	EVELYN	52314	\$34635.0000	APPOINTED	YES	02/01/09
ANDINO	ANGELA M		\$33928.0000	APPOINTED	NO	01/25/09	FORBES-GEORGE	CANDACE T		\$53908.0000	PROMOTED	NO	02/08/09
APARA	STEVE S		\$28368.0000	APPOINTED	NO	01/25/09	FRASER	YOLANDE A		\$46500.0000	INCREASE	YES	02/01/09
ARRIAGA	JACQUELI	52304	\$32338.0000	APPOINTED	YES	02/01/09	FUSCO	ROCCO A	40517	\$65182.0000	APPOINTED	YES	02/08/09
ARROYO	MARISA	31118	\$53908.0000	INCREASE	NO	02/08/09	GADDY	VIVIAN	31118	\$53908.0000	PROMOTED	NO	02/08/09
ATALIEDE	JACQUELI	10104	\$28368.0000	APPOINTED	NO	01/25/09	GARCIA	MONIQUE	52311	\$44291.0000	RETIRED	NO	01/10/09
AVILA	IDALIA	52314	\$34635.0000	APPOINTED	YES	02/01/09	GBEMUDU	ALEXANDE U	52313	\$59563.0000	INCREASE	YES	02/01/09
BABATUNDE	FUNMILOL T		\$28368.0000	APPOINTED	NO	01/25/09	GOLD	LAWRENCE M	30080	\$33675.0000	APPOINTED	NO	02/08/09
BAILEY	GWENDOLY M	30080	\$33717.0000	APPOINTED	NO	02/08/09	GOODWIN	JENNIFER A	52316	\$46500.0000	INCREASE	YES	02/08/09
BAILEY	LATONYA M		\$28368.0000	APPOINTED	NO	01/25/09	GRIFFITH	CAROL	12627	\$63301.0000	INCREASE	YES	02/08/09
BALDE	ADAMA	52314	\$34635.0000 \$42510.0000	APPOINTED	YES	02/01/09	HALL	MICHAEL A	30080	\$29319.0000	APPOINTED	NO	02/08/09
BARNES	RONEISHA T WALTER E		•	INCREASE	YES YES	02/01/09	HARDING	RALPH	13621	\$73467.0000	INCREASE	YES	02/08/09
BARTSCH BATOV	WALTER E OLGA	13631	\$42000.0000 \$59702.0000	RESIGNED INCREASE	NO	01/31/09 02/10/08	HARRIS	KARREN M		\$32338.0000	APPOINTED	YES	02/01/09
BELTRE	JASON	52314	\$34635.0000	APPOINTED	YES	02/10/08	HARRIS	VERA J		\$62105.0000	RETIRED	YES	01/01/09
BEZUGLY	YELENA	13620	\$31955.0000	APPOINTED	NO	02/01/09	HARRIS	VERA J		\$47744.0000	RETIRED	NO	01/01/09
BOGDAN	ANATOLIY N		\$33632.0000	APPOINTED	NO	02/01/09	HARRISON	KARLA	52314	\$32338.0000	APPOINTED	YES	02/01/09
BONICA	WILLERMI	10104	\$32623.0000	APPOINTED	NO	01/25/09	HART	ANGELINA E		\$53908.0000	PROMOTED	NO	02/13/09
BRADLEY		52613	\$47623.0000	APPOINTED	NO	10/05/08	HEYLIGER	ALICIA	10124	\$42510.0000	INCREASE	YES	02/08/09
BROWN	MATRINA D		\$29449.0000	INCREASE	YES	02/01/09	HEYLIGER	ALICIA	10124	\$33840.0000	APPOINTED	NO	02/08/09
BROWN	TELEE	52316	\$48360.0000	INCREASE	YES	12/21/08	HINES		10251	\$28368.0000	INCREASE	YES	02/08/09
BRYANT	SENOVIA G		\$25608.0000	INCREASE	YES	02/01/09	HOLMES	TIMOTHY	92123	\$260.4000	DECEASED	YES	02/06/09
BUNYON	SYLVIA	10026	\$93719.0000	INCREASE	YES	02/01/09	HOPKINS-FIGEROU	DEBORAH S	52314	\$32338.0000	APPOINTED	YES	02/01/09
BUTLER	SYLVIA L		\$45901.0000	INCREASE	YES	11/18/07	HOYT			\$63301.0000	INCREASE	YES	02/08/09
BUTLER-WOOD		30080	\$35066.0000	APPOINTED	NO	02/08/09	HUNLEY-WILLIAMS JAMES	JOHN K		\$56064.0000 \$54500.0000	INCREASE INCREASE	YES NO	08/17/08 02/01/09
CABEZAS	PATRICIA	13621	\$39937.0000	APPOINTED	NO	02/01/09	JAMES						
CALHOUN	TERNEISA L		\$59563.0000	INCREASE	YES	02/01/09	JEAN	ROBERT PIERRE M	13611 52316	\$46030.0000 \$46500.0000	APPOINTED INCREASE	NO YES	11/16/08 02/01/09
CALIX	ELENA V		\$34635.0000	APPOINTED	YES	02/01/09	JEFFERSON	TIFFANY N		\$29503.0000	APPOINTED	NO	02/01/09
CAMPOVERDE		10124	\$47563.0000	INCREASE	NO	02/08/09	JENKINS		10104	\$47563.0000	INCREASE	NO	01/25/09
CARTY	GLADYS	52316	\$48360.0000	INCREASE	YES	05/11/08	JOHNSON		13615	\$39807.0000	INCREASE	YES	10/21/07
CATAPANO	THOMAS C	30087	\$83700.0000	APPOINTED	YES	02/01/09	JOHNSON GOODWIN		52314	\$39630.0000	RETIRED	NO	02/01/09
CHACON	MUKTI M	10104	\$32623.0000	APPOINTED	NO	01/25/09				+			,,
CHAPMAN	DARA	10104	\$32623.0000	APPOINTED	NO	01/25/09							☞ m30

LATE NOTICES

COMMUNITY BOARDS

PUBLIC HEARINGS

PUBLIC NOTICE IS HEREBY GIVEN THAT the following matters have been scheduled for public hearing by Community Boards:

BOROUGH OF QUEENS

COMMUNITY BOARD NO. 2 - Thursday, April 2, 2009 at 7:00 P.M., Sunnyside Community Services, 43-31 39th Street, 1st Floor, Sunnyside, NY

BSA# 1-09-BZ

Premises - 39-01 Queens Boulevard IN THE MATTER OF an application for a special permit to allow the operation of a Physical Culture Establishment (PCE) Health Club at the premises.

N090316ZRY

Department of City is proposing an Inclusionary Housing text amendment zoning changes. The proposed text amendment would create a homeownership option that would allow affordable units qualifying for the bonus to be permanently affordable homeownership units.

The school construction authority notice has been filed for the proposed acquisition of Block 249, Lot 1, to discuss the notice of filing for the proposed site selection and acquisition of the property currently occupied by Middle College High School at LaGuardia Community College.

ECONOMIC DEVELOPMENT CORPORATION

CONTRACTS

■ SOLICITATIONS

Goods & Services

ADVERTISING SERVICES CONCESSION, MANHATTAN CRUISE TERMINAL - Request for Proposals - PIN# 35660001 - DUE 05-04-09 AT 4:00 P.M. -Companies who have been certified with the New York City Small Business Services as Minority and Women Owned Business Enterprises ("M/WBE") are strongly encouraged to apply. To find out more about M/WBE certification, please call 311 or go to www.nyc.gov/getcertified.

Respondents may submit questions and/or requests for clarifications to NYCEDC no later than 4:00 P.M. on Tuesday, April 14, 2009. Questions rearding the subject matter of this RFP may be asked at the pre-proposal meeting or must be submitted in writing to the Project Manager, Jennifer Wertz, either at the following NYCEDC mailing address: NYCEDC, 110 William Street, 6th Floor, New York, NY 10038, or via e-mail: cruiseadvertising MCT@nycedc.com NY 10038, or via e-mail: cruiseadvertisingMCT@nycedc.com. For all questions that do not pertain to the subject matter of this RFP please contact NYCEDC's Contracts Hotline at $(212)\ 312-3969.$

Answers to all questions/requests for clarifications will be available for in-person pick-up from NYCEDC at 110 William Street, 6th Floor, New York, NY (between Fulton Street and John Street) and will be posted, to NYCEDC's website at www.nycedc.com/RFP by Monday, April 20, 2009. Any proposer may request a printed copy by sending a written request to the Project Manager at the above address.

Proposals in response to this RFP are due no later than 4:00 P.M., except as provided for in Section 1-13(j)(2)(i) of the Concession Rules on Monday, May 4, 2009. Proposers shall submit six (6) sets of the proposal (including six sets of all required attachments) and should submit one (1) electronic version of the proposal to NYCEDC

PRE-PROPOSAL MEETING AND SITE TOUR

There will be a pre-proposal meeting and site tour at the Avenue (55th Street and 12th Avenue), New York, NY 10019), that will be held at 11:00 A.M. on Tuesday, April 7, 2009. The pre-proposal meeting and site tour will start at the main entrance lobby area of Pier 88. If you are considering responding to this RFP, please make every attempt to attend this recommended pre-proposal meeting and site tour.

Use the following address unless otherwise specified in notice, to secure, examine or submit bid/proposal documents, vendor pre-qualification and other forms; specifications/ blueprints; other information; and for opening and reading of bids at date and time specified above.

Economic Development Corp., 110 William Street, 6th Floor,
New York, NY 10038. Maryann Catalano (212) 312-3969, cruise advertising MCT@ny'cedc.com

☞ m30-a10

ADVERTISING SERVICES CONCESSION, BROOKLYN CRUISE TERMINAL – Request for Proposals – PIN# 35670001 – DUE 05-04-09 AT 4:00 P.M. – Companies who have been certified with the New York City Small Business Services as Minority and Women Owned Business Enterprises ("M/WBE") are strongly encouraged to apply. To find out more about M/WBE certification, please call 311 or go to www.nyc.gov/getcertified.

Respondents may submit questions and/or requests for clarifications to NYCEDC no later than $4{:}00\ P.M.$ on Tuesday, April 14, 2009. Questions rearding the subject matter of this RFP may be asked at the pre-proposal meeting or must be submitted in writing to the Project Manager, Jennifer Wertz, either at the following NYCEDC mailing address: NYCEDC, 110 William Street, 6th Floor, New York, NY 10038, or via e-mail: cruiseadvertisingBCT@nycedc.com. For all questions that do not pertain to the subject matter of

this RFP please contact NYCEDC's Contracts Hotline at $(212)\ 312-3969.$

Answers to all questions/requests for clarifications will be Answers to all questions/requests for clarifications will be available for in-person pick-up from NYCEDC at 110 William Street, 6th Floor, New York, NY (between Fulton Street and John Street) and will be posted, to NYCEDC's website at www.nycedc.com/RFP by Monday, April 20, 2009. Any proposer may request a printed copy by sending a written request to the Project Manager at the above address. To download a copy of the solicitation documents please visit www.nycedc.com/RP. Proposers shall submit six (6) sets of the proposal (including six sets of all required attachments) and should submit one (1) electronic version of the proposal to NYCEDC. to NYCEDC.

PRE-PROPOSAL MEETING AND SITE TOUR

There will be a pre-proposal meeting and site tour at the Brooklyn Cruise Terminal, Brooklyn, New York, that will be held at 2:00 P.M. on Tuesday, April 7, 2009. The pre-proposal meeting and site tour will start at the Lobby of the Brooklyn Cruise Terminal, Pier 12. If you are considering responding to this RFP, please make every attempt to attend this recommended pre-proposal meeting and site tour.

Use the following address unless otherwise specified in notice, to secure, examine or submit bid/proposal documents, vendor pre-qualification and other forms; specifications/ blueprints; other information; and for opening and reading of bids at date and time specified above.

Economic Development Corp., 110 William Street, 6th Floor, New York, NY 10038. Maryann Catalano (212) 312-3969,

 $cruise advertising BCT @ny\"{c}edc.com$

PARKS AND RECREATION

REVENUE AND CONCESSIONS SOLICITATIONS

Services (Other Than Human Services)

OPERATION OF THREE (3) BEACH EQUIPMENT RENTAL AND MERCHANDISE CARTS – Competitive Sealed Bids – PIN# X39-CSV – DUE 04-20-09 AT 11:00 A.M. At Orchard Beach, Pelham Bay Park, Bronx.
 Parks will hold a recommended bidder meeting on Tuesday, April 14, 2009 at 11:00 A.M. at the concession site, which is located at the Orchard Beach Main Pavilion, Pelham Bay Park, Bronx. All interested parties are urged to attend.

TELECOMMUNICATION DEVICE FOR THE DEAF (TDD)

Use the following address unless otherwise specified in notice, to secure, examine or submit bid/proposal documents, vendor pre-qualification and other forms; specifications/ blueprints; other information; and for opening and reading of bids at date and time specified above.

Parks and Recreation, The Arsenal-Central Park 830 Fifth Avenue, Room 407, New York, NY 10021. Alexander Han (212) 360-1397, alexander.han@parks.nyc.gov