


THE CITY RECOR

Official Journal of The City of New York



VOLUME CXXXVII NUMBER 9

THURSDAY, JANUARY 14, 2010

PRICE	\$4.	იი

TABLE OF CONTENTS		
PUBLIC HEARINGS & MEETINGS		
City Planning Commission89		
Community Boards95		
Equal Employment Practices Commission .95		
Landmarks Preservation Commission96		
Transportation		
PROPERTY DISPOSITION		
Citywide Administrative Services		
Division of Municipal Supply Services 97		

Police
PROCUREMENT
Citywide Administrative Services
Division of Municipal Supply Services97
Vendor Lists
Environmental Protection
Contract Management Services
Bureau of Water and Sewer Operations .97

Fire
Health and Hospitals Corporation 97
Homeless Services
Office of Contracts and Procurement 98
Housing Authority
Juvenile Justice
Parks and Recreation98
Revenue and Concession
School Construction Authority

Contract Administration98
AGENCY PUBLIC HEARINGS
Health and Mental Hygiene99
Small Business Services99
SPECIAL MATERIALS
Campaign Finance Board
Environmental Protection
Housing Preservation and Development99
LATE NOTICE
Community Boards
READERS GUIDE

THE CITY RECORD

MICHAEL R. BLOOMBERG, Mayor

MARTHA K. HIRST, Commissioner, Department of Citywide Administrative Services. ELI BLACHMAN, Editor of The City Record.

Published Monday through Friday, except legal holidays by the Department of Citywide Administrative Services of the City of New York under Authority of Section 1066 of the New York City Charter.

Subscription–\$500 a year; daily, \$4.00 a copy (\$5.00 by mail)

Periodicals Postage Paid at New York, N.Y. POSTMASTER: Send address changes to THE CITY RECORD, 1 Centre Street, Room 2208, New York, N.Y. 10007 - 1602

Editorial Office 1 Centre Street, Room 2208 New York N.Y. 10007-1602

Subscription Changes/Information 1 Centre Street, Room 2208 New York N.Y. 10007-1602 Telephone (212) 669-8252

The City of New York Home Page provides Internet access via the WORLD WIDE WEB to solicitations and awards http://www.nyc.gov/cityrecord

Telephone (212) 669-8252

PUBLIC HEARINGS AND MEETINGS

See Also: Procurement; Agency Rules

CITY PLANNING COMMISSION

PUBLIC HEARING

CD 1

NOTICE IS HEREBY GIVEN THAT RESOLUTIONS Have been adopted by the City Planning Commission scheduling public hearings on the following matters to be held at Spector Hall, 22 Reade Street New York, New York, on Wednesday, January 27, 2010, commencing at 10:00 A.M.

> BOROUGH OF BROOKLYN Nos. 1, 2 & 3 ROSE PLAZA ON THE RIVER No. 1

C 080339 ZMK IN THE MATTER OF an application submitted by Rose

Plaza on the River, LLC pursuant to Sections 197-c and 201 of the New York City Charter for an amendment of the Zoning Map, Section No. 12d: changing from an M3-1 District to an R7-3 District

- 1. property bounded by a line 850 feet southerly of the westerly centerline prolongation of Broadway, Kent Avenue, Division Avenue, a U.S. Pierhead and
- 2. establishing within the proposed R7-3 District a C2-4 District bounded by a line 850 feet southerly of the westerly centerline prolongation of Broadway, Kent Avenue, Division Avenue, a U.S. Pierhead and Bulkhead Line, a line 100 feet northeasterly of Division Avenue, and a line 100 feet westerly of

as shown on a diagram (for illustrative purposes only), dated November 2, 2009.

No. 2

C 080340 ZSK

IN THE MATTER OF an application submitted by Rose Plaza on the River, LLC pursuant to Sections 197-c and 201 of the New York City Charter for the grant of a special permit pursuant to Section 62-736 of the Zoning Resolution to modify the requirements of former Section 62-34 (Height and Setback Regulations on Waterfront Blocks) to facilitate the construction of a mixed use development on property located at 470-490 Kent Avenue (Block 2134, Lots 1 and p/o 150), in R7-3 and R7-3/C2-4 Districts*.

*Note: The site is proposed to be rezoned from an M3-1 District to R7-3 and R7/-3/C2-4 Districts under a related concurrent application (C 080339 ZMK).

Plans for this proposal are on file with the City Planning Commission and may be seen in Room 3N, 22 Reade Street, New York, N.Y. 10007.

No. 3

N 100056 ZRY

IN THE MATTER OF an application submitted by Rose Plaza on the River, LLC, pursuant to Section 201 of the New York City Charter, for an amendment of the Zoning Resolution of the City of New York, relating to Appendix F (INCLUSIONARY HOUSING DESIGNATED AREAS), inclusive, concerning the extension of the Inclusionary Housing Program to proposed R7-3 districts.

Matter in underline is new, to be added; Matter in strikeout is old, to be deleted; Matter within # # is defined in Section 12-10; * indicates where unchanged text appears in the Zoning Resolution

APPENDIX F

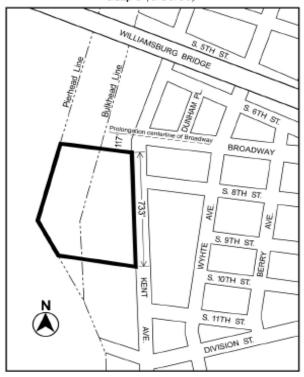
INCLUSIONARY HOUSING DESIGNATED AREAS

The boundaries of #Inclusionary Housing designated areas# are shown on the maps listed in this Appendix F. The #Residence Districts# listed for such areas shall include #Commercial Districts# where #residential buildings# or the #residential# portion of #mixed buildings# are governed by #bulk# regulations of such #residence districts#

Brooklyn, Community District 1

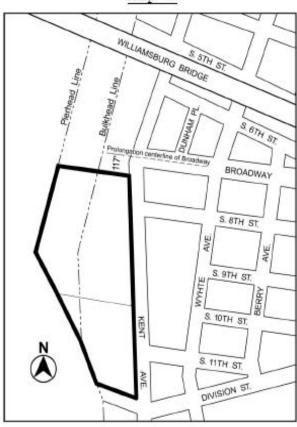
In Waterfront Access Plan BK-1, as set forth in Section 62-352, and in the R6, R6A, R6B, R7A and R7-3 Districts within the areas shown on the following Maps 1, 2 and 3:

Map 3 (8/16/06)



Portion of Community District 1, Brooklyn EXISTING

Map 3



Portion of Community District 1, Brooklyn PROPOSED

BOROUGH OF MANHATTAN

55 BROADWAY

IN THE MATTER OF an application submitted by 55Broadway L.L.C. pursuant to Sections 197-c and 201 of the New York City Charter for the grant of a special permit pursuant to Section 91-71(c) of the Zoning Resolution to allow the elimination of mandatory and elective public amenities and other improvements built pursuant to the regulations of the former Special Greenwich Street Development District without a corresponding reduction in floor area of an existing 31-story commercial building, on property located at 55 Broadway (Block 20, Lot 16), in a C5-5 District, within the Special Lower Manhattan District (LM).

Plans for this proposal are on file with the City Planning Commission and may be seen in Room 3N, 22 Reade Street, New York, N.Y. 10007.

BOROUGH OF QUEENS No. 5

BOUNDARY FENCE

CD 9

C 100081 PPQ

 ${\bf IN} {\bf \ THE \ MATTER \ OF}$ an application submitted by the Department of Citywide Administrative Services (DCAS), pursuant to Section 197-c of New York City Charter, for the disposition of one (1) city-owned property located at 87-35 131st Street, Block 9339, Lot 34, in the Jamaica Industrial Business Zone, South Jamaica Empire Zone, pursuant to

SPECIAL COLLEGE POINT DISTRICT TEXT **AMENDMENT**

N100124 ZRQ

${\bf IN}$ ${\bf THE}$ ${\bf MATTER}$ ${\bf OF}$ an application submitted by Skanska

USA Civil Northeast Inc. pursuant to Section 201 of the New York City Charter, for an amendment of the Zoning Resolution of the City of New York, concerning Article XII, Special Purpose Districts, Chapter 6 (Special College Point District), relating to Section 126-233 (b) (Special provisions along district boundaries).

Matter <u>underlined</u> is new, to be added;
Matter within # # is defined in Section 12-10;
Matter in strikeout is old, to be deleted;
* * indicates where unchanged text appears in the Zoning Resolution

Article XII - Special Purpose Districts

Chapter 6

Special College Point District

126-20

SPECIAL BULK REGULATIONS

126-23

Modification of Yard Regulations

.

126-233 Special provisions along district boundaries

The following regulations shall supplement the provisions of Section 43-30 (Special Provisions Applying along District Boundaries)

- (a) Sections 43-301 (Required yards along district boundary coincident with side lot line of zoning lot in an R1, R2, R3, R4 or R5 District) and 43-303 (Required yards along district boundary coincident with side lot line of zoning lot in a Manufacturing District) shall be modified so that an open area not higher than #curb level# and at least 20 feet wide shall be provided within the #Manufacturing District# on any #zoning lot# which is within 25 feet of a #residence district#.
- (b) Within the areas depicted on the Special College Point District Map as 60-foot buffer areas, an open area not higher than #curb level# shall be provided within the #Manufacturing District# as follows:
 - (1) and at least 60 feet wide, or where such
 open buffer area is adjacent to a #street#,
 a #front yard# not higher than #eurb
 level# at least 60 feet in depth; shall be
 provided within the #Manufacturing
 District#.
 - where such buffer area is not adjacent to a #street#, an open area at least 60 feet wide shall be provided along the boundary of the #Manufacturing District#. Such open area may be reduced to a width of not less than 25 feet where there is an open area in an adjacent #Residence District# so that, in combination with the open area within the #Manufacturing District#, there is an open area totaling at <u>least 60 feet in width. The open area in</u> the #Residence District# shall be subject to a restrictive declaration requiring that such area be maintained pursuant to the standards of this Section, in a form approved by the New York City Department of Buildings, and subsequently recorded in the Office of the City Register of the City of New York against all tax lots comprising such restricted open area. Proof of recordation of the restrictive declaration in a form acceptable to the New York City Department of Buildings shall be submitted.

<u>All Ssuch open areas</u> shall not be used for #accessory# off-street parking, #accessory# off-street loading, or for storage or processing of any kind.

(c) All open areas required pursuant to this Section and Section 43-30 shall be planted, except at entrances to and exits from the #building# and except for access driveways to #accessory# parking and loading areas. In addition, except within #front yards#, there shall be a planting strip at least four feet wide, along the portion of the #lot line# adjoining the #Residence District#, complying with the provisions applicable to Section 126-136 (Screening of storage), provided that paragraph (b) of Section 126-136 shall not be a permitted form of screening.

BOROUGH OF STATEN ISLAND Nos. 7 & 8 GRYMES HILL/SUNNYSIDE REZONING

* * *

No. 7
CD 1 C 100120 ZMR

IN THE MATTER OF an application submitted by Clove Lakes Civic Association pursuant to Sections 197-c and 201 of the New York City Charter for an amendment of the Zoning Map, Section No. 21b:

- - a. Waldron Avenue, a line 150 feet northeasterly of Clove Road, Victory Boulevard, and Clove Road; and
 - a line 140 feet southeasterly of Victory Boulevard, a line 100 feet northeasterly of Clove Road, a line midway between Victory Boulevard and Glenwood Avenue,

a line 150 feet northeasterly of Clove Road, Dudley Avenue, and Clove Road;

- changing from an R3X District to an R2 District 2. property bounded by a southeasterly boundary line of Silver Lake Park and its southwesterly prolongation, a line 230 feet northeasterly of Melrose Avenue and its northwesterly prolongation, Waldron Avenue, a line 270 feet northeasterly of Melrose Avenue, a line midway between Victory Boulevard and Waldron Avenue, Cheshire Place, Victory Boulevard, a line 420 feet northeasterly of Grand Avenue, a line midway between Victory Boulevard and Glenwood Avenue, Highland Avenue, Arlo Road, a line 100 feet easterly of Highland Avenue, Howard Avenue, Highland Avenue, a line 95 feet northwesterly of Sunnyside Terrace and its northeasterly prolongation, a line 95 feet northeasterly of Clove Road, a line 60 feet southeasterly of Van Courtlandt Avenue, Clove Road, Dudley Avenue, a line 150 feet northeasterly of Clove Road, a line midway between Victory Boulevard and Glenwood Avenue, a line 100 feet southwesterly of Grand Avenue, Glenwood Avenue, Grand Avenue, Victory Boulevard, a line 150 feet northeasterly of Clove Road, Waldron Avenue, Clove Road, a line perpendicular to the northeasterly street line of Clove Road distant 80 feet northwesterly (as measured along the street line) from the point of intersection of the northeasterly street line of Clove Road and the northwesterly street line of Beverly Avenue, a line 400 feet northeasterly of Clove Road, a line 75 feet southeasterly of Cheshire Place, a line 145 feet northeasterly of Clove Road, Cheshire Place, and Clove Road:
- 3. changing from an R3X District to an R3-2 District property bounded by Cheshire Place, a line 145 feet northeasterly of Clove Road, a line 75 feet southeasterly of Cheshire Place, a line 400 feet northeasterly of Clove Road, a line perpendicular to the northeasterly street line of Clove Road distant 80 feet northwesterly (as measured along the street line) from the point of intersection of the northeasterly street line of Clove Road and the northwesterly street line of Beverly Avenue, and Clove Road; and
- establishing a Special Hillsides Preservation
 District (HS) bounded by Victory Boulevard,
 Highland Avenue, Howard Avenue, and Clove
 Road;

as shown on a diagram (for illustrative purposes only) dated November $30,\,2009.$

No. 8

D1 N 100121 ZRR

IN THE MATTER OF an application submitted by Clove Lakes Civic Association, pursuant to Section 201 of the New York City Charter, for an amendment of the Zoning Resolution of the City of New York, concerning an expansion to the boundaries of the Special Hillsides Preservation District (Article XI, Chapter 9).

CITYWIDE No. 9 NAL STREETSCAPE PR

RESIDENTIAL STREETSCAPE PRESERVATION TEXT

CITYWIDE N 100139
IN THE MATTER OF an application submitted by the
Department of City Planning pursuant to Section 201 of

Department of City Planning pursuant to Section 201 of the New York City Charter, for an amendment of the Zoning Resolution of the City of New York, relating to Articles I, II, III, VII and XII and other related Sections concerning front yard planting, parking location and curb cut regulations for residential uses.

Matter in <u>underline</u> is new, to be added; Matter in strikeout is old, to be deleted; Matter within # # is defined in Section 12-10; * * indicates where unchanged text appears in the Zoning

GENERAL PROVISIONS

Resolution.

Chapter 2
Construction of Language and Definitions

12-10 DEFINITIONS

Building segment

Building, Quality Housing
A "Quality Housing building" is a #building developed,
enlarged, extended# or converted pursuant to the Quality
Housing Program.

Building segment, Quality Housing A "Quality Housing building segment" is a #building segment developed, enlarged, extended# or converted pursuant to the Quality Housing Program

Chapter 3

Comprehensive Off-Street Parking Regulations in Community Districts 1 through 8 in Manhattan and a portion of Community Districts 1 and 2 in the Borough of Queens

13-50 SPECIAL PERMITS AND AUTHORIZATIONS

* * *

Authorizations

13-551 Accessory off-street parking spaces

The City Planning Commission may, by authorization, subject to the otherwise applicable zoning district regulations, allow on-site enclosed #accessory# off-street parking facilities with a maximum capacity of 15 spaces in existing #buildings#, provided that the Commission finds that:

- (a) the #building# does not have #accessory# off-street parking spaces;
- (b) such parking spaces are needed for and will be used exclusively by the occupants of the #use# to which they are #accessory#;
- (c) the parking spaces will not create or contribute to serious traffic congestion and will not unduly inhibit surface traffic and pedestrian movement;
- (d) the parking spaces will not adversely affect pedestrian movement; and
- (d)(e) the parking spaces will not be incompatible with, or adversely affect, adjacent #uses# including #uses# within the #building#; ; and
- (f) the curb cut accessing such parking spaces is not inconsistent with the character of the existing streetscape.

13-553

Curb cuts

The City Planning Commission may authorize, subject to the applicable zoning district regulations, curb cuts located on a #wide street# provided the Commission finds that a curb cut at such location:

- (a) is not hazardous to traffic safety;
- (b) will not create or contribute to serious traffic congestion, or unduly inhibit vehicular and pedestrian movement; and
- (c) will not adversely affect pedestrian movement;
- (e)(d) will not interfere with the efficient functioning of bus lanes, specially designated #streets# and public transit facilities: and
- (d)(e) will not be inconsistent with the character of the existing streetscape.

Article 2 RESIDENCE DISTRICT REGULATIONS

Chapter

Bulk Regulations for Residential Buildings in Residence Districts

23-011 Quality Housing Program

- (a) In R6A, R6B, R7A, R7B, R7D, R7X, R8A, R8B, R8X, R9A, R9X, R10A or R10X Districts, any #development# or #enlargement# #building# shall comply with the applicable district #bulk# regulations as set forth in this Chapter and any #residential development#, #enlargement#, #extension# or conversion any #building# containing #residences# shall also comply with the requirements of Article II, Chapter 8 (Quality Housing Program). In R5D Districts, certain requirements of Article II, Chapter 8, shall apply as set forth in Section 28-01 (Applicability of this Chapter).
- (b) In other R6, R7, R8, R9 or R10 Districts, the #bulk# regulations applicable to #Quality Housing #developments# buildings# may, as an alternative, be applied if the #zoning lot# is #developed# or #enlarged# pursuant to all of the requirements of the Quality Housing Program. Such #developments# #buildings# may be subsequently #enlarged# only pursuant to the Quality Housing Program. In these districts, the Quality Housing #bulk# regulations may apply to #developments# or #enlargements# on #zoning lots# with existing #buildings# to remain, if:
 - (1) the existing #buildings# are non#residential# and the entire #zoning lot#
 will comply with the #floor area ratio#
 and density standards applicable to
 Quality Housing #developments#
 #Quality Housing buildings#; or
 - (2) the existing #buildings# are #residential#, and such #buildings# comply with the maximum base heights and maximum #building# heights listed in the tables in Section 23-633 or Section 35-24 for the applicable district, and the entire #zoning lot# will comply with the #floor area ratio#, #lot coverage#, and density

standards applicable to Quality Housing #developments# or #enlargements# #Quality Housing buildings#.

The $\underline{\text{optional}}$ Quality Housing #bulk# regulations (c) permitted as an alternative pursuant to paragraph (b) of this Section shall not apply to:

* * *

(3) #zoning lots# in R6 or R7 Districts within the study areas set forth in this paragraph, (c)(3), and occupied, as of August 14, 1987, by a #single-#, #two-# or three-#family detached# or #semidetached residence# where 70 percent or more of the aggregate length of the blockfronts in #residential use# on both sides of the #street# facing each other are occupied by such #residences#. For any #development# or #enlargement# on such #zoning lot#, the #floor area ratio# and density requirements of the underlying district shall apply. On a #narrow street# that intersects with a #wide street#, the 70 percent #residential use# requirement on a #narrow street# shall be measured from a distance of 100 feet from its intersection with a #wide street#.

The study areas are:

In the Borough of Brooklyn: Midwood Area

> The area bounded by Avenue M, Coney Island Avenue, Avenue P, Ocean Avenue, Quentin Road Avenue O, and a line midway between East 10th Street and Coney Island Avenue.

In the Borough of Queens: Elmhurst/Corona Area

> The area bounded by Junction Boulevard, Roosevelt Avenue, 114th Street, 34th Avenue, 105th Street and 35th Avenue 112 Street.

Bell Boulevard Area

The area bounded by 213th Street, the southerly prolongation of the center line of 213th Street. 213th Street, Northern Boulevard, 211th Street, 45th Road, 215th Street, 43rd Road, 214th Place the northerly prolongation of the center line of 214th Place, 214th Place, 40th Avenue, Corporal Stone Street and 38th Avenue.

Forest Hills Area

The area bounded by Queens Boulevard, Union Turnpike, Austin Street and 76th Road.

The area bounded by Hillside Avenue, 181st Street, a Avenue and 168th Street

The area bounded by Sutphin Boulevard, Jamaica Avenue, 128th Street and Hillside Avenue

OPEN SPACE AND FLOOR AREA REGULATIONS

Permitted Obstructions in Open Space R1 R2 R3 R4 R5 R6 R7 R8 R9 R10

In the districts indicated, the following shall not be considered obstructions when located in any open area on a #zoning lot#, or, where applicable, #open space# required on a #zoning lot#, except that no portion of such #open space# which is also a required #yard# or #rear yard equivalent#, or is #open space# needed to satisfy the minimum required area or dimensions of a #court#, may contain any obstructions not permitted in such #yard#, #rear yard equivalent# or #court#:

- (a) Balconies, unenclosed, subject to the provisions of Section 23-13;
- (b) Breezeways;
- (c) Driveways, private streets, open #accessory# offstreet parking spaces, unenclosed #accessory# bicycle parking spaces or open #accessory# offstreet loading berths, provided that, in accordance with the provisions of Section 25-64 (Restrictions on Use of Open Space for Parking), the total area occupied by all these items does not exceed the percent of the total open area or required #open space# on the #zoning lot#, as follows:
 - (1) 50 percent in R1, R2, R3, R4A, R4-1, R4B, R6, R7, R8, R9 or R10 Districts; and
 - 66 percent in R4 other than R4A, R4-1 (2)and R4B Districts, or R5 Districts;
- (d) Eaves, gutters or downspouts, projecting into such #open space# not more than 16 inches or 20 percent of the width of such #open space#, whichever is the lesser distance:
- (e) Parking spaces, off-street, enclosed, #accessory#,

not to exceed one space per #dwelling unit#, when #accessory# to a #single-family#, #two-family# or three-#family residence#, provided that the total area occupied by a #building# used for such purposes does not exceed 20 percent of the total required #open space# on the #zoning lot#. However, two such spaces for a #single-family residence# may be permitted in #lower density growth management areas# and in R1-2A Districts;

23-44

Permitted Obstructions in Required Yards or Rear Yard Equivalents

In all #Residence Districts#, the following shall not be considered obstructions when located within a required #yard# or #rear yard equivalent#:

In any #yard# or #rear yard equivalent#:

Parking spaces, off-street, open, within a #front yard#, that are #accessory# to a #residential building# where provided that:

in R2X, R3, R4 and R5 Districts, no more (1)than two parking spaces are required, provided such spaces are located in a permitted #side lot ribbon#;

(2)in R3, R4 and R5 Districts, more than two parking spaces are required, provided such spaces meet all the requirements of paragraph (b) of Section 25 621 (Location of parking spaces in certain districts) and ereening requirements of Section 25 66.

er, no such parking spaces shall be permitted in any #front yard# within a R1, R2 other than R2X. R4B, R5B or R5D District, and no such required spaces shall be permitted in any #front yard# within any R1, R2, R3, R4A or R4 1 District within a #lower density growth management are

- **(1)** in R1, R2, R3A, R3X, R3-1, R4A, R4-1 and R5A Districts, except in #lower density growth management areas#, such spaces shall be located in a driveway that accesses parking spaces located to the side or rear of the #residential building#. No such spaces or portions thereof shall be located between the #street line# and #street wall# of such #building#, except that parking spaces may be located between the #street line# and #street wall# of the #residential building# only where such spaces are in front of a
- in R3-2, R4 other than R4A, R4-1 and (2)R4B Districts, and R5 Districts other than R5A, R5B and R5D Districts, no more than two parking spaces are required, and provided such spaces meet all the requirements of paragraph (a) of Section 25-621 (Location of parking spaces in certain districts);
- (3) in R3-2, R4 other than R4A, R4-1 and R4B Districts, and R5 Districts other than R5A, R5B and R5D Districts, more than two parking spaces are required, and provided such spaces meet all the requirements of paragraph (b) of Section 25-621 (Location of parking spaces in certain districts);
- <u>(4)</u> in #lower density growth management areas#, such spaces are non-required and located in a driveway that accesses parking spaces that are located behind the #street wall# of the #building# or prolongation thereof;

However, no parking spaces of any kind shall be permitted in any #front yard# in an R4B, R5B or D District, Furthermore, no parking spaces of any kind shall be permitted in any #front yard# on a #zoning lot# containing an #attached building# or #semi-detached building# in an R1, R2, R3A, R3X, R4A or R5A District, or in any #front yard# on a #zoning lot# containing an #attached building# or a #semi-detached building# abutting an #attached $\underline{\text{building# in an R3-1 or R4-1 District}}.$

(b) In any #rear yard# or #rear yard equivalent#:

> Parking spaces, off-street, #accessory#, for automobiles or bicycles, provided that:

- the height of a #building# used for such purposes, if #accessory# to a #single-# or #two-family residence#, shall not exceed one #story# and, if located in an R1 District, such #building# may not be nearer than five feet to a #rear lot line# or #side lot line#. In R2A Districts, detached garages shall be included in #lot coverage#;
- (2)if #accessory# to any other kind of #residential building#, the height of such #accessory building# shall not exceed six

ten feet above #curb level# in R3, R4 or R5 Districts, or fourteen feet above #curb level# or #base plane#, as applicable, in R6, R7, R8, R9 or R10 Districts;

91

23-451

Planting requirement

R1 R2 R3 R4 R5

In the districts indicated, a minimum percentage of the area of the #front yard# shall be planted, which shall vary by #street# frontage of the #zoning lot# as set forth in the following table. For the purposes of this Section, the #front yard# shall include the entire area between all #street walls# of the #building# and their prolongations and the #street line#. Planted areas shall be comprised of any combination of grass, groundcover, shrubs, trees or other living plant material, and shall have a minimum dimension of one foot, exclusive of any bounding walls. Any planted area within a driveway or parking space shall not qualify towards meeting the minimum planting requirements of this Section.

For #through lots# or #corner lots#, the planting requirement $\,$ of this Section shall be applied separately to each #street# frontage. For #corner lots#, planted areas of overlapping portions of #front yards# shall only be counted towards the planting requirement of one #front yard#.

For #zoning lots# with multiple #building segments#, the planting requirement of this Section shall be determined by the #street# frontage of each #building segment# and applied separately to the entire area between the #street wall# of each #building segment# and the #street line#.

Where multiple #buildings# on a single #zoning lot# front upon the same #street#, the planting requirements of this Section shall be determined by the #street# frontage allocated to the area occupied by each such #building# and applied separately to the entire area between the #street line# and the #street wall# of each #building# and its prolongation. The allocation of planting requirements to open areas between #buildings# shall be determined by dividing such open area evenly, with an equal portion attributed to each #building# on both sides of such open area.

Any #zoning lot# occupied by a #residential building# constructed after April 30, 2008 shall provide planted areas in accordance with the provisions of this Section. Any #zoning lot# occupied by a #residential building# constructed prior to such date shall not be altered in any way that will either create a new non-compliance or increase the degree of noncompliance with the provisions of this Section.

Minimum percentage

of #front yard# to

be planted

#Street# frontage of #zoning lot#, #street wall# width of #building segment#, or #street# frontage allocated to each of multiple #buildings# on a single #zoning lot#, as applicable. Less than 20 feet

20 20 to 34 feet 25 35 to 59 feet 30 60 feet or greater 50

COURT REGULATIONS, MINIMUM DISTANCE BETWEEN WINDOWS AND WALLS OR LOT LINES AND OPEN AREA REQUIREMENTS

Open Area Requirements for Residences in R1 through **R5** Districts

23-891

In R1 through R5 Districts

R1 R2 R3 R4 R5

In the districts indicated, except R4B and R5B Districts, the provisions of this Section shall apply to all #zoning lots# with two or more #residential buildings# or #building segments#. All such #residential buildings# or #building segments# shall provide open areas as follows:

- An open area shall be provided adjacent to the rear wall of each such #building# or #building segment#. For the purposes of this Section, the "rear wall" shall be the wall opposite the wall of each #building# or #building segment# that faces a #street# or #private road#. The width of such open area shall be equal to the width of each #building# or #building segment#, and the depth of such open area shall be at least 30 feet when measured perpendicular to each rear wall. No such open areas shall serve more than one #building# or #building segment#. Only those obstructions set forth in Section 23-44 shall be allowed, except that parking spaces, whether enclosed or unenclosed, and driveways shall not be permitted within such open areas.
- For #buildings# or #building segments# that front (b) upon two or more #streets# or #private roads#, and for #buildings# or #building segments# that do not face a #street# or #private road#, one wall of such #building# or #building segment# shall be designated the rear wall, and the open area provisions of this Section applied adjacent to such wall. However, for not more than one #building# or #building segment# located at the corner of intersecting #streets# or #private roads#, the depth of such required open area may be reduced to 20

In R6 through R10 Districts

 $\underline{\mathsf{R6A}}\ \underline{\mathsf{R6B}}\ \underline{\mathsf{R7A}}\ \underline{\mathsf{R7B}}\ \underline{\mathsf{R7X}}\ \underline{\mathsf{R8A}}\ \underline{\mathsf{R8B}}\ \underline{\mathsf{R8X}}\ \underline{\mathsf{R9A}}\ \underline{\mathsf{R9X}}\ \underline{\mathsf{R10A}}\ \underline{\mathsf{R10X}}$ In the districts indicated, the entire area of the #zoning lot# between the #street line# and all #street walls# of the #building# and their prolongations shall be planted, except at the entrances to and exits from the #building#. No #zoning lot# shall be altered in any way that will either create a new non-compliance or increase the degree of non-compliance with the provisions of this

R6 R7 R8 R9 R10

In the districts indicated without a letter suffix, on <u>(b)</u> #zoning lots# containing a #Quality Housing building#, the entire area of the #zoning lot# between the #street line# and all #street walls# of the #building# and their prolongations shall be planted, except at the entrances to and exits from the #building#.

Chapter 5

Accessory Off-Street Parking and Loading Regulations

GENERAL PURPOSES AND DEFINITIONS

25-02

Applicability

Applicability of regulations to Quality Housing

On any #zoning lot# containing #residences# in R6A, R6B, R7A, R7B, R7X, R8A, R8B, R8X, R9X, R9A, R9X, R10A or R10X Districts or their commercial equivalents, and on any #zoning lot# in other districts containing #residential u developed#, #enlarged# or converted pursuant to the Quality Housing Program, a #Quality Housing building#, all #accessory# off-street parking spaces shall comply with the provisions of Section 28-50 (PARKING FOR QUALITY HOUSING).

REQUIRED ACCESSORY OFF-STREET PARKING SPACES FOR RESIDENCES

General Provisions

R1 R2 R3 R4 R5 R6 R7 R8 R9 R10

In all districts, as indicated, #accessory# off-street parking spaces, open or enclosed, shall be provided for all $\frac{1}{1000}$ es# constructed #dwelling units# or #rooming units# created after December 15, 1961, in accordance with the provisions of the following Sections and the other applicable provisions of this Chapter, as a condition precedent to the #use# of such #residences# #dwelling unit# or #rooming unit#.

Section 25-22	(Requirements Where Individual Parking Facilities Are Provided)
Section 25-23	(Requirements Where Group Parking Facilities Are Provided)
Section 25-24	(Modification of Requirements for Small Zoning Lots)
Section 25-25	(Modification of Requirements for Public Housing or Housing for Elderly)
Section 25-28	(Special Provisions for Zoning Lots Divided by District Boundaries)

After December 15, 1961, for all #enlargements# which increase the number of #dwelling units# or #rooming un in a #building#, the same requirements shall apply to the additional #dwelling units# or #rooming units# such #enlargements#

For #dwelling units# or #rooming units# created on or prior to December 15, 1961, off-street parking spaces #accessory# to such #dwelling units# or #rooming units# cannot be removed if such spaces would be required for such #dwelling units# or #rooming units# as if they were created pursuant to the applicable zoning regulations currently in effect.

For the purposes of these Sections, three #rooming units# shall be considered the equivalent of one #dwelling unit#.

For the purposes of calculating the number of required parking spaces for any #residential development# #building# containing #residences#, any fraction of a space 50 percent or greater shall be counted as an additional space.

In the event that the number of #accessory# off-street parking spaces required under the provisions of these Sections exceeds the maximum number of spaces permitted under the provisions of Section 25-16 (Maximum Spaces for Other than Single-Family Detached Residences) the Commissioner of Buildings shall reduce the required number of spaces to the maximum number permitted.

25-211

Application of requirements to conversions and certain enlargements

R3 R4 (a)

In the districts indicated, except for #zoning lots# in R4 Districts utilizing the special optional regulations of a #predominately built-up area#, wherever additional #dwelling units# are created by conversions or #enlargements# of #residential buildings#, there shall be one off-street parking space provided on the #zoning lot# for each such

additional #dwelling unit#. Such off-street parking spaces shall be in addition to any existing off-street parking spaces on the #zoning lot# and shall not be located in any common easement driveways or within a #front yard#. The provisions of Section 25-27 (Waiver of Requirements for All Zoning Lots Where Access Would be Forbidden) shall not apply to such #zoning lots#. Furthermore, such additional #dwelling units# shall be permitted only if the #zoning lot# complies with the provisions of Section 25-64 (Restrictions on Use of Open Space for Parking).

<u>R4 R5</u>

In R5 Districts, and for #zoning lots# in R4 Districts utilizing the special optional regulations of a #predominately built-up area#, the requirements of Section 25-21 (General Provisions) shall not apply to additional #dwelling units# created by conversions of #residential buildings# on #zoning lots# with less than 5,000 square feet of #lot area#, provided such #buildings# were constructed prior to (effective date of amendment) and not subsequently #enlarged#.

$R1\ R2\ R3\ R4\ R5\ R6\ R7\text{--}1\ \underline{R7A}\ R7B\ R7D\ R7X$

In the districts indicated, the requirements of Section 25-21 (General Provisions) shall not apply to #dwelling units# or #rooming units# created by conversions of non-#residential uses# to $\underline{\text{\#residential uses\#}}$ on #zoning lots# with $\underline{\text{less than}}$ 5,000 or more square feet of #lot area#.

R7-2 R8 R9 R10

In the districts indicated, no #accessory# off-street parking is required for additional #dwelling units# created by conversions of any kind.

25-261

For new developments or enlargements

R4B R5B R5D R6 R7 R8 R9 R10 #enlargements#, For #developments# in R4B and R5B

Districts, and for #developments# and #dwelling units# within #enlarged# portions of #buildings# in R5D, R6, R7, R8 R9 and R10 Districts, the maximum number of #accessory# off-street parking spaces for which requirements are waived is as set forth in the following table:

Maximum number of spaces waived District 1 R4B R5B R5D 5 R6 R7-1 R7B R7-2 R7A R7D R7X R8 R9 R10 15

25-262

For conversions

 $R6\ R7\text{-}1\ R7A\ R7B\ R7D\ R7X$

In the districts indicated, for conversions of any kind in #buildings#, or portions thereof, which result in the creation of additional #dwelling units# or #rooming units#, the maximum number of #accessory# off-street parking spaces for which requirements are waived is 20 spaces, . provided that However, the Board of Standards and Appeals may waive requirements for a greater number of spaces in accordance with the provisions of Section 73-46 (Waiver of Requirements for Conversions).

* No accessory off street parking is required for additional dwelling units created by conversions in R7 2, R8, R9 or R10 Districts. See Section 25 211 (Application of requirements to conversions).

Waiver of Requirements for All Zoning Lots Where Access Would Be Forbidden

R1 R2 R3 R4 R5 R6 R7 R8 R9 R10

In all districts, as indicated, the requirements set forth in Section 25-21 (General Provisions) shall not apply to any #building# or #zoning lot# as to which the Commissioner of Buildings has certified that where there is no way to arrange the required spaces with access to the #street# to conform to the provisions of Section 25-63 (Location of Access to the Street). The Commissioner of Buildings may refer such matter to the Department of Traffic for report and may base his determination on such report.

25-62

Size and location of Spaces

25-621

Location of parking spaces in certain districts

All #accessory# off-street parking spaces shall be located in accordance with the provisions of this Section, except that in R1, R2, R3, R4A and R4-1 Districts within #lower density growth management areas#, the provisions of Section 25-622 shall apply. In addition, all such parking spaces shall be subject to the curb cut requirements of Section 25-63 (Location of Access to the Street).

(a) For #zoning lots# with #residential buildings# where no more than two accessory# parking spaces are required:

R2X R3 R4 R5

(1)

In the districts indicated, except R4B or R5B Districts, #accessory# off street parking spaces shall be permitted only in the #side lot ribbon#, within a #building#

or in any open area on the #zoning lot# which is not between the #street line# and the #street wall# or prolongation thereof of the #building#. Access to the #accessory# spaces through a front setback area or required #front yard# shall be only through the #side lot ribbon#. However, for #zoning lots# that have a minimum of 35 feet of #street# frontage along one #street#, are occupied by a #single # or #two family detached residence#, and maintain a minimum of 18 feet of uninterrupted curbside space along the #street# frontage, access to ory# spaces need not be through a #side lot ribbon# provided that, on a #zoning lot# with less than 50 feet of frontage along a #street#, no more than one enclosed #accessory# parking space is provided within the #residential building#.

R6 R7 R8

(2)

In the districts indicated without a letter suffix, for #zoning lots# comprised of #single #, #two #, or three #family residences# or #building segments#, #accessory# off street parking spaces shall be located in accordance with the provisions of paragraph (a)(1) of this

R4B R5B R5D R6B R7B R8B

In the districts indicated, #accessory# off street parking spaces shall be located only within a #building#, or in any open area on the #zoning lot# which is not between the #street line# and the #street wall# of the #building# or its prolongation. Ac to such parking spaces shall be provided only through the #side lot ribbon# or through the #rear yard#.

R1 R2(4)

(4) In the districts indicated, required #accessory# off-street parking spaces shall be permitted only within a #building#, or in any open area on the #zoning lot# that is not between the eet line# and the #street wall# of the #building# or its prolongation.

For #zoning lots# with #residential buildings# (h) where more than two #accessory# parking spa are required:

R2X R3 R4 R5

In the districts indicated, except R4B or (1)R5B Districts, #accessory# off street parking spaces shall be permitted only within a #building# or in any open area on the #zoning lot# which is not between the #street line# and the #street wall# of the #building# or its prolongation, unless:

no more than two such unenclosed spaces are accessed from a single curb cut, and the parking area for these spaces is not more than 20 feet in width measured parallel, or within 30 degre parallel, to the #street line#; or

(ii) a #group parking facility# with five or more spaces is provided and is screened in accordance with the requirements of Section 25-66 (Screening), paragraphs (a) or (b).

R6 R7 R8

(2)In the districts indicated without a letter suffix, for #zoning lots# comprised of #single #, #two #, or three #family residences# or #building segments#, sory# off street parking spaces shall be located in accordance with provisions of paragraph (b)(1) of this

R4B R5B R5D R6B R7B R8B

In the districts indicated, #ace parking spaces shall be located Only within a #building# or in any open area on the #zoning lot# that is not between the #street line# and the #street wall# of the #building# or its prolongation. Access to such parking spaces shall be provided only through the #side lot ribbon# or through the #rear

R1 R2 R3A R3X R3-1 R4A R4-1 R5A

In the districts indicated, #accessory# off-street <u>(a)</u> parking spaces shall be located within or to the side or rear of #buildings#. Such parking spaces may also be located between the #street line# and #street wall# of #buildings# and their prolongations only in accordance with the following provisions:

> for #detached# or #zero lot line buildings# on #zoning lots# with less than 35 feet of #street# frontage, if such parking spaces are located in a driveway in the #side lot ribbon# that accesses parking spaces located to the side or rear of the #residential building#, and no such

parking spaces or portions thereof are located in front of the #street wall# of the #building#;

- $\underline{\text{for \#detached buildings\# on \#zoning lots\#}}$ (2)with at least 35 feet of #street# frontage and at least 18 feet of uninterrupted curb space along the #street#, and for #semidetached buildings#, where permitted, if such parking spaces are located in accordance with the following provisions:
 - <u>(i)</u> for #residential buildings# without garages accessed through the #street wall# of the #building#, if such parking spaces are located in a driveway that accesses parking spaces located to the side or rear of the #building#, and no such spaces shall be located in front of the #street wall# of the #building#;
 - for #residential buildings# with <u>(ii)</u> garages accessed through the #street wall# of the #building#, if such spaces are located in a driveway in front of such garage.
- <u>(3)</u> No parking spaces of any kind shall be allowed between the #street line# and #street wall# of an #attached building# or #semi-detached building# in an R1, R2, R3A, R3X, R4A or R5A District, or for an #attached building# or #semi-detached building# abutting an #attached building# in an R1, R2, R3-1 or R4-1 District.

R3-2 R4 R5

- In the districts indicated, other than R4A, R4B, R4-1, R5A, R5B and R5D Districts, #accessory# offstreet parking spaces shall be located within or to the side or rear of such #buildings#. Such parking spaces may also be located between the #street line# and #street wall# of such #buildings# and their prolongations provided that, for #buildings# on #zoning lots# with less than 35 feet of #street# frontage, such spaces are located in a driveway in the #side lot ribbon#, and provided that for #buildings# on #zoning lots# with at least 35 feet of #street# frontage and at least 18 feet of uninterrupted curb space along a #street#, either:
 - (1) no more than two parking spaces located between the #street line# and #street wall# of such #buildings# and their prolongations shall be accessed from a single curb cut, and the parking area for these spaces shall not be more than 20 feet in width measured parallel, or within 30 degrees of being parallel, to the #street
 - (2)a #group parking facility with five or more spaces is provided and is screened in accordance with the requirements of Section 25-66 (Screening), paragraphs (a) <u>or (b).</u>

$\underline{\mathsf{R4B}}\ \underline{\mathsf{R5B}}\ \underline{\mathsf{R5D}}\ \underline{\mathsf{R6A}}\ \underline{\mathsf{R6B}}\ \underline{\mathsf{R7A}}\ \underline{\mathsf{R7B}}\ \underline{\mathsf{R7X}}\ \underline{\mathsf{R8A}}\ \underline{\mathsf{R8B}}\ \underline{\mathsf{R8X}}$

<u>(c)</u> $\underline{In\ the\ districts\ indicated,\ \#accessory\#\ off\text{-}street}$ parking spaces shall be located only within or to the side or rear of a #building# containing #residences#. No parking spaces of any kind shall be permitted between the #street line# and the #street wall# of such #buildings# and their prolongations.

<u>R6 R7 R8</u>

- (<u>d</u>) In the districts indicated without a letter suffix, the following provisions shall apply:
 - for #zoning lots# comprised of non-#Quality Housing buildings# or non-#Quality Housing building segments#, each of which contains not more than three #dwelling units#, #accessory# offstreet parking spaces shall be located in accordance with the provisions of paragraph (b) of this Section;
 - for #zoning lots# comprised of #Quality <u>(2)</u> Housing #buildings# or #Quality Housing building segments#, #accessory# off-street parking spaces shall be located in accordance with the provisions of paragraph (c) of this Section.

25-631 Location and width of curb cuts in certain districts

All curb cuts shall comply with the provisions of this Section, except that in #lower density growth management areas#, the provisions of Section 25-632 shall apply. The minimum width of a curb cut shall be eight feet, including splays. In addition, for #non-conforming buildings# in all districts, the provisions of Section 25-633 (Curb cut restrictions for nonconforming buildings in certain districts) shall apply.

(a) For #zoning lots# with #residential buildings# $\underline{\texttt{\#buildings\#containing \#residences\#}} \text{ where not }$ more than two #accessory# parking spaces are required:

R2A

In R2A Districts, the maximum width of a (1) curb cut shall be 18 feet, and the maximum width of a driveway within a #front yard# shall be 20 feet. All #zoning lots# shall maintain at least 18 feet of uninterrupted curb space along each #street# frontage.

$R2X\ R3\ R4\ R5$

- In the districts indicated, except R4B and R5B Districts, and except as otherwise ided in Section 25-633 (Prohibition of curb cuts in certain districts), curb cuts shall comply with the following provisions:
 - (i) for #zoning lots# with less than 50 feet of frontage along a #street#, only one curb cut, having a maximum width, including splays, of ten feet, shall be permitted. $\underline{\text{Where}}$ access to #accessory# parking spaces is only through a #side lot ribbon#, all curb cuts shall be a continuation of the #side lot ribbon#;
 - (ii) for #zoning lots# with at least 50 feet of frontage along a #street#, no more than two curb cuts shall be permitted along such #street# frontage. If one curb cut is provided, such curb cut shall have a maximum width, including splays, of $\frac{15}{18}$ feet. If two curb cuts are provided, the maximum width of each curb cut, including splays, shall be ten feet, and a minimum distance of 30 feet of uninterrupted curb space shall be provided between such curb
 - Where access to #accessory# (iii) parking spaces is only through a #side lot ribbon#, all curb cuts shall be a continuation of the #side lot ribbon#;

(iii)

wherever #accessory# parking spaces are provided in adjacent #side lot ribbons# on #zoning lots# subdivided after June 30, 1989, the curb cuts giving access to such #side lot ribbons# shall be contiguous (paired), so that only one curb cut, having a maximum width of 15 18 feet, including splays, shall serve both #side lot ribbons#; and

(v) (iv)

new #residential developme shall maintain a minimum distance of 16 feet of uninterrupted curb space shall be maintained between all curb cuts constructed after June 30, 1989, provided that this requirement may be waived if the Commissioner of Buildings certifies that, due to the location of curb cuts on adjacent #zoning lots#, there is no way to locate the curb cut in compliance with this requirement and that at least 16 feet of uninterrupted curb space is maintained along the #street# in front of the #zoning lot#. shall not apply to #zoning lots# existing both on June 30,-1989 and (effective date of amendment) that are less than 40 feet wide and where at least 16 feet of uninterrupted curb space is maintained along the #street# in front of the #zoning lot#.

R4B R5B R6B R7B R8B

In the districts indicated, curb cuts are (4)(3)permitted only on #zoning lots# with at least 40 feet of #street# frontage and existing on the effective date of establishing such districts on the #zoning maps#. For #detached#, #semi-detached# and #zero lot line buildings#, the width and location of curb cuts shall be in accordance with paragraph (a)(2), inclusive, of this Section. For #attached residential buildings# and rowhou #building segments#, and for multiple dwellings in R5B, R6B, R7B and R8B Districts, new #residential developmen shall provide a minimum distance of 34 feet of uninterrupted curb space between all curb cuts constructed after June 30, 1989. at least 34 feet of uninterrupted curb space shall be maintained between all curb cuts constructed after June 30, 1989, provided that this requirement shall not apply to #zoning lots# existing on both June 30, 1989 and (the effective

date of amendment) that are less than 76 feet wide and where at least 34 feet of uninterrupted curb space is maintained along the #street# in front of the #zoning

93

R6 R7 R8(3)(4)

In the districts indicated without a letter suffix, the following provisions shall apply: for #zoning lots# comprised of #single #, #two #, or three #family residences# or #building segments#, the width and location of curb cuts shall be in accordance with the provisions of paragraph (a)(2), inclusive, of this Section.

<u>(i)</u> for #zoning lots# containing non-#Quality Housing buildings# or non-#Quality Housing building segments#, each of which contains not more than three #dwelling units#, #accessory# off-street parking spaces shall be located in accordance with the provisions of paragraph (a)(2), inclusive, of this Section;

(ii) for #zoning lots# containing #Quality Housing #buildings# or #Quality Housing building segments#, #accessory# off-street parking spaces shall be located in accordance with the provisions of paragraph (b)(3) of this Section.

For #zoning lots# with #residential buildings# (b) #buildings# containing #residences# where more than two #accessory# parking spaces are required:

$R2X\ R3\ R4\ R5$

(2)

- (1) In the districts indicated, except R4B and R5B Districts, and except as otherwise provided in Section 25 633: curb cuts shall comply with the following provisions:
 - (i) #zoning lots# with 35 feet or more of frontage along a #street# shall maintain a minimum distance of 16 feet of uninterrupted curb space along such #street#;
 - new #residential developments# (ii) shall maintain a minimum distance of 16 feet of uninterrupted curb space between all curb cuts on the same or adjoining #zoning lots# developed# after June 30, 1989; a minimum distance of 16 feet of uninterrupted curb space shall be maintained between all curb cuts constructed after June 30, 1989, provided that this requirement shall not apply to any #zoning lot# existing both on June 30,1989 and (effective date of amendment) that is less than 40 feet wide and where at least 16 feet of uninterrupted curb space is maintained in front of such #zoning lot# along the #street#.

(iii) the maximum width of a curb cut serving a #group parking facility# shall be as set forth in the following table:

Size of Facility

up to 4

5 to 24

25 and over

(iv)

Maximum Width of Curb Cuts (in feet) (in number of spaces) 15

22

all driveways shall be located at least 13 feet from any other driveway on the same or adjoining #zoning lots#. However, driveways may be paired with other driveways on the same or adjoining #zoning lots#, provided the aggregate width of such paired driveways, including any space between them, does not exceed 20 feet. Curb cuts accessing such paired driveway shall have a minimum width of 15 feet and a maximum width, including splays, of 18 feet.(iv) except for paired driveways as set forth in paragraph (iii) above, the maximum width of a curb cut accessing a #group parking facility# with less than 50 spaces shall be 12 feet, including splays, and the maximum width of a curb cut accessing a #group parking facility# with 50 or more spaces shall be 22 feet, including splays. However, where Fire Department regulations set forth in the Administrative

Code of the City of New York require curb cuts of greater such curb cuts may be increased to the minimum width acceptable to the Fire Department.

R4B R5B R6B R7B R8B

In the districts indicated, for #attached residential developments# and rowhouses, and for multiple dwellings in R5B, R6B, R7B and R8B Districts, a minimum distance of 34 feet between eurb euts. In addition, the maximum width of curb cuts serving a #group parking facility# shall be as set forth in the table in paragraph (b)(1) of this Section. curb cuts are permitted only on #zoning lots# at least 40 feet wide and existing on the effective date of establishing such district on the #zoning maps#. For #detached#, #semi-detached# and #zero lot line buildings#, the width and location of curb cuts shall be in accordance with paragraph (a)(2), inclusive, of this Section. For #attached residential buildings# and rowhouses, #building segments#, and for multiple dwellings in R5B, R6B, R7B and R8B Districts, new #residential development shall provide a minimum distance of 34 feet of uninterrupted eurb space between all curb cuts constructed after June 30, $\underline{\textbf{1989.}} \underline{\textbf{at least 34 feet of uninterrupted}}$ curb space shall be maintained between all curb cuts constructed after June 30, 1989, provided that this requirement shall not apply to a #zoning lot# existing on both June 30, 1989 and (the effective date of amendment) that is less than 76 feet wide and where at least 34 feet of uninterrupted curb space is maintained in front of such #zoning lot# along the #street#. Such permitted curb cuts shall comply with the provisions of paragraph (b)(3) of this Section.

P6 P7 P8

In the districts indicated without a letter suffix, for #zoning lots# comprised of #single #, #two #, or three #family residences# or #building segments#, the width and location of curb cuts shall be in accordance with the provisions of paragraph (b)(1) of this Section.

R6 R7 R8

In the districts indicated, only one curb cut, having a maximum width of 12 feet, including splays, shall be permitted on any #street# frontage of a #zoning lot#. However, where a curb cut accesses a #group parking facility# with 50 or more spaces, the maximum width of a curb cut shall be 22 feet, including splays, or alternatively, two curb cuts shall be permitted to access such #group parking facility#, each with a maximum width of 12 feet, including splays, and spaced at <u>least 60 feet apart. For #zoning lots#</u> subdivided after (the effective date of amendment), curb cuts complying with the provisions of this paragraph (b)(3) shall only be permitted along the #street# frontage of such subdivided #zoning lot# where at least 34 feet of uninterrupted curb space is maintained.

> These curb cut provisions shall apply as follows:

- <u>(i</u>) In R6, R7 and R8 Districts without a letter suffix, to non-#Quality Housing buildings# or non-#Quality Housing building segments#, any of which contain four or more #dwelling units#:
- <u>(ii</u>) In R6A, R6A, R7X, R8A, R8X Districts, to all #buildings#; and
- (<u>iii</u>) In R6B, R7B and R8B Districts, to #zoning lots# occupied by a #building# with a #street wall# at least 40 feet in width, or, for #zoning lots# with multiple #building segments#, only where such curb cut is in front of a #building segment# with a #street wall# at least 40 feet in width. On such #zoning lots#, curb cuts shall be permitted only on the #street# frontage that is at least 40 feet wide. On all other #zoning lots# in R6B, R7B and R8B Districts, curb cuts shall be prohibited.

Modification of curb cut location requirements: (c)

 $R2X\ R3\ R4\ R5\ R6\ R7\ R8$

In the districts indicated, the location and width of curb cuts, as required by the provisions of this Section, may be modified if the Commissioner of Buildings certifies that the specified curb cut locations would require the removal of

<u>(c)</u>

shade trees maintained by the City of New York. The Commissioner of Buildings may refer such matter to the Department of Parks and Recreation and the Department of Transportation for reports, and may base the determination on such report.

R6 R7 R8

In the districts indicated, except R6, R7 or R8 Districts with a letter suffix, the City Planning Commission may authorize modification of the location and width of curb cuts as required by the provisions of this Section provided that the Commission finds that:(i) the proposed modification does not adversely affect the character of the surrounding area; and (ii) where more than one curb cut is provided, the curb cuts are arranged to foster retention of curb side parking spaces along the #street frontage# of the #development#.

25-633

Prohibition of curb cuts in certain districts R4B R5B R6B R7B R8B

In the districts indicated, curb cuts are prohibited for sidential developments# on #zoning lots# having a width of less than 40 feet along a #street# and existing on the effective date of establishing such district on the #zoning maps#.

* * *

Curb cut restrictions for non-conforming buildings in R1 through R5 Districts

R1 R2 R3A R3X R3-1 R4A R4-1 R5A

In the districts indicated, curb cuts are prohibited for #attached buildings#. Furthermore, for a #semidetached building# that abuts an #attached building#, a curb cut shall only be permitted along that portion of the #street# frontage of the #zoning lot# directly in front of a #side yard# that is at least eight feet wide and accesses a parking space located beyond the #front yard#.

R1 R2 R3A R3X R4A R5A

<u>(b)</u> In the districts indicated, for #semi-detached buildings#, a curb cut shall only be permitted along that portion of the #street# frontage of the #zoning lot# directly in front of a #side yard# that is at least eight feet wide and accesses a parking space located beyond the #front yard#.

Restrictions on Use of Open Space for Parking

Restrictions on the use of open space for parking and driveways are set forth in this Section, in accordance with the provisions of Section 23-12 (Permitted Obstructions in Open Space). For #zoning lots# in #lower density growth management areas#, the provisions of paragraph (b) of this shall apply.

In accordance with the provisions of Section 23-12 (a) (Permitted Obstructions in Open Space), driveways private streets, open #acces orv# off street parking spaces, or open #accessory# off street loading berths may not use more of the required #open space# on any #zoning lot# than the percent set forth in the following table:

District

R1 R2 R3 R6 R7 R8 R9 R10 50

66 R4 R5

r density growth management areas#, the (b) following regulations shall apply:

- Driveways, #private roads# and open (1)#accessory# off street parking spaces may occupy no more than 50 percent of the #lot area# not covered by #residential buildings# in R1, R2 and R3 Districts, and may occupy no more than 66 percent of the #lot area# not covered by #residential buildings# in R4 and R5 Districts: and
- (2)area within 30 feet and perpendicular to the #rear wall line# of any #building# or #building segment# that does not front upon two #streets# in its entirety shall not be occupied by driveways or off-street parking spaces, except that this provision shall not apply to any #zoning lot# occupied by only one #single-# or #twofamily detached# or #semi detached
- In R1, R2, R3, R4A, R4-1 and R4B Districts, <u>(a)</u> driveways, #private roads# and open #accessory# off-street parking spaces may occupy no more than 50 percent of the #lot area# not covered by #buildings# containing #residences#;
- <u>(b)</u> In R4 Districts except for R4A, R4-1 and R4B Districts, and in R5 Districts, driveways, #private roads# and open #accessory# off-street parking spaces may occupy no more than 66 percent of the #lot area# not covered by #buildings# containing #residences#;
 - In R6, R7, R8, R9 and R10 Districts, driveways, private streets, open #accessory# off-street parking spaces, or open #accessory# off-street loading

berths may not use more than 50 percent of the required #open space# on any #zoning lot#. The provisions of this paragraph (c) shall not apply to #Quality Housing buildings#.

Chapter 8 The Quality Housing Program

GENERAL PURPOSES

The Quality Housing Program is established to foster the provision of multi-family housing that:

- is compatible with existing neighborhood scale and character;
- provides on-site recreation space to meet the needs (b) of its occupants; and
- is designed to promote the security and safety of (c) the residents.

28-01 **Applicability of this Chapter**

The Quality Housing Program is a specific set of standards and requirements for #buildings# containing #residences#. In R6A, R6B, R7A, R7B, R7D, R7X, R8A, R8B, R8X, R9A, R9X, R10A or R10X Districts, and in the equivalent #Commercial Districts# listed in Sections 34-111 and 34-112, some of these standards and requirements are mandatory for the #development#, #enlargement#, #extension# of, or conversion to any #residential use# other than #single # or #two family residences#. all such #buildings# shall comply with the Quality Housing Program standards and requirements as set forth in this Chapter. In R5D Districts, only the requirements set forth in Sections 28-12 (Street Tree Planting), 28-23 (Refuse Storage and Disposal), 28-33 (Planting Areas) and 28-53 (Location of Accessory Parking) shall apply. In other R6, R7, R8, R9 or R10 Districts, and in the equivalent #Commercial Districts# listed in Sections 34-111 and 34-112, #residential developments#, or #residential enlargements# where permitted, electing to use the optional Quality Housing #bulk# regulations in Article II, Chapter 3, shall comply with the mandatory Quality Housing Program standards and requirements set forth in this Chapter.

PARKING FOR QUALITY HOUSING

Except as modified by the provisions of this Section, #accessory# off-street parking for Quality Housing #developments#, #enlargements# or conversions shall be provided as set forth in Article II, Chapter 5, and Article III, Chapter 6. the applicable underlying district regulations.

Special Regulations for Off-Site Accessory Parking

Off-site #accessory# off-street parking spaces for Quality be unenclosed, provided that the #zoning lot# on which such spaces are located does not contain a #residential use#.

Location of Accessory Parking

On-site #accessory# off-street parking for Quality Housing #developments#, #enlargements# or conversions-shall not be permitted between the #street line# and the #street wall# of a #building# or its prolongation. However, on #through lots# measuring less than 180 feet in depth from #street# to #street#, #accessory# off-street parking may be located between the #street line# and any #street wall# located beyond 50 feet of such #street line#.

Chapter 6

Accessory Off-Street Parking and Loading Regulations

GENERAL PURPOSES AND DEFINITIONS

Off-Street Parking Regulations

36-026

Applicability of regulations to Quality Housing

On any #zoning lot# containing #residential uses developed#, onverted pursuant to the Quality Housing Program, a #Quality Housing building#, all #accessory# offstreet parking spaces shall comply with the provisions of Section 28-50 (PARKING FOR QUALITY HOUSING) to

36-10

PERMITTED ACCESSORY OFF-STREET PARKING **SPACES**

36-12

Maximum Size of Accessory Group Parking Facilities

C1 C2 C3 C4 C5 C6 C7 C8

In all districts, as indicated, no #accessory group parking facility# shall contain more than 150 off-street parking spaces or, in the case of a Quality Housing #development# or #enlargement#, #Quality Housing building#, more than 200 spaces, except as provided in Section 36-13 (Modification of Maximum Size of Accessory Group Parking Facilities).

The provisions of this Section shall not apply to #accessory#

off-street parking spaces provided in #public parking garages# in accordance with the provisions of Section 36-57 (Accessory Off-Street Parking Spaces in Public Parking

REQUIRED ACCESSORY OFF-STREET PARKING SPACES FOR RESIDENCES WHEN PERMITTED IN COMMERCIAL DISTRICTS

General Provisions

C1 C2 C3 C4 C5 C6

In all districts, as indicated, #accessory# off-street parking spaces, open or enclosed, shall be provided for all new #residences# constructed #dwelling units# or #rooming unit# created after December 15, 1961, in accordance with the provisions of the following Sections and the other applicable provisions of this Chapter, as a condition precedent to the #use# of such #residences# #dwelling unit# or #rooming

Section 36-32	(Requirements Where Individual Parking Facilities Are Provided)
Section 36-33	(Requirements Where Group Parking Facilities Are Provided)
Section 36-34	(Modification of Requirements for Small Zoning Lots)
Section 36-35	(Modification of Requirements for Public Housing or Non-profit Residences for Elderly)
Section 36-37	(Special Provisions for a Single Zoning

Lot with Uses Subject to Different

Parking Requirements) (Special Provisions for Zoning Lots Section 36-39 Divided by District Boundaries)

After December 15, 1961, for all #enlargements# which increase the number of #dwelling units# or #rooming units# in a #building#, the same requirements shall apply to the additional #dwelling units# or #rooming units# created by such #enlargements#.

For the purposes of these Sections, three #rooming units# shall be considered the equivalent of one #dwelling unit#.

Application of requirements to conversions in C1 or C2 Districts

C1 C2

In the districts indicated, where such districts are mapped within R1, R2, R3, R4, R5, R6, R7B or R7-1 Districts, the requirements of Section 36-31 (General Provisions) shall not apply to the additional #dwelling units# or #rooming units# created by conversions of any kind on #zoning lots# with \underline{less} than 5,000 or more square feet of #lot area#, except as ise provided in Sections 36-363 (For conversions in C1 or C2 Districts governed by surrounding Residence District bulk regulations) and 73 46 (Waiver of Requirements for

36-312

Application of requirements to conversion in C3 or C4 Districts

C3 C4-1 C4-2 C4-3

In the districts indicated, the requirements of Section 36-31 (General Provisions) shall <u>not</u> apply to the additional #dwelling units# or #rooming units# created by conversions of any kind on #zoning lots# with less than 5,000 or more square feet of #lot area#, except as otherwise provided in Sections 36 364 (For conversions in C4 Districts) and 73 46 (Waiver of Requirements for Conversions).

Requirements Where Individual Parking Facilities Are Provided

C1-1 C1-2 C1-3 C1-4 C1-5 C2-1 C2-2 C2-3 C2-4 C2-5 C3 C4-1 C4-2 C4-3

In the districts indicated, where #group parking facilities# are not provided, the requirements for #accessory# off-street parking spaces are as set forth in this Section.

36-321

In C1 or C2 Districts governed by surrounding Residence District bulk regulations

C1-1 C1-2 C1-3 C1-4 C1-5 C2-1 C2-2 C2-3 C2-4 C2-5 In the districts indicated, where such districts are mapped within R1, R2, R3, R4, R5, R6 or R7-1 Districts, and where #group parking facilities# are not provided, one #accessory# off-street parking space, open or enclosed, shall be provided for each #dwelling unit#. The provisions of this Section shall not apply to these districts when mapped within R6A, R6B, R7A, R7B or R7X Districts or to #residential buildings developed# or #enlarged# pursuant to the Quality Housing Program #Quality Housing buildings# in R6 or R7 Districts without a letter suffix.

36-33

Requirements Where Group Parking Facilities Are Provided

C1 C2 C3 C4 C5 C6 C7 C8

In the districts indicated, for new #residences developed# under single ownership or control where #group parking facilities# are provided, the number of required #accessory# off-street parking spaces is as set forth in this Section.

36-50

ADDITIONAL REGULATIONS FOR PERMITTED OR REQUIRED ACCESSORY OFF-STREET PARKING

36-52

Size and Location of Spaces

C1 C2 C3 C4 C5 C6 C7 C8

In the districts indicated, all #accessory# off-street parking spaces shall comply with the size and location provisions of this Section.

Size of spaces

36-521

Size of spaces

C1 C2 C3 C4 C5 C6 C7 C8

Location of parking spaces in certain districts

36-522

Location of parking spaces in certain districts C1-6A C1-7A C1-8A C1-8X C1-9A C2-6A C2-7A C2-7X C2-8A C4-2A C4-3A C4-4A C4-4D C4-5A C4-5D C4-5X C4-6A C4-7A C5-1A C5-2A C6-2A C6-3A C6-3D C6-4A C6-4X In the districts indicated, and in C1 and C2 Districts mapped within R5D, R6A, R6B, R7A, R7B, R7D, R7X, R8A, R8B, R8X, R9A, R9D, R9X, R10A and R10X Districts, and for #Quality Housing buildings# in C1, C2, C4, C5 and C6 Districts without a letter suffix, all #accessory# off-street

parking spaces shall comply with the provisions of this

Section.

<u>(a)</u> #Buildings other than #mixed buildings# #accessory# off-street parking spaces shall not be located between the #street wall# of a #building# and any #street line# that is coincident with the boundary of a #Commercial District# mapped along entire blockfront. Where a #zoning lot# is bounded by more than one #street line# that is coincident with the boundary of a #Commercial District# mapped along an entire blockfront, this provision need not apply along more than one #street line#.For any blockfront that is entirely within a #Commercial District#, #accessory# off- $\underline{street\ parking\ spaces\ shall\ not\ be\ located\ between}$ the #street wall# of a #building# and its prolongation and any #street line# of such blockfront. Where a #zoning lot# is bounded by more than one such #street line#, this provision shall apply along only one #street line#.

(b) #Mixed buildings#

For #mixed buildings#, all #accessory# off-street parking spaces shall be located only within a #building# or in any open area on the #zoning lot# that is not between the #street line# and the #street wall# of the #building# or its prolongation.

Width of Curb Cuts and Location of Access to the Street

C1 C2 C3 C4 C5 C6 C7 C8

Location of curb cuts in C1 or C2 Districts mapped in **R5D Districts**

In C1 or C2 Districts mapped within R5D Districts, a minimum distance of 34 feet of uninterrupted curb space shall be provided between all curb cuts constructed after June 29, 2006. Furthermore, no curb cuts shall be permitted on the #wide street# frontage of any #zoning lot# existing on June 29, 2006, with access to a #narrow street#.

Location and width of curb cuts accessing residential parking spaces in certain districts

The provisions of this Section 36-532 shall apply to all curb cuts accessing off-street parking spaces #accessory# to #residences# in C1 and C2 Districts mapped within R1 through R8 Districts, and in all other #commercial districts# where, as set forth in the Tables in Section 34-112 or 35-23, as applicable, the applicable #Residential District# is R3, R4, R5, R6, R7 or R8.

- All such curb cuts shall comply with the provisions <u>(a)</u> of Section 25-631 (Location and width of curb cuts in certain districts), as set forth for the applicable #building#, #building segment# and #residence district#. All #buildings# containing #residences# in C1 and C2 Districts mapped within R1, R2, R3A, R3X, R3-1, R4A, R4-1 and R5A Districts shall comply with the provisions set forth in Section 25-631 for an R3-2 District;
- <u>(b)</u> All such curb cuts shall be prohibited on the #wide street# frontage of any #zoning lot# existing on (the effective date of amendment) with access to a #narrow street#; and
- (c) Where a commercial district with only #narrow street# frontage is mapped along the short end of a #block#, and a #zoning lot# existing on (effective date of amendment) has access to both the short and long ends of such #block#, all such curb cuts shall be prohibited along the #street line# of the short end of such #block#.

73-46

Waiver of Requirements for Conversions In R6 or R7-1 Districts, in C1 or C2 Districts mapped within

R6 or R7-1 Districts, or in C4-2 or C4-3 Districts, where the number of #accessory# off-street parking spaces required for additional #dwelling units# created by conversions of any kind exceeds the number of spaces which may be waived as of right under the provisions of Sections 25-262 (For conversions), 36-363 (For conversions in C1 or C2 Districts

governed by surrounding Residence District bulk regulations) or 36-364 (For conversions in C4 Districts), the Board of Standards and Appeals may waive all or part of the required spaces, provided that the Board finds that there is neither a practical possibility of providing such spaces:

- on the same #zoning lot# because of insufficient (a) #open space# and the prohibitive cost of structural changes necessary to provide the required spaces within the #building#; nor
- on a site located within 1,200 feet of the nearest (b) boundary of the #zoning lot# because all sites within such radius are occupied by substantial improvements.

Article XII - Special Purpose Districts Chapter 3 **Special Mixed Use District**

123-70 PARKING AND LOADING

123-72

Residential and Community Facility Uses

For #residences# and #community facility uses#, the #accessory# off-street parking and loading regulations of the designated #Residence District#, as set forth in Article II, Chapter 5, shall apply, except that:

the provisions of Section 25-50 (RESTRICTIONS ON LOCATION OF ACCESSORY OFF-STREET PARKING SPACES) shall not apply 10 lieu thereof, the provisions of Section 44-30 (RESTRICTIONS ON LOCATION AND USE OF ACCESSORY OFF-STREET PARKING SPACES) shall apply to such #uses#; and in #mixed use buildings#, the provisions of Section 25 60 shall not apply. In lieu thereof, the provisions of Section 25 control of Section 25 con 44-40 (ADDITIONAL REGULATIONS FOR PERMITTED OR REQUIRED ACCESSORY OFF STREET PARKING SPACES) shall apply to such s#.-for #buildings# containing #residences# in #Special Mixed Use Districts#, in addition to the applicable #accessory# off-street parking and <u>loading regulations set forth in Article II, Chapter</u> 5, the provisions of Section 44-46 (Accessory Off-Street Parking Spaces in Public Parking Garages), Section 44-47 (Parking Lot Maneuverability and Curb Cut Regulations) and Section 44-48 (Parking Lot Landscaping) shall apply.

BOROUGH OF THE BRONX No. 10 PERRY AVENUE HISTORIC DISTRICT

CD 7

IN THE MATTER OF a communication dated December 22, 2009, from the Executive Director of the Landmarks Preservation Commission regarding the landmark designation of the Perry Avenue Historic District, designated by the Landmarks Preservation Commission on December 15, 2009 (List No. 424, LP No. 2339). The district boundaries

property bounded by a line beginning at the intersection of the northwestern curbline of Perry Avenue with a line extending southeasterly from the northeastern property line of 2987 Perry Avenue, northwesterly along said property line to the northwestern property line of 2987 Perry Avenue, southwesterly along said property line and the property lines of 2985 through 2971 Perry Avenue to the southwestern property line of 2971 Perry Avenue, southeasterly along said property line to the northwestern curbline of Perry Avenue, northeasterly along said curbline to the point of the beginning.

YVETTE V. GRUEL, Calendar Officer **City Planning Commission** 22 Reade Street, Room 2E New York, New York 10007 Telephone (212) 720-3370

☞ j14-27

COMMUNITY BOARDS

■ PUBLIC HEARINGS

PUBLIC NOTICE IS HEREBY GIVEN THAT the following matters have been scheduled for public hearing by Community Boards:

BOROUGH OF BROOKLYN

COMMUNITY BOARD NO. 18 - Wednesday, January 20, 2010 at 8:00 P.M., Kings Plaza Community Room, Flatbush Avenue and Avenue V, Brooklyn, NY

BSA# 194-09-BZ

2113 Utica Avenue (a.k.a. 2095-2113 Utica Avenue) A Public Hearing pursuant to Sections 72-21 and 22-10 of the Zoning Resolution for a variance seeking waivers of the applicable R3-2 bulk regulations for the construction of a non-conforming multi-family four-story residential building and enlargement of the existing non-conforming commercial

EQUAL EMPLOYMENT PRACTICES COMMISSION

MEETING

The next meeting of the Equal Employment Practices Commission will be held in the Commission's Conference

Room/Library at 40 Rector Street (14th Floor) on Thursday, January 14, 2010 at 9:30 A.M.

j7-14

LANDMARKS PRESERVATION COMMISSION

■ PUBLIC HEARINGS

Notice is hereby given that pursuant to the provisions of Title 25, chapter 3 of the Administrative Code of the City of New York (Sections 25-307, 25-308, 25,309, 25-313, 25-318, 25-320) (formerly Chapter 8-A, Sections 207-6.0, 207-7.0, 207-12.0, 207-17.0, and 207-19.0), on Tuesday, **January 19, 2010 at 9:30 A.M.** in the morning of that day, a public hearing will be held in the Conference Room at 1 Centre Street, 9th Floor, Borough of Manhattan with respect to the following properties and then followed by a public meeting. Any person requiring reasonable accommodation in order to participate in the hearing or attend the meeting should call or write the Landmarks Commission no later than five (5) business days before the hearing or meeting.

CERTIFICATE OF APPROPRIATENESS

BOROUGH OF MANHATTAN 10-4104 - Block 189, lot 12-160 Franklin Street – Tribeca West Historic District A neo-Grec/Queen Anne style store and loft building designed by Berger & Baylies and built in 1886-87. Application is to install storefront infill.

CERTIFICATE OF APPROPRIATENESS

BOROUGH OF MANHATTAN 10-3122 - Block 193, lot 26 - 35 Walker Street - Tribeca East Historic District A building with mid-19th century features originally built as a house circa 1808. Application is to reconstruct party walls; construct rooftop additions; install a barrier-free access ramp; install doors; and remove a fire escape. Zoned C6-2A.

CERTIFICATE OF APPROPRIATENESS

BOROUGH OF MANHATTAN 10-3725 - Block 530, lot 19-25 Great Jones Street - NoHo Historic District Extension A construction site with a partially constructed building. Application is to revise the design of the skin of the building, not yet completed. Zoned M1-5B.

CERTIFICATE OF APPROPRIATENESS

BOROUGH OF MANHATTAN 09-7301 - Block 1145, lot 1-175 West 73rd Street - Upper West Side/Central Park West Historic District

A neo-Renaissance style apartment building designed by Herman M. Sohn and built in 1925. Application is to install a new neon sign, and install storefront infill.

CERTIFICATE OF APPROPRIATENESS

BOROUGH OF MANHATTAN 09-7885 - Block 1124, lot 27 - 115 Central Park West - Majestic Apartments-Upper West Side/Central Park West Historic District - Individual Landmark

An Art Deco style towered apartment building designed by Irwin S. Chanin and built in 1930-31. Application is to amend Certificate of Appropriateness 91-0008 for a window master plan.

CERTIFICATE OF APPROPRIATENESS

BOROUGH OF MANHATTAN 10-5093 - Block 1207, lot 77 - 20-30 West 94th Street - Upper West Side/Central Park West Historic District

A row of six Queen Anne style houses, with Romanesque Revival and neo-Grec elements, designed by Increase M. Grenell and built in 1888. Application is to demolish existing rear yard additions and to construct rooftop and rear yard additions. Zoned R7-2.

CERTIFICATE OF APPROPRIATENESS

BOROUGH OF MANHATTAN 10-1389 - Block 1141, lot 15 - 143 West 69th Street - Upper West Side/Central Park West Historic District

A Renaissance Revival style apartment building, designed by James Edward Ware and built in 1895. Application is to install signage.

CERTIFICATE OF APPROPRIATENESS

BOROUGH OF MANHATTAN 10-2634 - Block 1210, lot 33 - 100 West 80th Street - Upper West Side/Central Park West Historic District

A Beaux-Arts style hotel and boarding house designed by Benjamin & Deisler and built in 1898-1900. Application is to construct a rooftop addition. Zoned C1-8A.

CERTIFICATE OF APPROPRIATENESS

BOROUGH OF MANHATTAN 10-4160 - Block 1382, lot 16 - 23 East 67th Street - Upper East Side Historic District A rowhouse designed by Robert Robertson and built in 1882-1883 and redesigned in the neo-Federal style by Sterner and Wolfe in 1919. Application is to legalize facade alterations completed in non-compliance with COFA 07-7043 and to install a bracket sign.

CERTIFICATE OF APPROPRIATENESS

BOROUGH OF MANHATTAN 10-4366 - Block 1397, lot 4 - 565 Park Avenue - Upper East Side Historic District A neo-Renaissance style apartment building designed by Robert T. Lyons and built in 1912-13. Application is to construct a rooftop addition. Zoned R10.

CERTIFICATE OF APPROPRIATENESS

BOROUGH OF MANHATTAN 10-2680 - Block 746, lot 20-331 West 22nd Street - Chelsea Historic District An Italianate style rowhouse built in 1850. Application is to legalize the installation of window grilles without Landmarks Preservation Commission permits and alterations to the areaway completed in non-compliance with Permit for Minor Work 06-2142.

CERTIFICATE OF APPROPRIATENESS BOROUGH OF MANHATTAN 10-4000 - Block 818, lot 66 -26 West 17th Street - Ladies' Mile Historic District A Beaux Arts style store and loft building designed by William C. Frohne and built in 1907-08. Application is to replace storefront infill and install light fixtures.

CERTIFICATE OF APPROPRIATENESS

BOROUGH OF QUEENS 10-2735 - Block 1475, lot 55 - 37-45 87th Street - Jackson Heights Historic District A neo-Georgian style townhouse, designed by C.F. McAvoy and built in 1924. Application is to legalize the construction of an addition, alterations to a retaining wall, and the installation of fencing without Landmarks Preservation Commission permits. Zoned R5.

CERTIFICATE OF APPROPRIATENESS

BOROUGH OF BROOKLYN 10-4142 - Block 1315, lot 59 - 269 Sterling Street - Prospect Lefferts Gardens Historic District

A neo-Renaissance style rowhouse designed by Benjamin Driesler and built in 1909. Application is to legalize the installation of ironwork without Landmarks Preservation Commission permits.

CERTIFICATE OF APPROPRIATENESS

BOROUGH OF BROOKLYN 10-3899 - Block 1152, lot 7502 - 645 Vanderbilt, aka 229-237 Prospect Place - Prospect Heights Historic District

An Arts and Crafts style flats building with commercial ground floor, designed by William H. Ludwig and built in 1916. Application is to modify storefront infill and install a flue.

CERTIFICATE OF APPROPRIATENESS

BOROUGH OF BROOKLYN 10-5088 -Block 41, lot 11-192 Water Street - DUMBO Historic District An American Round Arch style stable building designed by Edward N. Stone and built in 1898. Application is to construct a roof-top addition and alter ground floor openings.

j5-19

NOTICE IS HEREBY GIVEN THAT PURSUANT to the provisions of 3020 of the New York City Charter and Chapter 3 of Title 24 of the Administrative Code of the City of New York (Sections 25-303 and 25-313) that on Tuesday, January 19, 2010, the Landmarks Preservation Commission will conduct a public hearing in the Public Meeting Room of the Landmarks Preservation Commission, located at The Municipal Building, 1 Centre Street, 9th Floor North, City of New York with respect to the following proposed Landmark and Landmark Site. Any person requiring reasonable accommodation in order to participate in the hearing should call or write the Landmarks Preservation Commission, [Municipal Building, 1 Centre Street, 9th Floor North, New York, NY 10007, (212) 669-7700] no later than five (5) business days before the hearing. There will also be a public meeting on that day.

PUBLIC HEARING ITEM NO.1 LP-2395

65 SCHOFIELD STREET HOUSE (AKA 240 WILLIAM AVENUE), Bronx

Landmark Site: Borough of The Bronx, Tax Map Block 5628, Lot 146

d31-j15

TRANSPORTATION

■ PUBLIC HEARINGS

NOTICE IS HEREBY GIVEN, pursuant to law, that the following proposed revocable consents, have been scheduled for a public hearing by the New York City Department of Transportation. The hearing will be held at 55 Water Street, 9th Floor, Room 945 commencing at 2:00 P.M. on Wednesday, January 27, 2010. Interested parties can obtain copies of proposed agreements or request sign-language interpreters (with at least seven days prior notice) at 55 Water Street, 9th Floor SW, New York, NY 10041, or by calling (212) 839-6550.

#1 In the matter of a proposed revocable consent authorizing Bri-Senna Limited to maintain and use a stoop, an areaway and a planted area on the north sidewalk of West 89th Street, west of West End Avenue, in the Borough of Manhattan. The proposed revocable consent is for a term of ten years from July 1, 2010 to June 30, 2020 and provides, among other terms and conditions, for compensation payable to the City according to the following schedule:

For the period July 1, 2010 to June 30, 2025 - \$25/per annum

the maintenance of a security deposit in the sum of \$5,000, and the filing of an insurance policy in the minimum amount of \$250,000/\$1,000,000 for bodily injury and property damage for each occurrence in the aggregate amount of \$100,000

#2 In the matter of a proposed revocable consent authorizing Hospital for Special Surgery to maintain and use a conduit under and across East 71st Street, west of Franklin D. Roosevelt Drive, in the Borough of Manhattan. The proposed revocable consent is for a term of ten years from July 1, 2010 to June 30, 2020 and provides, among other terms and conditions, for compensation payable to the City according to the following schedule:

For the period July 1, 2010 to June 30, 2011 - \$4,618 For the period July 1, 2011 to June 30, 2012 - \$4,757 For the period July 1, 2012 to June 30, 2013 - \$4,896 For the period July 1, 2013 to June 30, 2014 - \$5,035 For the period July 1, 2014 to June 30, 2015 - \$5,174 For the period July 1, 2015 to June 30, 2016 - \$5,313 For the period July 1, 2016 to June 30, 2016 - \$5,313 For the period July 1, 2017 to June 30, 2018 - \$5,591 For the period July 1, 2018 to June 30, 2019 - \$5,730 For the period July 1, 2019 to June 30, 2020 - \$5,869

the maintenance of a security deposit in the sum of \$5,900, and the filing of an insurance policy in the minimum amount

of \$250,000/\$1,000,000 for bodily injury and property damage for each occurrence in the aggregate amount of \$100,000.

#3 In the matter of a proposed revocable consent authorizing Tribeca Grand Hotel, Inc. to maintain and use cornices projecting beyond the building lines above the sidewalks of Avenue of the Americas, Church and Walker Streets, in the Borough of Manhattan. The proposed revocable consent is for a term of ten years from July 1, 2010 to June 30, 2020 and provides, among other terms and conditions, for compensation payable to the City according to the following

```
For the period July 1, 2010 to June 30, 2011 - $47,016 For the period July 1, 2011 to June 30, 2012 - $48,426 For the period July 1, 2012 to June 30, 2013 - $49,836 For the period July 1, 2013 to June 30, 2014 - $51,246 For the period July 1, 2014 to June 30, 2015 - $52,656 For the period July 1, 2015 to June 30, 2016 - $54,066 For the period July 1, 2016 to June 30, 2017 - $55,476 For the period July 1, 2017 to June 30, 2018 - $56,886 For the period July 1, 2018 to June 30, 2019 - $58,296 For the period July 1, 2019 to June 30, 2020 - $59,706
```

the maintenance of a security deposit in the sum of \$44,700, and the filing of an insurance policy in the minimum amount of \$250,000/\$1,000,000 for bodily injury and property damage for each occurrence in the aggregate amount of \$100,000.

#4 In the matter of a proposed revocable consent authorizing Gerald Gehman to maintain and use a fenced-in area on the north sidewalk of East 93rd Street, west of Madison Avenue, in the Borough of Manhattan. The proposed revocable consent is for a term of ten years from July 1, 2009 to June 30, 2019 and provides, among other terms and conditions, for compensation payable to the City according to the following schedule:

For the period July 1, 2009 to June 30, 2019 - \$25/annum

the maintenance of a security deposit in the sum of \$3,000, and the filing of an insurance policy in the minimum amount of \$250,000/\$1,000,000 for bodily injury and property damage for each occurrence in the aggregate amount of \$100,000.

#5 In the matter of a proposed revocable consent authorizing 306 East 86th Street LLC to maintain and use a sidewalk hatch under the south sidewalk of East 86th Street, east of Second Avenue, in the Borough of Manhattan. The proposed revocable consent is for a term of ten years from July 1, 2010 to June 30, 2020 and provides, among other terms and conditions, for compensation payable to the City according to the following schedule:

```
For the period July 1, 2010 to June 30, 2011 - $514 For the period July 1, 2011 to June 30, 2012 - $529 For the period July 1, 2012 to June 30, 2013 - $544 For the period July 1, 2013 to June 30, 2014 - $559 For the period July 1, 2014 to June 30, 2015 - $574 For the period July 1, 2015 to June 30, 2016 - $589 For the period July 1, 2016 to June 30, 2017 - $604 For the period July 1, 2017 to June 30, 2018 - $619 For the period July 1, 2018 to June 30, 2019 - $634 For the period July 1, 2019 to June 30, 2020 - $649
```

the maintenance of a security deposit in the sum of \$1,000, and the filing of an insurance policy in the minimum amount of \$500,000/\$2,000,000 for bodily injury and property damage for each occurrence in the aggregate amount of \$200,000.

#6 In the matter of a proposed revocable consent authorizing Urbivore Worldwide LLC to construct, maintain and use front entry steps on the south sidewalk of West 118th Street, west of Frederick Douglass Boulevard, in the Borough of Manhattan. The proposed revocable consent is for a term of ten years from the Date of Approval by the Mayor and provides among other terms and conditions, for compensation payable to the City according to the following schedule:

From the Date of Approval to June 30, 2010 - \$350/annum

```
For the period July 1, 2010 to June 30, 2011 - $361
For the period July 1, 2011 to June 30, 2012 - $372
For the period July 1, 2012 to June 30, 2013 - $383
For the period July 1, 2013 to June 30, 2014 - $394
For the period July 1, 2014 to June 30, 2015 - $405
For the period July 1, 2015 to June 30, 2016 - $416
For the period July 1, 2016 to June 30, 2017 - $427
For the period July 1, 2017 to June 30, 2018 - $438
For the period July 1, 2018 to June 30, 2019 - $449
For the period July 1, 2019 to June 30, 2020 - $460
```

the maintenance of a security deposit in the sum of \$3,000, and the filing of an insurance policy in the minimum amount of \$250,000/\$1,000,000 for bodily injury and property damage for each occurrence in the aggregate amount of \$100,000.

#7 In the matter of a proposed revocable consent authorizing 1251 Americas Associates II L.P. and 1221 Avenue Holdings LLC to maintain and use a passageway under and across West 49th Street, west of Avenue of the Americas, in the Borough of Manhattan. The proposed revocable consent is for a term of ten years from July 1, 2010 to June 30, 2020 and provides, among other terms and conditions, for compensation payable to the City according to the following schedule:

```
For the period July 1, 2010 to June 30, 2011 - $108,821 For the period July 1, 2011 to June 30, 2012 - $111,991 For the period July 1, 2012 to June 30, 2013 - $115,161 For the period July 1, 2013 to June 30, 2014 - $118,331 For the period July 1, 2014 to June 30, 2015 - $121,501 For the period July 1, 2015 to June 30, 2016 - $124,671 For the period July 1, 2016 to June 30, 2017 - $127,841 For the period July 1, 2017 to June 30, 2018 - $131,011 For the period July 1, 2018 to June 30, 2019 - $134,181 For the period July 1, 2019 to June 30, 2020 - $137,351
```

the maintenance of a security deposit in the sum of \$137,400, and the filing of an insurance policy in the minimum amount of \$1,250,000/\$5,000,000 for bodily injury and property

damage for each occurrence in the aggregate amount of

#8 In the matter of a proposed revocable consent authorizing The New York and Presbyterian Hospitals, Inc. to maintain and use a pedestrian tunnel under and across York Avenue, north of East 68th Street, in the Borough of Manhattan. The proposed revocable consent is for a term of ten years from July 1, 2008 to June 30, 2018 and provides, among other terms and conditions, for compensation payable to the City according to the following schedule:

For the period July 1, 2008 to June 30, 2009 - \$26,809 For the period July 1, 2009 to June 30, 2010 - \$27,613 For the period July 1, 2010 to June 30, 2011 - \$28,417 For the period July 1, 2011 to June 30, 2012 - \$29,221 For the period July 1, 2012 to June 30, 2013 - \$30,025 For the period July 1, 2013 to June 30, 2014 - \$30,829 For the period July 1, 2014 to June 30, 2015 - \$31,633 For the period July 1, 2015 to June 30, 2016 - \$32,437 For the period July 1, 2016 to June 30, 2017 - \$33,241 For the period July 1, 2017 to June 30, 2018 - \$34,045

the maintenance of a security deposit in the sum of \$34,100, and the filing of an insurance policy in the minimum amount of \$1,250,000/\$5,000,000 for bodily injury and property damage for each occurrence in the aggregate amount of \$1,000,000.

#9 In the matter of a proposed revocable consent authorizing J.W. Mays, Inc. to maintain and use a bridge over and across Bond Street, north of Livingston Street, in the Borough of Brooklyn. The proposed revocable consent is for a term of ten years from July 1, 2010 to June 30, 2020 and provides, among other terms and conditions, for compensation payable to the City according to the following schedule:

For the period July 1, 2010 to June 30, 2011 - \$13,216 For the period July 1, 2011 to June 30, 2012 - \$13,601 For the period July 1, 2012 to June 30, 2013 - \$13,986 For the period July 1, 2013 to June 30, 2014 - \$14,371 For the period July 1, 2014 to June 30, 2015 - \$14,756 For the period July 1, 2015 to June 30, 2016 - \$15,141 For the period July 1, 2016 to June 30, 2017 - \$15,526 For the period July 1, 2017 to June 30, 2018 - \$15,911 For the period July 1, 2018 to June 30, 2019 - \$16,296 For the period July 1, 2019 to June 30, 2020 - \$16,681

the maintenance of a security deposit in the sum of \$59,000, and the filing of an insurance policy in the minimum amount of \$1,250,000/\$5,000,000 for bodily injury and property damage for each occurrence in the aggregate amount of

#10 In the matter of a proposed revocable consent authorizing Marina Gafanovich to maintain and use an accessibility ramp and stairs on the north sidewalk of Avenue Z, between East 11th Street and East 12th Street, in the Borough of Brooklyn. The proposed revocable consent is for a term of ten years from July 1, 2009 to June 30, 2019 and provides, among other terms and conditions, for compensation payable to the City according to the following

For the period July 1, 2009 to June 30, 2019 - \$25/annum

the maintenance of a security deposit in the sum of \$1,500, and the filing of an insurance policy in the minimum amount of \$500,000/\$2,000,000 for bodily injury and property damage for each occurrence in the aggregate amount of \$200,000.

#11 In the matter of a proposed revocable consent authorizing Midwood Hall Condominium to construct, maintain and use a fenced-in area, together with a stair and an entrance detail on the south sidewalk of Avenue J, east of Ocean Avenue, in the Borough of Brooklyn. The proposed revocable consent is for a term of ten years from the Date of Approval by the Mayor and provides among other terms and conditions, for compensation payable to the City according to the following schedule:

From the Date of Approval to June 30, 2010 - \$1,500/annum

For the period July 1, 2010 to June 30, 2011 - \$1,545 For the period July 1, 2011 to June 30, 2012 - \$1,590 For the period July 1, 2012 to June 30, 2013 - \$1,635 For the period July 1, 2013 to June 30, 2014 - \$1,680 For the period July 1, 2014 to June 30, 2015 - \$1,725 For the period July 1, 2015 to June 30, 2016 - \$1,770 For the period July 1, 2016 to June 30, 2017 - \$1,815 For the period July 1, 2017 to June 30, 2018 - \$1,860 period July 1 2018 to June 30 2019 - \$1 905 For the period July 1, 2019 to June 30, 2020 - \$1,950

the maintenance of a security deposit in the sum of \$10,000, and the filing of an insurance policy in the minimum amount of \$250,000/\$1,000,000 for bodily injury and property damage for each occurrence in the aggregate amount of \$100,000.

PROPERTY DISPOSITION

CITYWIDE ADMINISTRATIVE

DIVISION OF MUNICIPAL SUPPLY SERVICES

AUCTION

SERVICES

PUBLIC AUCTION SALE NUMBER 10001-L

NOTICE IS HEREBY GIVEN of a bi-weekly public auction of City fleet vehicles consisting of cars, vans, light duty vehicles,

trucks, heavy equipment and miscellaneous automotive equipment to be held on Wednesday, January 20, 2010 (SALE NUMBER 10001-L). This auction is held every other Wednesday unless otherwise notified. Viewing is on auction day only from 8:30 A.M. until 9:00 A.M. The auction begins at 9:00 A.M.

LOCATION: 570 Kent Avenue, Brooklyn, NY (in the Brooklyn Navy Yard between Taylor and Clymer Streets).

A listing of vehicles to be offered for sale in the next auction can be viewed on our website, on the Friday prior to the sale date at: http://www.nyc.gov/autoauction Terms and Conditions of sale can also be viewed on this site.

For further information, please call (718) 417-2155 or (718) 625-1313.

j11-20

POLICE

OWNERS ARE WANTED BY THE PROPERTY CLERK DIVISION OF THE NEW YORK CITY POLICE DEPARTMENT.

The following listed property is in the custody, of the Property Clerk Division without claimants.

Recovered, lost, abandoned property, property obtained from prisoners, emotionally disturbed, intoxicated and deceased persons; and property obtained from persons incapable of caring for themselves.

Motor vehicles, boats, bicycles, business machines, cameras, calculating machines, electrical and optical property, furniture, furs, handbags, hardware, jewelry, photographic equipment, radios, robes, sound systems, surgical and musical instruments, tools, wearing apparel, communications equipment, computers, and other miscellaneous articles.

INQUIRIES

Inquiries relating to such property should be made in the Borough concerned, at the following office of the Property Clerk.

FOR MOTOR VEHICLES

(All Boroughs):

- College Auto Pound, 129-01 31 Avenue, College Point, NY 11354, (718) 445-0100
- Gowanus Auto Pound, 29th Street and 2nd
- Avenue, Brooklyn, NY 11212, (718) 832-3852
- Erie Basin Auto Pound, 700 Columbia Street, Brooklyn, NY 11231, (718) 246-2029

FOR ALL OTHER PROPERTY

- Manhattan 1 Police Plaza, New York, NY 10038, (212) 374-4925.
- Brooklyn 84th Precinct, 301 Gold Street,
- Brooklyn, NY 11201, (718) 875-6675. Bronx Property Clerk 215 East 161 Street,
- Bronx, NY 10451, (718) 590-2806. Queens Property Clerk - 47-07 Pearson Place,
- Long Island City, NY 11101, (718) 433-2678.
- Staten Island Property Clerk 1 Edgewater Plaza, Staten Island, NY 10301, (718) 876-8484.

j1-d31

PROCUREMENT

"The City of New York is committed to achieving excellence in the design and construction of its capital program, and building on the tradition of innovation in architecture and engineering that has contributed to the City's prestige as a global destination. The contracting opportunities for construction/construction services and construction related services that appear in the individual agency listings below reflect that committment to excellence."

CITYWIDE ADMINISTRATIVE **SERVICES**

DIVISION OF MUNICIPAL SUPPLY SERVICES

■ VENDOR LISTS

Goods

ACCEPTABLE BRAND LIST – In accordance with PPB Rules, Section 2-05(c)(3), the following is a list of all food items for which an Acceptable Brands List has been established

- Mix, Biscuit AB-14-1:92 Mix, Bran Muffin AB-14-2:91 Mix, Corn Muffin AB-14-5:91
- 3. Mix, Pie Crust - AB-14-9:91
- Mixes, Cake AB-14-11:92A 5.
- Mix, Egg Nog AB-14-19:93 6.
- Canned Beef Stew AB-14-25:97 Canned Ham Shanks - AB-14-28:91
- Canned Corned Beef Hash AB-14-26:94
- 10. Canned Boned Chicken AB-14-27:91
- 11. Canned Corned Beef AB-14-30:91
- 12. Canned Ham, Cured AB-14-29:91
- 13. Complete Horse Feed Pellets AB-15-1:92
- 14. Canned Soups AB-14-10:92D
- 15. Infant Formula, Ready to Feed AB-16-1:93
- 16. Spices AB-14-12:95 17. Soy Sauce - AB-14-03:94
- 18. Worcestershire Sauce AB-14-04:94

Application for inclusion on the above enumerated Acceptable Brand Lists for foods shall be made in writing and addressed to: Purchase Director, Food Unit, Department of Citywide Administrative Services, Division of Municipal Supply Services, 1 Centre Street, 18th Floor, New York, NY 10007. (212) 669-4207.

jy17-j4

EQUIPMENT FOR DEPARTMENT OF SANITATION -

In accordance with PPB Rules, Section 2.05(c)(3), an acceptable brands list will be established for the following equipment for the Department of Sanitation:

- A. Collection Truck Bodies
- B. Collection Truck Cab Chassis
- C. Major Component Parts (Engine, Transmission, etc.)

Applications for consideration of equipment products for inclusion on the acceptable brands list are available from: Vendor Relations, Department of Citywide Administrative Services, Division of Municipal Supply Services, 1 Centre Street, 18th Floor, New York, NY 10007. (212) 669-8610.

jy17-j4

OPEN SPACE FURNITURE SYSTEMS - CITYWIDE - In accordance with PPB Rules, Section 2.05(c)(3), an Acceptable Brands List, #AB-17W-1:99, has been established for open space furniture systems.

Application for consideration of product for inclusion on this acceptable brands list shall be made in writing and addressed to: Vendor Relations, Department of Citywide Administrative Services, Division of Municipal Supply Services, 1 Centre Street, 18th Floor, New York, NY 10007, (212) 669-8610.

jy17-j4

ENVIRONMENTAL PROTECTION

CONTRACT MANAGEMENT SERVICES

■ SOLICITATIONS

 $Services\ (Other\ Than\ Human\ Services)$

USGS-WAWA - PROVIDE SUBSURFACE

INVESTIGATION TECHNIQUES - Government to Government - PIN# 82610W000108 - DUE 01-25-10 AT 4:00 P.M. - DEP, Bureau of Environmental Design and Construction intends to enter into a Government to Government procurement Agreement with the US Geological Survey for USGS-WAWA: Provide Subsurface Investigation Techniques. The United States Geological Survey will provide subsurface investigation techniques that will support engineering investigations and designs for City Tunnels and upstate tunnels. Any firm which believes it can also provide the required service is invited to do so, indicated by letter to: Department of Environmental Protection, Agency Chief Contracting Officer, 59-17 Junction Blvd., 17th Floor, Flushing, New York 11373. Debra Butlien (718) 595-3423. Bid Room (718) 595-3265.

i11-15

BUREAU OF WATER AND SEWER OPERATIONS

SOLICITATIONS

Services (Other Than Human Services)

RE-BID: HANDLING, REMOVAL AND DISPOSAL OF HAZARDOUS MATERIALS, CITYWIDE - Competitive Sealed Bids - PIN# 82610HMHDC10 - DUE 02-02-10 AT 11:30 A.M. - RE-BID: Project HHMD-2010R2. DocumentFee: \$80.00. There will be a mandatory pre-bid conference on 1/25/2010 at 10:00 A.M. at 96-05 Horace Harding Expressway, 3rd Floor Conference Room #1, Corona, NY 11373. The Project Manager is Shay McAtamney (718) 595-4168. Vendor ID#: 62795

Use the following address unless otherwise specified in notice, to secure, examine or submit bid/proposal documents, vendor pre-qualification and other forms; specifications/ blueprints; other information; and for opening and reading of bids at date and time specified above.

Department of Environmental Protection 59-17 Junction Blvd., 17th Floor, Flushing, NY 11373. Greg Hall (718) 595-3236.

FIRE

SOLICITATIONS

Services (Other Than Human Services)

BID EXTENSION: LANDSCAPING SERVICES Competitive Sealed Bids – PIN# 057090002691 – DUE 02-16-10 AT 4:00 P.M. – BID EXTENSION: Vendor Source ID#: 65502. Last day for questions: no later than ten (10) business days prior to the Bid Submission date.

Use the following address unless otherwise specified in notice, to secure, examine or submit bid/proposal documents, vendor pre-qualification and other forms; specifications/blueprints; other information; and for opening and reading of bids at date and time specified above.

Fire Department, 9 MetroTech Center, 5th Floor, Brooklyn, NY 11201. Kristina LeGrand (718) 999-1234,

legrankm@fdny.nyc.gov

☞ j14

HEALTH AND HOSPITALS CORPORATION

The New York City Health and Hospitals Corporation is regularly soliciting bids for supplies and equipment at its Central Purchasing Offices, 346 Broadway, New York City, Room 516, for its Hospitals and Diagnostic and Treatment Centers. All interested parties are welcome to review the bids that are posted in Room 516 weekdays between 9:00 a.m. and 4:30 p.m. For information regarding bids and the bidding process, please call (212) 442-3863.

■ SOLICITATIONS

FLUID RESISTANT HAMPER BAGS - Competitive Sealed Bids – PIN# 21-10-016 – DUE 01-27-10 ÂT 2:00 P.M.

Use the following address unless otherwise specified in notice, to secure, examine or submit bid/proposal documents, vendor pre-qualification and other forms; specifications/ blueprints; other information; and for opening and reading of bids at date and time specified above.

Jacobi Medical Center, Purchasing Dept., Building #4 Rm. 7S10, 1400 Pelham Parkway, Bronx, NY 10461. Karyn Hill (718) 918-3149, karyn.hill@nbhn.net.

☞ j14

Goods & Services

REPAIR CLEAVER BROOK BOILER UNIT #2 AT NORTH CENTRAL BRONX HOSPITAL – Competitive Sealed Bids - PIN# 21-10-013A - DUE 02-08-10 AT 2:00 P.M. - Voluntary pre-bid meeting is scheduled for 1/25/2010 at 11:00 A.M. at North Central Bronx Hospital, 3424 Kossuth Avenue, Bronx, NY 10467. Contact Karyn Hill at $\left(718\right)$ 918-3149 for meeting location.

Use the following address unless otherwise specified in notice, to secure, examine or submit bid/proposal documents, vendor pre-qualification and other forms; specifications/ blueprints; other information; and for opening and reading of bids at date and time specified above.

Jacobi Medical Center, Purchasing Department, Nurses Residence, Building #4, Room 7S16, 1400 Pelham Parkway S. and Eastchester Road, Bronx, NY 10461. Karyn Hill (718) 918-3149, karyn.hill@nbhn.net

☞ j14

HOMELESS SERVICES

■ SOLICITATIONS

 $Human/Client\ Service$

SHELTER-BASED MEDICAL SERVICES – Request for Proposals – PIN# 071-11S-03-1366 – DUE 02-24-10 AT 2:00 P.M. – The Department of Homeless Services ("DHS") is seeking an Article 28-Certified Health Care Agency or Hospital to provide screening, assessment, and episodic medical and psychiatric services to men residing in the Atlantic Men's shelter at 1322 Bedford Avenue, Brooklyn, NY 11216. The provider must have the ability to triage, appropriately; work within a social services framework; and understand that medical and psychiatric screening and evaluation are integral steps towards a client's achieving permanency are vital skills, preferably honed from experience in providing health care in similar settings.

A pre-proposal conference is scheduled for Tuesday, January 26, 2010 at 2:00 P.M. located at The Department of Homeless Services, 33 Beaver Street, 17th Floor Conference Room 1770, New York, New York 10004. Attendance is optional but strongly recommended. When arriving please allow enough time for any security clearance measures.

A site visit at the Atlantic Men's shelter location: 1322 Bedford Avenue, Brooklyn, NY 11216, is scheduled for Tuesday, February 2nd at 11:00 A.M.

A copy of the Request for Proposals is available for pick-up at DHS, 33 Beaver Street, 13th Floor, Bid Desk, New York, New York or by accessing the documents on-line at www.nyc.gov/cityrecord until Wednesday, February 24, 2010, after which time, pick-up at 33 Beaver will be the only means of obtaining a copy.

Use the following address unless otherwise specified in notice, to secure, examine or submit bid/proposal documents, vendor pre-qualification and other forms; specifications/ blueprints; other information; and for opening and reading of bids at date and time specified above.

Department of Homeless Services, 33 Beaver Street, New York, NY 10004. Mark Layne, Contract Officer (212) 361- $8437,\,mlayne@dhs.nyc.gov$

☞ j14

OFFICE OF CONTRACTS AND PROCUREMENT

SOLICITATIONS

Human / Client Service

CORRECTION: TRANSITIONAL RESIDENCES FOR HOMELESS/ DROP-IN CENTERS – Competitive Sealed Proposals – Judgment required in evaluating proposals - PIN# 071-00S-003-262Z – DUE 06-27-11 AT 10:00 A.M. – CORRECTION: The Department of Homeless Services is soliciting proposals from organizations interested in developing and operating transitional residences for homeless adults and families including the Neighborhood Based Cluster Residence and drop-in centers for adults. This is an open-ended solicitation; there is no due date for submission.

Use the following address unless otherwise specified in notice, to secure, examine or submit bid/proposal documents, vendor pre-qualification and other forms; specifications/ blueprints; other information; and for opening and reading of bids at date and time specified above.

Department of Homeless Services, 33 Beaver Street 13th Floor, New York, NY 10004.

Marta Zmoira (212) 361-0888, mzmoira@dhs.nyc.gov

j6-20

HOUSING AUTHORITY

■ SOLICITATIONS

Construction / Construction Services

REPAIRING EXTERIOR BRICKWORK AND PARAPET WALL REPLACEMENT AT FARRAGUT HOUSES

Competitive Sealed Bids – PIN# BW7006139 – DUE 02-02-10 AT 10:30 A.M. – Bid documents are available Monday through Friday, 9:00 A.M. to 4:00 P.M., for a $$25.00\ {
m fee}$ in the form of a money order or certified check made payable to

Use the following address unless otherwise specified in notice, to secure, examine or submit bid/proposal documents, vendor pre-qualification and other forms; specifications/ blueprints; other information; and for opening and reading of bids at date and time specified above. Housing Authority, 90 Church Street, 11th Floor

New York, NY 10007. Gloria Guillo, MPA, CPPO (212) 306-3121.

j12-19

ELEVATOR REHABILITATION AND MAINTENANCE AND SERVICE FOR TWELVE (12) ELEVATORS AT ST.

MARY'S PARK – Competitive Sealed Bids PIN# EV9020162 - DUE 02-04-10 AT 10:00 A.M. - Bid documents are available Monday through Friday, 9:00 A.M. to 4:00 P.M. for a \$25.00 fee in the form of a money order or certified check made payable to NYCHA.

Use the following address unless otherwise specified in notice, to secure, examine or submit bid/proposal documents, vendor pre-qualification and other forms; specifications/ blueprints; other information; and for opening and reading of bids at date and time specified above. Housing Authority, 90 Church Street, 11th Floor New York, NY 10007. Gloria Guillo, MPA, CPPO

SIDEWALK SHEDS REQUIREMENTS CONTRACT FOR VARIOUS LOCATIONS, BROOKLYN AND STATEN ISLAND – Competitive Sealed Bids

(212) 306-3121, gloria.guillo@nycha.nyc.gov

PIN# BW9021242 - DUE 02-03-10 AT 10:00 A.M. - Bid documents are available Monday through Friday, 9:00 A.M. to 4:00 P.M., for a \$25.00 fee in the form of a money order or certified check made payable to NYCHA.

Use the following address unless otherwise specified in notice, to secure, examine or submit bid/proposal documents, vendor pre-qualification and other forms; specifications/ blueprints; other information; and for opening and reading of bids at date and time specified above. Housing Authority, 90 Church Street, 11th Floor New York, NY 10007. Gloria Guillo, MPA, CPPO (212) 306-3121.

j13-20

SIDEWALK SHEDS REQUIREMENTS CONTRACT FOR VARIOUS LOCATIONS, THE BRONX AND

QUEENS - Competitive Sealed Bids - PIN# BW9021241 -DUE 02-04-10 AT 10:30 A.M. – Bid documents are available Monday through Friday, 9:00 A.M. to 4:00 P.M., for a \$25.00 fee in the form of a money order or certified check made payable to NYCHA.

Use the following address unless otherwise specified in notice, to secure, examine or submit bid/proposal documents, vendor pre-qualification and other forms; specifications/ blueprints; other information; and for opening and reading of bids at date and time specified above.

Housing Authority, 90 Church Street, 11th Floor New York, NY 10007. Gloria Guillo, MPA, CPPO (212) 306-3121.

☞ j14-21

SIDEWALK SHEDS REQUIREMENTS CONTRACT FOR VARIOUS LOCATIONS, MANHATTAN

Competitive Sealed Bids - PIN# BW9021239 - DUE 02-02-10 AT 11:00 A.M. – Bid documents are available Monday through Friday, 9:00 A.M. to 4:00 P.M., for a \$25.00 fee in the form of a money order or certified check made payable to

 $\it Use the following address unless otherwise specified in$ notice, to secure, examine or submit bid/proposal documents, vendor pre-qualification and other forms; specifications/ blueprints; other information; and for opening and reading of bids at date and time specified above.

Housing Authority, 90 Church Street, 11th Floor New York, NY 10007. Gloria Guillo (212) 306-3121.

j12-19

JUVENILE JUSTICE

■ SOLICITATIONS

Human/Client Service PROVISION OF MENTAL HEALTH SERVICES FOR

YOUTH IN DETENTION - Negotiated Acquisition -Judgment required in evaluating proposals PIN# 13010DJJMH1 - DUE 02-05-10 AT 3:00 P.M. - The New York City Department of Juvenile Justice (DJJ) is seeking an appropriately qualified vendor to deliver quality, timely, integrated and comprehensive mental health services to youth in DJJ's custody. The mental health services to be delivered under this solicitation will be provided at DJJ's three directly-operated secure detention facilities, with some services provided at non-secure detention group home sites. The proposed contract term is April 1, 2010 through March 31, 2013, with one 3-year option to renew. Applicants must be appropriately licensed to provide mental health services in the State of New York at the time of application.

This Request for Applications and all attachments will be available online at www.nyc.gov/cityrecord, or may be obtained in person from January 11, 2010 through January 29, 2010, 9:30 A.M. - 4:30 P.M. Monday through Friday (except holidays) at 110 William Street, 14th Floor, New York, New York, 10038.

The Due Date and Time for all Applications is February 5, 2010 at 3:00 P.M.

Any person/messenger picking up the Request for Applications must provide a contact name and the recipient organization's name and address.

Use the following address unless otherwise specified in notice, to secure, examine or submit bid/proposal documents, vendor pre-qualification and other forms; specifications/ blueprints; other information; and for opening and reading of bids at date and time specified above. Department of Juvenile Justice, 110 William Street 14th Floor, New York, NY 10038. Chuma Uwechia (212) 442-7716, procurement@djj.nyc.gov

j11-15

PROVISION OF NON-SECURE DETENTION GROUP

HOMES - Negotiated Acquisition - Judgment required in evaluating proposals - PIN# 13010DJJ000 - DUE 06-30-11 AT 2:00 P.M. - The Department of Juvenile Justice is soliciting applications from organizations interested in operating non-secure detention group homes in New York City. This is an open-ended solicitation; applications will be accepted on a rolling basis until 2:00 P.M. on 6/30/11.

Use the following address unless otherwise specified in notice, to secure, examine or submit bid/proposal documents, vendor pre-qualification and other forms; specifications/ blueprints; other information; and for opening and reading of bids at date and time specified above.

Department of Juvenile Justice, 110 William Street 14th Floor, New York, NY 10038.

Chuma Uwechia (212) 442-7716, cuwechia@djj.

jy1-d16

PARKS AND RECREATION

REVENUE AND CONCESSIONS

SOLICITATIONS

Services (Other Than Human Services)

RENOVATION, OPERATION, AND MAINTENANCE OF A GOLF DRIVING RANGE - Competitive Sealed Proposals - Judgment required in evaluating proposals - PIN# Q1-DR -DUE 02-26-10 AT 3:00 P.M. - And the development or renovation, operation, and maintenance of a clubhouse and ancillary facilities at 232-01 Northern Boulevard in Alley Pond Park, Douglaston, Queens.

Parks will hold an on-site proposer meeting and site tour on Wednesday, January 27, 2010 at 11:00 A.M. at the proposed concession site, which is located at 232-01 Northern Boulevard, Queens. We will be meeting in front of the existing clubhouse.

TELECOMMUNICATION DEVICE FOR THE DEAF (TDD) 212-504-4115

Use the following address unless otherwise specified in notice, to secure, examine or submit bid/proposal documents, vendor pre-qualification and other forms; specifications/ blueprints; other information; and for opening and reading of bids at date and time specified above. Parks and Recreation, The Arsenal-Central Park

 $830\ Fifth\ Avenue,\ Room\ 407,\ New\ York,\ NY\ 10021.$ $Joel\ Metlen\ (212)\ 360\text{-}1397, joel.metlen@parks.nyc.gov$

i6-20

SALE OF SPECIALTY FOOD FROM MOBILE FOOD UNITS AT VARIOUS VENDING LOCATIONS -

Competitive Sealed Proposals - Judgment required in evaluating proposals - PIN# CWP-CP-2010 – DUE 02-10-10 AT 3:00 P.M. - Throughout Central Park and Theodore Roosevelt Park, Manhattan.

TELECOMMUNICATION DEVICE FOR THE DEAF (TDD) 212-504-4115.

Use the following address unless otherwise specified in notice, to secure, examine or submit bid/proposal documents, vendor pre-qualification and other forms; specifications/ blueprints; other information; and for opening and reading of bids at date and time specified above.

Parks and Recreation, The Arsenal-Central Park 830 Fifth Avenue, Room 407, New York, NY 10021. Joel Metlen (212) 360-1397, joel.metlen@parks.nyc.gov

i6-20

SCHOOL CONSTRUCTION AUTHORITY

CONTRACT ADMINISTRATION

SOLICITATIONS

Construction / Construction Services

SCIENCE LAB UPGRADE – Competitive Sealed Bids – PIN# SCA10-12073D-1 - DUE 01-27-10 AT 10:30 A.M. -JHS 303 (Brooklyn). Project Range: \$1,020,000.00 to \$1,080,000.00 Non-refundable bid document charge: \$100.00, certified check or money order only. Make payable to the New York City School Construction Authority. Bidders must be pre-qualified by the SCA.

Use the following address unless otherwise specified in notice, to secure, examine or submit bid/proposal documents, vendor pre-qualification and other forms; specifications/ blueprints; other information; and for opening and reading of bids at date and time specified above.

School Construction Authority, 30-30 Thomson Avenue Long Island City, NY 11101. Stacia Edwards (718) 752-5849 sedwards@nycsca.org

j11-15

AGENCY PUBLIC HEARINGS ON CONTRACT AWARDS

"These Hearings may be cablecast on NYC TV Channel 74 on Sundays, from 5:00 p.m. to 7:00 p.m. For more information, visit: www.nyc.gov/tv" NOTE: Individuals requesting Sign Language Interpreters should contact the Mayor's Office of Contract Services, Public Hearings Unit, 253 Broadway, 9th Floor, New York, N.Y. 10007, (212) 788-7490, no later than SEVEN (7) BUSINESS DAYS PRIOR TO THE PUBLIC HEARING. TDD users should call Verizon relay services.

HEALTH AND MENTAL HYGIENE

PUBLIC HEARING

NOTICE IS HEREBY GIVEN that a Contract Public Hearing will be held on Thursday, January 21, 2010, in Spector Hall, 22 Reade Street, Main Floor, Borough of Manhattan, commencing at 10:00 A.M. on the following:

IN THE MATTER of a proposed contract between the Department of Health and Mental Hygiene and the Contractor listed below, to provide Ryan White and HIV Prevention Services. The contract term shall be from March 1, 2010 to August 31, 2010.

Contractor/Address

Public Health Solutions, Inc. 220 Church Street, 5th Floor, New York, NY 10013

PIN# 10AE077701R0X00 Amount \$79,000,000

The proposed contractor has been selected by means of Negotiated Acquisition Extension pursuant to Section 3-04 (b) (2) (iii) of the Procurement Policy Board Rules.

A draft copy of the proposed contract is available for public inspection at the New York City Department of Health and Mental Hygiene, Office of Contracts, 93 Worth Street, Room 812, New York, NY 10013, from January 14, 2010 to January 21, 2010, excluding Weekends and Holidays, from 10:00 A.M. to 4:00 P.M.

☞ j14

☞ j14

SMALL BUSINESS SERVICES

■ PUBLIC HEARING

NOTICE IS HEREBY GIVEN that a Contract Public Hearing will be held on Thursday, January 21, 2010, in Spector Hall, 22 Reade Street, Main Floor, Borough of Manhattan, commencing at 10:00 A.M. on the following:

IN THE MATTER of a proposed contract between the Department of Small Business Services (SBS) and the Contractor listed below, to provide business and economic development programs in the Borough of Queens. The contract term shall be from July 1, 2009 to June 30, 2010.

Contractor/Address

Queens Economic Development Corporation 120-55 Queens Blvd. Kew Gardens, NY 11424

Amount \$115,000

PIN # 801-SBS100067

The proposed contractor is being funded through City Council Discretionary Funds Appropriation, pursuant to Section 1-02 (e) of the Procurement Board Rules.

A draft copy of the proposed contract is available for public inspection at the Department of Small Business Services, 110 William Street, 7th Floor, New York, NY 10038, from January 14, 2010 to January 21, 2010, excluding Weekends and Holidays, from 9:00 A.M. to 5:00 P.M.

Anyone who wishes to speak at this public hearing should request to do so in writing. The written request must be received by the Agency within 5 business days after publication of this notice. Written requests to speak should be sent to Mr. Daryl Williams, ACCO, Department of Small Business Services, 110 William Street, 7th Floor, New York, NY 10038, or email to: dwilliams@sbs.nyc.gov.

SPECIAL MATERIALS

CAMPAIGN FINANCE BOARD

■ NOTICE

NOTICE DESCRIBING THE ORGANIZATION OF THE NEW YORK CITY CAMPAIGN FINANCE BOARD

PURSUANT TO NEW YORK CITY CHARTER SECTION 1067, notice is hereby provided describing the organization of the New York City Campaign Finance Board (the "Board"). The Board consists of five members, two appointed by the mayor, two appointed by the speaker of the City Council, and a chairperson appointed by the mayor after consultation with the speaker. The Board employs an executive director and a deputy executive director. The staff of the Board is organized into the following units: Auditing and Accounting, Candidate Services, Press, Administrative Services, Legal, Communications, Data Operations, Systems Administration, Special Compliance and Policy Assurance, and Management Analysis and Operations.

☞ j14

ENVIRONMENTAL PROTECTION

NOTICE

The New York City Department of Environmental Protection, Bureau of Water Supply - Watershed Lands and Community Planning is posting this notice for the annual adjustment to Fee Schedule for Revocable Land Use Permits. Each year, there is an annual adjustment to the fees NYCDEP charges for Revocable Land Use Permits. This annual adjustment is based on the United States Bureau of Labor Statistic's Consumer Price Index (CPI-W). For 2010, the annual adjustment is 0%. For a copy of the Fee Schedule, contact Judy Lapiner - Permit Specialist (914) 742-2076, jlapiner@dep.nyc.gov, 465 Columbus Ave., Suite 350, Valhalla, NY 10595-1336.

j11-15

HOUSING PRESERVATION & DEVELOPMENT

NOTICE

OFFICE OF ENFORCEMENT & NEIGHBORHOOD SERVICES
CERTIFICATION OF NO HARASSMENT UNIT

CERTIFICATION OF NO HARASSMENT UNIT

REQUEST FOR COMMENT ON APPLICATION FOR CERTIFICATION OF NO HARASSMENT PURSUANT TO LOCAL LAW 19 OF 1983

DATE OF NOTICE: January 11, 2010

TO: OCCUPANTS, FORMER OCCUPANTS AND OTHER INTERESTED PARTIES OF

Address	Application#	Inquiry Period
$126~\mathrm{West}~131\mathrm{st}~\mathrm{Street},$	Manhattan - 107/09 - December	1, 2006 to Present
$134~{ m West}~120{ m th}~{ m Street},$	Manhattan - 108/09 - December	14, 2006 to Present
419 West 141st Street,	Manhattan - 109/09 - December	14, 2006 to Present
1235 Dean Street,	$Brooklyn -\ 111/09 - December$	28, 2006 to Present

The Department of Housing Preservation and Development has received an application for a certification that during the inquiry period noted for the premises above, that no harassment has occurred at such premises in the form of threats, use of physical force, deprivation of essential services such as heat, water, gas or electric, or by any other conduct intended to cause persons to vacate the premises or waive rights related to their occupancy. Upon the issuance of a Certification, an owner can legally convert the premises to non-single room occupancy use.

Comments as to whether harassment has occurred at the premises should be submitted to the Anti-Harassment Unit, 100 Gold Street, 3rd Floor, New York, NY 10038, by letter postmarked not later than 30 days from the date of this notice or by an in-person statement made within the same

period. To schedule an appointment for an in-person statement please call (212) 863-5277, (212) 863-8211 or (212 863-8298.

j11-19

OFFICE OF ENFORCEMENT & NEIGHBORHOOD SERVICES
CERTIFICATION OF NO HARASSMENT UNIT

REQUEST FOR COMMENT ON
APPLICATION FOR CERTIFICATION OF NO
HARASSMENT
PURSUANT TO THE SPECIAL GREENPOINTWILLIAMSBURG
DISTRICT PROVISIONS OF THE ZONING
RESOLUTION

DATE OF NOTICE: January 11, 2010

TO: OCCUPANTS, FORMER OCCUPANTS AND OTHER INTERESTED PARTIES OF

AddressApplication#Inquiry Period49 South 1st Street, Brooklyn - 110/09 - October 4, 2004 to Present

Prior to the issuance of a permit by the Department of Buildings for the alteration or demolition of residential buildings in certain areas of the **Special Greenpoint-Williamsburg District**, the Department of Housing Preservation and Development is required to certify that: 1) prior to evicting or otherwise terminating the occupancy of any tenant preparatory to alteration or demolition, the owner shall have notified HPD of the owner's intention to alter or demolish the building and 2) the eviction and relocation practices followed by the owner of the building satisfy all applicable legal requirements and that no harassment has occurred.

The owner of the building located at the above-referenced address seeks the issuance of an HPD Certification. The owner has represented and certified to HPD of the owner's intention to alter or demolish the building and that the eviction and relocation practices followed by the owner satisfy all applicable legal requirements and that no harassment has occurred. For your information HPD considers harassment to include, but not be limited to, the threatened or actual use of physical force, deprivation of essential services such as heat, water, gas or electric, or any other conduct intended to cause persons to vacate the premises or waive rights related to their occupancy.

HPD requests that if you have any comments or evidence of unlawful eviction and relocation practices or harassment occurring at the above referenced premises that you notify the Anti-Harassment Unit, 3rd Floor, 100 Gold Street, New York, NY 10038, by letter postmarked not later than 30 days from the date of this notice or by an in-person statement made within the same period. To schedule an appointment for an in-person statement please call (212) 863-5277, (212) 863-8211 or (212) 863-8298.

j11-19

LATE NOTICE

COMMUNITY BOARDS

PUBLIC HEARINGS

PUBLIC NOTICE IS HEREBY GIVEN THAT the following matters have been scheduled for public hearing by Community Boards:

BOROUGH OF BROOKLYN

COMMUNITY BOARD NO. 04 - Wednesday, January 20, 2010 at 6:00 P.M., Hope Gardens Multi Service Center, 195 Linden Street, Brooklyn, NY

#C 100162HAK

IN THE MATTER OF an application submitted by the Department of Housing Preservation and Development (HPD), pursuant to Section 197-c of the New York City Charter for the disposition of such property; and an Urban Development Action Area Project to facilitate development of a six-story building tentatively known as Knickerbocker Commons, with approximately 24 residential units and community facility space.

j14-20

READER'S GUIDE

The City Record (CR) is, published each business day and includes notices of proposed New York City procurement actions, contract awards, and other procurement-related information. Solicitation notices for most procurements valued at or above \$100,000 for information technology and for construction and construction related services, above \$50,000 for other services, and above \$25,000 for other goods are published for at least one day. Other types of procurements, such as sole source, require notice in the City Record for five consecutive days. Unless otherwise specified, the agencies and offices listed are open for business Mondays thru Fridays from 9:00 A.M. to 5:00 P.M. except legal holidays.

NOTICE TO ALL NEW YORK CITY CONTRACTORS

The New York State Constitution ensures that all laborers. workers or mechanics employed by a contractor or subcontractor doing public work are to be paid the same wage rate that prevails in the trade where the public work is being done. Additionally, New York State Labor Law §§ 220 and 230 provide that a contractor or subcontractor doing public work in construction or building service must pay its employees no less than the prevailing wage. Section 6-109 (the Living Wage Law) of the New York City Administrative Code also provides for a "living wage", as well as prevailing wage, to be paid to workers employed by City contractors in certain occupations. The Comptroller of the City of New York is mandated to enforce prevailing wage. Contact the NYC Comptrollers Office at www.comptroller.nyc.gov, click on Labor Law Schedules to view rates.

New York City's "Burma Law" (Local Law No. 33 of 1997) No Longer to be Enforced. In light of the United States Supreme Court's decision in **Crosby v. National Foreign Trade Council**, 530 U.S. 363 (2000), the City has determined that New York City's Local Law No. 33 of 1997 (codified in Administrative Code Section 6-115 and Charter Section 1524), which restricts City business with banks and companies doing business in Burma, is unconstitutional. This is to advise, therefore, that the language relating to Burma contained in existing New York City contracts may not be enforced

CONSTRUCTION/CONSTRUCTION SERVICES OR CONSTRUCTION RELATED SERVICES

The City of New York is committed to achieving excellence in the design and construction of its capital program, and building on the tradition of innovation in architecture and engineering that has contributed to the City's prestige as a global destination.

VENDOR ENROLLMENT APPLICATION

New York City procures approximately \$7 billion worth of goods, services, construction and construction-related services every year. The NYC Procurement Policy Board Rules require that agencies primarily solicit from established mailing lists called bidder/proposer lists. To register for these lists--free of charge-, prospective suppliers should fill out and submit the NYC-FMS Vendor Enrollment application.

- Online at http://nyc.gov/selltonyc
- To request a hardcopy application, call the Vendor Enrollment Center at (212) 857-1680.

Attention Existing Suppliers:

Even if you already do business with NYC agencies, be sure to fill out an application. We are switching over to citywide, centralized Bidders Lists instead of the agency-specific lists previously used to issue notices about upcoming contract opportunities. To continue receiving notices of New York City contract opportunities, you must fill out and submit a NYC-FMS Vendor Enrollment application.

If you are uncertain whether you have already submitted an application, call us at (212) 857-1680.

SELLING TO GOVERNMENT TRAINING WORKSHOP

New and experienced vendors are encouraged to register for a free training course on how to do business with New York City. "Selling to Government" workshops are conducted by the Department of Small Business Services, 110 William Street, New York, NY 10038. Morning and afternoon sessions are convened on the first Tuesday of each month. For more information, and to register, call (212) 618-8845.

PRE-QUALIFIED LIST

New York City procurement policy permits agencies to develop and solicit from pre-qualified lists of vendors, under prescribed circumstance. When it is decided by an agency to develop a pre-qualified list, criteria for pre-qualification must be clearly explained in the solicitation and notice of the opportunity to pre-qualify for that solicitation must be published in at least five issues of the CR.

Information and qualification questionnaires for inclusion on such list may be obtained directly from the Agency Chief Contracting Officer at each agency, (see Vendor Information Manual). A completed qualification Questionnaire may be submitted to the Chief Contracting Officer at any time, unless otherwise indicated and action (approval or denial) shall be taken by the agency within 90 days from the date of submission. Any denial or revocation of pre-qualified status can be appealed to the Office of Administrative Trials and Hearings, (OATH), Section 3-11 of the Procurement Policy Board Rules describes the criteria for the general use of pre-qualified lists.

NON-MAYORAL ENTITIES

The following agencies are not subject to Procurement Policy Board rules and do not follow all of the above procedures: City University, Department of Education, Metropolitan Transportation Authority, Health & Hospitals Corporation, Housing Authority. Suppliers interested in applying for inclusion on bidders list should contact these entities directly (see Vendor Information Manual) at the addresses given.

PUBLIC ACCESS CENTER

The Public Access Center is available to suppliers and the public as a central source for supplier-related information through on-line computer access. The Center is located at 253 Broadway, 9th floor, in lower Manhattan, and is open Monday through Friday from 10:00 A.M to 3:00 P.M. For information, contact the Mayor's Office of Contract Services at (212) 788-0010.

ATTENTION: NEW YORK CITY MINORITY AND WOMEN OWNED BUSINESS ENTERPRISES

Join the growing number of Minority and Women Owned Business Enterprises (M/WBEs) that are competing for New York City's business. In order to become certified for the program, your company must substantiate that it: (1) is at least fifty-one percent (51%) owned, operated and controlled by a minority or woman and (2) is either located in New York City or has a significant tie to New York City's business community. To obtain a copy of the certification application and to learn more about the program, contact the New York City Department of Small Business Services, 110 William Street, 2nd Floor, New York, New York 10038 (212) 513-6311.

PROMPT PAYMENT

It is the policy of the City of New York to pay its bills promptly. The Procurement Policy Board Rules generally require that the City pay its bills within 30 days after the receipt of a proper invoice. The City now pays interest on all late invoices. The grace period that formerly existed was eliminated on July 1, 2000. However, there are certain types of payments that are not eligible for interest. These are listed in Section 4-06 of the Procurement Policy Board Rules. The Comptroller and OMB determine the interest rate on late payments twice a year, in January and in July.

PROCUREMENT POLICY BOARD RULES

The Rules may also be accessed on the City Website, http://nyc.gov/selltonyc

COMMON ABBREVIATIONS USED IN THE CR

The CR contains many abbreviations. Listed below are simple explanations of some of the most common ones appearing in the CR:

AB	Acceptable Brands List
AC	Accelerated Procurement
AMT	Amount of Contract
BL	Bidders List
CSB	Competitive Sealed Bidding
	(including multi-step)
CB/PQ	CB from Pre-qualified Vendor List
CP	Competitive Sealed Proposal
	(including multi-step)
CP/PQ	CP from Pre-qualified Vendor List
CR	The City Record newspaper
DA	Date bid/proposal documents available
DUE	Bid/Proposal due date; bid opening date
EM	Emergency Procurement
IG	Intergovernmental Purchasing
LBE	Locally Based Business Enterprise
M/WBE	Minority/Women's Business Enterprise
NA	Negotiated Acquisition
	Date Intent to Negotiate Notice was publish

NA......Negotiated Acquisition
NOTICE....Date Intent to Negotiate Notice was published in CR
OLB......Award to Other Than Lowest Responsible &

OLB......Award to Other Than Lowest Responsible Responsive Bidder/Proposer PIN......Procurement Identification Number

PPBProcurement Policy Board
PQPre-qualified Vendors List

RS.....Source required by state/federal law or grant SCE....Service Contract Short-Term Extension DP....Demonstration Project

SS.....Sole Source Procurement

 $ST/FED.....Subject\ to\ State\ \&/or\ Federal\ requirements$

KEY TO METHODS OF SOURCE SELECTION

The Procurement Policy Board (PPB) of the City of New York has by rule defined the appropriate methods of source selection for City procurement and reasons justifying their use. The CR procurement notices of many agencies include an abbreviated reference to the source selection method utilized. The following is a list of those methods and the abbreviations used:

${\bf CSB}.....{\bf Competitive~Sealed~Bidding}$

(including multi-step)

Special Case Solicitations/Summary of Circumstances:

CPCompetitive Sealed Proposal (including multi-step)

CP/1Specifications not sufficiently definite
CP/2Judgement required in best interest of City
CP/3Testing required to evaluate
CB/PQ/4

$\label{eq:cppq} \text{CP/PQ/4} \dots \text{CB or CP from Pre-qualified Vendor List/}$

 $\label{eq:Advance} A dvance \ qualification \ screening \ needed \\ DPDemonstration \ Project$

SS.......Sole Source Procurement/only one source
RS.....Procurement from a Required Source/ST/FED
NA.....Negotiated Acquisition

For ongoing construction project only: NA/8......Compelling programmatic needs

NA/9........New contractor needed for changed/additional work

NA/10......Change in scope, essential to solicit one or limited number of contractors

NA/11......Immediate successor contractor required due to termination/default $For\ Legal\ services\ only:$

NA/12......Specialized legal devices needed; CP not advantageous

WASolicitation Based on Waiver/Summary of
Circumstances (Client Services/BSB or CP
only)

WA1Prevent loss of sudden outside funding
WA2Existing contractor unavailable/immediate need

WA3Unsuccessful efforts to contract/need continues

IGIntergovernmental Purchasing (award only)

IG/F.....Federal

IG/S.....State

IG/OOther

EMEmergency Procurement (award only) An unforeseen danger to:

EM/A....Life

EM/B.....Safety

EM/C.....Property

EM/D.....A necessary service

ACAccelerated Procurement/markets with significant short-term price fluctuations

SCE.....Service Contract Extension/insufficient time; necessary service; fair price

Award to Other Than Lowest Responsible & Responsive Bidder or Proposer/Reason (award only)

OLB/a.....anti-apartheid preference

OLB/b.....local vendor preference

OLB/c.....recycled preference OLB/d......other: (specify)

HOW TO READ CR PROCUREMENT NOTICES

Procurement Notices in the CR are arranged by alphabetically listed Agencies, and within Agency, by Division if any. The notices for each Agency (or Division) are further divided into three subsections: Solicitations, Awards; and Lists & Miscellaneous notices. Each of these subsections separately lists notices pertaining to Goods, Services, or Construction.

Notices of Public Hearings on Contract Awards appear at the end of the Procurement Section. At the end of each Agency (or Division) listing is a paragraph giving the specific address to contact to secure, examine and/or to submit bid or proposal documents, forms, plans, specifications, and other information, as well as where bids will be publicly opened and read. This address should be used for the purpose specified UNLESS a different one is given in the individual notice. In that event, the directions in the individual notice should be followed. The following is a SAMPLE notice and an explanation of the notice format used by the CR.

SAMPLE NOTICE:

POLICE

DEPARTMENT OF YOUTH SERVICES

■ SOLICITATIONS

 $Services\ (Other\ Than\ Human\ Services)$

BUS SERVICES FOR CITY YOUTH PROGRAM – Competitive Sealed Bids – PIN# 056020000293 – DUE 04-21-03 AT 11:00 A.M.

Use the following address unless otherwise specified in notice, to secure, examine or submit bid/proposal documents, vendor pre-qualification and other forms; specifications/blueprints; other information; and for opening and reading of bids at date and time specified above.

NYPD, Contract Administration Unit, 51 Chambers Street, Room 310, New

York, NY 10007. Manuel Cruz (646) 610-5225.

☞ m27-30

ITEM EXPL

POLICE DEPARTMENT
DEPARTMENT OF
YOUTH SERVICES
SOLICITATIONS

 $Services\ (Other\ Than\ Human\ Services)$

BUS SERVICES FOR CITY YOUTH PROGRAM CSB PIN # 056020000293 DUE 04-21-03 AT 11:00 am

Use the following address unless otherwise specified in notice, to secure, examine-submit bid/proposal documents; etc.

EXPLANATION

Name of contracting division

Type of Procurement action

Category of procurement

Short Title

Method of source selection Procurement identification number Bid submission due 4-21-03 by 11:00 am; bid opening date/time is the same.

Paragraph at the end of Agency Division listing giving contact information, or submit bid/information or and Agency Contact address

NYPD, Contract Administration Unit 51 Chambers Street, Room 310 New York, NY 10007. Manuel Cruz (646) 610-5225.

Indicates New Ad

Date that notice appears in City Record

NUMBERED NOTES

m27-30

Numbered Notes are Footnotes. If a Numbered Note is referenced in a notice, the note so referenced must be read as part of the notice. **1.** All bid deposits must be by company certified check or money order made payable to Agency or Company.