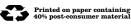


THE CITY RECOR

Official Journal of The City of New York



VOLUME CXXXVI NUMBER 85

MONDAY, MAY 4, 2009

PRICE \$4.00

TABLE OF CONTENTS
PUBLIC HEARINGS & MEETINGS
Board Meetings
Administration for Children's Services .1773
Brooklyn Borough President
Staten Island Borough President1774
City Planning Commission
Community Boards1791
Franchise and Concession Review
Committee
Landmarks Preservation Commission1792
Transportation
PROPERTY DISPOSITION
Citywide Administrative Services 1793
Division of Municipal Supply Services 1793

Sale by Sealed Bid1793
Police
Auction
PROCUREMENT
Administration for Children's Services .1793
Aging
City University
Citywide Administrative Services 1793
Division of Facilities Management and
Construction
Division of Municipal Supply Services 1794
Vendor Lists
Design and Construction
<i>Contract Section</i>
Office of Emergency Management 1794
Health and Hospitals Corporation 1794
Materials Management1794
Health and Mental Hygiene1794

Agency Chief Contracting Officer1794
Homeless Services
Office of Contracts and Procurement1794 $$
Housing Authority
Purchasing Division
Housing Preservation and Development 1795
Division of Maintenance1795
Division of Property Management 1795
Human Resources Administration 1795
Information Technology and
Telecommunications
NYC & Company
Parks and Recreation
Revenue and Concessions 1795
Police
Agency Chief Contracting Officer1796
Sanitation
Agency Chief Contracting Officer1796

Contract Administration1796
<i>Contract Services</i>
Taxi and Limousine Commission $\dots\dots.1797$
Licensing Division
AGENCY PUBLIC HEARINGS
$Homeless \ Services \ \dots \dots 1797$
SPECIAL MATERIALS
$Housing\ Preservation\ and\ Development\ 1797$
Mayor's Office of Environmental
Coordination
Police
Youth and Community Development1799
Changes in Personnel
LATE NOTICE
Office of the Mayor $\dots \dots 1800$

School Construction Authority 1796

THE CITY RECORD

MICHAEL R. BLOOMBERG, Mayor

MARTHA K. HIRST, Commissioner, Department of Citywide Administrative Services. ELI BLACHMAN, Editor of The City Record.

Published Monday through Friday, except legal holidays by the Department of Citywide Administrative Services of the City of New York under Authority of Section 1066 of the New York City Charter.

Subscription-\$500 a year; daily, \$4.00 a copy (\$5.00 by mail) POSTMASTER: Send address changes to THE CITY RECORD, 1 Centre Street, Room 2208, New York, N.Y. 10007 - 1602

Periodicals Postage Paid at New York, N.Y.

Editorial Office 1 Centre Street, Room 2208 New York N.Y. 10007-1602 Telephone (212) 669-8252

Subscription Changes/Information 1 Centre Street, Room 2208 New York N.Y. 10007-1602 Telephone (212) 669-8252

The City of New York Home Page provides Internet access via the WORLD WIDE WEB to solicitations and awards http://www.nyc.gov/cityrecord

PUBLIC HEARINGS AND MEETINGS

See Also: Procurement; Agency Rules

BOARD MEETINGS

■ NOTICE OF MEETINGS

City Planning Commission

Meets in Spector Hall, 22 Reade Street, New York, New York 10007, twice monthly on Wednesday, at 10:00 A.M., unless otherwise ordered by the Commission.

City Council

Meets by Charter twice a month in Councilman's Chamber, City Hall, Manhattan, New York 10007, at 1:30 P.M.

Contract Awards Public Hearing

Meets in Spector Hall, 22 Reade Street, Main Floor, Manhattan, weekly, on Thursday, commencing 10:00 A.M., and other days, times and location as warranted.

Design Commission

Meets in City Hall, Third Floor, Manhattan, New York 10007 on the second Monday of the month, except August. For changes in the schedule, copies of monthly agendas, or additional information, please call (212) 788-3071 or visit our web site at nyc.gov/artcommission

Department of Education

Meets in the Hall of the Board for a monthly business meeting on the Third Wednesday, of each month at 6:00 P.M. The Annual Meeting is held on the first Tuesday of July at 10:00

Board of Elections

32 Broadway, 7th floor, New York, NY 10004, on Tuesday, at 1:30 P.M. and at the call of the Commissioner

Environmental Control Board

Meets at 66 John Street, 10th floor, conference room, New York, NY 10038 at 9:15~A.M., once a month at the call of the

Board of Health

Meets in Room 330, 125 Worth Street, Manhattan, New York 10013, at 10:00 A.M., at the call of the Chairman.

Health Insurance Board

Meets in Room 530, Municipal Building, Manhattan, New York 10007, at call of the Chairman. **Board of Higher Education**

Meets at 535 East 80th Street, Manhattan, New York 10021, at 5:30 P.M., on fourth Monday in January, February, March, April, June, September, October, November and December. Annual meeting held on fourth Monday in May. Citywide Administrative Services

Division Of Citywide Personnel Services will hold hearings as needed in Room 2203, 2 Washington Street, New York, N.Y.

Commission on Human Rights

Meets on 10th floor in the Commission's Central Office, 40 Rector Street, New York, New York 10006, on the fourth Wednesday of each month, at 8:00 A.M.

In Rem Foreclosure Release Board

Meets in Spector Hall, 22 Reade Street, Main Floor, Manhattan, Monthly on Tuesdays, commencing 10:00 A.M., and other days, times and location as warranted.

Franchise And Concession Review Committee

Meets in Spector Hall, 22 Reade Street, Main Floor, Manhattan, Monthly on Wednesdays, Commencing 2:30 P.M., and other days, times and location as warranted.

Real Property Acquisition And Disposition

Meets in Spector Hall, 22 Reade Street, Main Floor, Manhattan, bi-weekly, on Wednesdays, Commencing 10:00 A.M., and other days, times and location as warranted.

Landmarks Preservation Commission

Meets in the Hearing Room, Municipal Building, 9th Floor North, 1 Centre Street in Manhattan on approximately three Tuesday's each month, commencing at 9:30 A.M. unless otherwise noticed by the Commission. For current meeting dates, times and agendas, please visit our website at www.nyc.gov/landmarks.

Employees' Retirement System
Meets in the Boardroom, 22nd Floor, 335 Adams Street,
Brooklyn, New York 11201, at 9:30 A.M., on the third
Thursday of each month, at the call of the Chairman.

Housing Authority
Board Meetings will be held every other Wednesday at 10:00
A.M. (unless otherwise noted) in the Board Room on the 12th Floor of 250 Broadway. These meetings are open to the public. Pre-registration of speakers is required. Those who wish to register must do so at least forty-five (45) minutes before the scheduled Board Meeting. Comments are limited to the items on the agenda. Speakers will be heard in the order of registration. Speaking time will be limited to three (3) minutes. The public comment period will conclude upon all speakers being heard or at the expiration of thirty (30) minutes allotted by law for public comment, whichever occurs

For Board Meeting dates and times, and/or additional information, please visit our website at nyc.gov/nycha or contact us at (212) 306-6088. Copies of the agenda can be picked up at the Office of the Secretary at 250 Broadway, 12th floor, New York, New York, no earlier than 3:00 P.M. on the Friday before the upcoming Wednesday Board Meeting. Any person requiring a reasonable accommodation in order to participate in the Board Meeting, should contact the Office of the Secretary at (212) 306-6088 no later than five (5) business days before the Board Meeting.

Parole Commission

Meets at its office, 100 Centre Street, Manhattan, New York 10013, on Thursday, at 10:30 A.M.

Board of Revision of Awards

Meets in Room 603, Municipal Building, Manhattan, New York 10007, at the call of the Chairman.

Board of Standards and Appeals

Meets at 40 Rector Street, 6th Floor, Hearing Room "E" on Tuesdays at 10:00 A.M. Review Sessions begin at 9:30 A.M. and are customarily held on Mondays preceding a Tuesday public hearing in the BSA conference room on the 9th Floor of 40 Rector Street. For changes in the schedule, or additional information, please call the Application Desk at (212) 513-4670 or consult the bulletin board at the Board's Offices, at 40 Rector Street, 9th Floor.

Tax CommissionMeets in Room 936, Municipal Building, Manhattan, New York 10007, each month at the call of the President.

ADMINISTRATION FOR CHILDREN'S **SERVICES**

■ PUBLIC HEARINGS

NOTICE IS HEREBY GIVEN that a Public Hearing will be held at the Administration for Children's Services, 150 William Street, 9th Floor – Conference Room 9C-1, Borough of Manhattan, on May 15, 2009, commencing at 10:00 A.M. on the following:

IN THE MATTER of one proposed contract between the Administration for Children's Services of the City of New York and the contractor listed below, for the provision of child

care services. The term of the contract will be from approximately July 1, 2009 to June 30, 2011.

Contractor/Address

Henry Street Settlement. Inc. 265 Henry Street, New York, NY 10002

Amount \$2,208,384 PIN# 06810NE70500

The proposed contractor has been selected by means of Negotiated Acquisition, pursuant to Section 3-04 of the Procurement Policy Board Rules.

A copy of the draft contract is available for public inspection at the New York City Administration for Children's Services, Office of Child Care Services, 150 William Street, 9th Floor, Borough of Manhattan, on business days from May 4, 2009 through May 15, 2009, exclusive of holidays, between the hours of 10:00 A.M. and 4:00 P.M. Please contact Sherene Hassen of the Office of Child Care Contracts at (212) 341-3470 to arrange a visit.

BROOKLYN BOROUGH PRESIDENT

■ PUBLIC HEARINGS

UNIFORM LAND USE REVIEW PROCEDURE

NOTICE IS HEREBY GIVEN THAT, pursuant to Sections 82 and 197-C of the New York City Charter, Borough President will hold a public hearing on the following matters in the Community Room, First Floor, Brooklyn Borough Hall, 209 Joralemon Street, Brooklyn, New York 11201, commencing at 5:00 P.M. on Thursday, May 7, 2009.

CALENDAR ITEM 1

 ${\tt GREENPOINT-WILLIAMSBURG~REZONING}$ ZONING TEXT AMENDMENT; ZONING MAP AMENDMENT COMMUNITY DISTRICT 1 090333 ZRK - 090334 ZMK

In the matter of applications submitted by the Department of City Planning, pursuant to Sections 197-c and 201 of the New York City Charter seeking an amendment of the zoning text and zoning map to facilitate the rezoning of approximately 175 blocks in Greenpoint-Williamsburg. A copy of the full description is available for review at the Borough President's Office. Contact (718) 802-3856 for further information.

CALENDAR ITEM 2

FLATBUSH REZONING

ZONING TEXT AMENDMENT; ZONING MAP AMENDMENT COMMUNITY DISTRICT 14

090335 ZRK – 090336 ZMK

matter of applications submitted by the Dep City Planning, pursuant to Sections 197-c and 201 of the New York City Charter seeking an amendment of the zoning text and zoning map to facilitate the rezoning of 180 blocks in the Flatbush neighborhood. A copy of the full description is available for review at the Borough President's Office. Contact (718) 802-3856 for further information.

CALENDAR ITEM 3

DUMBO REZONING

ZONING TEXT AMENDMENT; ZONING MAP AMENDMENT COMMUNITY DISTRICT 2 $090309 \ ZRK - 090310 \ ZMK$

In the matter of applications submitted by the Department of City Planning, pursuant to Sections 197-c and 201 of the New York City Charter seeking an amendment of the zoning text and zoning map to facilitate the rezoning of 12 blocks in the DUMBO neighborhood. A copy of the full description is available for review at the Borough President's Office. Contact (718) 802-3856 for further information.

Note: To request a sign language interpreter, or to request TTD services, call Mr. Kevin Parris at (718) 802-3856 at least five business days before the day of the hearing.

NOTICE IS HEREBY GIVEN THAT Brooklyn Borough President Marty Markowitz will hold a meeting and public hearing of the Brooklyn Borough Board in the Community Room First Floor, Brooklyn Borough Hall, 209 Joralemon Street, Brooklyn, New York 11201, commencing at 6:00 P.M. on Tuesday, May 5, 2009.

- * Public hearing and vote on Inclusionary Housing zoning text amendment
- * Presentation by the Department of Transportation
- * Presentation by the Brooklyn Bridge Park Development Corporation

Note: To request a sign language interpreter, or to request TTD services, call Mr. Andrew Steininger at (718) 802-3877 at least 5 business days before the day of the hearing.

m1-

4.

STATEN ISLAND BOROUGH PRESIDENT

■ PUBLIC MEETING

The Staten Island Borough President's Office hereby gives notice that a public meeting of The Staten Island Borough Board will take place on Wednesday, May 6, 2009 at 5:30 P.M. in the Conference Room 122 at Borough Hall - Stuyvesant Place, Staten Island, New York 10301.

a28-m6

8.

9.

CITY PLANNING COMMISSION

■ PUBLIC HEARINGS

NOTICE IS HEREBY GIVEN THAT RESOLUTIONS Have been adopted by the City Planning Commission scheduling public hearings on the following matters to be held at The New York City College of Technology, Klitgord Auditorium, 285 Jay Street, Brooklyn, New York (Between Tillary and Johnson Streets), on Wednesday, May 6, 2009, commencing at 9:30 A.M.

BOROUGH OF BROOKLYN No. 1 CANARSIE REZONING

CD 18 C 090313 ZMK

IN THE MATTER OF an application submitted by the Department of City Planning pursuant to Sections 197-c and 201 of the New York City Charter for an amendment of the Zoning Map, Section Nos. 17d, 23a, 23c and 23d:

- eliminating from an existing R4 District a C1-1
 District bounded by Avenue L, East 95th Street, a line 200 feet southeasterly of Avenue L, and East 93rd Street;
- 2. eliminating from an existing R4 District a C1-2 District bounded by:
 - a. a line 200 feet southeasterly of Farragut Road, Rockaway Parkway, Glenwood Road, a line midway between Rockaway Parkway and East 98th Street, Conklin Avenue, Rockaway Parkway, a line 150 feet southeasterly of Flatlands Avenue, and East 96th Street,
 - a line 150 feet northwesterly of Flatlands
 Avenue, East 89th Street, Flatlands
 Avenue, and a line midway between East
 88th Street and East 89th Street;
 - a line 150 feet northwesterly of Avenue L,
 East 95th Street, Avenue L, East 93rd
 Street, a line 150 feet southeasterly of
 Avenue L, and East 91st Street;
 - d. Avenue N, Rockaway Parkway, Seaview Avenue, and a line midway between East 96th Street and Rockaway Parkway;
- 3. eliminating from an existing R5 District a C1-2 District bounded by:
 - a. Ralph Avenue, East 79th Street, a line
 100 feet easterly of Ralph Avenue, a line
 100 feet northeasterly East 78th Street, a
 line perpendicular to the northeasterly
 street line of East 78th Street distant 80
 feet southeasterly (as measured along the
 street line) from the point of intersection
 of the northeasterly street line of East
 78th Street and the easterly street line of
 Ralph Avenue, and East 78th Street;
 - Ralph Avenue, East 77th Street, a line 150 feet southeasterly of Ralph Avenue, East 76th Street, and Glenwood Road,
 - c. East 88th Street, a line 150 feet northwesterly of Flatlands Avenue, a line midway between East 88th Street and East 89th Street, and Flatlands Avenue;
 - d. a line 150 feet northwesterly of Glenwood Road, East 105th Street, Glenwood Road, and East 103rd Street;
 - e. a line 100 feet northwesterly of Seaview
 Avenue, East 98th Street, Seaview
 Avenue, a line 450 feet northeasterly of
 Rockaway Parkway, a line 200 feet
 southeasterly of Seaview Avenue,
 Rockaway Parkway, Skidmore Avenue, a
 line 350 feet southwesterly of Rockaway
 Parkway, St. Jude Place, Seaview
 Avenue, and Rockaway Parkway;
 - f. Schenck Street, Rockaway Parkway, a

line 100 feet southeasterly of Schenck Street, and a line 215 feet southwesterly of Rockaway Parkway;

- eliminating from an existing R4 District a C 2-1 District bounded by a line 150 feet northwesterly of Avenue L, Rockaway Parkway, a line 320 feet southeasterly of Avenue L, East 96th Street, a line 150 feet southeasterly of Avenue L, and East 95th Street:
- 5. eliminating from an existing R5 District a C2-1 District bounded by:
 - a. Avenue M, East 98th Street, a line 360 feet southeasterly of Avenue M, and Rockaway Parkway; and
 - b. Flatlands Avenue, a line 325 feet northeasterly of 108th Street, the northwesterly prolongation of a U.S. Pierhead and Bulkhead Line, the southwesterly prolongation of a U.S. Pierhead and Bulkhead Line, and East 108th Street:
- 6. eliminating from an existing R4 District a C2-2 District bounded by:
 - Foster Avenue, East 98th Street, a line 150 feet southeasterly of Foster Avenue, and Rockaway Avenue;
 - b. a line 200 feet northwesterly of Farragut
 Road, a line midway between Rockaway
 Parkway and East 98th Street and its
 southeasterly prolongation, Glenwood
 Road, Rockaway Parkway, a line 200 feet
 southeasterly of Farragut Road, a line
 midway between East 96th Street and
 Rockaway Parkway, a line 150 feet
 northwesterly of Farragut Road, and
 Rockaway Parkway;
 - c. Conklin Avenue, a line midway between
 East 92nd Street and East 93rd Street, a
 line150 feet southeasterly of Flatlands
 Avenue, East 91st Street, Flatlands
 Avenue, and a line 150 feet southwesterly
 of East 92nd Street;
- 7. eliminating from an existing R5 District a C2-2 District bounded by:
 - a. a line 100 feet northwesterly of Flatlands
 Avenue, East 83rd Street, Flatlands
 Avenue, East 81st Street, a line 100 feet
 southeasterly of Flatlands Avenue, East
 76th Street, Flatlands Avenue, and the
 northwesterly centerline prolongation of
 East 77th Street; and
 - b. Skidmore Avenue, Rockaway Parkway, Schenck Street, and East 96th Street;
 - changing from an R5 District to an R3-1 District property bounded by a line 100 feet southeasterly of Avenue L, East 105th Street, a line 100 feet northwesterly of Avenue M, and a line midway between East 100th Street and East 101st Street;
 - changing from an R5 District to an R3X District property bounded by a line 100 feet southeasterly of Avenue L, a line midway between East 100th Street and East 101st Street, a line 100 feet northwesterly of Avenue M, East 105th Street, Avenue L, a line 100 feet northeasterly of East 105th Street, a line midway between Avenue L and Flatlands 5th Street, East 108th Street, the northeasterly centerline prolongation of Flatlands 6th Street, a line 150 feet northeasterly of East 108th Street, the northeasterly centerline prolongation of Avenue M, East 108th Street, Seaview Avenue, a line midway between East 104th Street and East 105th Street, Avenue N, East 105th Street, a line 175 feet southeasterly of Avenue M, a line midway between East 102nd Street and East 103rd Street, a line 100 feet northwesterly of Avenue N. East 102nd Street Avenue N, a line midway between East 101st Street and East 102nd Street, a line 175 feet northwesterly of Avenue N, a line midway between East 100th Street and East 101st Street, a line 100 feet southeasterly of Avenue M, and East 99th Street:
- 10. changing from an R5 District to an R4 District property bounded by:
 - Glenwood Road, East 103rd Street, a. Flatlands Avenue, East 102nd Street, a line 100 feet southeasterly of Flatlands Avenue, East 101st Street, Avenue K, East 102nd Street, Avenue L, East 104th Street, Avenue K, East 103rd Street, Avenue J, East 104th Street, Flatlands 1st Street and its southwesterly centerline prolongation, a line 100 feet northeasterly of East 105th Street, Flatlands 3rd Street, East 105th Street, a line 100 feet southeasterly of Avenue L, East 99th Street, a line 100 feet northwesterly of Avenue L, a line midway between East 98th Street and East 99th Street, a line 225 feet southeasterly of Avenue K, Rockaway Parkway, a line 400 feet southeasterly of Avenue J, a line 100 feet southwesterly of East 98th Street, a

- line 200 feet northwesterly of Avenue J, East 98th Street, a line 375 feet southeasterly of Flatlands Avenue, East 99th Street, Flatlands Avenue, and a line midway between East 101st Street and East 102nd Street; and
- b. Avenue M, East 99th Street, a line 100 feet southeasterly of Avenue M, a line midway between East 100th Street and East 101st Street, a line 175 feet northwesterly of Avenue N, a line midway between East 101st Street and East 102nd Street, Avenue N, East 101st Street, Seaview Avenue, East 98th Street, a line 100 feet northwesterly of Seaview Avenue, and a line midway between East 98th Street and East 99th Street;
- 11. changing from an R4 District to an R4-1 District property bounded by:
 - Krier Place, East 92nd Street, a line 100 feet southeasterly of Foster Avenue, a line midway between East 92nd Street and East 93rd Street, a line 100 feet northwesterly of Farragut Road, East 92nd Street, Farragut Road, East 92nd Street, Farragut Road, East 93rd Street, a line 250 feet southeasterly of Farragut Road, a line midway between East 92nd Street and East 93rd Street, a line 100 feet northwesterly of Flatlands Avenue, a line midway between East 88th Street and East 89th Street, a line 175 feet southeasterly of Foster Avenue and its southwesterly prolongation, and a line 100 feet northeasterly of Remsen Avenue;
 - b. Foster Avenue, a line midway between East 95th Street and East 96th Street, a line 275 feet southeasterly of Foster Avenue, East 96th Street, a line 175 feet southeasterly of Foster Avenue, a line midway between East 96th Street and Rockaway Parkway, a line 100 feet northwesterly of Flatlands Avenue, East 96th Street, a line 100 feet southeasterly of Flatlands Avenue, Rockaway Parkway, a line 225 feet southeasterly of Avenue K, East 95th Street, Avenue K, East 94th Street, a line 100 feet northwesterly of Avenue L, East 91st Street, a line perpendicular to the southwesterly street line of East 91st Street distant 100 feet southeasterly (as measured along the street line) from the point of intersection of the southwesterly street line of East 91st Street and the southeasterly street line of Avenue K, Remsen Avenue, a line 100 feet northwesterly of Avenue J, a line midway between East 88th Street and East 89th Street, Flatlands Avenue, East 91st Street, a line 100 feet southeasterly of Flatlands Avenue, East 93rd Street, a line 100 feet northwesterly of Flatlands Avenue, and a line midway between East 94th Street and East 95th Street;
 - c. Foster Avenue, East 99th Street, a line
 200 feet southeasterly of Farragut Road, a
 line midway between Rockaway Parkway
 and East 98th Street, a line 200 feet
 southeasterly of Foster Avenue, East 98th
 Street:
 - d. Glenwood Road, East 100th Street, a line
 75 feet northwesterly of Flatlands
 Avenue, East 99th Street, Flatlands
 Avenue, Rockaway Parkway, Conklin
 Avenue, and a line midway between
 Rockaway Parkway and East 98th Street;
 - e. a line 100 feet southeasterly of Avenue L, Remsen Avenue, a line 100 feet southeasterly of Avenue M, a line midway between East 88th Street and East 89th Street, a line 100 feet northwesterly of Avenue M, and East 89th Street;
 - f. a line 100 feet southeasterly of Avenue L, Rockaway Parkway, Seaview Avenue, a line 100 feet northeasterly of East 95th Street, a line 250 feet northwesterly of Seaview Avenue, East 95th Street, Avenue N. a line midway between East 92nd Street and East 93rd Street and its northwesterly prolongation, a line 100 feet northwesterly of Seaview Avenue, East 92nd Street, Seaview Avenue, Remsen Avenue, a line 75 feet northwesterly of Seaview Avenue, a line midway between East 89th Street and Remsen Avenue, a line 150 feet southeasterly of Avenue N, Remsen Avenue, Avenue N, and East 91st Street;
- - a. a line 100 feet southeasterly of Foster Avenue, a line midway between East 88th Street and East 89th Street, a line 100 feet northwesterly of Flatlands Avenue, East 85th Street, a line 100 feet southeasterly of Glenwood Road, East 86th Street, a line 100 feet southeasterly of Farragut Road, and East 88th Street;

- b. a line 100 feet southeasterly of Flatlands
 Avenue, East 88th Street, Flatlands
 Avenue, a line midway between East 88th
 Street and East 89th Street, a line 100
 feet northwesterly of Avenue J, and East
 86th Street:
- c. a line 100 feet northwesterly of Avenue M, a line midway between East 88th Street and East 89th Street, a line 100 feet southeasterly of Avenue M, East 88th Street, Avenue N, and East 87th Street;
- d. Flatlands Avenue, East 99th Street, a line 375 feet southeasterly of Flatlands Avenue, and East 98th Street;
- e. a line 100 feet southeasterly of Avenue L,
 East 99th Street, Avenue M, a line
 midway between East 98th Street and
 East 99th Street, a line 100 feet
 northwesterly of Seaview Avenue, East
 98th Street, Seaview Avenue, Rockaway
 Parkway, Avenue M, and a line midway
 between Rockaway Parkway and East
 98th Street;
- f. a line 175 feet southeasterly of Avenue M,
 East 105th Street, Avenue N, a line
 midway between East 104th Street and
 East 105th Street, Seaview Avenue, East
 103rd Street, a line 100 feet
 northwesterly of Avenue N, and a line
 midway between East 102nd Street and
 East 103rd Street;
- g. Flatlands 4th Street, East 108th Street, a line midway between Avenue L and Flatlands 5th Street, a line 100 feet northeasterly of East 105th Street, a line midway between Flatlands 4th Street and Avenue L, and a line 250 feet northeasterly of East 105th Street;
- h. East 108th Street, the northeasterly centerline prolongation of Avenue M, a line 100 feet northeasterly of East 108th Street, a line midway between the northeasterly centerline prolongation of Avenue M and Flatlands 7th Street and its northeasterly prolongation, a U.S. Pierhead and Bulkhead Line, and Flatlands 9th Street and its northeasterly centerline prolongation;
- 13. changing from a C8-1 District to an R4-1 District property bounded by:
 - a. Farragut Road, a line midway between East 99th Street and East 100th Street, a line 200 feet southeasterly of Farragut Road, and East 99th Street;
 - b. a line 50 feet northwesterly of Glenwood Road, a line 80 feet northeasterly of East 99th Street, Glenwood Road, and a line midway between Rockaway Parkway and East 98th Street;
- 14. changing from an R4 District to an R4A District property bounded by:
 - a. a line 330 feet northwesterly of Foster Avenue, East 94th Street, Foster Avenue, a line midway between East 94th Street and East 95th Street, a line 100 feet northwesterly of Flatlands Avenue, a line midway between East 92nd Street and East 93rd Street, a line 250 feet southeasterly of Farragut Road, East 93rd Street, Farragut Road, East 93rd Street, Farragut Road, East 92nd Street, a line 100 feet northwesterly of Farragut Road, a line midway between East 92nd Street and East 93rd Street, a line 100 feet southeasterly of Foster Avenue, East 92nd Street, Foster Avenue, and East 93rd Street;
 - b. a line perpendicular to the southwesterly street line of East 91st Street distant 100 feet southeasterly (as measured along the street line) from the point of intersection of the southwesterly street line of East 91st Street and the southeasterly street line of Avenue K, East 91st Street, a line 100 feet southeasterly of Avenue L, East 89th Street, a line 100 feet northwesterly of Avenue M, a line midway between East 88th Street and East 89th Street, a line 100 feet southeasterly of Avenue K, and Remsen Avenue:
 - c. Avenue K, East 95th Street, a line 225 feet southeasterly of Avenue K,
 Rockaway Parkway, a line 100 feet
 northwesterly of Avenue L, and East 94th
 Street;
- 15. changing from an R5 District to an R4A District property bounded by:
 - a line 100 feet southeasterly of Avenue K,
 a line midway between East 88th Street
 and East 89th Street, a line 100 feet
 northwesterly of Avenue M, East 87th
 Street, a line 175 feet northwesterly of
 Avenue M, a line midway between East
 86th Street and East 87th Street, a line

- 100 feet southeasterly of Avenue L, East 87th Street, Avenue L, a line midway between East 86th Street and East 87th Street, a line 275 feet northwesterly of Avenue L, and East 87th Street;
- b. a line 225 feet southeasterly of Avenue K, a line midway between East 98th Street and East 99th Street, a line 100 feet northwesterly of Avenue L, East 99th Street, a line 100 feet southeasterly of Avenue L, a line midway between Rockaway Parkway and East 98th Street, Avenue M, and Rockaway Parkway;
- 16. changing from an R4 District to an R5 District property bounded by:
 - a. Avenue N, Remsen Avenue, a line 150 feet southeasterly of Avenue N, a line midway between East 89th Street and Remsen Avenue, a line 75 feet northwesterly of Seaview Avenue, Remsen Avenue, Seaview Avenue, and a line midway between East 88th Street and East 89th Street, and
 - b. Avenue N, East 95th Street, a line 250 feet northwesterly of Seaview Avenue, a line 100 feet northeasterly of East 95th Street, Seaview Avenue, East 92nd Street, a line 100 feet northwesterly of Seaview Avenue, and a line midway between East 92nd Street and East 93rd Street and its northwesterly prolongation;
- 17. changing from a C3 District to an R5 District property bounded by the southwesterly centerline prolongation of Paerdegat 12th Street, Paerdegat Avenue North, a northwesterly boundary line of Canarsie Beach Park, and a U.S. Pierhead and Bulkhead Line:
- 18. changing from an R4 District to an R5B District property bounded by :
 - a. a line 100 feet northwesterly of Foster Avenue, East 93rd Street, Foster Avenue, and East 92nd Street;
 - b. a line 100 feet northwesterly of Foster
 Avenue, East 96th Street, Foster Avenue,
 a line midway between East 96th Street
 and Rockaway Parkway, a line 175 feet
 southeasterly of Foster Avenue, East 96th
 Street, a line 275 feet southeasterly of
 Foster Avenue, a line midway between
 East 95th Street and East 96th Street,
 Foster Avenue, and East 94th Street; and
 - c. a line 100 feet northwesterly of Avenue J, Remsen Avenue, a line 100 feet southeasterly of Avenue K, a line midway between East 88th Street and East 89th Street, Avenue K, a northeasterly boundary line of Canarsie Cemetery and its northwesterly and southeasterly prolongations, Church Lane and its southwesterly centerline prolongation, and a line midway between East 88th Street and East 89th Street;
- 19. changing from an R5 District to an R5B District property bounded by:
 - a. a line 200 feet southeasterly of Foster
 Avenue, East 85th Street, a line 100 feet
 southeasterly of Foster Avenue, East 88th
 Street, a line 100 feet southeasterly of
 Farragut Road, East 86th Street, a line
 100 feet southeasterly of Glenwood Road,
 East 85th Street, a line 100 feet
 northwesterly of Flatlands Avenue, a line
 100 feet southwesterly of East 78th
 Street, Flatlands Avenue, the
 southeasterly centerline prolongation of
 East 77th Street, Glenwood Road, Ralph
 Avenue, East 79th Street, Glenwood
 Road, East 80th Street, Farragut Road,
 and East 81st Street;
 - a line 100 feet southeasterly of Flatlands b. Avenue, East 81st Street, Flatlands Avenue, East 84th Street, a line 100 feet southeasterly of Flatlands Avenue, East 85th Street, Flatlands Avenue, East 86th Street, a line 100 feet northwesterly of Avenue J, a line midway between East 88th Street and East 89th Street, Church Lane and its southwesterly centerline prolongation, a northeasterly boundary line of Canarsie Cemetery and its northwesterly and southeasterly prolongations, Avenue K, a line midway between East 88th Street and East 89th Street, a line 100 feet southeasterly of Avenue K, East 87th Street, a line 275 feet northwesterly of Avenue L, a line midway between East 86th Street and East 87th Street, Avenue L, East 85th Street, Avenue M, East 82nd Street. Avenue K, a line midway between East 81st Street and East 82nd Street, Avenue J. East 80th Street, a line midway between Paerdegat 2nd Street and Paerdegat 3rd Street, a line perpendicular

- to the northwesterly street line of Paerdegat 2nd Street distant 250 feet southwesterly (as measured along the street line) from the point of intersection of the southwesterly street line of East 80th Street and the northwesterly street line of Paerdegat 2nd Street, a line midway between Paerdegat 1st Street and Paerdegat 2nd Street, Paerdegat Avenue, and East 76th Street;
- c. a line 100 feet southeasterly of Flatlands
 Avenue, East 103rd Street, Flatlands
 Avenue, East 104th Street, a line 100 feet
 southeasterly of Flatlands Avenue, East
 106th Street, Flatlands Avenue, East
 107th Street, Avenue J, East 108th
 Street, Flatlands 1st Street and its
 southwesterly centerline prolongation,
 East 104th Street, Avenue J, East 103rd
 Street, Avenue K, East 104th Street,
 Avenue L, East 102nd Street, Avenue K,
 and East 101st Street;
- d. a line 100 feet northwesterly of Avenue N,
 East 103rd Street, Seaview Avenue, East
 101st Street, Avenue N, and East 102nd
 Street;
- 20. changing from an R4 District to an R5D District property bounded by:
 - a. Foster Avenue, East 98th Street, a line
 200 feet southeasterly of Foster Avenue, a
 line midway between Rockaway Parkway
 and East 98th Street, Conklin Avenue,
 Rockaway Parkway, a line 100 feet
 southeasterly of Flatlands Avenue, East
 96th Street, a line 100 feet northwesterly
 of Flatlands Avenue, and a line midway
 between East 96th Street and Rockaway
 Parkway;
 - b. a line 100 feet northwesterly of Flatlands Avenue, East 93rd Street, a line 100 feet southeasterly of Flatlands Avenue, East 91st Street, Flatlands Avenue, and a line midway between East 88th Street and East 89th Street; and
 - a line 100 feet northwesterly of Avenue L, Rockaway Parkway, a line 100 feet southeasterly of Avenue L, and East 91st Street:
- 21. changing from an R5 District to an R5D District property bounded by:
 - a. a line 100 feet northwesterly of Flatlands
 Avenue, a line midway between East 88th
 Street and East 89th Street, Flatlands
 Avenue, East 88th Street, a line 100 feet
 southeasterly of Flatlands Avenue, East
 86th Street, Flatlands Avenue, East 85th
 Street, a line 100 feet southeasterly of
 Flatlands Avenue, East 84th Street,
 Flatlands Avenue, East 81st Street, a line
 100 feet southeasterly of Flatlands
 Avenue, East 76th Street, Flatlands
 Avenue, and a line 100 feet southwesterly
 of East 78th Street;
 - Flatlands Avenue, East 98th Street, a line 100 feet southeasterly of Flatlands Avenue, and Rockaway Parkway;
 - c. Flatlands Avenue, East 103rd Street, a line 100 feet southeasterly of Flatlands Avenue, and East 102nd Street;
 - d. Flatlands Avenue, East 106th Street, a line 100 feet southeasterly of Flatlands Avenue, and East 104th Street;
 - e. Flatlands Avenue, a line 325 feet northeasterly of East 108th Street, a line 100 feet southeasterly of Flatlands Avenue, and East 108th Street;
- 22. establishing within a proposed R4-1 District a C1-3 District bounded by:
 - a. Avenue N, Rockaway Parkway, a line 100 feet northwesterly of Seaview Avenue, East 98th Street, Seaview Avenue, and a line midway between East 96th Street and Rockaway Parkway;
 - b. Glenwood Road, a line midway between
 East 96th Street and Rockaway Parkway,
 a line 100 feet southeasterly of Glenwood
 Road, and East 96th Street; and
 - c. a line 100 feet southeasterly of Avenue L, a line midway between East 93rd Street and East 94th Street, a line 150 feet southeasterly of Avenue L, and East 93rd Street;
- 23. establishing within an existing R5 District a C1-3 District bounded by:
 - a. Seaview Avenue, a line 450 feet northeasterly of Rockaway Parkway, a line 200 feet southeasterly of Seaview Avenue, Rockaway Parkway, Skidmore Avenue, a line 350 feet southwesterly of

- Rockaway Parkway, and St. Jude Place;
- a line 100 feet northwesterly of Glenwood b. Road, East 105th Street, Glenwood Road, and East 103rd Street;
- 24. establishing within a proposed R5D District a C1-3 District bounded by:
 - a line 100 feet northwesterly of Flatlands Avenue, East 89th Street, Flatlands Avenue, and East 88th Street;
 - Glenwood Road, a line midway between b. Rockaway Parkway and East 98th Street, Conklin Avenue, Rockaway Parkway, a line 100 feet southeasterly of Flatlands Avenue, East 96th Street, a line 100 feet northwesterly of Flatlands Avenue, a line midway between East 96th Street and Rockaway Parkway, a line 200 feet southeasterly of Farragut Road, and Rockaway Parkway; and
 - a line 100 feet northwesterly of Avenue L, c. East 95th Street, a line 100 feet southeasterly of Avenue L, and East 91st
- establishing within a proposed R4-1 District a C2-3 25. District bounded by:
 - Avenue M, East 98th Street, a line 360 a. feet southeasterly of Avenue M, and Rockaway Parkway;
 - b. a line 50 feet northwesterly of Glenwood Road, a line 200 feet northeasterly of Rockaway Parkway, Glenwood Road, and a line 100 feet northeasterly of Rockaway Parkway;
 - Conklin Avenue, a line midway between c. East 92nd Street and East 93rd Street, a line 100 feet northwesterly of Flatlands Avenue, and a line 150 feet southwesterly of East 92nd Street; and
 - a line 100 feet southeasterly of Avenue L, d. Rockaway Parkway, a line 220 feet southeasterly of Avenue L, and East 96th
- 26. establishing within a proposed R4A District a C2-3District bounded by a line 150 feet northwesterly of Avenue L, East 96th Street, a line 100 feet northwesterly of Avenue L, and East 95th Street;
- 27. establishing within an existing R5 District a C2-3District bounded by:
 - Flatlands Avenue, East 108th Street, a line 100 feet southeasterly of Flatlands Avenue, the northwesterly prolongation of a U.S. Pierhead and Bulkhead Line, the Southwesterly prolongation of a U.S. Pierhead and Bulkhead Line, East 108th Street, a line 400 feet southeasterly of Flatlands Avenue, and East 107th Street;
 - b. Skidmore Avenue, Rockaway Parkway, Schenck Street, and East 96th Street;
- 28. establishing within a proposed R5B District a C2-3District bounded by:
 - Ralph Avenue, East 79th Street, a line 100 feet easterly of Ralph Avenue, a line 100 feet northeasterly of East 78th Street, a line perpendicular to the northeasterly street line of East 78th Street distant 80 feet southeasterly (as measured along the street line) from the point of intersection of the easterly street line of Ralph Avenue and the northeasterly street line of East 78th Street, and East 78th Street; and
 - Ralph Avenue, East 77th Street, a line b. 150 feet easterly of Ralph Avenue, East 76th Street, and Glenwood Road; and
- 29. establishing within a proposed R5D District a C2-3 District bounded by:
 - a line 100 feet northwesterly of Flatlands Avenue, East 88th Street, a line 100 feet southeasterly of Flatlands Avenue, East 86th Street, Flatlands Avenue, East 85th Street, a line 100 feet southeasterly of Flatlands Avenue, East 84th Street, Flatlands Avenue, East 81st Street, a line 100 feet southeasterly of Flatlands Avenue, East 76th Street, Flatlands Avenue, and a line 100 feet southwesterly of East 78th Street;
 - b. a line 100 feet northwesterly of Flatlands Avenue, a line 125 feet northeasterly of Remsen Avenue, Flatlands Avenue, and East 89th Street,
 - a line 100 feet northwesterly of Flatlands c. Avenue, East 93rd Street, a line 100 feet southeasterly of Flatlands Avenue, East 91st Street, Flatlands Avenue, and a line

- 150 feet southwesterly of East 92nd
- d. Foster Avenue, East 98th Street, a line 200 feet southeasterly of Foster Avenue, and Rockaway Avenue:
- a line midway between East 96th Street e. and Rockaway Parkway, a line 225 feet northwesterly of Farragut Road, Rockaway Parkway, a line 200 feet northwesterly of Farragut Road, a line midway between Rockaway Parkway and East 98th Street and its southeasterly prolongation, and Glenwood Road;
- Flatlands Avenue, East 98th Street, a line f. 100 feet southeasterly of Flatlands Avenue, and Rockaway Parkway;
- a line 100 feet northwesterly of Avenue g. L, Rockaway Parkway, a line 100 feet southeasterly of Avenue L, and East 94th
- Flatlands Avenue, East 103rd Street, a h. line 100 feet southeasterly of Flatlands Avenue, and East 102nd Street;
- Flatlands Avenue, East 106th Street, a i. line 100 feet southeasterly of Flatlands Avenue, and East 104th Street; and
- j. Flatlands Avenue, a line 325 feet northeasterly of East 108th Street, a line 100 feet southeasterly of Flatlands Avenue, and East 108th Street;

as shown on a diagram (for illustrative purposes only) dated February 17, 2009 and subject to the conditions of CEQR Declaration E-230.

Nos. 2 & 3 **BRIGHTON BEACH REZONING** No. 2

CD 13 C 090284 ZMK

 ${\bf IN} {\bf \ THE \ MATTER \ OF}$ an application submitted by the Department of City Planning pursuant to Sections 197-c and 201 of the New York City Charter for an amendment of the Zoning Map, Section Nos. 28c, 28d, and 29b:

- 1. eliminating from within an existing R6 District a C1-2 District bounded by:
 - a line 150 feet northwesterly of Neptune Avenue, a line midway between Coney Island Avenue and Brighton 8th Street, Neptune Avenue, Coney Island Avenue, a line 150 southeasterly of Neptune Avenue, Brighton 8th Street, Neptune Avenue, and Brighton 7th Street; and
 - Brighton 10th Street and its westerly b. centerline prolongation, a line 150 feet easterly of Coney Island Avenue, a line 150 feet northwesterly of Brighton Beach Avenue, Brighton 11th Street, Brighton Beach Avenue, a line 200 feet easterly of Coney Island Avenue, a line 100 feet southeasterly of Brighton Beach Avenue, Ocean Parkway, a line 150 northwesterly of Brighton Beach Avenue, and a line 90 feet westerly of Coney Island Avenue;
- eliminating from within an existing R6 District a C1-3 District bounded by a line 150 feet northerly and northeasterly of Brighton Beach Avenue, Brighton 15th Street, Brighton Beach Avenue, and Brighton 11th Street;
- changing from an R6 District to an R4A District property bounded by a line 130 feet southeasterly of Neptune Avenue, a line midway between Brighton 6th Street and Brighton 7th Street, a line 100 feet southeasterly of Neptune Avenue, a line 100 feet westerly of Coney Island Avenue, Oceanview Avenue, Brighton 2nd Street, a line 100 feet northwesterly of Brighton Beach Avenue, and Brighton 1st Street;
- changing from an R6 District to an R5 District property bounded by:
 - a line 140 feet southwesterly of Cass Place, a line midway between Brighton 11th Street and Brighton 12th Street, a line 210 feet southwesterly of Cass Place, Brighton 12th Street, a line 400 feet northeasterly of Oceanview Avenue, a line midway between Brighton 11th Street and Brighton 12th Street, a line 240 feet northeasterly of Oceanview Avenue, and Brighton 11th Street;
 - Brighton 12th Street, Corbin Place, b. Brighton 15th Street, a line 100 feet westerly of Corbin Place, Oceanview Avenue, a line 100 feet northwesterly of Brighton 14th Street, a line 140 feet northeasterly Oceanview Avenue, and a line 100 feet westerly of Corbin Place; and
 - a line perpendicular to the northwesterly street line of Brighton 11th Street distant 100 feet northeasterly (as measured along the street line) from the point of intersection of the northerly street line of

Brighton Beach Avenue and the northwesterly street line of Brighton 11th Street, a line 160 feet northwesterly of Brighton 11th Street, a line 550 feet northeasterly of the first named course, and Brighton 11th Street:

- changing from an R6 District to an R5D District property bounded by:
 - Shore Parkway (North), Coney Island Avenue, a line 100 feet northwesterly of Neptune Avenue, a line perpendicular to the southeasterly street line of Brighton 4th Terrace distant 80 feet northeasterly (as measured along the street line) from the point of intersection of the easterly street line of Brighton 4th Street and the southeasterly street line of Brighton 4th Terrace, Brighton 4th Terrace, Brighton 4th Street, a line perpendicular to the easterly street line of Brighton 3rd Street distant 270 feet northerly (as measured along the street line) from the point of intersection of the northwesterly street line of Neptune Avenue and easterly street line of Brighton 3rd Street, Brighton 3rd Street, a line 100 feet northwesterly of Neptune Avenue, a line midway between Ocean Parkway and Brighton 3rd Street, a line 100 feet southerly of Shore Parkway (South), and Brighton 3rd Street and its northerly centerline prolongation;
 - 1. Guilder Avenue, b.
 - 2. a line midway between Coney Island Avenue and East 11th Street,
 - 3. Neptune Avenue,
 - 4. a line 100 feet easterly of Coney Island Brighton 10th Court,

 - a line 80 feet easterly of Coney Island Avenue,
 - Brighton 10th Path, Coney Island Avenue,
 - Brighton 10th Lane,
 - 10. a line 80 feet easterly of Coney Island Avenue.
 - 11. a line 160 feet northwesterly of Brighton 11th Street,
 - 12. a line 550 feet northeasterly of a line perpendicular to the northwesterly street line of Brighton 11th Street distant 100 feet northeasterly (as measured along the street line) from the point of intersection of the northerly street line of Brighton Beach Avenue and the northwesterly street line of Brighton 11th Street,
 - 13. Brighton 11th Street,
 - 14. Oceanview Avenue,
 - 15. a line midway between Brighton 11th Street and Brighton 12th Street,
 - 16. a line 100 feet northeasterly of Oceanview Avenue,
 - 17. Brighton 11th Street,
 - $18.\ a\ line\ perpendicular\ to\ the$ northwesterly street line of Brighton 11th Street distant 470 feet southwesterly (as measured along the street line) from the point of intersection of the southwesterly street line of Cass Place and the northwesterly street line of Brighton 11th Street,
 - 19. a line 160 feet northwesterly of Brighton 11th Street,
 - 20. a line 200 feet northeasterly of Course No. 18 above,
 - 21. Brighton 10th Street,
 - 22. Neptune Avenue, and
 - 23. the southerly centerline prolongation of East 12th Street;
 - a line 100 feet southwesterly of c. Oceanview Avenue, Brighton 13th Street, a line 220 feet southwesterly of Oceanview Avenue, a line midway between Brighton 13th Street and Brighton 14th Street, a line 100 feet southwesterly of Oceanview Avenue and its southeasterly prolongation (at Brighton 14th Street), a line 100 feet southeasterly of Brighton 14th Street, a line 180 feet northeasterly of Brighton Beach Avenue, Brighton 14th Street, a line 140 feet northeasterly of Brighton Beach Avenue, Brighton 13th Street, a line 100 feet northeasterly of Brighton Beach Avenue, a line midway between Brighton 12th Street and Brighton 13th Street, a line 240 feet southwesterly Oceanview Avenue, and Brighton 12th
 - d. Oceanview Avenue, a line 100 feet westerly of Coney Island Avenue, a line 100 feet northwesterly of Brighton Beach Avenue, and Brighton 2nd Street; and

e.

a line 130 feet southeasterly of Neptune Avenue, Brighton 1st Street, a line perpendicular to the easterly street line of Ocean Parkway distant 150 feet northerly (as measured along the street line) from the point of intersection of the northerly street line of Brighton Beach Avenue and

easterly street line of Ocean Parkway, and a line 130 feet easterly of Ocean Parkway;

6. changing from an R6 District to an R7A District property bounded by Shore Parkway (North), Brighton 3rd Street and its northerly centerline prolongation, a line 100 feet southerly of Shore Parkway (South), a line midway between Ocean Parkway and Brighton 3rd Street, a line 100 feet northwesterly of Neptune Avenue, Brighton 3rd Street, a line perpendicular to the easterly street line of Brighton 3rd Street distant 270 feet northerly

7.

- measured along the street line) from the point of intersection of the northwesterly street line of Neptune Avenue and easterly street line of Brighton 3rd Street, Brighton 4th Street, Brighton 4th Terrace, a line perpendicular to the southeasterly street line of Brighton 4th Terrace distant 80 feet northeasterly (as measured along the street line) from the point of intersection of the easterly street line of Brighton 4th Street and the southeasterly street line of Brighton 4th Terrace, a line 100 feet northwesterly of Neptune Avenue, Coney Island Avenue, Neptune Avenue, a line 100 feet easterly of Coney Island Avenue, Brighton 10th Court, a line 80 feet easterly of Coney Island Avenue, Brighton 10th Path, Coney Island Avenue, Brighton 10th Lane, a line 80 feet easterly of Coney Island Avenue, a line 160 feet northwesterly of Brighton 11th Street, a line perpendicular to the northwesterly street line of Brighton 11th Street distant 100 feet northeasterly (as measured along the street line) from the point of intersection of the northerly street line of Brighton Beach Avenue and the northwesterly street line of Brighton 11th Street, Brighton 11th Street, Oceanview Avenue, a line midway between Brighton 11th Street and Brighton 12th Street, a line 100 feet northeasterly of Oceanview Avenue, Brighton 11th Street, a line 240 feet northeasterly of Oceanview Avenue, a line midway between Brighton 11th Street and Brighton 12th Street, a line 400 feet northeasterly of Oceanview Avenue, Brighton 12th Street, a line 210 feet southwesterly of Cass Place, a line midway between Brighton 11th Street and Brighton 12th Street, a line 140 feet southwesterly of Cass Place, Brighton 11th Street, Cass Place, Corbin Place, Brighton 12th Street, a line 100 feet westerly of Corbin Place, a line 140 feet northeasterly of Oceanview Avenue, a line 100 feet northwesterly of Brighton 14th Street, Oceanview Avenue, a line 100 feet westerly of Corbin Place, Brighton 15th Street, Corbin Place and its southerly centerline prolongation, Brighton Beach Avenue, a line 200 feet easterly of Coney Island Avenue, a line 100 feet southerly of Brighton Beach Avenue, Coney Island Avenue, a line perpendicular to the westerly street line of Coney Island Avenue distant 130 feet northerly (as measured along the street line) from the point of intersection of the northwesterly street line of Brighton Beach Avenue and the westerly street line of Coney Island Avenue, a line 100 feet westerly of Coney Island Avenue, a line 100 feet southeasterly of Neptune Avenue, a line midway between Brighton 6th Street and Brighton 7th Street, a line 130 feet southeasterly of Neptune Avenue, a line 130 feet easterly of Ocean Parkway, a line perpendicular to the easterly street line of Ocean Parkway distant 150 feet northerly (as measured along the street line) from the point of intersection of the northerly street line of Brighton Beach Avenue and the easterly street line of Ocean Parkway, and Ocean Parkway; and excluding the area bounded by a line 100 feet southwesterly of Oceanview Avenue, Brighton 13th Street, a line 220 feet southwesterly of Ocean View Avenue, a line midway between Brighton 13th Street and Brighton 14th Street, a line 100 feet southwesterly of Oceanview Avenue and its southeasterly prolongation (at Brighton 14th Street), a line 100feet southeasterly of Brighton 14th Street, a line 180 feet northeasterly of Brighton Beach Avenue, Brighton 14th Street, a line 140 feet northeasterly of Brighton Beach Avenue, Brighton 13th Street, a line $100\, {\rm feet}$ northeasterly of Brighton Beach Avenue, a line midway between Brighton 12th Street and Brighton 13th Street, a line 240 feet southwesterly of Oceanview Avenue, and Brighton 12th Street;
- changing from an R6 District to a C4-4A District 8. property bounded by a line perpendicular to the westerly street line of Coney Island Avenue distant 130 feet northerly (as measured along the street line) from the point of intersection of the northwesterly street line of Brighton Beach Avenue and the westerly street line of Coney Island Avenue. Coney Island Avenue, a line 100 feet southeasterly and southerly of Brighton Beach Avenue, Ocean Parkway, a line perpendicular to the easterly street line of Ocean Parkway distant 150 feet northerly (as measured along the street line) from the point of intersection of the northerly street line of Brighton Beach Avenue and easterly street line of Ocean Parkway, Brighton 1st Street, a line 100 feet northwesterly of Brighton Beach Avenue, and line 100 feet westerly of Coney Island Avenue;
- 9. establishing within a proposed R7A District a C2-4 District bounded by a line 100 feet northwesterly of Neptune Avenue, Coney Island Avenue, Neptune Avenue, a line 100 feet easterly of Coney Island Avenue, Brighton 10th Court, a line 80 feet easterly of Coney Island Avenue, Brighton 10th Path, Coney Island Avenue, Brighton 10th Lane, a line 80 feet easterly of Coney Island Avenue, a line 160 feet northwesterly of Brighton 11th Street, a line perpendicular to the northwesterly street line of

Brighton 11th Street distant 100 feet northeasterly (as measured along the street line) from the point of intersection of the northerly street line of Brighton Beach Avenue and the northwesterly street line of Brighton 11th Street, Brighton 11th Street, a line 100 feet northerly and northeasterly of Brighton Beach Avenue, Brighton 13th Street, a line 140 feet northeasterly of Brighton Beach Avenue, Brighton 14th Street, a line 100 feet northeasterly of Brighton Beach Avenue, Brighton 15th Street, Brighton Beach Avenue, a line 200 feet easterly of Coney Island Avenue, a line 100 feet southerly of Brighton Beach Avenue, Coney Island Avenue, a line perpendicular to the westerly street line of Coney Island Avenue distant 130 feet northerly (as measured along the street line) from the point of intersection of the northwesterly street line of Brighton Beach Avenue and the westerly street line of Coney Island Avenue, a line 100 feet westerly of Coney Island Avenue, a line 100 feet southeasterly of Neptune Avenue, a line midway between Brighton 6th Street and Brighton 7th Street, a line 130 feet southeasterly of Neptune Avenue, and Ocean Parkway; and

10. establishing a Special Ocean Parkway District bounded by Brighton Beach Avenue, Coney Island Avenue, a line 100 feet southerly of Brighton Beach Avenue, and Ocean Parkway;

as shown on a diagram (for illustrative purposes only) dated January 20, 2008 and subject to the conditions of CEQR Declaration E-228.

No. 3

CD 13 N 090285 ZRK

IN THE MATTER OF an application submitted by the Department of City Planning, pursuant to Section 201 of the New York City Charter, for an amendment of the Zoning Resolution of the City of New York, relating to Article XI, Chapter 3 (Special Ocean Parkway District), in Community District 13, Borough of Brooklyn.

Matter in <u>underline</u> is new, to be added; Matter in strikeout is to be deleted; Matter with # # is defined in Section 12-10; * indicates where unchanged text appears in the Zoning Resolution

Article I

Chapter 2

Construction of Language and Definitions

12-10 DEFINITIONS

Words in the text or tables of this Resolution which are #italicized# shall be interpreted in accordance with the provisions set forth in this Section.

Special Ocean Parkway District

The "Special Ocean Parkway District" is a Special Purpose District designated by the letters "OP" in which special regulations set forth in Article XI, Chapter 3, apply. The #Special Ocean Parkway District# appears on the #zoning maps# superimposed on other districts and its regulations supplement or modify those of the districts on which it is superimposed.

The Subdistrict of the #Special Ocean Parkway District# is identified in Appendix A in Article XI, Chapter 3. In addition to the requirements of Sections 113-10 through 113-40, the special regulations set forth in Sections 113 50 through 113 57. inclusive, shall apply to the subdistricts.

Article II

Chapter 3

Bulk Regulations for Residential Buildings in Residence Districts

(3)

Quality Housing Program

The Quality Housing Program shall not apply to:

#zoning lots# in R6 or R7 Districts within the study areas set forth in this paragraph, (c)(3), and occupied, as of August 14, 1987, by a #single-#, #two-# or three-#family detached# or #semidetached residence# where 70 percent or more of the aggregate length of the blockfronts in #residential use# on both sides of the #street# facing each other are occupied by such #residences#. For any #development# on such #zoning lot#, the #floor area ratio# and density requirements of the underlying district shall apply. On a #narrow street# that intersects with a #wide street#, the 70 percent #residential use# requirement on a #narrow street# shall be measured from a distance of 100 feet from its intersection with a #wide street#.

The study areas are:

In the borough of Brooklyn:

Ocean Parkway Area

The area bounded by Church Avenue, Stratford Road, Beverley Road, Ocean Avenue, Foster Avenue and Coney Island Avenue.

Midwood Area

The area bounded by Avenue M, Ocean Avenue,

Quentin Road, and a line midway between East 10th Street and Coney Island Avenue.

Brighton Beach Area

The area bounded by Shore Parkway, NYCTA Brighton Right-of-Way, Brighton Beach Avenue and Ocean Parkway. Cass Place, Guider Avenue and Coney Island Avenue.

23-90

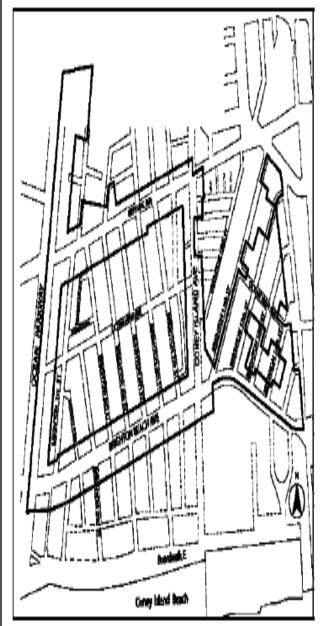
INCLUSIONARY HOUSING

23-922

Inclusionary housing designated areas

The Inclusionary Housing Program shall apply in the following areas:

In Community District 13, in the Borough of (k) Brooklyn, in the R7A District within the area shown on the following Map 16:



MAP 16

Portion of Community District 13, Brooklyn

Chapter 3

Article XI - Special Purpose Districts

Special Ocean Parkway District

113-00

GENERAL PURPOSES The "Special Ocean Parkway District" established in this Resolution is designed to promote and protect public health, safety, general welfare and amenity. These general goals include among others the following specific purposes:

- to promote and strengthen the scenic landmark designation of Ocean Parkway by requiring landscaping along Ocean Parkway;
- (b) to maintain the existing scale and character of the community by limiting the bulk of permitted community facilities;
- (c) to protect the environmental quality of and improve circulation within the District by requiring enclosed parking for all uses along Ocean Parkway and by requiring off-street loading for certain community facilities throughout the District; and
- (d) to promote the most desirable use of land in this area and thus to conserve the value of land and thereby protect the City's tax revenue.

113-01 **Definitions**

Special Ocean Parkway District (repeated from Section 12-10)

The "Special Ocean Parkway District" is a Special Purpose

District designated by the letters "OP" in which special regulations set forth in Article XI, Chapter 3 apply. The #Special Ocean Parkway District# appears on the map# superimposed on other districts and its regulations supplement or modify those of the districts on which it is

The Subdistrict of the #Special Ocean Parkway District# is identified in Appendix A in Article XI, Chapter 3. In addition to the requirements of Sections 113 10 through 113 40, the ecial regulations set forth in Sections 113-50 through 113-57, inclusive, shall apply to the subdistrict.

General Provisions

In harmony with the general purposes of the #Special Ocean Parkway District# and in accordance with the provisions of this Chapter, certain specified regulations of the districts on which the #Special Ocean Parkway District# is superimposed are made inapplicable and special regulations are substituted therefor. Except as modified by the express provisions of the Special District the regulations of the underlying districts remain in force.

In order to preserve and enhance the character of the neighborhood, Subdistrict A within the #Special Ocean Parkway District# is established to encourage large single- or two-family detached and semi-detached residences, Subdistrict B is established to encourage the formation of a development pattern that will provide access to city services by locating development on streets of adequate width, and Subdistrict C is established to encourage development that strengthens the commercial character of Brighton Beach Avenue and promotes building designs that are compatible with the adjacent elevated subway.

113-02 **District Plan and Maps**

The regulations of this Chapter are designed to implement the #Special Ocean Parkway District# Plan.

The District Plan includes the following maps:

Special Ocean Parkway District and Subdistricts Map 1 Public Ways Designated as Streets in Subdistrict B <u>Map 2</u>

These maps are located in Appendix A of this Chapter and are hereby incorporated and made a part of this Resolution. The maps are incorporated for the purpose of specifying locations where special regulations and requirements set forth in the text of this Chapter apply.

113-03 Subdistricts

There are three special subdistricts within the #Special Ocean Parkway District# which are identified in Appendix A of this Chapter. In addition to the requirements of Sections 113-10 through 113-40, the special regulations set forth in Sections 113-50 through 113-75, inclusive, shall apply to the subdistricts.

SPECIAL BULK REGULATIONS

Special Bulk Regulations for Community Facilities

in the s Subdistrict A the special #bulk# regulations (c) set forth in Section 113-503 (Special bulk regulations) shall apply; and

113-13

Special Height and Setback Regulations

For all #developments# or #enlargements# in R7A Districts with frontage along Ocean Parkway between Shore Parkway and Brighton Beach Avenue, the underlying height and setback regulation shall be modified to establish a minimum base height of 60 feet, a maximum base height of 85 feet and a maximum building height of 125 feet.

THE SUB-DISTRICT SUBDISTRICT A

113-501

In order to preserve and enhance the character of the neighborhood, the subdistrict within the Special Ocean Parkway District is established which encourages large single or two family detached and semi detached residence

113-502

Special use regulations

Within the s Subdistrict A, #single-# and #two-family detached# and #semi-detached residences# and #uses# listed in Use Groups 3 or 4 are the only permitted #uses#. #Nonconforming single-# or #two-family residences# may be #enlarged# or #extended# pursuant to the provisions of the subdistrict provided that a 30 foot #rear yard# is maintained. All other #non-conforming uses# shall be subject to the provisions of Article V, Chapter 2 (Non-Conforming Uses).

113-5032

Special bulk regulations

For #single-# and #two-family detached# and #semi-detached residences# in Subdistrict A, certain underlying district #bulk# regulations set forth in Article II, Chapter 3 (Bulk Regulations for Residential Buildings in Residence Districts) are superseded by those set forth in Sections 113-51 through 113-55, inclusive. The regulations applicable to a #predominantly built-up area# shall not apply in the

For #community facility buildings# in Subdistrict A, certain underlying district #bulk# regulations set forth in Article II,

Chapter 4 (Bulk Regulations for Community Facility Buildings in Residence Districts), are superseded by those set forth in Sections 113-51 (Maximum Permitted Floor Area Ratio), 113-52 (Density Regulations), 113-542 (Minimum required front yards), 113-543 (Minimum required side yards), 113-544 (Minimum required rear yards) and 113-55 (Height and Setback Regulations). The provisions of Sections 24-01 (Applicability of this Chapter) and 24-04 (Modification of Bulk Regulations in Certain Districts) pertaining to R4-1 Districts shall not apply in th

113-55

Height and Setback Regulations

The height and setback regulations of a #residential building or other structure# in the s Subdistrict A shall be as set forth in Section 23-631, for #buildings or other structures# in R4A Districts, except that paragraph (b)(2) of Section 23-631 shall be modified as follows:

> Each perimeter wall of the #building or other structure# may have one or more apex points directly above it on the 35 foot high plane. (See Figure B).

113-60 SUBDISTRICT B

Determination of Streets

Within Subdistrict B, only those public ways indicated on Map 2 (Public Ways Designated as Streets in Subdistrict B) in Appendix A of this Chapter shall be considered #streets# for the purposes of applying the #bulk#, #use# and parking regulations of this Chapter.

113-62

Optional Provisions for Certain Lots

The #bulk#, #use# and parking regulations of an R5D District may be applied within Subdistrict B for #zoning lots# that have a minimum depth of 70 feet and front upon a #street#, as indicated on Map 2 in Appendix A of this Chapter.

113-70 SUBDISTRICT C

113-71

Special Use Regulations

113-711

Ground Floor Use

For #buildings# fronting upon Brighton Beach Avenue, #uses# on the ground floor, or within five feet of #curb level# shall be limited to Use Groups 6A, 6C, 6F, 8A, 8B and 10A, as set forth in Article III, Chapter 2. Such #uses# shall have a depth of at least 30 feet from the #street wall# of the #building# and extend along the entire width of the #building#, except for lobbies and entrances to #accessory# parking spaces. Such lobbies and entrances may not occupy more than 20 feet or 25 percent of the #street wall# width of the #building#, whichever is less. Enclosed parking spaces, or parking spaces covered by a #building#, including such spaces #accessory# to #residences#, shall be permitted to occupy the ground floor provided such spaces are located beyond 30 feet of the #street wall# of the building frontage on Brighton Beach Avenue.

113-712

Transparency Requirements

For any #developments#, or for the #enlarged# portion of a #building#, each ground floor #street wall# shall be glazed with transparent materials which may include #show windows#, glazed transoms or glazed portions of doors. Such glazed area shall occupy at least 70 percent of the area of such ground floor level #street wall#, measured to a height of 10 feet above the level of the adjoining sidewalk, public access area or #base plane#, whichever is higher. Not less than 50 percent of the area of each such ground floor level #street wall# shall be glazed with transparent materials and up to 20 percent of such area may be glazed with translucent materials.

113-72

<u>Special Height and Setback Regulations</u>

The underlying height and setback regulations shall be $\underline{modified\ for\ \#developments\#\ or\ \#enlargements\#\ fronting\ on}$ Brighton Beach Avenue to establish a minimum base height of 30 feet, a maximum base height of 40 feet and a maximum #building# height of 100 feet.

Special Parking and Curb Cut Regulations

Location of curb cuts

Curb cuts shall not be permitted on Brighton Beach Avenue. However, for #zoning lots# without access to a #street# other than Brighton Beach Avenue, the Chairperson of the Planning Commission may, by certification to the Department of Buildings, may approve such curb cut, provided that such location:

- is the only possible location for access to the <u>(a)</u> parking or loading facility;
- does not exceed a width of 20 feet; (b)

Such access restrictions with regard to curb cuts shall not apply to #schools#, hospitals and related facilities, police stations or fire stations.

Modification of waiver of parking requirements

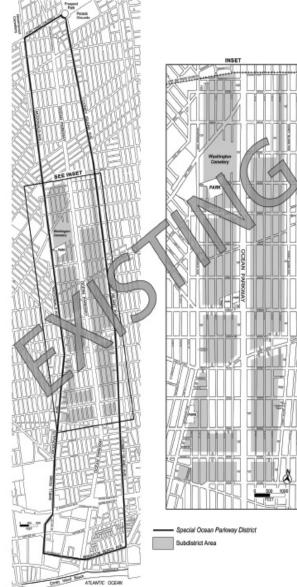
For #residential developments# and #enlargements#, the provisions of Sections 36-34 (Modification of Parking Requirements for Small Zoning Lots) and 36-36 (Waiver of Requirements for Small Number of Spaces), shall apply only on #zoning lots# existing on (effective date), and on the date of application for a building permit.

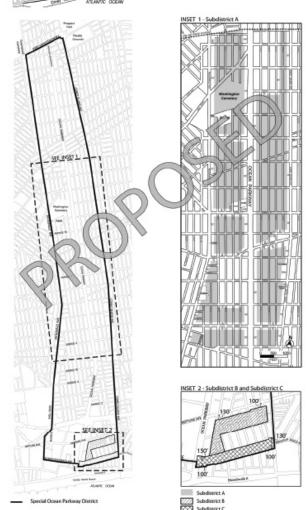
Reduced requirements for small zoning lots

For #residential developments# and #enlargements# on #zoning lots# with a #lot area# that is less than 10,000 square feet, the number of required #accessory# offstreet parking spaces shall be at least 30 percent of the total number of #dwelling units#. For #zoning lots# with a #lot area# that is greater than 10,000 square feet, the number of required #accessory# offstreet parking spaces shall be at least 50 percent of the total number of #dwelling units#.

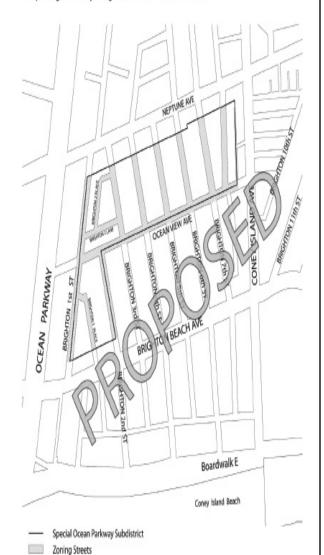
Appendix A **Special Ocean Parkway District**

- Special Ocean Parkway District and Subdistricts <u>Map 1</u>
- Map 2 Public Ways Designated as Streets in Subdistrict B
- Map 1. Special Ocean Parkway Districts and Subdistricts





Map 2. Rights-of-Way Designated as Streets in Subdistrict B



Nos. 4-11 CONEY ISLAND PLAN No. 4

NOTE: This hearing is not likely to begin before 10:30 A.M. C 090272 ZMK

IN THE MATTER OF an application submitted by the Department of City Planning pursuant to Sections 197-c and 201 of the New York City Charter for an amendment of the Zoning Map, Section No. 28d:

- eliminating from within an existing R6 District a 1. C1-2 District bounded by Mermaid Avenue, Stillwell Avenue, a line 150 feet southerly of Mermaid Avenue, West 17th Street, a line 250 feet southerly of Mermaid Avenue, West 19th Street, a line 150 feet southerly or Mermaid Avenue, and West 20th Street;
- changing from a C7 District to an R5 District 2. property bounded by a line 300 feet northerly of the northerly boundary line of Coney Island Beach, a line 150 feet northerly of former Highland View Avenue*, West 22nd Street, the northerly and easterly boundary line of a park*, the northerly boundary line of Coney Island Beach, and West 24th Street and its southerly centerline prolongation;
- 3. changing from an R6 District to an R7A District property bounded by Mermaid Avenue, West 15th Street, a line 100 feet southerly of Mermaid Avenue, and West 20th Street;
- changing from a C7 District to an R7D District 4. property bounded by Surf Avenue, the northerly prolongation of the westerly boundary line of a park, the northerly and westerly boundary line of a former park*, the northerly boundary line of Coney Island Beach, the easterly and northerly boundary line of a park*, and West 22nd Street; and excluding the area bounded by the southerly street line of Surf Avenue, the westerly street line of West 21st Street, the southerly, easterly and southerly boundary line of a former park*, and the easterly street line of West 22nd Street;
- changing from an R6 District to an R7X District 5. property bounded by Mermaid Avenue, Stillwell Avenue, a line 150 feet southerly of Mermaid Avenue, West 17th Street, Surf Avenue, West 20th Street, a line 100 feet southerly of Mermaid Avenue, and West 15th Street;
- changing from a C7 District to an R7X District 6. property bounded by a line 150 feet southerly of Mermaid Avenue, Stillwell Avenue, Surf Avenue, and West 17th Street;
- establishing an R7D District bounded by: 7.
 - the southerly street line of Surf Avenue, the westerly street line of West 21st Street, the southerly, easterly and southerly boundary line of a former park*, and the easterly street line of West 22nd Street; and
 - b. the southerly street line of Surf Avenue, the proposed westerly boundary line of a park, the northerly boundary line of Coney Island Beach, and the westerly boundary line of a former park*;

- establishing within a proposed R7A District a C2-4 District bounded by Mermaid Avenue, West 15th Street, a line 100 feet southerly of Mermaid Avenue, and West 20th Street;
- establishing within a proposed R7D District a C2-49. District bounded by Surf Avenue, the westerly boundary line of a park, the northerly boundary line of Coney Island Beach, the easterly and northerly boundary line of a park*, and West 22nd Street;
- establishing within a proposed R7X District a C2-4 $\,$ 10. District bounded by Mermaid Avenue, Stillwell Avenue, Surf Avenue, West 20th Street, a line 100 feet southerly of Mermaid Avenue, and West 15th Street; and
- establishing a Special Coney Island District (CI) 11. bounded by Mermaid Avenue, Stillwell Avenue, the southerly boundary of the MTA New York City Transit Authority right-of-way, West 8th Street, Surf Avenue, the centerline of former West 8th Street and its northerly centerline prolongation, the northerly boundary line of Coney Island Beach, the easterly and northerly boundary line of a park*, West 22nd Street, Surf Avenue, and West 20th Street;

as shown on a diagram (for illustrative purposes only) dated January 20, 2008 and subject to the conditions of CEQR Declaration E-229.

*Note: Highland View Avenue and existing parks are proposed to be eliminated, and new parks are proposed to be established under a related concurrent application 090107 MMK for a change in the City Map.

No. 5

CD 13 N 090273 ZRK ${\bf IN} {\bf \ THE \ MATTER \ OF}$ an application submitted by the Department of City Planning, pursuant to Section 201 of the New York City Charter, for an amendment of the Zoning Resolution of the City of New York, relating to the creation of

the Special Coney Island District (Article XIII, Chapter 1), in Community District 13, Borough of Brooklyn. Matter in <u>underline</u> is new, to be added;

Matter in strikeout is old, to be deleted; Matter within # # is defined in Section 12-10; * indicate where unchanged text appears in the Zoning Resolution

11-12

Establishment of Districts

Establishment of the Special Clinton District

Establishment of the Special Coney Island District

In order to carry out the special purposes of this Resolution as set forth in Article XIII, Chapter 1, the #Special Coney <u>Island District# is hereby established.</u>

Establishment of the Special Coney Island Mixed Use District

12-10 **Definitions**

Special Coney Island District

The #Special Coney Island District# is a Special Purpose District designated by the letters "CI" in which special regulations set forth in Article XIII, Chapter 1, apply. The #Special Coney Island District# appears on the #zoning maps# superimposed on other districts and, where indicated, its regulations supplement, modify and supersede those of the districts on which it is superimposed.

Special Zoning Districts Where Certain Sidewalk Cafes are Permitted

d cidowalk cafee# chall b permitted, as indicated, in the following special zoning districts, where allowed by the underlying zoning. #Small sidewalk cafes#, however, may be located on #streets# or portions of #streets# within special zoning districts pursuant to the provisions of Section 14-43 (Locations Where Only Small Sidewalk Cafes Are Permitted).

Brooklyn	#Enclosed Sidewalk Cafe#	#Unenclosed Sidewalk Cafe#
Bay Ridge District	Yes	Yes
Coney Island District	No	Yes
Coney Island Mixed Use District	Yes	Yes
Downtown Brooklyn District	Yes	Yes
Mixed Use District-8 (Greenpoint-Williamsburg)	Yes	Yes
Ocean Parkway District*	Yes	Yes
Sheepshead Bay District	No	Yes

#Sidewalk cafes# are not allowed on Ocean Parkway

Chapter 5

Residential Conversion of Existing Non-Residential Buildings

15-011

Applicability within Special Districts

The provisions of this Chapter shall apply in the #Special St. George District# as modified by Article XII, Chapter 8 (Special St. George District).

The provisions of this Chapter shall apply in the #Special Coney Island District# as modified by Article XIII, Chapter 1 (Special Coney Island District).

ALL TEXT IN ARTICLE XIII, CHAPTER 1 IS NEW_

131-00

GENERAL PURPOSES

The #Special Coney Island District# established in this Resolution is designed to promote and protect public health, safety and general welfare. These general goals include, among others, the following specific purposes, to:

- preserve, protect and enhance the character of the existing amusement district as the location of the city's foremost concentration of amusements and an area of diverse uses of a primarily entertainment and entertainment-related nature;
- facilitate and guide the development of a year-(b) round amusement, entertainment and hotel district;
- facilitate and guide the development of a (c) residential and retail district;
- provide a transition to the neighboring areas to the (d) north and west;
- provide flexibility for architectural design that (e) encourages building forms that enhance and enliven the streetscape;
- (f) control the impact of buildings on the access to light and air to streets, the boardwalk and parks of the district and surrounding neighborhood;
- promote development in accordance with the area's (g) District Plan and thus conserve the value of land and buildings, and thereby protect the City's tax revenues.

131-01

General Provisions

The provisions of this Chapter shall apply to all #developments#, #enlargements#, #extensions#, alterations and changes of #use# within the #Special Coney Island District#. The regulations of all other Chapters of this Resolution are applicable, except as superseded, supplemented or modified by the provisions of this Chapter. In the event of a conflict between the provisions of this Chapter and other regulations of this Resolution, the provisions of this Chapter shall control.

131-02

District Plan and Maps

The District Plan for the #Special Coney Island District# identifies specific areas comprising the Special District in which special zoning regulations are established in order to carry out the general purposes of the #Special Coney Island District#. The District Plan includes the following maps in the Appendix of this Chapter.

Special Coney Island District and Subdistricts Map 1

Mandatory Ground Floor Use Requirements Map 2

Map 3 Coney East Subdistrict Floor Area Ratios Map 4 Street Wall Location

Minimum and Maximum Base Heights Map 5

Map 6 Coney West Subdistrict Transition Heights

Subdistricts

In order to carry out the purposes and provisions of this Chapter, four subdistricts are established as follows:

> Coney West Coney North Mermaid Avenue

In each of these subdistricts, certain special regulations apply which do not apply within the remainder of the #Special Coney Island District#. The subdistricts are specified on Map 1 in the Appendix of this Chapter.

Applicability

131-041

Applicability of Article I, Chapter 1

Within the #Special Coney Island District#, Section 11-15 (Environmental Requirements) shall apply, except that prior to issuing a demolition permit, where compliance at time of demolition is required by the (E) designation, or a building permit for any #development#, or for an #enlargement#, #extension# or a change of #use#, on a lot that has an (E) designation for potential hazardous material contamination, noise or air quality impacts, the Department of Buildings shall be furnished with a report from the Department of Environmental Protection (DEP) of the City of New York stating:

in the case of an (E) designation for hazardous (a) material contamination, that environmental requirements related to the (E) designation have been met for that lot; or

(b) in the case of an (E) designation for noise or air quality impacts, that the plans and drawings for such #development# or #enlargement# will result in compliance with the environmental requirements related to the (E) designation.

Applicability of Article 1, Chapter 5

The provisions of Article 1, Chapter 5 (Residential Conversion of Existing Non-Residential Buildings), shall apply in the #Special Coney Island District#, as modified in this Section. The conversion to #dwelling units#, or portions thereof, erected prior to January 1, 1977, shall be permitted subject to Sections 15-11 (Bulk Regulations), 15-12 (Open Space Equivalent) and 15-30 Minor Modifications), paragraph (b). Uses in #buildings# erected prior to January 1, 1977, containing both #residential# and non-#residential uses# shall not be subject to the provisions of Section 32-42 (Location within Buildings).

Applicability of Article 7 Chapter 4

The provisions of Section 74-513 (In C7 Districts) shall not apply in the #Special Coney Island District#. In lieu thereof, #public parking lots# shall not be permitted, and #public parking garages# of any size shall be permitted as-of-right, provided such garages comply with the provisions of Section 131-62 (Use and Location of Parking Facilities).

131-044

Physical Culture Establishments

The provisions of Section 73-36 (Physical Culture or Health Establishments) shall not apply in the Coney East, Coney North and Coney West Subdistricts. In lieu thereof, physical culture establishments shall be allowed as-of-right.

131-045

Modification of use and bulk regulations for zoning lots fronting upon the Riegelmann Boardwalk, Keyspan Park and Highland View Park

Where the #lot line# of a #zoning lot# coincides or is within 20 feet of the boundary of the Riegelmann Boardwalk, Keyspan Park or Highland View Park, such #lot line# shall be considered to be a #street line# for the purposes of applying all #use# and #bulk# regulations of this Resolution.

131-10 SPECIAL USE REGULATIONS

The #use# regulations of the underlying Commercial Districts are modified in Sections 131-11 through 131-15, inclusive.

As used in this Chapter, "ground floor level" shall mean the finished floor level within five feet of an adjacent public sidewalk or any other publicly accessible open area.

Use Group 5

For the purposes of this Chapter, the definition of #transient hotels# shall be modified as set forth in this Section, and only #transient hotels# as defined in this Section shall be permitted in specified locations. Special regulations for #transient hotels# and "transient occupancy" are set forth as

A #transient hotel# is a #building# or part of a #building# in

- (a) all units containing living or sleeping accommodations are used exclusively for "transient occupancy," which shall be defined as follows:
 - (1) such occupancy does not exceed any period of 29 consecutive days or a total of 60 days in a calendar year; or
 - (2)such occupancy is the result of a referral by a government agency to provide temporary accommodations
- each such unit is available each day for rent, unless (b) rented, except for periods of maintenance and
- all such units are fully furnished by the hotel (c) operator;
- (d)one or more common entrances serve all such units;
- there is a uniform key entry system, administered (e) by management or hotel staff, to receive and disburse keys for each room; and
- (f) twenty-four hour desk service, housekeeping services and the furnishing and laundering of linens are provided.

A central rubbish chute shall be accessible only to hotel staff. Restaurants, cocktail lounges, public banquet halls, ballrooms and meeting rooms shall be considered #accessory uses# provided such #uses# are accessible to all occupants of the #transient hotel# and their guests from a common area of the # transient hotel#

Use Groups A, B and C

Special Use Groups are established as set forth in this Section, to promote and strengthen the commercial and entertainment character of the Special District.

131-121

Use Group A: Amusements

Use Group A consists of a group of #uses# selected from Use Groups 12, 13 and 15 as modified in this Section, and may be open or enclosed:

Amusement arcades

Amusement parks, with no limitation on floor area per establishment

Animal exhibits, circuses, carnivals or fairs of a temporary nature

Arenas or auditoriums, with capacity limited to 2,500 seats

Billiard parlors or pool halls, bowling alleys or table tennis halls, with no limitation on number of bowling lanes per establishment

Camps, overnight or day, commercial beaches or swimming

Dark rides, electronic or computer-supported games including interactive entertainment facilities, laser tag and motion simulators

Ferris wheels, flume rides, roller coasters, whips, parachute jumps, dodgem scooters, merry-go-rounds or similar midway

Fortune tellers, freak shows, haunted houses, wax museums, or similar midway attractions

Gymnasiums or recreational sports facilities including but not limited to indoor golf driving ranges, batting cages, basketball, volleyball, squash and other courts, without membership requirements

Miniature golf courses and model car hobby centers, including racing

Open booths with games of skill or chance, including shooting galleries

Skateboard parks, roller or ice skating rinks

Theaters, including movie theaters, provided such #use# does not occupy the ground floor level of a #building#, except for lobbies limited to a maximum #street# frontage of 30 feet except that on #corner lots# one #street# frontage may extend up to 100 feet.

Water parks

#Accessory uses# to the amusements listed above, including the display and sale of goods or services, provided:

- (a) such #accessory uses# are limited to not more that 25 percent of the #floor area# of the amusement establishment, or, for open #uses#, not more than 25 percent of the #lot area#;
- (b) such #accessory uses# are entered only through the principal amusement establishment;
- (c) such #accessory uses# share common cash registers with the principal amusement #use#;
- (d) such #accessory uses# shall have the same hours of operation as the principal amusement #use#; and
- (e) the principal amusement #use# shall occupy the entire #street# frontage of the ground floor level of the establishment and shall extend to a depth of at least 30 feet from the #street wall# of the #building#, or, for open #uses#, at least 30 feet from

131-122

Use Group B: Amusement and Entertainment District **Enhancing Uses**

Use Group B consists of a group of #uses# selected from Use Groups 6, 9, 12, 13 and 18, as modified in this Section:

Art gallery, commercial Banquet halls

Eating or drinking establishments of any size, including those with entertainment or dancing

Historical exhibits

Spas and bathhouses

Studios, art, music, dancing or theatrical

Tattoo parlors

Radio or television studios

Wedding chapels

Use Group C: Retail and Service Uses

Use Group C consists of a group of retail and service #uses#, as modified in this Section, selected from Use Groups 6, 7, 12

Arts and crafts production and sales, including but not limited to ceramics, art needlework, hand weaving or tapestries, book binding, fabric painting, glass blowing, jewelry or art metal craft and wood carving

Bicycle sales, rental or repair shops Bookstores Candy or ice cream stores Cigar and tobacco stores Clothing or clothing accessory Clothing, custom manufacturing or altering for retail including costume production and hair product manufacturing

Delicatessen stores

Fishing tackle or equipment, rental or sales

Gift shops

Jewelry manufacturing from precious metals

Musical instruments store

Toy stores

Music stores

Newsstands Patio or beach furniture or equipment

Photographic equipment stores and studios

Sporting goods or equipment, sale or rental, including instruction in skiing, sailing or skin diving

Special Use Regulations in Subdistricts

Coney East Subdistrict

The #use# regulations of the underlying C7 District are modified as set forth in this Section. Use Groups A, B and C, #transient hotels#, as set forth in Sections 131-11 through 131-124, inclusive, and #public parking garages# shall be the only #uses# allowed in the Coney East Subdistrict, and shall comply with the following regulations:

Use Group C (a)

> Use Group C #uses# shall be limited to 2,500 square feet of #floor area# and 30 feet of #street# frontage, except that on #corner lots# one #street# frontage may extend up to 100 feet.

(b) Wonder Wheel Way and Bowery

> At least 50 percent of the Bowery and Wonder Wheel Way #street# frontage of any #zoning lot# along shall be occupied by Use Group A #uses# at the ground floor level, and not more than 50 percent of the Bowery and Wonder Wheel Way #street# frontage of any #zoning lot# shall be occupied by Use Group C #uses# at the ground floor

(c) Surf Avenue

> The Surf Avenue frontage of any ground floor level establishment shall not exceed a #street wall# width of 60 feet. However, an establishment may exceed a #street wall# width of 60 feet where the Chairperson of the Department of City Planning certifies to the Department of Buildings that such additional width is necessary to accommodate an amusement #use# listed in Use Group A.

(d) Transient Hotels

- (1) #transient hotels# shall be permitted only on #blocks# with Surf Avenue frontage. except that no #transient hotels# shall be permitted on that portion of the #block# bounded by West 15th Street and West 16th Street south of the prolongation of the centerline of Bowery;
- (2)#transient hotel use# shall not be permitted within 50 feet of Bowery on the ground floor level of a #building#, except that where a #zoning lot# has frontage only on Bowery, a #transient hotel# lobby may occupy up to 30 feet of such frontage,
- for #transient hotels# located on #zoning (3)lots# with at least 20,000 square feet of #lot area#, an amount of #floor area# or #lot area# of Use Group A #uses#, equal to at least 20 percent of the total #floor area# permitted on such #zoning lot# shall be provided either on-site or anywhere within the Coney East Subdistrict.
- the #street wall# of the ground floor level (4)of a #transient hotel# shall be occupied by active #accessory uses# including, but not limited to lobbies, retail or eating and drinking establishments and amusements.
- #accessory# retail establishments within (5) a #transient hotel# shall be limited to
- (f) Parcel 1

On Parcel 1 as shown on Map 2, only #uses# listed in Use Group A shall be permitted.

(g)

On Parcel 2 as shown on Map 2, only #uses# listed in Use Group A, and #public parking garages# of any size shall be permitted, provided such garages comply with the provisions of Section 131-62 (Use and Location of Parking Facilities).

131-132

Coney North and Coney West Subdistricts

In the Coney North and Coney West Subdistricts, #uses# allowed by the underlying district regulations shall apply except as modified in this Section for #uses# fronting upon designated streets, as shown on Map 2 (Mandatory Ground Floor Use Requirements). For the purposes of this Section, the "Building Line" shown on Parcel F shall be considered a #street line# of Ocean Way or Parachute Way, as applicable.

Mandatory Ground Floor Level Use along Designated Streets

> Any #use# listed in Use Groups A, B and C, as set forth in Sections 131-121 through 131-123 not otherwise allowed by the underlying district

regulations shall be permitted within 70 feet of the Riegelmann Boardwalk, and within 100 feet of all other designated streets, as shown on Map 2.

(1) Riegelmann Boardwalk

> Only #uses# listed in Use Groups A, B and C and #transient hotels# located above the ground floor level are permitted within 70 feet of the Riegelmann Boardwalk, except that a #transient hotel# lobby may occupy up to 30 feet of frontage along the Riegelmann Boardwalk. Use Group C #uses# shall be limited to 2,500 square feet of #floor area#and 30 feet of #street# frontage for each establishment. All other establishments shall be limited to 60 feet of #street# frontage, except that for any establishment on a corner, one #street#frontage may extend up to 100 feet. All ground floor #uses# shall have a depth of at least 15 feet measured from the #street wall# of the #building#.

(2)Designated Streets other than Riegelmann Boardwalk

> At least 20 percent of the designated #street# frontage of a #building# shall be allocated exclusively to #uses# listed in Use Groups A, B or C. The remaining designated #street# frontage of such #buildings# shall be allocated to #commercial uses# permitted by the underlying district regulations or, where permitted, #transient hotels#. All such #uses# shall be located in establishments with not more than 60 feet of designated #street# frontage, except that for any such establishment on a corner of two designated #streets#, one frontage may extend up to 100 feet. All ground floor #uses# shall have a depth of at least 50 feet measured from the #street wall# of the #building#. In addition, a #residential# lobby may occupy up to 40 feet of frontage along a designated #street#, and the minimum 50 foot depth requirement for #commercial uses# may be reduced where necessary in order to accommodate a #residential# lobby and vertical circulation core.

(b) Prohibited Ground Floor Level Uses along Designated Streets other than Riegelmann Boardwalk

> No #use# listed in this paragraph (b) shall be permitted within 50 feet of a designated street on the ground floor level of a #building#. Lobbies or entryways to non-ground floor level #uses# are permitted, provided the length of #street# frontage occupied by such lobbies or entryways does not exceed, in total, 60 feet.

From Use Group 2: All #uses#.

From Use Groups 3A and 3B: All #uses#, except for libraries, museums or noncommercial art galleries.

From Use Groups 4A and 4B: All #uses#, except for houses of worship or playgrounds.

From Use Group 5A:

All #uses#, except that #transient hotels# shall be permitted within 200 feet of Surf Avenue between Stillwell Avenue and West 16th Street.

From Use Groups 6B, and 6E offices, veterinary medicine offices or noncommercial clubs

From Use Group 6C

Banks (except for automated teller machines, provided the length of #street# frontage allocated for automated teller machines shall be no more than 25 feet or 40% of the frontage of the #zoning lot#, whichever is less, except such frontage need not be less than 20 feet), except that this prohibition shall not apply along Stillwell Avenue;

electrolysis studios, frozen food lockers and loan

From Use Group 6D: All #uses#.

From Use Group 7:

All #uses#, except for bicycle rental or repair shops.

From Use Groups 8A and 8B: Automobile driving schools, ice vending machines, lumber stores or pawn shops.

From Use Groups 8C, 8D and 8E: All #uses#.

From Use Groups 9A, 9B and 9C: All #uses#, except for gymnasiums, public auction rooms, photographic developing or printing establishments for the consumer, or art, music, dancing or theatrical studios.

From Use Groups 10A, 10B and 10C: Depositories for storage, and wholesale offices or showrooms.

Use Group 11: All #uses#.

Use Groups 12A and 12B: Trade expositions.

Use Groups 12C and 12D: All #uses#.

Use Group 14A and 14B:

All #uses#, except for bicycle sales, rental or repair shops.

131-14

Location of uses within buildings

The provisions of Section 32-42 (Location Within Buildings) are modified to permit:

- #Residential uses# on the same #story# as a non-#residential use# or directly below a non-#residential use# provided no access exists between such #uses# at any level containing #residences#, and separate elevators and entrances from the #street# are provided; and
- In the Coney North and Coney West Subdistricts, (b) any #commercial use# permitted by this Chapter shall be permitted on the second #story# of a #mixed building#.

131-15

Transparency Each ground floor level #street wall# of a #commercial# or #community facility use# other than a #use# listed in Use Group A as set forth in Section 131-121 shall be glazed with materials which may include show windows, glazed transoms or glazed portions of doors. Such glazing shall occupy at least ${\sf Such}$ 70 percent of the area of each such ground floor level #street wall#, measured to a height of 10 feet above the level of the adjoining sidewalk, public access area or #base plane#, whichever is higher. Not less than 50 percent of the area of each such ground floor level #street wall# shall be glazed with transparent materials and up to 20 percent of such area

may be glazed with translucent materials.

However, in the Coney East Subdistrict and along the Riegelmann Boardwalk and boundary of Keyspan Park in the Coney West Subdistrict, in lieu of the transparency requirements of this Section 131-15, at least 70 percent of the area of the ground floor level #street wall# of a #commercial use#, measured to a height of 10 feet above the level of the adjoining sidewalk, public access area or #base plane#, whichever is higher, may be designed to be at least 70 percent open during seasonal business hours.

131-16

Security Gates

All security gates installed after (effective date of amendment), that are swung, drawn or lowered to secure commercial or community facility premises shall, when closed, permit visibility of at least 75 percent of the area covered by such gate when viewed from the #street#. However, this provision shall not apply to entrances or exits to parking garages, or to any #use# fronting upon the Riegelmann Boardwalk, provided that security gates at such locations that permit less than 75 percent visibility when closed shall be treated with artwork.

131-17

Authorization for #use# modifications

Along designated streets other than the Riegelmann Boardwalk, as shown on Map 2, the City Planning Commission may authorize Use Group A, B or C establishments with a ground floor depth of less than 50 feet upon a finding that the design and operation of such establishments result in an effective and compelling amusement, entertainment or retail space that furthers the goals of the Special District.

131-20

SIGN REGULATIONS

- In the Coney East Subdistrict, the underlying C7 #sign# regulations shall apply, except that:
 - no #advertising signs# shall be permitted above a height of 40 feet; and
 - (2)the provisions of Sections 32-66 (Additional Regulations for Signs Near Certain Parks and Designated Arterial Highways), inclusive, and Section 32-67 (Special Provisions Applying along District Boundaries) shall not apply.
- (b) In the Coney North and Coney West Subdistricts, the underlying C2-4 #sign# regulations shall apply, except that the height restrictions of Section 32-655 shall be modified to allow permitted #signs# at the level of any #story# occupied by #commercial use#.

131-30 FLOOR AREA REGULATIONS

The #floor area ratio# regulations of the underlying districts shall be modified as set forth in this Section 131-30, inclusive.

131-31

Coney East Subdistrict

The maximum #floor area ratio# of the underlying C7 District shall not apply. In lieu thereof, the maximum #floor area ratio# is specified for each #block# or portion thereof, as shown on Map 3 (Coney East Subdistrict Floor Area Ratio). On Parcel 1 as shown on Map 3, the maximum #floor area ratio# for a Use Group A amusement #use# shall be 2.0, and the maximum #floor area ratio# for a #public parking

garage# shall be 4.0.

131-32

Coney West, Coney North and Mermaid Avenue

131-321

Special residential floor area regulations **R7A R7D R7X**

Applicability of Inclusionary Housing Program

R7A, R7D, and R7X Districts within the #Special Coney Island District# shall be #Inclusionary Housing designated areas#, pursuant to Section 12-10 (Definitions), for the purpose of making the Inclusionary Housing Program regulations of Section 23-90 (Inclusionary Housing Program), inclusive, applicable as modified within the Special District.

(b) Maximum #floor area ratio#

> The base #floor area ratio# for any #zoning lot# containing #residences# shall be as set forth in the following Table 1. Such base #floor area ratio# may be increased to the maximum #floor area ratio# set forth in Table 1 through the provision of #lower income housing# pursuant to the provisions for #Inclusionary Housing designated areas# in Section 23-90 (INCLUSIONARY HOUSING), inclusive. Parcels A through F within R7D Districts are shown on Map 1 (Special Coney Island District and Subdistricts).

TABLE 1 FLOOR AREA RATIO FOR BUILDINGS CONTAINING RESIDENCES

Subdistrict - Zoning District	Base #floor area ratio#	Maximum #floor area ratio#	
Coney West Parcels A, B, C and D – R7D	4.35	5.8	
Coney West Parcels E and F – R7D	4.12	5.5	
Coney North – R7X	3.75	5.0	
Mermaid Avenue – R7A	3.45	4.6	

Coney West floor area distribution rules (c)

> In the Coney West Subdistrict, #floor area# attributable to #zoning lots# within parcels A and B as shown on Map 1 may be distributed anywhere within such parcels; #floor area# attributable to #zoning lots# within Parcels C and D as shown on Map 1 may be distributed anywhere within such parcels, and #floor area# attributable to #zoning lots# within Parcels E and F as shown on Map 1 may be distributed anywhere within such parcels.

Height and setback

For all #zoning lots#, or portions thereof, located in the Coney West or Coney North Subdistricts, the height and setback regulations of paragraph (b) of Section 23-942 shall not apply. In lieu thereof, the height and setback regulations of this Chapter shall apply.

Special community facility floor area regulations

In the Coney West and Coney North Subdistricts, the maximum permitted #floor area ratio# for #community facility uses# shall be 2.0.

131-323

Special hotel floor area ratio regulations

In the Coney North Subdistrict, for #transient hotels# located within 200 feet of Surf Avenue between Stillwell Avenue and West 16th Street, the maximum permitted #floor area ratio# shall be 3.75.

131-324

Lot coverage

For #residential use#, no maximum #lot coverage# shall apply to any #zoning lot# comprising a #corner lot# of $5{,}000$ square feet or less.

131-40

HEIGHT AND SETBACK REGULATIONS

The underlying height and setback regulations shall not apply. In lieu thereof, the height and setback regulations of this section shall apply. The height of all #buildings or other structures# shall be measured from the #base plane#.

131-41

Rooftop Regulations

Permitted obstructions

The provisions of Section 33-42 (Permitted Obstructions) shall apply to all #buildings# within the #Special Coney Island District#, except that elevator or stair bulkheads, roof water tanks, cooling towers or other mechanical equipment (including enclosures), may penetrate a maximum height limit provided that either the product, in square feet, of the #aggregate width of street walls# of such obstructions facing each #street# frontage, times their average height, in feet, shall not exceed a figure equal to eight times the width, in feet, of the #street wall# of the #building# facing such frontage or, the #lot coverage# of all such obstructions does not exceed 20 percent of the # lotcoverage# of the #building#, and the height of all

such obstructions does not exceed 40 feet. In addition, dormers may penetrate a maximum base height in accordance with the provisions of paragraph (c) of Section 23-621 (Permitted obstructions in certain districts) only in the Mermaid Avenue Subdistrict.

(b) Screening requirements for mechanical equipment

For all #developments# and #enlargements#, all mechanical equipment located on any roof of a #building or other structure# shall be fully enclosed, except that openings in such enclosure shall be permitted only to the extent necessary for ventilation and exhaust.

131-42

Coney East Subdistrict

The regulations of this Section 131-42, inclusive, shall apply to all #buildings or other structures# in the Coney East Subdistrict. For the purposes of applying the height and setback regulations of this Section, Jones Walk shall not be considered a #street#. Map 4 (Street Wall Location) and Map 5 (Minimum and Maximum Base Heights) illustrate the #street wall# location provisions and minimum and maximum base height provisions of this Section 131-42, inclusive.

131-421

Coney East, south side of Surf Avenue

The following regulations shall apply along the south side of Surf Avenue and along those portions of #streets# intersecting Surf Avenue located north of a line drawn 50 feet north of and parallel to the northern #street# line of Bowery and its westerly prolongation.

(a) Street wall location

The #street wall# of the #development# or #enlargement# shall be located within five feet of the #street line# and extend along the entire frontage of the #zoning lot#, except as follows:

- (1) a sidewalk widening shall be required at the intersection of Surf Avenue and West 10th Street, extending from a point on the Surf Avenue #street line# 125 feet west of West 10th Street to a point on the West 10th Street #street line# 20 feet south of Surf Avenue. Such area shall be improved as a sidewalk to Department of Transportation standards, be at the same level as the adjoining sidewalks, and be accessible to the public at all times. Such sidewalk widening line shall be considered a #street line# for the purposes of applying the #use# and height and setback regulations of this Chapter;
- (2) ground floor level recesses up to three feet deep shall be permitted for access to building entrances;
- (3) to allow for corner articulation, the
 #street wall# may be located anywhere
 within an area bounded by intersecting
 #street lines# and lines 15 feet from and
 parallel to such #street lines#;
- (4) to allow for portions of towers to rise without setback from grade, a portion of a building base below a tower may be set back ten feet from the #street line#, provided the width of such setback area is not greater than 40 percent of the width of the #street wall# of the tower above, and provided such setback area complies with the provisions of Section 131-47 (Design Requirements for Ground Level Setbacks).

(b) Building base

West of Jones Walk, the #street wall# of a #development# or #enlargement# shall rise without setback to a minimum base height of 40 feet or the height of the #building#, whichever is less, and a maximum base height of 85 feet.

East of Jones Walk, the #street wall# of a #development# or #enlargement# shall rise without setback to a minimum base height of 40 feet or the height of the #building#, whichever is less, and a maximum height of 60, except that a maximum building height of 85 shall be permitted within 100 feet of Jones Walk provided any portion of the #building# that exceeds a height of 60 feet is set back from the Surf Avenue #street wall# of the #building# at least 10 feet.

Above the level of the second #story#, up to $30\,$ percent of the #aggregate width of street walls# may be recessed, provided no recesses are located within 15 feet of an adjacent #building# or within 30 feet of the intersection of two #street lines#, except where corner articulation is provided as set forth in paragraph (a)(3) of this Section. All portions of a #building# that exceed the maximum base heights set forth in this paragraph (b) shall be set back from the #street line# at least ten feet, except that a set back with a minimum depth of 20 feet shall be required from the West 10th Street #street line#. All portions of #buildings# that exceed a height of 85 feet shall comply with the tower provisions of paragraph (c) of this Section.

(c) Towers
All #stories# of a #development# or #enlargement#

located partially or wholly above a height of 85 feet shall be considered a 'tower" and shall comply with the provisions of this paragraph.

(1) Maximum floorplate

Each #story# of a tower shall not exceed a gross area of 8,500 square feet.

Maximum length and height

The outermost walls of all tower #stories#

(2) Maximum length and height

shall be inscribed within a rectangle, and no side of such rectangle shall exceed a length of 165 feet.

The maximum height of a #building# shall be 150 feet between West 12th Street and Jones Walk, and, between West 12th Street and West 16th Street the maximum height of a #building# on #zoning lots# with less than 50,000 square feet of #lot area# shall be 220 feet, and the maximum height of a #building# on #zoning lots# with 10,000 square feet or more of #lot area# shall be 270 feet. All towers that exceed a height of 150 feet shall provide articulation in accordance with Section 131-46 (Tower Top

(3) Tower location

Articulation).

All towers shall be located within 25 feet of Surf Avenue and entirely within 100 feet of an intersecting #street#.

131-422

Coney East, north side of Surf Avenue

Any #building or other structure# fronting upon the north side of Surf Avenue shall not exceed a height of 85 feet. Furthermore, in order to protect the view from the elevated subway to the Coney East Subdistrict, no portion of such #building or other structure#, including permitted obstructions or #signs#, shall be located between a height of five feet below the upper level of the elevated subway tracks and a level 25 feet above such level, except for a vertical circulation core, supporting structural elements and related appurtenances. In no event shall more than 30 percent of the Surf Avenue frontage of the #zoning lot# be obstructed with such elements.

131-493

Along all other streets

The following regulations shall apply along Wonder Wheel Way, Bowery, and all other #streets# and portions thereof located south of a line drawn 50 feet north of and parallel to the northern #street# line of Bowery and its westerly prolongation.

(a) Street wall location

The #street wall# of the #development# or #enlargement# or portion thereof shall be located within five feet of the #street line#.

(b) Maximum building height

The #street wall# of a #development# or #enlargement# or portion thereof shall rise to a minimum height of 20 feet and a maximum height of 40 feet. The maximum height of a #building or other structure# shall be 60 feet, provided any portion of a #building# that exceeds a height of 40 feet shall be set back from the #street wall# of the #building# at least 20 feet. However, a #building# that exceeds a height of 60 feet shall be permitted where the Chairperson of the City Planning Department certifies to the Department of Buildings that such additional height is necessary to accommodate an amusement #use# listed in Use Group A.

131-43

Coney West Subdistrict

The regulations of this Section 131-43 shall apply to all #buildings or other structures# in the Coney West Subdistrict. Map 4 (Street Wall Location), Map 5 (Minimum and Maximum Base Heights) and Map 6 (Coney West Subdistrict Transition Heights) illustrate the #street wall# location provisions, minimum and maximum base height provisions and transition height provisions of this Section 131-43, inclusive. For the purposes of this Section, the "Building Line" shown on Parcel F shall be considered a #street line# of Ocean Way or Parachute Way, as indicated on such maps.

131-431

Coney West, Surf Avenue

The regulations of this Section 131-431 shall apply along Surf Avenue. The #street wall# location provisions of paragraph (a) of this Section shall also apply along #streets# intersecting Surf Avenue within 50 feet of Surf Avenue, and the building base regulations of paragraph (b) of this Section shall also apply along #streets# within 100 feet of Surf Avenue.

(a) Street wall location

The #street wall# of a building base of a #development# or #enlargement# shall be located on the Surf Avenue #street line# and extend along the entire Surf Avenue frontage of the #zoning lot#, except as follows:

- ground floor level recesses up to three feet deep shall be permitted for access to building entrances;
- (2) to allow for corner articulation, the #street wall# may be located anywhere

within an area bounded by intersecting #street lines# and lines 15 feet from and parallel to such #street lines#; and

(3) to allow for portions of towers to rise without set back from grade, a portion of a building base below a tower may be set back ten feet from a #street line#, provided the width of such set back area is not greater than 40 percent of the width of the #street wall# of the tower and provided such set back area complies with the provisions of Section 131-47 (Design Requirements for ground Level Setbacks).

(b) Building base regulations

The #street wall# of a #development# or #enlargement# fronting on Surf Avenue shall rise without setback to a minimum height of six #stories# or 65 feet, or the height of the #building#, whichever is less, and a maximum height of eight #stories# or 85 feet, whichever is less, before a setback is required. For #developments# or #enlargements# that exceed a height of eight #stories# or 85 feet, not more than 40 percent of the #aggregate width of street walls# facing Surf Avenue shall exceed a height of six #stories# or 65 feet, whichever is less, and at least 40 percent of the #aggregate width of street walls# facing Surf Avenue shall rise without setback to at least a height of eight #stories# or 80 feet, whichever is less. However, on the blockfront bounded by West 21st Street and West 22nd Street, the minimum height of a #street wall# shall be 40 feet and the maximum height of a #street wall# shall be six #stories# or 65 feet, whichever is less, before a setback is required.

Above the level of the second #story#, up to 30 percent of the #aggregate width of street walls# may be recessed, provided no recesses are located within 15 feet of an adjacent #building# or within 30 feet of the intersection of two #street lines#, except where corner articulation is provided as set forth in paragraph (a)(2) of this Section.

All portions of a #building# that exceed the maximum heights set forth in this paragraph (b) shall be set back from the #street line# at least ten feet.

(c) Transition height

A #street wall# may rise to a maximum transition height of 105 feet, provided that not more than 60 percent of the #aggregate width of street walls# facing Surf Avenue shall exceed a height of 85 feet. All portions of #buildings that exceed a transition height of 105 feet shall comply with the tower provisions of Section 131-434.

131-432

Along all other Streets, other than the Riegelmann Boardwalk

The following regulations shall apply along all other #streets# in the Coney West Subdistrict, except within 70 feet of the Riegelmann Boardwalk.

 $(a) \hspace{1cm} Street \ wall \ location$

The #street wall# of a building base of a #development# or #enlargement# or portion thereof beyond 50 feet of Surf Avenue shall be located within eight feet of the #street line#, except that, to allow portions of towers to rise without setback from grade, a portion of a building base below a tower may be set back ten feet from the #street line#, provided the width of such set back area is not greater than 40 percent of the width of the #street wall# of the tower above. Any area between the #street wall# of a #building# and the #street line# shall be planted, except for entrances to #buildings#, where the ground floor level is occupied by #residential use#.

(b) Building base regulations

The #street wall# of a building base of a #development# or #enlargement# or portion thereof located beyond 100 feet of Surf Avenue shall rise without setback to a minimum height of 40 feet, or the height of the #building#, whichever is less, and a maximum height of six #stories# or 65 feet, whichever is less. Up to 30 percent of the #aggregate width of street walls# may be recessed for #outer courts# or balconies, provided no recesses are located within 15 feet of an adjacent #building# or within 30 feet of the intersection of two #street lines#, and provided the maximum depth of such recesses is 15 feet, as measured from the #street line#. All portions of a #building# that exceed a height of 65 feet shall be set back from the #street wall# of the #building# at least ten feet, except such set back distance may include the depth of any permitted recesses.

(c) Transition heights

Beyond 100 feet of Surf Avenue, a #street wall# may rise to a maximum transition height of 9 #stories# or 95 feet, whichever is less, provided that:

(1) not more than 60 percent of the #aggregate width of street walls# facing Ocean Way shall exceed a height of 65 feet:

- for #blocks# bounding the southern (2)#street line# of Ocean Way, any portion of a #building or other structure# that exceeds a height of six #stories# or 65 feet, whichever is less, shall be located within 80 or 100 feet of a #street line#, as indicated on Map 6.
- for portions of #buildings# higher than six (3) #stories# or 65 feet that are within 100 feet of the Riegelmann Boardwalk, each #story# within such portion shall provide a setback with a depth of at least ten feet, measured from the south facing wall of the #story# directly below.
- A #building# may exceed such transition heights only in accordance with the tower provisions of Section 131-434.

131-433 Riegelmann Boardwalk

(4)

The #street wall# of the #development# or #enlargement# shall be located on the Riegelman Boardwalk #street line# and extend along the entire Riegelmann Boardwalk frontage of the #zoning lot# to a minimum height of 20 feet. Any #building or other structure# within 70 feet of the Riegelmann Boardwalk shall not exceed a height of 40 feet above the level of the Riegelmann Boardwalk.

Coney West Towers

All #stories# of a #development# or #enlargement# located partially or wholly above an applicable transition height shall be considered a 'tower" and shall comply with the provisions of this Section.

(a) Maximum floorplate

> Each #story# of a tower shall not exceed a gross area of 8,500 square feet.

(b) Maximum length and height

> On #blocks# bounding Surf Avenue, the maximum height of a #building# shall be 220 feet, and on #blocks# bounding the southerly #street line# of Ocean Way, the maximum #building# height shall be 170 feet. Furthermore, the outermost walls of all tower #stories# shall be inscribed within a rectangle, and no side of such rectangle shall exceed a length of 165 feet. For #developments# that provide #lower income housing# pursuant to Section 131-321, and where no side of such rectangle exceeds a length of 100 feet, the maximum building height shall be increased to 270 feet. All #buildings# that exceed a height of 170 feet shall provide articulation in accordance with Section 131-46 (Tower Top Articulation).

(c) Tower location

> All towers shall be located entirely within 100 feet of Parachute Way, West 20th Street, West 21st Street or West 22nd Street and within 25 feet of the intersection of two #street lines#. When a #zoning lot# bounding Surf Avenue contains a tower, such tower shall be located within 25 feet of Surf Avenue. No more than one tower shall be permitted on any #zoning lot#, except that for #developments# that provide #lower income housing# pursuant to Section 131-321, no more than two towers shall be permitted on any #zoning lot#, and such second tower shall be located within 25 feet of Ocean Way. However, on Parcel E, any #development# may include two towers, and, for #developments# that provide #low income housing# pursuant to Section 131-321, a third tower shall be permitted to be located anywhere on such parcel along Parachute Way.

131-44

Coney North Subdistrict

The regulations of this Section 131-44 shall apply to all #buildings or other structures# in the Coney North Subdistrict. Map 4 (Street Wall Location) and Map 5 (Minimum and Maximum Base Heights) illustrate the #street wall# location provisions, minimum and maximum base height provisions and maximum building height provisions of this Section 131-44, inclusive

Coney North, Surf Avenue

The regulations of this Section 131-441 shall apply along Surf Avenue. The #street wall# location provisions of paragraph (a) of this Section shall also apply along #streets# intersecting Surf Avenue within 50 feet of Surf Avenue, and the building base regulations of paragraph (b) of this Section shall also apply along #streets# within 100 feet of Surf Avenue.

(a) Street wall location

> The #street wall# of a building base of a #development# or #enlargement# shall be located on the Surf Avenue #street line# and extend along the entire Surf Avenue frontage of the #zoning lot#, except as follows:

- (1) ground floor level recesses up to three feet deep shall be permitted for access to building entrances;
- to allow for corner articulation, the (2)#street wall# may be located anywhere within an area bounded by intersecting #street lines# and lines 15 feet from and parallel to such #street lines#; and

(3)to allow for portions of towers to rise without set back from grade, a portion of a building base below a tower may be set back ten feet from a #street line#, provided the width of such set back area is not greater than 40 percent of the width of the #street wall# of the tower and provided such set back area complies with the provisions of Section 131-435.

(b) Building base regulations

The #street wall# of a building base of a #development# or #enlargement# fronting on Surf Avenue shall rise without setback to a minimum height of six #stories# or 65 feet, or the height of the #building#, whichever is less, and a maximum height of eight #stories# or 85 feet, whichever is less, before a setback is required.

For #developments# or #enlargements# that exceed a height of eight #stories# or 85 feet, not more than 40 percent of the #aggregate width of street walls# facing Surf Avenue shall exceed a height of 65 feet without setback, and at least 40 percent of the #aggregate width of street walls# facing Surf Avenue shall rise without setback to at least a height of 80 feet, but not more than 85 feet. However, on the blockfront bounded by Stillwell Avenue and West $15^{\mbox{th}}$ Street, for #buildings# that exceed a height of 85 feet, all #street walls# of such #building# facing Surf Avenue shall rise without setback to a height of 85 feet.

Above the level of the second #story#, up to 30 percent of the #aggregate width of street walls# may be recessed, provided no recesses are located within 15 feet of an adjacent #building# or within 30 feet of the intersection of two #street lines#, except where corner articulation is provided as set forth in paragraph (a)(2) of this Section.

All portions of a #building# that exceed a height of 85 feet shall be set back from the #street line# at least ten feet, and comply with the tower provisions of Section 131-435.

131-442

Along all other Streets, other than Stillwell Avenue

The following regulations shall apply along all other #streets# in the Coney North Subdistrict, other than Stillwell Avenue.

Street wall location

The #street wall# of a building base of a #development# or #enlargement# or portion thereof beyond 50 feet of Surf Avenue shall be located within eight feet of the #street line#, except that, to allow portions of towers to rise without setback from grade, a portion of a building base below a tower may be recessed ten feet from the #street line#, provided the width of such recess area is not greater than 40 percent of the width of the #street wall# of the tower above. Any area between the #street wall# of a #building# and the #street line# shall be planted, except for entrances to #buildings#, where the ground floor level is occupied by #residential use#.

Building base regulations

The #street wall# of a building base of a #development# or #enlargement# or portion thereof located beyond 100 feet of Surf Avenue shall rise without setback to a minimum height of 40 feet, or the height of the #building#, whichever is less, and a maximum height of six #stories# or 65 feet, whichever is less. Up to 30 percent of the #aggregate width of street walls# may be recessed for #outer courts# or balconies, provided no recesses are located within 15 feet of an adjacent #building# or within 30 feet of the intersection of two #street lines#, and provided the maximum depth of such recesses is 15 feet, as measured from the #street

All portions of a #building# that exceed a height of 65 feet shall be set back from the #street wall# of the #building# at least ten feet, except such set back distance may include the depth of any permitted recesses.

However, on #blocks# bounded by West 15th Street and West 20th Street, within 40 feet of the boundary of a C2-4 District mapped within an R7A District, no #building or other structure# shall exceed a height of 23 feet, except that, for such #zoning lots# with less than 50 feet of frontage along a #street#, or, for #through lots#, less than 50 feet of frontage along each #street#, the maximum height of a #building or other structure# before setback shall be six stories or 65 feet, whichever is less.

131-443 Stillwell and Mermaid Avenues

Within 100 feet of Stillwell and Mermaid Avenues, except within 100 feet of Surf Avenue, all portions of a #building or other structure# shall comply with the height and setback regulations of a C2 District mapped within an R7A District, except that the #street wall# of a #building# shall be located on the #street line# and rise without setback to a minimum height of 40 feet or the height of the #building#, whichever is less, except as follows:

ground floor level recesses up to three feet deep shall be permitted for access to building entrances;

- to allow for corner articulation, the #street wall# may be located anywhere within an area bounded by intersecting #street lines# and lines 15 feet from and parallel to such #street lines#; and
- above the level of the second #story#, up to 30 (c) percent of the #aggregate width of street walls# may be recessed, provided no recesses are located within 15 feet of an adjacent #building# or within 30 feet of the intersection of two #street lines#, except where corner articulation is provided as set forth in paragraph (b) of this Section.

131-444

Coney North Towers

All #stories# of a #development# or #enlargement# located partially or wholly above a height of 85 feet within 175 feet of Surf Avenue and above a height of 65 feet beyond 175 feet of Surf Avenue shall be considered a 'tower" and shall comply with the provisions of this Section 131-444.

Maximum floorplate (a)

> Each #story# of a tower shall not exceed a gross area of 8,500 square feet.

(b) Maximum length and height

> On #blocks# bounding Surf Avenue, the maximum height of a #building# shall be 220 feet, and beyond 175 feet of Surf Avenue, the maximum height of a #building# shall be 170 feet. Furthermore, the outermost walls of all tower #stories# shall be inscribed within a rectangle, and no side of such rectangle shall exceed a length of 165 feet. For #developments# that provide #lower income housing# pursuant to Section 131-321, and where no side of such rectangle exceeds a length of 100 feet, the maximum building height shall be increased to 270 feet. All #buildings# that exceed a height of 170 feet shall provide articulation in accordance with Section 131-46 (Tower Top Articulation).

Tower location (c)

> Towers shall be located within 25 feet of Surf Avenue and entirely within 100 feet of an intersecting #street#. No more than one tower shall be permitted on any #zoning lot#, except that for #developments# that provide #lower income housing# pursuant to Section 131-321, a second tower shall be permitted anywhere on the #zoning lot# that is entirely beyond 175 feet of Surf Avenue and ten feet from any other #street#. All towers shall be located at least ten feet from a #side lot

131-45

Mermaid Avenue Subdistrict

All portions of a #building or other structure# shall comply with the height and setback regulations of a C2 District mapped within an R7A District, except that on Mermaid Avenue, and on intersecting #streets# within 50 feet of Mermaid Avenue, the #street wall# of a #building# shall be located on the #street line# and rise without setback to a minimum base height of 40 feet or the height of the #building#, whichever is less, except as follows:

- (a) ground floor level recesses up to three feet deep shall be permitted for access to building entrances;
- (b) to allow for corner articulation, the #street wall#may be located anywhere within an area bounded by intersecting #street lines# and lines 15 feet from and parallel to such #street lines#; and
- above the level of the second #story#, up to 30(c) percent of the #aggregate width of street walls# may be recessed, provided no recesses are located within 15 feet of an adjacent #building# or within 30 feet of the intersection of two #street lines#, except where corner articulation is provided as set forth in paragraph (b) of this Section.

131-46

Tower Top Articulation

All #buildings# that exceed a height of 170 feet shall provide articulation in accordance with at least one of following provisions:

Setbacks on each tower face

The highest three #stories#, or as many #stories# as are located entirely above a height of 170 feet, whichever is less, shall have a #lot coverage# of at least 50 percent of the #story# immediately below such #stories#, and a maximum #lot coverage# of 80 percent of the #story# immediately below such #stories#. Such reduced #lot coverage# shall be achieved by one or more setbacks on each face of the tower, where at least one setback on each tower face has a depth of at least four feet, and a width that, individually or in the aggregate, is equal to at least 10 percent of the width of such respective tower face. For the purposes of this paragraph (a), each tower shall have four tower faces, with each face being the side of a rectangle within which the outermost walls of the highest #story# not subject to the reduced #lot coverage# provisions have been inscribed. The required setbacks shall be measured from the outermost walls of the #building# facing each tower face. Required setback areas may overlap.

(b) Three setbacks facing ocean

The upper #stories# shall provide setbacks with a

minimum depth of 15 feet measured from the south facing wall of the #story# immediately below. Such setbacks shall be provided at the level of three different #stories#, or as many #stories# as are located entirely above a height of 170 feet, whichever is less. For towers with at least six #stories# located entirely above a height of 170 feet, the lowest level at which such setbacks may be provided is 170 feet, and the highest #story# shall be located entirely within the northern half of the

(c) Reverse setbacks

A minimum of 15 percent of the area of the plane surface of #street walls# enclosing #floor area# of the tower and a maximum of 50 percent of the area of the plane surface of the #street walls# enclosing #floor area# of the tower shall project at least eighteen inches but not more than five feet from the remaining plane surface of the #street walls# enclosing #floor area# of the tower. No projections, including balconies, shall be permitted from the lowest two #stories# of the tower.

131-47

Design Requirements for Ground Level Setbacks

Wherever a building base below a tower is set back from the #street line#, and the building walls bounding such setback area are occupied by non-#residential uses#, such setback area shall comply with the provisions of this Section 131-47. Where two such setback areas adjoin one another at the intersection of two #streets#, the combined area of such spaces shall determine the applicability of such provisions.

Minimum and maximum areas (a)

> No such setback area shall be less than 240 square feet nor greater than 1,000 square feet.

Pavement (b)

> The setback area shall be paved with materials distinctive from the adjoining public sidewalk

(c) Wall treatments

> All ground floor level building walls bounding such setback area not otherwise subject to the transparency requirements of Section 131-14 shall comply with the following provisions:

- (1) If such building wall is a #street wall# wider than 10 feet, such #street wall# shall comply with the provisions of Section 131-14 (Transparency).
- All other building walls shall comply with (2)one of the following provisions:
 - Such building walls shall be glazed with transparent materials which may include show windows, glazed transoms or glazed portions of doors. Such glazing shall occupy at least 50 percent of the area of each such ground floor level building wall, measured to a height of 10 feet above the level of the adjoining sidewalk, public access area or #base plane#, whichever is higher, or
 - Such building walls shall be articulated with artwork or landscaping to a height of at least ten feet
- (d) **Building entrances**

A public entrance to a #building# shall front upon such setback area

(e) Landscaping

> A minimum of 20 percent of such setback area shall be planted with at least evergreen ground cover or shrubs in planting beds with a minimum of six inches in height and a maximum height of four feet. Such planting beds may not occupy more than 50 percent of the width of the setback area, as

- For setback areas of 500 square feet or more, the (f) following additional amenities shall be provided:
 - (1) An additional public entrance to the #building# shall front upon such setback area, and
 - A minimum of one linear feet of seating (2)for every 20 square feet of setback area shall be provided. At least 40 percent of such seating shall be fixed, of which at least half shall have backs with a minimum height of 14 inches. All fixed seating shall have a minimum depth of 18 inches and a maximum depth of 24 inches, and a minimum seat height of 16 inches and a maximum seat height of 20 inches. At least 50 percent of required seating shall be moveable chairs.

131-48 **Street Trees**

The provisions of Section 33-03 (Street Tree Planting in Commercial Districts) shall not apply in the Coney East Subdistrict.

OFF-STREET PARKING AND LOADING REGULATIONS

The provisions of this Section shall apply to all off-#street# parking spaces and loading facilities within the #Special Coney Island District#.

131-51

Amount of Required and Permitted Parking

Residential and Community Facility Parking

The underlying regulations shall apply except that the provisions of Section 36-331 are modified to require off-#street# parking spaces for at least 60 percent of all new #dwelling units#.

Commercial Parking

The underlying regulations shall apply except as modified below:

- (1) For Use Group A #use#: one off-#street# parking space shall be provided for every 2,000 square feet of #floor area# or #lot area# for open #uses#, except that for water park, two off-#street# parking spaces per 1,000 square feet of #floor area# shall be provided.
- (2)For #transient hotels#: one off-#street# parking space shall be provided for every six guest rooms or suites.

131-52

Use and Location of Parking Facilities

The following provisions shall apply to all parking facilities:

- All #accessory# off-street parking spaces may be made available for public use. However, any such space shall be made available to the occupant of a residence to which it is accessory within 30 days after written request therefore is made to the landlord.
- (b) The off-site spaces provisions of Sections 36-42 and 36-43 shall not apply. In lieu thereof, all permitted or required off-#street# parking spaces may be provided on a #zoning lot# other than the same #zoning lot# to which such spaces are #accessory#, provided that:
 - (1)the Coney East Subdistrict, such spaces are located anywhere within an area bounded on the east by Ocean Parkway, on the south by the Riegelmann Boardwalk, on the west by West 27th Street and on the north by Coney Island Creek and the Belt Parkway, in accordance with all applicable underlying parking regulations.
 - (2)In the Coney West Subdistrict, such spaces #accessory# to Parcel A or B are located anywhere on such parcels; such spaces #accessory# to Parcel C or D are located anywhere on such parcels; and such spaces #accessory# to Parcels E or F are located anywhere on such parcels.
 - (3) In the Coney North and Mermaid Avenue Subdistricts, such spaces are located anywhere on the same #block#.
- (c) All off-#street# parking facilities shall be located within facilities that, except for entrances and exits, are:
 - (1) entirely below the level of any #street# or publicly accessible open area upon which such facility, or portion thereof, fronts; or
 - located, at every level above-grade, (2)behind #commercial#, #community facility# or #residential floor area# with a minimum depth of 15 feet as measured from the #street wall# of the #building# so that no portion of such parking facility is visible from adjoining #streets# or publicly accessible open areas. All such parking facilities shall be exempt from the definition of #floor area#.

However, in the Coney East Subdistrict, the provisions of this paragraph (2) need not apply on the north side of Surf Avenue, on Parcel 2 beyond 70 feet of the Riegelmann Boardwalk, or on the east side of that portion of West 16th Street beyond 50 feet of Surf Avenue and Wonder Wheel Way, provided that:

- any non-horizontal parking deck structures are not visible from the exterior of the #building# in elevation view;
- opaque materials are located on (ii) the exterior #building# wall between the bottom of the floor of each parking deck and no less than three feet above such deck;
- (iii) a total of at least 50 percent of such exterior building wall with adjacent parking spaces consists of opaque materials which may include #signs#, graphic or sculptural art, or living plant material.

Any roof of a facility containing off-street parking spaces, not otherwise covered by a #building#, which is larger than 400 square feet shall be landscaped. Up to five percent of such roof area may be used for mechanical equipment, provided that such mechanical equipment is screened from view by a fence which is at least 75 percent opaque or by at least three feet of dense planting. Up to 25 percent of such roof area may be accessible solely from an adjacent #dwelling unit# and the remaining roof area shall be accessible for the recreational use of the occupants of the building in which it is located. Hard surfaced areas shall not cover more than 60 percent of such roof area.

131-53

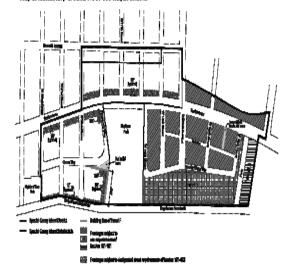
Curb Cuts

No curb cuts shall be permitted on Surf Avenue, Wonder Way or New Bowery except on a #zoning lot# with no frontage on any other #street#. The curb cut provisions of paragraph (c) of Section 36-58 shall apply to all #developments# and #enlargements#.

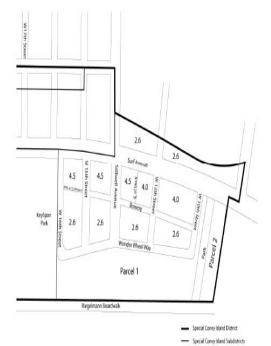
Map 1: Special Coney Island District and Subdistricts



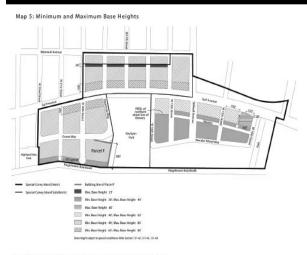
Map 2: Mandatary Ground Floor Use Requirements

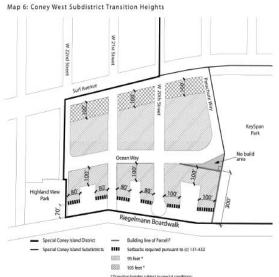


Map 3: Coney East Subdistrict Floor Area Ratios



Map 4: Street Wall Location





No. 6 N 090273(A) ZRK

IN THE MATTER OF an application submitted by the Department of City Planning, pursuant to Section 201 of the New York City Charter, and proposed for modification pursuant to Section 2-06(c) (1) on the Uniform Land Use Review Procedure for an amendment of the Zoning Resolution of the City of New York, relating to the creation of the Special Coney Island District (Article XIII, Chapter 1), in Community District 13, Borough of Brooklyn.

Matter in <u>underline</u> is new, to be added; Matter in strikeout is old, to be deleted; Matter within # # is defined in Section 12-10: * indicate where unchanged text appears in the **Zoning Resolution**

Matter in underline is new, to be added; Matter in strikeout is old, to be deleted; Matter within # # is defined in Section 12-10; * indicate where unchanged text appears in the **Zoning Resolution**

Establishment of Districts

Establishment of the Special Clinton District

Establishment of the Special Coney Island District In order to carry out the special purposes of this Resolution as set forth in Article XIII, Chapter 1, the #Special Coney Island District# is hereby established.

Establishment of the Special Coney Island Mixed Use District

12-10

Definitions

Special Coney Island District

The #Special Coney Island District# is a Special Purpose District designated by the letters "CI" in which special regulations set forth in Article XIII, Chapter 1, apply. The #Special Coney Island District# appears on the #zoning maps# superimposed on other districts and, where indicated, its regulations supplement, modify and supersede those of the districts on which it is superimposed.

Special Zoning Districts Where Certain Sidewalk Cafes are Permitted

#Enclosed# or #unenclosed sidewalk cafes# shall be permitted, as indicated, in the following special zoning districts, where allowed by the underlying zoning. #Small sidewalk cafes#, however, may be located on #streets# or portions of #streets# within special zoning districts pursuant to the provisions of Section 14-43 (Locations Where Only Small Sidewalk Cafes Are Permitted).

Brooklyn	#Enclosed Sidewalk Cafe#	#Unenclosed Sidewalk Cafe#
Bay Ridge District	Yes	Yes
Coney Island District	No	<u>Yes</u>
Coney Island Mixed Use District	Yes	Yes
Downtown Brooklyn District	Yes	Yes
Mixed Use District-8 (Greenpoint-Williamsburg)	Yes	Yes

Ocean Parkway District* Sheepshead Bay District

#Sidewalk cafes# are not allowed on Ocean Parkway

Residential Conversion of Existing Non-Residential **Buildings**

15-011

Applicability within Special Districts

The provisions of this Chapter shall apply in the #Special St. George District# as modified by Article XII, Chapter 8 (Special St. George District).

The provisions of this Chapter shall apply in the #Special Coney Island District# as modified by Article XIII, Chapter 1 (Special Coney Island District).

ALL TEXT IN ARTICLE XIII, CHAPTER 1 IS NEW

GENERAL PURPOSES

The #Special Coney Island District# established in this Resolution is designed to promote and protect public health, safety and general welfare. These general goals include, among others, the following specific purposes, to:

- preserve, protect and enhance the character of the existing amusement district as the location of the city's foremost concentration of amusements and an area of diverse uses of a primarily entertainment and entertainment-related nature;
- (b) facilitate and guide the development of a yearround amusement, entertainment and hotel
- facilitate and guide the development of a (c) residential and retail district;
- (d) provide a transition to the neighboring areas to the north and west:
- provide flexibility for architectural design that (e) encourages building forms that enhance and enliven the streetscape;
- (f) control the impact of development on the access of light and air to streets, the Boardwalk and parks in the district and surrounding neighborhood;
- promote development in accordance with the area's (g) District Plan and thus conserve the value of land and buildings, and thereby protect the City's tax

131-01

General Provisions

The provisions of this Chapter shall apply to all #developments#, #enlargements#, #extensions#, alterations and changes of #use# within the #Special Coney Island District#. The regulations of all other Chapters of this Resolution are applicable, except as superseded, supplemented or modified by the provisions of this Chapter. In the event of a conflict between the provisions of this Chapter and other regulations of this Resolution, the provisions of this Chapter shall control.

District Plan and Maps

The District Plan for the #Special Coney Island District# identifies specific areas comprising the Special District in which special zoning regulations are established in order to carry out the general purposes of the #Special Coney Island District#. The District Plan includes the following maps in the Appendix of this Chapter.

Map 1	Special Coney Island District and Subdistricts
Map 2	Mandatory Ground Floor Use Requirements
1. r O	C F C L C L C L C L C L C L C L C L C L

Coney East Subdistrict Floor Area Ratios Street Wall Location Map 4

Minimum and Maximum Base Heights Coney West Subdistrict Transition Heights

Map 6

Subdistricts

In order to carry out the purposes and provisions of this Chapter, four subdistricts are established as follows:

> Conev East Subdistrict Coney West Subdistrict Coney North Subdistrict Mermaid Avenue Subdistrict.

In each of these subdistricts, certain special regulations apply which do not apply within the remainder of the #Special Coney Island District#. The subdistricts are specified on Map 1 in the Appendix of this Chapter.

Applicability

131-041

Applicability of Article I, Chapter 1

Within the #Special Coney Island District#, Section 11-15 (Environmental Requirements) shall apply, except that prior to issuing a demolition permit, where compliance at time of demolition is required by the (E) designation, or a building permit for any #development#, or for an #enlargement#, #extension# or a change of #use#, on a lot that has an (É) designation for potential hazardous material contamination, noise or air quality impacts, the Department of Buildings shall be furnished with a report from the Department of Environmental Protection of the City of New York stating:

- in the case of an (E) designation for hazardous material contamination, that environmental requirements related to the (E) designation have been met for that lot; or
- (b) in the case of an (E) designation for noise or air quality impacts, that the plans and drawings for such #development# or #enlargement# will result in compliance with the environmental requirements related to the (E) designation.

131-042

Applicability of Article 1, Chapter 5

The provisions of Article 1, Chapter 5 (Residential Conversion of Existing Non-Residential Buildings), shall apply in the #Special Coney Island District#, as modified in this Section. The conversion to #dwelling units#, or portions thereof, erected prior to January 1, 1977, shall be permitted subject to Sections 15-11 (Bulk Regulations), 15-12 (Open Space Equivalent) and 15-30 Minor Modifications), paragraph (b). Uses in #buildings# erected prior to January 1, 1977, containing both #residential# and non-#residential uses# shall not be subject to the provisions of Section 32-42 $(Location\ within\ Buildings).$

Applicability of Article 7, Chapter 4

The provisions of Section 74-513 (In C7 Districts) shall not apply in the #Special Coney Island District#. In lieu thereof, #public parking lots# shall not be permitted; #public parking garages# of any size shall be permitted as-of-right, provided such garages comply with the provisions of Section 131-52 (Use and Location of Parking Facilities).

Physical Culture Establishments

The provisions of Section 73-36 (Physical Culture or Health Establishments) shall not apply in the Coney East, Coney North or Coney West Subdistricts. In lieu thereof, physical culture establishments shall be allowed as-of-right.

131-045

Modification of use and bulk regulations for zoning lots fronting upon the Riegelmann Boardwalk, Keyspan Park and Highland View Park

Where the #lot line# of a #zoning lot# coincides or is within 20 feet of the boundary of the Riegelmann Boardwalk, Keyspan Park or Highland View Park, such #lot line# shall be considered to be a #street line# for the purposes of applying all #use# and #bulk# regulations of this Resolution.

SPECIAL USE REGULATIONS

The special #use# regulations set forth in this Section, inclusive, shall modify the underlying Commercial Districts, as applicable.

For the purposes of this Chapter, "ground floor level" shall mean the finished floor level within five feet of an adjacent public sidewalk or any other publicly accessible open area.

131-11

Use Group 5

For the purposes of this Chapter, the definition of #transient hotels# shall be modified as set forth in this Section, and such #transient hotels# shall be permitted only in specified

A #transient hotel# is a #building# or part of a #building# in which:

- all units containing living or sleeping accommodations are used exclusively for "transient occupancy," where such occupancy:
 - does not exceed any period of 29 (1) consecutive days or a total of 60 days in a calendar year; or
 - (2)is the result of a referral by a government agency to provide temporary accommodations.
- each such unit is available each day for rent, unless (b) rented, except for periods of maintenance and
- all such units are fully furnished by the hotel (c) operator;
- (d) one or more common entrances serve all such units;
- (e) there is a uniform key entry system, administered by management or hotel staff, to receive and disburse keys for each room; and
- (f) twenty-four hour desk service, housekeeping services and the furnishing and laundering of linens are provided.

A central rubbish chute shall be accessible only to hotel staff. Restaurants, cocktail lounges, public banquet halls, ballrooms and meeting rooms shall be considered #accessory uses# provided such #uses# are accessible to all occupants of the #transient hotel# and their guests from a common area of the # transient hotel#.

Use Groups A, B and C

Special Use Groups are established as set forth in this Section, to promote and strengthen the commercial and entertainment character of the Special District.

131-121

Use Group A: Amusements

Use Group A consists of a group of #uses# selected from Use Groups 12, 13 and 15 as modified in this Section, and may be open or enclosed:

(1) Amusement arcades Amusement parks, with no limitation on floor area per establishment

Animal exhibits, circuses, carnivals or fairs of a temporary nature

Camps, overnight or day, commercial beaches or swimming pools

Dark rides, electronic or computer-supported games including interactive entertainment facilities, laser tag and motion simulators

Ferris wheels, flume rides, roller coasters, whips, parachute jumps, dodgem scooters, merry-gorounds or similar midway attractions

Fortune tellers, freak shows, haunted houses, wax museums, or similar midway attractions

Miniature golf courses and model car hobby centers, including racing

Open booths with games of skill or chance, including shooting galleries

Water parks

(2)Arenas or auditoriums, with capacity limited to 2,000 seats

> Billiard parlors or pool halls, bowling alleys or table tennis halls, with no limitation on number of bowling lanes per establishment

> Gymnasiums or recreational sports facilities including but not limited to indoor golf driving ranges, batting cages, basketball, volleyball, squash and other courts, without membership requirements

Skateboard parks, roller or ice skating rinks

Theaters, including movie theaters, provided such #use# does not occupy the ground floor level of a #building#, except for lobbies limited to a maximum #street# frontage of 30 feet except that on #corner lots# one #street# frontage may extend up to 100

#Accessory uses# to the amusements listed above, including the display and sale of goods or services, provided:

- (h) such #accessory uses# are limited to not more that 25 percent of the #floor area# of the amusement establishment or, for open #uses#, not more than 25 percent of the #lot area#:
- such #accessory uses# shall be entered only through (i) the principal amusement establishment;
- (j) such #accessory uses# shall share common cash registers with the principal amusement #use#;
- such #accessory uses# shall have the same hours of (k) operation as the principal amusement #use#; and
- (1) the principal amusement #use# shall occupy the entire #street# frontage of the ground floor level of the establishment and shall extend to a depth of at least 30 feet from the #street wall# of the #building# or, for open #uses#, at least 30 feet from the #street line#.

131-122

Use Group B: Amusement and entertainmentenhancing uses

Use Group B consists of a group of #uses# selected from Use Groups 6, 9, 12, 13 and 18, as modified in this Section:

Banquet halls Eating or drinking establishments of any size, including those with entertainment or dancing Historical exhibits Spas and bathhouses Studios, art, music, dancing or theatrical

Tattoo parlors Radio or television studios Wedding chapels

Art gallery, commercial

131-123

Use Group C: Retail and service uses

Use Group C consists of a group of retail and service #uses# selected from Use Groups 6, 7, 12 and 14, as modified in this

Arts and crafts production and sales, including but not limited to ceramics, art needlework, hand weaving or tapestries, book binding, fabric painting, glass blowing, jewelry or art metal craft and wood carving

Bicycle sales, rental or repair shops

Bookstores

Candy or ice cream stores

Clothing or clothing accessory

Clothing, custom manufacturing or altering for retail including costume production and hair product

manufacturing Delicatessen stores

Fishing tackle or equipment, rental or sales

Gift shops

Jewelry manufacturing from precious metals

Musical instruments store Toy stores

Music stores

Newsstands

Patio or beach furniture or equipment

Photographic equipment stores and studios

Sporting goods or equipment, sale or rental, including

instruction in skiing, sailing or skin diving

Special Use Regulations in Subdistricts

Coney East Subdistrict

The #use# regulations of the underlying C7 District are modified as set forth in this Section. #Transient hotels# land Use Groups A, B and C, as set forth in Sections 131-11 through 131-12-, inclusive, and #public parking garages# shall be the only #uses# allowed in the Coney East Subdistrict, and shall comply with the following regulations:

Use Group C

Use Group C #uses# shall be limited to 2,500 $\,$ square feet of #floor area# and 30 feet of #street# frontage, except that on #corner lots# one #street# frontage may extend up to 100 feet.

(b) Bowery and Wonder Wheel Way

> At least 50 percent of Bowery and Wonder Wheel Way #street# frontage of any #zoning lot# shall be occupied by Use Group A1 #uses# at the ground floor level, and not more than 50 percent of the Bowery and Wonder Wheel Way #street# frontage of any #zoning lot# shall be occupied by Use Group C #uses# at the ground floor level.

Surf Avenue

The Surf Avenue frontage of any ground floor level establishment shall not exceed a #street wall# width of 60 feet. However, an establishment may exceed a #street wall# width of 60 feet where the Chairperson of the Department of City Planning certifies to the Department of Buildings that such additional width is necessary to accommodate an amusement #use# listed in Use Group A1.

- #Transient hotels# (d)
 - (1) #Transient hotels# shall be permitted only on #blocks# with Surf Avenue frontage, except that no #transient hotels# shall be permitted on that portion of the #block# bounded by West 15th Street and West 16th Street south of the prolongation of the centerline of Bowery;.
 - (2)#Transient hotel use# shall not be permitted within 50 feet of Bowery on the ground floor level of a #building#, except that where a #zoning lot# has frontage only on Bowery, a #transient hotel# lobby may occupy up to 30 feet of such frontage.
 - (3)For #transient hotels# located on #zoning lots# with at least 20,000 square feet of #lot area#, an amount of #floor area# or #lot area# of Use Group A1 #uses# equal to at least 20 percent of the total #floor area# permitted on such #zoning lot# shall be provided either onsite or anywhere within the Coney East
 - (4) The #street wall# of the ground floor level of a #transient hotel# shall be occupied by active #accessory uses# including, but not limited to, lobbies, retail establishments, eating and drinking establishments and amusements.
 - #accessory# retail establishments within (6)a #transient hotel# shall be limited to 2,500 square feet of #floor area#.
- Parcel 1 (e)

On Parcel 1 as shown on Map 2, only #uses# listed in Use Group A shall be permitted.

(f)

On Parcel 2 as shown on Man 2, only #uses# listed in Use Group A, and #public parking garages# of any size, shall be permitted, provided such garages comply with the provisions of Section 131-62 (Use and Location of Parking Facilities).

Coney North and Coney West Subdistricts

In the Coney North and Coney West Subdistricts, #uses# allowed by the underlying district regulations shall apply except as modified in this Section for #uses# fronting upon designated #streets#, as shown on Map 2 (Mandatory Ground Floor Use Requirements). For the purposes of this Section, the "building line" shown on Parcel F shall be considered a #street line# of Ocean Way or Parachute Way, as applicable.

Mandatory ground floor level use along designated (c)

> Any #use# listed in Use Groups A, B and C, as set forth in Sections 131-12, inclusive, not otherwise allowed by the underlying district regulations, shall be permitted within 70 feet of the Riegelmann Boardwalk and within 100 feet of all other designated streets, as shown on Map 2.

(1) Riegelmann Boardwalk

> Only #uses# listed in Use Groups A, B and C and #transient hotels# located above the ground floor level are permitted

within 70 feet of the Riegelmann Boardwalk, except that a #transient hotel# lobby may occupy up to 30 feet of frontage along the Riegelmann Boardwalk. Use Group C #uses# shall be limited to 2,500 square feet of #floor area# and 30 feet of #street# frontage for each $establishment. \ All \ other \ establishments$ shall be limited to 60 feet of #street# frontage, except that for any establishment on a corner, one #street# frontage may extend up to 100 feet. All ground floor #uses# shall have a depth of at least 15 feet measured from the #street wall# of the #building#.

Designated #streets# other than (2) Riegelmann Boardwalk

> At least 20 percent of the designated #street# frontage of a #building# shall be allocated exclusively to #uses# listed in Use Groups A, B or C. The remaining designated #street# frontage of such #buildings# shall be allocated to #commercial uses# permitted by the underlying district regulations or, where permitted, #transient hotels#. All such #uses# shall be located in establishments with not more than 60 feet of designated #street# frontage, except that for any such establishment on a corner of two designated #streets#, one frontage may extend up to 100 feet. All ground floor #uses# shall have a depth of at least 50 feet measured from the #street wall# of the #building#. In addition, a #residential# lobby may occupy up to 40feet of frontage along a designated #street#, and the minimum 50 foot depth requirement for #commercial uses# may be reduced where necessary in order to accommodate a #residential# lobby and vertical circulation core.

(b) Prohibited ground floor level #uses# along designated #streets# other than Riegelmann Boardwalk

> No #use# listed in this paragraph, (b), shall be permitted within 50 feet of a designated #street# on the ground floor level of a #building#. Lobbies or entryways to non-ground floor level #uses# are permitted, provided the length of #street# frontage occupied by such lobbies or entryways does not exceed, in total, 60 feet.

From Use Group 2: All #uses#.

From Use Groups 3A and 3B: All #uses#, except for libraries, museums or noncommercial art galleries.

From Use Groups 4A and 4B: All #uses#, except for houses of worship or playgrounds.

From Use Group 5A:

All #uses#, except that #transient hotels# shall be permitted within 200 feet of Surf Avenue between Stillwell Avenue and West

From Use Groups 6B, and 6E Offices, veterinary medicine offices or noncommercial clubs.

From Use Group 6C

Banks (except for automated teller machines, provided the length of #street# frontage allocated for automated teller machines shall be no more than 25 feet or 40 percent of the frontage of the #zoning lot#, whichever is less, except such frontage need not be less than 20 feet), except that this prohibition shall not apply along Stillwell Avenue.

Electrolysis studios, frozen food lockers and loan offices.

From Use Group 6D: All #uses#.

From Use Group 7:

All #uses#, except for bicycle rental or repair shops.

From Use Groups 8A and 8B:

Automobile driving schools, ice vending machines, lumber stores or pawn shops.

From Use Groups 8C, 8D and 8E: All #uses#.

From Use Groups 9A, 9B and 9C: All #uses#, except for gymnasiums, public auction rooms, photographic developing or printing establishments for the consumer, or art, music, dancing or theatrical studios.

From Use Groups 10A, 10B and 10C: Depositories for storage, and wholesale offices or showrooms.

Use Group 11:

All #uses#.

Use Groups 12A and 12B: Trade expositions.

Use Groups 12C and 12D: All #uses#.

Use Group 14A and 14B: All #uses#, except for bicycle sales, rental or repair

131-14

Location of Uses within Buildings

The provisions of Section 32-42 (Location within Buildings) are modified to permit:

- #residential uses# on the same #story# as a non-(a) #residential use# or directly below a non-#residential use#, provided no access exists between such #uses# at any level containing #residences#, and separate elevators and entrances from the #street# are provided; and
- in the Coney North and Coney West Subdistricts, (b) any #commercial use# permitted by this Chapter shall be permitted on the second #story# of a #mixed building#.

131-15

Transparency

Each ground floor level #street wall# of a #commercial# or #community facility use# other than a #use# listed in Use Group A. as set forth in Section 131-121, shall be glazed with materials which may include show windows, glazed transoms or glazed portions of doors. Such glazing shall occupy at least 70 percent of the area of each such ground floor level #street wall#, measured to a height of 10 feet above the level of the adjoining sidewalk, public access area or #base plane#, whichever is higher. Not less than 50 percent of the area of each such ground floor level #street wall# shall be glazed with transparent materials and up to 20 percent of such area may be glazed with translucent materials.

However, in the Coney East Subdistrict and along the Riegelmann Boardwalk and boundary of Keyspan Park in the Coney West Subdistrict, in lieu of the transparency requirements of this Section, at least 70 percent of the area of the ground floor level #street wall# of a #commercial use#, measured to a height of 10 feet above the level of the adjoining sidewalk, public access area or #base plane#, whichever is higher, may be designed to be at least 70 percent open during seasonal business hours.

131-16

Security Gates

All security gates installed after (effective date of amendment), that are swung, drawn or lowered to secure commercial or community facility premises shall, when closed, permit visibility of at least 75 percent of the area covered by such gate when viewed from the #street#. However, this provision shall not apply to entrances or exits to parking garages, or to any #use# fronting upon the Riegelmann Boardwalk, provided that security gates at such locations that permit less than 75 percent visibility when closed shall be treated with artwork.

Authorization for Use Modifications

Along designated #streets# other than the Riegelmann Boardwalk, as shown on Map 2, the City Planning Commission may authorize Use Group A, B or C establishments with a ground floor depth of less than 50 feet upon a finding that the design and operation of such establishments result in an effective and compelling amusement, entertainment or retail space that furthers the goals of the Special District.

131-20 SIGN REGULATIONS

- In the Coney East Subdistrict, the underlying C7 #sign# regulations shall apply, except that:
 - no #advertising signs# shall be permitted (3)above a height of 40 feet; and
 - the provisions of Sections 32-66 (4) (Additional Regulations for Signs Near Certain Parks and Designated Arterial Highways), inclusive, and 32-67 (Special Provisions Applying along District Boundaries) shall not apply.
- (b) In the Coney North and Coney West Subdistricts, the underlying C2-4 #sign# regulations shall apply, except that the height restrictions of Section 32-655 shall be modified to allow permitted #signs# at the level of any #story# occupied by a #commercial

131-30 FLOOR AREA REGULATIONS

The #floor area ratio# regulations of the underlying districts shall be modified as set forth in this Section, inclusive.

Coney East Subdistrict

The maximum #floor area ratio# of the underlying C7 District shall not apply. In lieu thereof, the maximum #floor area ratio# is specified for each #block# or portion thereof, as shown on Map 3 (Coney East Subdistrict Floor Area Ratios). On Parcel 1, as shown on Map 3, the maximum #floor area ratio# for a Use Group A amusement #use# shall be 2.0 and the maximum #floor area ratio# for a #public parking garage# shall be 4.0.

Coney West, Coney North and Mermaid Avenue Subdistricts

131-321

Special floor area regulations for residential uses

R7A R7D R7X

Applicability of Inclusionary Housing Program

R7A, R7Dand R7X Districts within the #Special Coney Island District# shall be #Inclusionary Housing designated areas#, pursuant to Section 12-10 (DEFINITIONS), for the purpose of making the Inclusionary Housing Program regulations of Section 23-90 (Inclusionary Housing Program), inclusive, applicable as modified within the Special

(b) Maximum #floor area ratio#

> The base #floor area ratio# for any #zoning lot# containing #residences# shall be as set forth in the following table. Such base #floor area ratio# may be increased to the maximum #floor area ratio# set forth in the table through the provision of #lower income housing#, pursuant to the provisions for #Inclusionary Housing designated area#, as set forth in Section 23-90 (INCLUSIONARY HOUSING), inclusive. Parcels A through F within R7D Districts are shown on Map 1 (Special Coney Island District and Subdistricts).

Subdistrict Zoning District	Base #floor area ratio#	Maximum #floor area ratio#
Coney West Parcels: A, B, C, D R7D	4.35	5.8
Coney West Parcels: E, FR7D	4.12	5.5
Coney North R7X	3.75	5.0
Mermaid Avenue R7A	3.45	4.6

TABLE FLOOR AREA RATIO FOR BUILDINGS CONTAINING RESIDENCES

Coney West floor area distribution rules (c)

> In the Coney West Subdistrict, #floor area# attributable to #zoning lots# within the following sets of parcels, as shown on Map 1 in the Appendix to this Chapter, may be distributed anywhere within such sets of parcels:

> > Parcels A and B Parcels C and D Parcels E and F.

(d) Height and setback

> For all #zoning lots#, or portions thereof, located in the Coney West or Coney North Subdistricts, the height and setback regulations of paragraph (b) of Section 23-942 shall not apply. In lieu thereof, the height and setback regulations of this Chapter shall

131-322

Special floor area regulations for community facility uses

In the Coney West and Coney North Subdistricts, the maximum permitted #floor area ratio# for #community facility uses# shall be 2.0.

Special floor area ratio regulations for hotel uses

In the Coney North Subdistrict, for #transient hotels# located within 200 feet of Surf Avenue between Stillwell Avenue and West 16th Street, the maximum permitted #floor area ratio# shall be 3.75.

131-324

Lot coverage

For #residential uses#, no maximum #lot coverage# shall apply to any #zoning lot# comprising a #corner lot# of 5,000 square feet or less.

HEIGHT AND SETBACK REGULATIONS

The underlying height and setback regulations shall not apply. In lieu thereof, the height and setback regulations of this Section shall apply. The height of all #buildings or other structures# shall be measured from the #base plane#.

131-41

Rooftop Regulations

Permitted obstructions

The provisions of Section 33-42 (Permitted Obstructions) shall apply to all #buildings# within the #Special Coney Island District#, except that elevator or stair bulkheads, roof water tanks, cooling towers or other mechanical equipment (including enclosures), may penetrate a maximum height limit provided that either the product, in square feet, of the #aggregate width of street walls# of such obstructions facing each #street# frontage, times their average height, in feet, shall not exceed a figure equal to eight times the width, in feet, of the #street wall# of the #building# facing such frontage or, the #lot coverage# of all such obstructions does not exceed 20 percent of the #lot coverage# of the #building#, and the height of all such obstructions does not exceed 40 feet. In addition, dormers may penetrate a maximum base height in accordance with the provisions of paragraph (c) of Section 23-621 (Permitted obstructions in certain districts) only in the Mermaid Avenue Subdistrict.

(b) Screening requirements for mechanical equipment

For all #developments# and #enlargements#, all

mechanical equipment located on any roof of a #building or other structure# shall be fully enclosed, except that openings in such enclosure shall be permitted only to the extent necessary for ventilation and exhaust.

131-42

Coney East Subdistrict

The regulations of this Section, inclusive, shall apply to all #buildings or other structures# in the Coney East Subdistrict. For the purposes of applying the height and setback regulations of this Section, Jones Walk shall not be considered a #street#. Map 4 (Street Wall Location) and Map 5 (Minimum and Maximum Base Heights) in the Appendix to this Chapter, illustrate the #street wall# location provisions and minimum and maximum base height provisions of this Section 131-42, inclusive.

131-421

Coney East Subdistrict, south side of Surf Avenue

The following regulations shall apply along the south side of Surf Avenue and along those portions of #streets# intersecting Surf Avenue located north of a line drawn 50 feet north of and parallel to the northern #street# line of Bowery and its westerly prolongation.

(a) #Street wall# location

> The #street wall# of a #development# or #enlargement# shall be located within five feet of the #street line# and extend along the entire frontage of the #zoning lot#, except that:

- (1) a sidewalk widening shall be required at the intersection of Surf Avenue and West 10th Street, extending from a point on the Surf Avenue #street line# 125 feet west of West 10th Street to a point on the West 10th Street #street line# 20 feet south of Surf Avenue. Such area shall be improved as a sidewalk to Department of Transportation standards, be at the same level as the adjoining sidewalks, and be accessible to the public at all times. Such sidewalk widening line shall be considered a #street line# for the purposes of applying the #use# and height and setback regulations of this Chapter;
- (2) ground floor level recesses up to three feet deep shall be permitted for access to building entrances;
- (3) to allow for corner articulation, the #street wall# may be located anywhere within an area bounded by intersecting #street lines# and lines 15 feet from and parallel to such #street lines#;
- (4)to allow for portions of towers to rise without setback from grade, a portion of a building base below a tower may be set back ten feet from the #street line#, provided the width of such setback area is not greater than 40 percent of the width of the #street wall# of the tower, and provided such setback area complies with the provisions of Section 131-47 (Design Requirements for Ground Level Setbacks).

(b) Building base

Surf Avenue, west of West 12th Street (1)West of West 12th Street, the #street wall# of a #development# or #enlargement# shall rise without setback to a minimum base height of 35 feet or the height of the #building#, whichever is less, and a maximum base height of 45feet. If a tower is provided, in accordance with requirements of paragraph (d) of this Section, the maximum base height shall be 65 feet. At a height no lower than the minimum base height and no higher than the maximum base height, a setback shall be required, pursuant to the provisions set forth in paragraph (c) of this Section.

> For #developments# or #enlargements# located West of West 12 Street that provide a tower in accordance with the requirements of paragraph (d) of this Section, not more than 40 percent of the #aggregate width of street walls# facing Surf Avenue shall exceed a height of 45 feet without setback, and at least 40 percent of the #aggregate width of street walls# facing Surf Avenue shall rise without setback to a height of at least 60feet but not more than 65 feet. Furthermore, any portion of a #street wall# which exceeds a height of 60 feet shall be located within 150 feet of the intersection of two #street lines# and shall coincide with the location of a tower. Towers shall comply with location requirements of paragraphs (d) of this Section.

(2) Surf Avenue, east of West 12th Street

> East of West 12th Street, the #street wall# of a #development# or #enlargement# shall rise without setback to a minimum base height of 35 feet or the height of the #building#, whichever is less, and a maximum base height of 45

feet. At a height no lower than the minimum base height and no higher than the maximum base height, a setback is required that shall comply with the provisions set forth in paragraph (d) of this Section.

For the base of any #building# located on the south side of Surf Avenue, above the level of the second #story#, up to 30 percent of the #aggregate width of street walls# may be recessed, provided no recesses are located within 15 feet of an adjacent #building# or within 30 feet of the intersection of two #street lines#, except where corner articulation is provided as set forth in paragraph (a)(3) of this Section.

(c) Transition height

All portions of a #building# that exceed the applicable maximum base height specified in paragraph (b) of this Section, shall be set back from the #street line# at least 20 feet except that where towers are provided, the minimum setback depth from the #street line# shall be 10 feet.

(1) East of West 12th Street

The maximum transition height shall be 65 feet, and all portions of #buildings# that exceed such height shall comply with the tower provisions of paragraph (d) of this Section, except that within 100 feet of Jones Walk on the easterly side, the maximum building height after the required setbacks shall be 85 feet.

(2) West of West 12th Street

All portions of a #building# that exceed the maximum base height as set forth in paragraph (b) (1) of this Section shall comply with the tower provisions of paragraph (d) of this Section.

 ${\rm (3)} \qquad \quad {\rm Special \; Regulations \; for \; Use \; Group \; A}$

The transition height regulations of paragraphs (c) (1) and (c) (2) of this Section shall not apply to #buildings# that rise to a maximum height of 85 feet to accommodate a Use Group A #use#; or to #buildings# where the Chairperson of the City Planning Department certifies to the Department of Buildings that additional height is necessary to accommodate an amusement #use# listed in Use Group A1.

(d) Towers

All #stories# of a #development# or #enlargement# located partially or wholly above a height of 65 feet shall be considered a "tower" and shall comply with the provisions of this paragraph.

(4) Maximum floorplate

Each #story# of a tower shall not exceed a gross area of 8,500 square feet.

(5) Maximum length and height

The outermost walls of all tower #stories# shall be inscribed within a rectangle, and no side of such rectangle shall exceed a length of 165 feet.

The maximum height of a #building# located between West 12th Street and Jones Walk shall be 150 feet between West 12th Street and Jones Walk. The maximum height of a #building# located between West 12th Street and West 16th Street on #zoning lots# with less than 50,000 square feet of #lot area# shall be 220 feet; on #zoning lots# with50,000 square feet or more of #lot area#, the maximum height of a #building# shall be 270 feet. All towers that exceed a height of 150 feet shall provide articulation in accordance with Section 131-46 (Tower Top Articulation).

(6) Tower location

All towers shall be located within 25 feet of Surf Avenue and entirely within 100 feet of an intersecting #street#.

131-422

Coney East Subdistrict, north side of Surf Avenue
Any #building or other structure# fronting upon the north
side of Surf Avenue shall not exceed a height of 85 feet.
Furthermore, in order to protect the view from the elevated
subway to the Coney East Subdistrict, no portion of such
#building or other structure#, including permitted
obstructions or #signs#, shall be located between a height of
five feet below the upper level of the elevated subway tracks
and a level 25 feet above such level, except for a vertical
circulation core, supporting structural elements and related
appurtenances. In no event shall more than 30 percent of the
Surf Avenue frontage of the #zoning lot# be obstructed with

131-423 Along all other streets

The following regulations shall apply along Wonder Wheel Way, Bowery, and all other #streets# and portions thereof located south of a line drawn 50 feet north of and parallel to the northern #street# line of Bowery and its westerly prolongation.

(a) #Street wall# location

The #street wall# of the #development# or #enlargement#, or portion thereof, shall be located within five feet of the #street line#.

(b) Maximum building height

The #street wall# of a #development# or #enlargement#, or portion thereof, shall rise to a minimum height of 20 feet and a maximum height of 40 feet before setback. The maximum height of a #building or other structure# shall be 60 feet, provided any portion of a #building# that exceeds a height of 40 feet shall be set back from the #street wall# of the #building# at least 20 feet.

West of West 12th Street, along the northern #street line# of Bowery, the maximum #building# height shall be 40 feet. If a tower is provided along the Surf Avenue portion of the #block#, 40 percent of the #aggregate width of street walls# may rise above the maximum #street wall# height of 40 feet, and such portion of the #aggregate width of street walls# shall be located within 150 feet of the intersection of two #street lines# and shall coincide with that portion of the #street wall# along Surf Avenue that rises to a height of between 60 to 65 feet, pursuant to the provisions of paragraph (b)(1)of Section 131-421. However, where the portion of the #block# that fronts on Surf Avenue is #developed# or #enlarged# pursuant to the special regulations for Use Group A, in paragraph (c)(3) of Section 131-421 (Coney East Subdistrict, south side of Surf Avenue), the #street wall may rise after a setback of 20 feet to a maximum height of 60 feet for the entire length of the Bowery #street line#, or may extend beyond the 40 percent of the #aggregate width of #street wall# for the length of the #street wall# of such Use Group A #development# or #enlargement# which fronts along Surf Avenue, whichever is less.

Furthermore, a #building# that exceeds a height of 60 feet shall be permitted where the Chairperson of the City Planning Department certifies to the Department of Buildings that such additional height is necessary to accommodate an amusement #use# listed in Use Group A1.

131-43

Coney West Subdistrict

The regulations of this Section shall apply to all #buildings or other structures# in the Coney West Subdistrict. Map 4 (Street Wall Location), Map 5 (Minimum and Maximum Base Heights) and Map 6 (Coney West Subdistrict Transition Heights), in the Appendix to this Chapter, illustrate the #street wall# location provisions, minimum and maximum base height provisions and transition height provisions of this Section, inclusive. For the purposes of this Section, the "building line" shown on Parcel F shall be considered a #street line# of Ocean Way or Parachute Way, as indicated on such maps.

131-431

Coney West District, Surf Avenue

The regulations of this Section shall apply along Surf Avenue. The #street wall# location provisions of paragraph (a) of this Section shall also apply along #streets# intersecting Surf Avenue within 50 feet of Surf Avenue, and the building base regulations of paragraph (b) of this Section shall also apply along #streets# within 100 feet of Surf Avenue.

(a) #Street wall# location

The #street wall# of a building base of a #development# or #enlargement# shall be located on the Surf Avenue #street line# and extend along the entire Surf Avenue frontage of the #zoning lot#, except that:

- ground floor level recesses up to three feet deep shall be permitted for access to building entrances;
- (2) to allow for corner articulation, the
 #street wall# may be located anywhere
 within an area bounded by intersecting
 #street lines# and lines 15 feet from and
 parallel to such #street lines#; and
- (3) to allow for portions of towers to rise without setback from grade, a portion of a building base below a tower may be set back ten feet from a #street line#, provided the width of such setback area is not greater than 40 percent of the width of the #street wall# of the tower and provided such setback area complies with the provisions of Section 131-47 (Design Requirements for Ground Level Setbacks).

(b) Building base

The #street wall# of a #development# or #enlargement# fronting on Surf Avenue shall rise without setback to a minimum height of six #stories# or 65 feet, or the height of the #building#, whichever is less, and a maximum height of eight #stories# or 85 feet, whichever is less, before a setback is required. For #developments# or #enlargements# that exceed a height of eight #stories# or 85 feet, not more than 40 percent of the #aggregate width of street walls# facing Surf Avenue shall exceed a height of six #stories# or 65 feet, whichever is less, and at least 40 percent of the #aggregate width of street walls# facing Surf Avenue shall rise without setback to a height of at least eight #stories# or 80 feet, whichever is less. However, on the blockfront bounded by West 21st Street and West 22nd Street, the minimum height of a #street wall# shall be 40 feet and the maximum height of a #street wall# shall be six #stories# or 65 feet, whichever is less, before a setback is required.

Above the level of the second #story#, up to 30 percent of the #aggregate width of street walls# may be recessed, provided no recesses are located within 15 feet of an adjacent #building# or within 30 feet of the intersection of two #street lines#, except where corner articulation is provided as set forth in paragraph (a)(2) of this Section.

All portions of a #building# that exceed the maximum heights set forth in this paragraph, (b), shall be set back from the #street line# at least ten feet.

(c) Transition height

Above the maximum base height, a "street wall" may rise to a maximum transition height of nine "stories" or 95 feet, whichever is less, provided that up to 60 percent of the "aggregate width of street walls" facing Surf Avenue shall be set back a minimum distance of 10 feet from the Surf Avenue "street line". The remaining portion of such "aggregate width of street walls" facing Surf Avenue shall be set back a minimum distance of 15 feet. All portions of "buildings" that exceed a transition height of 95 feet shall comply with the tower provisions of Section 131-434 (Coney West Towers).

131-432

Along all other Streets, other than the Riegelmann Boardwalk

The following regulations shall apply along all other #streets# in the Coney West Subdistrict, except within 70 feet of the Riegelmann Boardwalk.

(a) #Street wall# location

The #street wall# of a building base of a #development# or #enlargement#, or portion thereof, beyond 50 feet of Surf Avenue shall be located within eight feet of the #street line#, except that, to allow portions of towers to rise without setback from grade, a portion of a building base below a tower may be set back ten feet from the #street line#, provided the width of such setback area is not greater than 40 percent of the width of the #street wall# of the tower. For #buildings# where the ground floor level is occupied by #residential uses#, any area between the #street wall# and the #street line#, except for entrances, shall be planted.

(b) Building base

The #street wall# of a building base of a #development# or #enlargement#, or portion thereof, located beyond 100 feet of Surf Avenue, shall rise without setback to a minimum height of 40 feet or the height of the #building#, whichever is less, and a maximum height of six #stories# or 65feet, whichever is less. Up to 30 percent of the #aggregate width of street walls# may be recessed for #outer courts# or balconies, provided no recesses are located within 15 feet of an adjacent #building# or within 30 feet of the intersection of two #street lines#, and provided the maximum depth of such recesses is 15 feet, as measured from the #street line#. All portions of a #building# that exceed a height of 65 feet shall be set back from the #street wall# of the #building# at least ten feet, except such setback distance may include the depth of any permitted recesses.

(c) Transition heights

Beyond 100 feet of Surf Avenue, a #street wall# may rise to a maximum transition height of nine #stories# or 95 feet, whichever is less, provided that:

(1) above the maximum base height, up to 60 percent of the #aggregate width of street walls# facing Ocean Way, and along all other #streets#, other than the Riegelmann Boardwalk, shall be set back a minimum distance of 10 feet from the #street line#. The remaining portion of such #aggregate width of street walls# facing Ocean Way, and along all other #streets# other than the Riegelmann Boardwalk, shall be set back a minimum distance of 15 feet from the #street line#, except that for #blocks# north of the Ocean Way #street line#, along a minimum of one #street line# bounding the #block# (except for Surf Avenue), the remaining portion of such #aggregate width of street walls# shall remain open to the sky for a minimum depth of 100 feet from the #street line#;

- (2) for #blocks# bounding the southern

 #street line# of Ocean Way, any portion of
 a #building or other structure# that
 exceeds a height of six #stories# or 65
 feet, whichever is less, shall be located
 within 80 or 100 feet of a #street line#, as
 indicated on Map 6 in the Appendix to
 this Chapter;
- (3) for portions of #buildings# higher than six
 #stories# or 65 feet that are within 100
 feet of the Riegelmann Boardwalk, each
 #story# within such portion shall provide
 a setback with a depth of at least ten feet,
 measured from the south facing wall of
 the #story# directly below.

A #building# may exceed such transition heights only in accordance with the tower provisions of Section 131-434.

131-433

Riegelmann Boardwalk

The #street wall# of the #development# or #enlargement# shall be located on the Riegelman Boardwalk #street line# and extend along the entire Riegelmann Boardwalk frontage of the #zoning lot# to a minimum height of 20 feet. Any #building or other structure# within 70 feet of the Riegelmann Boardwalk shall not exceed a height of 40 feet above the level of the Riegelmann Boardwalk.

Coney West District towers

All #stories# of a #development# or #enlargement# located partially or wholly above an applicable transition height shall be considered a 'tower" and shall comply with the provisions of this Section.

(b) Maximum floorplate

Each #story# of a tower shall not exceed a gross area of $8{,}500$ square feet.

(c) Maximum length and height

On #blocks# bounding Surf Avenue, the maximum height of a #building# shall be 220 feet, and on #blocks# bounding the southerly #street line# of Ocean Way, the maximum #building# height shall be 170 feet. Furthermore, the outermost walls of all tower #stories# shall be inscribed within a rectangle, and no side of such rectangle shall exceed a length of 165 feet.

For #developments# that provide #lower income housing# pursuant to Section 131-321 (Special residential floor area regulations), the maximum height of a #building# shall be increased to 270 feet, provided that the tower complies with either paragraph (b) (1) or (b)(2) of this Section.

- (1) The outermost wall of all tower #stories# shall be inscribed within a rectangle where no side of such rectangle exceeds a length of 100 feet; or
- (2) The outermost wall of all tower #stories# below a height of 120 feet shall be inscribed within a rectangle where no side of such rectangle exceeds a length of 130 feet; above a height of 120 feet, no side of such rectangle shall exceed a length of 100 feet.

Above a height of 120 feet, the maximum floor plate shall be 80 percent of the #story# immediately below such height, or 6,800 square feet, whichever is greater. Such reduced #lot coverage# shall be achieved by one or more setbacks on each face of the tower, where at least one setback on each tower face has a depth of at least five feet and a width that, individually or in the aggregate, is equal to at least 10 percent of the width of each respective tower face.

All #buildings# that exceed a height of 170 feet shall provide articulation in accordance with Section 131-46 (Tower Top Articulation).

(c) Tower location

All towers shall be located entirely within 100 feet of Parachute Way, West 20th Street, West 21st Street or West 22nd Street and within 25 feet of the intersection of two # street lines #. When a # zoninglot# bounding Surf Avenue contains a tower, such tower shall be located within 25 feet of Surf Avenue. No more than one tower shall be permitted on any #zoning lot#, except that for #developments# that provide #lower income housing# pursuant to Section 131-321, no more than two towers shall be permitted on any #zoning lot#, and the second tower shall be located within 25 feet of Ocean Way. However, on Parcel E, any #development# may include two towers and, for #developments# that provide #low income housing# pursuant to Section 131-321, a third tower shall be permitted to be located anywhere on such parcel along Parachute Way.

131-44

Coney North Subdistrict

The regulations of this Section shall apply to all #buildings or other structures# in the Coney North Subdistrict. Map 4 (Street Wall Location) and Map 5 (Minimum and Maximum Base Heights), in the Appendix to this Chapter, illustrate the #street wall# location provisions, minimum and maximum

base height provisions and maximum building height provisions of this Section, inclusive.

131-441

Coney North Subdistrict, Surf Avenue

The regulations of this Section shall apply along Surf Avenue. The #street wall# location provisions of paragraph (a) of this Section shall also apply along #streets# intersecting Surf Avenue within 50 feet of Surf Avenue, and the building base regulations of paragraph (b) of this Section shall also apply along #streets# within 100 feet of Surf Avenue.

(a) #Street wall# location

The #street wall# of a building base of a #development# or #enlargement# shall be located on the Surf Avenue #street line# and extend along the entire Surf Avenue frontage of the #zoning lot#, except that:

- ground floor level recesses up to three feet deep shall be permitted for access to building entrances;
- (2) to allow for corner articulation, the

 #street wall# may be located anywhere
 within an area bounded by intersecting

 #street lines# and lines 15 feet from and
 parallel to such #street lines#; and
- (3) to allow for portions of towers to rise without setback from grade, a portion of a building base below a tower may be set back ten feet from a #street line#, provided the width of such setback area is not greater than 40 percent of the width of the #street wall# of the tower and provided such setback area complies with the provisions of Section 131-47 (Design Requirements for Ground Level Setbacks).
- (b) Building base

The #street wall# of a building base of a #development# or #enlargement# fronting on Surf Avenue shall rise without setback to a minimum height of six #stories# or 65 feet, or the height of the #building#, whichever is less, and a maximum height of eight #stories# or 85 feet, whichever is less, before a setback is required.

For #developments# or #enlargements# that exceed a height of eight #stories# or 85 feet, not more than 40 percent of the #aggregate width of street walls# facing Surf Avenue shall exceed a height of 65 feet without setback, and at least 40 percent of the #aggregate width of street walls# facing Surf Avenue shall rise without setback to a height of at least 80 feet, but not more than 85 feet. However, on the blockfront bounded by Stillwell Avenue and West 15th Street, for #buildings# that exceed a height of 85 feet, all #street walls# of such #building# facing Surf Avenue shall rise without setback to a height of 85 feet.

Above the level of the second #story#, up to 30 percent of the #aggregate width of street walls# may be recessed, provided no recesses are located within 15 feet of an adjacent #building# or within 30 feet of the intersection of two #street lines#, except where corner articulation is provided, as set forth in paragraph (a)(2) of this Section.

All portions of a #building# that exceed a height of 85 feet shall be set back from the #street line# at least ten feet, and comply with the tower provisions of Section 131-444 (Coney North Towers).

(c) Transition height

Above the maximum base height, a #street wall# may rise to a maximum transition height of nine #stories# or 95 feet, whichever is less, provided that up to 60 percent of the #aggregate width of street walls# facing Surf Avenue shall be set back a minimum distance of 10 feet from the Surf Avenue #street line#. The remaining portion of such #aggregate width of street walls# facing Surf Avenue shall be set back a minimum distance of 15 feet. All portions of #buildings# that exceed a transition height of 95 feet shall comply with the tower provisions of Section 131-444 (Coney North Towers).

131-442

Along all other Streets, other than Stillwell Avenue
The following regulations shall apply along all other
#streets# in the Coney North Subdistrict, other than Stillwell
Avenue.

(a) #Street wall# location

The #street wall# of a building base of a #development# or #enlargement#, or portion thereof, beyond 50 feet of Surf Avenue, shall be located within eight feet of the #street line#, except that, to allow portions of towers to rise without setback from grade, a portion of a building base below a tower may be recessed ten feet from the #street line#, provided the width of such recess area is not greater than 40 percent of the width of the #street wall# of the tower. For #buildings# where the ground floor level is occupied by #residential uses#, any area between the #street wall# and the #street line#, except for entrances, shall be planted.

(b) Building base

The #street wall# of a building base of a #development# or #enlargement#, or portion thereof, located beyond 100 feet of Surf Avenue, shall rise without setback to a minimum height of 40 feet, or the height of the #building#, whichever is less, and a maximum height of six #stories# or 65 feet, whichever is less. Up to 30 percent of the #aggregate width of street walls# may be recessed for #outer courts# or balconies, provided no recesses are located within 15 feet of an adjacent #building# or within 30 feet of the intersection of two #street lines#, and provided the maximum depth of such recesses is 15 feet, as measured from the #street line#

All portions of a #building# that exceed a height of 65 feet shall be set back from the #street wall# of the #building# at least ten feet, except such setback distance may include the depth of any permitted recesses.

However, on #blocks# bounded by West 15th Street and West 20th Street, within 40 feet of the boundary of a C2-4 District mapped within a R7A District, no #building or other structure# shall exceed a height of 23 feet, except that, for #zoning lots# with less than 50 feet of frontage along a #street# or, for #through lots# with less than 50 feet of frontage along each #street#, the maximum height of a #building or other structure# before setback shall be six stories or 65 feet, whichever is less

(c) Transition height

In all portions of #blocks# located beyond 100 feet but not further than 170 feet from Surf Avenue, a #street wall# may rise above the maximum base height to a maximum transition height of eight #stories# or 85 feet, whichever is less, provided that up to 60 percent of the #aggregate width of street walls# facing Surf Avenue shall be set back a minimum distance of 10 feet from the Surf Avenue #street line#. The remaining portion of such #aggregate width of street walls# facing Surf Avenue shall be set back a minimum distance of 15 feet. All portions of #buildings# that exceed a transition height of 85 feet shall comply with the tower provisions of Section 131-444 (Coney North Subdistrict towers).

131-443

Stillwell and Mermaid Avenues

Within 100 feet of Stillwell and Mermaid Avenues, except within 100 feet of Surf Avenue, all portions of a #building or other structure# shall comply with the height and setback regulations of a C2 District mapped within an R7A District, except that the #street wall# of a #building# shall be located on the #street line# and rise without setback to a minimum height of 40 feet or the height of the #building#, whichever is less, except as follows:

- (a) ground floor level recesses up to three feet deep shall be permitted for access to building entrances;
- (b) to allow for corner articulation, the #street wall# may be located anywhere within an area bounded by intersecting #street lines# and lines 15 feet from and parallel to such #street lines#; and
- (c) above the level of the second #story#, up to 30 percent of the #aggregate width of street walls# may be recessed, provided no recesses are located within 15 feet of an adjacent #building# or within 30 feet of the intersection of two #street lines#, except where corner articulation is provided as set forth in paragraph (b) of this Section.

131-444

Coney North Subdistrict towers

All #stories# of a #development# or #enlargement# located partially or wholly above a height of 85 feet within 175 feet of Surf Avenue and above a height of 65 feet beyond 175 feet of Surf Avenue shall be considered a 'tower" and shall comply with the provisions of this Section 131-444.

(a) Maximum floorplate

Each #story# of a tower shall not exceed a gross area of 8,500 square feet.

(b) Maximum length and height
On #blocks# bounding Surf Avenue, the maximum
height of a #building# shall be 220 feet and beyond
175 feet of Surf Avenue the maximum height of a
#building# shall be 170 feet. Furthermore, the
outermost walls of all tower #stories# shall be
inscribed within a rectangle and no side of such
rectangle shall exceed a length of 165 feet.

For #developments# that provide #lower income housing# pursuant to Section 131-321 (Special residential floor area regulations), the maximum height of a #building# shall be increased to 270 feet, provided that the tower portion of such #building# complies with either paragraph (b)(1) or (b)(2) of this Section.

- (1) The outermost wall of all tower #stories# shall be inscribed within a rectangle, where no side of such rectangle shall exceed a length of 100 feet; or
- (2) The outermost wall of all tower #stories#, below a height of 120 feet, shall be inscribed within a rectangle, where no side of such rectangle shall exceed a length of 130 feet; above a height of 120

feet, no side of such rectangle shall exceed a length of 100 feet.

Above a height of 120 feet, the maximum floor plate shall be 80 percent of the #story# immediately below such height, or 6,800 square feet, whichever is greater. Such reduced #lot coverage# shall be achieved by one or more setbacks on each face of the tower, where at least one setback on each tower face has a depth of at least five feet and a width that, individually or in the aggregate, is equal to at least 10 percent of the width of each respective tower face

All #buildings# that exceed a height of 170 feet shall provide articulation in accordance with Section 131-46 (Tower Top Articulation).

Tower location (c)

Towers shall be located within 25 feet of Surf Avenue and entirely within 100 feet of an intersecting #street#. No more than one tower shall be permitted on any #zoning lot#, except that for #developments# that provide #lower income housing#, pursuant to Section 131-321, a second tower shall be permitted anywhere on the #zoning lot# that is entirely beyond 175 feet of Surf Avenue and ten feet from any other #street#. All towers shall be located at least ten feet from a #side lot line#.

131-45 Mermaid Avenue Subdistrict

All portions of a #building or other structure# shall comply with the height and setback regulations of a C2 District mapped within a R7A District, except that on Mermaid Avenue, and on intersecting #streets# within 50 feet of Mermaid Avenue, the #street wall# of a #building# shall be located on the #street line# and rise without setback to a minimum base height of 40 feet or the height of the #building#, whichever is less, except that:

- (a) ground floor level recesses up to three feet deep shall be permitted for access to building entrances;
- to allow for corner articulation, the #street wall# (b) may be located anywhere within an area bounded by intersecting #street lines# and lines 15 feet from and parallel to such #street lines#; and
- above the level of the second #story#, up to 30 (c) percent of the #aggregate width of street walls# may be recessed, provided no recesses are located within 15 feet of an adjacent #building# or within 30 feet of the intersection of two #street lines#, except where corner articulation is provided as set forth in paragraph (b) of this Section.

Tower Top Articulation

All #buildings# that exceed a height of 170 feet shall provide articulation in accordance with at least one of following provisions:

(a) Setbacks on each tower face

> The highest three #stories#, or as many #stories# as are located entirely above a height of 170 feet, whichever is less, shall have a #lot coverage# of at least 50 percent of the #story# immediately below such #stories#, and a maximum #lot coverage# of 80 percent of the #story# immediately below such #stories#. Such reduced #lot coverage# shall be achieved by one or more setbacks on each face of the tower, where at least one setback on each tower face has a depth of at least four feet, and a width that, individually or in the aggregate, is equal to at least 10 percent of the width of such respective tower face. For the purposes of this paragraph, (a), each tower shall have four tower faces, with each face being the side of a rectangle within which the outermost walls of the highest #story# not subject to the reduced #lot coverage# provisions have been inscribed. The required setbacks shall be measured from the outermost walls of the #building# facing each tower face. Required setback areas may overlap.

(b) Three setbacks

> Setbacks shall be provided at the level of three different #stories#, or as many #stories# as are located entirely above a height of 170 feet, whichever is less. Such setbacks shall be located on either the north-facing or south-facing side of the #building#, but not both. Such setbacks shall have a minimum depth of 15 feet measured, as applicable, from the north or south-facing wall of the #story# immediately below. For towers with at least six #stories# located entirely above a height of 170 feet, the lowest level at which such setbacks may be provided is 170 feet, and the highest #story#, therefore, shall be located entirely within the northern or southern half of the tower, as applicable.

(c) Reverse setbacks

> A minimum of 15 percent of the area of the plane surface of #street walls# enclosing #floor area# of the tower and a maximum of 50 percent of the area of the plane surface of the #street walls# enclosing #floor area# of the tower shall project at least eighteen inches but not more than five feet from the remaining plane surface of the #street walls# enclosing any #floor area# of the tower. No projections, including balconies, shall be permitted from the lowest two #stories# of the tower.

131-47

Design Requirements for Ground Level Setbacks

Wherever a building base below a tower is set back from the #street line#, and the building walls bounding such setback area are occupied by non-#residential uses#, such setback area shall comply with the provisions of this Section. Where two such setback areas adjoin one another at the intersection of two #streets#, the combined area of such spaces shall determine the applicability of such provisions.

Minimum and maximum areas

No such setback area shall be less than 240 square feet nor greater than 1,000 square feet.

Pavement (e)

> The setback area shall be paved with materials distinctive from the adjoining public sidewalk.

(f) Wall treatments

> All ground floor level building walls bounding such setback area not otherwise subject to the transparency requirements of Section 131-15 shall comply with the provisions of either paragraphs (c)(1) or (c)(2) of this Section.

- If such building wall is a #street wall#(1) wider than 10 feet, such #street wall# shall comply with the provisions of Section 131-15.
- (2)All other building walls shall comply with one of the following provisions:
 - (i) Such building walls shall be glazed with transparent materials which may include show windows, glazed transoms or glazed portions of doors. Such glazing shall occupy at least 50 percent of the area of each such ground floor level building wall, measured to a height of 10 feet above the level of the adjoining sidewalk, public access area or #base plane#, whichever is higher; or
 - Such building walls shall be (ii) articulated with artwork or landscaping to a height of at least ten feet.
- Building entrances

A public entrance to a #building# shall front upon such setback area.

(e) Landscaping

> A minimum of 20 percent of such setback area shall be planted with, at a minimum, evergreen ground cover or shrubs in planting beds, with a \min of six inches in height and a maximum height of four feet. Such planting beds may not occupy more than 50 percent of the width of the setback area, as measured along the #street line#.

For setback areas of 500 square feet or more, there shall be the following additional amenities: (f)

- (1)an additional public entrance to the #building# that fronts upon such setback area; and
- (2)a minimum of one linear feet of seating for every 20 square feet of setback area shall be provided. At least 40 percent of such seating shall be fixed, of which at least half shall have backs with a minimum height of 14 inches. All fixed seating shall have a minimum depth of 18 inches and a maximum depth of 24 inches, and a minimum seat height of 16 inches and a maximum seat height of 20 inches. At least 50 percent of required seating shall be moveable chairs.

131-48 **Street Trees**

The provisions of Section 33-03 (Street Tree Planting in Commercial Districts) shall not apply in the Coney East

OFF-STREET PARKING AND LOADING REGULATIONS

The provisions of this Section shall apply to all off-#street# parking spaces and loading facilities within the #Special Coney Island District#.

Amount of Required and Permitted Parking

Residential and Community Facility Parking

The underlying regulations shall apply, except that the provisions of Section 36-331 are modified to require off-#street# parking spaces for at least 60 percent of all new #dwelling units#.

Commercial parking

The underlying regulations shall apply, except as modified below:

For Use Group A #uses#: (1)

one off-#street# parking space shall be provided for every 2,000 square feet of #floor area# or #lot area# for open #uses#, except that for a water park, two off-#street# parking spaces per 1,000 square feet of #floor area# shall be provided

(2) For #transient hotels#: one off-#street# parking space shall be provided for every six guest rooms or

131-52

Use and Location of Parking Facilities

The following provisions shall apply to all parking facilities:

- All #accessory# off-street parking spaces may be (b) made available for public use. However, any such space shall be made available to the occupant of a residence to which it is accessory within 30 days after written request therefore is made to the landlord.
- The off-site parking space provisions of Sections (b) 36-42 and 36-43 shall not apply. In lieu thereof, all permitted or required off-#street# parking spaces may be provided on a #zoning lot# other than the same #zoning lot# to which such spaces are #accessory#, provided that:
 - (1) In the Coney East Subdistrict, such spaces are located anywhere within an area bounded on the east by Ocean Parkway, on the south by the Riegelmann Boardwalk, on the west by West 27th Street and on the north by Coney Island Creek and the Belt Parkway, in accordance with all applicable underlying parking regulations.
 - In the Coney West Subdistrict, such (2)parking spaces #accessory# to the following sets of parcels, as shown on Map 1 in the Appendix to this Chapter, shall be located anywhere on such sets of parcels:

Parcels A and B Parcels C and D Parcels E and F.

- (3) In the Coney North and Mermaid Avenue $Subdistricts, \, such \, spaces \, shall \, be \, located \,$ anywhere on the same #block#
- All off-#street# parking facilities shall be located within facilities that, except for entrances and exits, are:
 - entirely below the level of any #street# or (1) publicly accessible open area upon which such facility, or portion thereof, fronts; or
 - (2) located, at every level above-grade, behind #commercial#, #community facility# or #residential floor area# with a minimum depth of 15 feet as measured from the #street wall# of the #building# so that no portion of such parking facility is visible from adjoining #streets# or publicly accessible open areas. All such parking facilities shall be exempt from the definition of #floor area#.

However, in the Coney East Subdistrict, the provisions of this paragraph (c)(2)need not apply on the north side of Surf Avenue, on Parcel 2 beyond 70 feet of the Riegelmann Boardwalk, or on the east side of that portion of West 16th Street beyond 50 feet of Surf Avenue and Wonder Wheel Way, provided that:

- any non-horizontal parking deck structures shall not be visible from the exterior of the #building# in elevation view;
- opaque materials are located on the exterior #building# wall between the bottom of the floor of each parking deck and no less than three feet above such deck;
- a total of at least 50 percent of (iii) such exterior building wall with adjacent parking spaces consists of opaque materials which may include #signs#, graphic or sculptural art, or living plant material.
- Any roof of a facility containing off-street parking (d) spaces not otherwise covered by a #building#, which is larger than 400 square feet, shall be landscaped. Up to five percent of such roof area may be used for mechanical equipment, provided that such mechanical equipment is screened from view by a fence which is at least 75 percent opaque or by at least three feet of dense planting. Up to 25 percent of such roof area may be accessible solely from an adjacent #dwelling unit# and the remaining roof area shall be accessible for the recreational use of the occupants of the building in which it is located. Hard surfaced areas shall not cover more than 60 percent of such roof area.

131-53

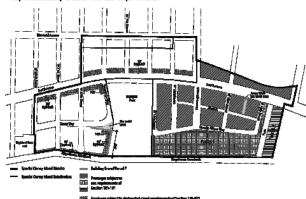
Curb Cuts

No curb cuts shall be permitted on Surf Avenue, Wonder Way

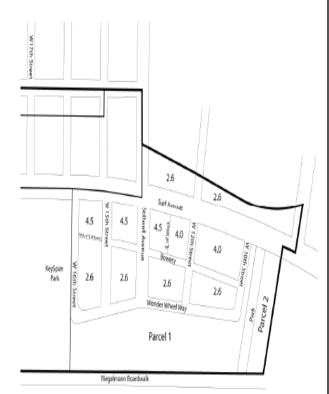
or New Bowery except on a #zoning lot# with no frontage on any other #street#. The curb cut provisions of paragraph (c) of Section 36-58 shall apply to all #developments# and #enlargements#.

Map 1: Special Coney Island District and Subdistricts





Map 3: Coney East Subdistrict Floor Area Ratios

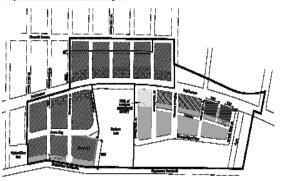


Special Coney Island District Special Coney Island Subdistrict

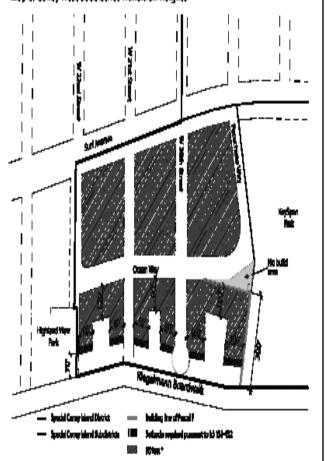
Map 4: Street Wall Location



 Special Coney Island Subdistricts www. Within 5 feet of Streetlin







No. 7 C 090274 PQK

IN THE MATTER OF an application submitted by the Department of Citywide Administrative Services (DCAS) and the Department of Small Business Services (SBS), pursuant to Section 197-c of the New York City Charter, for the acquisition of property located at:

BLOCK	LOTS
7074	4, 6, p/o 23, 89, p/o 105, 250, 254, p/o 256, 300, p/o 310, 340, 348, and p/o 360
8694	1, 5, 11, 12, 14, 16, 18, 25, 30, 33, and 421
8695	61, 64, p/o 72, p/o 120, p/o 433
8696	35, 37, 44, 47, 48, 49, 50, 53, p/o 70, p/o 140, p/o 145, p/o 212

No. 8

C 090275 PQK

 ${\bf IN}\ {\bf THE}\ {\bf MATTER}\ {\bf OF}$ an application submitted by the Department of Housing Preservation and Development, pursuant to Section 197-c of the New York City Charter for the acquisition of property located at West 19th Street and Surf Avenue (Block 7060, Lots 19, 20, and 31).

No. 9

C 090107 MMK

IN THE MATTER OF an application submitted by the Department of City Planning, Department of Parks and Recreation, and the New York City Economic Development Corporation, pursuant to Sections 197-c and 199 of the New York City Charter, and Section 5-430 et seq., of the New York City Administrative Code, for an amendment to the City Map involving:

- the establishment of new streets;
- the establishment of new parks and park additions;
- the modification and adjustment of grades of existing streets;
- the elimination, discontinuance and closing of portions of streets:
- the elimination of portions of parks;
- the delineation of easements and corridors;
- the extinguishment of record streets, all within an area generally bounded by West 8th Street, Surf Avenue, West 23rd Street, and the Public Beach;
- and any acquisition or disposition of real property related thereto.

in accordance with Map Nos. X-2710 and X-2711, dated January 14, 2000, and signed by the Borough President.

No. 10

C 090276 HAK

IN THE MATTER OF an application submitted by the Department of Housing Preservation and Development

- pursuant to Article 16 of the General Municipal Law of New York State for:
 - the designation of property located at

Block	$\underline{\text{Lot}}$	$\underline{\text{Address}}$
7060	1	1918 Mermaid Avenue
7060	3	1920 Mermaid Avenue
7060	4	1922 Mermaid Avenue
7060	5	1924 Mermaid Avenue
7060	7	1928 Mermaid Avenue
7060	8	1930 Mermaid Avenue
7060	9	1932 Mermaid Avenue
7060	14	West 19th Street
7060	16	West 19th Street
7060	17	West 19th Street

7060	18	2924 West 19th Street
7060	19	2926 West 19th Street
7060	20	2930 West 19th Street
7060	21	2934 West 19th Street
7060	22	2936 West 19th Street
7060	24	1901 Surf Avenue
7060	27	1905 Surf Avenue
7060	31	2929A West 20th Street
7060	32	1917 Surf Avenue
7060	35	1923 Surf Avenue
7060	44	2923 West 20th Street
7060	45	2921 West 20th Street
7060	46	2919 West 20th Street
7060	47	2917 West 20th Street
7060	48	West 19th Street
7060	49	West 19th Street
7060	50	2938 West 19th Street
7060	51	2938A West 19th Street
7060	147	1924 West 20th Street
7061	16	West 17th Street
7061	21	2930 West 17th Street
7061	39	West 19th Street
7061	40	West 19th Street
7061	41	West 19th Street
7061	42	West 19th Street
7061	43	2921 West 19th Street

as an Urban Development Action Area; and

- an Urban Development Action Area Project for such area; and
- pursuant to Section 197-c of the New York City 2) Charter for the disposition of such property to a developer selected by HPD;

to facilitate residential and commercial development within Coney Island.

No. 11

CD 13 C 090277 PPK IN THE MATTER OF an application submitted by the Department of Citywide Administrative Services (DCAS) and

the Department of Small Business Services (SBS), pursuant to Section 197-c of the New York City Charter, for the disposition of city-owned property pursuant to zoning, located

BLOCK	LOTS
7074	1, 4,6, p/o 20; p/o 23, 89, p/o 105, 170, p/o190
7074	250, 254; p/o 256, 300, p/o 310, 340, 348, p/o 360
8694	1, 5, 11, 12,14, 16, 18, 25, 30, 33, 421
8695	61, 64; p/o 72, p/o 120, p/o 433
8696	35, 37, 44, 47, 48, 49, 50, 53; p/o 70, p/o 140, p/o 145, 211, p/o 212

B: Block 7071, Lot 142

NOTICE

On Wednesday, May 6, 2009, at 9:30 A.M., at the New York City College of Technology, in the Klitgord Auditorium, 285 Jay Street, Brooklyn, New York a public hearing is being held by the Office of the **Deputy Mayor for Economic Development and** Rebuilding in conjunction with the above ULURP hearing to receive comments related to a Draft **Environmental Impact Statement (DEIS) concerning** applications for amendments to the City Map, the Zoning Map, the Zoning Resolution, acquisition of property and the designation of property as an Urban Development Action Area and project, and for the disposition of property to facilitate the Coney Island

This hearing is being held pursuant to the State **Environmental Quality Review Act (SEQRA) and City Environmental Quality Review** (CEQR), CEQR No. 08DME007K.

YVETTE V. GRUEL, Calendar Officer **City Planning Commission** 22 Reade Street, Room 2E New York, New York 10007 Telephone (212) 720-3370

a23-m6

COMMUNITY BOARDS

■ PUBLIC HEARINGS

PUBLIC NOTICE IS HEREBY GIVEN THAT the following matters have been scheduled for public hearing by Community Boards:

BOROUGH OF QUEENS

COMMUNITY BOARD NO. 8 - Tuesday, May 5, 2009 at 7:30 P.M., Beacon 168 - Parsons J.H.S, 158-40 76th Road -Auditorium, Flushing, NY

BSA# 55-97-BZ

76-36 164th Street

The application is made pursuant to Section 11-411 of the Zoning Resolution of the City of New York, to request an extension of the term of the variance previously granted by the Board of Standard and Appeals; minimum changes to the BSA approved plans with respect to the parking layout. A waiver of the BSA Rules of Practice and Procedure (the RPP) is also requested, as an extension of term application was not filed within 30 days of the expiration date.

a29-m5

PUBLIC NOTICE IS HEREBY GIVEN THAT the following matters have been scheduled for public hearing by Community Boards:

BOROUGH OF STATEN ISLAND

COMMUNITY BOARD NO. 2 - Tuesday, May 5, 2009 at 7:30 P.M., 460 Brielle Avenue, Staten Island, NY

BSA #29-09-BZ - 44 Brunswick Street

Request for a variance to allow the continued operation of a synagogue and Rabbi's residence in the structure located at the subject premises, and the conversion and enlargement of the existing garage to a mikveh.

BSA #303-99-BZ - 2122 Richmond Avenue Application to reopen and amend the BSA resolution to change the use of the building from care sales (Use Group 16) to retail store (Use Group 6).

a29-m5

PUBLIC NOTICE IS HEREBY GIVEN THAT the following matters have been scheduled for public hearing by Community Boards:

BOROUGH OF QUEENS

COMMUNITY BOARD NO. 11 - Monday, May 4, 2009 at 7:30 P.M., M.S. 158, 46-35 Oceania Street, Bayside, NY

A proposal from the Douglaston/Little Neck Historical Society and the Douglaston Hill Committee to change the official City Map returning numbered streets to their original name status on six streets in Douglaston Hill, Queens.

a28-m4

PUBLIC NOTICE IS HEREBY GIVEN THAT the following matters have been scheduled for public hearing by Community Boards:

BOROUGH OF QUEENS

COMMUNITY BOARD NO. 4 - Tuesday, May 5, 2009 at 7:00 P.M., VFW Post 150, 51-11 108th Street, Corona, NY

Request to convert the traffic flow on 74th Street between Woodside Avenue and Queens Boulevard, from a two-way operation to a one-way southbound operation.

a29-m5

PUBLIC NOTICE IS HEREBY GIVEN THAT the following matters have been scheduled for public hearing by Community Boards:

BOROUGH OF STATEN ISLAND

COMMUNITY BOARD NO. 1 - Monday, May 4, 2009 at 8:00 P.M., 1 Edgewater Plaza, Suite #217, Staten Island, NY

N070546ZSR and N070547ZSR

Department of City Planning proposed special permit to permit an enlargement of the existing St. Elizabeth Ann's Nursing Home located at 91 Tompkins Avenue and to permit the allowable community facility floor area ratio.

N090139ZAR and N090140ZCR

Department of City Planning authorizations to develop in the Special Hillsides Preservation District a 12-unit multi-family building, located at 30-38 Montgomery Avenue.

BSA #31-09-BZY - 34-09-BZY

Applications submitted to extend the time of construction and obtain Certificate of Occupancy at 122, 124, and 126 Treadwell Avenue.

N090074ZAR

Department of City Planning authorization requested for the construction of a new mixed-use building containing commercial and community facility uses within the Special Hillsides Preservation District, located at 97 Victory Boulevard.

a29-m4

FRANCHISE AND CONCESSION REVIEW COMMITTEE

MEETING

PUBLIC NOTICE IS HEREBY GIVEN THAT the Franchise and Concession Review Committee will hold a Public Meeting at 2:30 P.M., on Wednesday, May 13, 2009 at 22 Reade Street, 2nd Floor Conference Room, Borough of Manhattan.

NOTE: Individuals requesting Sign Language Interpreters should contact the Mayor's Office of Contracts Services, Public Hearings Unit, 253 Broadway, 9th Floor, New York, NY 10007, (212) 788-7490, no later than SEVEN (7) BUSINESS DAYS PRIOR TO THE PUBLIC MEETING. TDD users should call Verizon relay service.

☞ m4-13

LANDMARKS PRESERVATION COMMISSION

■ PUBLIC HEARINGS

NOTICE IS HEREBY GIVEN that pursuant to the provisions of Title 25, chapter 3 of the Administrative Code of the City of New York (Sections 25-307, 25-308, 25,309, 25-313, 25-318, 25-320) (formerly Chapter 8-A, Sections 207-6.0, 207-7.0, 207-12.0, 207-17.0, and 207-19.0), on Tuesday, **May 05, 2009** at 9:30 A.M. in the morning of that day, a public hearing will be held in the Conference Room at 1 Centre Street, 9th Floor, Borough of Manhattan with respect to the following

properties and then followed by a public meeting. Any person requiring reasonable accommodation in order to participate in the hearing or attend the meeting should call or write the Landmarks Commission no later than five (5) business days before the hearing or meeting.

CERTIFICATE OF APPROPRIATENESS BOROUGH OF BROOKLYN 09-3123 Block 1222, lot

BOROUGH OF BROOKLYN 09-3123 Block 1222, lot 38-1298 Bergen Street - Crown Heights North Historic District A Renaissance Revival style rowhouse designed by F.K. Taylor and built c. 1898. Application is to construct a rear yard addition. Zoned R6.

CERTIFICATE OF APPROPRIATENESS

BOROUGH OF BROOKLYN 09-6886 - Block 2119, lot 10-301 Cumberland Street - Fort Greene Historic District A Moorish Revival style apartment house built circa 1920. Application is to legalize painting the door and window enframements, altering the areaway, and installing a gate, awning, and lighting features all without Landmarks Preservation Commission permits.

BINDING REPORT

BOROUGH OF BROOKLYN 09-1475 - Block 2111, lot 11-321 Ashland Place - Brooklyn Academy of Music Historic District

A Classically inspired institutional building designed by Voorhees, Gmelin & Walker, and built in 1927. Application is to demolish a portion of the existing building, and construct an addition. Zoned C6-1.

CERTIFICATE OF APPROPRIATENESS BOROUGH OF BROOKLYN 09-6644 - Block 35, lot 10-9 Old Fulton Street - Fulton Ferry Historic District

9 Old Fulton Street - Fulton Ferry Historic District
A vacant lot. Application is to construct a four story building
with a one-story penthouse. Zoned M2-1.

CERTIFICATE OF APPROPRIATENESS

BOROUGH OF BROOKLYN 07-7542 - Block 1965, lot 9-51 Cambridge Place - Clinton Hill Historic District An Italianate style rowhouse built c.1856. Application is to construct a rear yard addition. Zoned R-6.

CERTIFICATE OF APPROPRIATENESS

BOROUGH OF BROOKLYN 09-5657 - Block 196, lot 7-192 Dean Street, aka 131 Bond Street - Boerum Hill Historic District

An Italianate style rowhouse built in 1852-1853. Application is to replace the sidewalk.

CERTIFICATE OF APPROPRIATENESS

BOROUGH OF BROOKLYN 09-6920 - Block 1070, lot 15-792 Carroll Street - Park Slope Historic District A neo-Grec and Queen Anne style rowhouse designed by John Magilligan and built in 1889. Application is to excavate the rear yard and alter the rear ell. Zoned R6B.

CERTIFICATE OF APPROPRIATENESS

BOROUGH OF MANHATTAN 09-6022 - Block 511, lot 16-600-602 Broadway, aka 134-136 Crosby Street - SoHo-Cast Iron Historic District

A store building designed by Samuel A. Warner and built in 1883-84. Application is to legalize the installation of stairs and railings without Landmarks Preservation Commission permits and to install railings.

MODIFICATION OF USE AND BULK

BOROUGH OF MANHATTAN 09-7879 - Block 230, lot 36-21-23 Mercer Street - SoHo-Cast Iron Historic District A neo-Grec style store and factory building with neo-Classical style elements, built in 1861. Application is to request that the Landmarks Preservation Commission issue a report to the City Planning Commission relating to an application for a Modification of Use pursuant to Section 74-711 of the Zoning Resolution. Zoned M1-5B.

CERTIFICATE OF APPROPRIATENESS

BOROUGH OF MANHATTAN 08-7774 - Block 473, lot 17-431 Broome Street - SoHo-Cast Iron Historic District A dwelling built circa 1825 and altered in early 20th century. Application is to install storefront infill, construct a rooftop addition and a four-story building in the rear yard.

CERTIFICATE OF APPROPRIATENESS

BOROUGH OF MANHATTAN 08-5152 - Block 612, lot 7504-15 Charles Street - Greenwich Village Historic District An apartment house built in 1961. Application is to legalize the installation of a storefront in non-compliance with Certificate of Appropriateness 06-7239.

CERTIFICATE OF APPROPRIATENESS

BOROUGH OF MANHATTAN 09-6675 - Block 620, lot 71-234 West 4th Street - Greenwich Village Historic District An apartment house originally built in 1891 and altered in 1927. Application is to replace windows and to establish a master plan governing the future installation of throughwindow air conditioning units.

CERTIFICATE OF APPROPRIATENESS

BOROUGH OF MANHATTAN 09-8134 - Block 620, lot 41-351-353 Bleecker Street, aka 213-215 West 10th Street An apartment house built in 1903. Application is to replace windows and establish a master plan governing the future installation of storefront infill.

CERTIFICATE OF APPROPRIATENESS

BOROUGH OF MANHATTAN 09-7107 - Block 642, lot 1-113 Jane Street - American Seamen's Friend Society Sailor's Home-Individual Landmark

A neo-Classical style building designed by William A. Boring and built in 1907-08. Application is to construct rooftop additions. Zoned C6-2.

CERTIFICATE OF APPROPRIATENESS BOROUGH OF MANHATTAN 09-7077 - Block 738, lot 80-

56 9th Avenue - Gansevoort Market Historic District

A Greek Revival style rowhouse with stores, built c. 1841-1842. Application is to install storefront infill.

CERTIFICATE OF APPROPRIATENESS

BOROUGH OF MANHATTAN 09-7018 - Block 1121, lot 8-61 West 68th Street - Upper West Side/Central Park West Historic District

A Renaissance Revival Queen Ann style rowhouse, designed by Francis A. Minuth and built in 1891-92. Application is to legalize the construction of a rooftop addition without Landmarks Preservation Commission permits. Zoned R-8.

CERTIFICATE OF APPROPRIATENESS

BOROUGH OF MANHATTAN 09-8132 - Block 1387, lot 14-19 East 72nd Street - Upper East Side Historic District A Modern/neo-Classical style apartment building designed by Rosario Candela and built in 1936-37. Application is to establish a master plan governing the future installation of display windows, doors, and awnings.

CERTIFICATE OF APPROPRIATENESS BOROUGH OF MANHATTAN 09-7911 - Block 1504, lot 44-

A Queen Anne style rowhouse designed by A.B. Ogden & Son and built in 1890-91. Application is to alter the areaway, install a barrier-free access lift, and construct a rooftop bulkhead.

CERTIFICATE OF APPROPRIATENESS BOROUGH OF MANHATTAN 09-5029 - Block 2179, lot 701-

799 Fort Washington Avenue - The Cloisters-Individual Landmark A museum complex composed of portions of medieval

buildings and modern structures, designed by Charles Collins and built between 1934 and 1938. Application is to modify windows.

a22-m5

TRANSPORTATION

■ PUBLIC HEARINGS

NOTICE IS HEREBY GIVEN, pursuant to law, that the following proposed revocable consents, have been scheduled for a public hearing by the New York City Department of Transportation. The hearing will be held at 40 Worth Street, Room 814 commencing at 2:00 P.M. on Wednesday, May 13, 2009. Interested parties can obtain copies of proposed agreements or request sign-language interpreters (with at least seven days prior notice) at 40 Worth Street, 9th Floor South, New York, NY 10013, or by calling (212) 442-8040.

#1 In the matter of a proposed revocable consent authorizing St. Luke's-Roosevelt Hospital Center to continue to maintain and use a bridge over and across West 114th Street, east of Amsterdam Avenue, in the Borough of Manhattan. The proposed revocable consent is for a term of ten years from July 1, 2009 to June 30, 2019 and provides, among other terms and conditions, for compensation payable to the City according to the following schedule:

For the period July 1, 2009 to June 30, 2010 - \$20,272 For the period July 1, 2010 to June 30, 2011 - \$20,862 For the period July 1, 2011 to June 30, 2012 - \$21,452 For the period July 1, 2012 to June 30, 2013 - \$22,042 For the period July 1, 2013 to June 30, 2014 - \$22,632 For the period July 1, 2014 to June 30, 2015 - \$23,222 For the period July 1, 2015 to June 30, 2016 - \$23,812 For the period July 1, 2016 to June 30, 2017 - \$24,402 For the period July 1, 2017 to June 30, 2018 - \$24,992 For the period July 1, 2018 to June 30, 2019 - \$25,582

the maintenance of a security deposit in the sum of \$25,600, and the filing of an insurance policy in the minimum amount of \$1,250,000/\$5,000,000 for bodily injury and property damage for each occurrence in the aggregate amount of \$1,000,000.

#2 In the matter of a proposed revocable consent authorizing 1285 LLC to continue to maintain and use a tunnel under and across West 51st Street, west of Avenue of the Americas, in the Borough of Manhattan. The proposed revocable consent is for a term of ten years from July 1, 2009 to June 30, 2019 and provides, among other terms and conditions, for compensation payable to the City according to the following schedule:

For the period July 1, 2009 to June 30, 2010 - \$169,095 For the period July 1, 2010 to June 30, 2011 - \$174,168 For the period July 1, 2011 to June 30, 2012 - \$179,241 For the period July 1, 2012 to June 30, 2013 - \$184,314 For the period July 1, 2013 to June 30, 2014 - \$189,387 For the period July 1, 2014 to June 30, 2015 - \$194,460 For the period July 1, 2015 to June 30, 2016 - \$199,533 For the period July 1, 2016 to June 30, 2017 - \$204,606 For the period July 1, 2017 to June 30, 2018 - \$209,679 For the period July 1, 2018 to June 30, 2019 - \$214,752

the maintenance of a security deposit in the sum of \$214,800, and the filing of an insurance policy in the minimum amount of \$1,250,000/\$5,000,000 for bodily injury and property damage for each occurrence in the aggregate amount of \$1,000,000.

#3 In the matter of a proposed revocable consent authorizing Cornell University modification of the consent so as to construct, maintain and use an additional conduit under, across and along East 70th Street, west of York Avenue, in the Borough of Manhattan. The proposed modified revocable consent is for a term of five years from the date of Approval by the Mayor and provides, among other terms and conditions, for compensation payable to the City according to the following schedule:

For the period July 1, 2009 to June 30, 2010 - \$18,309

For the period July 1, 2010 to June 30, 2011 - \$18,736 For the period July 1, 2011 to June 30, 2012 - \$19,163 For the period July 1, 2012 to June 30, 2013 - \$19,590 For the period July 1, 2013 to June 30, 2014 - \$20,017

the maintenance of a security deposit in the sum of \$35,000, and the filing of an insurance policy in the minimum amount of \$250,000/\$1,000,000 for bodily injury and property damage for each occurrence in the aggregate amount of \$100,000.

#4 In the matter of a proposed revocable consent authorizing Arthur Spears to continue to maintain and use a stoop and a fenced-in area on the east sidewalk of St. Nicholas Avenue, north of 145th Street, in the Borough of Manhattan. The proposed revocable consent is for a term of ten years from July 1, 2009 to June 30, 2019 and provides, among other terms and conditions, for compensation payable to the City according to the following schedule:

For the period July 1, 2009 to June 30, 2019 - \$25/annum

the maintenance of a security deposit in the sum of \$5,000, and the filing of an insurance policy in the minimum amount of \$250,000/\$1,000,000 for bodily injury and property damage for each occurrence in the aggregate amount of \$100,000.

#5 In the matter of a proposed revocable consent authorizing Edmund L. Resor to continue to maintain and use a stoop, steps and planted areas on the south sidewalk of East 90th Street, west of Central Park West, in the Borough of Manhattan. The proposed revocable consent is for a term of ten years from July 1, 2009 to June 30, 2019 and provides, among other terms and conditions, for compensation payable to the City according to the following schedule:

For the period July 1, 2009 to June 30, 2019 - 25/4 nnum

the maintenance of a security deposit in the sum of \$5,000, and the filing of an insurance policy in the minimum amount of \$250,000/\$1,000,000 for bodily injury and property damage for each occurrence in the aggregate amount of \$100,000.

#6 In the matter of a proposed revocable consent authorizing Promesa Inc. to continue to maintain and use two communication conduits under and across East 175th Street, between Anthony Avenue and Clay Avenue, in the Borough of the Bronx. The proposed revocable consent is for a term of ten years from July 1, 2009 to June 30, 2019 and provides, among other terms and conditions, for compensation payable to the City according to the following schedule:

For the period July 1, 2009 to June 30, 2009 - \$25/annum

the maintenance of a security deposit in the sum of \$2,500, and the filing of an insurance policy in the minimum amount of \$250,000/\$1,000,000 for bodily injury and property damage for each occurrence in the aggregate amount of \$100,000.

NOTICE

COMMUTER VAN SERVICE AUTHORITY APPLICATION

NOTICE IS HEREBY GIVEN that the Department of Transportation has received an application for a commuter van service authority. The applicant proposes to operate a van service in the Borough of Brooklyn from a residential area of Brooklyn bounded on the north by Empire Blvd. between Ocean Avenue on the west, and Remsen avenue and Ralph Avenue on the east. Bounded on the east by Ralph Avenue between Remsen Avenue and Mill Avenue, then one block south on Mill Avenue between Ralph Avenue and Avenue U. Bounded on the south by Avenue U between Mill Avenue and Ocean Avenue, bounded on the west by Ocean Avenue between Avenue U and Empire Blvd. From said territory to mass transit facilities and shopping center of downtown Brooklyn. The applicant is Legacy Van Lines. They can be reached at 1143 East 42nd Street, Brooklyn, NY 11210. The applicant is proposing to use 3 van(s) daily to provide this service 24 hours a day.

There will be a public hearing held on Wednesday, June 17, 2009 at the Brooklyn Borough President's Office, 209 Joralemon Street, Community Room, Brooklyn, NY 11201 from 2:00 P.M. to 4:00 P.M. so you may have an opportunity to voice your position on this application. In addition, written comments in support or in opposition to this application may be sent to Ms. Dorothy Szorc at the New York City Department of Transportation, Bureau of Traffic Operations, 40 Worth Street - Room 1035, New York, NY 10013 no later than June 17, 2009. Any written comments received after this date may not be considered. Those opposing the application must clearly specify why the proposed service will not meet present and/or future public convenience and necessity.

m1-7

COMMUTER VAN SERVICE AUTHORITY SIX-YEAR

NOTICE IS HEREBY GIVEN that the Department of Fransportation is conducting a hearing on the Six-Year Renewal of a Van Authority in the Borough of Queens. The van company requesting renewal is:: Yours N'Mine Transportation Service Inc., 146-28 Guy R Brewer Blvd., Jamaica, NY 11434.

There will be a public hearing held on Tuesday, June 2, 2009 at Queens Borough Hall, Room 213, Part 1, 120-55 Queens Blvd., Kew Gardens, New York 11424 so that you may have an opportunity to voice your position on this application. In addition, written comments in support or in opposition may be sent to Ms. Dorothy Szorc at the New York City Department of Transportation, Bureau of Traffic Operations, 40 Worth Street, Room 1035, New York, NY 10013 no later than June 2, 2009. Any written comments received after this date may not be considered. Those opposing the renewal must clearly specify why the existing services will not meet present and/or future public convenience and necessity.

PROPERTY DISPOSITION

CITYWIDE ADMINISTRATIVE **SERVICES**

DIVISION OF MUNICIPAL SUPPLY SERVICES

SALE BY SEALED BID

SALE OF: 3 YEAR CONTRACT FOR SCRAP METAL REMOVAL VIA CONTAINER

S P · 09016

DUE: May 12, 2009

Use the following address unless otherwise specified in notice, to secure, examine or submit bid/proposal documents, vendor pre-qualification and other forms; specifications/ blueprints; other information; and for opening and reading of

bids at date and time specified above.

DCAS, Division of Municipal Supply Services, 18th Floor, Bid
Room, Municipal Building, New York, NY 10007. For sales
proposal contact Gladys Genoves-McCauley (718) 417-2156 for information.

a29-m12

POLICE

OWNERS ARE WANTED BY THE PROPERTY CLERK DIVISION OF THE NEW YORK CITY POLICE DEPARTMENT.

The following listed property is in the custody, of the Property Clerk Division without claimants.

Recovered, lost, abandoned property, property obtained from prisoners, emotionally disturbed, intoxicated and deceased persons; and property obtained from persons incapable of caring for themselves

Motor vehicles, boats, bicycles, business machines, cameras, calculating machines, electrical and optical property, furniture, furs, handbags, hardware, jewelry, photographic equipment, radios, robes, sound systems, surgical and musical instruments, tools, wearing apparel, communications equipment, computers, and other miscellaneous articles.

INQUIRIES

Inquiries relating to such property should be made in the Borough concerned, at the following office of the Property Clerk.

FOR MOTOR VEHICLES

(All Boroughs):

- College Auto Pound, 129-01 31 Avenue,
- College Point, NY 11354, (718) 445-0100 Gowanus Auto Pound, 29th Street and 2nd
- Avenue, Brooklyn, NY 11212, (718) 832-3852 Erie Basin Auto Pound, 700 Columbia Street, Brooklyn, NY 11231, (718) 246-2029

FOR ALL OTHER PROPERTY

- Manhattan 1 Police Plaza, New York, NY 10038, (212) 374-4925.
- Brooklyn 84th Precinct, 301 Gold Street, Brooklyn, NY 11201, (718) 875-6675.
- Bronx Property Clerk 215 East 161 Street, Bronx, NY 10451, (718) 590-2806. Queens Property Clerk 47-07 Pearson Place,
- Long Island City, NY 11101, (718) 433-2678.
- - Staten Island Property Clerk 1 Edgewater Plaza, Staten Island, NY 10301, (718) 876-8484.

j1-d31

AUCTION

PUBLIC AUCTION SALE NUMBER 1157

NOTICE IS HEREBY GIVEN of a ONE (1) day public auction of unclaimed salvage vehicles, motorcycles, automobiles, trucks, and vans. Inspection day is May 4, 2009 from 10:00 A.M. - 2:00 P.M.

Salvage vehicles, motorcycles, automobiles, trucks & vans will be auctioned on May 5, 2009 at approximately 9:30 A.M.

Auction will be held at the Erie Basin Auto Pound, 700 Columbia Street (in Redhook area of B'klyn, 2 blocks from Halleck St.)

For information concerning the inspection and sale of these items, call the Property Clerk Division's Auction Unit information line $(646)\ 610\text{-}4614$.

a22-m5

PROCUREMENT

"The City of New York is committed to achieving excellence in the design and construction of its capital program, and building on the tradition of innovation in architecture and engineering that has contributed to the City's prestige as a global destination. The contracting opportunities for construction/construction services and construction-related services that appear in the individual agency listings below reflect that in the individual agency listings below reflect that committment to excellence."

ADMINISTRATION FOR CHILDREN'S **SERVICES**

■ INTENT TO AWARD

 $Human/Client\ Service$

CHILD CARE SERVICES – Negotiated Acquisition – PIN# 06810NE70500 – DUE 05-14-09 AT 5:00 P.M. – The New York City Administration for Children's Services (ACS) Office of Procurement intends to enter into a negotiated acquisition with the organization cited below for the provision of child care services. In accordance with Section 3-04 of the Procurement Policy Board Rules, ACS intends to use the negotiated acquisition process to extend the subject contract's term to ensure continuity of mandated services. The term of the contract is projected to be for two years, from July 1, 2009 to June 30, 2011. Suppliers may express interest in future procurements by contacting Sherene Hassen at ACS, Child Care Contracts Unit, 150 William Street, 9th Floor, NY, NY 10038, or by calling (212) 341-3470 between the hours of 10:00 A.M. and 4:00 P.M. on business days.

Henry Street Settlement, Inc. 265 Henry Street New York, NY 10002 PIN# 06810NE70500

Use the following address unless otherwise specified in notice, to secure, examine or submit bid/proposal documents, vendor pre-qualification and other forms; specifications/ blueprints; other information; and for opening and reading of bids at date and time specified above. Administration for Children's Services, 150 William Street New York, NY 10038. Sherene Hassen (212) 341-3443

sherene.hassen@dfa.state.ny.us

AGING

AWARDS

Goods & Services

SERVICES FOR SENIOR CITIZENS - Negotiated Acquisition – Available only from a single source -PIN# 12509NABP5P2 – AMT: \$46,317.00 – TO: Staten Island Inter Agency Council for Aging Inc., C/O Seaview Hosp. Admin. Bldg., 460 Brielle Ave., S.I., N.Y. 10314.

• SERVICES FOR SENIOR CITIZENS – BP/City Council Discretionary – PIN# 12509DISC1ZD – AMT: \$13,952.00 – TO: Mid Bronx Senior Citizens Council Inc., 900 Grand Concourse, Bronx, NY 10451.

CITY UNIVERSITY

SOLICITATIONS

Goods

ACCESSORIES FOR 3M SCP712 PROJECTOR, DIGITAL BOARDS, PENS LAMP KIT ETC. – Competitive Sealed Bids – PIN# 2009009650024 – DUE 05-26-09 AT 2:30 P.M.

Use the following address unless otherwise specified in notice, to secure, examine or submit bid/proposal documents, vendor pre-qualification and other forms; specifications/ blueprints; other information; and for opening and reading of bids at date and time specified above.

Kingsborough Community College, 2001 Oriental Boulevard, Room A207K, Brooklyn, NY 11235. Robin Sutherland (718) 368-4649, rsutherland@kbcc.cuny.edu

 $Construction \, / \, Construction \, \, Services$

CONSTRUCTION MANAGEMENT / BUILD SERVICES - Request for Proposals - PIN# NY-CUCF-01-08 - DUE 05-26-09 AT 12:00 P.M. - CM/Build contractor to provide all services necessary and required to both manage and build the New Academic Building at the New York City College of Technology. The selected CM/Build contractor will be required to provide services throughout the duration of the project (i.e., pre-construction, construction and post-construction services). The services to be provided by the CM/Build contractor shall include the procurement of subcontracts, as well as the management and supervision of all required construction work from commencement through substantial completion, final acceptance, and project closeout. The prime objective of this project is to support the long-term planning goals of the College's science and health-related programs by creating a new LEED Silver state-of-the-art facility, with technically advanced instructional spaces, a 1,000-seat auditorium, and a gymnasium. The overall size of the building is approximately 350,000 GSF.

A copy of the RFP may be downloaded at www.cuny.edu/constructionsolicitations on 5/4/2009 at 12:00 P.M. MBE sub-contracting goal: 7.25 percent. WBE subcontracting goal: 4.75 percent.

Use the following address unless otherwise specified in notice, to secure, examine or submit bid/proposal documents, vendor pre-qualification and other forms; specifications/ blueprints; other information; and for opening and reading of bids at date and time specified above. City University, 555 West 57th Street, 11th Floor, New York NY 10019. Michael Feeney (212) 541-0440.

CITYWIDE ADMINISTRATIVE SERVICES

SOLICITATIONS

Goods

PURCHASE OF OFFICIALLY LICENSED NYC GOODS, "I LOVE NY" GOODS, GENERIC ITEMS AND PROPRIETARY SOUVENIRS – Sole Source – Available only from a single source - PIN# 856090000896 – DUE 05-18-09 AT 5:00 P.M. – The Department of Citywide Administrative Services intends to enter into sole source negotiations to Purchase Officially Licensed NYC Goods, "I Love NY" Goods, Generic items and proprietary souvenirs with Torkia International, Inc., 555 Winsor Drive, Secaucus, NJ 07094, for 1,095 consecutive calendar days. Any firm which believes that it can also provide this requirement is invited to so indicate by letter to: DCAS, Office of Contracts,

1 Centre Street, 18th Floor North, New York, NY 10007. Grace Seebol, Deputy Agency Contracting Office, (212) 669-3538, gseebol@dcas.nyc.gov

DIVISION OF FACILITIES MANAGEMENT AND CONSTRUCTION

SOLICITATIONS

 $Construction \, / \, Construction \, \, Services$

REPAIR OF ALUMINUM FRAME WINDOWS -Competitive Sealed Bids – PIN# 856080001100 – DUE 05-29-09 AT 10:00 A.M. – At various DCAS Facilities, Citywide. Contract Amount is \$2,000,000. Contract Duration

is: Three Years. Bid Security: See Attachment "1" of the bid

A bid bond for \$200,000 OR certified check for \$30,000 is

required.

Comptroller's Prevailing Wage Rates must be paid to employees performing the work, as required by Local Law 220 affecting wages and benefits. Bid Packages will be available for purchase beginning: 5-4-09. Bidders are urged to purchase and review the bid documents prior to the pre-bid conference: There will be an optional pre-bid conference on 5-19-09 starting at 10:30 A.M. at One Centre Street, NYC, 14th floor conference room "A". Although the conference is optional, we encourage bidding contractors to have a qualified representative attend the conference. There will be a discussion on the technical, general, submission and award requirements. Bid Opening will be at: One Centre St., NYC, Room 1860 on 5-29-09 at 11:00 A.M. on 5-29-09. Performance and Payment Bonds are only required on work orders of \$500,000 and over.

Bid packages must be obtained in person between the hours of 9:00 A.M. to 4:00 P.M. at the DCAS Office of Contracts, One Centre Street, 18th Floor, Room 1860, NY 10007. Bid package deposit is \$35.00 per set. Company checks or money orders are accepted (NO CASH) and are made payable to: DCAS. For bid results and availability of bid packages, call the plan deal at (212) 650 2400 Vendor Source IDE 50621 the plan desk at (212) 669-3499. Vendor Source ID#: 59621.

Use the following address unless otherwise specified in notice, to secure, examine or submit bid/proposal documents, vendor pre-qualification and other forms; specifications/ blueprints; other information; and for opening and reading of bids at date and time specified above.

Department of Citywide Administrative Services 1 Centre Street, Room 1860, New York, NY 10007. Louis Pastore (212) 669-3499.

DIVISION OF MUNICIPAL SUPPLY SERVICES

SOLICITATIONS

Goods

PORTLAND CEMENT – Competitive Sealed Bids – PIN# 8570900414 – DUE 05-19-09 AT 10:30 A.M.

Use the following address unless otherwise specified in notice, to secure, examine or submit bid/proposal documents, vendor pre-qualification and other forms; specifications/ blueprints; other information; and for opening and reading of bids at date and time specified above. Department of Citywide Administrative Services Office of Vendor Relations, 1 Centre Street, Room 1800 New York, NY 10007. Jeanette Megna (212) 669-8610.

☞ m4

■ AWARDS

Goods

GENERATOR 1000KW, TRAILER MOUNTED -Competitive Sealed Bids – PIN# 857900279 –
AMT: \$268,000.00 – TO: Cummins Power Systems, LLC, 890
Zerega Avenue, Bronx, NY 10473.

• REFUSE SACKS: PAPER KRAFT (DEPT. OF

HEALTH) – Competitive Sealed Bids – PIN# 857900338 – AMT: \$546,000.00 – TO: S & O Corporation, P.O. Box 167, Galloway, TN 38036.

BIOROBOT - OCME – Intergovernmental Purchase – PIN# 8570901101 – AMT: \$188,689.40 – TO: Government Scientific Source Inc., 12351 Sunrise Valley Dr., Reston, VA 20191. GSA Contract #GS-07F-5934R.

Suppliers wishing to be considered for a contract with the General Services Administration of the Federal Government are advised to contact the Small Business Utilization Center, Jacob K. Javits Federal Building, 26 Federal Plaza Room 18-130, NY, NY 10278 or by phone: 212-264-1234.

☞ m4

■ VENDOR LISTS

Goods

ACCEPTABLE BRAND LIST – In accordance with PPB Rules, Section 2-05(c)(3), the following is a list of all food items for which an Acceptable Brands List has been established.

- 1. Mix. Biscuit AB-14-1:92
- Mix, Bran Muffin AB-14-2:91 Mix, Corn Muffin - AB-14-5:91
- 4. Mix, Pie Crust - AB-14-9:91
- Mixes, Cake AB-14-11:92A 6. Mix, Egg Nog - AB-14-19:93
- Canned Beef Stew AB-14-25:97
- 8. Canned Ham Shanks - AB-14-28:91 Canned Corned Beef Hash - AB-14-26:94 9.
- 10. Canned Boned Chicken AB-14-27:91
- 11. Canned Corned Beef AB-14-30:91
- 12. Canned Ham, Cured AB-14-29:91
- 13. Complete Horse Feed Pellets AB-15-1:92
- 14. Canned Soups AB-14-10:92D
- 15. Infant Formula, Ready to Feed AB-16-1:93 16. Spices - AB-14-12:95
- 17. Soy Sauce AB-14-03:94
- 18. Worcestershire Sauce AB-14-04:94

Application for inclusion on the above enumerated Acceptable Brand Lists for foods shall be made in writing and addressed to: Purchase Director, Food Unit, Department of Citywide Administrative Services, Division of Municipal Supply Services, 1 Centre Street, 18th Floor, New York, NY 10007. (212) 669-4207.

j4-jy17

EQUIPMENT FOR DEPARTMENT OF SANITATION -In accordance with PPB Rules, Section 2.05(c)(3), an acceptable brands list will be established for the following equipment for the Department of Sanitation:

A. Collection Truck Bodies B. Collection Truck Cab Chassis

C. Major Component Parts (Engine, Transmission, etc.)

Applications for consideration of equipment products for inclusion on the acceptable brands list are available from: Vendor Relations, Department of Citywide Administrative Services, Division of Municipal Supply Services, 1 Centre Street, 18th Floor, New York, NY 10007. (212) 669-8610.

j4-jy17

OPEN SPACE FURNITURE SYSTEMS - CITYWIDE - In accordance with PPB Rules, Section 2.05(c)(3), an Acceptable Brands List, #AB-17W-1:99, has been established for open space furniture systems.

Application for consideration of product for inclusion on this acceptable brands list shall be made in writing and addressed to: Vendor Relations, Department of Citywide Administrative Services, Division of Municipal Supply Services, 1 Centre Street, 18th Floor, New York, NY 10007, (212) 669-8610.

j4-jy17

DESIGN & CONSTRUCTION

CONTRACT SECTION

■ AWARDS

Construction Related Services

SEQ-SURV7, SURVEYING SERVICES – Renewal PIN# 8502006PW0011P – AMT: \$500,000.00 – TO: Geod Corporation, 24 Kanouse Road, Newfoundland, NJ 07435. SEQ-SURV7, Renewal of Requirements Contract for Surveying Services for various projects, Queens.

OFFICE OF EMERGENCY MANAGEMENT

■ INTENT TO AWARD

Services (Other Than Human Services)

METRO NY TRANSPORTATION FACILITIES STUDY AND EVACUATION DECISION TOOLS – Government to Government – PIN# 01709PPTI001 – DUE 05-14-09 AT 5:00 P.M. – CORRECTION: The New York City Office of Emergency Management (NYCOEM) intends to enter into a government-to-government purchase with the United States Army Corps of Engineers (USACE) to provide evacuation planning services, including the development of evacuation plan documents and decision-making tools.

Qualified vendors may express their interest in providing such services in the future by contacting Erika Yan at procurement@oem.nyc.gov

Use the following address unless otherwise specified in notice, to secure, examine or submit bid/proposal documents, vendor pre-qualification and other forms; specifications/ blueprints; other information; and for opening and reading of bids at date and time specified above.

Office of Emergency Management, 165 Cadman Plaza East, Brooklyn, NY 11201. Erika Yan (718) 422-4845.

a30-m6

HEALTH AND HOSPITALS CORPORATION

The New York City Health and Hospitals Corporation is regularly soliciting bids for supplies and equipment at its Central Purchasing Offices, 346 Broadway, New York City, Room 516, for its Hospitals and Diagnostic and Treatment Centers. All interested parties are welcome to review the bids that are posted in Room 516 weekdays between 9:00 a.m. and 4:30 p.m. For information regarding bids and the bidding process, please call (212) 442-3863.

j1-d31

■ SOLICITATIONS

CUSTOM TAB DIVIDERS - Competitive Sealed Bids -PIN# 21-09-072 - DUE 05-18-09 AT 3:00 P.M.

Use the following address unless otherwise specified in notice, to secure, examine or submit bid/proposal documents, vendor pre-qualification and other forms; specifications/ blueprints; other information; and for opening and reading of

bids at date and time specified above.

Jacobi Medical Center, Purchasing, 1400 Pelham Parkway
So., Room 7S19, Bronx, N.Y. Maria Roberto (718) 918-3992, maria.roberto@nbhn.net

 $Construction \ Related \ Services$

TRANSONIC FLOW PROBE – Competitive Sealed Bids – PIN# 11109124 – DUE 05-18-09 AT 3:00 P.M. – Same as or equal to Transonic.

Use the following address unless otherwise specified in notice, to secure, examine or submit bid/proposal documents, vendor pre-qualification and other forms; specifications/ blueprints; other information; and for opening and reading of bids at date and time specified above.

Bellevue Hospital Center, 462 First Avenue, Room 12E32, New York, NY 10016. Matthew Gaumer (212) 562-2887, matthew. 'gaumer@bellevue.nychhc.org

CONCRETE SIDEWALK CURB REPAIR AND RESTORATION – Competitive Sealed Bids – KCB# 02/09 – DUE 06-01-09 AT 3:00 P.M. – A fee of \$50.00 shall required to secure a complete set of bid documents. Payments to be made in the form of a money order or cashier's check (nonrefundable). To be made payable to KCHC Comptroller's Office. Prospective vendors are required to pick up bid package prior to mandatory walk thru' scheduled for 5/19/09 and 5/20/09 at 10:00 A.M. Meeting place: Facilities Management Conference Room E-Building, 2nd Floor,

Room 2236. Vendors are advised to follow information contained in the City Record ONLY. All forms and certification MUST be completed where applicable, failure to comply may determine bid to be non-responsive. Vendex to be sent via the web: www.nyc.gov/vendex. (As per Instructions to Bidders in bid package).

Use the following address unless otherwise specified in notice, to secure, examine or submit bid/proposal documents, vendor pre-qualification and other forms; specifications/ vendor pre-qualification and other forms; specifications/blueprints; other information; and for opening and reading of bids at date and time specified above.

Kings County Hospital Center, 451 Clarkson Avenue,
Brooklyn, NY 11203. Rup Bhowmick (718) 245-2122,
rup.bhowmick@nychhc.org
Support Office Building, 591 Kingston Avenue, Room 251
Brooklyn, NY 11203.

MATERIALS MANAGEMENT

SOLICITATIONS

Goods & Services

PAPER, PHOTOCOPY – Competitive Sealed Bids – PIN# 029-0060 – DUE 06-04-09 AT 10:00 A.M.

Use the following address unless otherwise specified in notice, to secure, examine or submit bid/proposal documents, vendor pre-qualification and other forms; specifications/ blueprints; other information; and for opening and reading of bids at date and time specified above.

Health and Hospitals Corporation, 346 Broadway, Room 516 New York, NY 10013. Kevin Wessely (212) 442-8345 kevin.wessely@nychhc.org

HEALTH AND MENTAL HYGIENE

AGENCY CHIEF CONTRACTING OFFICER ■ AWARDS

Services (Other Than Human Services)

ENV/BIO THREAT LAB INFO SYS (LIMS) – Request for Proposals – PIN# 09MI1040601R0X00 – AMT: \$762,390.00 – TO: Starlims Corporation, 4000 Hollywood Boulevard, Room 515, Hollywood, FL 33021.

Room 515, Hollywood, FL 33021.

OBESITY PREVENTION PROGRAM — BP/City
Council Discretionary — PIN# 09CR084701R0X00 —
AMT: \$525,340.00 — TO: Community Health Care Association
of NYS, 535 8th Avenue, 8th Floor, New York, NY 10018.

AUTISM AWARENESS — BP/City Council Discretionary
— PIN# 09MR057401R0X00 — AMT: \$100,000.00 —
TO: Meshely Mentoficer Community County 2450 DeKelly

TO: Mosholu Montefiore Community Center, 3450 DeKalb Avenue, Bronx, NY 10467.

HOMELESS SERVICES

OFFICE OF CONTRACTS AND PROCUREMENT

SOLICITATIONS

Human/Client Service

TRANSITIONAL RESIDENCES FOR HOMELESS/ DROP-IN CENTERS - Competitive Sealed Proposals -Judgment required in evaluating proposals -PIN# 071-00S-003-262Z – DUE 06-25-10 AT 10:00 A.M. – The Department of Homeless Services is soliciting proposals from organizations interested in developing and operating transitional residences for homeless adults and families including the Neighborhood Based Cluster Residence and drop-in centers for adults. This is an open-ended solicitation; there is no due date for submission.

Use the following address unless otherwise specified in notice, to secure, examine or submit bid/proposal documents, vendor pre-qualification and other forms; specifications/ blueprints; other information; and for opening and reading of bids at date and time specified above. Department of Homeless Services, 33 Beaver Street 13th Floor, New York, NY 10004. Marta Zmoira (212) 361-0888, mzmoira@dhs.nyc.gov

j12-24

HOUSING AUTHORITY

■ SOLICITATIONS

 $Construction \, / \, Construction \, \, Services$

VATER TANK ENCLOSURE AND EXTERIOR BRICKWORK REPAIRS AT 830 AMSTERDAM

AVENUE – Competitive Sealed Bids/Pre-Qualified List –
PIN# BW7007651 – DUE 05-11-09 AT 10:30 A.M.

• ROOFING REPLACEMENT AND ASBESTOS

ABATEMENT AT ADAMS HOUSES – Competitive Sea

Bid documents are available Monday through Friday, 9:00 A.M. to 4:00 P.M., for a \$25.00 fee in the form of a money order or certified check made payable to NYCHA

Bids – PIN# RF9004143 – DUE 05-12-09 AT 10:30 A.M.

Use the following address unless otherwise specified in notice, to secure, examine or submit bid/proposal documents, vendor pre-qualification and other forms; specifications/ blueprints; other information; and for opening and reading of bids at date and time specified above.

Housing Authority, 90 Church Street, 11th Floor, New York NY 10007. Gloria Guillo, MPA, CPPO, (212) 306-3121 gloria.guillo@nycha.nyc.gov

ELEVATOR REHABILITATION AND MAINTENANCE AND SERVICE FOR TWENTY (20) ELEVATORS AT MILLBROOK HOUSES AND MILLBROOK EXTENSION – Competitive Sealed Bids – PIN# EV9006111 – DUE 05-11-09 AT 10:00 A.M. – Bid documents are

available Monday through Friday, 9:00 A.M. to 4:00 P.M., for a \$25.00 fee in the form of a money order or certified check made payable to NYCHA.

Use the following address unless otherwise specified in notice, to secure, examine or submit bid/proposal documents,

blueprints; other information; and for opening and reading of bids at date and time specified above.

Housing Authority, 90 Church Street, 11th Floor, New York NY 10007. Gloria Guillo, MPA, CPPO, (212) 306-3121 gloria.guillo@nycha.nyc.gov

vendor pre-qualification and other forms; specifications/

a28-m4

REPLACEMENT OF CONTROLLERS, DOOR OPERATORS AND LANDING CONTROL SYSTEM **DEVICES FOR SIX (6) ELEVATORS AT** PENNSYLVANIA-WORTMAN AVENUE HOUSES -Competitive Sealed Bids – PIN# EV9005011 – DUE 05-26-09 AT 10:00 A.M.

• ROOF REPLACEMENT, MASONRY REPAIR, NEW CORNICE AND ASBESTOS ABATEMENT AT 89-97 (BLDG. #1) AND 99-103 (BLDG. #2) AVENUE "C" LOWER EAST SIDE REHAB. (GROUP 5) - Competitive Sealed Bids – PIN# RF9003727 – DUE 05-18-09 AT 10:30

Bid documents are available Monday through Friday, 9:00 A.M. to 4:00 P.M., for a \$25.00 fee in the form of a money order or certified check made payable to NYCHA.

Use the following address unless otherwise specified in notice, to secure, examine or submit bid/proposal documents, vendor pre-qualification and other forms; specifications/ blueprints; other information; and for opening and reading of bids at date and time specified above.

Housing Authority, 90 Church Street, 11th Floor, New York NY 10007. Gloria Guillo (212) 306-3121, gloria.guillo@nycha.nyc.gov

REPAIRING WATER TANK ENCLOSURE AT MOTT HAVEN HOUSES - Competitive Sealed Bids -PIN# BW8016020 - DUE 05-14-09 AT 10:00 A.M. - Bid documents are available Monday through Friday, 9:00 A.M. to 4:00 P.M., for a \$25.00 fee in the form of a money order or certified check made payable to NYCHA.

Use the following address unless otherwise specified in notice, to secure, examine or submit bid/proposal documents, vendor pre-qualification and other forms; specifications/ blueprints; other information; and for opening and reading of bids at date and time specified above.

Housing Authority, 90 Church Street, 11th Floor, New York NY 10007. Gloria Guillo, MPA, CPPO, (212) 306-3121 gloria.guillo@nycha.nyc.gov

LOCAL LAW 11 BRICK REPAIR AT VARIOUS LOCATIONS (BRONX AND QUEENS) – Competitive Sealed Bids - PIN# BW9004119 - DUE 05-14-09 AT 10:30 A.M. – Bid documents are available Monday through Friday, 9:00 A.M. to 4:00 P.M., for a \$25.00 fee in the form of a money order or certified check made payable to NYCHA.

Use the following address unless otherwise specified in notice, to secure, examine or submit bid/proposal documents, vendor pre-qualification and other forms; specifications/ blueprints; other information; and for opening and reading of

bids at date and time specified above.

Housing Authority, 90 Church Street, 11th Floor, New York NY 10007. Gloria Guillo, MPA, CPPO, (212) 306-3121 gloria.guillo@nycha.nyc.gov

REQUIREMENT CONTRACT FOR REPLACEMENT AND REPAIR OF INTERIOR COMPACTORS AT VARIOUS DEVELOPMENT IN BRONX AND QUEENS Competitive Sealed Bids - PIN# RC9006094 - DUE 05-13-09 AT 10:00 A.M. – Bid documents are available Monday through Friday, 9:00 A.M. to 4:00 P.M., for a \$25.00 fee in the

form of a money order or certified check made payable to

Use the following address unless otherwise specified in notice, to secure, examine or submit bid/proposal documents, vendor pre-qualification and other forms; specifications/ blueprints; other information; and for opening and reading of bids at date and time specified above.

Housing Authority, 90 Church Street, 11th Floor, New York NY 10007. Gloria Guillo (212) 306-3121, gloria.guillo@nycha.nyc.gov

a29-m5

Construction Related Services

ENERGY PERFORMANCE CONTRACTING PROGRAM Request for Qualifications – PIN# 052609 – DUE 05-26-09 AT 3:00 P.M. – New York City Housing Authority ("NYCHA") will be retrofitting its building systems over several phases to reduce utility consumption and to use the resulting financial savings from early phases to repay the costs of the energy conservation measures in later phases. Selected building cotrofit projects will be implemented through Energy Service. retrofit projects will be implemented through Energy Service Companies ("ESCOS"). The purpose of this Request for Qualifications ("RFQ") is to enable NYCHA to establish a qualified pool of ESCOs for future energy-efficiency building-retrofit projects. The RFQ will result in a pre-qualified list of ESCOs ("Qualified ESCO(s)") certified by NYCHA, which will be eligible to bid on expedited competitive solicitations for Energy Projects over a multi-year period.

Use the following address unless otherwise specified in notice, to secure, examine or submit bid/proposal documents, vendor pre-qualification and other forms; specifications/ blueprints; other information; and for opening and reading of bids at date and time specified above. Housing Authority, 90 Church Street, 6th Floor, New York NY 10007. Edwin Mendez (212) 306-4696, edwin.mendez1@nycha.nyc.gov

PURCHASING DIVISION

■ SOLICITATIONS

Goods

CAST IRON PIPE, COUPLING AND BEND – Competitive Sealed Bids – RFQ #6649 HS – DUE 05-28-09

Use the following address unless otherwise specified in notice, to secure, examine or submit bid/proposal documents, vendor pre-qualification and other forms; specifications/blueprints; other information; and for opening and reading of bids at date and time specified above.

Housing Authority, 23-02 49th Avenue, 5th Floor SCOD

Long Island City, NY 11101. Bid documents available via internet ONLY:

http://www.nyc.gov/html/nycha/html/business/goods_materials.shtml Harvey Shenkman (718) 707-5466.

HOUSING PRESERVATION & DEVELOPMENT

DIVISION OF MAINTENANCE

AWARDS

 $Construction \, / \, Construction \, \, Services$

PARTIAL DEMOLITION OF ONE (1) BUILDING -Emergency Purchase – Available only from a single source - PIN# 80609D900417 – AMT: \$74,444.00 – TO: A. Russo Wrecking Inc., 67 East Avenue, Lawrence, NY 11559.

DIVISION OF PROPERTY MANAGEMENT

AWARDS

Human/Client Service

DISASTER RELIEF SERVICES – Renewal – PIN# 806021000928 – AMT: \$2,000,000.00 – TO: American Red Cross in Greater New York, 520 West 49th Street, New York, NY 10019.

HUMAN RESOURCES ADMINISTRATION

■ INTENT TO AWARD

Human / Client Service

BACK TO WORK PROGRAMS - Competitive Sealed Proposals – DUE 05-05-09 AT 5:00 P.M. 06910H051201

06910H051204

06910H051205

06910H051207 06910H051206

06910H051202 06910H051203

HRA intends to continue doing business with the following

(1) Arbor E & T, LLC, located 220 North Jackson, Media, PA 19063; PIN# 06910H051201 Amount: \$6,812 Amount: \$6,812,534.00

(2) Arbor E & T, LLC, located at 220 North Jackson, Media, PA 19063;

(3) America Works of New York, Inc.,

PIN# 06910H051204 Amount \$33,107,812.00

located at 228 East 45th Street, New York, N.Y. 10017; PIN# 06910H051205 Amount \$18,360,699.00 PIN# 06910H051205 $\begin{array}{ll} \hbox{(4) Career \& Educational Consultant, Inc.,} \\ \hbox{located at 1328 Broadway, New York, N.Y. 10010;} \\ \hbox{PIN\# 06910H051207} & Amount: \$15,614,375.00 \end{array}$

(5) Federation Employment & Guidance Services, Inc., located at 315 Hudson Street, New York, N.Y. 10013;

PIN# 06910H051206 Amount: \$32,627,700.00 (6) Goodwill Industries of Greater New York & Northern New

Jersey, Inc., located at 4-21 27th Avenue, Astoria, N.Y. 11102; PIN# 06910H051208 Amount: 37,362,930.00 (7) Non-Profit Assistance Corporation, located at 915 Broadway, New York, N.Y. 10010;

Amount: \$18,835,146.00 (8) Wildcat Service Corporation, located at 17 Battery Place, New York, N.Y. 10004;

To provide back to work programs to public assistance

HRA plans to enter into negotiations with the organizations that currently provide back to Work programs for public assistance clients. The contract term will be 7/1/09 - 6/30/12.

Use the following address unless otherwise specified in notice, to secure, examine or submit bid/proposal documents, vendor pre-qualification and other forms; specifications/ blueprints; other information; and for opening and reading of bids at date and time specified above.

Human Resources Administration, 180 Water Street New York, NY 10038. Dory Mount (212) 331-3478 mountd@hra.nyc.gov.

Amount: \$6,395,885,00.

INFORMATION TECHNOLOGY AND **TELECOMMUNICATIONS**

■ SOLICITATIONS

PIN# 06910H051202

PIN# 06910H051203

Goods & Services HANDHELD METER READING DEVICES,

MAINTENANCE AND REPAIR SERVICES - Sole Source Available only from a single source - PIN# 85809SS00040 -DUE 05-11-09 AT 3:00 P.M. - DoITT intends to enter into negotiations with Northrop Grumman Commercial Information Services to provide handheld meter reading devices, maintenance and repair services on behalf of DEP. The handheld electronic meter reading devices are loaded with VersaProbe software application and able to read Shlumberger ARB v, ProRead plus; Sensus and Kent water meters. Any firm which believes it can provide the required services for the current procurement or in the future is invited to express interest via email to acco@doitt.nvc.gov by May 11, 2009, 3:00 P.M.

 $\it Use the following address unless otherwise specified in$ notice, to secure, examine or submit bid/proposal documents, vendor pre-qualification and other forms; specifications/ blueprints; other information; and for opening and reading of bids at date and time specified above.

Department of Information Technology and Telecommunications, 75 Park Place, 9th Floor, New York, NY 10007. Margaret Budzinska (212) 788-6510, mbudzinska@doitt.nyc.gov

MAINTENANCE, REPAIR, MODIFICATION UPGRADES AND CABLING SERVICES FOR DOITT'S MANAGED NEC PBX SYSTEMS – Negotiated Acquisition - PIN# 85809NA00041 – DUE 05-11-09 ĂT 3:00 P.M. DoITT intends to enter into negotiations with Verizon Select Services to provide maintenance, repair, modifications, upgrades and cabling services for DoITT's managed NEC PBX Systems. Any firm which believes it can provide the required services for the current procurement or in the future is invited to express interest via email to acco@doitt.nyc.gov by May 11, 2009, 3:00 P.M.

The services cannot be timely procured through competitive sealed bidding or competitive sealed proposals. DoITT's utilizing the Negotiated Acquisition Extension procurement source method to provide the necessary goods and services in order to continue to provide uninterrupted service.

Use the following address unless otherwise specified in

notice, to secure, examine or submit bid/proposal documents, vendor pre-qualification and other forms; specifications/ blueprints; other information; and for opening and reading of bids at date and time specified above.

Department of Information Technology and
Telecommunications, 75 Park Place, 9th Floor, New York, NY
10007. Margaret Budzinska (212) 788-6510,
mbudzinska@doitt.nyc.gov

NYC & COMPANY

SOLICITATIONS

 $Services\ (Other\ Than\ Human\ Services)$

LICENSING RIGHTS TO MAJOR MERCHANDISE

CATEGORIES – Request for Proposals –
PIN# NYCCO-09-0504 – DUE 06-26-09 AT 5:00 P.M. – On behalf of the City of New York, NYC & Company, the City's exclusive licensing agent, is seeking proposals from qualified firms for licensing rights within the major merchandise categories listed below.

Adult Apparel and Accessories Children's Apparel and Accessories Souvenirs, Novelties and Collectibles Plush Products Replica Vehicles Licensing Representation outside North America

Official City trademarks to be licensed include NYPD, FDNY, NYC Parks and Recreation, Department of Sanitation, Taxi and Limousine Commission, Department of Transportation and the Mayor's Office of Film, Theater and Broadcasting as well as a new stylized "NYC" brand.

Proposals will be considered from manufacturers, master licensees, agents or other parties.

As an alternative to requesting the RFP via the contact information listed in this ad, you can view and download a copy of the RFP by registering your contact information on the form provided at the following web address, www.nycgo.com/licensing.

Use the following address unless otherwise specified in notice, to secure, examine or submit bid/proposal documents, vendor pre-qualification and other forms; specifications/blueprints; other information; and for opening and reading of bids at date and time specified above. NYC & Company, 810 7th Avenue, 3rd Floor, New York, NY 10019. Kevin Konrad (212) 484-5446, kkonrad@nycgo.com

PARKS AND RECREATION

REVENUE AND CONCESSIONS

SOLICITATIONS

Services (Other Than Human Services)

OPERATION AND MAINTENANCE OF AN 18-HOLE JACK NICKLAUS SIGNATURE GOLF COURSE AND THE DESIGN, CONSTRUCTION, OPERATION AND MAINTENANCE OF A CLUBHOUSE/RESTAURANT/BANQUET FACILITY AND ANCILLARY FACILITIES – Competitive Sealed Proposals – Judgment required in evaluating proposals - PIN# X126-GC – DUE 08-03-09 AT 3:00 P.M. – At Ferry Point Park The Bropy 3:00 P.M. – At Ferry Point Park, The Bronx. Parks will hold an on-site proposer meeting and site tour on

Wednesday, June 10, 2009 at 11:00 A.M. at the Ferry Point Park entrance gate on the east side of the Whitestone Bridge toll plaza. All interested parties are urged to attend. TELECOMMUNICATION DEVICE FOR THE DEAF (TDD)

212-504-4115

Use the following address unless otherwise specified in notice, to secure, examine or submit bid/proposal documents. vendor pre-qualification and other forms; specifications/ blueprints; other information; and for opening and reading of bids at date and time specified above. Parks and Recreation. The Arsenal-Central Park 830 Fifth Avenue, Room 407, New York, NY 10021. Joel Metlen (212) 360-1397, joel.metlen@parks.nyc.gov

a29-m12

INSTALLATION, OPERATION, AND MAINTENANCE OF A BEACH ADVENTURE CONCESSION

Competitive Sealed Proposals – Judgment required in evaluating proposals - PIN# B169-A-O – DUE 05-22-09 AT 3:00 P.M. – At Coney Island Beach, Brooklyn. Parks will hold an on-site proposer meeting and site tour on Monday, May 11, 2009 at 11:00 A.M. at the entrance to Steeplechase Pier, Coney Island Beach, Brooklyn. All interested parties are urged to attend.

TELECOMMUNICATION DEVICE FOR THE DEAF (TDD) 212-504-4115

 $\it Use the following address unless otherwise specified in$ notice, to secure, examine or submit bid/proposal documents, vendor pre-qualification and other forms; specifications/ blueprints; other information; and for opening and reading of bids at date and time specified above. Parks and Recreation, The Arsenal-Central Park

Eve Mersfelder (212) 360-3407, eve.mersfelder@parks.nyc.gov

830 Fifth Avenue, Room 407, New York, NY 10021.

a29-m12

POLICE

AGENCY CHIEF CONTRACTING OFFICER

SOLICITATIONS

Services (Other Than Human Services)

PERMIT APPLICATION REQUEST-ARTERIAL TOW PROGRAM SEGMENT 1 - Other -

PIN# PARATP-SEGMENT1 - DUE 07-10-09 AT 5:00 P.M. -Segment 1 is the permit application for the FDR Drive/ Harlem River Drive, Willis Avenue Bridge and Queensboro

PROGRAM SEGMENT 2 – Other –
PIN# PARATP-SEGMENT2 – DUE 07-10-09 AT 5:00 P.M. -

Segment 2 is the permit application for the West Side Highway, Henry Hudson Parkway, and the Moshulu

● PERMIT APPLICATION REQUEST-ARTERIAL TOW PROGRAM SEGMENT 3 — Other — PIN# PARATP-SEGMENT3 — DUE 07-10-09 AT 5:00 P.M. -

Segment 3 is the permit application for the Hutchinson River Parkway, Bruckner Expressway (Triborough Bridge to Cross Bronx Expressway) and the Sheridan Expressway.

PERMIT APPLICATION REQUEST-ARTERIAL TOW

PROGRAM SEGMENT 4 – Other – PIN# PARATP-SEGMENT4 – DUE 07-10-09 AT 5:00 P.M. -Segment 4 is the permit application for the Throggs Neck

Expressway, Bruckner Expressway (Cross Bronx Expressway to New England Thruway) and the New England Thruway.

• PERMIT APPLICATION REQUEST-ARTERIAL TOW PROGRAM SEGMENT 5 – Other –
PIN# PARATP-SEGMENT5 – DUE 07-10-09 AT 5:00 P.M. -Segment 5 is the permit application for the Bronx River

Parkway and the Cross Bronx Expressway.

• PERMIT APPLICATION REQUEST-ARTERIAL TOW

◆ PERMIT APPLICATION REQUEST-ARTERIAL TOW PROGRAM SEGMENT 6 - Other - PIN# PARATP-SEGMENT6 - DUE 07-10-09 AT 5:00 P.M. - Segment 6 is the permit application for the Major Deegan Expressway and the Third Avenue Bridge.
 ◆ PERMIT APPLICATION REQUEST-ARTERIAL TOW PROGRAM SEGMENT 7 - Other - PIN# PARATP-SEGMENT 7 - DUE 07-10-09 AT 5:00 P.M. - Segment 7 is the permit application for the Brooklyn Queens

Segment 7 is the permit application for the Brooklyn Queens Expressway (Kosciusko Bridge to Clinton Street), Brooklyn Bridge, Manhattan Bridge, and Williamsburg Bridge.

• PERMIT APPLICATION REQUEST-ARTERIAL TOW PROGRAM SEGMENT 8 – Other –
PIN# PARATP-SEGMENTS – DUE 07-10-09 AT 5:00 P.M. Segment 8 is the permit application for the Long Island.

Segment 8 is the permit application for the Long Island Expressway, (Grand Central Parkway to City Line), and the

PERMIT APPLICATION REQUEST-ARTERIAL TOW
PROGRAM SEGMENT 9 – Other –
PIN# PARATP-SEGMENT9 – DUE 07-10-09 AT 5:00 P.M. -

PERMIT APPLICATION REQUEST-ARTERIAL TOW
PROGRAM SEGMENT 10 – Other –
PIN# PARATP-SEGMENT10 – DUE 07-10-09 AT 5:00 P.M. -Segment 10 is the permit application for the Van Wyck Expressway, Whitestone Expressway, and the Northern

Boulevard Interchange.

PERMIT APPLICATION REQUEST-ARTERIAL TOW PROGRAM SEGMENT 11 – Other –
PIN# PARATP-SEGMENT11 – DUE 07-10-09 AT 5:00 P.M. -

PIN# PARATP-SEGMENT11 – DUE 07-10-09 AT 5:00 P.M. Segment 11 is the permit application for the Grand Central
Parkway and the Jackie Robinson Parkway.

• PERMIT APPLICATION REQUEST-ARTERIAL TOW
PROGRAM SEGMENT 12 – Other –
PIN# PARATP-SEGMENT12 – DUE 07-10-09 AT 5:00 P.M. Segment 12 is the permit application for the Brooklyn
Queens Expressway (Kosciusko Bridge to the Grand Central
Parkway), and the Long Island Expressway (Queens
Midtown Tunnel Viaduct to the Grand Central Parkway).

• PERMIT APPLICATION REQUEST-ARTERIAL TOW
PROGRAM SEGMENT 13 – Other –

PROGRAM SEGMENT 13 – Other – PIN# PARATP-SEGMENT13 – DUE 07-10-09 AT 5:00 P.M. -Segment 13 is the permit application for the Gowanus

Expressway and the Prospect Expressway.

• PERMIT APPLICATION REQUEST-ARTERIAL TOW ◆ PERMIT APPLICATION REQUEST-ARTERIAL TOW PROGRAM SEGMENT 14 - Other - PIN# PARATP-SEGMENT14 - DUE 07-10-09 AT 5:00 P.M. - Segment 14 is the permit application for the Belt Parkway (Gowanus Expressway to Rockaway Parkway).
 ◆ PERMIT APPLICATION REQUEST-ARTERIAL TOW PROGRAM SEGMENT 15 - Other - PIN# PARATP-SEGMENT15 - DUE 07-10-09 AT 5:00 P.M. - Segment 15 is the permit application for the Belt Parkway

Segment 15 is the permit application for the Belt Parkway (Rockaway Parkway to Laurelton Parkway and the Nassau

Expressway (Queens).

PERMIT APPLICATION REQUEST-ARTERIAL TOW
PROGRAM SEGMENT 16 — Other —
PIN# PARATP-SEGMENT16 — DUE 07-10-09 AT 5:00 P.M. —

Segment 16 is the permit application for the Staten Island Expressway, Dr. Martin Luther King Expressway, Richmond Parkway and the West Shore Expressway.

The NYC Police Department hereby requests applications for Permits for the Arterial Tow Program. The Arterial Highways are divided into sixteen segments, each of which is services by a single towing permittee, selected by this competitive application process.

The Inquiry Deadline for these Permit Application Requests is May 18, 2009.

These permits are not subject to the City of New York's Procurement Policy Board Rules or the rules of the City's Franchise and Concession Review Committee.

Use the following address unless otherwise specified in notice, to secure, examine or submit bid/proposal documents, vendor pre-qualification and other forms; specifications/ blueprints; other information; and for opening and reading of bids at date and time specified above. NYPD, Internal Affairs Bureau, 315 Hudson Street 3rd Floor, NY, NY 10013. Frank Bello (646) 610-5220 frank.bello@nypd.org

SANITATION

AGENCY CHIEF CONTRACTING OFFICER

SOLICITATIONS

Services (Other Than Human Services)

REPAIR AND MAINTENANCE OF BARGES -Competitive Sealed Bids – PIN# 82709WD00017 – DUE 06-04-09 AT 11:00 A.M. – Bid Estimate is \$1,768,000.00. There is a \$80.00 refundable fee for this bid

document, certified check or money order, please make payable to "Comptroller, City of New York

The Agency contact person for any technical questions: Ed Olsen (718) 761-0954 or correspondence must be addressed to: Mark Suppa, New York City Department of Sanitation, Contract Administration, Room 731, 125 Worth Street, New York, NY 10013, (646) 885-4530. VSID#: 59710.

Use the following address unless otherwise specified in notice, to secure, examine or submit bid/proposal documents, vendor pre-qualification and other forms; specifications/ blueprints; other information; and for opening and reading of

bids at date and time specified above.

Department of Sanitation, 51 Chambers Street, Room 806,
New York, NY 10007. ACCO (917) 237-5358; (917) 237-5357.

SCHOOL CONSTRUCTION AUTHORITY

■ SOLICITATIONS

 $Construction \, / \, Construction \, \, Services$

WINDOWS – Competitive Sealed Bids – PIN# SCA09-12362D-1 – DUE 05-15-09 AT 3:00 P.M. – PS 105 (Queens). Project Range: \$3,520,000.00 to \$3,700,000.00. Non-refundable bid document charge: \$100.00, certified check or money order only. Make payable to the New York City School Construction Authority. Bidders must be pre-qualified by the SCA.

Use the following address unless otherwise specified in notice, to secure, examine or submit bid/proposal documents, vendor pre-qualification and other forms; specifications/ blueprints; other information; and for opening and reading of bids at date and time specified above. School Construction Authority, 30-30 Thomson Avenue Long Island City, NY 11101. Cecelia Singh (718) 752-5441 csingh@nycsca.org

IP SURVEILLANCE CAMERA – Competitive Sealed Bids – PIN# SCA09-12743D-1 – DUE 05-13-09 AT 3:30 P.M. – Seven (7) Schools (Queens). Project Range: \$2,070,000.00 to

• EXTERIOR MASONRY/PARAPETS/ROOFS -Competitive Sealed Bids – PIN# SCA09-12654D-1 – DUE 05-14-09 AT 1:30 P.M. - Professional Performing Arts HS at M017 (Manhattan). Project Range: \$2,080,000.00 to

● STUDENT TOILETS AND AUDITORIUM UPGRADE - Competitive Sealed Bids - PIN# SCA09-12194D-1 - DUE 05-15-09 AT 2:30 P.M. - PS 219 (Brooklyn). Project Range: \$1,630,000.00 to \$1,720,000.00.

Non-refundable bid documents charge: \$100.00, certified check or money order only. Make payable to the New York City School Construction Authority. Bidders must be prequalified by the SCA.

Use the following address unless otherwise specified in notice, to secure, examine or submit bid/proposal documents, vendor pre-qualification and other forms; specifications/ blueprints; other information; and for opening and reading of

bids at date and time specified above. School Construction Authority, 30-30 Thomson Avenue Long Island City, NY 11101. Cecelia Singh (718) 752-5441 csingh@nycsca.org

a28-m4

CONTRACT ADMINISTRATION

■ SOLICITATIONS

 $Construction \ / \ Construction \ Services$

IP SURVEILLANCE CAMERA INSTALLATION -Competitive Sealed Bids – PIN# SCA09-12745D-1 – DUE 05-20-09 AT 11:30 A.M. – Four Schools in The Bronx. Project Range: \$1,190,000.00 to \$1,253,000.00. Nonrefundable bid document charge: \$100.00, certified check or money order only. Make payable to the New York City School Construction Authority. Bidders must be pre-qualified by the

Use the following address unless otherwise specified in notice, to secure, examine or submit bid/proposal documents, vendor pre-qualification and other forms; specifications/ blueprints; other information; and for opening and reading of

bids at date and time specified above.

School Construction Authority, 30-30 Thomson Avenue, Plans Room Window, Room #1046, Long Island City, NY 11101.

Kevantae Idlett (718) 472-8360, kidlett@nycsca.org

VENTILATION SYSTEMS REFURBISHMENT -

Competitive Sealed Bids – PIN# SCA09-12777D-1 – DUE 05-21-09 AT 12:00 P.M. – Bushwick HS (Brooklyn). Project Range: \$840,000.00 to \$885,000.00. Non-refundable only. Make payable to the New York City School Construction Authority. Bidders must be pre-qualified by the

Use the following address unless otherwise specified in notice, to secure, examine or submit bid/proposal documents, vendor pre-qualification and other forms; specifications/ blueprints; other information; and for opening and reading of

bids at date and time specified above. School Construction Authority, 30-30 Thomson Avenue Long Island City, NY 11101. Stephanie Lyle (718) 752-5854

 $\begin{array}{l} \textbf{FLOOD ELIMINATION} - \text{Competitive Sealed Bids} - \\ \text{PIN\# SCA09-12227D-1} - \text{DUE } 05\text{-}21\text{-}09 \text{ AT } 3\text{:}30 \text{ P.M.} - \\ \text{P.S. } 14 \text{ (Bronx)}. \text{ Project Range: } \$1,620,000.00 - \$1,710,000.00. \end{array}$

Use the following address unless otherwise specified in notice, to secure, examine or submit bid/proposal documents, vendor pre-qualification and other forms; specifications/ blueprints; other information; and for opening and reading of bids at date and time specified above.

School Construction Authority, 30-30 Thomson Avenue
1st Floor, Long Island City, NY 11101.

Seema Menon (718) 472-8284, smenon@nycsca.org

WINDOWS, FLOOD ELIMINATION - Competitive Sealed Bids – PIN# SCA09-12437D-1 – DUE 05-22-09 AT 10:00 A.M. – IS 256 at M118 (Manhattan). Project Range: \$3,260,000.00 to \$3,440,000.00. Non-refundable bid document charge: \$100.00, certified check or money order only. Make payable to the New York City School Construction Authority. Bidders must be pre-qualified by the SCA.

Use the following address unless otherwise specified in notice, to secure, examine or submit bid/proposal documents, vendor pre-qualification and other forms; specifications/ blueprints; other information; and for opening and reading of bids at date and time specified above.

School Construction Authority, 30-30 Thomson Avenue
Long Island City, NY 11101. Stephanie Lyle (718) 752-5854 slyle@nycsca.org

 \boldsymbol{NEW} \boldsymbol{SIX} (6) \boldsymbol{STORY} \boldsymbol{SCHOOL} – Competitive Sealed Bids – PIN# SCA09-11809D-1 – DUE 05-28-09 AT 3:00 P.M. -Community Health Academy (Manhattan). Project Range: \$45,110,000.00 to \$47,483,000.00. Non-refundable bid document charge: \$250.00, certified check or money order only. Make payable to the New York City School Construction Authority. Bidders must be pre-qualified by the

Limited List: Bid will only be accepted from the following Construction Managers/Prime General Contractors (See Attached List)

Andron Construction Corp., Iannelli Construction Co., Inc.; Leon D. DeMatteis Construction Corp., The Morgan Contracting Corp.; Petracca and Sons Inc.; Tishman Construction Corp. of N.Y.

Use the following address unless otherwise specified in notice, to secure, examine or submit bid/proposal documents, vendor pre-qualification and other forms; specifications/ blueprints; other information; and for opening and reading of bids at date and time specified above.

School Construction Authority, 30-30 Thomson Avenue Long Island City, NY 11101. Anthony Largie (718) 752-5842 a largie@nycsca.org

m1-7

AUDITORIUM UPGRADE - Competitive Sealed Bids -PIN# SCA09-12449D-1 - DUE 05-18-09 AT 12:00 P.M. -PS 751 (Manhattan). Project Range: \$970,000.00 to \$1,025,000.00. Non-refundable bid documents charge: \$100.00, certified check or money order only. Make checks payable to the New York City School Construction Authority. Bidders must be pre-qualified by the SCA.

Use the following address unless otherwise specified in notice, to secure, examine or submit bid/proposal documents, vendor pre-qualification and other forms; specifications/ blueprints; other information; and for opening and reading of bids at date and time specified above.

School Construction Authority, 30-30 Thomson Avenue Long Island City, NY 11101. Rookmin Singh (718) 752-5843 rsingh@nycsca.org

STUDENT TOILET UPGRADES - Competitive Sealed Bids – PIN# SCA09-12346D-1 – DUE 05-22-09 AT 12:00 P.M. – Lincoln HS (Brooklyn). Project Range: \$1,240,000.00 to \$1,310,000.00. Non-refundable bid document charge: \$100.00, certified check or money order only. Make payable to the New York City School Construction Authority. Bidders must be pre-qualified by the SCA.

 $\it Use the following address unless otherwise specified in$ notice, to secure, examine or submit bid/proposal documents, vendor pre-qualification and other forms; specifications/ blueprints; other information; and for opening and reading of bids at date and time specified above.

School Construction Authority, 30-30 Thomson Avenue Long Island City, NY 11101. Stephanie Lyle (718) 752-5854 slyle@nycsca.org

REPAIR WATER PENETRATION THRU EXT. WALLS -Competitive Sealed Bids - PIN# SCA09-12017D-1 -DUE 05-20-09 AT 12:00 P.M. - Forsyth High School (Manhattan). Project Range: \$2,360,000.00 to \$2,490,000.00. Non-refundable bid documents charge: \$100.00, certified check or money order only. Make checks payable to the New York City School Construction Authority. Bidders must be

Use the following address unless otherwise specified in notice, to secure, examine or submit bid/proposal documents, vendor pre-qualification and other forms; specifications/ blueprints; other information; and for opening and reading of bids at date and time specified above.

pre-qualified by the SCA.

School Construction Authority, 30-30 Thomson Avenue Long Island City, NY 11101. Rookmin Singh (718) 752-5843 rsingh@nycsca.org

a30-m6

AC IN AUDITORIUM/CAFETERIA/GYMNASIUM AND ELECTRICAL SYSTEMS – Competitive Sealed Bids – PIN# SCA09-004393-2 – DUE 05-19-09 AT 12:00 P.M. – PS 206 (Queens). Project Range: \$3,550,000.00 to \$3,740,000.00. Non-refundable bid document charge: \$100.00, certified check or money order only. Make payable to the New York City School Construction Authority. Bidders must be pre-qualified by the SCA.

Use the following address unless otherwise specified in notice, to secure, examine or submit bid/proposal documents, vendor pre-qualification and other forms; specifications/ blueprints; other information; and for opening and reading of bids at date and time specified above. School Construction Authority, 30-30 Thomson Avenue

Long Island City, NY 11101. Anthony Largie (718) 752-5842

FLOORS – Competitive Sealed Bids – PIN# SCA09-12584D-1 – DUE 05-21-09 AT 11:30 A.M. – PS 119 (Brooklyn). Project Range: \$1,050,000.00 to \$1,110,000.00. Non-refundable bid documents charge: \$100.00, certified check or money order. Make checks payable to the New York City School Construction Authority. Bidders must be pre-qualified

Use the following address unless otherwise specified in notice, to secure, examine or submit bid/proposal documents. vendor pre-qualification and other forms; specifications blueprints; other information; and for opening and reading of bids at date and time specified above. School Construction Authority, 30-30 Thomson Avenue Long Island City, NY 11101. Rookmin Singh (718) 752-5843 rsingh@nycsca.org

CONTRACT SERVICES

SOLICITATIONS

Construction / Construction Services

SURVEILLANCE CAMERA INSTALLATION – Competitive Sealed Bids – PIN# SCA09-12744D-1 – DUE 05-19-09 AT 10:30 A.M. – Five (5) Various Schools. Project Range: \$1,400,000.00 to \$1,480,000.00. Non-refundable bid document charge: \$100.00.

Use the following address unless otherwise specified in notice, to secure, examine or submit bid/proposal documents, vendor pre-qualification and other forms; specifications/ blueprints; other information; and for opening and reading of bids at date and time specified above. School Construction Authority, 30-30 Thomson Avenue Long Island City, NY 11101. Ricardo Forde (718) 752-5288 rforde@nvcsca.org

a30-m

CONSTRUCTION OF A NEW WING / RENOVATIONS TO EXISTING BUILDING – Competitive Sealed Bids – PIN# SCA09-00075B-1 – DUE 06-03-09 AT 2:30 P.M. – PS 196 (Queens). Project Range: \$26,750,000.00 - \$28,161,000.00. Non-refundable bid document charge: \$250.00, certified check or money order only. Make payable to the New York City School Construction Authority. Bidders

Limited List: Bids will only be accepted from the following Construction Managers/Prime General Contractors: Andron Construction Corp., Citnalta Construction Corp., J. Petrocelli Construction, Inc.; Kreisler Borg Florman General Const. Co.; Plaza Construction Corp.

must be pre-qualified by the SCA.

Use the following address unless otherwise specified in notice, to secure, examine or submit bid/proposal documents, vendor pre-qualification and other forms; specifications/ blueprints; other information; and for opening and reading of bids at date and time specified above.

School Construction Authority, 30-30 Thomson Avenue Long Island City, NY 11101. Lily Persaud (718) 752-5852 lpersaud@nycsca.org

m1-7

FLOOD ELIMINATION / EXTERIOR MASONRY/

PLAYGROUND – Competitive Sealed Bids – PIN# SCA09-004474-1 – DUE 05-27-09 AT 11:30 A.M. – PS 45 (Queens). Project Range: \$1,620,000.00 - \$1,710,000.00 Non-refundable bid document charge: \$100.00, certified check or money order only. Make payable to the New York City School Construction Authority. Bidders must be pre-qualified by the SCA.

Use the following address unless otherwise specified in notice, to secure, examine or submit bid/proposal documents, vendor pre-qualification and other forms; specifications/ blueprints; other information; and for opening and reading of bids at date and time specified above.

School Construction Authority, 30-30 Thomson Avenue Long Island City, NY 11101. Lily Persaud (718) 752-5852 lpersaud@nycsca.org

☞ m4-

REMOVE, REPAIR AND REPLACE FLOORS -

Competitive Sealed Bids – PIN# SCA09-12589D-1 – DUE 05-19-09 AT 10:00 A.M. – Abraham Lincoln High School (Brooklyn). Project Range: \$960,000.00 to \$1,010,000.00. Non-refundable bid document charge: \$100.00, certified check or money order only. Make payable to the New York City School Construction Authority. Bidders must be pre-qualified by the SCA.

Use the following address unless otherwise specified in notice, to secure, examine or submit bid/proposal documents, vendor pre-qualification and other forms; specifications/ blueprints; other information; and for opening and reading of bids at date and time specified above.

bids at date and time specified above. School Construction Authority, 30-30 Thomson Avenue Long Island City, NY 11101. Lily Persaud (718) 752-5852 lpersaud@nycsca.org

a30-m6

☞ m4

TAXI AND LIMOUSINE COMMISSION

LICENSING DIVISION

■ SOLICITATIONS

Services (Other Than Human Services)

RFI - DEVELOPMENT OF AN ENHANCED **EDUCATION TRAINING PROGRAM (POINT REDUCTION PROGRAM SECTION**) – Request for Information – PIN# TLCEDURFI1 – DUE 06-01-09 – The New York City Taxi and Limousine Commission (TLC) has issued a Request for Information (RFI) regarding the Development of an Enhanced Education Training Program. The TLC is seeking to explore ways to expand, enhance, and improve its driver education program in order to further professionalize drivers capable of delivering exceptional service to the riding program. TLC believes that a stronger initial education program, combined with an expanded ongoing continuing education component, is an integral part of and key to improving the professionalism of licensed drivers and ultimately the type and manner of service they offer passengers

Please see the full document by going to www.nyc.gov/cityrecord or www.nyc.gov/taxi.

Use the following address unless otherwise specified in notice, to secure, examine or submit bid/proposal documents, vendor pre-qualification and other forms; specifications/ blueprints; other information; and for opening and reading of bids at date and time specified above.

Taxi and Limousine Commission, 32-02 Queens Blvd., 2nd Floor, Long Island City, NY 11101.

Karen Lucas (718) 391-5552, lucask@tlc.nyc.gov; tlc-edrfi@tlc.nyc.gov

RFI - DEVELOPMENT OF AN ENHANCED EDUCATION TRAINING PROGRAM – Request for Information – PIN# TLCEDURFI2 – DUE 08-01-09 – The

New York City Taxi and Limousine Commission (TLC) has issued a Request for Information (RFI) regarding the Development of an Enhanced Education Training Program. The TLC is seeking to explore ways to expand, enhance, and improve its driver education program in order to further professionalize drivers capable of delivering exceptional service to the riding program. TLC believes that a stronger initial education program, combined with an expanded ongoing continuing education component, is an integral part of and key to improving the professionalism of licensed drivers and ultimately the type and manner of service they offer passengers. Responses are due August 1, 2009.

The RFI includes a section on the development of a Point Reduction Program for licenses.

Please see the full document by going to www.nyc.gov/cityrecord or www.nyc.gov/taxi.

Use the following address unless otherwise specified in notice, to secure, examine or submit bid/proposal documents, vendor pre-qualification and other forms; specifications/ blueprints; other information; and for opening and reading of bids at date and time specified above. Taxi and Limousine Commission, 32-02 Queens Blvd., 2nd Floor, Long Island City, NY 11101.

Karen Lucas (718) 391-5552, lucask@tlc.nyc.gov; tlc-edrfi@tlc.nyc.gov

☞ m4

AGENCY PUBLIC HEARINGS ON CONTRACT AWARDS

Channel 74 on Sundays, from 5:00 p.m. to 7:00 p.m. For more information, visit: www.nyc.gov/tv" NOTE: Individuals requesting Sign Language Interpreters should contact the Mayor's Office of Contract Services, Public Hearings Unit, 253 Broadway, 9th Floor, New York, N.Y. 10007, (212) 788-7490, no later than SEVEN (7) BUSINESS DAYS PRIOR TO THE PUBLIC HEARING. TDD users should call Verizon relay services.

"These Hearings may be cablecast on NYC TV

HOMELESS SERVICES

■ PUBLIC HEARINGS

WITHDRAWN BY DEPARTMENT OF HOMELESS SERVICES

NOTICE IS HEREBY GIVEN that a Contract Public Hearing will be held on Thursday, May 7, 2009, in Spector Hall, 22 Reade Street, Main Floor, Borough of Manhattan, commencing at 10:00 A.M. on the following:

IN THE MATTER of a proposed contract between the Department of Homeless Services and Women In Need, Inc., 115 West 31st Street, New York, NY, 10001, to develop and operate a transitional residence for homeless families located at Southern Boulevard Residence, 430 Southern Boulevard, Bronx, NY, 10455, Community Board 1. The total contract amount shall be \$49,358,795. The contract term shall be from July 1, 2009 to June 30, 2014, with one four-year option to renew from July 1, 2014 to June 30, 2018. PIN#: 071-09S-03-1360.

The proposed contractor has been selected by means of the Competitive Sealed Proposal Method (Open Ended Request for Proposals), pursuant to Section 3-03 (b) (2) of the Procurement Policy Board Rules.

A draft copy of the proposed contract is available for public inspection at the Department of Homeless Services, 33 Beaver Street, NY, 10004, from April 24, 2009 to May 7, 2009, excluding Saturdays, Sundays and holidays from 9:00 A.M. to 5:00 P.M.

a28-m7

SPECIAL MATERIALS

HOUSING PRESERVATION & DEVELOPMENT

NOTICE

OFFICE OF PRESERVATION SERVICES CERTIFICATION OF NO HARASSMENT UNIT

REQUEST FOR COMMENT ON APPLICATION FOR CERTIFICATION OF NO HARASSMENT PURSUANT TO LOCAL LAW 19 OF 1983

DATE OF NOTICE: April 28, 2009

TO: OCCUPANTS, FORMER OCCUPANTS AND OTHER INTERESTED PARTIES OF

Address Application # Inquiry Period

907 5th Avenue, Manhattan 26/09 April 10, 2006 to Present 333 Convent Avenue, Manhattan 27/09 April 14, 2006 to Present 183 Lenox Avenue, Manhattan 29/09 April 15, 2006 to Present

3038 Brighton 5th Street, Brooklyn 28/09 April 14, 2006 to Present

The Department of Housing Preservation and Development has received an application for a certification that during the inquiry period noted for the premises above, that <u>no</u> harassment has occurred at such premises in the form of threats, use of physical force, deprivation of essential services such as heat, water, gas or electric, or by any other conduct intended to cause persons to vacate the premises or waive rights related to their occupancy. Upon the issuance of a Certification, an owner can legally convert the premises to

non-single room occupancy use.

Comments as to whether harassment has occurred at the premises should be submitted to the Anti-Harassment Unit, 100 Gold Street, 3rd Floor, New York, NY 10038, by letter postmarked not later than 30 days from the date of this notice or by an in-person statement made within the same period. To schedule an appointment for an in-person statement call (212) 863-8272.

a27-m7

MAYOR'S OFFICE OF ENVIRONMENTAL COORDINATION

NOTICE

NOTICE			
	NOTICE OF CEQR COMMI		
CEQR NO.	Project Name	Borough	CD
08BSA014Q	137-35 Elder Avenue aka 43-49 Main Street	Queens	QN07
08BSA070Q	Royal Palace	Queens	QN06
08BSA073Q	Hatzolah of Far Rockaway	Queens	QN14
08BSA094M	Martinez Residence	Manhattan	MN08
09BSA002M	Mama Spa	Manhattan	MN03
09BSA004M	24 Hour Fitness Worldwide	Manhattan	MN02
09BSA016Q	Bilingual SEIT and Pre-School	Queens	QN07
	Expansion		
09BSA017Q	130-15 89th Road	Queens	QN09
09BSA022K	Sephardic Mikvah Israel	Brooklyn	BK15
09BSA026K	Crown Heights Mikvah Expansion	Brooklyn	BK09
09BSA028K	876 Kent Avenue	Brooklyn	BK03
09BSA029R	546 Midland Avenue	Staten Island	SI02
09BSA030M	Physcial Culture Establishment Special Permit 24-Hour Fitne	Manhattan ess	MN06
09BSA033X	New Covenant Christian School	Bronx	BX12
09BSA034K	Yeshiva Ohr Yitzchok	Brooklyn	BK14
09BSA037M	Susan Ciminelli Day Spa	Manhattan	MN05
09BSA038M	Mid City Gym and Tanning	Manhattan	MN04
09BSA050M	Trevor Day School Expansion	Manhattan	MN08
09BSA103R	55 Androvette Street	Staten Island	SI03
08DCP022X	3500 Park Avenue Rezoning	Bronx	BX03
08DCP027K	3857-3891 Shore Parkway		BK15
08DCP027K 08DCP041M	· ·	Brooklyn	MN04
08DCP041M	151 West 17th Street Accessory Parking Garage	Mannattan	MINU4
08DCP046M	Maz Mezcal Small Sidewalk Café Zoning Text Amendment	Manhattan	MN08
08DCP054X	1825 Boston Road Rezoning	Bronx	BX03
08DCP057M	150 Charles Street Public Parking Garage	Manhattan	MN02
08DCP058M	1182 Broadway	Manhattan	MN05
08DCP063M	150 Amsterdam Avenue	Manhattan	MN07
08DCP064M	4-8 East 94th Street	Manhattan	MN08
08DCP068Q	Guy Brewer Boulevard Rezoning	Queens	QN12
09DCP001K	East Mill Basin Rezoning	Brooklyn	BK18
09DCP003M	50 United Nation Plaza Garage	Manhattan	MN06
09DCP005M	The Anton West Side Urban		MN07
09DCP006R	Renewal Area LSRD Modifica Presentation Circle (aka Woodrow Road Residential)	Staten Island	SI03
OODCDOOD		Staten Island	CIO1
09DCP009R	Montgomery Avenue Residential	_	SI01
09DCP014Q	North Corona II Rezoning	Queens	QN03
09DCP015K	Gowanus Rezoning and Related Actions	Brooklyn	BK06
09DCP016M	Sullivan Street Rezoning	Manhattan	MN02
09DCP017R	97 Victory Boulevard	Staten Island	SI01
09DCP019M	15 Penn Plaza	Manhattan	MN05
09DCP021R	Cross Access Connection Text Amendment	Staten Island	SI/all
09DCP022R	4523 Amboy Road	Staten Island	SI03
09 DCP 027 K	Robert Venable Park Residential	Brooklyn	BK05
09DCP028X	Webster Avenue Residential Development	Bronx	BX12
09DCP030M	54 Greene Street Realty Corp	Manhattan	MN02
09 DCP 031 M	Eastern Yards Text Amendment	Manhattan	MN04
09DCP032K	Carroll Street Rezoning	Brooklyn	BK06
09 DCP 034 M	Renaissance Site Rezoning	Manhattan	MN10
09DCP035Y	Waterfront Zoning Text Amendment	Citywide	
09DCP036M	246 Eleventh Avenue	Manhattan	MN04
09 DCP 037 M	15 William Street	Manhattan	MN01
09DCP039M	433 Broome Street	Manhattan	MN02
09DCP040K	Brighton Beach Rezoning	Brooklyn	BK13
09DCP041Q	Cord Meyer Forest Hill Rezoning	Queens	QN06
09DCP042Q	North Flushing Rezoning	Queens	QN07 QN11
09DCP043M	Columbus House	Manhattan	MN07
09DCP046Y	Inclusionary Housing Text	Citywide	
09DCP047Q	Amendment Long Island City District Text		QN02
	Amendment		

Manhattan

MN04

09DCP048M Fountain House

09DCP050R	SEA Center Expansion	Staten Island	SI01	1	DETERMINATION OF SIG	NIFICANCE	
09DCP052K	Canarsie Rezoning	Brooklyn	BK18	Negative De			
	DUMBO Rezoning	Brooklyn	BK02	CEQR NO.	Project Name	Borough	CD DECOT
09DCP056K	Greenpoint - Williamsburg Contextual Rezoning	Brooklyn	BK01	09BOE001K	NYC Board of Election Voting Machine Facility	Brooklyn	BK07
09DCP057M	22 Ericsson Place Public Parking & Accessory Parking Garage	Manhattan	MN01	07DCP041M	345 West 35th Street	Manhattan	MN04
09DCP058K	Flatbush Rezoning	Brooklyn	BK14	07DCP085M	111 Eighth Avenue Parking Garage Expansion	Manhattan	MN04
09DCP061M	2148 Broadway Public Parking Garage	Manhattan	MN07	ord order		D 11	DIIO
09DCP062M	159 West 48th Street Parking	Manhattan	MN05		111 Union Street Rezoning	Brooklyn	BK06
	Garage			08DCP013K	155 West Street Special Permit	Brooklyn	BK01
09DCP065K	New Connections / New Opportunies Sunset Park 19	Brooklyn 7-a	BK07	08DCP046M	Maz Mezcal Small Sidewalk Café Zoning Text Amendment	Manhattan	MN08
09DCP068M	Banana Republic SoHo Special Permit	Manhattan	MN02	08DCP050M	405 West 53rd Street Parking	r Manhattan	MN04
09DCP072K	783 Eldert Lane Modification of	Brooklyn	BK05	00DC1 030M	Garage	; Maimattan	MINOT
01DEP087K	Restrictive Declaration Gowanus Facilities Upgrade	Duo alvlym	BK06	08DCP057M	150 Charles Street Public	Manhattan	MN02
04DEP011Y	Proposed Promulgation of	Citywide	DK00		Parking Garage		
	Chapter 25 of Title 15 of the	V		08DCP060R	4243 & 4247 Richmond Avenue	Staten Island	SI03
08DEP006X	Bronx River Floatables Controls Facilities	Bronx	BX06 BX09	08DCP063M	150 Amsterdam Avenue	Manhattan	MN07
09DEP017U	Kensico Action Plan -BMF- Whippoorwil Stream	Upstate		08DCP064M	4-8 East 94th Street	Manhattan	MN08
	Stablization			08DCP069R	481 Jersey Street	Staten Island	SI01
09DEP018U	Kensico Action Plan - Best Manangement Facilities: We	Upstate st		09DCP021R	Cross Access Connection Text Amendment	Staten Island	SI/all
09DEP019U	Kensico Action Plan - BMF - N7	Upstate		09DCP029Y	Bicycle Parking Text Amendment	Citywide	
	Pipeline System	Срыше		09DCP031M	Eastern Yards Text Amendment	Manhattan	MN04
09DEP020U	Kensico Action Plan -Best Management Facilities Exten	Upstate ided		09DCP035Y	Waterfront Zoning Text Amendment	Citywide	
09DEP029U	Stormwater Remediation Project- Sycamore Park, Parking Faci			09DCP042Q	North Flushing Rezoning	Queens	QN07
09DEP030U	Stormwater Remediation Project	·		·		·	QN11
	Hughson Road/Michael Brook	ζ -		09DCP046Y	Inclusionary Housing Text Amendment	Citywide	
09DEP031U	Stormwater Remediation Projec Nemarest Club Culvert	Upstate		09DCP047Q	Long Island City District Text	Queens	QN02
09DEP046U	Proposed Amendments to the Rules for the Recreational Us				Amendment		
09DEP047U	Proposed Expansion of Boating				Canarsie Rezoning	Brooklyn	BK18
00011000417	at Cannonsville Reservoir	D alalam	BK16	01DEP087K	Gowanus Facilities Upgrade	v	BK06
09DHS004K 09DHS005X	The Flagstone Family Residence The Lafayette Safe Haven	Bronx	BX02	07DEP003U	Gilboa Dam Reconstruction	•	
	Preferred Floors Land	Manhattan	MN11	09DEP046U	Proposed Amendments to the Rules for the Recreational Us		
00DOT001D	Disposition	C+-+ I-1 J	CIOS	09DEP047U	Proposed Expansion of Boating at Cannonsville Reservoir	Upstate	
09DOT001R	Amboy Road and Annadale Road Reconstruction	Staten Island	SI03	09DHS004K	The Flagstone Family Residence	Brooklyn	BK16
08DPR003R	Goodhue Park Mapping and Acquistion	Staten Island	SI01	09DHS005X	The Lafayette Safe Haven	Bronx	BX02
09DPR003R	Ocean Breeze Park	Staten Island	SI02	08DME010X	Broadway Plaza	Bronx	BX08
09DPR004X	Redevelopment Putnam Greenway	Bronx	BX08	09DME002K	Bush Terminal - Units B & C	Brooklyn	BK07
09DPR006K	Transmitter Park Redevelopment		BK01	04DOS004Q	Tully Environmental Inc	Queens	QN07
09HPD022M	West 44th Street and Eleventh	Manhattan	MN04	08DPR003R	Goodhue Park Mapping and Acquistion	Staten Island	SI01
00HDD095M	Avenue Rezoning (PS 51 West 128th Street Dempsey	Manhattan	MN10	09DPR004X	Putnam Greenway	Bronx	BX08
09HFD025M	Apartments	Mannattan	MINTO	09HPD021K		Brooklyn	BK13
09HPD026M	Promesa East 120th Street and 1st Avenue Mixed-Use	Manhattan	MN11	09HPD025M	West 128th Street Dempsey Apartments	Manhattan	MN10
09HPD027K	Vann Court	Brooklyn	BK03	09SBS002M	Pier 92-94 Manhattan, Vornado- MMPI Trade Show Facility	Manhattan	MN04
09HPD029Q	161-79 86th Street	Queens	QN08	08TLC052K	39 Line Trip Car Service Inc	Brooklyn	BK07
09HPD030K	Navy Green	Brooklyn	BK02	08TLC054K	NY 88 Express	Brooklyn	BK10
	Riverway Senior Apartments	•	BK16	08TLC055X	New York Ride, Inc	Bronx	BX12
09SBS004R	New York Container Terminal Expansion Project	Staten Island	SI01	08TLC059M	Family San Juan Radio Dispatch Inc	Manhattan	MN09
08TLC052K	39 Line Trip Car Service Inc	Brooklyn	BK07	09TLC007K	Flamingo Transportation & Limo Services	Brooklyn	BK09
	NY 88 Express	Brooklyn	BK10	09TLC009Q	Dollar Express Car & Limo Inc	Queens	QN12
	New York Ride, Inc Family San Juan Radio Dispatch	Bronx	BX12 MN09	09TLC011K	Colonial II Car & Limousine Inc	Brooklyn	BK10
OSTLCOSSM	Inc	Maimattan	MINOS	09TLC012K	Safari Transportation Inc	Brooklyn	BK03
09TLC007K	Flamingo Transportation & Limo Services	Brooklyn	BK09	09TLC014K	Red Hook Car & Limo Service	Brooklyn	BK06
09TLC009Q	Dollar Express Car & Limo Inc	Queens	QN12	09TLC016K	Narrows Limo & Car inc	Brooklyn	BK10
09TLC010Q	Duke Car & Limo Service	Queens	QN08	09TLC017Q	Astoria Transportation Inc Promenade Car Lease Inc	Queens Brooklyn	QN01 BK02
		Brooklyn	BK10		Gason Car & Limousine Service	Brooklyn	BK12
	Safari Transportation Inc Champion Car & Limo Service Inc	Brooklyn	BK03 QN04	OOMI GOOD	Inc	Q	CTOO
•	Red Hook Car & Limo Service	•	BK06	09TLC020R	Double A Car Service Inc d/b/a United Cars	Staten Island	SI03
09TLC015M	Xpress Transportation & Multi	v	MN12	09TLC021M	Segura Moblie Service Inc (Allen Car Service)	Manhattan	MN03
OOTH COLCE	Service Inc Narrows Limo & Car inc	D alalam	DIZ10	09TLC022Q	Moe Car & Limo Service Inc	Queens	QN02
09TLC016K	Astoria Transportation Inc	Brooklyn Queens	BK10 QN01	09TLC024M	Allen Car Service Inc	Manhattan	MN03
•	Promenade Car Lease Inc	Brooklyn	BK02	Modified Ne	gative Declaration		
09TLC019K	Gason Car & Limousine Service	Brooklyn	BK12	CEQR NO.	Project Name	Borough	CD
09TLC020R	Inc Double A Car Service Inc d/b/a	Staton Island	SI03	08DCP032R	Brighton Avenue Hillside Authorizations	Staten Island	SI01
	United Cars	Staten Island	5105	08DPR002X	Shakespeare Ave/West Bronx Recreation Center Ball Field	Bronx	BX04
	Segura Moblie Service Inc (Allen Car Service)	Manhattan	MN03	06HPD011M	Dona Petra Santiago Apartments	Manhattan	MN03
09TLC022Q	Moe Car & Limo Service Inc	Queens	QN02	Conditional	Negative Declaration		
	Allen Car Service Inc	Manhattan	MN03	CEQR NO.	Project Name	Borough	CD
09BOE001K	NYC Board of Election Voting Machine Facility	Brooklyn	BK07	06DCP041Q		Queens	QN03
08DME010X	Broadway Plaza	Bronx	BX08	07DCP046X 07DCP056K	Vista Mar I Clarkson Avenue Zoning Map	Bronx Brooklyn	BX09 BK17
09DPR002M	Randall's Island Field Development Project	Manhattan	MN11		Amendment	·	
	.F = -0]000		ļ	08DCP005K	830 Fountain Avenue	Brooklyn	BK05

Positive Dec	elaration		
CEQR NO.	Project Name	Borough	CD
09DCP015K	Gowanus Rezoning and Related Actions	Brooklyn	BK06
09DCP019M	15 Penn Plaza	Manhattan	MN05
09HPD022M	West 44th Street and Eleventh Avenue Rezoning (PS 51	Manhattan	MN04
Draft Scope	SCOPING of Work		
CEQR NO.	Project Name	Borough	CD
09DCP015K	Gowanus Rezoning and Related Actions	Brooklyn	BK06
09HPD022M	West 44th Street and Eleventh Avenue Rezoning (PS 51	Manhattan	MN04
Final Scope	of Work		
CEQR NO.	Project Name	Borough	CD
08DCP071X	Lower Concourse Rezoning and Related Actions	Bronx	BX01
09DCP024X	161st Street / River Avenue Rezoning	Bronx	BX04
$08 {\rm DME} 007 {\rm K}$	Coney Island Rezoning	Brooklyn	BK13
E	NVIRONMENTAL IMPACT	STATEMENT	
Draft EIS an	nd NOC		
CEQR NO.	Project Name	Borough	CD
08DCP071X	Lower Concourse Rezoning and Related Actions	Bronx	BX01
09DCP024X	161st Street / River Avenue Rezoning	Bronx	BX04
Final EIS an	ad NOC		
CEQR NO.	Project Name	Borough	CD
07DCP071M	770 Eleventh Avenue Mixed Use Development Rezoning	Manhattan	MN04
08DCP033K	363-365 Bond Street	Brooklyn	BK06
07HPD021K	Gateway Estates II Project, Fresh Creek Urban Renewal	Brooklyn	BK05
07NYP004X	Public Safety Answering Center II (PSAC II)	Bronx	BX11
	MISCELLANEOU	JS	
Other (Mino	r Modification or Errata)		
CEQR NO.	Project Name	Borough	CD
09DCP013Q	Special Forest Hills Special District	Queens	QN06
	22002200		☞ m4-8

OFFICE OF MANAGEMENT AND BUDGET

NOTICE

DEPARTMENT OF CITY PLANNING
OFFICE OF MANAGEMENT AND BUDGET
COMMUNITY DEVELOPMENT
BLOCK GRANT PROGRAM
NOTICE OF PROPOSED PROGRAM CHANGES TO
THE 2009 CONSOLIDATED PLAN
NOTICE OF AVAILABILITY OF THE PROPOSED CITY
FISCAL YEAR 2010 COMMUNITY DEVELOPMENT
PROGRAM DESCRIPTIONS & BUDGET

NOTICE OF PROPOSED EXPENDITURE FOR COMMUNITY DEVELOPMENT PROGRAM FUNDING UNDER THE AMERICAN RECOVERY AND REINVESTMENT ACT OF 2009

TO ALL AGENCIES, COMMUNITY BOARDS, GROUPS AND PERSONS:

Modification to the Community Development Block Grant Program (CD)
Pursuant to Section 91.105(c) of the Department of Housing Pursuant to Section 91.105(c) of the Department of Housing and Urban Development's (HUD) Consolidated Plan Regulations, the City proposes changes in the 2009 Consolidated Plan/Thirty-Fifth Community Development Program Year (CD 35), effective July 1, 2009. The proposed changes are identified in the "Proposed City Fiscal Year 2010 Community Development Program". This document contains the Proposed City Fiscal Year 2010 budget, the Proposed Revised CD Year 35 budget (which will be incorporated into the Amended 2009 Consolidated Plan) and the Proposed CD 36 budget.

This document also contains the City's proposal for Community Development Program funding under the American Recovery and Reinvestment Act of 2009.

On Monday, May 4th, the "Proposed City Fiscal Year 2010 Community Development Program" document will be available, one copy per person or organization, at the following locations:

The Department of City Planning The Book Store 22 Reade Street, 1st Floor New York, New York 10007 10:00 A.M. - 4:00 P.M.

The Office of Management and Budget 75 Park Place, 8th Floor Reception Area New York, New York 10007 10:00 A.M. - 5:00 P.M.

If you would like the document emailed to you in PDF format, please call $(212)\ 788\text{-}6177.$

Written comments on the proposed changes should be directed to Charles V. Sorrentino, Consolidated Plan Coordinator, Department of City Planning, 22 Reade Street, 4th Floor, New York, New York 10007 by June 4, 2009.

Amanda M. Burden, Director, Department of City Planning Mark Page, Budget Director, Office of Management and Budget

Date: May 4, 2009

POLICE

NOTICE

The New York City Police Department (NYPD) is currently accepting applications for permits for the 2009 Arterial Tow Program selection process. Applications are available and may be picked up from May 4, 2009 to May 18, 2009 between the hours of 9:00 A.M. and 5:00 P.M., Monday through Friday, at 315 Hudson Street, 3rd Floor, New York, NY 10013. Or you may download applications by visiting the City Record Website http://a856-internet.nyc.gov/nycvendoronline/ VendorShort/asp/VendorMenu.asp and follow the links to NYPD solicitations. Note: The applications will not be available for download until May 4, 2009. Completed applications will be accepted from July 6, 2009 to July 10, 2009 between the hours of 9:00 A.M. and 5:00 P.M. at 315 Hudson Street, 3rd Floor, New York, NY 10013. Completed

applications are due no later than July 10, 2009 at 5:00 P.M. Any inquiries regarding this solicitation must be directed to Mr. Frank Bello, Agency Chief Contracting Officer, NYPD Contract Administration Unit, via email at frank.bello@nypd.org or via fax at (646) 610-5129 on or before May 18, 2009.

a1-m18

YOUTH AND COMMUNITY DEVELOPMENT

NOTICE

Notice of Concept Paper

The Cornerstone Initiative Concept Paper will be released May 6, 2009: The concept paper represents a new

06/20/08

03/16/09

03/11/09

ROBERT L 91406

YES

YES

YES

collaboration between the Department of Youth and Community Development (DYCD) and NYCHA. With the support of Mayor Bloomberg, the DYCD Cornerstone portfolio will provide services for youth ages 5 to 21 living in up to 25 NYCHA developments. Through a DYCD request-for-proposals (RFP) to be released in Spring 2009, this initiative inaugurates a new approach to services for youth living in NYCHA developments. The goal is to strategically invest public funds in programs that promote the healthy development of NYCHA youth. The programs selected for funding will offer innovative and engaging approaches that help participants gain the skills and attitudes they need to stay on track in school, graduate, be successful in work and life, and contribute to the well-being of their peers, families and communites. All responses to this ad are due June 3, 2009 and should be directed to: NYC Department of Youth and Community Development, Daniel Symon, 156 William Street, New York, NY 10038 or RFPquestions@dycd.nyc.gov

a29-m5

CHANGES IN PERSONNEL

				F PARKS & RECREAT			
¥73.477			TITLE		3 CM =	D =	
NAME ABOAYGE	AZIKIWE	В	<u>NUM</u> 52406	\$13.0300	ACTION APPOINTED	<u>PROV</u> YES	<u>EFF DATE</u> 05/11/08
ACOSTA	ENEMENCI		90641	\$16.1200	APPOINTED	YES	03/09/09
ACOSTA	INGIANNI	С	52406	\$13.0300	APPOINTED	YES	07/01/08
ADDISON AFZAL	PORTIA TYEESHA		80633 80633	\$9.2100 \$9.2100	APPOINTED APPOINTED	YES YES	03/06/09 03/09/09
AHMED	ANDREASE		91406	\$10.6800	APPOINTED	YES	04/02/08
ALEXANDER	GARY		91406	\$10.2400	APPOINTED	YES	07/06/07
ALMODOVAR-MONTE ALMONTE	ROSA	Y	90641 80633	\$14.0200 \$9.2100	APPOINTED APPOINTED	YES YES	03/12/09 03/16/09
AMMONDS	MARCELLA		91406	\$10.6800	APPOINTED	YES	04/18/08
ARCE	GILBERTO		80633	\$9.2100	APPOINTED	YES	03/09/09
ARNETT ATKINS	MARGARET SHERVONN	R	80633 80633	\$9.2100 \$9.2100	APPOINTED APPOINTED	YES YES	03/13/09 03/12/09
BACOLO	MAURO	М	81310	\$58617.0000	RETIRED	NO	03/28/09
BAKER	ANNA	L	80633	\$9.2100	APPOINTED	YES	03/20/09
BAMBRIDGE BARDEN	KIRSTI DONALD	G R	56057 90641	\$44000.0000 \$14.0200	APPOINTED APPOINTED	YES YES	03/22/09 03/09/09
BATISTA	JULIAN	K	80633	\$9.2100	APPOINTED	YES	03/09/09
BATTISTE	EVE	P	80633	\$9.2100	APPOINTED	YES	03/09/09
BELLINGER	TRACZIE	L	60421	\$18.0400	APPOINTED	YES	03/17/09
BEN-ELI BEN-ELI	MORDECHA MORDECHA		91916 90641	\$235.2000 \$33662.0000	DECREASE APPOINTED	YES YES	03/08/09 03/08/09
BEN-HABIB	ANNETTE		34202	\$55000.0000	APPOINTED	YES	03/15/09
BENJAMIN	TAMEKA	M	80633	\$9.2100	APPOINTED	YES	03/19/09
BENNETT	SAMANTHA	D	80633	\$9.2100	APPOINTED	YES	03/18/09
BETHEA BEVANS	WILLIE DEESHAWN	Д	90641 80633	\$16.1200 \$9.2100	APPOINTED APPOINTED	YES YES	03/09/09 03/09/09
BIFULCO	MICHAEL		81111	\$69561.0000	INCREASE	YES	03/09/09
BIFULCO	MICHAEL		81106	\$40899.0000	APPOINTED	NO	03/15/09
BLACK	EDWARD		80633	\$9.2100	APPOINTED	YES	03/09/09
BOOKER BOSSIO	MICHELLE HANNAH		80633 60422	\$9.2100 \$48119.0000	APPOINTED INCREASE	YES YES	03/13/09 06/15/08
BOWERS	LA-KEISH		10251	\$19.1600	APPOINTED	YES	03/16/09
BROCK	MARLIN		10124	\$44210.0000	DECREASE	YES	11/02/08
BROWN	BRENDA	17	91406	\$10.6800	APPOINTED	YES	04/03/08
BROWN BRYANT	TAWANA PARISHA	N L	80633 80633	\$9.2100 \$9.2100	APPOINTED APPOINTED	YES YES	03/16/09 03/20/09
BUNN	MARCIA		91406	\$11.1100	INCREASE	YES	03/09/09
BURGOS	PEDRO	J	90641	\$16.1200	APPOINTED	YES	03/09/09
BURNS	MATTHEW LINDA	M	06664	\$14.3300	APPOINTED	YES	01/12/09
CALDERON CALDERON	ROBERT		13615 91916	\$48000.0000 \$235.2000	INCREASE INCREASE	YES YES	03/15/09 03/08/09
CAMACHO	JOSE		80633	\$9.2100	APPOINTED	YES	03/19/09
CAMPBELL	COREY	0	90641	\$14.0200	APPOINTED	YES	03/11/09
CARBONARA CARTHA	NICHOLAS AJA	J T	90735 10251	\$26.5800 \$13.6100	APPOINTED APPOINTED	YES YES	03/09/09 03/15/09
CASH	FLORA	-	80633	\$9.2100	APPOINTED	YES	03/13/09
CHANCE	KIMBERLY	C	10251	\$37309.0000	RESIGNED	YES	07/13/08
CHEN	WEI-HOW	_	90641	\$14.0200	APPOINTED	YES	03/17/09
CHIARELLA CONCANNON	LAWRENCE LAUREN	S	90641 52406	\$32508.0000 \$13.0300	RESIGNED APPOINTED	YES YES	05/05/08 07/01/08
CORDERO	NELSON		13615	\$48000.0000	INCREASE	YES	03/15/09
CORDERO	NELSON		13620	\$41600.0000	APPOINTED	NO	03/15/09
CRAWFORD	VALENCIA	_	80633	\$9.2100	APPOINTED	YES	03/09/09
CRAWLEY CRUZ	JON MILAGROS	B R	80633 81111	\$9.2100 \$53293.0000	APPOINTED INCREASE	YES YES	03/20/09 03/15/09
DAMATO	ANTHONY	J	60421	\$37907.0000	RESIGNED	YES	03/17/09
DAN	CHAO	Y	13615	\$48000.0000	INCREASE	YES	03/15/09
DAN	CHAO	Y	13620	\$33233.0000	APPOINTED	NO	03/15/09
DE LOS REYES	RAQUEL	С	56058	\$68665.0000	RESIGNED	YES	03/15/09
DELGADO	HILDA	E	80633	\$9.2100	APPOINTED	YES	03/09/09
DEMPSEY-KARP DIXON	ANDREW NATALYA		60421 80633	\$32963.0000 \$9.2100	INCREASE APPOINTED	YES YES	03/15/09 03/13/09
DOW	CHRISTIN		80633	\$9.2100	APPOINTED	YES	03/20/09
DUMSER	JACQUELI		80633	\$9.2100	APPOINTED	YES	03/20/09
EDWARDS	ARENA	D	91406	\$10.2400	APPOINTED	YES	07/05/07
EDWARDS	SYBIL	M	91406	\$10.6800	APPOINTED	YES	04/01/08
FARMER	LATISHA		80633	\$9.2100	APPOINTED	YES	03/20/09
FELICIANO	ELIZABET		80633	\$9.2100	APPOINTED	YES	03/19/09
FELTON	SHAWN		91406	\$10.6800	APPOINTED	YES	06/30/08
FERNANDEZ	NOEMI		80633 80633	\$9.2100 \$8.8600	APPOINTED APPOINTED	YES YES	03/19/09 03/02/09
FIELDS FLORES	GEORGE MARGARIT		91406	\$10.6800	APPOINTED	YES	03/02/09
FRANCIS	DARLENE	A	91406	\$10.6800	APPOINTED	YES	06/01/08
FRANKLIN	DASHAWN		90641	\$16.1200	APPOINTED	YES	03/16/09
FREYTES	JOANNE		90641	\$29272.0000	DISMISSED	YES	03/22/09
FRICK	COLEMAN	M	81361	\$43621.0000	APPOINTED	YES	03/22/09
FRIDMAN	MARA	Z	91916	\$235.2000	DECREASE	YES	03/08/09
FRIDMAN	MARA	Z	90641	\$31023.0000	APPOINTED	YES	03/08/09
GAINES GARCIA	ROCHELLE		91406 91406	\$10.6800 \$10.6800	APPOINTED APPOINTED	YES	04/22/08 04/01/08
GARCIA GARCIA	CARIDAD MAURICIO	F	91406 81106	\$10.6800 \$38305.0000	INCREASE	YES YES	04/01/08
GARCIA	MAURICIO		90641	\$28146.0000	APPOINTED	YES	03/15/09
GETER	JASLYN		91406	\$10.6800	APPOINTED	YES	04/01/08
GILLEN	ARLENE		80633	\$9.2100	APPOINTED	YES	03/11/09
GOLUB GOMEZ	BETH	K A	56057 90641	\$40000.0000	APPOINTED APPOINTED	YES	03/22/09
GOODE	DENISE TAMEEKA	Α.	90641 80633	\$16.1200 \$9.2100	APPOINTED	YES YES	03/09/09 03/16/09
GOODMAN		т.	90641	\$14.0200	APPOINTED	YES	03/16/09

MICHAEL A 90641

SHONA

SHARON

M 91406

80633

GOODWIN

GORE

GORRA

\$10.6800

\$9.2100

\$16.1200

APPOINTED

APPOINTED

APPOINTED

cept Paper will be represents a new	released						azy-ma
GREAVES	DWIGHT	A	91915	\$42.4100	APPOINTED	YES	03/25/09
GROOMS	LATOYA		80633	\$9.2100	APPOINTED	YES	03/09/09
HAMILTON HAMLIN	SHANICE CORINTHI	M	80633 80633	\$9.2100 \$9.2100	APPOINTED APPOINTED	YES YES	03/20/09 03/18/09
HANDY	LAUREN	-	91406	\$10.6800	APPOINTED	YES	06/16/08
HARRISON	SHEILA		80633	\$8.8600	APPOINTED	YES	03/02/09
HARRISON HAWKINS	TASHA DERRICK	L	91406 80633	\$10.6800 \$8.8600	APPOINTED RESIGNED	YES YES	06/25/08 03/16/08
HAYNES	TAWANNA	_	10251	\$19.1600	APPOINTED	YES	03/16/09
HENDERSON HERNANDEZ	NOVELLE JOSE	M L	80633 81111	\$8.8600 \$61287.0000	APPOINTED INCREASE	YES YES	03/02/09 03/22/09
HERNANDEZ	JOSE	L	81106	\$44155.0000	APPOINTED	NO	03/22/09
HORUN HOUSTON	JOHN WENDY		60421 80633	\$18.0400 \$9.2100	APPOINTED APPOINTED	YES YES	03/18/09 03/16/09
HOWARD		C	80633	\$9.2100	APPOINTED	YES	03/13/09
HOWARD HUMPHREY	CHARLES ROMAINE	J E	90641 13615	\$14.0200 \$48000.0000	APPOINTED INCREASE	YES YES	03/16/09 03/15/09
HUMPHREY	ROMAINE	E	13620	\$33233.0000	APPOINTED	NO	03/15/09
JACYKEWYCZ JAMES	ADRIANA FRANCESC	м	10071 80633	\$73000.0000 \$9.2100	INCREASE APPOINTED	YES YES	03/15/09 03/16/09
JENNINGS	ISAAC		80633	\$9.2100	APPOINTED	YES	03/09/09
JOHNSON KALWARSKI	CHERYL KYLE	J	80633 22121	\$9.2100 \$42000.0000	APPOINTED APPOINTED	YES YES	03/16/09 03/18/09
KINNEY	ANABAHIA		52406	\$13.0300	APPOINTED	YES	07/01/08
KLEIN	ANDREW	G	81309	\$17.5300	APPOINTED	YES	03/09/09
KOLTOWICH KUMAR	CHRISTOP NIKHIL		90641 60421	\$14.0200 \$18.0400	APPOINTED APPOINTED	YES YES	03/16/09 03/18/09
LABOY	EVELYN		80633	\$9.2100	APPOINTED	YES	03/19/09
LAPPIN	ANTHONY	_	90641	\$14.0200	APPOINTED	YES	03/16/09
LAUREANO LAWSON	JAIME CAROLYN	E	90641 80633	\$14.0200 \$8.8600	APPOINTED APPOINTED	YES YES	03/16/09 03/02/09
LEVIT	MARK		81106	\$40728.0000	DECREASE	YES	03/17/09
LEVY	ELANA	C	10124	\$47883.0000	RESIGNED	YES	12/09/08
LEWIS LITTLES	ANN-MARI LANISHA	s	80633 80633	\$9.2100 \$9.2100	APPOINTED APPOINTED	YES YES	03/16/09 03/09/09
LOCKETT	CHARLES	5	90641	\$15.5100	INCREASE	YES	05/28/08
LOGAN	DAVID		90641	\$14.0200	APPOINTED	YES	03/12/09
LOPEZ LOPEZ	KATHY RICHARD		91406 80633	\$10.6800 \$9.2100	APPOINTED APPOINTED	YES YES	04/22/08 03/09/09
MAGLIOCCO	PATRICIA		81111	\$61287.0000	INCREASE	YES	03/03/03
MCBETH	YOLANDA	F	80633	\$9.2100	APPOINTED	YES	03/19/09
MCCORD MCCOY	ANTOINET JOHN	С	80633 56058	\$9.2100 \$58000.0000	APPOINTED INCREASE	YES YES	03/16/09 03/15/09
MCCULLOUGH	GLENN	A	91406	\$10.6800	APPOINTED	YES	04/07/08
MCKENZIE	SHARKIM	D	80633	\$9.2100	APPOINTED	YES	03/19/09
MCLEAN MCNEIL	KEISHA IISHA	A	80633 91406	\$8.8600 \$11.1100	APPOINTED INCREASE	YES YES	03/02/09 03/16/09
MEAGHER	MATTHEW		12627	\$71237.0000	RETIRED	NO	03/16/09
MEDINA MIDDLETON	ALTAGRAC		90641	\$14.0200	APPOINTED	YES	03/09/09
MIDDLETON MILLER	CHERISMA CRAIG	L	91406 90641	\$10.6800 \$14.0200	APPOINTED APPOINTED	YES YES	05/19/08 03/09/09
MOLLEY MOORE	EZI LAKESHIA	M	81309	\$17.5300	APPOINTED APPOINTED	YES	03/09/09 03/09/09
MORSE	KENNETH	P	80633 13615	\$9.2100 \$48000.0000	DECREASE	YES YES	03/03/03
MURPHY	MARION	7.7	06664	\$14.9000	APPOINTED	YES	03/17/09
MYUNG NAU	YUNG WILNER	K	90641 13615	\$14.0200 \$48000.0000	APPOINTED INCREASE	YES YES	03/16/09 03/15/09
NORRIS	VIOLA	L	80633	\$9.2100	APPOINTED	YES	03/16/09
NYIRADI O'GRADY	ANDREA	F	60421	\$32963.0000	INCREASE	YES	03/15/09 03/16/09
OCASIO	THOMAS DAVID	-	91915 81309	\$42.4100 \$17.5300	APPOINTED APPOINTED	YES YES	03/16/09
ONEILL	LANCE	J	60421	\$31695.0000	RESIGNED	YES	01/18/09
OROZCO ORTIZ	IRVING CARLOS	J	90641 91406	\$33662.0000 \$10.6800	APPOINTED APPOINTED	YES YES	03/18/09 04/01/08
PACHECO	PABLO	Ü	90641	\$16.1200	APPOINTED	YES	03/16/09
PAGANO	GABRIEL		60421	\$18.0400	APPOINTED	YES	03/18/09
PALAGONIA PALAGONIA	JOSEPH JOSEPH	E E	91916 90698	\$235.2000 \$193.2800	INCREASE APPOINTED	YES NO	03/08/09 03/08/09
PELZER	ARTHUR	_	80633	\$8.8600	APPOINTED	YES	03/02/09
PEOPLES	CRYSTAL		80633	\$9.2100	APPOINTED	YES	03/13/09
PEREZ PIMENTEL	MANUEL GENESIS		34201 91406	\$43348.0000 \$10.6800	APPOINTED APPOINTED	YES YES	03/22/09 04/04/08
PRADO	YOLANDA		80633	\$8.8600	APPOINTED	YES	03/02/09
PRICE	KAREN	A	80633	\$9.2100	APPOINTED	YES	03/11/09
PRITCHETT PURVIS	RAY KIMBERLY	D	90641 80633	\$14.0200 \$8.8600	APPOINTED APPOINTED	YES YES	03/09/09 03/02/09
RAMIREZ	DANNY	A	90641	\$14.0200	APPOINTED	YES	03/16/09
RAOVFOGEL	ARIEL	S	52406	\$12.5300	APPOINTED	YES	07/01/08
REID REID	BERNADET RODNEY	L	06664 52406	\$14.9000 \$13.0300	RESIGNED APPOINTED	YES YES	03/07/09 07/01/08
REYES	ARLENE		80633	\$9.2100	APPOINTED	YES	03/13/09
RICHEY RIVERA	MONIQUE JOSEPH	м	80633 80633	\$8.8600 \$9.2100	APPOINTED APPOINTED	YES YES	03/02/09 03/09/09
RIVERA	LUIS	м	90641	\$14.0200	APPOINTED	YES	03/03/03
RIVERA	SABRINA		80633	\$9.2100	APPOINTED	YES	03/09/09
RIVERA JR ROBERTS	WILLIAM TAWANNA	F	90698 80633	\$186.0000 \$9.2100	DISMISSED APPOINTED	YES YES	03/22/09 03/16/09
ROBINSON	LATISHA	F	80633	\$9.2100	APPOINTED	YES	03/13/09
RODGERS	PATRICK		34201	\$42000.0000	APPOINTED	YES	03/15/09
RODRIGUEZ RODRIGUEZ	JOSLYN MARGARIT	E	90641 80633	\$14.0200 \$9.2100	APPOINTED APPOINTED	YES YES	03/17/09 03/09/09
ROMAN	JOSE		80633	\$9.2100	APPOINTED	YES	03/03/03
ROSS	DARAH	A	56058	\$64480.0000	RESIGNED	YES	03/11/08
ROSS ROSS	DONNA LATOSHA	С	80633 80633	\$9.2100 \$9.2100	APPOINTED APPOINTED	YES YES	03/09/09 03/09/09
RUBIN	ZACHARY	J	60421	\$18.0400	APPOINTED	YES	03/09/09
SAFATLE	FARES		81106	\$44051.0000	INCREASE	YES	03/15/09
SAFATLE SAMA	FARES ANTHONY	J	90641 56057	\$34315.0000 \$48500.0000	APPOINTED APPOINTED	YES YES	03/15/09 03/12/09
SAMUELSEN	JANIS	-	60422	\$50690.0000	INCREASE	YES	03/12/09
SANTIAGO	MADELINE		80633	\$9.2100	APPOINTED	YES	03/19/09
SANTOS SHARP	PACIFICO JOSEPH	S	34201 91406	\$42000.0000 \$10.2400	APPOINTED INCREASE	YES YES	03/15/09 04/01/07
SHARP	WILLIAM		22427	\$81120.0000	INCREASE	YES	04/01/07
SHUTTE	WILLIAM		34202	\$73108.0000	APPOINTED	NO	03/15/09
SIMMONS SIMMONS	APRIL ROBERT	L L	52406 91406	\$12.5300 \$14.4000	APPOINTED APPOINTED	YES YES	06/30/08 06/11/08

SMITH BARBARA A 91406 \$10. SMITH BENJAMIN R 21306 \$42000. SMITH HENRY 90641 \$14. SMITH KATHERIN I 12749 \$39297. SMITH RASHALEE 90641 \$14. SOREY GIA G 80633 \$9. SORRENTO SALVATOR 34202 \$55000. SPEARMAN KENYA J 80633 \$9. SPOFFORD MICHAEL D 12202 \$41957. SPOFFORD MICHAEL D 12200 \$32681. SUMMERS EARNEST 80633 \$9. SWANN THOMAS J 91406 \$12. SYMONS MATTHEW H 10072 \$77000. TELEISHA THOMAS E 91873 \$73080.	0000 APPOINTED YES 03/23/09 CHRISTIANSEN RG 2000 APPOINTED YES 03/16/09 DAYANANDA SG 000 TERMINATED NO 03/22/09 GREGOREK KZ 2000 APPOINTED YES 03/11/09 HARRIS AI 100 APPOINTED YES 03/12/09 HART SZ 000 APPOINTED YES 03/22/09 HO JI 100 APPOINTED YES 03/09/09 HOLLIS JG
SMITH HENRY 90641 \$14. SMITH KATHERIN 1 12749 \$39297. SMITH RASHALEE 90641 \$14. SOREY GIA G 80633 \$9. SORRENTO SALVATOR 34202 \$55000. SPEARMAN KENYA J 80633 \$9. SPOFFORD MICHAEL D 12202 \$41957. SPOFFORD MICHAEL D 12200 \$32681. SUMMERS EARNEST 80633 \$9. SWANN THOMAS J 91406 \$12. SYMONS MATTHEW H 10072 \$77000	200 APPOINTED YES 03/16/09 DAYANANDA SC 000 TERMINATED NO 03/22/09 GREGOREK KZ 200 APPOINTED YES 03/11/09 HARRIS AI 100 APPOINTED YES 03/12/09 HART SZ 000 APPOINTED YES 03/22/09 HO JI 100 APPOINTED YES 03/09/09 HOLLIS JC
SMITH RASHALEE 90641 \$14. SOREY GIA G 80633 \$9. SORRENTO SALVATOR 34202 \$55000. SPEARMAN KENYA J 80633 \$9. SPOFFORD MICHAEL D 12202 \$41957. SPOFFORD MICHAEL D 12200 \$32681. SUMMERS EARNEST 80633 \$9. SWANN THOMAS J 91406 \$12. SYMONS MATTHEW H 10072 \$77000	200 APPOINTED YES 03/11/09 HARRIS AI 100 APPOINTED YES 03/12/09 HART SI 000 APPOINTED YES 03/22/09 HO JI 100 APPOINTED YES 03/09/09 HOLLIS JC
SOREY GIA G 80633 \$9. SORRENTO SALVATOR 34202 \$55000. SPEARMAN KENYA J 80633 \$9. SPOFFORD MICHAEL D 12202 \$41957. SPOFFORD MICHAEL D 12200 \$32681. SUMMERS EARNEST 80633 \$9. SWANN THOMAS J 91406 \$12. SYMONS MATTHEW H 10072 \$77000	100 APPOINTED YES 03/12/09 HART SA 000 APPOINTED YES 03/22/09 HO JI 100 APPOINTED YES 03/09/09 HOLLIS JC
SPEARMAN KENYA J 80633 \$9. SPOFFORD MICHAEL D 12202 \$41957. SPOFFORD MICHAEL D 12200 \$32681. SUMMERS EARNEST 80633 \$9. SWANN THOMAS J 91406 \$12. SYMONS MATTHEW H 10072 \$77000.	100 APPOINTED YES 03/09/09 HOLLIS JO
SPOFFORD MICHAEL D 12202 \$41957. SPOFFORD MICHAEL D 12200 \$32681. SUMMERS EARNEST 80633 \$9. SWANN THOMAS J 91406 \$12. SYMONS MATTHEW H 10072 \$77000.	· · · · ·
SUMMERS EARNEST 80633 \$9. SWANN THOMAS J 91406 \$12. SYMONS MATTHEW H 10072 \$77000.	· · ·
SYMONS MATTHEW H 10072 \$77000.	
•	
•	000 APPOINTED NO 03/15/09 POMBO MG
FENISA MALAK 34202 \$55000. FERDEMAN MICHAEL 91406 \$10.	
THOMAS PATRINA 80633 \$9.	100 APPOINTED YES 03/13/09 ROSENBERG CA
THOMPSON FELICIA 91406 \$10. THOMPSON SHADEENAS 91406 \$10.	
TIWARI DRU 91406 \$10.	· · · · ·
UJKAJ FATBARDH 10124 \$42510. VALENTIN MARITZA 90641 \$16.	· · · · ·
VAZQUEZ FRANCES 91406 \$10. VEREEN AKEEN A 90641 \$14.	
WEN ANDREW 13615 \$48000.	000 INCREASE YES 03/15/09 ZAYAS H
WEST ORLANDO 91406 \$10. WHITE BARONICA A 10251 \$46498.	· · ·
WHITE VERZIL 80633 \$9.	100 APPOINTED YES 03/13/09
WHITEHEAD ANDREA M 80633 \$9. WIGFALL CHARLES 90641 \$14.	
WIGGINS APRIL A 80633 \$9.	
WIGGINS TRACEY D 80633 \$9. WILLIAMS YONETTE 80633 \$9.	100 APPOINTED YES 03/19/09 MINAYA I
WILSON JULIUS 90641 \$16. YOUNG LISA 80633 \$9.	Смарт ст
	STANCU AI SUFIAN AI
DEPT. OF DESIGN & FOR PERIOD ENDIN	ONSTRUCTION
TITLE NIME NIM CALADY	ACTION DOON BEE DAME
NAME NUM SALARY DODSON SYBIL R 10022 \$95473.	
HARRISON BRIAN 10209 \$10. MANNAPOVA NADIRE 20118 \$43931.	000 APPOINTED YES 03/15/09 BUTTO DE
MADIRE 20110 \$43931.	JOHNSON RI SCALISE AI
DEPT OF INFO TECHN FOR PERIOD ENDIN	LOGY & TELE TRICARICO DO
TITLE NAME NUM SALARY	ACTION PROV EFF DATE
	ACTION PROV EFF DATE
BERRIOS YECENIA 10260 \$29581. CANELA JR DOMINGO A 20246 \$59400.	000 APPOINTED YES 03/15/09 NAME
CAPRON CHRISTEN M 10260 \$29581.	000 APPOINTED YES 03/15/09 MOSTON JA
CEVALLOS SANDRA 13632 \$43. DE LOS REYES RAQUEL C 10025 \$78000.	000 APPOINTED YES 03/15/09 WITTEN M
DRAYTON BETTY G 10025 \$57000. FLYNN DEIRDRE C 82984 \$135000.	· · · •
GUIDONE ANDREW J 60621 \$54662. GUSTARD CYNTHIA L 10260 \$29581.	
HARRIS III DREXEL B 10260 \$29581.	000 APPOINTED YES 03/15/09 NAME
HESLOP JHEANELL J 10260 \$29581. JAIN POOJA 10050 \$97000.	111 01111111111111111111111111111111111
KIRNBAUER MARK A 10025 \$85000. LOYOLA TAMARO JUAN I 10260 \$29581.	
MARQUISS JENNI L 13693 \$113515. MCKINNEY MONIQUE 10260 \$29581.	
MORGAN DANISA Y 10260 \$29581.	000 APPOINTED YES 03/15/09 SPOTA K
NGUYEN ANH-TUAN 13631 \$81091.	000 RESIGNED YES 04/10/08
ORTIZ JR EDWARD 10260 \$33406. PALMER ANNA M 10260 \$33665.	000 RESIGNED YES 03/13/09
RAJENDRAN ANBARASI 10050 \$80000. RICE ALEXANDR V 10260 \$29581.	000 APPOINTED YES 03/15/09 NAME
ROSNER SHELLEY 10260 \$29581. STEVENS JOANN 10260 \$29581.	000 RESIGNED YES 03/19/09
STRAKER TIA S 10260 \$29581. TANNER BRUNETTA 10260 \$29581.	
TAURO SUDHIR L 10050 \$107250. WALCOTT NIEKIVA R 60888 \$27349.	
ZUCCO JOSEPH 13622 \$74190.	LATE NOT
DEPT OF RECORDS & FOR PERIOD ENDIN	NI O BERVICE
NAME TITLE NAME NUM SALARY	ACTION PROV EFF DATE
BRANCH PATRICIA J 56056 \$14. CONSUMER AF	ATDG
FOR PERIOD ENDIN	C)H'H'IC;H; C)H' 'I
NAME NUM SALARY	ACTION PROV EFF DATE ■ INTENT TO AWARD
CARLINER JOLE 12626 \$50328. GALLAGHER SEAN 10605 \$33928.	`. `. \
GEKHTIN LILIANNA 12627 \$70000. TRUBMAN LEONID 33996 \$60294.	000 APPOINTED YES 03/17/09 INDIGENT CRIM
•	AI 5.00 F.W. – PIN# 00210DMPS2
DEPT OF CITYWIDE FOR PERIOD ENDIN	04/03/09 PIN# 00210DMPS2
TITLE	PIN# 00210DMPS2 PIN# 00210DMPS2
NAME NUM SALARY	ACTION PROV EFF DATE PIN# 00210DMPS2
ARMSTRONG STEWART G 56057 \$29882.	000 APPOINTED YES 03/15/09
ARMSTRONG STEWART G 56057 \$29882. CURRY DONALD A 90644 \$27065. CURRY ERIC L 90644 \$27065.	000 RESIGNED NO 04/27/08 existing providers for a property of the contract of
CURRY DONALD A 90644 \$27065. CURRY ERIC L 90644 \$27065. DIGANCI ANTONELL 10251 \$43463.	
CURRY DONALD A 90644 \$27065. CURRY ERIC L 90644 \$27065. DIGANCI ANTONELL 10251 \$43463. DRAYTON NATAKI 10251 \$28500. FOY ELROY 90644 \$29928.	000 APPOINTED YES 12/14/08 each contract will b
CURRY DONALD A 90644 \$27065. CURRY ERIC L 90644 \$27065. DIGANCI ANTONELL 10251 \$43463. DRAYTON NATAKI 10251 \$28500. FOY ELROY 90644 \$29928. SRAHAM THOMAS A 91628 \$342. HOSFORD THOMAS F 91628 \$342.	000 APPOINTED YES 12/14/08 each contract will b 000 INCREASE NO 03/15/09 dollar amounts for 6 000 RETIRED NO 02/05/09
CURRY DONALD A 90644 \$27065. CURRY ERIC L 90644 \$27065. DIGANCI ANTONELL 10251 \$43463. DRAYTON NATAKI 10251 \$28500. FOY ELROY 90644 \$29928. SRAHAM THOMAS A 91628 \$342. HOSFORD THOMAS P 91628 \$342. TIMENEZ MIGUEL A 90644 \$27065. KUBA MAX 90644 \$34829.	000 APPOINTED YES 12/14/08 each contract will b 000 INCREASE NO 03/15/09 dollar amounts for e 000 RETIRED NO 02/05/09 000 APPOINTED YES 03/15/09 Brooklyn Defender 000 APPOINTED YES 03/15/09 One of the contract will b
CURRY DONALD A 90644 \$27065. CURRY ERIC L 90644 \$27065. DIGANCI ANTONELL 10251 \$43463. DRAYTON NATAKI 10251 \$28500. FOY ELROY 90644 \$29928. SRAHAM THOMAS A 91628 \$342. JIMENEZ MIGUEL A 90644 \$27065. KUBA MAX 90644 \$34829. MARTIN CHRISTOP J 10050 \$83000. MCCLINTOCK CLAUDINE J 10251 \$13.	APPOINTED YES 12/14/08 each contract will be
CURRY DONALD A 90644 \$27065. CURRY ERIC I 90644 \$27065. DIGANCI ANTONELL 10251 \$43463. DRAYTON NATAKI 10251 \$28500. FOY ELROY 90644 \$29928. SRAHAM THOMAS A 91628 \$342. SITMENEZ MIGUEL A 90644 \$27065. KUBA MAX 90644 \$34829. MARTIN CHRISTOP J 10050 \$83000. MCCLINTOCK CLAUDINE J 10251 \$13. MCKENNA BERNARD J 34176 \$44833	APPOINTED YES 12/14/08 each contract will be
CURRY DONALD A 90644 \$27065. CURRY ERIC L 90644 \$27065. DIGANCI ANTONELL 10251 \$43463. DRAYTON NATAKI 10251 \$28500. FOY ELROY 90644 \$29928. SRAHAM THOMAS A 91628 \$342. HOSFORD THOMAS P 91628 \$342. JUMENEZ MIGUEL A 90644 \$27065. KUBA MAX 90644 \$34829. MARTIN CHRISTOP J 10050 \$83000. MCKENNA BERNARD J 34176 \$44833. WEISSER ALISON J 95005 \$108890. ORTIZ LETTY 90644 \$27065.	APPOINTED YES 12/14/08 each contract will be dollar amounts for each c
CURRY DONALD A 90644 \$27065. CURRY ERIC I 90644 \$27065. DIGANCI ANTONELL 10251 \$43463. DRAYTON NATAKI 10251 \$28500. COY ELROY 90644 \$29928. SRAHAM THOMAS A 91628 \$342. STIMENEZ MIGUEL A 90644 \$27065. KUBA MAX 90644 \$34829. MARTIN CHRISTOP J 10050 \$83000. MCCLINTOCK CLAUDINE J 10251 \$13. MCKENNA BERNARD J 34176 \$44833. WEISSER ALISON J 95005 \$108890. ORTIZ LETTY 90644 \$27065. REID DOMINIQU D 10209 \$9.	APPOINTED YES 12/14/08 each contract will be dollar amounts for each c
CURRY DONALD A 90644 \$27065. CURRY ERIC L 90644 \$27065. DIGANCI ANTONELL 10251 \$43463. DRAYTON NATAKI 10251 \$28500. FOY ELROY 90644 \$29928. SRAHAM THOMAS A 91628 \$342. HOSFORD THOMAS P 91628 \$342. JIMENEZ MIGUEL A 90644 \$27065. KUBA MAX 90644 \$34829. MARTIN CHRISTOP J 10050 \$83000. MCCLINTOCK CLAUDINE J 10251 \$13. MCKENNA BERNARD J 34176 \$44833. NEISSER ALISON J 95005 \$108890. DRITZ LETTY 90644 \$27065. PERASEVIC ISO 90644 \$27065. REID DOMINIQU D 10209 \$9. R	APPOINTED YES 12/14/08 each contract will be dollar amounts for each c
CURRY DONALD A 90644 \$27065. CURRY ERIC L 90644 \$27065. DIGANCI ANTONELL 10251 \$43463. DRAYTON NATAKI 10251 \$28500. FOY ELROY 90644 \$29928. SRAHAM THOMAS A 91628 \$342. HOSFORD THOMAS P 91628 \$342. JUMENEZ MIGUEL A 90644 \$27065. KUBA MAX 90644 \$34829. MARTIN CHRISTOP J 10050 \$83000. MCCLINTOCK CLAUDINE J 10251 \$13. MCCLINTOCK CLAUDINE J 34176 \$44833. NEISSER ALISON J 95005 \$108890. DRTIZ LETTY 90644 \$27065. PERASEVIC ISO 90644 \$27065. REID DOMINIQU D 10209 \$9. <	APPOINTED YES 12/14/08 each contract will be dollar amounts for each c
CURRY DONALD A 90644 \$27065. CURRY ERIC L 90644 \$27065. DIGANCI ANTONELL 10251 \$43463. DRAYTON NATAKI 10251 \$28500. FOY ELROY 90644 \$29928. SRAHAM THOMAS A 91628 \$342. HOSFORD THOMAS P 91628 \$342. JIMENEZ MIGUEL A 90644 \$27065. KUBA MAX 90644 \$34829. MARTIN CHRISTOP J 10050 \$83000. MCCLINTOCK CLAUDINE J 10251 \$13. MCKENNA BERNARD J 34176 \$44833. NEISSER ALISON J 95005 \$108890. ORTIZ LETTY 90644 \$27065. PERASEVIC ISO 90644 \$27065. REID DOMINIQU D 10209 \$9. R	APPOINTED YES 12/14/08 each contract will be dollar amounts for each c

TITLE

NUM

56056

56056

56057

LAQUESIA J

D

IVAN

PAULA

SALARY

\$21.7300

\$27640.0000

\$37584.0000

ACTION

APPOINTED

APPOINTED

APPOINTED

PROV

YES

YES

YES

EFF DATE

03/15/09

03/24/09

03/15/09

NAME

ANGUIANO

BEDOYA

BENIGNO

	ROBERT	~					
DAYANANDA GREGOREK		G	10025	\$107000.0000	RESIGNED	YES	03/14/0
GREGOREK	SOUMYALA		30114	\$81500.0000	RESIGNED	YES	03/15/0
	KAROLINA		56056	\$30000.0000	APPOINTED	YES	03/15/0
HARRIS	ANNE	D	56057	\$36225.0000	RESIGNED	YES	07/24/0
HART	SARAH	М	56057	\$41548.0000	RESIGNED	YES	08/10/0
но	JESSICA		56058	\$55000.0000	APPOINTED	YES	03/15/0
HOLLIS	JONATHAN	F	56057	\$22.7400	RESIGNED	YES	04/13/0
KHADJEHTURIAN	TINA	•	56057	\$42173.0000	RESIGNED	YES	09/10/0
	MONICA	G	56057	\$21.9000	RESIGNED	YES	11/21/0
		G					
LOUIS - CHARLES			56057	\$36225.0000	RESIGNED	YES	01/21/0
PAREMOUD	JANA		56057	\$34696.0000	RESIGNED	YES	08/24/0
	MICHAEL		56058	\$67600.0000	RESIGNED	YES	05/25/0
POMBO	MONICA		56058	\$48807.0000	RESIGNED	YES	03/27/0
RILEY	CHRISTOP	M	56057	\$22.7300	RESIGNED	YES	03/13/0
RODRIGUEZ	GABRIELL	C	56058	\$46236.0000	RESIGNED	YES	12/21/0
ROSENBERG	CARI	S	56057	\$37967.0000	RESIGNED	YES	07/25/0
RUSH	JESSICA	M	56057	\$36225.0000	RESIGNED	YES	03/14/0
RYAN	TIMOTHY	J	56057	\$36225.0000	RESIGNED	YES	01/06/0
SALOME	JENNIFER		56057	\$34496.0000	RESIGNED	YES	12/31/0
	MIRA	R	56057	\$41548.0000	RESIGNED	YES	10/28/0
		R					08/22/0
	ANDREW		56057	\$49300.0000	RESIGNED	YES	
	LISA	A	56057	\$36225.0000	RESIGNED	YES	08/14/0
	ANDREW	A	30114	\$86500.0000	RESIGNED	YES	03/15/0
ZAYAS	HILDA	E	56056	\$30000.0000	APPOINTED	YES	03/24/0
				DISTRICT ATTORNE IOD ENDING 04/03			
			TITLE				
NAME		_	NUM	SALARY	ACTION	PROV	EFF DAT
HOSIN	AHMED		30830	\$48032.0000	RESIGNED	YES	03/22/0
MINAYA	ISRAEL		52406	\$24756.0000	APPOINTED	YES	03/15/0
MURANELLI, JR.	JAMES		56057	\$32321.0000	APPOINTED	YES	03/22/0
SMART	STEPHANI	R	10124	\$49685.0000	APPOINTED	NO	09/02/0
STANCU	ANTONETT		30114	\$63500.0000	RESIGNED	YES	03/20/0
SUFIAN	ANDREW	В	56056	\$15.0200	APPOINTED	YES	03/25/0
		D		ATTORNEY KINGS O			
NAME			NUM	SALARY	ACTION	PROV	EFF DAT
	DIANE		10124	\$57541.0000	RETIRED	YES	03/15/0
	DIANE		10252	\$21468.0000	RETIRED	NO	03/15/0
JOHNSON	REBECCA	С	52613	\$50072.0000	RESIGNED	YES	03/12/0
SCALISE	ANTOINET	M	52613	\$44381.0000	RESIGNED	NO	03/19/0
TRICARICO	DONNA	L	30832	\$75130.0000	RETIRED	YES	03/15/0
		D		ATTORNEY QNS COU			
NAME			TITLE NUM	SALARY	ACTION	PROV	EFF DAT
MOSTON	JASON	K	56057	\$32320.0000	APPOINTED	YES	03/24/0
PRICHER	CHERYL	D	56057	\$32448.0000	RESIGNED	YES	03/15/0
	MICHELLE			\$54000.0000	INCREASE	YES	03/15/0
		D	FOR PER	ATTORNEY RICHMON			
NAME BRUNO	BEATA	_	TITLE NUM 56057	<u>SALARY</u> \$37169.0000	ACTION APPOINTED	PROV YES	EFF DAT
		D	ISTRICT	ATTORNEY-SPECIAI	NARC		23, 13, (
			TITLE	IOD ENDING 04/03			
NAME CDOTA	W A THUD WAY		NUM 20114	SALARY	ACTION	PROV	EFF DAT
SPOTA	KATHRYN	M		\$77000.0000 ADMINISTRATOR-KI IOD ENDING 04/03		YES	03/25/0
			TITLE	g111D#) CITTOT	DF	
YS ME							EFF DAT
NAME GESZDORF	PETER		<u>NUM</u> 56056	<u>SALARY</u> \$31535.0000	ACTION DISMISSED	<u>PROV</u> NO	05/06/0

ICE

THE MAYOR

CE COORDINATOR'S OFFICE

 $Human/Client\ Service$

MINAL DEFENSE SERVICES – Negotiated Acquisition – DUE 05-07-09

255 - Brooklyn Defender Services

256 - Queens Law Associates 258 - The Bronx Defenders

259 - New York County Defender Services

260 - Battiste, Aronowsky and Suchow

ice Coordinator's Office ("CJC") intends to enter into negotiations with the for the provision of indigent criminal defense services citywide. The term of be from 7/1/09 to 6/30/10. There will be no options to renew. The contract each of the proposed contracts is listed below as follows:

Services - \$5,790,775 ciates - \$4,948,498 ers - \$4,885,140

Defender Services - \$6,260,139

ky and Suchow - \$2,808,720

Section 3-01(d)(1)(iv) of the Procurement Policy Board Rules ("PPB"), CJC negotiated acquisition process to extend the terms of the subject contracts uly 1, 2009 to June 30, 2010, and hence will negotiate with the existing rendors interested in responding to a future solicitation for these services, either in writing to the address listed or via e-mail to the e-mail address

 $\it Use the following address unless otherwise specified in notice, to secure, examine or submit$ bid/proposal documents, vendor pre-qualification and other forms; specifications/blueprints; other information; and for opening and reading of bids at date and time specified above. Mayor's Office, 1 Centre Street, Room 1012, New York, NY 10007. Monique Davis (212) 788-6810, mdavis@cityhall.nyc.gov