THE CITY RECORD.

OFFICIAL JOURNAL.

Vol. XXVI.

NEW YORK, MONDAY, FEBRUARY 7, 1898.

NUMBER 7,527.



DEPARTMENT OF HIGHWAYS.

DEPARTMENT OF HIGHWAYS, COMMISSIONER'S OFFICE, No. 150 NASSAU STREET, NEW YORK, February 1, 1898.

WILLIAM A. BUTLER, Esq., Supervisor of the City Record;

DEAR SIR-In accordance with the provisions of section 1546, chapter 378 of the Laws of 1897, I transmit herewith a report of the transactions of the Department of Highways for the week ending January 22, 1898.

Respectfully,

W. N. SHANNON, Deputy Commissioner of Highways.

			Boroughs,		
	MANHATTAN	BRONX.	BROOKLYN.	QUEENS.	RICHMOND
Public Moneys received during the Week.					
For restoring and repairs, openings and repairs, openings	\$166 00	\$10 00 26 00	\$285 00		
For redemption of obstructions seized	21 00				
For vault permits	1,009 92				
For shed permits	20 00	••••••		,,,,,,,	
Total	\$3,238 42	\$36 00	\$325 00		
Permits Issued.					
Permits to open streets, to tap water-pipes	****	12	22		
Permits to open streets, to repair water connections	32	6	41		2
Permits to open streets, to make sewer connections		28	9		4
Permits to open streets, to repair sewer connections		2	11		
Permits to place building material on streets	56	19	9		1
Permits to construct street vaults	2			******	
Permits, special and miscellaneous	17	16	99		11
Permits to construct sheds	4	****			******
Permits, erect awnings			3		
Permits, cross sidewalks		8	14	******	
Obstructions Removed.					-
Obstructions removed from various streets and avenues	11		39		
Repairs to Pavement.					
Square yards of pavement repaired	6,300	481/2	240		

Statement of Laboring Force Employed in the Department of Highways During Week Ending January 22, 1898.

									В	OROL	GHS									
	MA	NHA	TTA	N.		BRO	NX.		В	ROO	KLY	N.		QUE	ENS		R	ICH	ION	D.
NATURE OF WORK.	Mechanics.	Laborers.	Teams.	Carts.																
Repaying and renewal of pavements	200	231	5	77	1	2		1	31	48	15	2					TS.			rs.
Boulevards, roads and avenues, amaintenance of	45	60	19	7	6	131	3										; hours.			5 hours.
Roads, streets and avenues	2	5	3					•		3	3	1		••	••		205			401/2
'Total	247	296	27	84	7	133	3	1	31	51	18	3	-		-					

COMMISSIONERS OF THE SINKING FUND OF THE CITY OF NEW YORK.

Proceedings of the Commissioners of the Sinking Fund at a Meeting held at the Mayor's Office at II o'clock A. M., on Tuesday, December 28, 1897.

Present-William L. Strong, Mayor; John W. Goff, Recorder; Ashbel P. Fitch, Comptroller, and Anson G. McCook, Chamberlain.

The minutes of the meetings held on November 27 and 29, and December 6, 20 and 22, 1897, were read and approved.

The following communication was received from the Board of Fire Commissioners for lease of premises No. 2801 Third avenue:

HEADQUARTERS FIRE DEPARTMENT, December 22, 1897.

The Honorable Commissioners of the Sinking Fund:
GENTLEMEN—I have the honor to request extension of the lease of the lot in rear of the house of Engine Company No. 41 of this Department, No. 2801 North Third avenue, owner Emma Henneberger, from January 1 next, for one year, with the privilege of renewal for one year more at the rate now paid, \$75 per annum.

Very respectfully, JAMES R. SHEFFIELD, President.

Whereupon the Comptroller offered the following:

Resolved, That the Comptroller be and is hereby authorized to renew the lease of the premises in the rear of the house of Engine Company No. 41 of the Fire Department, No. 2801 North Third avenue, for a period of one year from January 1, 1838, with the privilege of a further renewal of one year at the same rental now paid, i. e., seventy-five dollars (\$75) per annum.

Which was unanimously adopted.

The following communication was received from the Armory Board:

BOARD OF ARMORY COMMISSIONERS, December 20, 1897.

To the Honorable the Commissioners of the Sinking Fund:

GENTLEMEN—At a meeting of the Armory Board held this day the following was adopted:

Resolved, That, with the concurrence of the Commissioners of the Sinking Fund, the Comptroller be requested to renew for one year the lease of the premises now occupied by the First Battery, National Guard, New York, located at Nos. 334 to 340 West Forty-fifth street, owned by Catherine Schmuck, at an annual rental of two thousand seven hundred and fifty dollars (\$2,750). Respectfully,
E. P. BARKER, Secretary.

Whereupon the Comptroller offered the following:

Resolved, That the Commissioners of the Sinking Fund hereby concur in the resolution of the Armory Board, adopted December 20, requesting a renewal for one year of the lease of the premises now occupied by the First Battery, National Guard, New York, located at Nos. 334 to 340 West Forty-fifth street, owned by Catherine Schmuck, at an annual rental of two thousand seven hundred and fifty dollars (\$2,750), and that the Comptroller be and is hereby authorized to renew the same. Which was unanimously adopted.

The following communication was received from the Armory Board:

BOARD OF ARMORY COMMISSIONERS, December 20, 1897.

To the Honorable the Commissioners of the Sinking Fund:
GENTLEMEN—At a meeting of the Armory Board held this day the following was adopted:
Resolved, That the salary of Lewis M. Sweet, Stenographer and Typewriter, be fixed at fifteen hundred dollars (\$1,500) per year, and that the Commissioners of the Sinking Fund be requested to

Respectfully, E. P. BARKER, Secretary.

Whereupon the Comptroller offered the following:

Resolved, That, as requested by the Armory Board in a resolution adopted at a meeting held December 20, which is as follows:

Resolved, That the salary of Lewis M. Sweet, Stenographer and Typewriter, be fixed at fifteen hundred dollars (\$1,500) per year, and that the Commissioners of the Sinking Fund be requested to

The Commissioners of the Sinking Fund hereby concur in the same.

Which was unanimously adopted.

The following communication was received from the Armory Board:

BOARD OF ARMORY COMMISSIONERS,)

December 21, 1897.

To the Honorable the Commissioners of the Sinking Fund:

SIRS—At a meeting of the Armory Board, held on the 20th instant, the following was adopted:
Resolved, That the Comptroller be authorized to pay to E. T. Birdsall, electrical engineer, the sum of seven hundred and fifty dollars, as per accompanying voucher, on account for professional services for wiring and furnishing fixtures, connections, etc., for the Seventh Regiment Armory Building, and that the Commissioners of the Sinking Fund be requested to concur in the

The voucher is herewith transmitted.

Respectfully, E.P. BARKER, Secretary.

Whereupon the Comptroller offered the following:

Resolved, That the Comptroller be and is hereby authorized to pay to E. T. Birdsall, electrical engineer, the sum of seven hundred and fifty dollars (\$750) on account of professional services rendered in connection with the contract for wiring, fixtures, etc., for the Seventh Regiment Armory, as requested by the Armory Board by resolution adopted December 20, 1897.

Which was unanimously adopted.

The following communication was received from the Board of Police:

POLICE DEPARTMENT, December 17, 1897.

To the Honorable Commissioners of the Sinking Fund:

Gentlemen—At a meeting of the Sinking Fund:
Gentlemen—At a meeting of the Board of Police, held this day, it was
Resolved. That the Commissioners of the Sinking Fund be and are hereby respectfully
requested to authorize and direct the Comptroller to execute a renewal of the lease to the City from
S. Strasberg, agent, for the use of the Police Department, of the first floor of the premises known
as No. 1786 Broadway, for one year from the 31st day of December, 1897, at the rental of one
thousand five hundred dollars per annum, such premises to be used as the headquarters of the
Riccele Sanad Bicycle Squad.

Very respectfully, WM. H. KIPF, Chief Clerk.

Whereupon, the Comptroller offered the following:

Resolved, That the Comptroller be and hereby is authorized to renew the lease to the City from S. Strasberg, agent, of the first floor of the premises known as No. 1786 Broadway, for a term of one year from December 31, 1897, at an annual rental of fifteen hundred dollars (\$1,500), and on the same terms and conditions as are contained in the present lease of said premises.

Which was unanimously adopted.

The Comptroller presented a report and resolution to authorize a grant or release from the City to Clara S. Jerger, of a parcel of land formerly under water, on One Hundred and Thirtyfourth street, between Fourth and Madison avenues, as follows:

FINANCE DEPARTMENT-COMPTROLLER'S OFFICE, December 21, 1897.

To the Commissioners of the Sinking Fund:

GENTLEMEN-I have received a petition of Clara S. Jerger for a release of the interest of the City in a certain parcel of land formerly under water on One Hundred and Thirty-fourth street, between Fourth and Madison avenues.

The plot in question is equal in area to 2.887 city lots, and for many years has been in possession of the petitioner and former owners of the adjacent upland.

Pursuant to advice of the Counsel to the Corporation in similar cases, an appraisement has been made by the Comptroller and the Commissioner of Public Works, who report that the sum of seven thousand two hundred and seventeen dollars and fifty cents (\$7,217,50) should be the consideration to be charged for the said land, allowing and deducting therefrom the amount due for all arrears of taxes and assessments.

I present herewith the appraisement and the report of the Engineer of the Finance Depart-

A resolution approving the valuation and authorizing a grant of the said land is submitted for such action thereon as may be deemed proper by the Commissioners of the Sinking Fund. Respectfully,

ASHBEL P. FITCH, Comptroller.

APPRAISEMENT.

To the Commissioners of the Sinking Fund:

GENTLEMEN-The undersigned, the Comptroller and the Commissioner of Public Works, in accordance with the provisions of section 91 of article VI, of chapter 3 of the Revised Ordinances of 1897, have examined and inquired into the facts relating to the petition to the Commissioners of the Sinking Fund of Clara S. Jerger, dated November 26, 1897, for a release or grant from the Corporation of the City of New York of a certain piece or parcel of land, equal in area to 2.887 city lots, as shown upon a map attached to said petition, which was originally below high-water mark on the Harlem river, between One Hundred and Thirty-third and One Hundred and Thirtyfourth streets, and Madison and Fourth avenues, in the Twelfth Ward, in said city, and is now filled in and made solid ground; and they report that, in their judgment, the sum of seven thousand two hundred and seventeen dollars and fifty cents (\$7,217.50) should be charged as consideration for such release or grant of said land; all arrears of taxes, water rents and assessments for public improvements, with the accrued interest thereon, to be paid by the petitioner, and the amount thereof to be deducted from the amount fixed as the consideration for the grant or release.

ASHBEL P. FITCH, Comptroller.

CHARLES H. T. COLLIS, Commissioner of Public Works.

To the Honorable the Commissioners of the Sinking Fund:

To the Honorable the Commissioners of the Sinking Fund:

The petition of Clara S. Jerger respectfully shows:

1. That your petitioner is the owner in fee simple of a plot of land distinguished as Nos. 43, 44 and 45 on the Land Map of the City of New York, in what is now termed Section 6, Block 1758, in the Twelfth Ward of the City of New York. (Beginning on the southerly side of East One Hundred and Thirty-fourth street, at a point distant one hundred and forty (140) feet westerly from the southwesterly corner of Park avenue (formerly Fourth avenue) and East One Hundred and Thirty-fourth street and running thence westerly along said southerly side of East One Hundred and Thirty-fourth street seventy-five (75) feet; thence southerly and parallel with Park avenue ninety-nine (99) feet and eleven (11) inches to the place of beginning.)

That this plot of land, with other sections of land, was conveyed on the 27th day of May, 1858, by Charles Augustus Davis to Henry W. Genet and Charles G. Cornell, which plot thereafter, through various transfers, and on or about the 11th day of June, 1897, duly came into the possession of your petitioner.

through various transfers, and on or about the 11th day of June, 1897, duly came into the possession of your petitioner.

2. That taxes on the said property were duly paid, as your petitioner is informed and believes up to and including the year 1880; but since such time no taxes or assessments have been paid; that there now remains unpaid, as your petitioner is informed and believes, the taxes of 1881 to 1896, both inclusive, and amounting in all to about \$2,960.11, as more fully appears by a schedule of unpaid taxes received by your petitioner from the Bureau for the Collection of Assessments and Arrears of Taxes, which is hereto annexed and marked "Schedule A." That the assessments remaining unpaid during the said time amount to about \$2,174.59, exclusive of interest. That said property has been three times sold for unpaid taxes, and four times for unpaid assessments. That to release said property from the sixteen years of unpaid taxes with accrued interest thereon and the unpaid assessments with accrued interest thereon, and to satisfy the aforesaid corporation sales, your petitioner will be obliged to pay to the City Treasurer the sum of about \$5,000.

3. That the appraised value of said property for the purpose of taxation for the year 1896, was \$2,000 for each of said three lots; thus your petitioner will be obliged to pay nearly the entire assessed value of said lots to redeem them from their present great burden of taxation. That said plot of land has never been improved, nor has any money been received from rental of the same by

assessed value of said lots to redeem them from their present great burden of taxation. That said plot of land has never been improved, nor has any money been received from rental of the same by the former owners of said lot, or by your petitioner.

4. That the said property is not first-class property, as there is nothing to the east beyond Park avenue but the railroad bridge and the Harlem river. That said lots cannot be improved with even the cheapest kind of tenement-houses and are only fit to be used for a factory or stable; a stable now being on the lot adjoining said petitioner's lots on the west.

5. Even if the City of New York had absolute title to the land which was formerly covered by the waters of the Harlem river, such ownership by the City could never avail the City for any purpose of navigation or dockage, for the reason that the high-water mark of said Harlem river now lies east of said plots and east of Park avenue; and the City has heretofore released to the owner thereof the 140 feet frontage of land lying between your petitioner's said lots and the southwesterly corner of Park avenue and said East One Hundred and Thirty-fourth street for a nominal consideration; and also a large tract of land lying on the north side of said East One Hundred and Thirty-tourth street, lying opposite your petitioner's lots of land have a frontage of but 75 feet with a depth of but 99 feet and 11 inches, your petitioner desires that the said lots may be released to her by the City of New York without any further money consideration than the payment of the aforesaid unpaid taxes, assessments, with accrued interest thereon.

Your petitioner therefore asks that your Honorable Body authorize and direct that the Mayor,

Your petitioner therefore asks that your Honorable Body authorize and direct that the Mayor, Aldermen and Commonalty of the City of New York, sell, quit-claim and release to your petitioner upon such terms and in such manner as to you shall seem just and proper, the land herein

described by petitioner. And your petitioner will ever pray, etc. Dated November 26, 1897.

CLARA S. JERGER, Petitioner.

GEO. W. DELANO, Attorney for Petitioner, Nos. 93-99 Nassau street, New York City.

City and County of New York, ss.:

Clara S. Jerger, being duly sworn, says: That she is the petitioner herein and has read the foregoing petition; that the same is true of her knowledge, except as to the matters therein stated to be alleged on information and belief, and as to those matters she believes it to be true.

CLARA S. JERGER. Sworn to before me this 26th day of November, 1897. HENRY P. WELLS, Notary Public, Kings County. Certificate filed in New York County.

FINANCE DEPARTMENT, December 6, 1897.

Hon. ASHBEL P. FITCH, Comptroller:

SIR—Clara S. Jerger, in petition to the Commissioners of the Sinking Fund, November 26, 1897, represents that she is the owner of the three lots of ground located on the southerly side of One Hundred and Thirty-fourth street, 75 feet by 90 feet 11 inches, commencing 140 feet westerly from the southwesterly corner of Park avenue and One Hundred and Thirty-fourth street, shown on the map herewith inclosed. The petitioner requests "that your Honorable Body authorize and direct that the Mayor, Aldermen and Commonalty of the City of New York sell, quit-claim and release to your petitioner upon such terms and in such manner as to you shall seem just and proper the land herein described by petitioner."

As will be seen by the map herewith submitted the greater part of these lots lies outside of

As will be seen by the map herewith submitted the greater part of these lots lies outside of high-water line, and that part has never been granted by the City

the light-water time, and time pare time better by	Square Feet.
Of this plot the total area is	7,493.775
The area of the upland is	280.0
The area outside of high-water line is	7,213.775

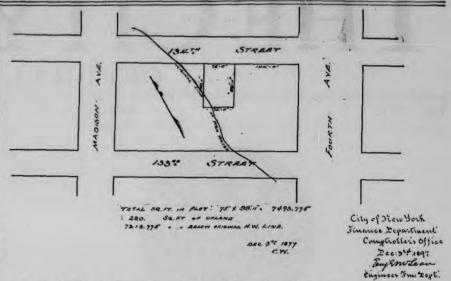
—equal to 2.887 city lots, 25 feet by 99 feet 11 inches.

The tax valuation of these lots is \$2,500 per lot.

In consideration of the long and undisturbed possession of this property, I would suggest that this tax valuation be fixed as the price to be paid for the City's interest; the amount of the taxes and assessments due and unpaid to be paid by the petitioner, and the amount thereof to be deducted from the amount fixed, when so paid.

The total value of 2.887 lots, at \$2,500 per lot, is \$7,217.50.

EUG. E. McLEAN, Engineer.



Resolved, That the Commissioners of the Sinking Fund do hereby approve of and agree to the valuation of the interest of the City of New York reported by the Comptroller and the Commissioner of Public Works, appraising and fixing the amount of seven thousand two hundred and seventeen dollars and fifty cents (\$7,217.50), which, in their judgment, should be charged as the consideration for a release or grant of a certain plot, piece or parcel of land formerly under water and now filled in, between high and low water marks on the Harlem river, bounded and described

Beginning on the southerly side of East One Hundred and Thirty-fourth street, at a point distant one hundred and forty (140) feet westerly from the southwesterly corner of Park avenue (formerly Fourth avenue) and East One Hundred and Thirty-fourth street, and running thence westerly along said southerly side of East One Hundred and Thirty-fourth street seventy-five (75) feet; thence southerly and parallel with Park avenue ninety-nine (99) feet and eleven (11) inches; thence easterly and parallel with East One Hundred and Thirty-fourth street seventy-nive (75) feet, and thence northerly and parallel with Park avenue ninety-nine (99) feet and eleven (11) inches to the place of beginning.

And do fix the sum of seven thousand two hundred and seventeen dollars and fifty cents (\$7,217.50) as the amount to be charged and paid as the consideration for a grant or release of the City's interest in said land, free and clear from taxes and assessments thereon; and the Comptroller hereby is authorized and directed to cause a grant or deed of conveyance to be issued to the petitioner, Clara S. Jerger, or the party who may be legally entitled to receive the same, to be executed by the Mayor and the Clerk of the Common Council when prepared and approved by the Counsel to the Corporation. Provided that at the time of the delivery of such deed the petitioner be allowed on account of such purchase price of \$7,217.50 such sum as she shall pay for and on account of all the taxes and assessments now due and unpaid on said particular piece or parcel of land, for which payments she shall produce vouchers or receipts.

The report was accepted and the resolution unanimously adopted.

The Comptroller presented a report and resolution to authorize a grant or release from the City to Mortimer F. Porter and Paul Mortimer Francke, of certain land included within the lines of high and low water along the Harlem river, between One Hundred and Thirty-fourth and One Hundred and Thirty-fifth streets, as follows:

> FINANCE DEPARTMENT—COMPTROLLER'S OFFICE, & December 21, 1897.

To the Commissioners of the Sinking Fund:

GENTLEMEN-The Comptroller, to whom was referred the petition of Mortimer F. Porter, Paul Mortimer Francke, Axel W. Francke and Victor E. Francke, heirs-at-law of Mortimer Porter, deceased, for a release of the City's interest in certain land included within the lines of high and low water along the Harlem river, between One Hundred and Thirty-fourth and One Hundred and Thirty-fifth streets, respectfully submits the following report:

The land in question is an irregular plot of land, formerly under water and now filled in, situated on the southerly side of One Hundred and Thirty-fifth street, beginning at a point 20 feet west of Madison avenue, equal in area to 2.52 city lots, which for many years past has been in the possession of the petitioners and former owners of the adjacent upland.

The Counsel to the Corporation in similar cases has advised this Board that the method to be followed of a sale or grant of the land between the original high and low water marks, is laid down in section 91 of Article VI. of chapter 3 of the Revised Ordinances of 1897, which provides

"In all cases of grants hereafter to be made of land under water on the shores of the island of New York, or on the shores of Long Island, and within the limits of the various charters of the city of New York, and in all cases of extensions of grants previously made, it shall be the duty of the comptroller and the commissioner of public works of the said city of New York, to report to the commissioners of the sinking fund what sum of money shall, in their judgment, be charged as consideration for such grant; and if the said commissioners, or a majority of them, shall agree to the terms reported by the said comptroller and commissioner of public works, then the said comptroller shall be and is hereby authorized to cause such grants to be issued to the parties who may be legally entitled to the same."

In accordance with the foregoing provision the Comptroller and the Commissioner of Public Works report that the sum of eight thousand eight hundred and twenty dollars (\$8,820) would be a fair and equitable consideration to be charged to the petitioners for said land, allowing and deducting therefrom the amount due for all arrears of taxes and assessments.

The attorney for the petitioners advises me that Axel Walter Francke and Victor Ernest Francke have conveyed all their interest in the said property to Paul Mortimer Francke, and that the present heirs-at-law and parties interested in the property are Mortimer F. Porter and Paul Mortimer Francke, to whom the release should be made.

The appraisement by the Comptroller and Commissioner of Public Works, together with the report of the Engineer of the Finance Department, is presented herewith.

A resolution approving the valuation and authorizing a grant of the said land is submitted for such action thereon as may be deemed proper by the Commissioners of the Sinking Fund. Respectfully,

ASHBEL P. FITCH, Comptroller.

APPRAISEMENT.

To the Commissioners of the Sinking Fund:

GENTLEMEN-The undersigned, the Comptroller and the Commissioner of Public Works, in accordance with the provisions of section 91 of Article VI, of chapter 3 of the Revised Ordinances of 1897, have examined and inquired into the facts relating to the petition to the Commissioners of the Sinking Fund of Mortimer F. Porter, Paul M. Francke, Axel W. Francke and Victor Francke, heirsat-law of Mortimer F. Porter, deceased, dated February 14, 1894, for a release or grant from the Corporation of the City of New York, of a certain piece or parcel of land, equal in area to 2.52 city lots, as shown upon a map attached to said petition, which was originally below high-water mark on the Harlem river, between One Hundred and Thirty-fourth and One Hundred and Thirtyfifth streets, and Fifth and Madison avenues, in the Twelfth Ward in said city, and is now filled in and made solid ground; and they report that, in their judgment, the sum of eight thousand

eight hundred and twenty dollars (\$8,820) should be charged as consideration for such release or grant of said land; all arrears of taxes, water rents and a-sessments for public improvements, with the accrued interest thereon, to be paid by the petitioners, and the amount thereof to be deducted from the amount fixed as the consideration for the grant or release.

ASHBEL P. FITCH, Comptroller.

CHARLES H. T. COLLIS, Commissioner of Public Works. FINANCE DEPARTMENT, December 7, 1897.

Hon. Ashbel P. Fitch, Comptroller:

Sir- Mr. James A. Deering in communication of March 10, 1897, calls attention to a petition which was filed with the Comptroller February 14, 1894, by Mortimer F. Porter, Paul M. Francke, Axel W. Francke and Victor Francke, heirs-at-law of Mortin er F. Porter, deceased, praying for a grant of the land under water between One Hundred and Thirty-fourth and One Hundred and Thirty-fifth streets.

Thirty-fifth streets.

The petition is that a release may be made by the Mayor, Aldermen, and Commonalty of the City of New York to them of what right, title and interest the said Mayor, Aldermen and Commonalty of the City of New York may have in and to so much of the same as may be found upon examination to be within the lines of high and low water upon the Harlem river.

The inclosed map shows the property, and the area of the portion outside of the line of high water amounts to 2.52 city lots.

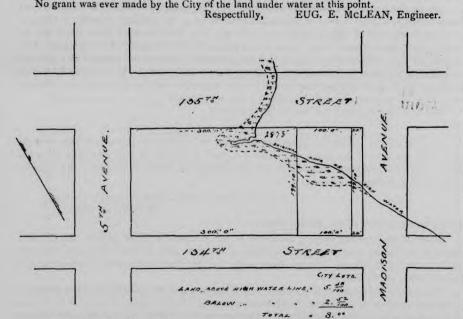
The tax valuation of these lots is \$3,500 per lot.

On consideration of the long and undisturbed possession of this property, I would suggest that this tax valuation be fixed as the price to be paid for the City's interest, the amount of the taxes and assessments, due and unpaid, to be paid by the petitioners, and the amount thereof to be deducted from the amount fixed, when so paid.

The total value of the 2.52 lots, at the tax value, \$3,500, is \$8,820.

No grant was ever made by the City of the land under water at this point.

Respectfully, Eug. E. McLEAN, Engineer.



Resolved, That the Commissioners of the Sinking Fund do hereby approve of and agree to the valuation of the interest of the City of New York reported by the Comptroller and the Commissioner of Public Works, appraising and fixing the amount of eight thousand eight hundred and twenty dollars (\$8,820), which, in their judgment, should be charged as the consideration for a release or grant of a certain plot, piece or parcel of land formerly under water and now filled in, between high and low water marks on the Harlem river, bounded and described as follows:

Beginning at a point on the southerly side of One Hundred and Thirty-fifth street, distant one hundred and twenty feet from the southwesterly corner of said street and Madison avenue; thence running southerly and parallel with Madison avenue fifty feet, more or less, to the intersection of said line with the original line of high water of said Harlem river; thence along the line of high water of the waters of the Harlem river as it winds and turns in a general southeasterly direction, to the intersection thereof with a line drawn parallel with and distant twenty feet westerly from the westerly side of Madison avenue; thence northerly along a line drawn parallel with and distant twenty feet westerly from the westerly line of Madison avenue, ninety feet, more or less, to the southerly side of One Hundred and Thirty-fifth street; thence westerly along the southerly side of One Hundred and Thirty-fifth street, one hundred feet, to the point or place of beginning.

And do fix the sum of eight thousand eight hundred and twenty dollars (\$8,820) as the amount to be charged and paid as the consideration for a grant or release of the City's interest in said land, free and clear from taxes and assessments thereon. And the Comptroller hereby is authorized and directed to cause a grant or deed of conveyance to be issued to the petitioners, Mortimer P. Porter and Paul Mortimer Francke, or to the parties who may be legally entitled to receive the same, to be executed by the Mayor and the Clerk of the Common Council when prepared and approved by the Counsel to the Corporation. Provided that at the time of the delivery of such deed the petitioners be allowed on account of such purchase price of eight thousand eight hundred and tweny dollars (\$5,820), such sum as they shall pay for and on account of all the taxes and assessments now due and unpaid on said particular piece or parcel of land, for which payments they shall produce vouchers or receipts.

The report was accepted and the resolution adopted.

The following communication was received from the Commissioner of Public Works:

DEPARTMENT OF PUBLIC WORKS, December 6, 1897.

Hon. WILLIAM L. STRONG, Mayor, Chairman, Sinking Fund Commissioners:

DEAR SIR—I have the honor to request that the Commissioners of the Sinking Fund authorize the renewal of leases for the period of one year, commencing January 1, 1898, of premises now and heretofore occupied for the business of this Department, on which the present leases expire on December 31, 1897; the terms and conditions to be the same as in the present leases, viz.:

1. Rooms 10, 11 and 12 in the Oriental Bank Building, southwest corner of Bowery and Grand street, occupied for many years as a photometric station for testing illuminating gas; lessor, the Oriental Bank; rental, \$600 per annum, payable quarterly.

2. Two rooms on the ground floor of the house No. 231 East Seventy-ninth street, used for photometric station for testing illuminating gas in the upper part of the city: lessor, Joseph Stein:

2. Two rooms on the ground floor of the house No. 231 East Seventy-ninth street, used for photometric station for testing illuminating gas in the upper part of the city; lessor, Joseph Stein; rental, \$360 per annum, payable quarterly.

3. No. 186 Mulberry street; first floor and cellar; occupied as a repair shop and storage place for the pavement repair force; lessor, George Kracht, No. 186 Mulberry street; rental, \$360 per annum, payable monthly.

4. Two vacant lots, 50 x 100 feet, on the north side of One Hundredth street, between First avenue and the East river; used for a number of years for the storage of material for pavement repairs in the Yorkville and Harlem districts; lessor, W. H. Simonson, foot of East One Hundredth street; rental, \$250 per annum, payable quarterly.

5. The two-story house No. 3368 Third avenue, occupied as repair shop and office for Pipe Repair Company No. 5; lessor, Ernest Freise; rental, \$600 per annum, payable monthly.

6. The ground floor, yard and stable at No. 214 West Thirty-first street, occupied as repair shop for Pipe Repair Company No. 2; lessor, Andrew Sherer; rental, \$780 per annum, payable monthly.

monthly.

The Bureau of Streets and Roads has heretofore occupied, free of charge, the vacant lot No. 216 West Ninety-ninth street, as a storage place for materials used in maintaining the Boulevard parkways. The owner, Herman Meyer, southwest corner Ninety-sixth street and Boulevard, is willing to make a lease at a rental of \$100 per annum, payable quarterly, and I ask authority for a lease for one year, commencing January I, 1898, on these terms.

Very respectfully,

CHARLES H. T. COLLIS, Commissioner of Public Works.

Whereupon the Comptroller offered the following:

Resolved, That the Comptroller be and is hereby authorized to renew for terms on one year respectively, from January 1, 1898, leases of the following premises now occupied by the Department of Public Works, at the rentals hereinafter specified:

- I. Rooms 10, 11 and 12, in the Oriental Bank Building, southwest corner of Bowery and Grand street, occupied for many years as a photometric station for testing illuminating gas; lessor, the Oriental Bank; rental, \$600 per annum, payable quarterly.
- 2. Two rooms on the ground floor of the house No. 231 East Seventy-ninth street, used for photometric station for testing illuminating gas in the upper part of the city; lessor, Joseph Stein; rental, \$360 per annum, payable quarterly.
- 3. No. 186 Mulberry street, first floor and cellar; occupied as a repair shop and storage place for the pavement repair force; lessor, George Kracht, No. 186 Mulberry street; rental \$360 per annum, payable monthly.
- 4. Two vacant lots, 50 by 100 feet, on the north side of One Hundredth street, between First avenue and the East river, used for a number of years for the storage of material for pavement repairs in the Yorkville and Harlem districts; lessor, W. H. Simonson, foot of East One Hundredth street; rental, \$250 per annum, payable quarterly.
- 5. Two-story house No. 3368 Third avenue, occupied as repair shop and office for Pipe Repair Company No. 5; lessor, Ernest Freise; rental, \$600 per annum, payable monthly.
- 6. Ground floor, yard and stable at No. 214 West Thirty first street, occupied as repair shop for Pipe Repair Company No. 2; lessor, Andrew Sherer; rental, \$780 per annum, payable monthly.

And Resolved, That the Counsel to the Corporation be and hereby is requested to prepare leases to the City of the aforesaid premises, the Commissioners of the Sinking Fund deeming the rents fair and reasonable, and that it would be to the interest of the City that such leases should be made; the Comptroller is hereby authorized and directed to execute such leases when prepared and approved by the Counsel to the Corporation, as provided by sections 123 and 181 of the New York City Consolidation Act of 1882.

Which was unanimously adopted.

The Comptroller then offered the following:

Resolved, That the Counsel to the Corporation be and hereby is requested to prepare a lease to the City of the vacant lot No. 216 West Ninety-ninth street, from Herman Meyer, to be used as a storage place for materials used in maintaining the Boulevard parkways, from January 1, 1898, at a yearly rental of one hundred dollars (\$100), payable quarterly; and the lease to contain the usual covenants and conditions, the Commissioners of the Sinking Fund deeming the rent fair and reasonable, and that it would be to the interest of the City that such lease should be made; the Comptroller is hereby authorized and directed to execute such lease when prepared and approved by the Counsel to the Corporation, as provided by sections 123 and 181 of the New York City Consolidation Act of 1882.

Which was unanimously adopted.

The Comptroller presented the following report on sale of \$6,243.070.55, City Stock.

FINANCE DEPARTMENT—COMPTROLLER'S OFFICE, 1

December 21, 1897.

To the Commissioners of the Sinking Fund:

To the Commissioners of the Sinking Fund.

Gentlemen—Sealed proposals were received by the Comptroller at his office on December 14, 1897, after due advertisement, in pursuance of law, for \$6.243,070.55 of three and one-half per cent. Registered Consolidated Stock of the City of New York, exempt from taxation (as here-inafter nore particularly described), principal and interest payable in gold com of the United States of America of the present standard of weight and fineness:

\$1,750,000 oo Consolidated Stock of the City of New York, known as "Additional Dock Bonds."

Principal payable November 1, 1928. Interest payable May 1 and November 1.

Authorized by sections 132 and 134, New York City Consolidation Act of

1882; chapter 246, Laws of 1896, as amended by chapter 668, Laws of 1897, and a resolution of the Commissioners of the Sinking Fund adopted Novem-Der 24, 1897.

This stock is exempt from taxation by the City and County of New York, pursuant to a resolution of the Commissioners of the Sinking Fund adopted

July 2, 1897.

2,673,240 o7 Consolidated Stock of the City of New York, known as "School-house Bonds."

Principal payable November 1, 1916. Interest payable May 1 and

Authorized by sections 132 and 134, New York City Consolidation Act of 1882, chapter 728. Laws of 1896, and resolutions, Board of Estimate and Apportionment, June 15, June 29, July 2, July 28, August 17, September 7, September 16, September 23, October 12, October 19 and November 8, 1897.

This stock is exempt from taxation by the City and County of New York, pursuant to a resolution of the Commissioners of the Sinking Fund adopted

pursuant to a resolution
July 2, 1897.

919,830 48 Consolidated Stock of the City of New York, Street and Park Opening Fund Stock.

Principal payable November 1, 1918. Interest payable May 1 and November 1.

Authorized by sections 132 and 134, New York City Consolidation Act of

1882, chapter 684, Laws of 1895, and resolution, Board of Estimate and Apportionment, November 30, 1897.

This stock is exempt from taxation by the City and County of New York, pursuant to a resolution of the Commissioners of the Sinking Fund adopted

July 2, 1897.

900,000 00 Consolidated Stock of the City of New York, for Repaving Streets and Avenues.

Principal payable November 1, 1918. Interest payable May 1 and

Authorized by sections 132 and 134, New York City Consolidation Act of 1882, chapter 87, Laws of 1897, and resolutions, Board of Estimate and Apportionment, May 20, June 15, June 29, July 14, August 17, September 16

This Stock is exempt from taxation by the City and County of New York, pursuant to a resolution of the Commissioners of the Sinking Fund adopted July 2, 1897.

The following bids were received:

BIDDERS.	CLASS OF CONSOLIDATED STOCK.	AMOUNT.	RATE.
Vermilye & Co	Whole amount or none	\$6,243,070 55	105.46
R. L. Day & Co	All or none	6,243,070 55	105.29
J. P. Morgan & Co	Additional Dock Bonds	1,750,000 00	107.57
Blake Brothers & Co	School-house Bonds	2,673,240 07	105.513
Harvey Fisk & Sons	Street and Park Opening Fund Stock	919,830 48	105.889
į	Repaying Streets and Avenues	900,000 00	105.889
	Additional Dock Bonds	100,000 00	105.87
The New York Plate Glass In-	Or School-house Bonds		104.25
surance Company	Or Street and Park Opening Fund Stock		104.56
	Or Repaving Streets and Avenues		104.56
f	Additional Dock Bonds	1,750,000 00	107.08
Arbuckle Brothers	For Coupon Bonds, \$919,830.48, or Street and Park Openi g Fund Stock		106.01
	\$900,000, or Repaying Streets and Avenues		106.01
Spencer Trask & Co	Repaving Streets and Avenues	900,000 00	105.51
George H. Smith	School-house Bonds	5,000 00	103.55
The Colonial Assurance Company.	Additional Dock Bonds,	50,000 00	108.47
L. A. Laurencelle, trustee	School-house Bonds	5,000 00	103.00
		\$21.539,211 65	

The following bids were accepted and allotment made as follows:

Bidders.	CLASS OF CONSOLIDATED STOCK.	AMOUNT.	RATE.
The Colonial Assurance Company.	Additional Dock Bonds	\$50,000 00	108.47
Arbuckle Brothers	Street and Park Opening Fund Stock	919,830 48	106.01
J. P. Morgan & Co	Additional Dock Bonds	1,700,000 00	107.577
Blake Bros. & Co	School-house Bonds	2,673,240 07	105.513
Harvey Fisk and Sons	Repaying Streets and Avenues	900,000 00	105.889
5.	Total	\$6,243,070 55	

Respectfully submitted,

ASHBEL P. FITCH, Comptroller.

Ordered on file.

The Comptroller presented a report and resolution to authorize a grant or release from the City to George F. Johnson of two parcels of land on Academy street and Tenth avenue, formerly part of the bed of Sherman's creek, as follows:

FINANCE DEPARTMENT-COMPTROLLER'S OFFICE, December 22, 1897.

To the Commissioners of the Sinking Fund:

GENTLEMEN-Mr. George F. Johnson petitions the Commissioners of the Sinking Fund for a release of the City's interest in two parcels of land on Academy street and Tenth avenue, which were formerly part of the bed of Sherman's creek.

The land referred to is equal in area to 6.76 city lots, and the release or grant thereof is asked for by the petitioner as the owner of the adjacent upland.

Pursuant to the advice of the Counsel to the Corporation in similar cases, an appraisement has been made by the Comptroller and the Commissioner of Public Works, who report that the sum of three thousand three hundred and eighty dollars (\$3,380) should be the consideration to be charged for the said parcels of land, allowing and deducting therefrom the amount due for all arrears of taxes and assessments.

I present herewith the appraisement and the report of the Engineer of the Finance Department.

A resolution approving the valuation and authorizing a grant of the said land is submitted for such action thereon as may be deemed proper by the Commissioners of the Sinking Fund.

ASHBEL P. FITCH, Comptroller. Respectfully,

APPRAISEMENT.

To the Commissioners of the Sinking Fund;

GENTLEMEN-The undersigned, the Comptroller and the Commissioner of Public Works, in accordance with the provisions of section 91 of Article VI. of chapter 3 of the Revised Ordinances of 1897, have examined and inquired into the facts relating to the petition to the Commissioners of the Sinking Fund, of Mr. George F. Johnson, dated April 13, 1897, for a grant or release from the Corporation of the City of New York of two certain irregular pieces or parcels of land, equal in area to 6.76 city lots, as shown upon a map attached to said petition, which land was formerly part of the bed of Sherman's creek, running through the block bounded by Tenth and Naegle avenues, Academy and Hawthorne streets, in the Twelfth Ward of said city; and they respectfully report that, in their judgment, the sum of three thousand three hundred and eighty dollars (\$3,380) should be charged as consideration for such release or grant of said land, the petitioner to pay to the City all arrears of taxes, assessments for public improvements and water rents upon said land before the delivery of said deed or release.

ASHBEL P. FITCH, Comptroller.

CHARLES H. T. COLLIS, Commissioner of PublicWorks.

FINANCE DEPARTMENT, December 3, 1897.

Hon. ASHBEL P. FITCH, Comptroller:

SIR—George F. Johnson, Esq., in a petition to the Commissioners of the Sinking Fund, April 13, 1897, asks that the value of certain lands formerly under water in Sherman's creek, as shown on the map attached, "be appraised by your Honorable Board at a nominal sum, and that the same be sold, pursuant to law."

The map which I substitute taken from the Paradal was aliften from the paradal was aliften from the same be sold.

same be sold, pursuant to law."

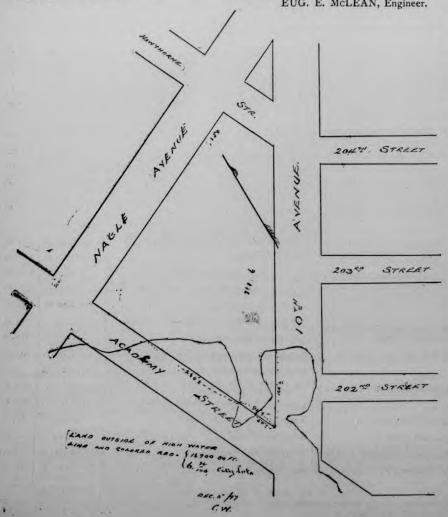
The map which I submit herewith, taken from the Randel map, differs from the map submitted with the petition and the calculations of the area, based on the lines of this map, gives 6.76 city lots, instead of nine city lots, as given on the map submitted by the petitioner.

Relative to the applications of Maria L. Daly and Edward H. Landon referred to in the petition, I submit a printed copy of the minutes of the Commissioners of the Sinking Fund, January 22, 1896, in which the whole matter is fully discussed. The price fixed for the Landon lots was \$500 each, and I would propose the same value for the property named in the petition.

At this estimate of value, the 6.76 lots would amount to \$2,380, which, I think, would be a fair upset price to be fixed.

Respectfully.

EUG. E. McLEAN, Engineer.



Resolved, That the Commissioners of the Sinking Fund do hereby approve of and agree to the valuation of the interest of the City of New York reported by the Comptroller and the Commissioner of Public Works, appraising and fixing the amount of three thousand three hundred and eighty dollars (\$3,380) which, in their judgment, should be charged as the consideration for a release or grant of two certain irregular parcels of land formerly part of the bed of Sherman's creek, bounded and described and follows:

Beginning at the intersection of the westerly side of Tenth avenue and the northerly side of Academy street, running thence northwesterly along the northerly line of Academy street fifty feet more or less to the intersection of the line of high water of Sherman's creek with said northerly line of Academy street; thence northeasterly and northerly along the line of high water as it winds and turns to the intersection of the same with the westerly line of Tenth avenue; thence southwesterly along the said westerly line of Tenth avenue one hundred and sixty-six feet, more or less, to the point or place of beginning; also a plot of ground beginning at the intersection of the high-water line of Sherman's creek with the northerly line of Academy street at a point ninetyfour feet, more or less, from the intersection of the westerly line of Tenth avenue with the northerly line of Academy street; thence northwesterly along the northerly line of Academy street two hundred and thirty-four feet, more or less, to the point where the said northerly line is intersected by the high-water line of Sherman's creek; thence easterly and southerly along the said high-water line as it winds and turns to the point or place of beginning.

And do fix the sum of three thousand three hundred and eighty dollars (\$3,380) as the amount to be charged and paid as the consideration for a grant or release of the City's interest in said land, free and clear from taxes and assessments thereon. And the Comptroller hereby is authorized and directed to cause a grant or deed of conveyance to be issued to the petitioner, George F. Johnson, or the party who may be legally entitled to receive the same, to be executed by the Mayor and the Clerk of the Common Council when prepared and approved by the Counsel to the Corporation. Provided at the time of the delivery of such deed the petitioner be allowed on account of such purchase price of three thousand three hundred and eighty dollars such sum as he shall pay for and on account of all the taxes and assessments now due and unpaid on said particular piece or parcel of land, for which payments he shall produce vouchers and receipts.

The report was accepted and the resolution adopted.

The Comptroller presented a report and resolution to authorize a grant or release from the City to the executors of the Estate of Clarissa L. Crane, of the plot of land originally below the line of high water, between Ninety-ninth and One Hundredth streets, First avenue and Exterior street on the East river, as follows:

FINANCE DEPARTMENT—COMPTROLLER'S OFFICE, 1 December 22, 1897.

To the Commissioners of the Sinking Fund:

GENTLEMEN-The executors of the Estate of Mrs. Clarissa L. Crane petition the Commissioners of the Sinking Fund for a grant or release of a certain plot of land which was originally below the line of high water, between Ninety-ninth and One Hundredth streets, First avenue and Exterior street on the East river.

This parcel of land is equal in area to 11.994 city lots, and the release thereof is asked for by the petitioners as the owners of the adjacent upland.

Pursuant to the advice of the Counsel to the Corporation in similar cases, an appraisement has been made by the Comptroller and the Commissioner of Public Works, who report that the sum of \$17,991 is an equitable consideration for the said parcel of land, the petitioners to pay to the City all arrears of taxes and assessments.

I present herewith the appraisement and the report of the Engineer of the Finance Depart-

A resolution approving the valuation and authorizing a grant of the said land is submitted for such action thereon as may be deemed proper by the Commissioners of the Sinking Fund.

Respectfully,

ASHBEL P. FITCH, Comptroller.

APPRAISEMENT.

To the Commissioners of the Sinking Fund:

GENTLEMEN-The undersigned, the Comptroller and the Commissioner of Public Works, in accordance with the provisions of section 91 of Article VI. of chapter 3 of the Revised Ordinances of 1897, have examined and inquired into the facts relating to the petition to the Commissioners of the Sinking Fund, of the executors of the will of Clarissa L. Crane, dated July 22, 1897, for a grant or release from the Corporation of the City of New York, of a certain piece or parcel of land, equa. in area to 11.994 city lots, as shown upon a map attached to said petition, which was originally below high water mark on the East river, between Ninety ninth and One Hundredth streets, First avenue and Exterior street, in the Twelfth Ward of said city; and they respectfully report that in their judgment the sum of seventeen thousand nine hundred and ninety-one dollars (\$17,991) should be charged as consideration for such grant or release of said land, the petitioner to pay to the City all arrears of taxes, assessments and water rents upon said land before the delivery of said

This grant or release is subject, nevertheless, to all right of the New York and College Point Ferry Company under lease from the Mayor, Aldermen and Commonalty of the City of New York. or the Department of Docks of said city, as the said lease now exists or as its existing provisions may be extended for a term not extending beyond five years from December 31, 1897, nor beyond the erection of the proposed exterior street along the river front laid down upon the map hereto

ASHBEL P. FITCH, Comptroller, CHARLES H. T. COLLIS, Commissioner of Public Works.

FINANCE DEPARTMENT, December 15. 1897.

Hon. ASHBEL P. FITCH, Comptroller:

in communication to the Comptroller July 22, 1897, in relation to the application of the executors of the will of Clarissa L. Crane, as owners of the upland, for a grant of land under water between Ninety-ninth and One Hundredth streets, and First avenue and Exterior street, offers, on behalf of the executors, for the lots under water, the sum of five hundred dollars for every lot measuring 25 feet by 100 feet.

This property, which is shown on the map of the Dock Department herewith, belongs in fee simple to the City, and the Dock Department is now engaged under contract in filling it in, and are also building a bulkhead-wall.

A considerable portion of the premises is used by the New York and College Point Ferry Company for its buildings, and a temporary approach to the ferry bridge and structures, which

themselves temporary.

The whole plot is now in charge of the Dock Department.

The area of the premises which the executors wish to buy is 29,985 square feet, equal to

The present occupation by the ferry company is on a hold-over from its lease of five years, which expired May 1, 1897, but the company pays to the Dock Department a monthly sum for the temporary ferry structures.

A new lease for five years is about to be made.

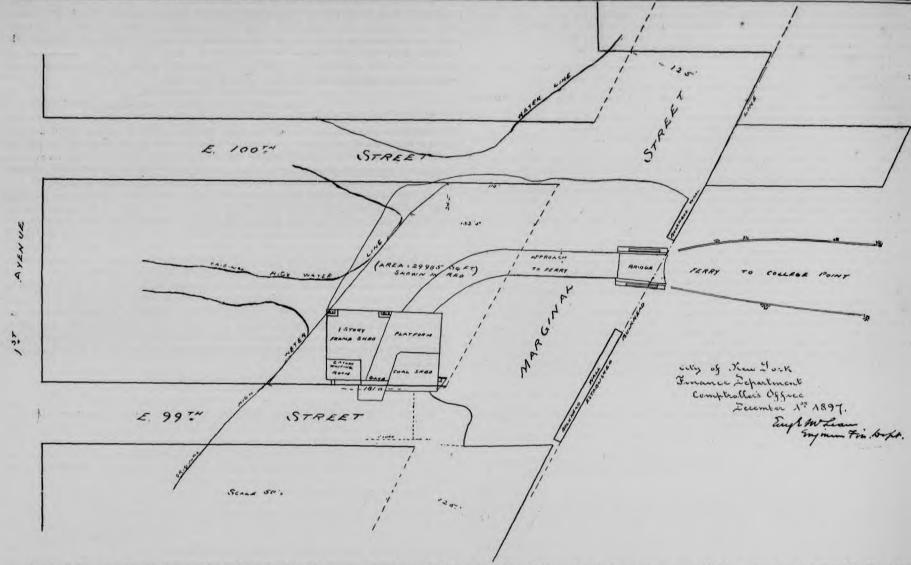
I mention these items to show that, if the property be sold, it should be sold subject to the occupation by the ferry company, until the said company move its buildings and fixtures to the location assigned to it outside of the bulkhead-line and on the exterior street.

It is impossible to fix the time when this will be fully accomplished.

I estimate the value of the property, with all these uncertainties, at \$1,500 per lot, of 25 feet by 100 feet, and would propose that sum as an upset price, making an aggregate of \$17,991 for the 11.994 city lots.

Respectfully,

EUG. E. McLEAN, Engineer.



Resolved, That the Commiscioners of the Sinking Fund hereby approve of and agree to the valuation of the interest of the City of New York, reported by the Comptroller and the Commissioner of Public Works, appraising and fixing the amount of seventeen thousand nine hundred and ninety-one dollars (\$17,991), which in their judgment should be charged as the consideration for a release or grant of a certain piece or parcel of land, equal in area to 11.994 city lots, which was originally below the line of high water between Ninety-ninth and One Hundredth streets, First avenue and Exterior street, on the East river, in the Twelfth Ward of said city, bounded and

Beginning at a point in the northerly line of Ninety-ninth street where the same is intersected by the line of high-water; running thence northeasterly along the line of high-water as it winds and turns to where the same intersects the southerly line of One Hundredth street; thence easterly along said southerly line of One Hundredth street to the exterior or marginal street, wharf or place established or to be established by the Department of Docks; thence southwesterly along the westerly line of said exterior or marginal street to the northerly line of Ninty-ninth street; thence westerly along said northerly line of Ninety-ninth street to the point of beginning.

And do fix the sum of seventeen thousand nine hundred and ninety-one dollars (\$17,991) as the amount to be charged and paid as the consideration for a grant or release of the City's interest in said land, free and clear from taxes and assessments thereon.

This grant or release is subject, nevertheless, to all right of the New York and College Point Ferry Company, under lease from the Mayor, Aldermen and Commonalty of the City of New York, or the Department of Docks of said city, as the said lease now exists, or as its existing provisions may be extended for a term not extending beyond five years from December 31, 1897, nor beyond the erection of the proposed exterior street along the river front laid down upon the map hereto annexed.

And the Comptroller hereby is authorized and directed to cause a grant or deed of conveyance to be issued to the petitioners, the executors of the will of Clarissa L. Crane, or the party who may be legally entitled to receive the same, to be executed by the Mayor and the Clerk of the Common Council, when prepared and approved by the Counsel to the Corporation.

The report was accepted and the resolution adopted.

The following communications were received from the Counsel to the Corporation for renewal of lease of offices No. 2 Tryon Row, for the Law Department :

LAW DEPARTMENT,
OFFICE OF THE COUNSEL TO THE CORPORATION,
NEW YORK, September 20, 1897.

Board of Sinking Fund Commissioners:

GENTLEMEN-The lease of the premises now occupied by the Law Department at No. 2 Tryon

Row will expire on May I next.

The quarters are somewhat cramped, but in view of the fact that provision will be made for the Law Department in the new building about to be erected on Chambers street, I do not think it advisable to move the department at present, since it would be most inconvenient to make two removals of all our books and records. I therefore recommend that the lease be renewed.

Yours very truly,

FRANCIS M. SCOTT, Counsel to the Corporation.

LAW DEPARTMENT,
OFFICE OF THE COUNSEL TO THE CORPORATION,
NEW YORK, October 8, 1897.

Hon. ASHBEL P. FITCH, Comptroller:

Sire—I have your letter of September 25 asking for how long a term the lease of the premises now occupied by the Law Department in this building should be renewed.

As I wrote you on September 20, the reason why I deem it wise to renew this lease is because it would be extremely inconvenient to move the Law Department out of this building into another for a short time and then move into the new Hall of Records.

I do not imagine that the new building will be in a condition to use in much less than two years from May first next, and I therefore recommend that the lease of the present offices be renewed for two years.

renewed for two years.

Yours very truly, FRANCIS M. SCOTT, Counsel to the Corporation.

Whereupon the Comptroller offered the following:

Resolved, That the Counsel to the Corporation be and hereby is requested to prepare a renewal of the lease to the City of the premises now occupied by the Law Department at No. 2 Tryon Row, for a period of two years from May 1, 1898, on the same terms and conditions as are contained in the existing lease thereof; and the Commissioners of the Sinking Fund deeming the rent fair and reasonable, and that it would be to the interest of the City that such lease be made, the Comptroller is hereby authorized and directed to execute such lease when prepared and

approved by the Counsel to the Corporation, as provided by sections 123 and 181 of the New York City Consolidation Act of 1882.

Which was unanimously adopted.

The Comptroller presented a report and resolution to authorize a grant or release from the City to the Consolidated Gas Company of New York of a parcel of land originally below high water mark on the East or Harlem river, between Ninety-eighth and Ninty-ninth streets, First avenue and Exterior street, as follows:

FINANCE DEPARTMENT—COMPTROLLER'S OFFICE, December 28, 1897.

To the Commissioners of the Sinking Fund:

GENTLEMEN-The Consolidated Gas Company of New York petitions the Commissioners of the Sinking Fund for a grant or release of a certain parcel of land which was originally below high-water mark on the East or Harlem river, between Ninety-eighth and Ninety-ninth streets, First avenue and Exterior street, in the Twelfth Ward.

This piece of land is equal in area to 18.394 city lots, and the grant is asked for by the company as the owner of the adjacent upland.

Pursuant to the advice of the Counsel to the Corporation, an appraisement has been made by the Comptroller and the Commissioner of Public Works, who report that the sum of \$27,500 is a fair and equitable consideration for the said plot of land; the company also to pay to the City all arrears of taxes and assessments. The pending litigation is to be discontinued without costs. present herewith the communication from the Counsel to the Corporation, the appraisement and the report of the Engineer of the Finance Department on the application.

A resolution approving the valuation and authorizing a grant of the said land is submitted for such action as may be deemed proper by the Commissioners of the Sinking Fund.

Respectfully,

ASHBEL P. FITCH, Comptroller.

ASHBEL P. FITCH, Comptroller.

LORD, DAY & LORD,
EQUITABLE BUILDING, NO. 120 BROADWAY,
NEW YORK, October 20, 1897.

Hon. Ashbel P. Fitch, Comptroller, etc., No. 280 Broadway:

My Dear Sir—An action has been pending since June, 1891, brought by the Mayor, etc., of the City of New York against the Consolidated Gas Company to recover possession of a plot of ground lying between Ninety-eighth and Ninety-ninth streets, bounded westerly by high-water mark and easterly by the bulkhead on the Harlem river.

The gas company's grantors were the riparian owners, and, acting under a claim of title, built the bulkhead and filled in the entire block at an expense exceeding \$60,000. This was done, as we claim, more than twenty years prior to the commencement of the action, during all which time the gas company, cr its predecessors in interest, have been in the quiet and undisturbed possession of the property and have paid taxes to the City amounting to upwards of \$30,000.

While I believe that the defendants have a perfect defense to the action, the case is one which, if between private individuals, could be the subject of an adjustment, and in view of possible complications which may arise in the future. I shall be glad to enter into negotiations with a view of

plications which may arise in the future, I shall be glad to enter into negotiations with a view of an adjustment of the controversy, by a release of the City's claim to the property in question and a discontinuance of the action.

a discontinuance of the action.

If a settlement were reached, I should be willing to exclude from the release to my clients, and they would release to the City, their claim for compensation for land included in the exterior street which has been laid out along the bulkhead line. This will remove the complication which I understand has stood in the way of making water grants, and was, no doubt, the reason for which the water grant of the property in question applied for in June, 1871, has never been acted upon.

I am authorized by my clients to say that for a settlement of the controversy on the basis suggested, they would be willing to pay the sum of \$20,000, which, in view of the large amount expended by them not only for filling in the property, but also for building the bulkhead and filling the land which will be used as the exterior street, is a most liberal settlement for the City.

I shall be much obliged if you will give this matter your kind and early attention, as I am most desirous, if a settlement is to be made, that it should be reached without delay. Of course this suggestion for a settlement is entirely without prejudice to our defense in the action and without admitting any rights on the part of the City to the property in question or any part of it.

I inclose herewith a diagram of the property copied from map in Department of Docks, which shows the proposed exterior street.

which shows the proposed exterior street.

Very truly yours, DANIEL LORD. OFFICE OF THE COUNSEL TO THE CORPORATION, NEW YORK, December 24, 1897.

Hon. Ashbel P. Fitch, Comptroller:

Sir.—I beg to acknowledge the receipt of your communication of December 22, 1897, relative to the proposed settlement between the City and the Consolidated Gas Company as to the ownership of a piece of property at Ninety-eighth and Ninety-ninth streets, East river.

You state that Mr. Daniel Lord informed you that such a settlement is under consideration in my office and your request to be informed as soon as I reach a conclusion with reference thereto.

The action referred to was commenced on June 4, 1891, by the service of a summons and complaint upon the defendant, and an answer was served in October, 1891.

The action is therefore at issue and awaiting a trial. The action was brought to recover possession of lands between Ninety-eighth and Ninety-ninth

streets, Harlem river, easterly of the high water mark. In the answer the defendant claims title by adverse possession.

The papers in the suit were transmitted to your office on October 21, 1897, and were returned

to this office December 22, 1897.

Among the papers returned are a communication from Daniel Lord to you relative to a settlement of this suit and the report of the Engineer of the Finance Department.

Since October, 1897, several consultations have been had with Mr. Daniel Lord with reference

to a settlement of this action.

Mr. Lord has informed this office that his client has expended in improving said land the sum of \$60,000; that his client is willing to waive any claim to so much of the land as lies within the lines of the exterior street laid out by the Department of Docks, and in view of the large sum expended by the company improving the land in question, to pay the sum of \$20,000 for a grant of the rest of the land involved in the action, lying between high water mark and the westerly side of the exterior street without any whartage rights.

These terms are substantially the same as set forth in Mr. Lord's communication to you of

October 20, 1897.

The Engineer of the Finance Department states in his report that in his opinion the value of the land for which a grant is asked is \$82,773, and that an inspection of the ground shows the bulkheads built and the land filled in, all of which go toward making up the estimate of the value.

The title to the premises in question was vested in the City of New York by the Dongan Charter and the provision of chapter 285, Laws of 1852.

Linder the requiring of this get the adjacent ower is entitled to the pre-emptive right to any

Under the provisions of this act the adjacent owner is entitled to the pre-emptive right to any grant to be made by the City.

In case of a trial of the action, and a result upon such trial favorable to the City, Mr. Lord's client would still be entitled to the pre-emptive right to any grant issued by the City.

There is, therefore, no objection to the issuance of a grant to the Consolidated Gas Company of so much of said premises as is not required for public purposes upon such terms and conditions as to the Commissioners of the Sinking Fund seem meet and proper.

As to what compensation should be paid by the said company for such grant, is a question which rests entirely with the Commissioners of the Sinking Fund, and this office has, in the past, refused to pass upon the same.

refused to pass upon the same.

Upon the issuance of a grant to the Consolidated Gas Company, this office will take the

ressary steps to have the action terminated.

I herewith return Mr. Lord's letter and the report of the Engineer of the Finance Department.

Yours respectfully, WM. L. TURNER, Acting Counsel to the Corporation.

Law Department,
Office of the Counsel to the Corporation,
New York, December 27, 1897.

Hon. ASHBEL P. FITCH, Comptroller:
SIR- On December 24 I addressed you a letter relative to a proposed settlement between the City and the Consolidated Gas Company, as to the ownership of the piece of property at Ninety-eighth and Ninety-ninth streets, East river. This letter was in reply to one from you, dated December 22, stating the terms of a proposition which had been made to you by Mr.

Daniel Lord, attorney for the gas company.

In my letter I said to you that there was no objection to the issuance of a grant to the Consolidated Gas Company of so much of said property as is not required for public purposes upon such terms and conditions as to the Commissioners of the Sinking Fund might seem meet and proper, but that I felt that the question of what the amount of such compensation should be was a matter for the determination of the Commissioners of the Sinking Fund rather than myself.

You have suggested, however, that in view of the fact that the matter is now in litigation and therefore, in a measure, within the control and direction of this Department, it would not be improper for me to make a suggestion touching the amount of compensation to be paid by the gas

I feel some diffidence in making such suggestion, because I am not, perhaps, fully advised as to the probable value of the piece of land in question, but in view of all the circumstances in the case, and especially in view of the fact that such a compromise as is suggested will end a somewhat doubtful litigation, and acting upon the best information at my disposal, I feel justified in saying to you that it seems to me that the sum of \$20,000, offered to be paid by the gas company, would afford a reasonable basis for settlement.

Yours very truly,

FRANCIS M. SCOTT, Counsel to the Corporation.

FINANCE DEPARTMENT, December 4, 1897.

Hon. ASHBEL P. FITCH, Comptroller:

Hon. ASHBEL P. FITCH, Comptroller;

SIR- Relative to the matter of the communication of Daniel Lord, Esq., of October 20, 1897, to the Comptroller, in which he offers the sum of \$20,000 as a compromise in the suit of the City of New York against the Consolidated Gas Company, to recover possession of a plot of ground lying between Ninety-eighth and Ninety-ninh streets, bounded westerly by high water and easterly by the bulkhead on Harlem river, and also offering to "exclude from the release to my clients and they would release to the City their claim for comp nsation for land included in the exterior street which has been laid along the bulkhead line," it does not appear to me that I have anything more to report than my estimate of the value of the property.

The calculation of the Dock Department makes the area of the property involved 73,000 square feet, according to the lines given on the Department's map.

If we deduct from this area of the whole plot the area of the property involved 73,000.

If we deduct from this area of the whole plot the area of the exterior street, 27,013 square feet, there will remain 45,987 square feet, equal to 18.394 city lots, 25 by 100 feet.

I estimate the value of these lots at \$4,500 each, which would make a total for the 18.394 lots of \$82.773.

An inspection of the ground shows the bulkhead built and the land filled in, all of which go

An inspection of the ground shows the bulkhead built and the land filled in, all of which go toward making up the estimate of the value. Mr. Lord states that the work of building the bulkhead and filling in was done at an expense to the company of more than \$60,000.

I should consider the offer of Mr. Lord to pay \$20,000 too low. I think there should be demanded for so valuable a piece of property a larger sum of money. It is difficult to fix any exact value of the interest of the City in this property, in view of the amount expended for improvements. But I should suppose that a sum between \$25,000 and \$30,000 might be considered as a fair amount in compromise and settlement.

Respectfully, EUG. E. McLEAN, Engineer. 1692

APPRAISEMENT.

To the Commissioners of the Sinking Fund: GENTLEMEN-The undersigned, the Comptroller and the Commissioner of Public Works, in accordance with the provisions of section 91 of Article VI. of chapter 3 of the Revised Ordinances of 1897, have examined and inquired into the facts relating to the petition to the Commissioners of the Sinking Fund, of the Consolidated Gas Company of New York, dated October 20, 1897, for a release or grant from the Corporation or the City of New York of a certain piece or parcel of land equal in area to 18.394 city lots, as shown upon a map attached to said petition, which was originally below

high-water mark on the East or Harlem river, between Ninety-eighth and Ninety-ninth streets, First avenue and Exterior street, in the Twellth Ward, in said city, and is now filled in and made solid ground; and they report that, in their judgment, the sum of twenty-seven thousand five hundred dollars should be charged as consideration for such release or grant of said land; all arrears of taxes and assessments for public improvements, with the accrued interest thereon, to be paid by the petitioner before the delivery of said deed or release.

ASHBEL P. FITCH, Comptroller,

CHARLES H. T. COLLIS, Commissioner of Public Works.

Resolved, That the Commissioners of the Sinking Fund do hereby approve of and agree to the valuation of the interest of the City of New York reported by the Comptroller and the Commissioner of Public Works, appraising and fixing the amount of twenty-seven thousand five hundred dollars (\$27,5000), which, in their judgment, should be charged as the consideration for a release or grant of a certain plot, piece or parcel of land formerly under water and now filled in, between high and low water marks on the East or Harlem river, bounded and described as follows:

Al: those certain lots, pieces and parcels of land formerly under water, situate, lying and being in the Twelfth Ward of the City of New York, bounded on the north by the southerly line of Ninety-ninth street, and on the south by the northerly line of Ninety-eighth street, and on the east by the westerly line of the Exterior street as now established by law, and on the west by the original line of high water from its intersection with the southerly line of Ninsty-ninth street as it winds and turns to its intersection with the easterly line of First avenue; thence southerly to the point of intersection of the easterly line of First avenue with the northerly line of Ninety eighth street;

-and do fix the sum of twenty-seven thousand five hundred dollars (\$27,500), as the amount to be charged and paid as the consideration for a grant or release of the City's interest in said land, free and clear from taxes and assessments thereon; and the Comptroller hereby is authorized and directed to cause a grant or deed of conveyance to be issued to the Consolidated Gas Company of New York, or the party who may be legally entitled to receive the same, to be executed by the Mayor and the Clerk of the Common Council, when prepared and approved by the Counsel to the

The report was accepted and the resolution unanimously adopted.

The Comptroller offered the following:

Resolved, That the Commissioners of the Sinking Fund hereby approve of the bill of James Brown Lord, Architect of the new Court-house of the Appellate Division of the Supreme Court in the First Department, of five thousand four hundred and seventy-four dollars and twenty cents (\$5,474.20), being a third payment on account of professional services rendered, and that the Comptroller be and hereby is authorized to pay the same, as provided by chapter 196 of the Laws of 1897.

Which was unanimously adopted.

The following communication was received from the Board of Docks:

DEPARTMENT OF DOCKS, December 28, 1897.

EDGAR J. LEVEY, Esq., Secretary Sinking Fund Commission:

SiR-I transmit herewith, for the approval of the Commissioners of the Sinking Fund, the following papers relating to the improvement of the Barclay Street Pier and bulkhead;

t. In quadruplicate original agreement between the Mayor, etc., of the City of New York, by the Board of Docks, and Frederic W. Rhinelander and others; this is the principal agree-

2. In quadruplicate original agreement between the Mayor, etc., of the City of New York, by the Board of Docks, of one part, Frederic W. Rhinelander and others of another part, and the New York Central and Hudson River Railroad Company of the third part; this agreement gives

New York Central and Hudson River Kanroad Company of the third part; this agreement gives the assent of the lessee, the railroad company, etc.

I also transmit, for the approval of the Commissioners of the Sinking Fund, the following agreements in relation to the improvement of the Park Place Pier and bulkinead:

1. Agreement in quadruplicate between the Mayor, etc., by the Board of Docks and William Rhinelander and others; this is the principal agreement.

2. Agreement in quadruplicate between the Mayor, etc., by the Board of Docks, of the one part, William Rhinelander and others of the second part, and the New York Central and Hudson Places Reallead Company of the third part; this agreement rives the assent of the railroad company. River Railroad Company of the third part; this agreement gives the assent of the railroad com-

pany, etc.
Will you please submit the same to the Commissioners of the Sinking Fund at their meeting to be held this day?

Yours respectfully, GEO. S. TERRY, Secretary. DEPARTMENT OF DOCKS, December 28, 1897.

EDGAR J. LEVEY, Esq., Secretary Sinking Fund Commission:

SIR-I transmit herewith agreements between the Rhinelanders, the New York Central and

SIR—I transmit herewith agreements between the Rhinelanders, the New York Central and Hudson River Railroad Company and this Department, for the improvement of the water front, under the "New Plan" in the vicinity of Park place and Barclay street, North river, which were approved by the Commissioners of the Sinking Fund this day.

Yours respectfully,

GEO. S. TERRY, Secretary.

This Indenture, made the 16th day of December, 1897, by and between the Mayor, Aldermen and Commonalty of the City of New York, by the Board of Docks, party of the first part, and Frederic W. Rhinelander, Mary Rhinelander King, Alice Davis (wife of Gherardi Dav s), Ellen King, Elizabeth M. Stevens, Lucille M. Stevens, an infant, by Elizabeth M. Stevens, her special guardian, apported by an order of the Supreme Court entered on the 21st day of December, 1897; Albert Horatio Gallatin, Frederic Gallatin, Albert Rolaz Gallatin, Francis Dawson Gallatin, John de Courcy Ireland, Helen Dawson Gallatin, James Nicholson Gallatin and Frederic Gallatin, Jr, infants, by Elizabeth D. Gallatin, their special guardian, appointed by an order of the Supreme Court entered on the 20th day of December, 1897; William C. Renwick, John G. Steenken and Edward J. Brockett, as sole remaining trustees under the last will and testament of William R. Renwick deceased; Mary R. Callender, Mary R. Swan, Anne E. Renwick, Lucretia S. Jones, Catharine A. Newbold, Thomas Newbold, Frederic R. Newbold, Edith Newbold and Eliza L. Edgar, parties of the second part, and Frances D. Rhinelander, wife of Frederic Gallatin; wife of Albert Horatio Gallatin; Almy Goelet Gallatin, wife of Frederi Gallatin; Harriet Lawrence Gallatin, wife of Francis Dawson Gallatin, Sarah L. Newbold, wife of Thomas Newbold; John A. King, as tenant by the cortesy of the estate of Ma:y Colden King, deceased, and Elizabeth M. Stevens, as guardian in socage of Lucille M. Stevens, an infant, parties of the third part, witnesseth:

Whereas. The parties hereto of the second part are the owners and proprietors of the third part, witnesseth :

of the third part, witnesseth:

Whereas, The parties hereto of the second part are the owners and proprietors of all rights of wharfage, cranage, advantages, emoluments and hereditaments appurtenant to the wharf property hereinafter described; and,

Whereas, Of said parties of the third part, Francis D. Rhinelander, Louisa B. Gallatin, Almy Goelet Gallatin, Harriet Lawrence Gallatin and Sarah L. Newbold have inchoate rights of dower in the shares of said property belonging to their respective husbands; and John A. King has an estate by the curtesy in so much of said property as belonged to Mary Colden King at the time of her decease, and which now belongs to Mary Rhinelander King, Alice Davis, wife of Gherardi Davis, and Ellen King; and Elizabeth M. Stevens as Guardian in Socage of Lucille M. Stevens, is a party to a certain lease for years of said property, which said lease was made by her as such guardian, together with the owners of said property, to the New York Central & Hudson River Railroad Company; and,

Whereas, Under and pursuant to the provisions of section 715 of chapter 410 of the Laws of 1882, as amended by chapter 397 of the Laws of 1893, the Department of Docks, with the approval of the Commissioners of the Sinking Fund, is empowered to agree, license and permit owners of any bulkheads or piers or water rights to make the necessary improvements upon their bulkhead, piers or water rights so as to conform to the plan already adopted and approved by said Commissioners of the Sinking Fund, or to be hereafter adopted and approved by said Commissioners of the Sinking Fund, or to be hereafter adopted and approved during the period which shall intervene prior to the extinguishment of such private ownerships by the Mayor, Aldermen and Commonalty of the City of New York, such improvements to be made by such owners under the supervision of the Department of Docks at the cost and expense of such private owners for such improvements, and as to wharfage and other riparian rights thereon and therefrom as may b

be agreed upon; and
Whereas the Board governing the said Department of Docks on the 18th day of November,
1897, adopted the following preamble and resolutions, to wit:
Whereas, Under and pursuant to the provisions of chapter 397 of the Laws of 1893, the
Department of Docks is empowered, with the approval of the Commissioners of the Sinking Fund,
to agree, license and permit private owners of any bulkheads, piers or water rights, to make the

necessary improvements upon the piers, bulkheads and wharves, so as to conform to the plan already adopted by said Department of Docks and approved by the Commissioners of the Sinking Fund, or to be thereafter adopted and approved during the period which shall intervene prior to the extinguishment of such private ownership by the Mayor, Aldermen and Commonalty of the City of New York, such improvements to be made by such owners under the supervision of the Dock Department, at the cost and expense of such private owners, in the first instance, and upon such reasonable terms as to reimbursing said private owners for the expense of such improvements and as to wharfage and other riparian rights thereon and therefrom; and

Whereas, Frederic W. Rhinelander, John A. King, Mary Rhinelander King, Alice Davis, Ellen King, Elizabeth M. Stevens, individually, and as Guardian in Socage of Lucille M. Stevens, Albert Horatio Gallatin, Frederic Gallatin, Albert Rolaz Gallatin, Francis Dawson Gallatin, James Nicholson Gallatin, Frederic Gallatin, Jr., William C. Renwick, John G. Steenken and Edward J. Brockett, Trustees under the Last Will and Testament of Wilham R. Renwick, Mary R. Calendar, Mary R. Swan, Annie E. Renwick, Lucretia S. Jones, Catharine A. Newbold, Thomas Newbold, Frederic R. Newbold, Edith Newbold and Eliza L. Edgar, are the owners and proprietors of all rights of wharfage, cranage, advantages, emoluments and hereditaments appurtenant to the following described wharf property, viz.:

R. Calendar, Mary R. Swan, Annie E. Renwick, Lucretia S. Jones, Catharine A. Newbold, Thomas Newbold, Frederic R. Newbold, Edith Newbold and Eliza L. Edgar, are the owners and proprietors of all rights of wharfage, cranage, advantages, emoluments and hereditaments appurtenant to the following described wharf property, viz.:

"All that certain wharf or pier known as Pier, old No. 25, North River, at foot of Barclay street, together with the bulkhead adjoining said pier to the north thereof, extending one-half the distance to Pier, old No. 27, North River, such bulkhead being in length along the westerly line of West street as laid out by law, about 87 feet, making, with the width of said Pier, old No. 25, a total length of about 137 feet on the westerly side of West street, together with the rights of wharfage, cranage, emoluments and appurtenances connected with said pier and bulkhead," including any and all right, title and interest they may have in and to Pier, old No. 26, as it formerly existed; and

Whereas, The Department of Docks is desirous to have the said pier at the foot of Barclay street and the adjacent bulkhead extended in accordance with the plan heretofore adopted by the Department of Docks and approved by the Commissioners of the Sinking Fund, and the said owners and proprietors are willing to have the said work done at their expense in consideration of the rights and privileges hereinafter given them; therefore, be it

Resolved, That the Department of Docks, for the purpose of reimbursing said private owners for the expense of said improvements and as to the wharfage, cranage and other riparian rights thereon and therefrom, hereby agree, license and permit, subject to the approval of the Commissioners of the Sinking Fund, the said private owners of the hereinbefore described wharf property, to wit, the pier and bulkhead at the foot of Barclay street and bulkhead at the foot of Barclay street had private owners shall relinquish to the hereinbefore described by the Department of Docks and approve whartage, cranage and other emoluments in the new bulkhead, and in the extension of said pier as are appurtenant to the bulkhead as now or heretofore constructed, and to the existing pier, and such rights shall attach to and apply to the new bulkhead to be built under the agreement to be made pursuant to these resolutions, and also to the extension of the pier when the same shall be lengthened, and the same shall belong solely and exclusively to said owners of the existing bulkhead and pier hereinafter named, and all wharfage, cranage, advantages and other emoluments arising or to accrue from said new bulkhead and from the said pier, as extended, shall be enjoyed and held by said owners in the same manner and by the same estate as they now hold and enjoy the wharfage, cranage and other emoluments arising from the old bulkhead and pier.

Provided, however, and it is agreed by the said Dock Department and the said owners that said owners shall pay to the Mayor, Aldermen and Commonalty of the City of New York of the said Department of Docks in their behalf, the sum of twenty-five cents per annum, payable quarterly on the usual quarter days, by reason of and as compensation for the excess, if any, of area for each

on the usual quarter days, by reason of and as compensation for the excess, if any, of area for each square foot of the lands under water covered by the extension of said Pier, old No. 25, beyond that covered by the portion of the Piers, old No. 25 and old No. 26, lying between the westerly side of West street as enlarged and widened in accordance with the plans of the Commissioners of

Resolved, That in case at any time in the future the Mayor, Aldermen and Commonalty of the City of New York shall seek to acquire the rights hereinabove referred to by process of law or by private agreement according to law, they shall pay said owners such an amount as may be determined upon in the proceedings for the acquisition of said rights, or be agreed upon by said owners and the Dock Department to be the value of the rights of wharfage, cranage and other emoluments appertaining to the new bulkhead constructed by said parties under this resolution upon the new lines, and of the rights and property of the said parties in and to the said pier as the same shall be extended under and pursuant to this agreement.

And to the faithful performance of these stipulations, the said Mayor, Alderman and Commonalty of the said.

And to the faithful performance of these stipulations, the said Mayor, Aldermen and Commonalty of the City of New York, their successors and assigns and said owners and proprietors, and the heirs and assigns of said owners and proprietors of the said premises, are to be mutually bound

Resolved, That the Counsel to the Corporation be requested to prepare an agreement which will carry into effect the terms and conditions of the foregoing resolutions, provided that the owners of all the rights of wharfage, cranage, advantages, emoluments and hereditaments appurtenant to the wharf property described in these resolutions, file, in the office of the Department of Docks, within thirty days after the receipt of a copy of the foregoing preambles and resolutions, a written acceptance of the terms and conditions of said resolutions; and

Whereas, The par ies hereto of the second part, who are the owners of said property, did, within thirty days from receipt by them of a copy of the foregoing preambles and resolutions, file, in the office of the Department of Docks, a written acceptance of the said resolutions;

Now, thererefore, this indenture witnesseth:

First—That the said party of the first part hereby gives license and permission to the parties of the second part to extend the line of said bulkhead and build a sea wall upon a line two hundred and fifty feet westerly from the inner or easterly side of West street and to fill in with solid filling behind the same and complete and finish the said work all in accordance with the plan or plans adopted by the said Department of Docks, at the cost and expense of the said parties of the second part.

The said parties of the second part covenant and agree that the work necessary to be done, and the labor and materials necessary therefor shall be done and furnished by the Department of Docks, and that they, the said parties of the second part, will pay to the Department of Docks for and on behalf of the parties of the first part, upon requisition upon them by the Department of Docks, the reasonable cost and expense of performing such work and furnishing such labor and

materials.

And the parties of the second part, for and in consideration of such license and permission, and for and in consideration of the wharf property hereinafter conveyed to them by the said party of the first part, hereby relinquish unto said party of the first part all the rights of wharfage, cranage, emoluments, and hereditaments appurtenant to all that bulkhead on the westerly side of West street as it exists at the date of this indenture from the northerly line of the said Pier, old No. 25, and extending northerly along said westerly side of West street one-half the distance to Pier, old No. 27, North river, such bulkhead being in length along the westerly line of West street, as laid out by law, about eighty-seven (87) feet, making with the width of said Pier, old No. 25, a total length of about one hundred and thirty-seven (137) feet on the westerly side of West street; also, all that portion of said Pier, old No. 25, North river, which lies between the bulkhead on the westerly side of West street, as it exists at the date of this agreement, and the new bulkhead-line adopted by the Department of Docks, and approved by the Commissioners of the Sinking Fund; also, all that pier now or formerly projecting from the said bulkhead, and now or formerly known as Pier, old No. 26, together with all rights of wharfage, cranage, emoluments and hereditaments appurtenant to said portion of said Pier, old No. 25, and appurtenant to said pier now or formerly known as Pier, old No. 26, the said bulkhead being shown on the map hereto annexed, and the said portion of said Pier, old No. 25, and said pier now or formerly known as Pier, old No. 26, being shown on the map hereto annexed and which is made part hereof, colored pink and shaded.

And the parties of the third part, for and in consideration of the premises and of one dollar to

And the parties of the third part, for and in consideration of the premises and of one dollar to each of them in hand paid, the receipt whereof is hereby acknowledged, do hereby remise and release unto said party of the first part, all their several rights, title and interests in and to said

To have and to hold the said hereinbefore described wharf property unto said party of the first part to their own use and behoof forever.

And the party hereto of the first part for and in consideration of the wharf property hereinabove conveyed by the parties of the second part, and for and as a reimbursement of the said parties of the second part for the cost and expense of the improvements to be made by them, or at their cost and expense, does hereby grant, bargain, sell, alien, remise, release and confirm, and by these presents has granted, bargained, sold, aliened, remised, released and confirmed unto the parties of the second part all the rights of wharfage, cronage, emoluments and hereditaments appurtenant to all t at bulkhead when completed, on a line two hundred and fifty (250) leet westerly from the inner or easterly side of West street, heretofore adopted by the Department of Docks and approved by the Commissioners of the Sinking Fund as the new bulkhead-line, and running northerly from the southerly side of Pier, old No. 25, at the foot of Barclay street, along said new bulkhead-line to a point therein one half the distance between the northerly line of Pier, old No. 25, and the southerly line of Pier, old 27, being about one hundred and thirty-seven (137) feet; and also all to a point therein one half the distance between the northerly line of Pier, old No. 25, and the southerly line of Pier, old 27, being about one hundred and thirty-seven (137) feet; and also all the rights of wharfage, cranage, emoluments and hereditaments appurtenant to that portion of Pier, old No. 25, already existing and extended at the date of this agreement and to that portion of said pier, when completed, which is further to be extended so as to conform to the plan heretofore adopte: by said Department of Docks and approved by the Commissioners of the Sinking Fund; said wharf property, now existing, being shown upon the map hereto annexed and made part hereof, colored pink and yellow, without shading.

To have and to hold the said wharf property to his, her, and their own use and behoof forever, subject to the payment, if any, bereinafter provided for.

And the said parties of the second part accept said conveyance and agree among themselves to hold and enjoy the said hereby conveyed premises in the same undivided shares and interests as they hold and enjoy, at the date of this indenture, the old bulkhead and piers and the wharfage, cranage and other emoluments arising from the old bulkhead and piers by this instrument conveyed to the party of the first part.

cranage and other emoluments arising from the old bulkhead and piers by this instrument conveyed to the party of the first part.

And the parties hereto of the second part hereby covenant, promise and agree, to and with the party hereto of the first part, that the said parties of the second part shall and will, well and truly, and without any manner of deduction, abatement, fraud or delay, pay or cause to be paid to the said party of the first part, its successors or assigns, at the office of the Board of Docks, their successors or successor, yearly and every year forever after the date of this agreement or until such time as the party hereto of the first part shall acquire said wharf property herein conveyed to the parties of the second part, by process of law or by private agreement according to law, the sum of twenty-five cents per annum, payable quarterly on the usual quarter days, by reason of and as compensation for the excess, if any, of area for each square foot of the lands under water covered by the extension of the said Pier, old No. 25, beyond that covered by the portions of the said Piers, old No. 26, lying between the westerly side of the old West street and the westerly side of West street as enlarged and widened in accordance with the plan of the Department of Docks and approved by the Commissioners of the Sinking Fund.

And it is further mutually agreed and covenanted by and between the parties of the first and second parts hereto that in case the Mayor, Aldermen and Commonalty of the City of New York, shall at any time seek to acquire the rights hereinbefore conveyed to the parties hereto of the second

second parts hereto that in case the Mayor, Aldermen and Commonalty of the City of New York, shall at any time seek to acquire the rights hereinbefore conveyed to the parties hereto of the second part, by process of law or private agreement according to law, the said party hereto of the first part shall pay said owners, the parties of the second part, such an amount as may be determined upon in the proceeding for the acquisition of said rights or may be agreed upon by the said parties hereto of the second part and the Department of Docks with the approval of the Commissioners of the Sinking Fund to be the value of the rights of wharfage, cranage and other emoluments appurtenant to the new bulkhead constructed by the parties hereto upon the new lines and of the rights and property in and to the said Pier, old No. 25, as the same shall be extended under and pursuant to this agreement.

And it is further mutually covenanted and agreed by and between the parties hereto that the terms, conditions and covenants herein contained on the part of the party hereto of the first part shall be binding upon it, its successors and assigns and that the terms, conditions and covenants herein contained on the part of the parties of the second and third parts shall be binding upon them, their heirs, executors, administrators, successors and assigns.

And it is further mutually agreed by and between the parties hereto that this indenture shall be of no force or effect unless the same is approved by the Commissioners of the Sinking Fund, which said approval shall be evidenced by a certificate of approval of said Commissioners of the Sinking Fund to be endorsed upon this indenture.

In witness whereof, the Board of Docks has caused these presents to be executed in quadrupli-

In witness whereof, the Board of Docks has cau-ed these presents to be executed in quadruplicate in conformity with its by laws, by its President, Treasurer and Secretary for and on behalf of the said Mayor, Aldermen and Commonalty of the City of New York, and the parties hereto of the second and third parts have severally hereunto subscribed their names and affixed their seals the day and year first above written.

and year first above written.	
[SEAL]	E. C. O'BRIEN, President, EDWIN EINSTEIN, Treasurer, GEO. S. TERRY, Secretary.
F. W. Rhinelander.	[L. S.]
Geo. Welwood Murray.	1
Mary Khinelander King.	[L. S.]
Alice Davis.	[L. S.] [L. S.] [L. S.]
Ellen King.	L. S. 1
Elizabeth M. Stevens.	L. s. 1
Elizabeth M. Stevens, special guardia	
Witness as to Elizabeth M. St lander, Jr.	evens, special guardan for Luciille M. Stevens, F. W. Rhine-
Albert Horatio Gallatin.	[1. S.]
Frederic Gallatin,	[L. S.] [L. S.] [L. S]
Albert R. Gallatin.	[L.S.]
Francis D. Gallatin.	[1. s.]
By E. A. Cruikshank, attorney.	
John DeCourcy Ireland.	[L. S.]
Helen D. Gallatin.	[L. S.]
James Nicholson Gallatin, by Elizabe	e h D. Gallatin as special guardian. [L. s.] D. Gallatin as special guardian. [L. s.]
Frederic Gallatin, Jr , by Elizabeth	D. Gallat n as special guardian. [L. S.]
Wm. C. Renwick, Trustee.	[L. S.]
John G. Steenken, Trustee.	[L. S.] [L. S.] [L. S.]
Edward J. Brockett, Trustee.	[L. S.]
Frederic Gallatin, Jr, by Elizabeth Wm. C. Renwick, Trustee. John G. Steenken, Trustee. Edward J. Brockett, Trustee. Sole remaining trustees under th Mary R. Callender.	he last will and testament of William R. Renwick, deceased.
Mary R. Callender.	[L. S.]
Mary R. Swan.	[L, S.] [L, S.] [L. S.]
Annie E. Renwick.	[L. S.]
By Wm. B. Macomber, attorne	y.
Witness as to Win. B. Macombe	r, attorney, Charles P. Howland.
Lucretia S. Jones.	[L. S.]
By Geo. V. N. Baldwin, attorney	
Catherine A. Newbold.	[L. S.]
Thos. Newbold.	L. S. L. S.
Fred'c R. Newbold.	L. S.

Edith Newbold.

Witness as to Catherine A. Newbold, Thos. Newbold, Fred'c R. Newbold, Edith Newbold, F. W. Rhinelander, Jr.

Eliza L. Edgar.

By F. W. Rhinelander, attorney.

Frances D, Rhinelander.

L. S.]

Louisa B, Gallatin.

[L. S.] [L. S.] [L S.] ouisa B, Gallatin Almy Goelet Gallatin. Harriet Laurence Gallatin. By E. A. Cruikshank, attorney. Sarah L. Newbold.

Sarah L. Newbold.

Witness as to Sarah 'L. Newbold, F. W. Rhinelander, Jr.

John A. King, as tenant, etc.

[L. s.]

Elizabeth M. Stevens, as guardian in socage for Lucille M. Stevens.

Lucille M. Stevens, by Elizabeth M. Stevens as special guardian.

Witness as to Lucille M. Stevens by Elizabeth M. Stevens as special guardian,

Rhinelander Ir.

Rhinelander Ir.

State of New York, City and County of New York, ss.:

On this 16th day of December, A. D. 1897, before me personally appeared E. C. O'Brien, President of the Department of Docks in the City of New York, and Edwin Einstein, Treasurer, and George S. Terry, all to me personally known, who, being by me duly sworn, did severally depose and say that they are respectively President, Treasurer and Secretary of the Department of Docks of the City of New York; that they and each of them reside in the City of New York, and that they have affixed their hands to the foregoing instrument as such President, Treasurer and Secretary, respectively, by virtue and authority of a resolution of the said Department of Docks adopted the 18th day of November, 1897, and in accordance with the said resolution have caused the seal of the said Department to be hereunto affixed.

DANL. D. BARRY. Commissioner of Deeds, N. Y. Co.

DANL. D. BARKY, Commissioner of Deeds, N. Y. Co.

State of New York, City and County of New York, ss. :

On this twentieth day of December, in the year 1897, before me personally came Frederic W. Rhinelander and Francis D. Rhinelander, to me known, and known to me to be two of the

individuals described in and who executed the foregoing instrument, and severally acknowledged that they executed the same.

G. MORGAN BROWNE, Notary Public, New York County.

State of New York, City and County of New York, ss.:

On this twenty-first day of December, in the year 1897, before me personally came John A. King, Mary R. King, Mary R. Callender and Mary R. Swan, to me known and known to me to be four of the individuals described in and who executed the foregoing instrument and severally acknowledged that they executed the same.

G. MORGAN BROWNE, Notary Public, New York County.

State of New York, City and County of New York, ss. :

On this twentieth day of December, in the year 1897, before me personally came Elizabeth M. Stevens and Albert Horatio Gallatin, to me known and known to me to be two of the individuals described in and who executed the foregoing instrument, and they acknowledged that they executed the same.

W. L. DEBOST, Notary Public, Richmond and New York Cos.

State of New York, City and County of New York, ss. :

On this 22d day of December, A. D. 1897, before me personally appeared Edwin A. Cruikshank, to me known and known to me to be the attorney in fact of Francis D. Gallatin, the individual described in and who executed the foregoing instrument by the said E. A. Cruikshank, Attorney, and he, the said E. A. Cruikshank, duly acknowledged to me that he executed said instrument as the act and deed of the said Francis D. Gallatin by virtue of a power of attorney, duly executed by the said Francis D. Gallatin, dated April 14, 1897, and recorded on the 26th day of April, 1897, in the office of the Register of the City and County of New York, in Liber 6, of Powers of Attorney, page 64. of Attorney, page 65.

W. L. DEBOST, Notary Public, Richmond and New York Cos.

State of New York, City and County of New York, ss.:

On this 22d day of December, A. D. 1897, before me personally appeared Edwin A. Cruikshank, to me known and known to me to be the attorney in fact of Harriet Lawrence Gallatin, the individual described in and who executed the foregoing instrument by the said E. A. Cruikshank, Attorney, and he, the said E. A. Cruikshank, duly acknowledged to me that he executed said instrument as the act and deed of the said Harriet Lawrence Gallatin by virtue of a power of attorney, duly executed by the said Harriet Lawrence Gallatin dated April 14, 1897, and recorded on the 26th day of April, 1897, in the office of the Register of the City and County of New York, in Liber 6 of Powers of Attorney, page 64.

W. L. DEBOST, Notary Public, Richmond and New York Cos.

State of New York, City and County of New York, ss.:

On the twenty-second day of December, A. D. 1897, personally came and appeared before me, Frederic Gallatin, Almy Goelet Gallatin, Albert R. Gallatin, Louisa B. Gallatin, John De Courcy Ireland and Elizabeth M. Stevens, guardian, to me personally known, and known to me to be six of the persons described in and who executed the foregoing instrument, and severally acknowledged

W. L. DEBOST, Notary Public, Richmond and New York Cos.

State of New York, City and County of New York, ss.:

On the 27th day of December, A. D. 1897, personally came and appeared before me Alice Davis and Ellen King, to me personally known, and known to me to be two of the persons described in and who executed the foregoing instrument, and severally acknowledged that they executed the same.

GHERARDI DAVIS, Notary Public, New York County.

State of New York, City and County of New York, ss.:

On this twentieth day of December, 1897, before me personally came Frederic W. Rhinelander, known to me to be the attorney in fact of Eliza L. Edgar, the person described in and who executed the foregoing instrument by her said attorney, and the said F. W. Rhinelander acknowledged to me that he executed the same as the act and deed of Eliza L. Edgar, therein described and for the purposes therein mentioned, by virtue of a power of attorney bearing date the twenty-first day of April, 1896, and recorded in the office of the Register of the City and County of New York on the twenty-third day of December, 1897.

G. MORGAN BROWNE, Notary Public, New York County.

State of New York, City and County of New York, ss.:

On this 27th day of December, 1897, before me personally appeared Elizabeth D. Gallatin, special guardian for James N. Gallatin, and the said Elizabeth D. Gallatin, special guardian for Frederick Gallatin, Junior, and Helen D. Gallatin, to me known and known to me to be three of the persons described in and who executed the foregoing instrument, and severally acknowledged to me that they executed the same.

GHERARDI DAVIS, Notary Public, New York County.

State of New York, City and County of New York, ss.:

On this twenty-first day of December, 1897, before me personally came and appeared John G. Steenken and Edward J. Brockett, and on the twenty-third day of December, 1897, before me personally came and appeared William C. Renwick, all to me known, and known to me to be the sole remaining trustees under the last will and testament of William R. Renwick, deceased, and to be three of the individuals described in and who executed the foregoing instrument, and severally acknowledged that they executed the same.

G. MORGAN BROWNE, Notary Public, New York County.

State of New York, City and County of New York, ss.:

On this 27th day of December, 1897, before me personally came Frederic W. Rhinelander, Jr., one of the subscribing witnesses to the foregoing instrument, with whom I am personally acquainted, who, being by me duly sworn, said that he resided in the City of New York, that he knew Catherine A. Newbold, Thomas Newbold, Frederic R. Newbold, Edith Newbold and Sarah L. Newbold, and knew them to be five of the individuals described in and who executed the foregoing instrument, that he was present and saw them execute the same and that he thereupon subscribed his name as a witness thereto.

CHARLES P. HOWLAND, Notary Public, New York Co.

On this twenty-first day of December, A. D. 1897, before me personally appeared George V. N. Baldwin, to me known and known to me to be the attorney in fact of Lucretia S. Jones, the individual described in and who executed the foregoing instrument by the said George V. N. Baldwin, attorney, and he, the said George V. N. Baldwin, duly acknowledged to me that he executed said instrument as the act and deed of the said Lucretia S. Jones, by virtue of a power of attorney, duly executed by the said Lucretia S. Jones, dated May 4, 1896, and recorded on the 26th day of March, 1897, in the office of the Register of the City and County of New York, in Liber of Powers of Attorney, page

[SEAL]

G. A. STIMPSON, Notary Public, Kings Co., N. Y.

Certificate filed in New York Co.

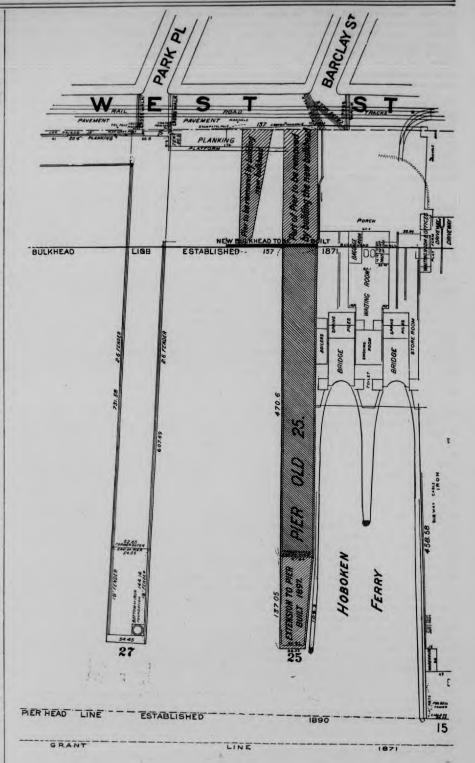
State of New York, City and County of New York, ss.:

On this 27th day of December, A. D., 1897, before me personally appeared William B. Macomber, to me known and known to me to be the attorney in fact of Annie E. Renwick, the individual described in and who executed the foregoing instrument by the said William B. Macomber, attorney, and he, the said William B. Macomber, duly acknowledged to me that he executed said instrument as the act and deed of the said Annie E. Renwick, by virtue of a power of attorney, duly executed by the said Annie E. Renwick, dated December 24, 1897, and recorded on the 27th day of December, 1897, in the office of the Register of the City and County of New York, in Liber of Powers of Attorneys, page

CHARLES P. HOWLAND, Notary Public, New York Co.

Approved as to form.

FRANCIS M. SCOTT, Counsel to the Corporation.



PIER HEAD LINE MODIFIED & ESTABLISHED 1897 BY SECY

This Agreement made this 16th day of December, 1897, between the New York Central and Hudson River Railroad Company, a corporation organized under the Laws of the State of New York (hereinafter called "The Railroad Company"), party of the first part; the Mayor, Aldermen and Commonalty of the City or New York (hereinafter called "The City of New York"), acting by the Board of Docks, party of the second part; Frederic W. Rhinelander, Mary Rhinelander King, Alice Davis (wife of Gherardi Davis), Ellen King, Elizabeth M. Stevens, Lucille M. Stevens, an infant by Elizabeth M. Stevens, her special guardian, appointed by an order of the Supreme Court, entered on the 21st day of December, 1897, Albert Horatio Gallatin, Frederic Gallatin, James Nicholson Gallatin and Frederic Gallatin, John DeCourcy Ireland, Helen Dawson Gallatin, James Nicholson Gallatin and Frederic Gallatin, Jr., infants, by Elizabeth D. Gallatin, their special guardian appointed by an order of the Supreme Court entered on the 20th day of December, 1897, William C. Renwick, John G. Steenken and Edward J. Brockett, as sole remaining Trustees under the last will and testament of William R. Renwick, deceased, Mary R. Callender, Mary R. Swan, Annie E. Renwick, Lucretia S. Jones, Catherine A. Newbold, Thomas Newbold, Frederick A. Newbold, Edith Newbold, Eliza L. Edgar, John A. King as tenant by the courtesy of the Estate of Mary Colden King, deceased, and Elizabeth M. Stevens, as guardian in socage of Lucille M. Stevens, an infant (hereinafter called "The Rhinelander Heirs") parties of the third part.

Witnesseth:

courtesy of the Estate of Mary Colden King, deceased, and Elizabeth M. Stevens, as guardian in socage of Lucille M. Stevens, an infant (hereinaster called "The Rhinelander Heirs") parties of the third part.

Witnesseth:

Whereas, The City of New York is about to enter into an agreement with the Rhinelander heirs and others, bearing date the 16th day of December, 1897, with respect among other things to the rights of wharfage, cranage, advantages, emoluments and hereditaments appurtenant to the following-described wharf property, to wit:

All that certain wharf or pier, known as Pier, old No. 25, at the foot of Barclay street, together with the bulkhead adjoining said pier to the north thereof extending one-half of the distance to Pier, old No. 27, North river, such bulkhead being in length along the westerly line of West street, as laid out by law, about 87 feet, making with the width of said Pier, old No. 25, a total length of about 137 feet on the westerly side of West street, together with the rights of wharfage, cranage, emoluments and appurtenances, connected with said pier and bulkhead; and, Whereas, The railroad company is the lessee of all the said rights of wharfage, cranage, advantages, emoluments and hereditaments under and by virtue of a lease dated the 14th day of October, 1891, and recorded in the office of the Register of the City and County of New York, on the 17th day of February, 1892, in Liber 9, section 1, page 228 of conveyances; Block 57.

Now, therefore, this agreement witnesseth:

That for and in consideration of the premises, and of the promises herein contained, and of the sum of one dollar paid to the railroad company by the City of New York, and the further sum of one dollar paid to the railroad company by the Rhinelander heirs, the receipt of which considerations is hereby acknowledged, it is covenanted and agreed as follows:

The railroad company admits and declares that it is aware of the terms of the said proposed agreement, and hereby assents to the same and to all the terms the

And it is further mutually covenanted between the parties hereto, that upon such surrender as aforesaid, by the railroad company, rent for the property so conveyed to the City of New York shall cease.

In consideration of the matters aforesaid, and of the benefits to accrue to the railroad company from the improvement of the said property in accordance with the terms of the said agreement between the Rhinelander Heirs and the City of New York, the railroad company hereby

[L. S.] [L. S.] [L. S.]

L. S.

L. S.

covenants and agrees that the alterations and improvements provided for by the said agreement may be made and completed as therein set forth; that as between the railroad company and the Rhinelander Heirs, no abatement or diminution of rent shall be made during or because of the Rhinelander Heirs, no abatement or diminution of rent shall be made during or because of the making or completing of said alterations or improvements; that from and after the completion of the said alterations and improvements the pier and bulkhead premises and rights conveyed through the said agreement by the City of New York to the Rhinelander Heirs, together with what will remain of the old pier demised by the said lease, shall be taken and deemed to be the demised premises included within the said lease for the remainder of the term thereby demised. That during the remainder of the said term, in consideration of the additional area then included within the demised premises, there shall be added to the rent reserved and payable under the said lease the sum of twenty-five cents per annum, payable at the times and in the manner required by the said lease, with respect to the rent originally reserved therein by reason of and as compensation for the excess, if any, of area for each square foot of the lands under water covered by the extension of said Pier, old No. 25, beyond that covered by the portion of the Pier, old No. 25 and Pier, old No. 26, lying between the westerly side of West street and the westerly side of West street as enlarged and widened in accordance with the plan of the Commissioners of Docks, and that the said lease, as hereby modified in respect of the premises demised and the amount of rent reserved, shall be and it hereby is ratified and continued in full force and effect.

In witness whereof, the party of the first part has caused its corporate seal to be affixed and these presents to be subscribed and executed by its President and Secretary, and the Board of Docks has caused these presents to be executed, in quadruplicate, in conformity with its by-laws by its President, Treasurer and Secretary for and on behalf of the Mayor, Aldermen and Commonalty of the City of New York, and the parties of the third part have severally hereunto subscribed their names and affixed their seals the day and year first above written.

[SEAL] THE NEW CENTRAL AND HUDSON RIVER RAILROAD COMPANY,

[SEAL] PROPERTY President

By CHAUNCEY M. DEPEW, Pesident.
E. C. O'BRIEN, President,
EDWIN EINSTEIN, Treasurer,
CEO S. TERRY Secretary.

Board of Docks. [SEAL] GEO. S. TERRY, Secretary, F. W. Rhinelander.

Geo. Welwood Murray.

Mary Rhinelander King.

Alice Davis.

Ellen King.

Elizabeth M. Stevens.

Elizabeth M. Stevens, Special Guardian for Lucille M. Stevens, F. W. Rhinelander, Ir. Mary R. Callender. Mary R. Swan. Annie E. Renwick. By Wm. B. Macomber, Attorney. Witness as to Wm. B. Macomber, Attorney, Charles P. Howland. Lucretia S. Jones.
By Geo. V. N. Baldwin, Attorney.
Catherine A. Newbold.
Thos. Newbold.
Fred'c R. Newbold.
Edith Newbold.
Witness as to Catharine A. Newbo lander, Jr. Albert Horatio Gallatin. Frederic Gallatin. Albert R. Gallatin. Witness as to Catharine A. Newbold, Thos. Witness as to Catharine A. Newbold, Thos. Newbold, Frederic Newbold and Edith Newbold, F. W. Rhinelander, Jr.

Eliza L. Edgar.

By F. W. Rhinelander, Attorney.
John A. King, as tenant, etc.

Elizabeth M. Stevens, as guardian in socage for Lucille M. Stevens.

[L. S.] Francis D. Gallatin.

By E. A. Cruikshank, Attorney.
John De Courcy Ireland. [L. S.] Helen D. Gallatin. James Nicholson Gailatin. [L. S. By Elizabeth D. Gallatin, as Special Guard-Lucille M. Stevens. [L. s.]

By Elizabeth M. Stevens, as Special Guard-Frederic Gallatin, Jr. [L. s.]
By Elizabeth D. Gallatin, as Special Guard-Witness as to Lucille M. Stevens, by Elizabeth M. Stevens, as Special Guardian, F. W. Rhinelander, Jr. N. C. Renwick, Trustee, [L. S.]
John G. Steenken, Trustee. [L. S.]
Edward J. Brockett, Trustee. [L. S.]
Sole remaining trustees under the last will
and testament of William R. Renwick, de-

ceased.

State of New York, City and County of New York, ss.:

On this 23d day of December, in the year 1897, before me personally came Chauncey M. Depew, to me known, who being by me duly sworn, did depose and say that he resides in the City of New York, that he is the President of the New York Central and Hudson River Railroad Company, the corporation described in and which executed the above instrument; that he knew the seal of said corporation, that the seal affixed to said instrument was such corporate seal, that it was so affixed by order of the Board of Directors of said corporation and that he signed his name thereto by like order.

IRA A. PLACE, Notary Public, City and County of New York.

IRA A. PLACE, Notary Public, City and County of New York.

State of New York, City and County of New York, ss.:

On this sixteenth day of December, A. D. 1897, before me personally appeared E. C. O'Brien, President of the Department of Docks in the City of New York, and Edwin Einstein, Treasurer, and George S. Terry, Secretary of the said Department, all to me personally known, who being by me duly sworn did severally depose and say, that they are respectively President, Treasurer and Secretary of the Department of Docks of the City of New York, that they and each of them reside in the City of New York, and that they have affixed their hands to the foregoing instrument as such President, Treasurer and Secretary, respectively, by virtue and authority of a resolution of the said Department of Docks adopted the 18th day of November, one thousand eight hundred and ninety-seven, and in accordance with the said resolution have caused the seal of the said Department to be hereunto affixed.

DANL D. BARRY, Commissioner of Deeds, N. Y. Co.

State of New York, City and County of New York, s:

On this twentieth day of December, in the year 1897, before me personally came Frederic
W. Rhinelander, to me known and known to me to be one of the individuals described in and who executed the foregoing instrument and acknowledged that he executed the same.

G. MORGAN BROWNE, Notary Public, New York County.

State of New York, City and County of New York, ss.:

On this twenty-first day of December, 1897, before me personally came John A. King, Mary R. King, Mary R. Callender and Mary R. Swan, to me known and known to me to be four of the individuals described in and who executed the foregoing instrument and severally acknowledged that they executed the same.

G. MORGAN BROWNE, Notary Public, New York County.

State of New York, City and County of New York, ss.:

On this twentieth day of December, in the year 1897, before me personally came Elizabeth M. Stevens and Albert Horatio Gallatin, to me known and known to me to be two of the individuals described in and who executed the foregoing instrument, and they acknowledged that they executed the same.

W. L. DEBOST, Notary Public, Richmond and New York Cos.

State of New York, City and County of New York, ss.:

On the twenty-second day of December, A. D. 1897, personally came and appeared before me Frederic Gallatir, Alfred R. Gallatin, John De Courcy Ireland and Elizabeth M. Stevens, Guardian, to me personally known and known to me to be four of the persons described in and who executed the foregoing instrument, and severally acknowledged that they executed the same.

W. L. DEBOST, Notary Public, Richmond and New York Cos.

State of New York, City and County of New York, ss.:

On this twentieth day of December, 1897, before me personally came Frederic W. Rhinelander, known to me to be the attorney in fact of Eliza L. Edgar, the person described in and who executed the foregoing instrument by her said attorney, and the said F. W. Rhinelander acknowledged to me that he executed the same as the act and deed of Eliza L. Edgar, therein described and for the purposes therein mentioned by virtue of a power of attorney, bearing date the twenty-first day of April, 1896, and recorded in the office of the Register of the City and County of New York, on the 23d day of December, 1807.

York, on the 23d day of December, 1897.

G. MORGAN BROWNE, Notary Public, New York County.

Frederick Gallatin, Junior, and Helen D. Gallatin, to me known and known to me to be three of the persons described in and who executed the foregoing instrument, and severally acknowledged to me that they executed the same.

GHERARDI DAVIS, Notary Public, New York County.

State of New York, City and County of New York, s.:

On this 27th day of December, 1897, before me personally came Frederic W. Rhinelander, Jr., one of the subscribing witnesses to the foregoing instrument, with whom I am personally acquainted, who, being by me duly sworn, said that he resided in the City of New York, that he knew Catherine A. Newbold, Thomas Newbold, Frederic R. Newbold and Edith Newbold, and knew them to be five of the individuals described in and who executed the foregoing instrument, that he was present and saw them execute the same, and that he thereupon subscribed his name as a witness thereto.

CHARLES. P. HOWLAND, Notary Public, N. Y. Co.

State of New York, City and County of New York, ss.:

On this twenty-second day of December, A. D. 1897, before me personally appeared Edwin A. Cruikshank, to me known, and known to me to be the attorney in fact of Francis D. Gallatin, the individual described in and who execured the foregoing instrument by the said E. A. Cruikshank, attorney, and he, the said E. A. Cruikshank, duly acknowledged to me that he executed said instrument as the act and deed of the said Francis D. Gallatin by virtue of a power of attorney duly executed by the said Francis D. Gallatin, dated April 14, 1897, and recorded on the 26th day of April, 1897, in the office of the Register of the City and County of New York in Liber 6 of Powers of Attorney, page 65. Attorney, page 65.

W. L. DEBOST, Notary Public, Richmond and New York Cos.

State of New York, City and County of New York, ss.:

On this twenty-first day of December, A. D. 1897, before me personally appeared George V.

N. Baldwin, to me known and known to me to be the attorney in fact of Lucretia S. Jones, the individual described in and who executed the foregoing instrument by the said George V. N. Baldwin, attorney, and he, the said George V. N. Baldwin, duly acknowledged to me that he executed said instrument as the act and deed of the said Lucretia S. Jones by virtue of a power of attorney executed by the said Lucretia S. Jones, dated May 4, 1896, and recorded on the 26th day of March, 1897, in the office of the Register of the City and County of New York in Liber 5 of Powers of Attorney, page 503.

of Attorney, page 503.
[SEAL]
Certificate filed in N. Y. Co. G. A. STIMPSON, Notary Public, King's County, N. Y.

Certificate filed in N. Y. Co.

State of New York, City and County of New York, ss.:

On this twenty-seventh day of December, A. D. 1897, before me personally appeared William B. Macomber, to be known and known to me to be the attorney in fact of Annie E. Renwick, the individual described in and who executed the foregoing instrument by the said William B. Macomber, attorney, and he, the said William B. Macomber, duly acknowledged to me that he executed said instrument as the act and deed of the said Annie E. Renwick by virtue of a power of attorney duly executed by the said Annie E. Renwick, dated December 24, 1897, and recorded on the 27th day of December, 1897, in the office of the Register of the City and County of New York.

CHARLES P. HOWLAND, Notary Public, New York County.

Approved as to form.

Approved as to form.

FRANCIS M. SCOTT, Counsel to the Corporation.

This Indenture made the 16th day of December, 1897, by and between the Mayor, Aldermen and Commonalty of the City of New York, acting by the Board of Docks, party of the first part, William Rhinelander, Serena Rhinelander, William R. Stewart, Lispenard Stewart, unmarried, Mary S. Witherbee and William R. Stewart, Lispenard Stewart and T. J. Oakley Rhinelander, as executors and trustees under the last will and testament of Julia Rhinelander, deceased, parties of the second part, and Matilda O. Rhinelander, wife of William Rhinelander, and Annie M. A. Stewart, wife of William R. Stewart, parties of the third part.

Whereas, The parties hereto of the second part are the owners and proprietors of all rights of wharfage, cranage, advantages, emoluments and hereditaments appurtenant to the wharf property hereinafter described; and
Whereas, Said parties of the third part, Matilda O. Rhinelander and Annie M. A. Stewart, have inchoate rights of dower in the shares of said property belonging to their respective husbands;

Whereas, Under and pursuant to the provisions of section 715 of chapter 410 of the Laws of 1882, as amended by chapter 397, Laws of 1893, the Department of Docks, with the approval of the Commissioners of the Sinking Fund, is empowered to agree, license and permit owners of any bulkheads or piers or water-rights to make the necessary improvements upon their bulkhead, piers or water rights, so as to conform to the plan already adopted and approved by said Commissioners of the Sinking Fund, or to be hereafter adopted and approved during the period which shall intervene prior to the extinguishment of such private ownerships by the Mayor, Aldermen and Commonalty of the City of New York, such improvements to be made by such owners under the supervision of the Department of Docks at the cost and expense of such private owners, in the first instance, and upon such reasonable terms as to reimbursing said private owners for such improvements, and as to wharfage and other riparian rights thereon and therefrom, as may be agreed upon; and

instance, and upon such reasonable terms as to reimbursing said private owners for such improvements, and as to wharfage and other riparian rights thereon and therefrom, as may be agreed upon; and

Whereas, The Board governing the said Department of Docks on the 18th day of November, 1897, adopted the following preambles and resolutions, to wit:

Whereas, Under and pursuant to the provisions of chapter 397 of the Laws of 1893, the Department of Docks is empowered, with the approval of the Commissioners of the Sinking Fund, to agree, license and permit private owners of any bulkheads, piers or water-rights, to make the necessary improvements upon the piers, bulkheads and wharves, so as to conform to the plan already adopted by said Department of Docks and approved by the Commissioners of the Sinking Fund, or to be thereafter adopted and approved during the period which shall intervene prior to the extinguishment of such private ownership by the Mayor, Aldermen and Commonalty of the City of New York, such improvements to be made by such owners under the supervision of the Dock Department, at the cost and expense of such private owners, in the first instance, and upon such reasonable terms as to reimbursing said private owners for the expense of such improvements, and as to wharfage and other riparian rights thereon and therefrom; and

Whereas, William Rhinelander, Serena Rhinelander, William R. Stewart, Lispenard Stewart, and Mary S. Witherbee and William R. Stewart, Lispenard Stewart and T. J. Oakley Rhinelander, as executors and trustees under the last will and testament of Julia Rhinelander, deceased, are the owners and proprietors of all rights of wharfage, cranage, advantages, emoluments and hereditaments, appurtenant to the following wharf property, viz.:

All that certain wharf or pier known as Pier, old No. 27, North river, at the foot of Park place, together with the bulkhead adjoining said pier to the south thereof, extending one-half the distance to the next pier at the foot of Barclay street, such bul

Whereas, the Department of Docks is desirous to have the said pier at the foot of Park place and the adjacent bulkhead extended in accordance with the plan heretofore adopted by the Department of Docks and approved by the Commissioners of the Sinking Fund, and the said owners and proprietors are willing to have the said work done at their expense in consideration of the lights and privileges hereinafter given them; therefore, be it

Resolved, That the Department of Docks, for the purpose of reimbursing said private owners for the expenses of said improvements and as to the wharfage, cranage and other riparian rights thereon and therefrom, hereby agree, license and permit, subject to the approval of the Commissioners of the Sinking Fund, and said private owners of the hereinbefore described wharf property, to wit, the pier and bulkhead at the toot of Park place, hereinbefore described, to make the said improvements so as to make said pier and bulkhead to conform to the plan adopted by the Department of Docks, and approved by the Commissioners of the Sinking Fund, such work to be done by the Department of Docks at the cost and expense of such private owners; and,

Resolved, That the terms and conditions upon which such permit, license and authority are given, and such agreement is made, are as follows:

That the private owners shall relinquish to the Mayor, Aldermen and Commonalty of the City

First day of April, 1896, and recorded in the office of the Register of the City and County of New York, on the 23d day of December, 1897.

G. MORGAN BROWNE, Notary Public, New York County.

State of New York, City and County of New York, ss.:

On this 27th day of December, 1897, before me personally appeared Alice Davis and Ellen King, to me known to be two of the individuals described in and who executed the foregoing instrument, and severally acknowledged to me that they executed the same.

[SEAL]

GHERARDI DAVIS, Notary Public, New York County.

State of New York, City and County of New York, ss.:

On this 27th day of December, 1897, before me personally came and appeared William C. Renwick, all to me known and known to me to be the sole surviving trustees under the last will and testament of William R. Renwick, deceased, and to be three of the individuals described in and who executed the foregoing instrument, and severally acknowledged to me that they executed the same.

(Notary Public, New York County.

State of New York, City and County of New York, ss.:

On this 27th day of December, 1897, before me personally appeared William C. Renwick, all to me known and known to me to be the sole surviving trustees under the last will and testament of William R. Renwick, deceased, and to be three of the individuals described in and who executed the foregoing instrument, and severally acknowledged that they executed the same.

(Notary Public, New York County.

State of New York, City and County of New York, ss.:

On this 27th day of December, 1897, before me personally appeared Elizabeth D. Gallatin, special guardian for James N. Gallatin, and the said Elizabeth D. Gallatin, special guardian for James N. Gallatin, and the said Elizabeth D. Gallatin, special guardian for James N. Gallatin, and the said Elizabeth D. Gallatin, special guardian for James N. Gallatin, and the said Elizabeth D. Gallatin, special guardian for James N. Gallatin, and the said Elizabeth D. Gallatin, special guardian for James N. Gallatin, an

head and pier hereinafter named; and all wharfage, cranage, advantages and other emoluments arising, or to accrue from said new bulkhead and from the said pier, as extended, shall be enjoyed and held by said owners in the same manner and by the same estate as they now hold and enjoy the wharfage, cranage and other emoluments arising from the old bulkhead and pier.

Provided, however, and it is agreed by the said Dock Department and the said owners, that said owners shall pay to the Mayor, Aldermen and Commonalty of the City of New York, or the said Department of Docks in their behalf, the sum of twenty-five cents per annum, payable quarterly on the usual quarter days, by reason of and as compensation for the excess (if any) of area for each square foot of the lands under water covered by the extension of said Pier, old No. 27 beyond that covered by the portion of the Pier, old No. 27 lying between the westerly side of West street and the westerly side of West street as enlarged and widened in accordance with the plans of the Commissioners of Docks.

Resolved, That in case at any time in the future the Mayor, Aldermen and Commonalty of the City of New York shall seek to acquire the rights hereinabove referred to by process of law or by private agreement according to law, they shall pay said owners such an amount as may be determined upon in the proceedings for the acquisition of said rights, or be agreed upon by said owners and the Dock Department to be the value of the rights of wharfage, cranage and other emoluments appertaining to the new bulkhead constructed by said parties under this resolution upon the new lines, and of the rights and property of the said parties in and to the said pier as the same shall be extended under and pursuant to this agreement.

And to the faithful performance of these stipulations, The Mayor, Aldermen and Commonalty of the City of New York, their successors and assigns, and the said owners and proprietors, and the heirs and assigns of said owners and proprietors of the said premi

Resolved, That the Counsel to the Corporation is requested to prepare an agreement which will carry into effect the terms and conditions of the foregoing resolutions, provided that the owners of all the rights of wharfage, cranage, advantages, emoluments and hereditaments appurtenant to the wharf property described in these resolutions, file, in the office of the Department of Docks, within thirty days after the receipt of a copy of the foregoing preambles and resolutions, a written acceptance of the terms and conditions of said resolutions; and

Whereas, The parties hereto of the second part, who are the owners of said property, did, within thirty days from receipt by them of a copy of the foregoing preambles and resolutions, file, in the office of the Department of Docks, a written acceptance of the said resolution.

Now, therefore, this indenture witnesseth:

First—That the said party of the first part hereby give license and permission to the parties

First—That the said party of the first part hereby give license and permission to the parties of the second part to extend the line of said bulkhead and build a sea wall upon a line two hundred and fifty feet westerly from the inner or easterly side of West street and to fill in with solid filling behind the same and complete and finish the said work all in accordance with the plan or plans adopted by the said Department of Docks, at the cost and expense of the said parties of the

The said parties of the second part covenant and agree that the work necessary to be done, and the labor and materials necessary therefor, shall be done and furnished by the Department of Docks, and that they, the said parties of the second part, will pay to the Department of Docks for and on behalf of the party of the first part, upon requisition upon them by the Department of Docks, the reasonable cost and expense of performing such work and furnishing such labor and

materials.

And the parties of the second part, for and in consideration of such license and permission, and for and in consideration of the wharf property hereinafter conveyed to them by the said party of the first part, hereby relinquish unto said party of the first part, all that portion of a certain wharf or pier known as Pier, old No. 27, North river, at the foot of Park place, which lies between the bulkhead on the westerly side of West street as it exists at the date of this agreement and the new bulkhead line adopted by the Department of Docks and approved by the Commissioners of the Sinking Fund, together with all rights of wharfage, cranage, emoluments and hereditaments appurtenant to said portion of said pier; and also also all the rights of wharfage, cranage, emoluments and hereditaments appurtenant to all that bulkhead on the Westerly side of West street as it exists at the date of this agreement, adjoining the said Pier, old No. 27 to the north thereof extending one-half the distance to the next pier at the foot of Murray street and appurtenant to all that bulkhead, on the westerly side of West street as it exists at the date of this agreement, adjoining the said Pier, old No. 27 to the south thereof extending one-half the distance to the next pier at the foot of Barclay street, such bulkheads being in length about 172 feet along the westerly side of West street as laid out by law, making with the width of said Pier, old No. 27 a total length of about 227 feet, more or less, the said bulkheads and the said portion of Pier, old No. 27, being shown upon the map hereto annexed and made part hereof, colored pink and shaded.

And the parties of the third part, for and in consideration of the premises and of one dollar to each of them in hand paid, the receipt whereof is hereby acknowledged, do hereby remise and release unto said party of the first part, all their several rights, title and interests in and to said premises.

To have and to hold the said hereinbefore described wharf property unto said party of the

reelesse times and party of the first part, all their several rights, the and interests in and to said premises.

To have and to hold the said hereinbefere described wharf property unto said party of the first part to its own use and behoof forever.

And the party hereto of the first part for and in consideration of the wharf property hereinabove conveyed by the parties of the second part and for and as a reimbursement of the said parties of the second part for the cost and expense of the improvements to be made by them, or at their cost and expense, hereby grants, bargains, sells, aliens, remises, releases and confirms and by these presents has granted, bargained, sold, aliened, remised, released and confirms and by these presents has granted, bargained, sold, aliened, remised, released and confirms and by these presents has granted, bargained, sold, aliened, remised, released and confirms and by these presents has granted, bargained, sold, aliened, remised, released and confirms and by these presents has granted, bargained, sold, aliened, remised, released and confirms and by these presents has granted, bargained, sold, aliened, remised, released and confirms and by these presents has granted, bargained, sold, aliened, remised, released and confirms and by these presents has granted, bargained, sold, aliened, remised, released and confirms and hereditaments appurtenant of Docks and approved by the Dommissioners of the Sinking Fund as the new bulkhead line adjoining the said Pier old No. 27 to the south thereof extending one-half the distance to the next pier at the foot of Barclay street, being about 227 feet, including the width of said Pier, old No. 27, and also all the rights of wharfage, cranage, emoluments and hereditaments appurtenant to that portion of Said pier, when completed, which is further to be extended and widened so as to conform to the plan heretofore adopted by said Department of Docks and approved by the Commissioners of the Sinking Fund; said wharf property now existing being shown upon th

the sum of twenty-five cents per annum, payable quarterly on the usual quarter days, by reason of and as compensation for the excess, if any, of area, for each square foot of the lands under water covered by the extension and widening of the said Pier, old No. 27, beyond that covered by the portion of the said pier lying between the westerly side of the old West street and the westerly side of West street as enlarged and widened in accordance with the plan of the Department of Docks and approved by the Commissioners of the Sinking Fund.

And it is further mutually agreed and covenanted by and between the parties of the first and second parts hereto that in case the Mayor, Aldermen and Commonalty of the City of New York, shall at any time seek to acquire the rights hereinbefore conveyed to the parties hereto of the second part, by process of law or private agreement according to law, the said party hereto of the first part shall pay said owners, the parties of the second part, such an amount as may be determined upon in the proceeding for the acquisition of said rights, or may be agreed upon by the said parties hereto of the second part and the Department of Docks with the approval of the Commissioners of the Sinking Fund to be the value of the rights of wharfage, cranage and other emoluments appurtenant to the new bulkhead constructed by the parties hereto upon the new lines and of the rights and property in and to the said Pier, old No. 27, as the same shall be extended and widened under and pursuant to this agreement.

And it is further mutually covernanted and agreed by and between the parties hereto that the

of the second and third parts have severally hereunto subscribed their names and affixed their seals

[SEAL]		E. C. O'BRIEN, President, EDWIN EINSTEIN, Treasurer, GEO. S. TERRY, Secretary,	Board of Docks.
Wm. Rhinelander. Serena Rhinelander. Wm. R. Stewart. Lispenard Stewart. Mary S. Witherbee. Wm. R. Stewart, Lispenard Stewart.	[L.S.] [L.S.] [L.S.] [L.S.] [L.S.] [L.S.]	T. J. Oakley Rhinelander, As Executors and Trustees will and testament of Juli deceased. M. O. Rhinelander. A. M. A. Stewart.	[L.S.] under the last ia Rhinelander, [L.S.] [L.S.]
C		w Vanle on .	

State of New York, City and County of New York, ss.:

On this 16th day of December, A. D. 1897, before me personally appeared E. C. O'Brien, President of the Department of Docks in the City of New York, and Edwin Einstein, Treasurer, and George S. Terry, all to me personally known, who being by me duly sworn, did severally depose and say that they are respectively President, Treasurer and Secretary of the Department of Docks of the City of New York, that they and each of them reside in the City of New York, and that they have affixed their hands to the foregoing instrument as such President, Treasurer and Secretary respectively, by virtue and authority of a resolution of the said Department of Docks adopted the 18th day of November, 1897, and in accordance with the said resolution have caused the seal of the said Department to be hereunto affixed.

DANL. D. BARRY, Commissioner of Deeds, N. Y. Co.

State of New York, City and County of New York, so.:

On the 20th day of December, A. D. 1897, personally came and appeared before me William R. Stewart, Serena Rhinelander, Lispenard Stewart, Mary S. Witherbee and Annie M. A. Stewart, to me personally known and known to me to be the same persons described in and who executed the foregoing instrument, and they severally acknowledged that they executed the same, and the said William R. Stewart and Lispenard Stewart severally acknowledged the same as individuals and as Executors and Trustees therein described.

WILLIAM C. BOWERS, Notary Public, New York County.

State of New York, City and County of New York, ss.:

On the 22d day December, A. D. 1897, personally came and appeared before me William Rhinelander and Matilda Rhinelander, to me personally known and known to me to be the same persons described in and who executed the foregoing instrument, and they severally acknowledged that they remarked the same that they executed the same.

WILLIAM C. BOWERS, Notary Public, New York County.

State of New York, City and County of New York, ss.:

On the 23d day of December, A. D. 1897, personally came and appeared before me, T. J. Oakley Rhinelander, to me personally known, and known to me to be the same person described in and who executed the foregoing instrument, and acknowleded that he executed the same.

WILLIAM C. BOWERS, Notary Public, New York County. Approved as to form, FRANCIS M. SCOTT, Counsel to the Corporation.

PLANKING CRIB BULKHEAD ESTABLISHED 1871 CRIB SAME 47 84 PIERHEAD WATER

And it is further mutually covenanted and agreed by and between the party hereto of the first part shall be binding upon it, its successors and assigns and that the terms, conditions and covenants herein contained on the part of the party hereto of the first part shall be binding upon it, its successors and assigns and that the terms, conditions and covenants herein contained on the part of the parties of the second and third parts shall be binding upon them, their heirs, executors, administrators, successors and assigns.

And it is further mutually agreed by and between the parties hereto that this indenture shall be of no force or effect unless the same is approved by the Commissioners of the Sinking Fund, which said approval shall be evidenced by a certificate of approval of said Commissioners of the Sinking Fund to be endorsed upon this indenture.

In witness whereof, the Board of Docks has caused these presents to be executed in quadruplicate in conformity with its by-laws, by its President, Treasurer and Secretary for and on behalf of the said the Mayor, Aldermen and Commonalty of the City of New York, and the parties hereto William R. Stewart, Lispenard Stewart, Mary S. Witherbee and William R. Stewart, Lispenard Stewart,

Stewart and T. J. Oakley Rhinelander, as Executors and Trustees under the last will and testament of Julia Rhinelander, deceased (hereinafter called "The Rhinelander Heirs"), perties of the

ment of Julia Rhinelander, deceased (hereinafter called "The Rhinelander Heirs"), puries of the third part, witnesseth:

Whereas, "The City of New York" is about to enter into an agreement with "The Rhinelander Heirs," bearing date the 16th day of December, 1897, with respect, among other things, to the rights of wharfage, cranage, advantages, emoluments and hereditaments appurtenant to the following-described wharf property, to wit:

All that certain wharf or pier known as Pier, old No. 27, North river, at the foot of Park place, together with the bulkhead adjoining said pier to the north thereof, extending one-half the distance to the next pier at the foot of Murray street, and together also with the bulkhead adjoining said pier to the south thereof, extending one-half the distance to the next pier, at the foot of Barclay street, such bulkhead being in length about 172 feet along the westerly line of West street as laid out by law, making a total length of about 227 feet, more or less, on the westerly side of West street, together with the rights of wharfage, cranage, emoluments and appurtenances connected with said

together with the rights of wharfage, cranage, emoluments and appurtenances connected with said pier and bulkhead; and
Whereas, "The Railroad Company" is the lessee of all the said rights of wharfage, cranage, advantages, emoluments and hereditaments under and by virtue of a lease dated the 2d day of July, 1891, and recorded in the office of the Register of the City and County of New York, on the the 17th day of February, 1892, in Liber 9, section 1, page 246, of Conveyances.

Now, therefore, this agreement witnesseth that for and in consideration of the premises and of the promises herein contained, and of the sum of one dollar paid to "The Railroad Company" by "The City of New York," and the further sum of one dollar paid to "The Railroad Company" by "The Rhinelander Heirs," the receipt of which considerations is hereby acknowledged, it is covenanted and agreed as follows:

"The Railroad Company" admits and declares that it is aware of the terms of said proposed agreement, and hereby assents to the same and to all the terms thereof in like manner as if it were a party thereto, so far as concerns all right and possible claim of "The Railroad Company" under said lease.

And for the like considerations "The Railroad Company" and the like considerations "The Railroad Company" under

a party thereto, so har as concerns an right and possible claim of "The Raintoad Company" and er said lease.

And for the like considerations "The Railroad Company" does hereby covenant to and with "The City of New York," that upon receipt by "The Railroad Company" of notice in writing that the said proposed agreement between "The City of New York" and "The Rhinelander Heirs" has been approved by the Commissioners of the Sinking Fund of the City of New York as in the said agreement provided, it will vacate and surrender the wharf property in the said agreement conveyed to the City of New York

And it is further mutually covenanted between the parties hereto, that upon the surrender, as aforesaid, by "The Railroad Company," rent for the property so conveyed shall cease.

In consideration of the matters aforesaid, and of the benefits to accrue to "The Railroad Company" from the improvement of the said property in accordance with the terms of the said agreement between "The Rhinelander Heirs" and "The City of New York," "The Railroad Company" hereby covenants and agrees that the alterations and improvements provided for by the said agreement may be made and completed as therein set forth; that as between "The Railroa Company" and "The Rhinelander Heirs," no abatement or diminution of rent shall be made during or because of the making or completing of said alterations or improvements; that from and after the completion of said alterations and improvements the pier and bulkhead premises and rights conveyed through said agreement by "The City of New York" to "The Rhinelander Heirs," together with what will remain of the old pier demised by said lease, shall be taken and deemed to be the demised premises included within the said lease for the remainder of the lease thereby demised. That during the remainder of the said term, in consideration of the additional Heirs," together with what will remain of the old pier demised by said lease, shall be taken and deemed to be the demised premises included within the said lease for the remainder of the lease thereby demised. That during the remainder of the said term, in consideration of the additional area then included within the demised premises, there shall be added to the rent reserved and payable under the said lease, the sum of twenty-five cents per annum, payable at the times and in the manner required by the said lease with respect to the rent originally reserved therein by reason of and as compensation for the excess, if any, of area, for each square foot of the lands under water covered by the extension of said Pier, old No. 27 beyond that covered by the portion of the Pier, old No. 27, lying between the westerly side of West street and the westerly side of West street as enlarged and widened in accordance with the plan of the Commissioners of Docks, and that the said lease, as hereby modified in respect of the premises demised and the amount of rent reserved, shall be and it hereby is ratified and continued in full force and effect.

In witness whereof, the party of the first part has caused its corporate seal to be affixed and these presents to be subscribed and executed by its President, and the Board of Docks has caused the presents to be executed, in quadruplicate, in conformity with its by-laws, by its President, Treasurer and Secretary for and on behalf of the Mayor, Aldermen and Commonalty of the City of New York, and the parties of the third part have severally hereunto subscribed their names and affixed their seals the day and year first above written.

[SEAL] THE NEW YORK CENTRAL AND HUDSON RIVER RAILROAD COMPANY, By CHAUNCEY M. DEPEW, President.

E. C. O'BRIEN, President, Board of Docks.

Wm. Rhinelander.

[L. S.] Lispenard Stewart.

[L. S.]

Lispenard Stewart.

T. J. Oakley Rhinelander.

As Executors and Trustees of the last will Wm. Rhinelander. Serena Rhinelander. Wm. R. Stewart. Lispenard Stewart. Mary S. Witherbee. and testament of Julia Rhinelander, deceased.

M. O. Rhinelander.

[L. S.] [L. S.] Wm. R. Stewart. A. M. A. Stewart.

State of New York, County of New York, ss.:

On this 20th day of December, 1897, before me personally came William R. Stewart, Serena Rhinelander, Lispenard Stewart, Mary S. Witherbee and Annie M. A. Stewart, to me known to be the individuals described in and who executed the foregoing instrument, who severally acknowledged to me that they executed the same, and the said William R. Stewart and Lispenard Stewart severally acknowledged the same as individuals and as executors and trustees as therein described.

WILLIAM C. BOWERS, Notary Public, New York County.

State of New York, County of New York, ss.:

On this 22d day of December, 1897, before me personally came William Rhinelander and Matilda O. Rhinelander, to me known to be the individuals described in and who executed the foregoing instrument, who severally acknowledged to me that they executed the same.

WILLIAM C. BOWERS, Notary Public, New York County.

State of New York, County of New York, ss.:

On this 23d day of December, 1897, before me personally came T. J. Oakley Rhinelander, to me known to be the individual described in and who executed the foregoing instrument, who acknowledged to me that he executed the same.

WILLIAM C. BOWERS, Notary Public, New York County.

State of New York, City and County of New York, ss.:

On the 27th day of December, 1897, before me personally came Chauncey M. Depew, to me known, who being by me duly sworn, deposes and says that he resides in the City of New York; that he is the President of the New York Central and Hudson River Railroad Company, the corporation described in and which executed the above instrument; that he knew the seal of said corporation; that the seal affixed to said instrument was such corporate seal; that it was so affixed by order of the Board of Directors of said corporation, and that he signed his name thereto by like

IRA A. PLACE, Notary Public, N. Y. Co., N. Y.

IRA A. PLACE, Notary Public, N. Y. Co., N. Y.

State of New York, City and County of New York, ss.:

On this 16th day of December, 1897, before me personally appeared E. C. O'Brien, President of the Department of Docks in the City of New York, and Edwin Einstein, Treasurer, and George S. Terry, Secretary of the said Department, all to me personally known, who being by me duly sworn, did severally depose and say, that they are respectively President, Treasurer and Secretary of the Department of Docks of the City of New York; that they and each of them reside in the City of New York, and that they have affixed their hands to the foregoing instrument as such President, Treasurer and Secretary respectively, by virtue and authority of a resolution of the said Department of Docks adopted the 18th day of November, 1897, and in accordance with the said resolution have caused the seal of the said Department to be hereunto affixed.

DANL. D. BARRY, Commissioner of Deeds, N. Y. Co.

Approved as to form.

Approved as to form.

FRANCIS M. SCOTT, Counsel to the Corporation.

In connection therewith the Comptroller submitted report of the Engineer of the Finance Department thereon as follows: FINANCE DEPARTMENT, December 28, 1807.

Hon. ASHBEL P. FITCH, Comptroller:

SIR—The agreement of the Dock Department with Frederick W. Rhinelander and others, owners of Pier, old 25, and the bulkhead adjoining said pier extending one-half the distance to Pier, old 27, North river, such bulkhead being in length along the westerly line of West street as laid out by law about 87 feet, making with the width of said Pier, old 25, a total length of about 137 feet on the westerly side of West street, together with the rights of wharfage, cranage, emoluments and appurtenances connected with said pier and bulkhead, including any and all right, title and interest they may have in and to Pier, old 26, as it formerly existed, permits the said owners to extend the said bulkhead in accordance with the plan heretofore adopted by the Department of Docks and approved by the Commissiouers of the Sinking Fund, the work to be done by the Department of Docks at the cost and expense of said owners.

In few words, the permission is to build a stone bulkhead wall 250 feet west of the easterly line of West street, and to fill in the intervening space between the old and new bulkhead lines.

The agreement defines that the private owners shall relinquish all their right to present bulk-head and all lying between the present and new bulkhead line, and the City, upon the completion of new bulkhead and extension of old Pier 25, to grant the same rights of wharfage, etc., on the new bulkhead line, and to charge 25 cents per annum for each square foot of the lands under water covered by the extension of said old Pier 25 beyond that covered by the portion of the Piers, old number 25 and old number 26, lying between the westerly side of West street and the westerly side of West street as enlarged and widened in accordance with the plans of the Commissioners of Docks.

The terms of the agreement appear to me to cover all the points necessary to be considered and provided for.

The improvement, I need not say, is an important one, and is advantageous to the City in

every respect.

I think the Commissioners of the Sinking Fund can properly approve the proposed work and the agreement.

Respectfully, EUG. E. McLEAN, Engineer.

After discussion, the Comptroller offered the following:

Resolved, That the Commissioners of the Sinking Fund hereby consent to and approve of the following agreements entered into by the Department of Docks for the improvement of the water front at the foot of Barclay street, North river, in the City of New York :

1. Agreement, dated December 16, 1897, with Frederic W. Rhinelander, Mary Rhinelander King, Alice Davis, wife of Gherardi Davis, Ellen King, Elizabeth M. Stevens, Lucille M. Stevens, by Elizabeth M. Stevens, her special guardian, Albert Horatio Gallatin, Frederic Gallatin, Albert Rolaz Gallatin, Francis Dawson Gallatin, John De Courcey Ireland, Helen Dawson Gallatin, James Nicholson Gallatin and Frederic Gallatin, Jr., by Elizabeth Dawson Gallatin, their special guardian, William C. Renwick, John G. Steenken and Edward J. Brockett, as sole remaining Trustees under the last will and testament of William R. Renwick, deceased, Mary R. Callender, Mary R. Swan, Annie E. Renwick, Lucretia S. Jones, Catherine A. Newbold, Thomas Newbold, Frederic R. Newbold, Edith Newbold and Eliza L. Edgar, parties of the second part, and Frances D. Rhinelander, wife of Frederic W. Rhinelander, Louisa B. Gallatin, wife of Albert Horatio Gallatin, Almy Goelet Gallatin, wife of Frederic Gallatin, Harriet Lawrence Gallatin, wife of Francis Dawson Gallatin, Sarah L. Newbold, wife of Thomas Newbold, John A. King,

as tenant by the courtesy of the Estate of Mary Colden King, deceased, and Elizabeth M. Stevens, as guardian in socage of Lucille M. Stevens, parties of the third part.

2. Agreement, dated December 16, 1897, with the New York Central and Hudson River Railroad Company, party of the first part, and Frederic W. Rhinelander, Mary Rhinelander King, Alice Davis, wife of Gherardi Davis, Ellen King, Elizabeth M. Stevens, Lucille M. Stevens, by Elizabeth M. Stevens, her special guardian, Albert Horatio Gallatin, Frederic Gallatin, Albert Rolaz Gallatin, Francis Dawson Gallatin, John De Courcey Ireland, Helen Dawson Gallatin, James Nicholson Gallatin and Frederic Gallatin, Jr., by Elizabeth Dawson Gallatin, their special guardian, William C. Renwick, John G. Steenken and Edward J. Brockett, as sole remaining Trustees under the last will and testament of William R. Renwick, deceased, Mary R. Callender, Mary R. Swan, Annie E. Renwick, Lucretia S. Jones, Catherine A. Newbold, Thomas Newbold, Frederic R. Newbold, Edith Newbold, Eliza L. Edgar, John A. King, as tenant by the courtesy of the Estate of Mary Colden King, deceased, and Elizabeth M. Stevens, as guardian in socage of Lucille M. Stevens, parties of the third part.

Which was unanimously adopted.

The Comptroller then offered the following:

Resolved, That the Commissioners of the Sinking Fund hereby consent to and approve of the following agreements entered into by the Department of Docks for the improvement of the water front at the foot of Park place, North river, in the City of New York :

1. Agreement, dated December 16, 1897, with William Rhinelander, Serena Rhinelander, William Rhinelander Stewart, Lispenard Stewart and Mary S. Witherbee, William Rhinelander Stewart, Lispenard Stewart and T. J. Oakley Rhinelander, Executors and Trustees under the will of Julia Rhinelander, deceased, parties of the second part, and Matilda O. Rhinelander, wife of William Rhinelander, Annie M. A. Stewart, wife of William Rhinelander Stewart, parties of the third part.

2. Agreement, dated December 16, 1897, with the New York Central and Hudson River Railroad Company, party of the first part, William Rhinelander, Serena Rhinelander, William R. Stewart, Lispenard Stewart, Mary S. Witherbee and William R. Stewart, Lispenard Stewart and T. J. Oakley Rhinelander, as Executors and Trustees under the will of Julia Rhinelander, deceased, parties of the third part.

Which was unanimously adopted.

The minutes were then read and approved.

Adjourned.

EDGAR J. LEVEY, Secretary.

DEPARTMENT OF FINANCE.

CITY OF NEW YORK—FINANCE DEPARTMENT, COMPTROLLER'S OFFICE, January 31, 1898.

WILLIAM A. BUTLER, Esq., Supervisor of the City Record:

SIR-You are respectfully informed of the following changes in this Department, viz.:

DESIGNATION OF COMPENSATION.

Comptroller's Office.	
Edgar J. Levey, Assistant Deputy Comptroller	\$6,000 00
E. O'H. Jervois, General Clerk.	2,000 00
I. S. Barrett, General Bookkeeper	4,500 00
Joseph Haag, First Assistant Bookkeeper	3,600 00
George P. Williams, Second Assistant Bookkeeper	3,000 00
James J. Sullivan, Stock and Bond Clerk	4,000 00
Eugene E. McLean, Engineer	4,000 00
Michael J. McCoy, Keeper of Record Room	1,500 00
John J. Koehler, Clerk	1,500 00
Auditing Bureau.	-
John F. Gouldsbury, First Auditor of Accounts	\$5,000 00
James L. Raymond, Examiner of Coupons	2,200 00
Arthur L. Brigham, Examiner of Claims	2,000 00
John H. Timmerman, City Paymaster	5,000 00
Bureau for the Collection of Taxes.	
John J. McDonough, Deputy Receiver of Taxes in the Borough of Manhattan	\$3,750 00
Ira B. Betts, Cashier	2,400 00
Isaac Evans, Adjustment Clerk	1,900 00
	-,,,-
Appointments.	
William F. Baker, Private Secretary	\$3,000 00
Harry A. York, Deputy Auditor, Borough of Manhattan	2,500 00
Daniel B. Phillips, Deputy Auditor, Borough of Brooklyn	3,000 00

John A. Conroy, Henry Worms, George Zieler, John Eichler, Benjamin C. Lockwood, Bernard H. Fee, Temporary Clerks in the Bureau for the Collection of Assessments and Arrears, with compensation at the rate of \$3 per diem.

REMOVED.

Superintendent of Docks and Dock Masters in the former City of Brooklyn:
Thomas J. Percival.
Leonard Becker.
Walter Bollas.
Henry Nohe, Jr.
William J. Cox.
Thomas L. MacLean. Yours truly, BIRD S. COLER, Comptroller.

the ä

Place of Residence time of Death.

OCCUPATION.

NAME.

MUNICIPAL ASSEMBLY OF THE CITY OF NEW YORK.

[From Proceedings of the Council of January 11, 1898.] COMMUNICATIONS FROM DEPARTMENTS AND CORPORATION OFFICERS AGAIN RESUMED. The President laid before the Council the following communication from the Public Administrator:

BUREAU OF THE PUBLIC ADMINISTRATOR, No. 119 NASSAU STREET, NEW YORK, January 4, 1898.

To the Honorable the Municipal Assembly:

The Public Administrator, pursuant to chapter 610 of the Laws of 1895, section 242 of said act, herewith exhibits to the Board of Aldermen of the City of New York a statement, on oath, of the moneys received by the Public Administrator for commissions and expenses, and of the total the Money received by the Public Administrator for commissions and expenses, and of the total the Money received by the Public Administrator for commissions and expenses, and of the total the Money received by the Public Administrator for commissions and expenses, and of the total the Money received by the Public Administrator for commissions and expenses, and of the total the Money received by the Public Administrator for commissions and expenses, and of the total the Money received by the Public Administrator for commissions and expenses, and of the total the Money received by the Public Administrator for commissions and expenses, and of the total the Money received by the Public Administrator for commissions and expenses, and of the total the Money received by the Public Administrator for commissions and expenses, and of the total the Money received by the Public Administrator for commissions and expenses, and of the total the Money received by the Public Administrator for commissions and expenses and the Money received by the Public Administrator for commissions and expenses are the Money received by the Public Administrator for commissions and expenses are the Money received by the Public Administrator for commissions and expenses are the Money received by the Public Administrator for commissions and expenses are the Money received by the Public Administrator for commissions and expenses are the money received by the Public Administrator for commissions and expenses are the money received by the Public Administrator for commissions and expenses are the money received by the Public Administrator for commissions are the money received by the Public Administrator for commissions are the mon

	by the Public Admin and expenditures in flects, or on which in sed, his or her occu- nown, and the count	to chapter 610 of dermen of the Chaistrator for com- n each case in when each missiered pation, the place ry or place from Respectfully,	ity of New York a mmissions and exp hich the Public At on any estate, du e of his or her res which he or she M. M. HOES, Pu	t statement, penses, and of dministrator ring the year idence at the came.	on oath, of of the total took charge 1897, with time of his	John Delaney	Manicure. Clerk Lawyer. Unknown. None. " Messenger.	" " "	Unkown. Germany. Unknown Germany. Unknown Massachusetts. New York. Unknown Ireland. Germany. Ireland. New York	\$13 16 7 12 12 08 4 00 5 64 4 00	\$23 90 15 00 9 35 35 55 6 80 7 12 351 05 124 00 158 33 104 70 4 38 26 63 90 48
Name.	Occupation.	Place of Residence at the time of Death.	Country or Place from which he came.	Total Amount of Receipts in 1897.	Total Amount of Expenditures in 1897, including funeral expenses, claims of creditors, and amount pand to next of kin, etc.	Alice Howell Harry Cecil Howell Annie Morris Julia Cullen Edward Von Kilanyi Carl Heidenreich Wilhelmina Spreen Charlotte E. Wilmarth Bridget Sullivan Abazail Busch Marian Brown Mary Reardon Augusta Koehne Charles Leleux Benjamin Hertubes. Mary McAnulty	Beneficiary T Domestic Unknown Artist Barber Domestic Housewife Nurse. Fortuneteller None Domestic Nurse Servant. Carriagemaker. Domestic	#	United States. Unknown. Hungary. Germany. United States. Ireland. Unknown. United States. Ireland. Germany. Belgium Canada. Ireland.	506 68 318 00 1 30 20 05 5 40 55 20 8 82 18 12 4 20 23 98	547 10 318 00 70 70 5 05 84 31 2 29 834 62 118 64 112 51 20 40 91 99 729 03 8 29 197 13 42 19 90 25
Cornelius Carlan Rosalie Baumann Francis Byrne. Henrietta Bumann Anton Dickert. Kate Eddie. Fredk Kagel Elizaeth Fallon Bennie Faatz Jacob Jadzajczek Fllen Halley Charles Harrison Alexander Hume. Annie Dwyer Anton M Merk Leonard W. Jerome. Philipp Jaxtheimer Catharine Delohenty. Otto Drier Catharine Delohenty. Otto Drier Louisa Kelly John Keleher. Christopher Kehr. James King Ernest E. Th. Manning. Sarah L. Lazarus. John Gorman. Mary Hynes. John Bergamini Julua Hasenthal. Alexander Ionson. Hannah McKeever. John W Laidley Victoria Paul. Engelbert Steier. Henry Michiavalli. John D. Maynard Maria Michaels. Paul Wares. Charlotte Murphy. Albertine M. Mueller. Thomas F. Noian. Jane Nolan. Ann Kelly. Oocar Nagel Henry Streving. Catharine Schneid r Wulf Ruben zik Josephine Robert Ferdinand Schwachheim Carl Struber Eva Weigel. Ellen Waters. Louise Schmidt. Theobald Zimmermann Adell. Zwiebeck. Robustiano Herques Henry Adams Madelin E. Kendall. John C. Congreve James Nobey. John Stevenson. Hermann Reinhard Catharine Clark Betty Trenks Adolph Bloetner. Adele Burchard Joseph Due. Mary J. Bryan Ida Bloetner. Mary Bu kley Amelia Svenschnidt. Theobald Zimmermann Adell. Zwiebeck Robustiano Herques Henry Adams Madelin E. Kendall. John C. Congreve James Nobey. John Stevenson. Hermann Reinhard Catharine Clark Betty Trenks Adolph Bloetner. Adele Burchard Joseph Due. Mary J. Bryan Ida Bloetner. Mary Bu kley Amelia Schoodt Ellen Walsh Rohie. William Schoodt Ellen Walsh Ann Bohie. William Schoodt Ellen Walsh Ann Herman Reinhard Catharine Jenes Elizabeth Haper. Julia Hones Elizabeth Haper. Julia Ho	Cook Tailor Washing Butcher Cook Machinst None Farmer Domestic Laborer Unknown Domestic Laborer Unknown Domestic Pinomaker President of Club Baker President of Club Baker Lobmestic Tinsmith Domestic Unknown Shoemaker Laborer Cigarmaker Housekeeper Glassblower Lodging house Unknown Domestic Janitor Housekeeper Salesman Ianitress Tailor Fisherman Salesman Hou-ework Importer Domestic Saloon Plumber None Washerwoman Coachman Unknown Janitress Unknown None Unknown Broker Cook Cleaner Dyer Presser Tailoress None Lawyer Copyist Merchant Unknown Ironworker None Unknown Prower Domestic Solon Cleaner Dyer Presser Tailoress None Lawyer Copyist Merchant Unknown Ironworker None Unknown Prower Unknown Prower Unknown Prower Presser Tailoress None Lawyer Cook Cleaner Dyer Presser Tailoress None Lawyer Copyist Merchant Unknown Prower None Unknown Prower Unknown Prower Unknown Prower Unknown Prower Unknown Prower Unknown Prowestic None Unknown Powestic None None Servant Unknown Powestic None None None None Servant Unknown Powestic None None None None None None None None		Germany Poland Germany Poland Ireland United States Unknown Ireland United States Unknown Ireland United States Unknown Ireland United States Unknown Ireland United States Ireland Germany Ireland United States Ireland Unknown Russia Unted States Ireland Unknown United States Ireland Italy Bavaria Unk ed States Germany Ireland Unknown Unked States Germany Ireland Unknown Ireland Russia Unknown Germany Unknown Germany Unknown Germany Unknown Germany Unknown Germany Ireland Unknown Germany Ireland Unknown Germany Ireland Germany Ireland Unknown Ireland Unknown Ireland Germany Ireland Italy Ireland Ir		\$5,403 12 341 64 14 25 190 57 259 66 107 85 327 85 327 85 32 85 32 86 103 75 32 86 103 75 32 86 103 75 32 86 103 75 34 64 42 35 34 64 42 35 34 64 42 35 34 64 42 35 34 64 42 35 34 64 42 35 34 64 42 35 34 64 42 35 34 64 42 35 34 64 42 35 34 64 42 35 34 64 35 76 52 85 165 43 43 36 62 30 36 36 37 76 31 82 32 178 38 38 44 42 171 75 33 64 243 36 643 32 24 176 85 14 35 14 35 14 35 15 31 32 16 14 173 24 2,068 61 18 33 47 103 34 103 34 11 105 11 106 14 11 11 11 19 50 179 28 183 47 173 24 2,068 61 15 51 16 14 173 173 24 173 24 173 24 173 24 173 24 173 24 173 25 175 87 175	Alexander Godown John O'Brien. Caroline Marrignon. Theodore Johnson Rosetta Roberts. Annie I. Flanagan Julius Wachendorff. Joseph Block. Samuel Wilson Kate Casey Henry Kleniknecht Phillip McCarron. Ernst Hoffman Bridget Williams. Janet Macnamara. Rosa Fox	Domestic. Housewife. None Inventor Carpenter. Cigar store. Unknown Keelmaker Lodgung-house. Dr.ver. Coachman Porter. Laborer Cook Laundress Soldier Stableman Let ercarrier Housekeeper Porter. Music teacher Laborer Sailor Miner None. Housekeeper Cook Carpenter Pickles Cook None. Domestic "Inknown Janitor Agent Serubber Dressmaker Barkeeper Conlectioner Unknown Waiter. Draughtsman Barkeeper Waiter Housekeeper Musician None. Peddler None. Housekeeper Unknown None. Housekeeper Waiter Unknown None. Housekeeper Unknown None. Housecleaner Unknown None. Housecleaner Unknown None. Housecleaner Unknown Dressmaker Unknown Dressmaker Unknown Dressmaker Unknown Dressmaker		France. Scotland. Germany Unknown Germany Scotland. Germany Scotland. Germany Scotland. Germany Scotland. Germany Germany Unknown Germany Unknown Germany Unknown Germany Unknown Germany United States. Austria. Ireland. Unknown Germany Ir-land. Germany Ir-land. Germany Ir-land. Germany United States. Austria. Ireland. Germany Unknown Germany Italy England Italy England Italy England Italy England Ireland. Germany Ireland. Germany Ireland. Germany Unknown Germany Ireland. Ireland. Germany Ireland. Ireland. Germany Ireland. Ire	2 80 2 80 2 80 3 8 83 7 60 7 00 153 26 15 672 5 05 3 60 3 7 60 3 80 4 31 7 50 3 40 24 10 24 10 24 10 24 10 24 10 24 10 25 57 7 40 142 35 142 35 140 24 10 24 10 25 57 26 6 30 50 00 5 10 40 73 41 73 41 74 21 30 41 74 21 30 41 74 21 30 41 74 21 30 41 74 21 30 41 74 21 30 41 74 21 30 41 74 21 30 41 74 21 30 41 74 21 30 41 74 21 30 41 74 21 30 41 74 21 30 41 74 21 30 41 75 64 41 88 50 64 41 88 50 64 66 99 67 93 68 94 68 97 69 93 69 9	110 92 242 91 3 101 384 215 388 20 485 20 552 65 588 80 406 28 9,410 57 305 625 30 345 96 20 96 41 77 41 76 41 76 41 76 42 29 43 19 44 668 36 32 29 217 41 91 92 217 41 92 91 93 96 63 25 217 41 93 31 1 40 82 285 82 285 840 986 643 22 986 674 42 11 76 489 32 11 76 11

MONDAY, F	EBRUARY 7, 18	398.	-	HE (CITY	RECORI).				613
Name.	Occupation.	Place of Residence at the time of Death.	Country or Place from which he came.	Total Amount of Receipts in 1897.	Total Amount of Expendi- tures in 1897, incuding funeral expenses, claims of creditors, and amount to next of kin, etc.	NAME.	Occupation.	Place of Residence at the time of Death.	Country or Place from which he came.	Total Amount of Receipts in 1897.	Total Amount of Expenditures in 1897, including funeral expenses, claims of creditors, and amount paid to next of kin, etc.
Patrick Farrall. Nichclas Belz. Hattie Robinson. Michael Foley. Casette E. Orr Paul Reimbold. Willhadd Rucker. Sally White. John Green. Herman Edelhof Joseph McDermott. J. E. Mack. Felicks Petrowsky. George Hardacre. John Bienchoff. George A. Latourette. Victor Rey. Jacob Tunnesson Bella Feldstein. Frank Stadler. Daniel Sullivan. Lucia E. Stevens. Ellen Nelson. Freida Nessebach Elizabeth J. Watson. Margaret McCarthy Herman Oelze. Margaretha Werling. Adolph Clausen. Alexander W. Bennett Christian H. Breyer. Louisa Knost. George Lazzrides William W. Miller. Phillip Herbstreit. Mary Clayton Louis Greth. Sam. Persky Antonio Cespida Edward Coughlan. William Burns. Sarah Duggan Mary Duffy Henry Schmidt Pietro Ferranti Otto E. Salyman	Oysterman None. Laborer. Milliner. None. Farmer. None. Watter. Butcher. None. Tailor M.ner Carpenter Unknown Engineer Varnisher Washing Butcher. Musician None. Unknown Domestic " Tailor Cigarmaker None. Unknown Domestic " Cigarmaker None. Unknown Cigarmaker None. Unknown Cigarmaker None. Jeweler None Jeweler None Jeweler None Unknown Laborer Housewife Domestic None. Unknown Laborer Housewife Domestic None. Unknown Laborer Housewife Domestic Newsdealer Nomestic Nomestic Laborer Housewife Domestic Newsdealer	New York	Germany Lingland Ireland Rende Island Germany United States Germany Lingland Germany United States Germany United States Germany Hungary Germany Ireland United States Unknown Germany Ireland United States Unknown Germany Ireland Germany Greece United States Germany United States Germany Ireland Ireland Germany Ireland Germany Ireland Germany Ireland Germany Ireland Germany Greece United States Germany Ireland Germany Greece United States Germany Ireland Germany Greece G	\$299 49 5 27 6 72 1 25 2 13 8 88 5 52 7,461 88 4 56 9 96 96 21 112 86 46 23 5 57 9 94 11 53 11 53 12 56 13 69 14 56 15 7 16 72 17 88 18 88 18 88 18 88 18 96 18 96	\$123 16 101 70 148 81 14 90 6 18 627 02 55 16 40 10 8 60 2 50 1 25 50 7 18 9 25 57 7 18 9 25 57 7 18 9 25 57 7 18 9 25 125 14 60 548 75 3,723 39 1,679 31 3 0 66 1,974 61 287 89 11 57 67 01 1,942 68 1,953 97 4 10 20,580 49 37 41 66 36 69 78 30 20 1 25 86 60 1 25 87 88 60 1 25	Martin Cavanagh Carl Richter Michael Cody John Kamena. Charles E. Bennett John Kris. iansen Margaret Lanigan Hilda C. Johnason. Mary A. Dixon Louisa A. Bergland Pierre Borderez Otto F. Holtz Albert Hartt Thomas E. Martin Roger De Silher Carl Horst Mary B Dunbar Rucolph Buhler John Cassidy Mary Franklin Eliza Callahan Maria Zickler Egisto Beretta Ellen M. Smith William Wright Bridget Dunn William L. Lyon William L. Lyon William J. McCarthy James Horstall Kate Healy John Furlong John Reichel Filomena Iurso Marie Tho:mann Ellen Rooney William Peppin Matilda James Anthony Finn John Robinskie Maggie Reilly Kate M. Higgins Fretta S. Leach Elizabeth McKenzie Catharine Herrick	Cutlery Electrician Clerk Laborer Sailor Domestic Laundress Domestic. Cook Tailor Merchant Waiter Unknown Laundry None Clerk		United States Ireland Germany Italy Ireland Scooland Ireland Ireland New York Germany Unknown New York Unknown United States Ireland Germany Italy Germany Ireland Russia United States Ireland Germany Ireland Russia United States Ireland Germany New York United States Ireland Germany New York United States Unknown England	\$31 50 1,189 23 24 80 12 32 244 75 171 36 1979 21 146 75 1 12 32 302 50 442 69 30 000 2 52 52 68 0,10 813 91 246 05 10 03 2164 65 2,68 874 132 55 438 77 198 56 10 278 69 144 50 176 68 88 48 216 278 69 144 50 176 68 188 48 192 144 50 176 68 188 48 192 144 50 176 68 188 48 192 144 50 176 68	\$31 50 490 11 70 112 32 244 75 7 72 5.371 74 886 65 949 21 24 90 302 50 442 69 30 00 2 52 61 55 347 95 246 05 450 15 75 103 00 174 11 102 35 112 25 5 50 1 79 159 85 460 91 888 88
NAME.	Cases Not	Place of Residence at the Time of Death.	Country or Place from which he came.	Total Amount of Receipts in 1897.	Total Amount of Expendi- tures in 1897, including funeral expenses, claims of creditors, and amount paid to next of kin, etc.	Kate Conlon Judson B. Hough Alexander Robertson Otto Deuth John J. Galnor Jacob Billingstein Joseph Le Clair Giacoma Secondo Sarah Murphy Frances Porter Oskar Jahnke William Burns Catharme A. Haywood — Keirin William Moulin Julia King, Kate O'Leary John Burke Louis H. Durlle	None Machinist Bookkeeper Waiter Music teacher Sea captain Butcher Singer Laundress Shrtmaker Draughtsman Laborer Waitress Unknown Chemist Laundress Domestic Laborer Unknown		United States. Scotland. Germany Ireland. Unknown France Italy. Ireland. Unknown Germany Ireland. South Carolina Unknown Sweden Ireland.	800 53 3193 05 73 39 904 57 6 10 243 64 84 4 84 4 84 150 25 554 39 20 412 73 1 10 20 82 34 138 30 175 41 117 70	800 55 22 55 187 22 64 60 195 75 9243 64 70 26 116 82 375 89 225 66 10 20 72 05 138 30 120 20 8 10
Max Becker. William F. Sauerlander. August Bengston. Margaretha Duffy. David Downes. Arthur W. Rondier. Alice Fales Giovanne Pavesia George Gunther. John F. Matthews. Emile Lindergen. Ellen Surl. Daniel J. Bowen Ellzabeth Stewart. Bryon Healy Stuart N. Schermerhorn. James Cooley. Anna Olson. Ellen Herritty Edward Holohan. Thomas Kerrigan. Ellen M. O'Neill. Liebert L'horst August Meyer Henry E. Saper. Frank Doelger Cecile Giellot. Marie Vallet.	Machinist Tailor None Canalboat captain Engineer Domestic Unknown Fruit broker Nurse Servant Actor None Lady's maid Saloon Unknown Unknown Laundress Watter Porter Domestic Cook Restaurant Cutter None Chambermaid Dressmaker		Germany Unknown Ireland Unknown France England Unknown Michigan Sweden Ireland United States New York England Unknown Michigan Unknown Michigan Unknown Germany "" Germany England Ireland Ireland France	\$747 42 32 61 27 94 725 70 2 64 2 04 2 34 89 1,000 00 4 86 70 00 151 27 1,097 46 21 73 62 21 6,487 47 981 58 627 61 186 26 902 65 594 92 19 62 19 62	\$172 40 32 61 5 70 4 20 26 80 20 1 15 8 89 1 05 1 70 70 00 151 27 696 26 9 35 8 3 30 488 38 981 58 162 16 186 65 594 92 12 75 95 120 06 90 32 93 1 25	Alexander Eddie. Alphonse F. Pilloud Aaron Garrison. Samuel Looy, or Levy Gilbertina Mohr. David Goldschmidt Isab-lla Freeman. Margaret Cunningham F. Newman. Saran J. Porter Simon H. Taylor Cornelius Erickson Annie Foster. James McCarron. Frederick Hemming Bertha Sahn Julia Cumisky John Dietschi Julia Cumisky John Dietschi Michael Condon. Mority Pietsch Charles W. Bradley. Constant Loup Alired Trumble Sarah E. H.il. John Burns William H. Coon Herman Krause. Angelo Sacco. Catherine Ryan.	Watchman Valet. Clerk. Peddler Domestic Hotel. Domestic None. Agent Dressmaker Carpenter. Unl:nown None. Truck driver Lawyer Dressmaker. Domestic Gardener Cabinetmaker Jain ress. Coachman Tailor Clerk Newspaper None.		Poland West Indies Germany New York Ireland Germany Unknown New York Unknown Pennsylvania Ireland Switzerland Switzerland Switzerland Switzerland Switzerland Switzerland Germany Ireland Unknown Germany Ireland Unknown Germany Ireland Unknown Ganada Ireland Unknown Ganada Ireland Unknown Ganada	14 83 2,755 73 138 6 00 67 33 132 05 47 20 4 7 20 144 50 12 14 50 12 14 766 43 70 93 927 39 93 6 99 36 49 1,762 50 12 14 62 11 67 2,114 46 186 21 3 86 4 15 14 82 168 00 755 34	14 83 140 35 20 2 30 5 60 7 50 47 20 3 10 3 10 102 02 10 85 38 45 9 80 12 14 766 43 62 03 64 75 4 90 36 49 195 05 10 69 46 11 67 307 20 180 21 20 4 15 90 100 40 7 100
Frederick Messner. John Schloler William Huber Emma Becker John Gannon William Dittmar Ward Johnson Annibale Tondo Adelbert Sell Will-am Schaefer Samuel Strober. Annie Gordon George W. Lohman Dennis White Nicolo Lubrano Louisa Cook. George Buckland Margaret Schafer Louis Feldman Ann Duggan Carl Schroeder Hannah Thompson Rebecca D. Osse David B. Loudon Wm. L. Blanchard, etc. Charles Bush Armand Castelmary Anthony Zintal Ada A. Spinney Richard Williams Bridget F. Green.	Painter Tailor Shoemaker None Watchman Laborer Unknown Laborer Unknown Laborer Unknown Painter Tailoress Engineer Captain of scow Laborer None. " Cook None. " Porter Cook Unknown Clerk None Unknown Clerk None Tailor Seamstress Musician Dressmaker		Prussia " Germany " Ireland United States Sweden Italy Germany " Austria Russia Germany Ireland Italy Germany Lengland Germany Unknown Ireland Germany Canada Ireland Ireland Russia Nova Scotia England	12 11 1 00 433 95 26 00 39 44 436 80 783 04 10,291 67 100 75 10 63 86 56 141 60 651 75 8,512 33 26 19 2,217 88 76 96 146 16 24 22 7 (8	488 52 30 552 30 194 43 116 60 52 27 120 00 155 36 55 75 30 433 95 26 00 39 44 436 80 211 76 4,086 99 110 75 10 63 30 30 30 30 55 651 75 33,586 15 11 656 85 64 22 3 70	Mary Rein Ernst F. Hoffman Mary Fitzgerald Margaret Finn T. P. Middleton William Goold E. J. Prew. Charles Hiscott Samuel Burnside Hilma Sundgrew Adelbut Sabotka Hermann Muller Ellen Taylor. Catharine Burke Mary A. McGovern Johann Kuhns. Louis Musterfield Adolph Magunson John L. Peake Wilmer T. Richards James Gemmel Phulip Friel Ann Fitzgerald. Gerhard Nelford Harry Bowen Marcel Pinoli Anton Pokomey, Altred Johnson. William King. Maria Hochtella.	Physician. Music dealer. Cook. Nurse. Clerk Engineer Unknown Merchant. Governess. Hairdresser Unknown. Needlework Candy store Domestic Newspaper stand Bookkeeper. Tailor. Engineer Unknown None. Peddler None. Painter Gymnast. Unknown " Laborer. Merchant. Domestic.		Austria Germany New York Ireland Unknown England Unknown Ireland Sweden Austria Germany Ireland "" Sweden Unknown "" Sweden Unknown New York Unknown New York Unknown New York Ireland "" Sweden Germany United States Unknown Sweden Germany United States Unknown	755 34 79 58 10,516 79 230 79 12 36 85 980 88 49 29 70 73 76 181 21 8 18 242 92 853 52 97 43 1,669 94 2,610 99 379 12 32 87 141 13 60 09 12,466 77 2,573 79 3,39 45 10 128 50 128	5 00 589 05 104 80 4 00 86 50 88 49 20 70 48 20 96 00 2 10 57 25 8 45 97 43 7 75 133 25 129 80 1 60 58 50 60 90 12,406 77 157 10 7 40 10 70 7 00 80 20 90 70 36 05
John Mobeck. Henry Spencer Emanuel Lowenstein. Robert Koening. Nicolo Lesizza. Robert Thompson Henrietta March. Hans H. Jantzen. Timothy Riordan Joseph F. Arnold. Bridget Murphy. Angela Gottka. John Ryan. F. J. Pierson. Alberto Tedasco. Philo N. McGiffin. Catharine Sullivan. Isabella Armstrong. Louis Gerster. Christian Gernter. Kate Mingay. Herman Muller.	Laborer Actor Cettle dealer Shoemaker Seaman Unknown Cook Artist Longshoreman Notary Public Washerwoman Domestic Hod carrier Unknown Barber Unted States Navy Cook Boarders Bartender Unknown Cook		Sweden Unknown Austria Germany Ireland Scotland. United States Denmark Ireland New York Ireland Unknown United States Unknown Unknown Unknown Unknown Unknown	2 24 80 73 112 20 264 81 161 07 52 00 111 23 84 30 10 95 23 237 14 17 00 3 49 3 30 3 374 78 3 72 55 55 75 32	10 0 0 0 0 0 0 0 0 0 0 0 0 0 0 0 0 0 0	Gettie Weisman Henry Allez. Paula Gratz. James O'Brien. Leon D. Courcoula. Barnett Plitzstein Conrad Davis. Martin Gysin May Howard. John J. Ford. Nellie Olson Christian Neilson Arnold Schittle Nathan Campbell Ida Horan August Richard Margaretta Kiene. Caroline D. Morton Mary Giblaine. Florence E. Noner Kate F. Hoag. Caroline Stehle.	Tailor Housekeeper Laborer Physic an Peddler Silk weaver Domestic Proofreader Domestic Carpenter Dotter Housekeeper Cigarmaker Midwife None Seamstres & Domestic Clerk		England, Hungary, Ireland Grecce Russia Germany Switzerland Unknown Ireland Sweden Denmark Switzerland United States Unknown Germany United States Ireland United States	257 73 2,000 00 100 76 144 00 192 89 1 12 6 48 10 32 32 77 10 404 50 14 18 781 90 115 36 173 47 37 41 161 25 38 39 05 115 36 173 47 347 41 161 25	91 50 1 40 61 65 57 40 39 26 1 12 3 10 10 32 1 70 123 40 14 80 11 70 39 05 8J 05 8J 05 115 30 101 65

NAME.

NAME.

NAME.	Occupation.	Place of Decidence of the	ŧ	Country or Place trom which he came.	Total Amount of Receipts in 1897.	Total Amount of Expendi- tures in 1897, including funeral expenses, claims of creditors, and amount paid to next of kin, etc.
James McCall Daniel Hoag	None Shoemaker	New Y	ork	England	\$357 72 7 25	\$68 75 3 35
Michael Kennedy Vincenzo Cassino	Unknown	. "		Ireland	1,004 80	3 35 7 86
Bridget Campbell	Cook	**		Ireland	1,259 74 2,388 28	104 20
Maria Gallon John Swanson	Plumber	**		Sweden	33 44	17 10
Ann Maher, etc	None	"		Unknown	1,248 71	131 15
William S. Davidson	Clerk			Germany Unknown	51 45 5 51 6 28	40 20
C. L. Greaves Caroline Ewing	Play writer Domestic	**		United States Unknown	55 00	1 20 55 00
Joseph Gunther Henry M. Cole	Printer	"		Germany England	1,237 78	7 30 8 45
Josiah Hobday Barbara Len	M sician Sewing	"		Switzerland	368 29 278 15	8 45 98 15
John Mitchell	Laborer	"		United States	134 10 75 44	134 10 75 44
Massey Brande Gustav Bauer	Coai dealer	"		Unknown Germany	237 33 848 65	75 44 31 60 101 85
Abm, H. Baranclosky	Watchman	"	******	Rus-ia France	96 28 116 84	80 50 116 84
Mary J. O'Connor	Unknown	"		United States	3,257 02	105 25
Bridget Crimmins George Seidel	Waiter	"		Germany	32 40	32 40
Wadyslaw Spiss John J. Young Maria J. Thompson	Coal dealer	**		Russia New York	619 88	28 154 17
Maria J. Thompson Margaret Cronin	School teacher Domestic	**	******	United States Ireland	179 80 3,276 43	20
Caroline Schwitzer Gaspar Karm	Housekeeper	"		Germany	145 36 82 78	82 78
Gaspar Karm Edward Toggeogler Appolania Kiesselbach	Carpenter	**		Switzerland Germany	84 38 199 44	50 85 75 30
Gabriel Becker Henry Clifford	Shirtmaker	"		Russia Unknown	319 54 4,072 58	75 30 68 00 164 30
Herman Melzian	Designer Laborer	**		Switzerland	2,080 92 587 55	109 75
John O'Connell Nellie S. Munson	None	"		United States	1,349 71	328 25
Salome Simon	None	**		Germany	148 91	46 20
John B. O'Reilly	Domestic Teacher	44		England	42 42	4 20 85
Bridget Duffy Delia C. McMahon	Unknown	**		Unknown	9 00	1 00
Mary Clark	None	**		Unknown	728 00 41 77	728 co 2 65
John C. Crabb Justus F. Fischer	Unknown Barber	**		England	326 59 2,652 22	2,652 22
Agatha Sigwart	Housewife	"		Unknown	156 33	156 33
George Eschenlaurer Johan Brandl	Confectioner None	**		France	2,009 76 561 00	286 20 101 30
Benjamin J. Decker Catharine Wynne	Telegraph-operator	"		New York	7 08 220 31	7 08 146 05
Adolph Meyer	None	"		Unknown	1 25	45
Adolph Nathanson	Chknown	**		: ::::::	4 56 54 60	20
Peter Reilly	Laborer	"		England	43 83 o8	42 83
Johann C. Loew Paul Traeger	Baker	**		Unknown	2,440 90	30
William Crowley Anna M. M. Hemmerichin	Cashier	"		Boston Bavaria	88 92	22 66 1 20
Honora Monahan Bessie Hanley	"		******	Ireland	*******	I 20 I 20
Filen M. O' l'oole	Lawyer	**		United States	888 of 68	1 00
Leopold Pernetz Carl W. Schultz	Cutler	**		Austria Unknown	5 94	40 55
Henry King Margaret Ackerson	Special Officer None	44		United States	6 oo 134 15	90 44
Emil Sigward	Cook	"		Germany	198 30	114 30
Oscar Leubl	None	**	******	United States	60 00	50 20
George H. Blanchard Charles Bachmann	Watchmaker	"		Saxony	1 26	1 26
Louis D. Rotanci	Painter Domestic	**		Italy	180 90 2,530 90	150 25 150 60
George Romig	Saloon		******	Germany	72 23 24 00	2 50 60
Mina Girol	Clerk	**		France New York	13	15
Kathar ne Sonntag Martin Eriksen	None Carpenter	**		Unknown Norway	22 50	4 38
Mary Curran	Cook Laborer	**		New York Germany	258 22	110 10
Michael Ballzli	Saloon	**		United States	10 42	20
Levin C. Dillon Mary Lally Elizabeth G. Dawson	Domestic	**		Ireland	35 51 361 07	131 40
Kuchi Madacho	Sister of Charity Sailor	"		Japan Unknown	1,007 99	16 53
Thomas Lawler	Unknown	"	*****	Germany	80 00	80 00
Alexander Reidel	Opera singer	**	*****	Germany	84 70 100 00	84 70
Leon Rath Francis D. N. Nille	Unknown	**		France	72 50	59 00
William Groshang	Domestic		******	Sweden	20	10
Annie McDonald Agnes C. Shea	Waitress	"		Ireland	3 17	1 00
					70000000	-

Report of moneys unclaimed by next of kin and paid into the City Treasury during the year
1897, in addition to the estates received from the Department of Public Charities, from the Coro-
ners, and the estates paid into the City Treasury pursuant to chapter 573 of the Laws of 1887.
ners, and the caused part and only recovery parameter 3/3 or the 2mm or 2007.

NAME.	AMOUNT.	NAME.	AMOUNT.
Eilen Waters	\$6 81	Kate McGuirk	\$5 00
Cornelius Carlan	5,160 60	J. McGuirk	1 00
Mary Reardon	473 21	Blewetts' Oyster House	2 20
Ferdinand Schwachheim	2,798 27	Matthew Pierson	2 25
William Schoodt	348 56	John Lynn	8 00
William T. Bentley	47 70	K. E. Smith	2:
Fannie Greenberg	18 42	Ritchberg Smith	16 6
Mary Hamilton	45 00	Charles Sprague	103 07
Kate Ortz	47 70	Arthur Sprague	103 0
Henry Mimhardus	50 00	Michael McOuade	56 6
James Shylock	10 00	Louis Zuckerman	32 3
Thomas Lahey	100 00	St. John's Lutheran Church	3 50
Evelyn B. Kelly	106 50	Michael J. Henry	25 0
Harriet Smith	725 52	Nina Collins	12 5
Ann Ryan	895 16	Peter Ganzoniero	9.5
Mary Kaiser	3 00	George Nugent	14 2
Joseph Middleton	50 00	John Weir	7
Unknown person	462 91	C. H. Hanson	0
Mary Stockel	50	William Hare	20 6
Louisa Walter	20 00	William Williams	28
Catharine Mathews	4 00	William H. Hare	28
Mary Keegan	13 00	Amanda M. Bentley	28
D. Mooney	2 57	I. B. Lennon	1
Mary Golinsky	1 10	Charles W. Saunders	60
Frances C. Senior	24 00	Jaques Roth	12
D. E. Bradtord	44 30	L. de Vandreiul	15 0
E. H. McNamara	14 80	Mrs. Robinson	12
Wil iam H. Armstrong	50	Frederick Finch	4 1
Cliza Mannheiser	12 00	Charles McDonald	5 0
Iram Bell	I 56	Paul Klund	8 8
Cichard Sanford	1 83	Julia Caloin	21 0
1. Vandennyden	46	Thomas Roe	10
ames Kehoe	163 38	J. R. Maggoine	1 4
eorge Brereton	3 62	Germain Picard	3 6
Villiam Bohm	20 70	Jenny Latay	3 00
Irs. Rutenberg	5 44	William Gabriel	5 96

NAME.	AMOUNT.	NAME.	AMOUNT,
Mollie Hall Thomas Canary Joseph W. West Vaux Gibbs. L. F. Bishop. Ellen Walsh Charlotte Murphy E. Dyerberg. William Whelan C. B. Smith Henry H. Dyer	\$2 II 05 2 93 8 00 16 00 848 95 456 80 I 66 44 00 II 50 38	Margaret Dooley John W. Ward Anna S. Koenig Eva M. Stockmeyer Peter G. Svenson Hugh McKeon Christopher Kehr Lucius McAdam Besch & Co	25 43 14 45 14 45 76 55 327 59

Estate Ferdinand Schwachhein deposited with the Comptroller securities belonging to this estate of an appraised value of \$4,580.

The Balances Remaining in the following Estates, Unclaimed by Next of Kin, have been Paid into the City Treasury during the Year 1897, pursuant to Chapter 573, Laws of 1887:

AMOUNT.

			-
Robert Le Feore	\$17 28	Maria Nagel	\$13
Antonio Summerfield	24 55 5 71	Moritz Muckler	. 1
Annie Dwyer	101 71	Emma Nellis. Mary Murray.	
acob Jadrzajezkrederick Kagel	42 35 107 88	James R. Nugent	6
Otto Drier	9 34 25 78	James R. Nugent. Mary J. O'Sullivan. John O'Keefe.	14
oseph Duc	52 75 10 11	Dora Oesterling. Claude Marcellus.	
fary Buckley	8 25 52 75	Hyland Parker. T. A. Quaile. Clifford E. Rand	
lex. Jorson	13 47 44 42	Martha Rau	
delph Bloetner	19 35	Sarah ReillyVictor Ranord	2
lary Kimmins	60 30 1 91	John Rath	3
ohn D. Maynard	14 44 62 30	Fanny Styre	5
ouise Kelly	178 34 25 70	Margaret Smith	4
dele Barchard	3 25	Ernst R. Rummler	4
ohn Gormanharlotte E. Wilmarthlerman Reinhard	118 64	John Ruskamp	1
lary Hynes	216 04	Dietrich Schroeder	12
tephen Browning	2 40	William Somers	
heo. Schaferhn McDermott	1 20	Frederick Sell	2
E. Macklbert Ditman	2 60 13 54	Frederick Stickle	4
arriet Smith	10 17	Martha Sullivan	1
hn Counsell	2 15 1 68	William Stapleton	15
ane Carrington	10 25	E. R. Treadway Lucy Turner	I
rummond Campbell	1 13 9 69	William M. Towner	6
oin Bajcic	98 1 36	Joseph Toussaint	3
ive Booxargaret Brennan	4 62 4 50	George Sayre. Antonio Vaguez.	6 2
artin Bookhout	1 OI 4 83	Joseph Tremmell. Erost Wagner	5
gust Bretthauer	12	William Thomas	14
izabeth Aaron	2 42 22	Julius Williams	3
hn Benedict	30	James R. Wilson. Charles Wininger	1
ex. M. Dixonizabeth McCarthy	16 54	Maries Wilninger	6
avid B. Dunham	24	Mary Wolansky Charles L. Wendell Timothy Whalen Wilham Wright	6
rah Elbon	3 90 5 23	James Woodworth	6
eak Schmerling	5 94 72 68	Annie Wold	3
mert Bibeyram	1 30	John Ward	11
mes Frieth	3 65	Hamilton Wood	1
thur O Coutnier	7 40	Alexander Watt	9
D. D' Aubigney	1 10	Unknown man	2
sther J. Hampton	1 26 80	George Ferguson	6
innie Halloran	1 00 38	George Reynolds	5 3
annah Hastingsilliam R. Haurand	1 30 54	Rose Dungan	14
enry E. Hanson	2 77	Isabella Brunel	1 1
enry Hermanhn Fetherton	4 37 15 34	Margaret McGrath	
ary A. Hoganelia Hollecher	25 36	E. G. Payson	4
narles H. Harveyhanna Harrington	r 78	Gean Trucker Madeline E. Kendall Ann Bohie	179
dnev Hull	1 10	Julia Hogan Jennie Kummel	173
illiam H. Coleman	3 °9 6 38	August R. Ernst Antonie Casani	108
ederick Hoferul Huber	15 47 25 28	Elizabeth Harper	92
ary Gillen	1 65	Chas, Ellison Anny Wohlman James J. O'Mahoney	32
atthew Jacobson	3 90 2 59	Christine Weltner	34 °
eorge H. Heller	30 58	Unknown man Jacob Heinrich	335
ark L. Kingartin M. Kellogg	30	Martha Ferris Maria Hodney	14
dolph Kroft	1 16	Maria Hodney Louis Champion Bridget McCue	7
ederick F. Kruse	6 82 1 40	Betty Brown	23
igust Kretschmer	46 88	Mary DinanLizzie Higgins	75
ary Lane	3 60 1 46	Ellen Sheridan	82
seph Propatzketo F. Linsenmannaac Lloyd	1 19 2 92	Ann Reardon	3
hn Logan	1 46 4 18	Vincenzo Spagno.	
aria Holmstrom	1 35	Charles Pauls	
chard Perkins	90 3 88	Charles Wanninger	
nomas McKeown	80	Mary Carman.	3
argaret McCradyizabeth McCradynnie McCall.	1 28	Ann Kelly	29
aria McNamaralen McNamara	1 36	William Haslett	71 98
idget Carroll	4 36 7 23 3 80	Mary Cox John Delaney Kate Morosino	23
Hoevel	6 72	Louisa Yerner	158
bert Pricebert Mazaroz	11 20	Kate Vaughn	104
dam Mausobert Miller	50 92	Patrick Hayden	9:
atharine Mahoney	6 58	Carl Heidemeich	5
errmann Meyer	4 05 I 10	Annie Feltman	3
illiam O. Mulvrenen	1 60 46 60	Unknown man	3
hanna Moronev	76	Elmer Sears	10
seph H. Moulton			
seph H. Moulton ii liam H. Morris. ose Mansfield	1 46 10 30	Total	\$3,808

The	Following	Cases	were	Reported	During	the	Year	1897	from	the	Depar	tment	of	Public
	Following Charities.	The	Cash .	Received w	as Paid	into t	he City	V Tree	asury.	An	nount,	\$1,349	19.	
-		-	-									.017		

Charities. The Cash Receive	d was Paid in	the Year 1897 from the Department to the City Treasury. Amount, \$1,349	.19.	NAME.	AMOUNT.	NAME.	AMOUNT
NAME.	AMOUNT.	NAME.	AMOUNT.	James Blessing	\$1 90 3 00 2 03	Elizabeth Maybohm	. 6
es McNally	*** 23	Emma LucksonFrancis Quinn	. 50	John Miller. Julius Willis John Hudson	I 55 I 00 02	Jessie Flannaigan. Jane Williams. Amanda Clark. Augusta Barbara, alias Sharbeede, alias Jan	2
ert Madhesest Hoffman nis White	1 00	Nellie Lyons. Fritz or Chris Bellran Fredk, Schumm	2 00 1 72	George A. Weeks	45 1 49	Ann Hays, or Harp	
ar Olsen	50	John Stiger. Fredk. Saers Fredk. Tenni	2 35	1896 Carl Fink Frank Abbott. Martin Timmell.	2 29 2 OF 82	Emily Sands	16
ie Smith nown woman, No.15 Forsyth street . iam Martin Zigoldski	14 or	Margaret Neck Duncan McCuzor Mary Vincent. Eugene Jagmety.	1 23 1 33	Joseph Dooley	11 10 25	Celia Duffy	:
rew Cantyust Wise	70 1 00	Leon Brandequin. Mary Keppel. Daniel McAdam.	25 51	Susan Voelmle. Rebecca Mash, or Mess. Kate Hunter.	95 90 20 4 11	Hugh Reilly Ferdin nd Ahles Herman Doefield.	:
l. Greislere Hass	02	Carl Metternick	36	Mana, or Eliza Gilhooly Mary Welsh, or Walsh Rose Laven	03 15	John Keating Stephen Wilkins Charles Birkland	
es Helloranion Hawleyuel Blumenthal	2 07 45	August Hasse	1 00 8r 33	Minne Kruger, or Cruger	3 55 13 28	Frederick K, Wilson	:
e Watson gie Hilton nard Stamford	1 00	William Strickler Patrick Biggs John Travers	1 05 1 17	Fannie Morange.	1 00 1 00 62	Edward Cahill Louis Oppenheimer Charles S. White	:
rles Hoten n Coffey n Wilson	2 00	Catharine Fuller Bessie Reilly Robert Scribner	1 89 1 60	Margaret Craig Catharine Dowd. Kate Johnson	50 14 11	Patrick McGrath	:
ick Johnson Smith lolas Ostron Minster	I 12	Jane Simpson. Jane Simpson. Cathar ne O' Foole. Mena Ritter.	58 25	Ellen Vandewater, or Malloy	1 41 14 85 50	Francis Crorken. Thomas McCooly Henry Simmons. William Tait	. 1
ust Hirchoff Merrick Galor	37	Jane Cleary	56	Catharine ('Donohue, or Donahoe	1 20 1 29 1 80	Felix Funk Martin Hılderbrandt Thomas E. Doyle.	
i Garry	5 00	Frederick Smith Hannah Fitzgerald. Philomena Rambeau.	90	Bridget Moran Alice McGowan Kittie Noll	55 2 17 25	Charles Stockinger	. 1
iam Hinchliffe Jualle Papi i. Hasse	··· 15	Margaret McGeeCarl Herold	5 10 1 17	Mary A. Quirk	13 1 42	Patrick Hogan. Max Levy Edward M. Plum.	
rles Olsenvanni Tote	05 02 6 61	Joseph Gaffney	1 00	Bridget Mullen	11 21 01	Charles S. White Theodore Waitman, or Hartman Harrison Brooks, or Books	
ry Roding nah Bernses Rei ly	05	Theresa AltenbraunEdwin R. MeadeOtto Keck	52	Julia Alexander	1 30 2 00 45	E. P. Riecks. Montague Winter. William H. Woods.	:
ick Gilliganiam Goffinr Phillips	68	John Van Winkle Sarah McKenna Kate Spiro	. 21	Bridget Farmer	09 25 18	Gustave Held	:
hael Churchilly Passano	6 00	Bridget Boyle	2 85	Ellen Brennan Martha Harmon, or Harrison Anna Moore	1 00 10	Patrick Kelly Archibald Closs John Dumont	
usta S. Couch Voos es O'Neill.	··· 15	Patrick F. Hurley Bernard Perjosny Mary O'Brien	4 80	Anna Moore Emma Anderson. Maria Woolffe Maria Costillings	5 co 2 20 1 co 08	Amos Hill. John Eagan. Patrick Martin. Edward Henney	:
d Foster d Foster , or Mary, Hobson nown man, or John White	15 76	Louisa Doriot. John O'Brien. Emma King.	1 38	Mary O'Sullivan. Ellen Monaghan Louisa Jeener. Eliza Kane.	1 51 2 76 50	Edward Heaney. Prosper Romer Patrick Biggs. John Scheatz.	:
nas Walshry Peterson	4 00	Ann McNesby. Leon or Amid Meyer James McGraine. Michael Feeney.	2 20	Julia Mahoney	1 00 03 2 07	George F. Armstrong. John H. Hollings. Joseph Manning	
uchia othy L'Shea	2 27 1 43	David Doyle	6 09	Ellen Johnston	18 28 1 50	Alexander Nortsch. John Albman, or Altman. John Mannering	. 2
ander Kenny	45	John Weber. Mary Joseph. William Kerner.	. 52 I 00	Abbie Murray	1 56 5 04 75	Patrick Gerrity Bernard P. Feeny Patrick Shea	
ringk Williamss Gibbons	1 25	Rose Leonard Laura Schauzer Alice Lang	. 60 or	Mary Considine	05 25 27	Louis P. Howe	
P. Rottmange Warrenmarry, or Murry	1 15 6 26 1 05	Cecelia Hoffman Eliza Kelly Jane Reilly	25	Margaretta Fandel	35 51 1 00	August Jungblut	. 2
nown man, 85th street, East river p Schillingd Clark	05	Lizzie Sayres	60	Margaret Brown	47 08 82	Adam Eowers John Collins Joseph F. Hardy	
iam Carroll on Gortgen ust Dirks	1 09 09 23	Mary Cannon	06	Catharine Morse, or Moore	72 85 45	John W. Meiners. John Alanango. William J. Hayes.	. 6
inico Roche tin Googan rles C. Durning	6 00	George A. Francis. Nathan Stecker or Lathan Stacker Elizabeth Shaffer	1 76 36	Mary McCauley. Bridget Warren. Mary Jane Crosby.	20 25 50 6 76	Jacob Weiland Wilhelm Spanker John Eichler Patrick Costello	2
nown man, 95th street, East river, nael Reilly r Walen	1 00 2 55	Donald Tulloch Francisca or Frederika Meyer Frederika Billings. Robert Sands	. 50	Mary A. Rogers. Sarah Brady. Frances Brainerd Mary Sullivan.	2 00 25 22	Phillip Schafer Dietrich Plumb. Charles Schottle	
es Smith	1 03	Annie Yergey Andrew Stosik Henry Mullen	. 26 1 32	Idaela Faerher, or Parhar	2 55 09	William Schenck	. 1
les Keller Buffin ecca Lynch	4 00	Thomas Cogan. Madaline Danternville. Isaac Bogan.	. 75 2 57	Mary Dugan	1 00 05 24	Ernest Wagner	: 2
ick Guion 1 McGowan ard Gormley	1 05	John Callahan	. 22 I 41	Mary Blake	1 05 31 21	William Flynn Edward Russell. August Salzburger	
am Loeber	3 05	Bridget Wilson	25	Elizabeth Hanlon	35 2 00 02	Adolph Fechter	:
ni Giarnobh Gannonard Shannon	52 05 64	Pillip Eidelman Peter Gramer William Bennett	. 50 4 65 . 1 07	Eliza Garke	1 31 39	James Garrington. Rheinhold Bauer. Andrew Miller	
s McDonald p O'Reilly ck Ward	57	Joseph Beloch	. 62	Fannie Stover Mary Doeley Mary McGivine	1 14 35	Charles Wills Edward McGrath Joseph T. Winkler.	
s Sheridantly Mackard R. Mason	I 20	Ellen Kenny. Liebe de Groat Thomas Carpenter	. 48	Kate McMorrow. Jul a Haggarty. Kate Stavicisky. Catharine Schember.	2 36 1 90 22	Thomas Carraher Charles Koerner Frank Lindner Joseph Murphy	
ck Devlin Halliganony Hess	13 05	Catharine Cordes Samuel Holden. Lena Kupperal.	3I 73	Bridget Connell. Bridget Kelly Ellen Barton	16 82 1 10	John H. Kechman. Esther Murphy Richard Hayes	
n Meyers. ah Gallagher Cunningham aret Loscher	I 40	Phillip Locklander Frank Diehl Paul Kubala. Daniel Sullivan	. 05	Kate Schultze	1 22 75	George Hooper Mary Murray Mary Desmond	1
ret Walshna Downey	47 13	Minnie Gaier Ellen Welsh Mary Stutzer	1 83 4 74	Catharine Murphy	50 1 05 2 81	Catharine Dunn	
Brunhard s Hughes. E. Casey	1 26 33	Patrick Driscoll	. 85	Mary Duffy, or Collins	27 10 42	Hugh McGrath Beautice Aciage Ellen Carroll	
t Casey, alias Kate Kane B. Meridith	16	Charles Scott	36 1 15	Jane Kruit. William Sharpe Joseph Collins	46 65 1 28	John McCarthy	
t Coughran	4 00 1 66	Kate Geoghegan. Ann Madden. Gesula Mallochio.	1 60 1 50	Adam Springfield	1 14 6 00 50	Jane O'Neal. Joseph Bellosa. Margaret Barrett.	
s B. Lindener Phillipsh Schmidt	45	Morris L. Tauber Edward Harkins Henry Prouse Cooper	9 34	John Frewil	1 95 11 19 7 75	John Kenny	: ,
Flyon O'Dwyer e Nebal	98	Long Ah One. Austin McCahill Wolff Kleinberg.	50 36	John Hopkins. John Hopkins Richard B. Ryan. Elizabeth Wagner.	3 48 10 2 02	Anna Neilson	. 3
Porter Dooley Sweeny	1 00 50 30	Rose Conklin	2 31 3 81 3 00	Iohn Henry	1 14 4 29 63	Kate Noonan Thomas Owens Michael Connors.	2
s Johnston hine Johnson s Fay	6 00 2 05 52	Charles Dexheimer	1 07 83	Levy Abt	9 00 53 10 93	Joseph Benz	3
ım Gray Graft et F. Dahl	54 3 13	John Doe	8 60 35 2 20	William Cheever	5 00 1 00 25	Bessie Houston Dennis Mahoney Bridget Waters	1 2
Christensens Flanagan	5 00 1 17	Abraham Danzinger	18	James McCarthy. Fied. W. Taylor, or Toll	1 15 11 1 95	Agnes Ross. Thomas Walker Sarah McCartney.	2
ColemanColeman	3 14 1 00	William Hackett	1 20 25 50	Michael Hart	2 19	Thomas Clinton	7
Kraus nio Diegov I. Rolfe	10 20 34	John O'Connor	1 39 1 39	Hugh Maher. John W. McDermott. John Hargraves.		Patrick Doyle. William Harding. Sarah Daly. Michael Su livan.	2
eth Smith	2 co	Phillip R. Simonson	2 00 20 34	John Everly Abram Stern William Duval	50 45 06	John Becker, Edward McAlear, Lawrence Matthews	2 2
Eger Connelly	** 87	Hugo Fietz, or Fritz	76	Isador Blumberg	05 10 25	Andrew McMillan	2

he Year

AMOUNT.

NAME.	AMOUNT.	NAME.	AMOUNT.	NAME.	AMOUNT.	NAME.	1
John B. Spearwater John Poppe Patrick Ford Moses Levine Julius Santowski. Theodore or Thomas Stanton Henry Evers. B. Farrell Robert Finke. Robert Wick.	. 26 . 12 . 77 . 05 . 04 . 04 . 10 . 05 . 25	Maria Hoshdz. Johanna Faust. Michael O'Mara. Ellen Kelly or Henderson William Deverill. Sarah Thornton George W. Wandell. Theressa Collins. Mary Nowak. Bridget Brady	1 50 2 03 75 1 01 5 02 30 3 00 2 50 36	John Greenheizen John Stroub. Alexander Charpeigen John Menker Maurice Foley. Nelson Burnside. John D. Silbermann Peter Fleming. Francis Clede Frank Ludulier.	48 16 24 32 28 16 48 08	Alfred Schloss . William Stenke . Yetta Steine . Tenston Taylor . Felix Henler . Estate of John McKucker . " James Murphy . " Albert Celze . " Thomas Franey . " James Petit .	
Hugh Reilly John Handy W. H. Phelbrook Frederick Weiss Catharine Hobar Anna Quinn Bridget Heitsell Mary Pierot Mary Flynn Bridget Holdome. Joseph Valen ine.	15 19 20 16 199 101 64 11 241 3 50	Eliza Duffy. Mary Murphy. Henrietta Bohl Margaret Wafer John Malone Robert Lacombe. Charles L. Tillman. Derrich Winter William H. Reagan. Edward S. Flannaigan	1 10 05 94 04 01 25 25 10 20	Edmund Vallaris William Smuth John Smith. John Matthewson Givini Visetin Elizabeth De Courcey William Moesner. Thomas Johnson. Charles Schirmesiter William Dame'owsky. Cyrus Drood.	3 28 40 24 20 48 24 28 60 60 56	" James Gill " Alexander Reyer. " Frederick Rohrson. " George — " William Danielowsky. Frank F. Barnard Unknown man (Eighty-fifth street and East river). Heinrich Dilz Carl Neil.	t
Sarah J. Thomas. Ellen Kaughran. Maria Wisse. Louis Smith. Marion Webster Emil Bidois or Bidevar. Melisse Smith. John Lund. John Shields. August Selberbacht. William O'Neil	21 00 1 15 1 19 12 10 55 13 75 1 07 12 06 5 97	Walter Butler Harry Johnson Frank Westervelt James Dunn. Jereg Smith Robert Lundsay John McCarthy Clarles Marshall. William Malone. Patrick Kerrigan Alice Maxom. Daniel Leddy.	1 00 08 08 01 1 56 05 57 06 30 07 28	Louisa Gean Philip Nickle. Fred Haupt. Annie Bock Cora Trumble Christian Otto Unknown man (Fordham Hospital). Albert Rosenberg. Louis François, Heinrich Donnerberg. Walter Hetzel. Unknown man (West Farms).	88 1 04 60 1 68 1 12 1 00 1 56 2 36 3 20	John Matter Charles R. Smith George W. Brown Aaron Garrison William Wellington Michael Fergerson Jessie Lee Manuel Jacobs Moritz Bassler Albert Lovejoy Unknown woman	
Felice Bresson Harris Fra quillini Fritz Kohler Statia Hogan Jane Phœnix Henry Schmidt Hannah Early	49 50 50 02 2 00	Mary Meehan. Mary Ann Griffin. Thomas Duffy. Frank Dehne Andrew D. Hut t. Dennis McCarthy. John Medgelki.	7 10 12 74 50 5 00 20 22	Ernest Miller	42	epartment of Public Charities during the City Treasury. Amount, \$381,39	<u>_</u>
Gustav Johnsön John Breitholz Ludwig Meltzer. Isaac Rosenthal	5 17 8 04 6 95 1 37	Pasquale De Lillio John Blake Bartsol mew Birch John Kohler	08 28 1 80 1 00	NAME.	AMOUNT.	Name.	I A
Edward Waldman Henry Prince Jonnie Gorman Mary Atwood. Annie Stein	4 64 65 3 90 50	Robert Claybourne. Thomas R. Norris. Anderson Redd. John Foley Patrick Tracey	06 25 1 60 05 24	Johanna Kopland Barbara Meyer. Margaret Walsh. Thomas Decodago.	\$2 03 1 35 90 1 12	Peter Haas. Ignatz Duerr. Lena Starkey. Mary Ehrenfried.	
Benjamin Wager. Mary Dinam Marion Burrella. Zachariah Cullen Charles Franknel	80 1 37 10	James M. Mullin. George Flynn Frederick T. Byrnes Michael Cappaozali Mary Gorman or Keegan	01 03 1 c0 09 50	Angust Hessler. Jacob Kraus Michael Callahan Phomas E. Doyle. James Fay.	54 72 1 80 1 13 1 12	Fannie Morance Emma Eaton Ann Hanigan Margaret Hughes Mary Miller	
Theresa Scoffield or Skopil Eugenen Lovelock Catharine Keating Mary F, Bibbins James Handracks	34 1 30 28 4 26 02	Jim Hin Charles Cruger John McCarthy Joseph Vesce John Kastauer	10 05 22 2 70 1 00	Hans Christensen Ernest Jacoby Emma King, Catharine Rock. Mary Kepple	2 48 90 27 99 1 35	Sarah Weinberg. Kate Hunter. Mary Quirk. Maria Doetz. Elizabeth Smilt.	
Michael Sweeney John Dillon Catharine Kurnan John Carroll. William Nelson.	9 c6 70 05 35 46 65	Ann Hempe Kate Fox or Hartigan Thomas Coreoran W. Van Have John McGuire	12 25 1 20 10 03	Mary Hauser. Emma Allen. Kate Spiro. Barbara Abel. Mary Leslie	2 25 1 44 1 08 54 1 96	Margaret Miller. William Ems Bombarch Henrietta Albo. Louise Dupognac Alice McGowan	
Dennis Flynn Henry Miller Frederick Ege Catharine Brown Mary McDonald	40 25	Julius Spaeth Frank Pratt. Joseph Dooley. John Veet or Feet. Sarah Bloom.	30 35 10 00 81	Julia Berndt Emma A. Neuman Lottie Davy, Carrie Stokes, August Haase	90 90 2 37 8 10	Emily Rolan Catherine Neuenhefer Mary Kenyon Ann J. Hayes Catherine Starg	
Simon Herzfeld. Simon Herzfeld. Hilda Friss William C. Bowen. Ellen Kelly.	15 22	Maria Diehl Koenig Meyer Zeiglar. B-raard P. Feeney August Henning Emily Gross	21 26 93 27 6 17	Emma Allen Philomeus Rambeau Julius Willis August Orthe Geogre Busenge.	1 35 45 90 1 13	Emilia Wieding. Joseph Kone Jane McCafferty Susa Voelonel. Claron Louden	
Theresa Dunn Mary Ann Nolan. Honora Sheehan John Waldron. Kate Fox	3 00 4 85 10	Kate Mitchell Hugh McCabe John Daley Morris Pendergast Jacob Sona	1 39 2 17 4 00 01 01	Alfred Huber. Kate Spiro. Peter J. Johnson. Richard Parker. Henry L. Johnson	45 30 60 90 90	Catherine Stephens. Ellen Vandewater. Catherine Vedar Henrietta Berg. Jane Doe	
Stephen McArdle Julius Cohen. Edward Taylor Hester Thompson. Martin Elseser or Elaser	26 16 1 60 13	Daniel Egan Augusta Barbara Mary Murry Margaret Luscher Dora Willman	1 00 10 54 16 05	Rose Conklin. Frederick Fisher. Jacob Chamberger Ida Baun Louisa Keppler	1 89 45 54 2 60 3 15	Jane Kruit. Margaret Coon Celia Harvey. Mary Graft Nora Paives.	
John Ray George Stger Antonia Grilla. Frederick Shaw Nathan W. Leach	90 13 45 19	Margaret Horn Frederica Zackons Eliza Leonard Thomas Warkowski Patrick Farney	3 11 3 72 09 1 60 95	Mary Joseph Annie Zergey Leontine Underhill Daniel Sullivan. Minne Goiro.	99 54 1 98 63 99	Ellen Barton Hannah Devery Dora Hoffman. Bridget Walace, Catherine Betts.	
Mary Osonterhouse. Louis Meyers Fannie Stutcher Johanna Fowaday Christopher Vanderheider	04 05 84 15	John F. Lane John Beckeston or Bekeesy	24 58 2 60 45	Felicia Foderse Elizabeth Hayes Fredericka Meyers' Aleck Sanders Mary Farrell.	1 98 45 99 22 1 13	Helen Newberger Eliz. Weymer Annie Leider Wilhelmina Bischoff Mary Caillinim	
John McCullough Mary Thompson Abraham Paul Daniel Lyon Thomas Kelly Charles Nedes	75 1 24 60 28	Annie Appleby Frederick Byrns Henry Papp. R. Hilfiker. Exchange of foreign coin received in fol-	73 x 82 99 x 25 x 81	Morris L. Tauber. Frederica Belling Charles Lehman. William Bennet Liebe de Groot.	4 95 2 03 2 93 1 57 99 1 26	Josephine Forbecke. Annie Kolassi Annie Fineburg. Bridget Eag.in Annie Troy	
Lee Ty. John Russell. Joseph McManus Henry Mende. John Connor	30 25 40 2 00	lowing estates: Mary Atwood, English silver Elza Hanlon Louis Meyers, Canad'an 25 cents Giza France, 3,500 reis	58 4 83 24 35	Madeline Reil. Rose Eichler. Rose Leonard. Wilhelminna Schuler. Howard S. Ingersoll. Franciska Meyer.	1 08 1 62 63 90 1 08	Kate Schultz	
Thomas Hackett. Joseph or James Adams. James Karr Thomas Fitzpatrick Mary Philips.	05 27 25 6 50	Bene-conta Giovanni, 20 francs and 2½ guldens Samuel Momma, 1 gulden Dorothea Pendegrass, 2 coins. James Phillips	4 78 40 1 17 4 83	Anserien Newell Susan Wehrel. James McGraine John Veet Andrew Stosick	1 12 90 22 90 1 12	Joseph Beckleder John Dismond Charles S. Bartelle Thomas O'Neil Elizabeth Boyd	
Stephen Miller. Margaret Hodder. Peter Burns. James Hyde. John O'Connor.	1 00 85 1 00 7 00 41	Antonio Horaezeck, i gold com. Patrick Ryan. Jacob or Samuel Mendle. — Thevis. Walter Cotter.	1 25 60 1 10 25 03	Mathilda Smith Leon Meyer. Patrick Driscoll. David Doyle Peter Haas.		Lawrence Mathews Victor Patterson William Pateron John Becker, Andrew McMillan.	
Thomas Mitchell Max Schmidt William Anderson Ellen Halstead Jacob Bauer	4 85 09 20 85 03	Ernest Gassil John McLaughlin John Acrons John Kane Unknown man, Fordham Hospital	10 18 1 60 . 10 70	Ignatz Duerr. Lena Starkey Mary Ehrenfried. Fannie Morance. Emma Eaton.	54 77 1 62 54 99	Mary Bolz. Emma Maranesse. Fanny Bun. Hilda Friss Alice Medican	
Patrick Driscoll Phillip R. Simonson Joseph Hanrahan Charles Hagel Abraham Glanberg John O'Neill	15 01 35 25	John Owens Patrick Delahunty Fred. Haupt Otto Christian Unk o vn man, No. 23 Bowery	4 2t 75 1 00 1 02 53	Ann Hanigan Margaret Hughes Mary Miller Sarah Weinberg Kate Huuter	99 1 08 90 2 14 1 35 1 52	Kate McAuliffe Josephine Mayers Moses Lichterman Eduard Scott Kate Farley Margaret O'Hare	
Otto Neyer. Zachariah Cullen. Bernard Hughes. James Brady. Isaac Fass or Forst.	73 10 15	Jacob Dunning Maywood Biddic Anna Haggeriy Total	3 55 2 50 5 00	Mary Quirk. Maria Doetz. Elizabeth Smith Margaret Miller. William Ems Bombarch. Henrietta Albe.	1 80 99 45 1 26 1 26	Margaret O'Hare Felice Bressen Louisa Bırrett Hary Tumbal Mary McEvoy Mary Ann Nolan	
Proceeds of Sale of Personal Effects 1	received fro	om the Coroners during the Year 1897.	-	Louisa Dupognac. Alice McGowan. Emily Rolan Catherine Neuenhefer. Mary Kenyon	45 45 1 89 72 2 25 2 03	William C. Bowen Maria Bescher Wilhelmina Remsen. Flora Archer	
Name.	AMOUNT.	Treasury. Amount, \$82.71. NAME.	AMOUNT.	Ann J. Hayes. Catherine Starg. Emilia Wieding. Joseph Kune. Jane McCafferty.	1 53 72 45 1 44 1 57	El za eth Danger. John Bretbolz. Christopher Vanderheider. Thebold Zimmerman Catharine Lee	
Herman Feilman. L'o Berthwart. Ernest Hoffman William Western.	40 24 40	Unknown man, Tombs Prison. Unknown man, Delaware House. Louis Seigel. Alfred Schloss	1 36 8; 22	Susa Veelenel. Claron Loudon Catherine Stephens. Ellen Vandewater Catherine Vedar	54 90 2 25 14 85 23	Jane Phenix Fannie Vanston Nathan W. Leach George Flynn Mary Ann Griffin	
Charles Green Dennis Driscoll Mrs. Monroe Myer Suder Unknown man, East river and Broome street	20 34 24 3 20 1 36	David Joseph Frank D. Knapp. John Sullivan Frederick Messer James Petit	55 43 09 42 42	Henrietta Berg Jane Doe Jane Kruit Margaret Coon. Ceila Harvey	1 44 1 12 54 1 62	John Whelan. Henry Dielfer Mary Mansfie'd. Thomas Rockert Abraham Paul	
Catherine Burns	40 2 40 60 40 20	Frank Lomeo Unknown man, 97th st. and West Drive Unknown man, 107th st. and West Drive Ignatz Bubere. William Sullivan.	1 23 1 50 1 28 64 68	Mary Gratt. Nora Paives. Ellen Barton. Hannab Devery. Dora Hoffman	45 63 1 58 23 22 1 17	Gustav Fair Horatio Ozden Margaret Tuscher. Augusta Barbara Fredericka Jackens.	
Maurice Foley Albert Edson. Unknown man, Pier A, N. R. Unknown man, Blackwel.'s Island P.er Thomas Smith.	32 1 40 80 80 40	Mary Bosch Julius Isaac Moses Hunig John Mertan Unknown man, Ceniral Park, south of Ar-	1 70 77 51 51	Bridget Walace Catherine Betts Helen Newberger Eliz, Weymer Annie Leider	72 99 2 25 72 81	Elias Tuck Kate Linden Jacob Sonn Adolph Roth James E. Graham	
Vincenzo Koendino	80	s.nal	60	Withe'mina Pi hoff	22	Pierce O'Donnell	

NAME.	AMOUNT,	NAME.	AMOUNT.
Mary Cuillinim	\$0 54	Maud Robinson	\$15 30
Annie Kolassi	45 2 70	George Harian. Henry Fisher.	63
Bridget Eagan	1 13	Rachel Frieback	5 85
Kate Schultz	4 50 45 27	Morris Pendergast	45 08
Emma Stadler	I 44	Igmar Olsen	48 1 40
John Voet Andrew Stosick	1 12	Mary Pettit.	1 20
Mathilda Smith	1 80 59 1 58	Annie Hanson	1 40
David Doyle	63	Total	\$38x 30

The following Cases were Reported from the Coroners during the Year 1897. The Cash Received was Paid into the City Treasury. Amount, \$207.90.

	Name.	AMOUNT.	Name.	AMOUNT.	
Estate of	Edward Hersch	\$0 57	Unknown man, 48th street and North river	\$1 05	
"	Peter Massalla	7 02	Felix Henler	17 33	
	Unknown man, East river and Broome street	3 00	Unknown man, foot of West 52d street	03	
	Unknown man, North river and		Adolph Wesner. Unknown man, foot of West 52d street Unknown man, West Farms road	05	
**	Margaret Boland	72	William Mandeville	10	
"	Henrich Esser	2 66	Unknown man, 85th street and East river	05	
"	Meyer Sonder	1 63	Martin O'Tool	60	
**	John McKusker	15	Unknown man, Pier 14, East river Unknown man, Pier 36, North river	44	
**	Charles Voleto	48	Charles Joe, 33d Precinct. Charles Olsen James Dolan.	42	
	John Duane	16	Iames Dolan	1 00	
"	George Lee	1 45	Carl Reid	4 92	
**	Henry Hirsch Michael Quirk, delivered	53 53	George Scribner	11	
**	Dennis Driscoll, delivered	13 00	Unknown man, Pier A, North river	03	
	Patrick Kehoe	88	Unknown man, opposite Governor's Island Unknown woman, East river, opposite Gov-	72	
**	Henry Fillmore	2 88	ernor's Island	25	
	Unknown man, 176th street and	35	Unknown man, Pier 21, East river Unknown man, No.56 Chrystie street	90	
	Hudson river	17	Unknown man, 11th street and North river		
**	Maurice Foley	03	(\$5 redeemed)	5 10	
	Charles Vanderberg	34	Iulius Erhard	5 00	
"	Tames Doran	72		17 00	
**	Henry Vehslage	25	Charles R. Smith	2 53 55	
**	Stephen Garocy	25	Unknown man	1 38	
"	John Cutter Peter Brannagan	1 90	Richard McGeeFrank Nicholson	40	
Louise E	distic	27	Patrick O'Neil	05	
Uuknow	n man, No. 224 Seventh avenue	05	John Steinhardt	0.00	
James Of	omitrao Leary	36	H. Donnersberger	35	
Robert L	Jhlinger	24	Michael Gier	31	
Willibal	d Beroker	1 60	Robert Marinout	33	
Unknow	n woman, foot of East 11th street	44	Bernard Jansen. Theodore Vehrern. Mary C. Fulton.	27	
	n man, Central Park	OI	Mary C. Fulton	33	
David Ic	Vay	65	Bridget A. Cregen	55	
Leopold	Stadler	75 08	William Deerberg	13 06	
Herman	Beck \$8 45		Sebastine Graceo \$2 03 Charges 73		
		8 35 of		1 28	
	McGregor		Manuel Jacobs \$1 70		
Luiue Bl	Schwabanchetti	85 85	Charges	95	
	Caiser	25 16	William Wellington	05	
Uuknow	Quinn n man, 132d street and North	10	Mathilda Laura Peters		
river	\$5 00		Sarah Shaugnessy	1 63	
Le	ess car-fare	4 90	Unknown man, 97th street, West Drive Central Park	1 84	
	lham	50	Neils Pete-son	1 99	
John Sul	llivan n man, foot of 5th street and East	1 1 96	Samuel Blumberg		
river	f	11	Estate of Frank F. Barnard	45	
Robert S	Smithrikson	65	" John Straub	03	
William	Marcom		" John Huber	22	
Patrick !	Nevilla	35 85	" Frank Waginck	16	
Ignatz B	abere		" George P. Bromberg	01	
		4 42	Total	\$207 90	
=					
Ralance			r the Year 1897.	30,866 75	
Cash re	eceived during the year 1897	********		41,960 41	
			-	72,827 16	
Cash di	isbursements during the year 18	397	2		
Balance	e on hand January 1, 1898		\$2	47,443 OI	
	positories :		***		
	al Union Bank				
	ental National Bank	****			
	National Bank				
Phœnix	National Bank		55,249 00		
German	nia Bank		37,699 00		
	rbocker Trust Company				
-				47,443 01	

City and County of New York, ss. :

William M. Hoes, the Public Administrator of the City of New York, being duly sworn, deposes and says, according to his best knowledge, information and belief, the foregoing account contains a true statement of the moneys received by the Public Administrator for commissions and expenses, and the total amount of his receipts and expenditures in each case in which he has taken charge of and collected any effects, or on which the Public Administrator has administered on any estate during the year 1897, with the name of the deceased, his or her occupation, his or her place of residence at the time of death, if the same be known, and the country or place from which he

20,299 93

WILLIAM M. HOES.

Sworn to before me this 4th day of January, 1898.

Total amount paid into the City Treasury during the year 1897 for Total amount paid into the City Treasury during the year 1897 for

JAMES F. BUCK, Commissioner of Deeds for the City of New York.

On motion of Councilman Leich, the communication was received and referred to the Board of Aldermen for action.

APPROVED PAPERS.

Approved Papers for the Week ending February 5, 1898.

Resolved, That Room No. 3 of the basement of the City Hall be and the same is hereby set apart for the use of the Memorial Committee of the Grand Army of the Republic of The City of New York, and the Commissioner of Lighting and Suppties is hereby respectfully requested to arrange for suitably furnishing said Room No. 3, if not already done.

Adopted by the Council, January 18, 1898.

Adopted by the Board of Aldermen, January 25, 1898.

Approved by the Mayor, January 31, 1898.

Resolved, That Room No. 1, located on the first floor, on the southwesterly side (adjoining the entrance), in the Municipal Building in the Borough of the Bronx, is hereby designated as an office of the Department of Taxes and Assessments in the Borough of the Bronx.

Adopted by the Council, January 18, 1898. Adopted by the Board of Aldermen, January 25, 1898. Approved by the Mayor, January 31, 1898.

Resolved, That the Court of Special Sessions, Second Division Municipal Court in the First District of the Borough of Richmond, be held on the first floor of the building heretofore known as the "Village Hall," at the southwest corner of Lafayette avenue and Second street, in the First Ward of the Borough of Richmond, and such floor is hereby assigned and designated as the place for holding said court, and for the use of its Justice, Clerk and officers.

Resolved, That the Municipal Court in the Second District of the Borough of Richmond be held on the first floor of the building heretofore known as the "Village Hall," in Stapleton Park, in the Second Ward of the Borough of Richmond, and in the rooms heretofore occupied by the Board of Trustees of the Village of Edgewater and its Clerk and Treasurer, and such rooms are hereby assigned and designated as the place for holding said court, and for the use of its Justice, Clerk and officers.

Adopted by the Council, January 25, 1898.

Adopted by the Council, January 25, 1898. Adopted by the Board of Aldermen, January 25, 1898. Approved by the Mayor, January 31, 1898.

Approved by the Mayor, January 31, 1898.

Be it Ordained by the Municipal Assembly of The City of New York, as follows:

Section 1. The building situaced in the Second Ward of the Borough of Queens, in the City of New York, which was formerly known and used as the Town-hall of the Town of Newtown, before said town was abolished, and which is located in the hamlet or village heretofore commonly called Newtown Village, on the street therein called Broadway, is hereby assigned as the place for the holding of the sessions of the Municipal Court of The City of New York in and for the Second District of the said Borough of Queens.

Sec. 2. The following rooms within the said building are hereby designated and provided for the use of said Municipal Court for the following purposes respectively:

The main room on the first floor formerly used as a court-room by the late Police Justice of the Town of Newtown shall be the court-room for the said Municipal Court.

The room opposite said court-room, formerly the office of the late Town Clerk of the Town of Newtown, shall be the office of the Clerk of said Municipal Court, to be used by him for the keeping of the records of said court and for the other purposes of his official functions.

The office adjacent to said court-room, in the rear thereof, shall be the private room for the use of the Justice of said court.

Newtown, shall be the office of the Clerk of said Municipal Court, to be used by him for the keeping of the records of said court and for the other purposes of his official functions.

The office adjacent to said court-room, in the rear thereof, shall be the private room for the use of the Justice of said court.

Adopted by the Gouncil, January 25, 1898.

Adopted by the Board of Aldermen, January 25, 1898.

Approved by the Mayor, January 31, 1898.

Resolved, That the following-named persons be and they hereby are appointed Commissioners of Deeds in and for The City of New York:

Edgar E. Schiff, No. 436 Jefferson avenue, Brooklyn.

James F. Roach, Nos. 1026 to 1028 Third avenue, Brooklyn.

J. Frank Quinn, No. 232 East Thirty-first street, New York.

Sarah E. Reid, No. 150 Fourth avenue, Brooklyn.

Harry Learned, No. 72 West Forty-eighth street, New York.

Patrick J. Noonan, Borough of Brooklyn.

William P. Dillon, No. 454 Degraw street Brooklyn.

Walter R. Barnard, No. 132 Nassau street, New York.

Edwin Kempton, Jr., No. 404 Adelphi street, Brooklyn.

William V. Young, No. 200 McDonough street, Brooklyn.

William V. Young, No. 200 McDonough street, Brooklyn.

David Spiro, No. 36 St. Mark's avenue, Brooklyn.

William A. Corr, No. 111 Clark street, Brooklyn.

William A. Corr, No. 111 Clark street, Brooklyn.

William A. Corr, No. 111 Clark street, Brooklyn.

William A. Andrews, No. 186 Remsen street, Brooklyn.

John S. Gillies, No. 26 Court street, Brooklyn.

Thomas F. Magner, No. 26 Court street, Brooklyn.

John S. Gillies, No. 26 Court street, Brooklyn.

Thomas F. Magner, No. 198 Court street, Brooklyn.

John S. Hollman, No. 166 Montague street, Brooklyn.

Thomas F. Magner, No. 26 Court street, Brooklyn.

John C. Breckenridge, No. 136 Caut street, Brooklyn.

Thomas H. Mallon, No. 136 Reddord avenue, Brooklyn.

Robert S. Kristeller, No. 26 Court street, Brooklyn.

Thomas H. Mallon, No. 137 Intellask street, Brooklyn.

Robert S. Kristeller, No. 247 Endopte avenue, Brooklyn.

Robert S. Kristeller, No. 247 Challask

George Sandhusen.
William Seward Shanahan, No. 189 Montague street, Brooklyn.
George J. O'Keefe, No. 26 Court street, Brooklyn.
John L. Clarke, No. 1504 Eighth avenue, Brooklyn.
Thomas J. Dennehy, No. 412 Second street, Brooklyn.
Joseph J. Robinson, No. 467 Eighth street, Brooklyn.
William Erbe, No. 55 Second avenue, New York.
William Holden Weeks, No. 789 Madison avenue, New York.
Loseph Metzger, No. 1360 Greene avenue, Brooklyn.

William Holden Weeks, No. 789 Madison avenue, New York. Joseph Metzger, No. 1360 Greene avenue, Brooklyn. Eugene Soulleyet, No. 920 Jefferson street, New York. John M. Cragen, Corona, Long Island. John J. Buckley, No. 407 Tenth avenue, New York. Michael Schaap, No. 313 East Seventy-ninth street, New York. Samuel S. Koenig, No. 742 East Sixth street, New York. Edward A. McCue, No. 388 East Fourth street, New York. Minnie A. Hessel, No. 145 Court street, Brooklyn. Thomas J. Coffey, No. 344 East Ninth street, New York. Joseph U. Harris, No. 123 Liberty street, New York. James J. Crow, No. 368 West Filty-first street, New York. Thomas Dooley, No. 421 Union street, Brooklyn. Clinion B. Smith, Flushing, New York. Homer S. Moore, Flushing, New York. Herman L. Guck, No. 391 South Third street, Brooklyn. John F. McFarland.

John F. McFarland.

J. Noyes Shaugnessey, No. 26 Court street, Brooklyn.
John H. Kemble, No. 299½ Twelfth street, Brooklyn.
George S. Ingraham, No. 475 Clinton avenue, Brooklyn.
Frederick S. Hopkins, No. 262 Henry street, Brooklyn.
James F. Abrams, No. 1179 Third avenue, Brooklyn.
William Keegan, Ninety-ninth street, between Third and Fourth avenues, Brooklyn.
William P. Dillon, No. 454 Degraw street, Brooklyn.
William P. Dillon, No. 454 Degraw street, Brooklyn.
Ulysses G. Scollay, No. 74 Myrtle avenue, Brooklyn.
Ulysses G. Scollay, No. 51 Court street, Brooklyn.
Jacob Miller, No. 48 Central place, Brooklyn.
W. A. Buchman, No. 97 Melrose street, Brooklyn.

Michael Buchman, Russell street, Woodhaven.

A. Wandel, No. 343 Grove street, Brooklyn.
John H. Steinwerth, No. 1153 Myrtle avenue, Brooklyn.
Louis Osswald, No. 420 Kosciusko street, Brooklyn.
Herbert H. Taylor, No. 229 Hewes street, Brooklyn.
Herbert H. Taylor, No. 229 Hewes street, Brooklyn.
Lewis S. Marx, No. 167 Broadway, New York.
Peter J. Sheilds, No. 330 East Forty-third street, New York.
Edwin W. Doyle, No. 301 State street, Brooklyn.
Charles A. Michel, No. 546 East One Hundred and Fortieth street, New York.
A. J. Loux, No. 26 Rockaway avenue, Brooklyn.
Edwin C. Schaffer, No. 213 Montague street, Brooklyn.
Bernard Fowler, No. 679 St. Mark's avenue, Brooklyn.
Bernard Fowler, No. 679 St. Mark's avenue, Brooklyn.
Nicholas Cooper, No. 34 Seventh avenue, Brooklyn.
Nicholas Cooper, No. 34 Seventh avenue, Brooklyn.
Felix Reifschneider, Jr., No. 284 Prospect place, Brooklyn.
George E. Lovett, No. 28 Court street, Brooklyn.
Waliam B. Everitt, No. 28 Court street, Brooklyn.
William B. Everitt, No. 28 Court street, Brooklyn.
Charles J. Joyce, County Court, Kings County.
George V. Brower, No. 44 Court street, Brooklyn.
John Meuman, No. 20 Meeker avenue, Brooklyn.
John H. Campbell, No. 214 North Henry street, Brooklyn.
Clarence B. Rodgers, No. 713 Humbold street, Brooklyn.
George Siadovich, No. 13 Orchard street, New York.
Carl Roedelsperger, No. 146 East Forty-ninth street, Brooklyn.
Andrew Wagner, No. 362 West Forty-ninth street, Rev York.
Andrew Wagner, No. 362 West Forty-fifth street, New York.
Abraham Goodman, No. 747 Fifth street, New York.
Abraham Goodman, No. 322 West Twenty-seventh street, New York.
Benjamin Hoffman, No. 747 Fifth street, New York.
Ledward S. McVey, No. 246 North Ninh street, Brooklyn.
William H. Israel, No. 252 Bediord avenue, Brooklyn.
John T. Dorsheimer, No. 36 Vernon avenue, Brooklyn.
John T. Dorsheimer, No. 36 Vernon avenue, Brooklyn.
James Fowler, No. 36 Vernon avenue, Brooklyn.
James Fowler, No. 36 Vernon avenue, Brooklyn.
James Fowler, No. 36 Vernon avenue, Brooklyn. Michael Buchman, Russell street, Woodhaven. Abia B. Thorn. Frank F. Thorn. Arthur L. Burnham. Arthur L. Burnham.
Bernard Fowler, Fulton street, near Bedford avenue.
Herman Lindheimer, No. 58 Wall street, New York.
Edward V. Klein, No. 1111 Greene avenue, Brooklyn.
J. A. Schlitz, No. 720 Metropolitan avenue, Brooklyn.
Benjamin May, No. 748 Flushing avenue, Brooklyn.
Herman L. Guck, No. 391 South Third street, Brooklyn.
Louis A. Eiseman, No. 704 Grand street, Brooklyn.
Nicholas Dietz, Jr., No. 375 Fulton street, Brooklyn.
Alfred Gaskell, No. 80 Ainslie street, Brooklyn.
Harry B. Hawkins, No. 9 Spencer street, Brooklyn.
Elizabeth Doyle, Freshpond road, Queens County.
Morris Grossman, No. 91 Graham avenue, Brooklyn.
Daniel O'Reilly, No. 389 Fulton street, Brooklyn.
Adopted by the Board of Aldermen, February 1, 1898.
Resolved. That the names of the following persons reconstructions.

Adopted by the Board of Aldermen, February 1, 1898.

Resolved, That the names of the following persons recently appointed Commissioners of Deeds be and they hereby are corrected so as to read as follows:

O. J. Waldron to read A. J. Waldron.

William H. Worth to read William H. Wirth.

G. Hunter Lack to read J. Hunter Lack.

Joseph T. Clavac, Jr., to read Joseph T. Hlavac, Jr.

Annie E. Merrett to read Annie E. Merritt.

Randolph H. Coles to read Randolph H. Cole.

James N. Redmond to read James W. Redmond.

J. McPhillianey to read William J. McPhilliamy.

George Gue to read George Gru.

Nancy Gue to read Nancy Gru. George Gue to read George Gru.

Nancy Gue to read George Gru.

Nancy Gue to read Mancy Gru.

Dwight Northrup to read Dwight Northup.

Henry E. Heisted to read Henry E. Heistad.

Charles D. Jerolomon to read Charles D. Jerolamon.

Edwin L. Snediker to read Edwin L. Snedeker.

John D. Snediker to read John D. Snedeker.

Henry C. Neidham to read Henry C. Needham.

John S. Hastings to read John J. Hastings.

Frederick J. Peacock to read Frederick J. Peacocke.

Frederick J. Hendenreich to read Frederick J. Heidenreich.

S. N. Gronberg to read S. N. Gronberger.

John J. McFadden to read John J. McPadden.

James P. Tossing to read James P. Tossiny.

Charles R. Macauly to read Charles R. Macaulay.

W. S. Doyle to read W. A. Doyle.

Edward F. White to read Edwin F. White.

Adopted by the Board of Aldermen, February 1, 1898.

Resolved, if the Council do concur, That permission be and

Resolved, if the Council do concur, That permission be and the same is hereby given to the Columbus Club to parade through the streets of Harlem with an advertising wagon, under the direction of the Chief of Police; such permission to continue only for the days of January 29 and February 5, 1898.

Adopted by the Board of Aldermen, January 25, 1898.

Adopted by the Council, February 1, 1898.

Approved by the Mayor, February 3, 1898.

Resolved, That permission be and the same is hereby given to the Yorkville Wheelmen to place transparencies upon the unused lamp-post on the northwest corner of Eighty-sixth street and Third avenue, such permission to be continued for two weeks from the date of approval, the work to be done at their own expense, under the direction of the Commissioner of Lighting and Supplies.

Adopted by the Board of Aldermen, January 11, 1898.

Adopted by the Council, January 25, 1898.

Approved by the Mayor, February 4, 1898.

Be it Ordained by the Municipal Assembly of The City of New York, as follows:

That Thomas V. Costello be and he is hereby employed to furnish, for the use of members of the Municipal Assembly, copies of all bills, documents and printed matter introduced in the Legis lature of this State, particularly affecting public interests in The City of New York, at the rate of compensation paid for like services in former years, viz., fifty dollars (\$50) for the session of the Legi-lature of 1898.

Adopted by the Council, January 18, 1898.

Adopted by the Board of Aldermen, January 25, 1898.

Approved by the Mayor, February 4, 1808.

Approved by the Mayor, February 4, 1898.

Resolved, That permission be and the same is hereby given to the Literary Union of St. James's Church to place transparencies upon the lamp-posts at James and Madison streets, New Bowery and Madison street, Oliver and Madison streets, Catharine and Madison streets, Catharine and Henry streets, Oliver street and Chatham Square and Pearl and New Chambers streets, the work to be done at its own expense, under the direction of the Commissioner of Public Buildings, Lighting and Supplies; such permission to continue only for two weeks from the date of approval of his Honor the Mayor.

Adopted by the Board of Aldermen, January 18, 1898. Adopted by the Council, January 25, 1898. Approved by the Mayor, February 4, 1898.

P. J. SCULLY, City Clerk.

to certify it.

BOARD OF PUBLIC IMPROVEMENTS.

Minutes of meeting of the Board of Public Improvements, held at No. 346 Broadway, Borough of Manhattan, City of New York, January 12, 1898;

Present—Comptroller, Corporation Counsel (Mr. Farley), Commissioner of Bridges, Commissioner of Water Supply, Commissioner of Highways, Commissioner of Sewers, Commissioner of Street Cleaning, Commissioner of Public Buildings and Supplies, President of the Borough of Manhattan, President of the Borough of Bronx, President of the Borough of Bronx, President of the Borough of Opens of the Borough of Queens.

Absent -- The Mayor and President of the Borough of Richmond.

Meeting called to order by the President.

Minutes of previous meeting read and approved.

President— Has the Commissioner of Bridges any communications to lay before the Board?

Mr. Shea—Mr. President, I desire to present, for the consideration of the Board, the following

resolution:

Resolved, By the Board of Public Improvements, that the President of the Board and the Commissioner of Bridges of this city be and they are hereby authorized by this Board to take such steps as they may deem advisable to devise a plan for the proper construction and erection of an all-railroad bridge, or a bridge covering all purposes, across the East River, between the Boroughs of Manhattan and Brooklyn, at a point to be subsequently determined; and further to report to the Board their recommendation and findings in regard thereto, for future consideration.

Mr. Shea—In moving for the adoption of the resolution, I only want to say in regard to it that in the Borough of Brooklyn public opinion is very much aroused upon the project of the new bridge. It seems to be generally recognized there that there is an urgent necessity for the erection of some artery of travel in addition to what we have between these two communities; and I am strongly of the opinion that one of the earliest works of the Board should be to take up the question of a bridge in accordance with the resolution. I recognize he fact that the labor involved in the consideration of this bridge project is considerable, and for that reason I think we should take the mater in hand immediately so that there will be the least possible delay. I move the attention of the Board to the resolution I have just offered.

President—Am I to understand that this bridge is to be devoted entirely to railroads, bicycles, wagons, etc.?

wagons, etc.?

Mr. Shea—I had in contemplation, Mr. Chairman, that the report of the committee would cover the matter in detail. I only offer this resolution in order that the attention of the Board may be fully directed to it and plans submitted to this Board at a future meeting. This resolution is merely recommendatory. I will make a further report at a subsequent meeting of this

President—It is simply an investigation of a plan for the purpose of building the bridge in question, as I understand it. All in favor of the resolution will answer as their names are called.

Adopted unanimously.

President—Has the Commissioner of Water Supply any communication which he wishes to

Present to this Board?

Mr. Dalton—Mr. President, for the past week the Engineer of the Borough of Manhattan and the Engineer of the Borough of Brooklyn have been consulting in regard to the best plan to improve the water supply for the Borough of Manhattan, and in connection with that I desire to present the following communications:

OFFICE OF DEPUTY COMMISSIONER, WATER SUPPLY, FOR BOROUGH OF BROOKLYN, MUNICIPAL BUILDING,

Hon. WILLIAM DALTON, Commissioner of Water Supply:

DEAR SIR—I herewith transmit to you communication of the Engineer of Water Supply for the Borough of Brooklyn, embracing in detail the amount of money required for the immediate and urgent necessity for water supply for the Borough of Brooklyn, and in connection therewith, I desire to state that I recommend that a sum of \$2,300,000 be obtained from the issue of bonds therefor, and that the same be presented to the Board of Public Improvements for their approval, and such other action taken thereon as may be necessary to authorize the appropriation therefor.

Yours respectfully,

IAMES MOFFETT,

IAMES MOFFETT,

Deputy Commissioner Water Supply, Borough of Brooklyn.

DEPARTMENT OF WATER SUPPLY, OFFICE OF CHIEF ENGINEER, NEW YORK, January 11, 1898.

WM. DALTON, Esq., Commissioner af Water Supply:

DEAR SIR—This is a report of the Engineer of Water Supply, Borough of Brooklyn. I have examined the present immediate necessities of Brooklyn, and unhesitatingly recommend that \$2,300,000 be obtained from the issue of bonds for this work, and that the details be presented to the Board of Public Improvements for their approval and for the introducing of the necessary resolution or resolutions into the Municipal Assembly to authorize same.

Respectfully yours,
G. W. BIRDSALL, Chief Engineer. DEPARTMENT OF WATER SUPPLY, BROOKLYN, N. Y., January 10, 1898.

Hon, JAMES MOFFETT, Deputy Cammissioner of Water Supply:

Making a net total of...... \$3,211,950 00

In compliance with your directions to reduce, if possible, the above amount by cutting off from the appropriations now to be asked the expense of any work which might be postponed for a few months, I have, after careful consideration, concluded that the following reductions might be made for the present, i. e.,

On the item for additional supply from stations within our watershed..... \$300,000 00 Sinking test wells (this work to be carried on for the present from the appropriation for the permanent buildings and machinery of the five driven well-stations on our new watershed). 400,000 00

10,000 CO 75,000 OO For filter beds in order to utilize the supply from Baiseley's Pond, if required.... Making the total amount to be deducted for the present from the necessary ap-

propriation.
Plus 15 per cent. corresponding thereto..... 117,750 00 Total amount asked but not immediately needed..... \$902,750 00 2,309,200 00 Leaving the net amount now needed....

The various items of the appropriation now demanded are therefore as follows: For the contract for the additional steel-pipe conduit from Millburn to Spring \$850,000 00

30,000 00 600,000 00 tional wells at same.

Weirs and meters for pumping stations and improvements at Spring Creek...

For improving pumping engines at Oconee and Shetucket...

For electric-light plant for Millburn and Mount Prospect...

For permanent buildings and machinery for the five new driven well stations on the new watershed and work of sinking test wells. 50,000 00 50,000 00

Total \$2,008,000 00
Contingencies and engineering, 15 per cent 301,200 00 Total amount of appropriation \$2,309,200 00

It should be stated here that the contract for the additional steel-pipe conduit was advertised, awarded to the lowest bidder, Mr. John McNamee, and signed by the Commissioner of City Works and the Mayor, and was not carried into execution owing simply to the failure of the Comptroller

A similar remark is applicable to the contract for stop-cocks and valves, which was also awarded to the Eddy Valve Company of Waterford, N. Y., and contract signed by the Commis-

sioner of City Works.

Copies of specifications and general statements in regard to the above works are annexed hereto, as follows:

hereto, as follows:
Additional steel pipe conduits.
Stop-cocks and valves.
Additional pumping stations within our watershed.
Improvements at New Utrecht and Gravesend pumping stations.
Contract for improving engines at Oconee and Shetucket.
Weirs and meters for pumping stations.
General specifications for the reservoir at Forest Park, for the electric-light plants for Millburn and Mount Prospect, and permanent buildings and machinery for the five new driven well stations on our watershed, will be completed and submitted as soon as possible. Later on, additional plans will be submitted likewise for reserved pumping plants at Oconee and Shetucket, not included in the previous schedules.

It is a matter of record and you are aware that even after the completion of the works above mentioned we should not rely on the supply from our present watershed beyond the beginning of the year 1900, so that new sources of supply should be available by that time, and as the intervening ueriod is scareely sufficient to obtain even a portion of the necessary additional supply, no time should be lost in providing the necessary means to carry on the work. This Department has made the necessary investigations and has all the requisite data to formulate a plan of extension either on necessary investigations and has all the requisite data to formulate a plan of extension either on Long Island, the Ten Mile river or the Ramapo watershed. The preliminary work, especially on Long Island, was completed long ago and as far as deemed expedient at the time, and the necessary specifications to provide a supply sufficient for the needs of Brooklyn for the next twenty years can be rapidly pushed to completion.

Respectfully submitted,

(Signed)

I. M. DE VARONA, Engineer of Water Supply.

(Signed) I. M. DE VARONA, Engineer of Water Supply.

Mr. Dalton—Mr. President, I ask that the above communications be not acted upon for one week in order to give the Board time to investigate.

President—I think it is wise, as you say, to lay it over for one week, and now, with a view to helping the members of the Board to understand the situation, the Engineer will explain the result of his investigations.

Mr. Birdsall—In examining the water supply of Brooklyn, I find that they have large pumping facilities but no water to pump, and the first necessity is to build a conduit through the east end of Queens county to their pumping stations. That entails the obtaining of valves and the necessary pumping station at Millburn, so as to pump from one level to the other, and the rest of the smaller amounts is to improve the wells they have now and also to provide for more wells and to improve their small pumping plant. They have three methods there of getting water: first, from their storms; next, from the shallow wells and next, from the deep wells; so that at least half the amount asked for is necessary in order to supply what thay ought to have without going into any new territory whatever. I mean by this that later on Long Isand City, and other small towns, will use the same supply that Brooklyn uses.

President—How much do you think is absolutely necessary now to tide over the present crisis?

crisis ?

Mr. Birdsall-The whole amount.

Mr. Birdsall—The whole amount.

President—Do you know why the contracts were not executed?

Mr. Birdsall—Simply because the Comptroller had no money and refused to certify the bills.

President—I think the suggestion of the Commissioner of Water Supply that the matter go over one week is a good one, and in the meantime, Mr. Birdsall, I wish you would make a more thorough examination and report in writing.

Mr. Birdsall—We will have the specifications here within a week.

President—The expenditure of all this money would not take place within a year?

Mr. Birdsall—No, sir; about two years.

President—So that that expenditure would cover two years before it would be necessary to issue bonds?

issue bonds?

Mr. Birdsall-Yes, sir.

Mr. Shea—And in your judgment, Mr. Birdsall, you think it would be absolutely necessary that you have it at this time?

Mr. Birdsall - Yes, sir.

Mr. Birdsall Yes, sir.

President—Mr. Birdsall, have you made an investigation as to the water supply of the other

boroughs?

Mr. Birdsall—I have not; I know generally about them. I am going over to look over the supply in Queens on Friday. The water supply in Richmond is only a small affair and I shall go

supply in Queens on Friday. The water supply in Richmond is only a small affair and I shall go over there next week.

President—How do they get water over in Long Island City?

Mr. Birdsall—They have a plant of their own with three wells.

Mr. Kearney—Mr. Birdsall, would it not be well, in making arrangements for the water supply of Brooklyn, to see if the supply for Long Island City could be included?

Mr. Birdsall—Yes, sir. In a few years it will be one and the same, to all intents and purposes. The supply for Brooklyn comes through Long Island City; the expenditure of this money—some of it—will go to Long Island City.

Mr. Dalton—Mr. Moffett is here, Mr. President.

Mr. Moffett—I just want to say that this matter has been under advisement in the City of Brooklyn for four years. It is not a new thing. You can see it is not a matter of spontaneous thought on the part of the Department. The specifications have been ready for two years but the city had no money to carry on the work.

President—If there is no opposition this matter will be laid over for one week until we have a report in writing from the Chief Engineer of the Water Supply.

The following request made by the Commissioner of Water Supply was read:

The following request made by the Commissioner of Water Supply was read:

DEPARTMENT OF WATER SUPPLY, January 10, 1898.

Hon. MAURICE F. HOLAHAN, President Board of Public Improvements:

DEAR SIR—From report made to me by the Chief Engineer, I find that the funds heretofore provided by the Comptroller from the sale of bonds known as "Fire-hydrant Stock" for placing

provided by the Comptroller from the sale of bonds known as "Fire-hydrant Stock" for placing fire-hydrants and laying the necessary connecting mains, in pursuance of chapter 510 of the Laws of 1894, have been nearly exhausted in payment for work done and materials furnished.

I therefore respectfully ask the approval of your Board for the further issue of said bonds to the amount of fitty thousand (\$50,000) dollars, to enable this Department to continue the work of placing additional fire hydrants, in accordance with requests made by the Fire Department, and that your Board will call upon the Board of Estimate and Apportionment to authorize and direct the Comptroller to make such further issue.

Very respectfully,

(Signed) WM. DALTON, Commissioner of Water Supply.

Appended to this request was the Chief Engineer's letter asking for the appropriation, as follow

WM. DALTON, Esq., Commissioner of Water Supply:

DEAR SIR—The funds provided by the Comptroller from the sale of bonds for Fire-hydrant Fund, chapter 510, Laws of 1894, for placing extra fire-hydrants and the necessary connecting mains on the old mains in the Borough of Manhattan and Borough of Bronx, where called for by the Fire Department, being nearly exhausted for work done and materials furnished, I recommend that an application be made to the Board of Public Improvements for their approval, and to mend that an application be made to the Board of Public Improvements for their approval, and to the Board of Estimate and Apportionment to authorize the Comptroller to make a further issue of bonds for this work to the amount of fifty thousand dollars (\$50,000).

Respectfully yours,

G. W. BIRDSALL, Chief Engineer.

President—As I understand it, \$200,000 was authorized to be appropriated for the purpose of erecting fire-hydrants, \$50,000 to be spent each year. The first year but \$22,000 was spent, and this is the fourth payment, exhausting the full authorization. It is in conformity with and carrying out the law, and I think, therefore, the Board can act upon it to-day. The roll will be called and all in favor respond in the usual way.

Carried unanimously.

Mr. Dalton—I have another communication here respecting an appropriation of \$500,000 for legal expenses and awards for land to be acquired.

President—The Secretary will please read the communication.

DEPARTMENT OF WATER SUPPLY, NEW YORK, January 10, 1898.

Hon. MAURICE F. HOLAHAN, President Board of Public Improvements:

DEAR SIR—From report made to me by the Chief Engineer, I find that the funds heretofore provided by the Comptroller by the issue of bonds, known as "Additional Water Fund," pursuant to chapter 189 of the Laws of 1893, have been nearly exhausted in the payment of expenses in legal proceeding and awards for lands acquired.

I therefore respectfully ask the approval of your Board for the further issue of said bonds to the amount of five hundred thousand dollars (\$500,000), and the adoption of a resolution calling upon the Board of Estimate and Apportionment to authorize and direct the Comptroller to make such further issue.

This amount is and will be accompanied.

This amount is and will be required for legal expenses and awards to be made by eight separate commissions of appraisal now engaged in appraising lands along the Bear Gutter Creek and Byram pond, at Mount Kisco and vicinity; along the West Branch of the Croton river; along

the Middle Branch of the Croton river; along the Muscoot Branch of the Croton river; around Lake Gleneida; at White pond and vicinity; in the villages of Towners and Patterson, and along the East Branch of the Croton river.

Very respectfully,

(Signed) WM. DALTON, Commissioner of Water Supply.

Appended to the communication was the request for the issue of G. W. Birdsall, Chief Engineer.

DEPARTMENT OF WATER SUPPLY-OFFICE OF CHIEF ENGINEER, NO. 150 NASSAU STREET, NEW YORK CITY, January 6, 1898.

WILLIAM DALTON, Esq., Commissioner of Water Supply:

DEAR SIR—The funds provided by the Comptroller from the sale of bonds for additional water fund, being to provide for the sanitary protection of the Croton, Bronx and Byram river watersheds, pursuant to chapter 189, Laws of 1893, having been nearly exhausted in payment of legal expenses and awards for lands acquired, I recommend that an application be made to the Board of Public Improvements to approve, and to the Board of Estimate and Apportionment to authorize and direct the Comptroller to make a further issue of bonds for this purpose to the appoint of five hundred thousand dellars (\$C.02.000)

amount of five hundred thousand dollars (\$500,000).

There are at present eight commissions making appraisals of land along the Bear Gutter Creek and Byram pond, at Mount Kisco and vicinity; along the West Branch Croton river; along the Middle Branch of the Croton river; around Lake Gleneida; at White pond and vicinity; in Towners and Patterson, and along the East Branch of the Croton river. There have been partial awards only.

Respectfully, G. W. BIRDSALL, Chief Engineer. (Signed)

This is the old law under which we have constructed our storage reservoirs. It is an old law, started in 1871, and it has been granted more or less since. Under it the Commissioner of Public Works was authorized to expend \$1,000,000 in \$500,000 lots a year, and bonds issued for the work

President-I presume our approval is wanted in addition to that of the Board of Estimate

and Assessment.

Mr. Dalton-Yes, sir.

President—Goes over for one week.

Comptroller—On all these matters where the Board is to appropriate money the Board ought to be allowed to look into them. I do not think they ought to appropriate money without know-

The following communications from the Commissioners of Water Supply was read and laid over for one week:

DEPARTMENT OF WATER SUPPLY, NEW YORK, January, 10, 1898.

Hon. MAURICE F. HOLAHAN, President Board of Public Improvements:

DEAR SIR—From report made to me by the Chief Engineer, I find that the funds heretofore provided by the Comptroller from the sale of bonds of the "Croton Water Fund," authorized by chapter 445 of the Laws of 1877, and the several acts amendatory thereof, to provide a further supply of pure and wholesome water for the former City of New York, now the Boroughs of Manhattan and the Bronx, have been nearly exhausted by the payment of bills for work done, materials furnished and land purchased.

I therefore respectfully ask the approval of your Board for the further issue of said bonds to the amount of five hundred thousand (\$500,000) dollars, and the adoption of a resolution calling upon the Board of Estimate and Apportionment to authorize and direct the Comptroller to make such further issue.

such further issue The amount herein asked for is required for the further prosecution of works now in progress

The amount herein asked for is required for the further prosecution of works now in progress as follows:

The contract for reservoir, etc., at Bryam pond.

The contract for reservoir, etc., at Bryam pond.

The contract for relaying part of the Bronx River pipe conduit, which became necessary on account of the grading of Webster avenue in the Twenty-fourth Ward.

The payment of expenses in legal proceedings for the taking of lands and payments for lands taken around Lakes Mahopac and Kirk, and along their outlets; around and along the outlet of Mud pond and along the Muscoot river in Putnam County; around the Rye Pond Reservoir and along its outlet; along the Bronx, Byram and Wampus rivers in Westchester County.

Payment for the services of the necessary engineer corps to carry on these contracts and to carry out the measures for the protection of the watershed in Westchester and Putnam Counties; also for the making of surveys for other lands to be taken for the sanitary protection of the Croton, Bronx and Byram River Watersheds.

To pay the wages of several gangs of men employed in cleaning up the lands taken for the

To pay the wages of several gangs of men employed in cleaning up the lands taken for the purpose of protection of the city's water supply, and for the operation of the storage plants in the villages of Brewsters and Mount Kisco.

Very respectfully,

WM. DALTON, Commissioner of Water Supply.

DEPARTMENT OF WATER SUPPLY, NEW YORK, January 6, 1898.

WM. DALTON, Esq., Commissioner of Water Supply:

Dear Sir - The fund provided by the Compiroller from the sale of bonds for the "Croton Water Fund," being to provide a further supply of pure and wholesome water, under chapter 445, Laws of 1877, and the several laws amendatory thereto, having been nearly exhausted by the payment of bills presented by the Department for work done, materials furnished and land purchased, I would recommend that an application be made to the Board of Public Improvements for their approval, and to the Board of Estimate and Apportionment to authorize and direct the Comptroller to make a further issue of bonds for this work, to the amount of five hundred thousand dollars (\$500,000).

The work now being prosecuted under this fund is as follows:

The work now being prosecuted under this fund is as follows:
Contract for reservoir, etc., at Byram pond.
Contract for improvement of White pond.
Contract for relaying part of Bronx river, 48 inches.
Conduit on account of grading Webster avenue.
The payment for law expenses and for lands taken around Lakes Mahopac and Kirk, and along their outlets; around and along the outlet of Mud pond, and along the Muscoot river in

Putnam County.

Around Rye Pond Reservoir and along its outlet; along the Bronx, Byram and Wampus rivers in Westchester County.

The nece-sary engineer corps to carry on these contracts and to protect the watershed in West-

Supply:

chester County.

And to make surveys for other lands to be taken for the sanitary protection of the Bronx,
Byram and Croton watersheds; and several gangs of men employed cleaning up the lands taken
by former acts of the Legislature, as they are obtained by the city, and the plants for treating the
sewerage of Brewsters and Mount Kisco. Respectfully yours,
(Signed) G. W. BIRDSALL, Chief Engineer.
The following communication was submitted to the Board by the Commissioner of Water

DEPARTMENT OF WATER SUPPLY, NEW YORK, January 10, 1898.

New York, January 10, 1898.

Hon. Maurice F. Holahan, President Board of Public Improvements:

Dear Sir.—Under date of August 16, 1897, the Commissioner of Public Works submitted to the Board of Estimate and Apportionment a form of contract and specifications for furnishing and directing in the present engine and boiler-house, at the new high-service pumping station near Washington Bridge, two additional pumping engines, with a capacity of fifteen million (15,000,000) gallons per day each, and requested that the Comptroller be authorized and directed to issue bonds to the amount of one hundred and ten thousand (\$110,000) dollars, pursuant to the provisions of chapter 646 of the Laws of 1897, to provide for the necessary expense. The Board, however, failed to act upon this request last year.

The Chief Engineer reports to me that the weak point in the water supply of the Borough of Manhattan is in the pumping facilities for the high-service, which, notwithstanding the completion of the new pumping station at Washington Bridge in 1896, are again taxed to their full capacity with a constant increase in the demand of water.

I have the honor now to submit the form of contract and specifications for the additional two pumping engines for the approval of your Board, and request that your Board will call upon the Board of Estimate and Apportionment for the issue of bonds, as provided by said act, to the amount of one hundred and ten thousand (\$110,000) dollars, which is the estimated cost of the contract.

Very respectfully, (Signed) WM, DALTON, Commissioner of Water Supply.

Appended thereto was the following letter:

WM. DALTON, Esq., Commissioner of Water Supply:

DEAR SIR—The weak point in the water supply of the Borough of Manhattan is in the pumping facilities necessary to supply the high points in same. Under chapter 646 of the Laws of 1897, authority was given the Commissioner of Public Works to "erect the necessary pumping machinery and appurtenances, to deliver the water at high levels."

Under this law, the specifications and contracts were submitted to the Board of Estimate and Apportionment for the erection of two 15-million gallon pumping engines and appurtenances in the new high-service buildings at High Bridge. They did not act on same. I recommend that the attached proposals, contract and specifications be submitted to the Board of Public Improvements for their approval, and then transmitted to the Board of Estimate and Apportionment for their approval, and to appropriate the sum of \$111,000 for the work.

A copy of the act attached.

Yours respectfully, d) G. W. BIRDSALL, Chief Engineer.

(Signed) Attached to the above was a copy of sections 1 and 3 of chapter 646, Laws of 1897, and a copy

of contractor's proposals.

President—I think we had better let that matter go over for another week.

Has the Commissioner of Highways any communications he would like to present?

Mr. Keating—I would like to present the following resolutions for the establishment of branch

offices:

In pursuance of the authority vested in me by section 451 of chapter 378 of the Laws of 1897 of the State of New York, entitled the Greater New York Charter, I, James P. Keating, Commissioner of Highways of the City of New York, do hereby establish a branch office of said Department of Highways in the Borough of Richmond.

Approved by the Board of Public Improvements.

In pursuance of the authority vested in me by section 451, chapter 378, of the Laws of 1897, of the State of New York, entitled the Greater New York Charter, I, James P. Keating, Commissioner of Highways of the City of New York, do hereby establish a branch office of said Department of Highways in the Borough of Queens.

Approved by the Board of Public Improvements.

The following resolution was then adopted by the Board:

The following resolution was then adopted by the Board:
Resolved, By the Board of Public Improvements of the City of New York:
Whereas, By section 8 of the Greater New York Charter all of the public buildings, institutions, parks, water works and property of every character and description, whether of a public or private nature, heretofore owned and controlled by such of the municipal and public corporations formerly within the County of Queens as have been consolidated in the City of New York, have been vested in the City of New York, as constituted by the Greater New York Charter, and and

Whereas, Certain public property and works formerly belonging to Long Island City coming within the jurisdiction and control of the Department of Highways of the City of New York, as constituted by the Greater New York Charter are now in the possession of John W. Moore, Commissioner of Public Works of Long Island City as it existed prior to January 1, 1898, and other officers thereof; and

officers thereof; and
Whereas, John P. Madden, Esq., has been appointed and has qualified as Deputy Commissioner of Highways of the City of New York for the Borough of Queens; therefore be it
Resolved, That John W. Moore, Esq., formerly Commissioner of Public Works of Long
Island City, as it existed prior to January 1, 1898, and the other officers of said city as above
specified, be and they are hereby directed to and authorized to transfer to John P. Madden, Esq.,
Deputy Commissioner as aforesaid, all of said public works and property, heretolore owned by
said Long Island City, as come within the control and jurisdiction of the Department of Highways as constituted by the Greater New York Charter.

Mr. Keating—I was compelled to bring that resolution before the Board because Mr. Moore

Mr. Keating—I was compelled to bring that resolution before the Board because Mr. Moore refused to transfer any of the property to my deputy. He said that he had to have a resolution from the Board of Public Improvements, notwithstanding the fact that the charter provides that the Commissioner shall have the property referred to. All the books are locked up in the safe, and I therefore present the resolution.

President—All in favor of the adoption of the resolution instructing the officers in Long Island City to turn over all public property belonging to said Department to the Deputy Commissioner of Highways situated at Long Island City, will please respond in the usual manner.

Carried unanimously.

President—There have been frequent complaints as to the failure of the railroad company to fill up the excavations at Kingsbridge, and I have received a communication in regard to it to-day. As the matter pertains to your Department, I refer it to you for action.

President—Has the Commissioner of Sewers, anything to present for the consideration of this

Mr. Kane—I desire to present the following resolutions respecting the establishment of branch offices in the Boroughs of Richmond and Queens:

Resolved, That the Board of Public Improvements do hereby approve of the action of the Commissioner of the Department of Sewers, in establishing and locating a branch office of his Department in the Borough of Richmond.

Resolved That the Board of Public Improvements is a second of the Commissioner of the Department of Sewers, in establishing and locating a branch office of his Department in the Borough of Richmond.

Resolved, That the Board of Public Improvements do hereby approve of the action of the Commissioner of the Department of Sewers, in establishing and locating a branch office of his Department in the Borough of Queens.

President—Has the Street Cleaning Department any communications to present to this

Mr. McCartney-I desire to present the following:

DEPARTMENT OF STREET CLEANING, NEW YORK, January 10, 1898.

Hon. MAURICE F. HOLAHAN, President Board of Public Improvements:

SIR—I desire the authority of your Board to advertise and let a contract for preparing for and building a dumping-board on Pier, No. 43, East river (at the foot of Rutgers street), said authority being required by sub-division 8 of section 415 of "The Greater New York Charter," the expenses thereof to be met by the issue and sale of bonds, as provided for by section 546 of "The Greater New York Charter."

The plans and specifications of this work were prepared some time ago, and the Board of Estimate and Apportionment of the former City of New York, by a resolution of the 29th day of November, 1897, authorized the issue of bonds as above to an amount not to exceed eighteen hundred dollars (\$1,800), and the matter having been submitted to the Department of Docks, as required by law in all such cases, said Department approved of the project by a resolution dated

the 23d day of December, 1897.

The need of the proposed improvement is urgent, and I request that I be allowed to proceed with its construction as soon as possible.

Respectfully,
JAMES McCARTNEY, Commissioner.

President—On the suggestion of the Comptroller this matter will be laid over for one week.

Mr. Keating—Mr. President, I would like to ask what provision is to be made for offices in the Borough of the Bronx?

President—I do not know how the rooms are apportioned in the building in the Borough of the Bronx, but I think it would be a good thing to refer this matter to the engineer of this Board. Perhaps the President of the Borough of the Bronx can enlighten us as to the facilities.

Mr. Haffen—The building was originally built for the Department of Street Improvements and is not large enough for the purposes for which it is used at present without putting in more departments. There is a new building being erected now and will be ready for occupancy within three or four weeks. three or four weeks

President-Well, we will have the engineer go up there and see what arrangements can be

President-Some time ago there was brought before the Board of Street Openings the quesion of widening Fifty-ninth street, between Third and Fifth avenues. I do not know how the disposed of it, but it is a matter that will have to come up before this Board. A gentleman who signed the original petition for the widening of the street now asks that the petition be returned Mr. Livingstone, is it customary to return papers of this kind?

Mr. Livingstone (Clerk, Street Openings)—No, sir. We always retain them.

President—I think, then, we had better write a letter to this gentleman, informing him that it is contrary to the rules of the Board of Street Openings to part with any of the records of the

The following request was granted by the Board:

To the Board of Public Improvements:

office.

We, the Commissioner of Water Supply and the Commissioner of Sewers, hereby request the transfer of Mr. Peter Milne, Chief Engineer in the Department of Sewers in the Borough of Brooklyn, to the Department of Water Supply in the same Borough, and we hereby consent to

WM. DALTON, Commissioner of Water Supply. JAS. KANE, Commissioner of Sewers.

The following resulution, presented by President Bowley of the Borough of Queens, was

Resolved, That Frederick Bowley, President of the Borough of Queens, be and he is hereby authorized to take possession of all the surveys, maps, books, records and all other effects of the late General Improvement Commission of the late Long Island City, and keep custody thereof pending further orders of this Board.

Carried unanimously.

The following resolution was also introduced:

Resolved, That the Board of Public Improvements of the City of New York be and it is hereby respectfully requested to take prompt possession of the effects of the late General Improve-

ment Commission (of late Long Island City) in order to at once dispense with the services of those formerly employed there

Carried unanimously Upon motion of Mr. Shea, the salary of the Chief Engineer was fixed at \$5,000 (five thousand dollars) per annum, and the salary of the private secretary to the President of the Board at twenty-four hundred dollars (\$2,400) per annum.

Upon motion, the meeting then adjourned.

JOHN H. MOONEY, Secretary.

EXECUTIVE DEPARTMENT.

CITY OF NEW YORK, MAYOR'S OFFICE.

Pursuant to chapter 339 of the Laws of 1883, entitled "An Act concerning Pawn Brokers," and the acts amendatory thereof and supplemental thereto, I, Robert A. Van Wyck, Mayor of the City of New York, do hereby designate the following newspapers as those in which notices of sale shall be published under said act, viz.;

shall be published under said act, viz.;

The "New York Journal and Advertiser" and the "Morning Telegraph," published in the Borough of Manhattan, where the business of the person making the sale is carried on in said borough, or in the Borough of the Bronx or in the Borough of Richmond; the "Brooklyn Citizen" and the "Brooklyn Daily Eagle," published in the Borough of Brooklyn, where the business of the person making the sale is carried on in said borough, and the "Long Island Star" and "Flushing Evening Journal," published in the Borough of Queens, where the business of the person making the sale is carried on in said borough.

When a sale is made in a borough other than that in which the party making the sale carries on business, notice of the sale shall also be published in the newspapers herein designated, for the borough in which the sale is made.

In Witness Whereof I hereunto set my hand, and affix my seal of office this 27th day of

In Witness Whereof, I hereunto set my hand and affix my seal of office this 27th day of January, A.D. one thousand eight hundred and ninety-eight. [SEAL OF MAYOR.]

(Signed)

ROBERT A. VAN WYCK, Mayor.

EXECUTIVE DEPARTMENT.

MAYOR'S OFFICE—BUREAU OF LICENSES, New York, February 5, 1898. Number of licenses issued and amounts received therefor, in the week ending Friday, February 4, 1898:

DATE.	Number of Licenses.	AMOUNTS.
Saturday, Jan. 29, 1898	3	\$30 50
Monday, " 31, "	23	124 50
Tuesday, Feb. 1, "	10	531 00
Wednesday, " 2, "	11	45 50
Thursday, " 3, "	7	523 25
Friday, " 4, "	ò	34 90
Totals	63	\$1,288 75

DAVID J. ROCHE, Mayor's Marshal.

DEPARTMENT OF PARKS.

CITY OF NEW YORK, DEPARTMENT OF PARKS, THE ARSENAL, CENTRAL PARK, February 5, 1898.

Mr. WILLIAM A. BUTLER, Supervisor, City Record :

SIR—The following salaries have been fixed by me for the appointments made since January I:

Mary Lang, Janitress, Pronx Park, \$30 per month.

Max K. Kahn, No. 243 Willis avenue, Private

Max K. Kann, No. 243 Whits arende, 1978. Secretary, \$2,000 per annum.
Peter Gecks, One Hundred and Forty-sixth street and Third avenue, Superintendent of Parks, Bronx Borough, \$2,200 per annum.
William Lang, Laborer, Bronx Park (transferred from the Department of Highways), \$2

Respectfully,
AUGUST MOEBUS,
Commissioner of Parks, Borough of the Bronx. M. K. KAHN,
Private Secretary.

MUNICIPAL COURT.

MUNICIPAL COURT OF THE CITY OF NEW YORK, SECOND DISTRICT,
BOROUGH OF QUEENS,
ELMHURST, N. Y., January 31, 1898.
WM. A. BUTLER, Esq., Supervisor of the City

Record:

DEAR SIR—Please take notice that under and in pursuance of section 1373 of chapter 378 of the Laws of 1897, being The Greater New York Charter, and the Rules and Regulations of the Municipal Civil Service Commission of The City of New York, and there being no eligible list from which said appointments could be made, I have appointed Henry Walter, Jr., of Middle Village, Borough of Queens, as Clerk, and Frederick W. Bieling and Philip Peters, of Maspeth, in said Borough of Queens, N. Y., as Attendants, for the Municipal Court of The City of New York for the Second District of the Borough of Queens.

Yours, very respectfully,

WM. T. MONTEVERDE,

Justice of the Municipal Court of The City of New York, Second District,
Borough of Queens, New York DEAR SIR-Please take notice that under

Borough of Queens, New York City.

BOROUGH OF QUEENS.

OFFICE OF THE PRESIDENT OF THE BOROUGH OF QUEENS,

OF THE BOROUGH OF QUEENS, CITY HALL, LONG ISLAND CITY, February 1, 1898.

To the Honorable the Board of City Record:
GENTLEMEN—This is to certify that I have this day appointed John F. Jayne, of Corona, Long Island, as an Attendant at this office, and so notify, as required for publication in CITY RECORD. RECORD.

Yours truly, FREDERICK BOWLEY,

OFFICIAL DIRECTORY.

Section 1528 of chapter 378, Laws of 1897 (the Consolidation Act of the City of New York), provides that "there shall be published in the CITY RECORD, within the month of January in each year, a list of all subordinates employed in any department (except laborers), with their salaries, and residences by street numbers, and all changes in such subordinates or salaries shall be so published within one week after they are made. It shall be the duty of all the heads of departments to furnish to the person appointed to supervise the publication of the CITY RECORD everything required to be inserted therein."

WILLIAM A. BUILER. Supervisor City Record.

WILLIAM A. BUTLER, Supervisor City Record.

STATEMENT OF THE HOURS DURING which the Public Offices in the City are open for business, and at which the Courts regularly open and adjourn, as well as of the places where such offices are kept and such Courts are held; together with the heads of Departments and Courts:

EXECUTIVE DEPARTMENT. Mayor's Office.

No. 6 City Hall, 9 A. M. to 5 P. M.; Saturdays, 9

ROBERT A. VAN WYCK, Mayor,
Alfred M. Downes, Private Secretary.

Bureau of Licenses.
No. 1 City Hall, 9 A. M. to 4 P. M.
DAVID J. ROCHE, Marshal.

AQUEDUCT COMMISSIONERS.

Room 209, Stewart Building, 5th floor, 9 a.m. to 4 p.m.
PETER J. DOOLING, MAURICE J. POWER, WILLIAM H.
TEN EYCK, CHARLES H. MURRAY, and THE MAYOR,
and COMPTROLLER, Commissioners; HARRY W.
WALKER, Secretary, A. FTELEY, Chief Engineer.

BOARD OF ARMORY COMMISSIONERS. THE MAYOR, Chairman; PRESIDENT OF DEPARTMENT OF TAXES AND ASSESSMENTS, Secretary.
Address Thomas L. Feither, Stewart Building. Office hours, g A. M. to 4 P. M.; Saturdays, g A. M. to

COMMISSIONERS OF ACCOUNTS. Rooms 114 and 115, Stewart Building, 9 A. M. to 4 P. M. JOHN C. HERTLE and EDWARD OWEN.

MUNICIPAL ASSEMBLY.

THE COUNCIL.
RANDOLPH GUGGENHEIMER, President of the Council
P. J. Scully, City Clerk,
BOARD OF ALDERMEN.
THOMAS F. WOODS, President.
MICHAEL F. BLAKE, Clerk.

BOROUGH PRESIDENTS.

Office of the President of the Borough of Manhattan, Nos. 10, 11 and 12, City Hall. 9 A. M. to 4 P. M.; Saturdays, 9 A. M. to 12 M.

AUGUSTUS W. PETERS, President.
IRA EDGAR RIDER, Secretary.
LOUIS F. HAFFEN, Borough of the Bronx.
EDWARD M. GROUT, Borough of Brooklyn.
FREDERICK BOWLEY, Borough of Queens.
Borough of Richmond.

BOARD OF PUBLIC IMPROVEMENTS.

No. 346 Broadway, 9 A.M. to 4 P.M. MAURICE F. HOLAHAN, President. JOHN H. MOONEY, Secretary.

JOHN H. MOONEY, Secretary.

Department of Highways.

No. 150 Nassau street, 9 A. M. to 4 P. M.

JAMES P. KEATING, Commissioner of Highways.
WILLIAM N. SHANNON, Deputy for Bronklattan.
THOMAS R. FARRELL, Deputy for Bronk.
JAMES P. MADDEN, Deputy for Bronx.
JAMES P, MADDEN, Deputy for Queens.
HENRY P. MORRISON, Deputy and Chief Engineer for Richmond.

Department of Department of Commissions of the Commission of the Commissio

Richmond.

Department of Sewers.

No. 267 Broadway, 9 A. M. 10 4 P. M.

JAMES KANE, Commissioner of Sewers.

MATTHEW F. DONOHUE, Deputy for Manhattan.
THOMAS J. BYENES, Deputy for Brooklyn.

WILLIAM BRENNAN, Deputy for Brooklyn.

MATTHEW J. GOLDNER, Deputy Commissioner of Sewers, Borough of Queens.

HENRY P. MORKISON, Deputy Commissioner and Chief Engineer of Sewers, Borough of Richmond.

Department of Bridges.
Stewart Building, Chambers street and Broadway,

Stewart Building, Chambers Street and A M. to 4 P. M. JOHN L. SHEA, Commissioner. THOMAS H. YORK, Deputy. MATTHEW H. MOORE, Deputy for Bronx. HARRY BEAM, Deputy for Brooklyn. JOHN E. BACKUS, Deputy for Queens.

Department of Water Supply.

No. 150 Nassau street, 9 A. M to 4 P. M.

WILLIAM DALTON, Commissioner of Water Supply.
THOMAS J. MULLIGAN, Deputy Commissioner for the
Bronx.

JAMES MOFFETT, Deputy Commissioner for Brooklyn

Department of Street Cleaning.

Leonard street, corner Broadway, 9 A. M. to 4 P. M.

JAMES MCCARTNEY, Commissioner of Street Cleaning

PATRICK H. QUINN, Deputy Commissioner for Broad

Department of Buildings, Lighting and Supplies.
No. 346 Broadway, Room 1142, 9 A. M. to 4 P. M.
HRNRY S. KRARNY, Commissioner of Public Buildings, Lighting and Supplies.
JOHN J. RYAN, Deputy Commissioner for Manhattan.
WILLIAM WALTON, Deputy Commissioner for Brook-

DEPARTMENT OF FINANCE.

Comptroller's Office.

Stewart Building, Chambers street and Broadway, 9

A.M. to 4 P. M.

BIRD S. Coler, Comptroller.

MICHAEL T. DALY, Deputy Comptroller.

EDGAR J. LEVEY, Assistant Deputy Comptroller.

EDWARD GILON, Collector of Assessments and Arrears.

DAVID E. AUSTEN, Receiver of Taxes.

John J. McDonouch, Deputy Receiver of Taxes,

Borough of Manhattan.

JAMES B. BOUCK, Deputy Receiver of Taxes, Borough of Brooklyn.

WILLIAM MCKINNEY, First Auditor of Accounts,

Borough of Brooklyn.

MICHAEL O'KEEFFE, Deputy Collector of Assessments and Arrears, Borough of Brooklyn.

WALTER H. HOLT, Auditor, Borough of Richmond,

JOHN J. FETHERSTON, Deputy Receiver of Taxes,

Borough of Richmond.

GEORGE BRAND, Deputy Collector of Assessments and Arrears, Borough of Richmond.

EDWARD J. CONNELL, Auditor, Borough of the Bronx

Bureau of the City Chamberlain.

Bureau of the City Ctamberlain, Nos. 25 and 27 Stewart Buildin; Chambers street and Broadway, 9. A. t. d. 4 P. M. PATRICK KBENAN, City Chamberlain.

Office of the City Paymaster.
No.33 Reade street, Stewart Building, 9 A.M. to 4 P.M.
JOHN H. TIMMERMAN, City Paymaster.

PUBLIC ADMINISTRATOR. No. 119 Nassau street, 9 A. M. to 4 P. M. WILLIAM M. HOES, Public Administrator.

LAW DEPARTMENT. LAW DEPARTMENT.
Office of Corporation Counsel.
Staats-Zeitung Building, 3d and 4th floors, 9 a. m. to 52 m.; Saturdays, 9 a. m. to 12 m.
JOHN WHALEN, Corporation Counsel.
THEODORE CONNOLY, W. W. LADD, Jr., CHARLES BLANDY, Assistants.

ALMET F. JENKS, Assistant Corporation Counsel for

Bureau for Collection of Arrears of Personal Taxes. Stewart Building, Broadway and Chambers street, 9 A. M. to 4 P. M.
ROBERT GRIER MONROE, Attorney.
MICHAEL J. DOUGHERTY, Clerk.

Bureau for the Recovery of Penalties.
Nos. 119 and 121 Nassau street.
Adrian T. Kiernan, Assistant Corporation Counsel.
Bureau of Street Openings.
Nos. 90 and 92 West Broadway.
John P. Dunn and Henry De Forest Baldwin,
Assistants to Corporation Counsel.

DEPARTMENT OF PUBLIC CHARITIES.

Central Office.

No. 66 Third avenue, corner Eleventh street, 9 A. M.

No. 66 Third avenue, corner Eleventh St. Co., you to 4 P. M.

John W. Keller, President of the Board; Commissioner for Manhattan and Bronx.

ADOLPH SIMIS, Jr., Commissioner for Brooklyn and Queens. ARTHUR A. QUINN, Deputy Commissioner.

JAMES FERNEY, Commissioner for Richmond.

Plans and Specifications, Contracts, Proposals and Estimates for Work and Materials for Building, Repairs and Supplies, Bills and Accounts, 9 A.M. to 4 P. M.

Saturdays, 12 M.

Out-door Poor Department. Office hours, 8.30 A. M. to 4.30 P. M.

POLICE DEPARTMENT.

Central Office.

No. 300 Mulberry street, 9 A. M. to 4 P. M.

Bernard J. York, President of the Board; Thomas
L. Hamilton, Secretary; John B. Sexton, William
H. Philips, Commissioners.

DEPARTMENT OF CORRECTION.

Central Office.

No. 148 East Twentieth street, 9 A. M. to 4 P. M.
FRANCIS J. LANTRY, Commissioner.
N.O. FANNING, Deputy Commissioner.
JAMES J. KIRWIN, Deputy Commissioner for Boroughs
Brooklyn and Queens.

BOARD OF EDUCATION,
No. 146 Grand street, corner of Elm street,
CHARLES BULKLEY HUBBELL, President: ARTHUR
McMullin, Clerk.

FIRE DEPARTMENT.
Office hours for all, except where otherwise noted, from 9 A.M. to 4 P.M.; Saturdays, 12 M.

from 9 A. M. to 4 P. M.; Saturdays, 12 M.

Headquarters.

[Nos. 157 and 159 East Sixty-seventh street,
John J. Scannell, Fire Commissioner,
JAMES H. Tully, Deputy Commissioner in Brooklyn.

AUGUSTUS T. DOCHARTY, Secretary.

HUGH BONNER, Chief of Department. Geo. E. Murchart, Inspector of Combustibles; JAMES MITCHEL,
Fire Marshal; WM. L. FINDLEY, Attorney to Department; J. ELLIOT SMITH, Superintendent of Fire Alarm
Telegraph.

Telegraph.
Central Office open at all hours.

DEPARTMENT OF HEALTH.
New Criminal Court Building, Centre street, 9 A. M. New Criminal Court bands of the Ap. M.

NATHAN STRAUS, President, and WILLIAM T.
JENKINS, M. D., JOHN B. COSBY, M. D., the PRESIDENT OF THE POLICE BOARD, ex officio, and the Health Officer of the Port, ex officio, Commissioners; EMMONS CLARK, Secretary.

DEPARTMENT OF DOCKS AND FERRIES. J. SERGEANT CRAM, President; CHARLES F. MURPHY, reasurer; PETER F. MEVER, Commissioners. GEORGE S. TERRY, Secretary. Office hours, 9 A. M. to 4 P. M.; Saturdays, 12 M.

DEPARTMENT OF PARKS.

Arsenal Building, Central Park, 9 A. M. to 4 P. M.; GRORGE C. CLAUSEN, President, Commissioner in Manhattan and Richmond.
GRORGE V. BROWER, Commissioner in Brooklyn and Queens.
AUGUST MORBUS, Commissioner in Borough of the

DEPARTMENT OF BUILDINGS, avenue corner Eighteenth street, 9 A. M. to P. M. THOMAS J. BRADY, Commissioner in Manhattan and

Bronx.

Daniel Ryan, Commissioner in Brooklyn.

Daniel Campbell, Commissioner in Queens and Richmond.

DEPARTMENT OF TAXES AND ASSESSMENTS.
Stewart Bullding, 9 A. M. to 4 P. M.; Saturdays, 12 M.
THOMAS L. FEITNER, President of the Board;
EDWARD C. SHEENY, ARTHUR C. SALMON, THOMAS J.
PATTERSON and WILLIAM GRELL, Commissioners.

BOARD OF ASSESSORS.

Office, No. 320 Broadway, 9 A. M. to 4 P M.
EDWARD CAHILL, THOMAS A. WILSON, JOHN DELMAR,
EDWARD MCCUE and PATRICK M. HAVERTY, Board of
Assessors.

MUNICIPAL CIVIL SERVICE COMMISSION, Criminal Court Building, Centre street, between Franklin and White streets, q A. M. to 4 P. M. CHARLES H. KNOX, President, ROBERT E. DEVO and WILLIAM N. DYKMAN, Commissioners. LEE PHILLIPS, Secretary.

BUREAU OF MUNICIPAL STATISTICS.
FREDERICK A. GRUBE, RICHARD T. WILSON, Jr.,
HARRY PAYNE WHITNEY, THORNTON M. MOTLEY,
JULES G. KUGELMAN, Commissioners of Statistics.
JOHN T. NAGLE, Chief of Bureau.

BOARD OF ESTIMATE AND APPORTIONMENT.
The Mayor, Chairman; Thomas L. Feitner (President, Department of Taxes and Assessments), Scoretary; the Compredicter, President of The Council, and the Corporation Counsel, Members; Charles V. Ader, Clerk.
Office of Clerk, Department of Taxes and Assessments, Stewart Building.

SHERIFF'S OFFICE.
Stewart Building, 9 A.M. to 4 P.M.
THOMAS J. DUNN, Sheriff; H. P. MULVANEY,
Under Sheriff.

REGISTER'S OFFICE.

East side City Hall Park, 9 A.M. to 4 P.M.

ISAAC FROMME, Register; JOHN VON GLAHN,
Deputy Register.

COMMISSIONER OF JURORS.

Room 127, Stewart Building, Chambers street and Broadway, 9 A. M. to 4 P. M.

JOHN FURCELL, Commissioner.

SPECIAL COMMISSIONER OF JURORS.
No. 111 Fifth avenue.
H. W. Gray, Commissioner.

N. Y. COUNTY JAIL. No. 70 Ludlow street, 9 A. M. to 4 P. M. PATRICK H. PICKETT, Warden.

COUNTY CLERK'S OFFICE.
Nos. 7 and 8 New County Court-house, 9 A. M. to 4 P. M.
WILLIAM SOHMER, County Clerk.
GEORGE H. FAHRBACH, Deputy.

DISTRICT ATTORNEY.
New Criminal Court Building, Centre Street, 9 A. M. to 4 P. M.
Asa Bird Gardiner, District Attorney; William J.
McKenna, Chief Clerk.

THE CITY RECORD OFFICE. And Bureau of Printing, Stationery and Blank Books
No. 2 City Hall, 9 A. M. to 5 P. M., except Saturdays
on which days 9 A. M. to 12 M.
WILLIAM A. BUTLER, Supervisor; HENRY McMILLEN, Deputy Supervisor and Expert; Thomas C.
Cowell, Deputy Supervisor and Accountant.

CHANGE OF GRADE DAMAGE COMMISSION, TWENTY-THIRD AND TWENTY-FOURTH WARDS. No. 96 Broadway (Room 58), New York City.
DANIEL LORD, Chairman; JAMES M. VARNUM,
WILLIAM E. STILLINGS, Commissioners.
LAMONT McLoughlin, Clerk.

EXAMINING BOARD OF PLUMBERS. No. 32 Chambers street.

Meets every Thursday, at 2 P. M. Office, No. 220
Fourth avenue, sixth floor.

CORONERS.

Borough of Manhattan.

Edward T. Fitzpatrick, Jacob E. Bausch, Edward W. Hart, Antonio Zucca.

Borough of the Bronx.

Anthony McOwen, Thomas M. Lynch,
Borough of Brooklyn.

Anthony J. Burger, George W, Delap.

Borough of Queens.

Philip T. Cronin, Dr. Samuel S. Guy, Jr., Leonard Rouff, Jr.

Borough of Richmond.

Borough of Richmond. JOHN SEAVER, GEORGE C. TRANTER.

SURROGATES' COURT.
New County Court-house, Court opens at 10.30 A. M.;
adjourns 4 P. M.
Frank T. Firzgerald and John H. V. Arnold, Surrogates; William V. Leary, Chief Clerk.

APPELLATE DIVISION, SUPREME COURT.
Court-house, No. 111 Fifth avenue, corner Eighteenth
street. Court opens at 1 P.M.
CHARLES H. VAN BRUNT, Presiding Justice; GEORGE
C. BARRETT, CHESTER B. MCLAUGHLIN, EDWARD PATTERSON, MORGAN J. O'BRIEN, GEORGE L. INGRAHAM
WILLIAM RUMSEY, Justices. ALFRED WAGSTAFF, Clerk
WM. LAMB, JT., Deputy Clerk.

SUPREME COURT.

COUNTY COURT-house, 10.30 A, M. to 4 P, M.
Special Term, Part I., Room No. 12.
Special Term, Part III., Room No. 15.
Special Term, Part III., Room No. 15.
Special Term, Part III., Room No. 15.
Special Term, Part III., Room No. 17.
Special Term, Part VI, Room No. 21.
Special Term, Part VII., Room No. 25.
Special Term, Part VIII., Room No. 25.
Special Term, Part VIII., Room No. 34.
Trial Term, Part III., Room No. 16.
Trial Term, Part III., Room No. 17.
Trial Term, Part IV., Room No. 18.
Trial Term, Part VI, Room No. 32.
Trial Term, Part VII, Room No. 32.
Trial Term, Part VIII., Room No. 23.
Trial Term, Part VIII., Room No. 23.
Trial Term, Part XII., Room No. 23.
Trial Term, Part IX., Room No. 26.

Justices—Abraham R. Lawrence, Charles H.
Truax, Charles F. MacLean, Frederick Smyth,
Joseph F. Daly, Miles Beach, Roger Pryor, Leonard A. Geigerich, Herry W. Bookstaver, Henry
Bischoff, Jr., John J. Friedman, John Sedewick,
P. Henry Dugro, David McAdam, Henry R. BeekMan, Henry A. Gildersleeye, Francis M. Scott;
William Sohmer, Clerk.

COURT OF GENERAL SESSIONS.

New Criminal Court Building, Centre street. Court opens at 12 o'clock A. M.; adjourns 4 p. M.

John W. Goff, Recorder; James Fitzgerald, Rufus B. Cowing, Joseph E. Newburger and Martin T. McMahon, Judges.

John F. Carroll, Clerk's Office, 10 A. M. to 4 p. M.

CRIMINAL DIVISION, SUPREME COURT.
New Criminal Court Building, Centre street. Court
opens at 10½ o'clock A. M.
JOHN F. CARROLL, Clerk; 10 A. M. to 4 P. M.

CITY COURT.

Brown-stone Building, City Hall Park.

Trial Term, Part I.
Part III.
Part III.

Special Term Chambers will be held to A. M. to 4 Clerk's Office, brown-stone building, No. 32 Chambers

GIER'S OMCC, DIOWNSHIP COMPANY STREET, JOHN H.
JAMES M. FITZSIMONS, Chief Justice; JOHN H.
MCCARTHY, LEWIS J. CONLAN, EDWARD F. O'DWYER,
JOHN P. SCHUCHMAN and W. M. K. OLCOTT, Justices;
JOHN B. McGOLDRICK, Clerk.

COURT OF SPECIAL SESSIONS.

New Criminal Court Building, Centre street, between Franklin and White streets, daily, from 9 a.m. to 4 p.m.; Saturday, 9 a.m. to 12 m.

""">Justices, First Division — Elizur B. Hinsdale, William Travers Jerome, Ephraim A. Jacob, John Haves, William C, Holbrook.

"Justices, Second Division—Thomas W. Fitzgerald, Howard J. Forker, John L. Devenney, John Courtney and John Fleming.

MUNICIPAL COURTS.
Borough of Manhattan.
First District—Third, Fifth and Eighth Wards, and all that part of the First Ward lying west of Broadway and Whitehall street. Court-room, corner Prince and Wooster streets.

all that part of the First Ward lying west of Broadway and Whitehall street. Court-room, corner Prince and Wooster streets.

Wauhope Lynn, Justice. Michael C. Murphy, Clerk. Clerk's Office open from 9 a.m. to 4 p.m. Second District—Second, Fourth, Sixth and Fourteenth Wards, and all that portion of the First Ward lying south and east of Broadway and Whitehall street. Court-room, corner of Grand and Centre streets. Hermann Bolte, Justice. Francis Mangin, Clerk. Clerk's Office open from 9 a.m. to 4 p.m.

Third District—Ninth and Fifteenth Wards. Court-room, southwest corner Sixth avenue and West Tenth street. Court open daily (Sundays and legal holidays excepted) from 9 a.m. to 4 p.m.

WM. F. MOORE, Justice. Daniel Williams, Clerk. Wm. F. Moore, Justice. Daniel Williams, Clerk. Court-room, No. 30 First street, corner Second avenue, Court opens 9 a.m. daily, and remains open to close of business

George F. Roesch, Justice. John E. Lynch, Clerk.

business
George F. Roesch, Justice. John E. Lynch, Clerk.
Fifth District—Seventh, Eleventh and Thirteenth
Wards. Court-room, No. 154 Clinton street.
HENRY M. GOLDFOGLE, Justice. JERRMIAH HAYES,

HENRY M. GOLDFOGLE, Justice. JEREMIAH HAYES, Clerk.

Sixth District—Eighteenth and Twenty-first Wards Court-room, northwest corner Twenty-third street and Second avenue. Court opens 9 a. M. daily, and continues open to close of business.

Daniel F. Martin, Justice. Abram Bernard, Clerk, Seventh District—Nineteenth Ward. Court-room, No. 151 East Fifty-seventh street. Court opens every morning at 9 o'clock (except Sundays and legal holidays), and continues open to close of business.

JOHN B. McKean, Justice. Patrick McDavitt, Clerk.

Eighth District—Sixteenth and Twentieth Wards,

Clerk.
Eighth District—Sixteenth and Twentieth Wards,
Court-room, northwest corner of Twenty-third street
and Eighth avenue. Court opens at 9 A.M. and continues open to close of business.
Clerk's office open from 9 A.M. to 4 P.M. each Court

day.
Trial days, Wednesdays, Fridays and Saturdays.
Return days, Tuesdays, Thursdays and Saturdays.
JOSEPH H. STINER, JUSTICE. THOMAS COSTIGAN,
Clerk.
Night District. Truffth Ward except all that portion

JOSEPH H. STINER, Justice. THOMAS COSTIGAN, Clerk.

Ninth District—Twelfth Ward, except all that portion of the said ward which is bounded on the north by, the centre line of One Hundred and Tenth street, on the south by the centre line of Eighty-sixth street, on the east by the Centre line of Sixth avenue, and on the west by the North river. Court-room, No. 270 East One Hundred and Twenty-first street, southeast corner of Sylvan place. Court opens every morning at 9 o'clock (except Sundays and legal holidays), and continues open to close of business.

JOSEPH P. FALLON, Justice. WILLIAM J. KENNEDY, Clerk.

Clerk's office open daily from 9 A. M. to 4 P. M.

Tenth District—Twenty-second Ward, and all that portion of the Twelfth Ward which is bounded on the north by the centre line of One Hundred and Tenth street, on the east by the centre line of Eighty-sixth street, on the east by the North river. Court-room, No. 378 West Fifty-fourth street. Court opens daily (Sundays and legal holidays excepted) from 9 A. M. to 4 P. M.

JAMES A. O'GORMAN, Justice. JAMES J. GALLIGAN, Clerk

Eleventh District—Northern part of Twelfth Ward. Court-room, corner of One Hundred and Twenty-sixth

Clerk
Eleventh District—Northern part of Twelfth Ward.
Court-room, corner of One Hundred and Twenty-sixth
street and Columbus avenue. Court opens daily (Sundays and legal holidays excepted), from 10.4. M. to 4 p. M.
Francis J. Worcester, Justice. Adolph N. DumaHAUT, Clerk.

Borough of the Bronx.

Borough of the Bronx.

First District—All that part of the Twenty-fourth Ward which was lately annexed to the City and County of New York by chapter 934 of the Laws of 1895, comprising all of the late Town of Westchester and part of the Towns of Eastchester and Pelham, including the Villages of Wakefield and Williamsbridge. Court-room, Town Hall, Main street, Westchester Village. Court opens daily (Sundays and legal holidays excepted), from a.M. to 4 F. M.

9 A. M. to 4 P. M.
WILLIAM W. PENFIELD, Justice. JOHN N. STEWART,

Clerk,
Second District—Twenty-third and Twenty-fourth
Wards. Court-room corner of Third avenue and One
Hundred and Fitty-eighth street. Office hours from 9
A.M. to 4 P.M. Court opens at 9 A.M.
JOHN M. TIERNEY, Justice.

John M. Tierney, Justice.

Borough of Brooklyn.

First District—Jacob Neu.
Second District—Gerard B. Von Wart.
Third District—William Schnitzspahn.
Fourth District—Twenty ninth, Thirtieth, Thirty-first and Thirty-second Wards. Court-room on West Eighth street, near Surf avenue, Coney Island (located temporarily).

Connelius Furgueson, Justice, Jeremiah O'Leary, Clerk.

Clerk's office open from 9 a. m. to 4 p.m.

Borough of Queens.

Borough of Queens. First District-THOMAS C. KADIEN. Third District—WILLIAM T. MONTEVE Third District—James F. McLoughlin.

Borough of Richmond. First District—JOHN J. KENNY. Second District—ALBERT REYNAUD.

CITY MAGISTRATES' COURTS. CITY MAGISTRATES COURTS.

City Magistrates—Henry A. Brann, Robert C.
Cornell, Leroy B. Crane, Joseph M. Deuel, Charles
A. Flammer, Herman C. Kudlich, Clafence W.
Meade, John O. Mott, Joseph Pool, Charles E.
Simms, Jr., Thomas F. Wentworth, W. H. Olmstead.
Eben Demarest. Secretary.
First District—Criminal Court Building.
Second District—Jefferson Market.
Third District—Jefferson Market.
Third District—Fitty-seventh street, near Lexington avenue.

southeastern corner of Sylvan place.
Sixth District—One Hundred and Fifty-eighth street and Third avenue.
Seventh District—Fifty-fourth street, west of Eighth avenue.

Borough of Brooklyn.

SECOND DIVISION.

JACOB BRENNER, City Hall District, No. 318 Adams HENRY BRISTOW, First District, Court and Butler LEWIS WORTH, Second District, Gates and Reid ave-

WILLIAM KRAMER, Third District, Nes. 6 and 8 Lee

CHARLES E. TEALE, Fifth District, Myrtle and Vanderbilt avenues.

ALFRED E. STERRS, Grant street, No. 31 Grant street, Flatbush.

ANDREW LEMON, Fourth District, Powers and Ewen

J. LOTT NOSTRAND, Seventh District, Concy Island.

Borough of Richmond.

NATHANIEL MARSH. JOHN CROAK,

Borough of Queens.

MATTHEW J. SMITH. LUKE J. CONNORTON, EDMUND J. HEALY.

OFFICIAL PAPERS.

MORNING-"MORNING JOURNAL,""TELE-YI graph."
Evening—"Daily News," "Evening Sun."
Weekly—"Weekly Union," "Irish American."
German—"Morgen Journal."

WILLIAM A. BUTLER, Supervisor, City Record.

JANUARY 19, 1898.

BOROUGH OF QUEENS.

Office of the President of the Borough of Queens,
Long Island City,
February 7, 1898.

Pebruary 7, 1898. J

PETITION HAVING BEEN RECEIVED BY THE undersigned from the owners of real estate fronting on North Washington place, between Hallett street and Willow street, First Ward, this borough, for the construction of a sewer therein from and to the points aforesaid, do hereby, in conformity with section 400, chapter 378 of the Laws of 1897, appoint Friday, February 18, 1898, at 3 P. M., at this office, for a meeting of the Local Board at which said petition will be submitted for its action.

Public notice of aforesaid petition having been presented to me, that the same is on file in this office for inspection, and of the time and place when same will be submitted is hereby given and those interested invited

FREDERICK BOWLEY,
President.

DEPARTMENT OF STREET CLEANING.

DEPARTMENT OF STREET CLEANING, New York Life Building, No. 346 Broadway, Borough of Manhattan.)

PUBLIC NOTICE.

CONTRACT FOR SUPPLYING SPRUCE LUMBER FOR THE USE OF THE DEPARTMENT OF STREET CLEANING.

OF STREET CLEANING.

BIDS OR ESTIMATES FOR THE ABOVE contract, inclosed in sealed envelopes and indorsed with the name and address of the person or persons making the same, and the date of presentation, will be received at the office of the Department of Street Cleaning. New York Life Building, No. 346 Broadway, Borough of Manhattan, in The City of New York, until 20 clock M., of Friday, the 18th day of February, 1898, at which time and place the said bids or estimates will be publicly opened and read.

The person or persons to whom the said contract may be awarded will be required to execute such contract within five (5) days from the receipt of a notice to that effect, and in case of failure or neglect so to do, he or they will be considered as having abandoned such contract, and as in default to the Corporation, whereupon the Commissioner of Street Cleaning may readvertise and relet the work, and so on until the contract be accepted and executed.

Bid ters are required to state under onth, in their bids or

be considered as having abandoned such contract, and as in default to the Corporation, whereupon the Commissioner of Street Cleaning may readvertise and relet the work, and so on until the contract be accepted and executed.

Bidders are required to state, under oath, in their bids or estimates, their names and places of residence, the names of all persons interested with them therein, and if no other person be so interested they shall distinctly state that fact; also that the bid is made without any connection with any other person making any bid or estimate for the above work; that it is in all respects fair and without collusion or fraud; and also, that no member of the Municipal Assembly, head of a department, chief of a bureau, deputy thereof or clerk therein, or other officer of the Corporation is directly or indirectly interested therein, or in the work to which it relates, or in any portion of the profits thereot. When more than one person is interested it is required that the verification be made and subscribed by all the parties interested. Each bid or estimate shall also be accompanied by the consent, in writing, of two householders or free-holders in The City of New York, with their respective places of business or residence, or of a guaranty or surety company duly authorized by law to act as surety, as shall be satisfactory to the Comptroller of the City of New York, to the effect that if the contract be awarded to the person or persons making the bid or estimate, they will, on its being so awarded, become bound as his or their sureties for its faithful performance in the amount of Two Thousand Dollars (8,2,000); and that if he or they shall omit or refuse to execute the same, they will pay to The City of New York any difference between the sum to which he or they be entitled on its completion and the contract may be subsequently awarded; the amount of the security required for the compaction of the contract of any company so consenting. The adequacy and sufficiency of the sureties offered shall be

PERSONS HAVING BULKHEADS TO FILL, IN the vicinity of New York Bay, can procure material for that purpose—ashes, street sweepings, etc., such as is collected by the Department of Street Cleaning—free of charge, by applying to the Commissioner of Street Cleaning, 346 Broadway, Borough of Manhattan.

JAMES McCARTNEY, Commissioner of Street Clean

BOARD OF EDUCATION.

SEALED PROPOSALS FOR CONVEYING pupils from P.lham Bridge to Public School 99 and return, in one stage, on every school-day, from and inclu ling February 15, 1898, to and including July 1, 1898, will be received by the Committee on Supplies of the Board of Education, at the Hall of the Board of Education, No. 146 Grand street, until Monday, February 14, 1898, at 4 o'clock P.M.

The stage must start each school day at 8.15 A. M. and run to the school via Eastern Bou evard, Pelham road, Middletown road and Country Club avenue, returning to Pelham bridge by the reverse route every afternoon after the closing of the school.

The Committee reserves the right to reject any or all

proposals.
For terms of contract and for information as to further requirements, inquire at the Hall of the Board of Education, No. 146 Grand street.
Dated New York, January 31, 1898.
HUGH KELLY,
Chairman, Committee on Supplies.

PUBLIC NOTICE IS HEREBY GIVEN TO THE owner or owners of all houses and lots, improved or unimproved lands affected thereby, that the following proposed assessments have been completed and are lodged in the office of the Board of Assessors for examination by all persons interested, viz.:

CORPORATION NOTICE.

BOROUGH OF MANHATTAN.

Borough of Manhattan.

List 5445, No. 1. Building, alteration and improve ment to sewer in Iwenty-second street between Second and Third avenues.

List 5464, No. 2. Sewer in Boulevard Lafayette, between One Hundred and Fifty eighth street and summit north.

List 5497, No. 3. Fencing the vacant lots in front of Nos. 7, 9 and 11 East One Hundred and Niath street.

List 5498, No. 4. Curbing and recurbing and flagging in front of No. 567 Eleventh avenue.

List 5499, No. 5. Curbing and flagging north side of Sixty-second street, commencing about 100 feet east of Eleventh avenue, and extending east about 125 feet.

List 5524, No. 6. Fencing the vacant lots on the

List 5524. No. 6. Fencing the vacant lots on the orth side of One Hundred and Sixteenth street, between

north side of One Hundred and Sixteendristics, Section Street, Strik and Lenox avenue's.

List 5525, No. 7. Fencing the vacant lot No. 174
Wooster street.

List 5526, No. 8. Fencing the vacant lots on the southwest corner of Central Park, West, and Sixty-ninth

west corner of Central Fair, 1100, 1100 street.

List 527, No. 9. Fencing the vacant lots on the south side of Eightieth street, commencing about 50 feet east of the Boulevard and extending easterly about 105 feet. List 523%, No. 10. Fencing the vacant lots on the north side of One Hundred and Twentieth street at the intersection of Moraingside avenue, and extending about 100 feet east.

List 5530, No. 11. Flagging and reflagging, curbing and recurbing north si le of E ghtv-eighth street, commen ing about 45 feet east of Madison avenue and extending east about 125 leet.

List 5431. No. 12. Flagging and reflagging, curbing and recurbing in front of Nos. 523 and 531 West Fiftieth street.

street.
List 5:32, No. 13. Flagging and reflagging east side of
Fifth avenue, from Ninetieth to Ninety seventh stre-t.
List 5:33, No. 14. Flagging and reflagging west side
of the Boulevard, from Ninety first to Ninety-second

street.
List 5541, No. 15. Storm overflow from bosin on north-west corner of South street and Catherine Slip.
List 5545. No. 16. Receiving-basin on the southeast corner of Ninety-first street and Riverside avenue.

List 5550, No. 17. Sewer in One Hundred and Fifty-fourth street, between Fighth and Bradhurst avenues. List 5559, No. 18. Flagging and reflagging, curbing and recurbing south side of One Hundred and Twelfth street, commencing at Eighth avenue and running west

street, commencing at Eighth avenue and running west about 200 feet.

List 5560, No. 10. Curbing and flagging in front of No.
437 West Thirty-first street.

List 5561, No. 20. Curbing and flagging in front of Nos.
312, 314 and 316 West Forty-eigh b street.

List 5567, No. 21. Flagging and reflagging, curbing and recurbing in front of Nos. 26 and 28 Bridge street.

The limits within which it is proposed to lay the said assessments include all the several houses and lots of ground, vacant lots, pieces and parcels of land situated

on—
No. 1. Both sides of Twenty-second street, from Scond avenue to Broadway; both sides of Twentieth street from Fourth avenue to Broadway; both sides of Twentieth street from Fourth avenue to Broadway; both sides of Twenty first street, from Fourth to Fith avenue; north avenue; both sides of Twenty-third street, from Lexington to Fith avenue; both sides of Twenty-third street, from Third to Lexington avenue; both sides of Third and Lexington avenue; both sides of Third and Lexington avenue; from Twenty-third street; both sides of Fourth avenue, from Twenty-first street to about 120 feet north of Twenty-third street; west side of Fourth avenue, from Nineteenth to Twenty first to feet north of Twenty-third street; east side of Broadway, from Nineteenth to Twenty-third street.

No. 2. Both sides of Boulevard Lafayette, extending

Twentieth to Twenty-third street.

No. 2. Both sides of Boulevard Lafayette, extending about 1,325 feet north of the north side of One Hundred and Fifty-eighth street.

No. 3, North side of One Hundred and Ninth street, commencing 100 feet east of Fifth avenue and extending easterly about 195 feet.

No. 4. West side of Eleventh avenue, on Block 1000, Lot No. 35.

No. 5. North side of Sixty-second street, commencing about 100 feet east of West End avenue and extending easterly about 125 feet.

No. 6. North side of One Hundred and Sixteenth street, between Fifth and Lenox avenues, on Block 1600, Lots Nos. 11 to 14. inclusive, and Nos. 19 to 27, mc usive.

No. 7. East side of Wooster street, commencing 100 feet north of Houston street, and extending north 23 feet.

Feet.
No. 8. South side of Sixty-ninth street, extending about 150 feet westerly from Central Park, West.
No. 9. South side of Eightieth street, east of the Boulevard, on Block 1227, Lot Nos. 43 to 47, inclusive.

No. 10. Northeast corner of Mornings'de avenue and One Hundred and Twentieth street, on Block 1947, Lot Nos. 1 and 2.

No. 11. North side of Eighty-eighth street, east of Madison avenue, on Block 1500, Lot Nos. 22 to 23, inclusive.

ive.
o. 12. North side of Fiftieth street, between Tenth
Eleventh avenues, on Block 1079, Lot Nos. 16

No. 13. East side of Fifth avenue, from Ninety first to Ninety-second street; east side of Fitth avenue, between Ninety-furth and Ninety-fifth streets, on Block 1506, Lot Nos. 2, 3, 4, 71 and 72; east side of Fifth avenue, from Ninety-fifth to N nety-sixth street, and east side of Fifth avenue, between Ninety-sixth and Ninety-seventh streets, on Block 1602, Lots Nos. 2, 3 and 4.

14. West side of the Boulevard, from Ninety-first inety-second street,

No. 15. West side of South street, from Oliver street to Catherine street; south side of Catherine street, from Water to South street, and eat side of Water street, extending about 91 feet south of Catherine street.

No. 16. South side of Ninety-first street, from West End avenue to Riverside Drive.
No. 17. Both sides One Hundred and Fifty-fourth street, from Eighth avenue to Bradhurst avenue.
No. 18. South side of One Hundred and Twelfth street, commencing at Eighth avenue and extending west about 200 feet.

No. 19. North side of Thirty-first street, between Ninth and Tenth avenues, on Block 729, Lot No. 15. No. 20. South side of Forty-eighth s reet, commencing 150 feet west of Eighth avenue and extending westerly about 50 feet.

No. 21. Nos. 26 and 28 Bridge street, Block to, Lots Nos. 6 and 7.

Nos. 6 and 7.

All persons whose interests are affected by the above-named proposed assessments, and who are opposed to the same, or either of them, are requested to present their objections, in writing, to the Secretary of the Board of Assessors, No. 320 Broadway, New York, on or before March 8, 1898, at 10, 30 A. M., at which time and place the said of jections will be heard and testimony received in reference thereto.

EDWARD McCUE,
EDWARD CAHILL,
THOS, A, WILSON,
JOHN DELMAR,
PATRICK M. HAVERTY,
Board of Assessors.

WILLIAM H. JASPER,
Secretary,
No. 320 Broadway.
CITY OF NEW YORK, BOROUGH OF MANHATTAN,
February 5, 1898.

DEPARTMENT OF TAXES AND ASSESSMENTS.

THE CITY OF NEW YORK,
DEPARTMENT OF TAXES AND ASSESSMENTS,
MAIN OFFICE, BORGUGH OF MANHATTAN,
No. 280 BROADWAY, STEWART BUILDING,
January 6, 1898.

January 5, 1898. | *
NOTICE IS HEREBY GIVEN, AS REQUIRED
by section 892 of chapter 378 of the Laws of 1897,
that the books called "The Annual Record of the Assessed Valuation of Real and Personal Estate of the
Boroughs of Manhattan and the Bronx." will be open for
examination and correction on the second Monday of
January, and will remain open until the first day of
May, 18,8.

May, 18,8.

During the time that the books are open to public inspection application may be made by any person or corporation claiming to be aggrieved by the assessed va uation of real or personal estate, to have the same corrected; in the Borough of Manhattan at the main office of the Department of Taxes and Assessments, and in the Borough of the Bronx, at the Muni- ipal Building, One Hundred and Seventy-seventh street and Third avenue.

Applications in relation to the assessed valuation of personal estate must be made by the person assessed between the hours of 10 A. M. and 2 P. M., except on Saturdays, when all applications must be made between 10 A. M. and 12 noon.

THOMAS I. FEITNED

THOMAS L, FEITNER,
EIIWARD C. SHEEHY,
THOMAS J. PAITERSON,
WILLIAM F. GRELL,
ARTHUR C. SALMON,
Commissioners of Taxes and Assessm

DAMAGE COMM.-23-24 WARDS

PURSUANT TO THE PROVISIONS OF CHAP PURSUANT TO THE PROVISIONS OF CHAPter 537 of the Laws of 1803, entitled "An act
"providing for ascertaining and paying the amount of
"damages to lands and buildings suffered by reason of
"changes of grade of streets or avenues, made pursuant
"to chapter 721 of the Laws of 1887, providing for the
"depression of railroad tracks in the Twenty-third and
"Twenty-fourth Wards, in the City of New York, or
"otherwise," and the acts amendatory thereof and
supplemental thereto, notice is hereby given that
public meetings of the Commissioners appointed pursuant to said acts, will be held at Room 58, Schermerhorn Building, No. 96 Broadway, in the City of New
York, on Monday, Wednesday and Friday of each
week, at 3 o'clock P. M., until further notice
Dated New York. October 30, 1807.

Dated New York, October 30, 1897.

DANIEL LORD, JAMES M. VARNUM, WILLIAM STILLINGS, Commissioners, LAMONT McLoughlin, Clerk.

POLICE DEPARTMENT.

Police Department of The City of New York,
No. 300 Mulberry Street,
New York, February 2, 1898.

DUBLIC NOTICE IS HEREBY GIVEN THAT
the 30th auction sale of Police and Unclaimed
Property will be sold at Public Auction, Wednesday,
February 23, 1898, at Police Headquarters, at 11 A. M.,
of the following property, viz.: Revolvers. Pistols,
Cannon, Knives, Razors, Scissors, Opera Glasses,
Watches, Chains, Lockets, Miscellaneous Jewelry,
Toilet Articles, Sundries, Wagon, Chairs, Sofes, Furniture, Iron Bedsteads and various other property.
For particulars see catalogue on day of sale.
JOHN F. HARRIOT,
Property Clerk

Police Department—City of New York, 1848

WNERS WANTED BY THE PROPERTY
Clerk of the Police Department of the City of
New York, No. 300 Mulberry street, Room No. 9, for the
tollowing property, now in his custody, without claimants: Boats, rope, iron, lead, male and female clothing
boots, shoes, wine, blankets, diamonds, canned goods
l quors, etc.; also small amount money taken from
prisoners and found by Patrolmen of this Department.

10HN F. HARRIOT. Property Clerk. IOHN F. HARRIOT, Property Clerk.

FIRE DEPARTMENT.

NEW YORK, February 3, 1808.

SEALED PROPOSALS FOR FURNISHING this Department with the articles below specified will be received by the Fire Commissioner, at the office of the Fire Department, Nos. 157 and 159 East Sixty-seventh street, in the Borough of Manhattan, City of New York, until 10.30 o'clock A. M., Wednesday, February 16, 1898, at which time and place they will be publicly opened by the head of said Department and read.

500,000 pounds No. 1 Hay.

100,000 pounds No. 1 Rye Straw.

400,000 pounds, net weight, No. 2 white clipped Oats, to weigh not less than 34 pounds to the measured bushel.

60,000 pounds, net weight, fresh, clean, sweet Bran.

To be delivered at all of the various houses of the Bronx, at such times and in such quantilies as may be required. The articles to be inspected and weighed at the several places of delivery by the officer or other employee in charge in the presence of an Inspector. The weighing to be upon beam scales furnished by the Department and transported by the contractor.

All of the hay, straw and oats shall be subject to

nished by the Department and transported by the contractor.

All of the hay, straw and oats shall be subject to inspection by a Produce Exchange Inspector at any time required by the Department (not exceeding three times during the deliveries under this contract), the expense of which inspections shall be borne by the contractors.

No estimate will be received or considered after the

No estimate will be received or considered after the hour named
The form of the agreement, with specifications, showing the manner of payment for the articles, and list showing locations and places of delivery, may be seen and forms of proposals may be obtained at the office of the Department.

Proposals must include all the items, specifying the price per cwt. for Hay, Straw, Oats and Bran.

Bridders must write out the amount of their estimate in addition to inserting the same in figures.

The award of the contracts will be made as soon as practicable after the opening of the bids.

Any person making an estimate for the work shall present the same in a sealed envelope to said Board, at said office, on or before the day and hour above named, which envelope shall be indorsed with the name or names of the person or persons presenting the same, the date of its presentation, and a statement of the work to which it relates.

The Fire Department reserves the right to decline any and all bids or estimates, as may be deemed to be for the public interest.

No bid or estimate will be accepted from, or contract awarded to, any person who is in arrears to the Corporation, upon debt or contract, or who is a defaulter as surety or otherwise, upon any obligation to the Corporation.

Each bid or estimate shall contain and state the name

surety or otherwise, upon any obligation to the Corporation.

Each bid or estimate shall contain and state the name and place of residence of each of the persons making the same, the names of all persons interested with him or them therein, and if no other person be so interested it shall distinctly state that fact; that it is made with out any connection with any other person making an estimate for the same purpose, and is in all respects fair and without collusion or fraud, and that no member of the Municipal Assembly, head of a department, chief of a bureau, deputy thereof or clerk therein, or other officer of the Corporation, is directly or indirectly interested therein, or in the supplies or work to which it relates, or in any portion of the profits thereof. The bid or estimate must be verified by the oath, in writing, of the party or parties making the estimate, that the several matters stated therein are in all respects true. Where more than one person is interested it is requisite that the verification be made and subscribed by all the parties interested.

Where more than one person is interested it is requisite that the verification be made and subscribed by all the barries interested.

Each bid or estimate shall be accompanied by the consent, in writing, of two householders or freeholders of the City of New York, with their respective places of business or residence, to the effect that if the contract be awarded to the person making the estimate, they will, on its being so awarded, become bound as sureties for its faithful performance in the sum of Five Thousand (5,000) Dollars; and that if he shall omit or refuse to execute the same, they will pay to the Corporation any difference between the sum to which he would be entitled on its completion and that which the Corporation may be obliged to pay to the person or persons to whom the contract may be awarded at any subsequent letting, the amount in each case to be calculated upon the estimated amount of the work by which the bids are tested. The consent above mentioned shall be accompanied by the oath or affirmation, in writing, of each of the persons signing the same that he is a householder of freeholder in the City of New York, and is worth the amount of the security required for the completion of this contract, over and above his liabilities as bail, surety or otherwise, and that he has offered himself as a surety in good faith and with the intention to execute the bond required by law. The adequacy and sufficiency of the security offered is to be approved by the Comptroller of the City of New York before the award is made and prior to the signing of the contract.

No estimate will be considered unless accompanied by the work the person of the security offered is to be contract.

approved by the Compitoner of the Chy of New 1 rise before the award is made and prior to the signing of the contract.

No estimate will be considered unless accompanied by either a certified check upon one of the banks of The City of New York, drawn to the order of the Comptroller or money to the amount of Two Hundred and fifty [250] Dollars. Such check or money must not be inclosed in the sealed envelope containing the estimate, but must be handed to the officer or clerk of the Department who has charge of the estimate-box, and no estimate can be deposited in said box until such check or money has been examined by said officer or clerk and found to be correct. All such deposites, excepthat of the successful bidder, will be returned to the persons making the same within three days after the contract is awarded. If the successful bidder shall refuse or neglect, within five days after notice that the contract has been awarded to him, to execute the same, the amount of the deposit made by him shall be torleited to and retained by The City of New York as liquidated damages for such neglect or refusal; but it he shall execute the contract within the time aforesaid the amount of his deposit will be returned to him.

Should the person or persons to whom the contract may be awarded neglect or refuse to accept the contract within five days after written notice that the same has been awarded to his or their hid or proposal, or it he or they accept but do not execute the contract and give the proper security, he or they shall be considered as having abandoned it and as in default to the Corporation, and the contract will be readvertised and relet as provided by law.

JOHN J. SCANNELL Commissioner.

JOHN J. SCANNELL Commissioner.

DEPARTMENT OF PUBLIC CHARITIES.

DEPARTMENT OF PUBLIC CHARITIES,
BOROUGHS OF MANHATTAN AND THE BRONX,
NO. 66 THIRD AVENUE.

NEW YORK, February 2, 1898.

PROPOSALS FOR LUMBER. SEALED BIDS or estimates for furnishing Lumber during the year 1898, in conformity with specifications, will be received at the office of the 1-epartment of Public Charies, No. 66 Third avenue, in the City of New York, until 22 o'clock M., Monday, February 14, 1898.

All goods to be delivered in instalments as may be required during the year 1898.

Lumber to be delivered at Blackwell's Island.

All quantities to be more or less.

Lumber to be del vered at Blackwell's Island.

All quantities to be more or less.

LUMBER.

278. 1,000 leet, B. M., ½ inch first quality extra clear White Pine, 12 to 16 inches wide, 12 to 16 feet long, dressed two sides ¾ inch, per 1,000 feet, B. M., ¾-inch first quality extra clear White Pine, 12 to 16 inches wide, 12 to 16 feet long, dressed two sides ½-inch, per 1,000 feet, B. M.

280. 5,000 feet, B. M., ¾-inch first quality extra clear White Pine, 12 to 16 inches wide, 12 to 16 feet long, dressed two sides ½-inch, per 1,000 feet, B. M., 1 inch first quality extra clear White Pine, 12 to 16 inches wide, 12 to 16 feet long, dressed two sides ½-inch, per 1,000 feet, B. M., 1 inch first quality extra clear White Pine, 12 to 16 inches wide, 12 to 16 feet long, dressed two sides ½-inch, per 1,000 feet, B. M., 1½-inch first quality clear White Pine, 12 inches to 16 inches wide, 12 feet to 16 feet long, dressed two sides 1½-inches, per 1,000 feet, B. M.

283. 16,000 feet, B. M., 1½-inch first quality extra clear White Pine, 12 inches to 16 inches wide, 12 feet to 16 feet long, dressed two sides 1½-inches, per 1,000 feet, B. M.

284. 4,000 feet, B. M., 21-inch quality extra clear White Pine, 12 to 16 inches wide, 12 to 16 feet long, dressed two sides ½-inch, per 1,000 feet, B. M.

285. 17,000 feet 1-inch White Pine Shelving, select grade, 12 to 16 inches wide, 12 to 16 feet long, dressed two sides ½-inch, per 1,000 feet, B. M.

286. 50 pieces clear White Pine Ceiling, dressed two sides ½-inch, per 1,000 feet, B. M.

287. 100 pieces first quality White Pine, dressed two sides first quality White Pine, dressed two sides, 10 gued and grooved to finish ½-by 5½ inches by 12 feet to 16 feet, per piece,

pieces White Pine Roofing Boards, dressed one side, tongued and grooved to finish 1/4 by 91/2 inches by 12 feet to 13 feet per piece.

piece.

eces 4 by 4 inches by 15 feet, first quality
clear White Pine for table legs, per piece,
eces 3 by 3 inches by 16 feet, first quality
clear White Pine for table legs, per 289

piece.

et 1-inch first quality clear White Pine,
dressed one side to finish 1/6 by 3/6
inches, 12 feet and over long, tongued
and grooved for flooring, per 1,000 leet
B. M.

B. M.
et sound red-knotted White Pine Fence
Boards, to finish 1/4 by 91/2 inches
by 13 feet, 1 side tongued and grooved
12 feet and over long, per piece.

12 feet and over long, per piece.

293. 16,500 feet first quality extra clear White Pne Ceiling to finish 7% by 3½ inches, 12 feet and over long, tongued grooved and be ad d, per 1,000 feet, B. M.

294. 12,000 running feet first quality extra clear White Pine or White Wood Picture Mouldings, 1½ by 7%, 12 feet and over long, per 1,000 feet, B. M.

295. 80,000 feet, B. M., first quality Coffin Box Boards, 1-inch, 12 to 15 inches wide, 12 feet to 16 feet long, dressed two sides 7%-inch, free from lo se black knots or shakes, per 1,000 feet, B. M.

295. 50,000 feet B. M., first quality Coffin Box Boards, 12 to 15 inches wide, 12 to 16 feet long, dressed two sides 5% inch, free from loose black knots or shakes, per 1,000 feet, B. M.

dressed two sides 3% inch, free from loose black knots or shakes, per 1,000 feet, B. M., first quality White Pine Box Boards, 1½ inches thick, 12 to 16 feet wide, 12 to 16 feet long, dressed two sides, 1½ inch per 1,000 feet, B. M.

298. 2,000 feet, B. M., first quality White Pine Box Lumber, 1½ inches, 12 to 16 inches wide, 12 to 6 feet long, dressed two sides 1½ inch, per 1, 00 eet, B. M.

299. 2,000 feet, B. M., first-quality White Pine Box Lumber, 2-in.h. 12 to 16 inches wide, 12 to 16 feet long, dressed two sides 1½-inch, per 1, 00 eet, B. M.

300. 200 pieces first quality Rough Spruce, 2 by 3 inches by 13 feet, per piece.

301. 800 pieces first quality Rough Spruce, 3 by 4 inches by 13 feet, per piece, 20 pieces first quality Rough Spruce, 2 by 4 inches by 13 feet, per piece, 300. 200 pieces first quality Rough Spruce, 2 by 4 inches by 13 feet, per piece, 301. 302. 303. 304. 305 pieces first quality Rough Spruce, 2 by 3 inches by 13 feet, per piece, 304. 306 pieces first quality Rough Spruce, 2 by 3 inches by 13 feet, per piece, 305. 306 pieces first quality Spruce, dressed one side, tongued and grooved to finish ½ by 8½ inch by 13 feet, per piece.

306. 250 pieces first quality Spruce, dressed one side, tongued and grooved to finish ½ 6 by 8½ inche y 13 feet, per piece.

by 8½ inch by 13 feet, per piece.

306. 250 pieces first quality Spruce, dressed two sides, tongued and grooved to finish 1½ inch by 8½ inch by 13 fee, per piece.

307. 5,000 feet Yellow Pine Cei ing, dressed two sides, tongued and grooved and bearled to fivish ½ by 2½ inches 12 feet and over long, free from sap, knots or gum, per 1,000 feet, B. M.

308. 12,000 feet, B M. Vellow Pine Flooring, dressed one side, tongued and grooved to finish 1½ by 2½ inches 5, 12 feet and over long, free fr m sap, knots or gum, per 1,000 feet, B. M.

309. 8.500 feet, B. M. Vellow Pine Flooring, dressed one side, tongued and grooved to finish 15% by 2½ men 5, 12 feet and over long, free fr m sap, knots or gum, per 1,000 feet, B. M.

130. 20,000 feet, B. M., Yellow Pine Flooring, dressed one side, tongued and grooved to finish 1/8 by 3 inches, 12 feet and over long, free from sap, k ots or jum, per 1,000 feet, B. M.

310. 20,000 feet, B. M., Yellow Pine Flooring, dressed one side, tongued and grooved to finish 1/4 by 4/2 inches, 12 feet and over long, free from sap, knots or gum, per 1,000 feet, B. M.

311. 1,000 feet, B. M., Yellow Pine Step Flank, dressed two sides 1/2 by 12 inches, 12 feet and over long, free from sap, knots or gum, per 1,000 feet, B. M., Yellow Pine Plank, dressed one side to finish 1/8 by 12 inches, 12 feet and over long, free from sap, knots or gum, per 1,000 feet, B. M.

312. 7,500 feet, B. M., Yellow Pine Flooring, dressed one side to finish 1/8 by 12 inches, 12 feet and over long, free from sap, knots or gum, per 1,000 feet, B. M.

side to finish 1% by 12 inches, 12 feet and over long, free from sap, knots or gum, per 1,000 feet, B. M.

313. 25,000 feet, B. M. Yellow Pine Flooring, dressed one side, tongued and grooved to finish 1½ by 3 inches, 12 feet and over long, free from sap, knots or gum, per 1,000 feet, B. M.

314. 28,000 feet, B. M., Yellow Pine Flooring, dressed one side, tongued and grooved to finish 1½ by 4 inches, 12 feet and over long, free from sap, knots or gum, per 1,000 feet, B. M.

315. 200 feet, B. M., 1-inch clear first quality Walnut, dressed two sides ½-inch, 8 inches and over wide, 12 feet and over long, per 1,000 feet, B. M., 1-inch clear first quality W. hite Oak, dressed two sides, tongued and grooved to finish ½ by 2 inches, 10 feet and over long, per 1,000 feet, B. M., 1-inch clear first quality W. hite Oak, dressed two sides, tongued and grooved to finish ½ by 2 inches, 10 feet and over long, per 1,000 feet, B. M., 1-inch clear first quality White Oak, dressed two sides ½-inch, 8 inches and over wide, 12 feet and over long, per 1,000 feet, B. M., 1-inch clear first quality White Oak, dressed two sides ½-inch, 8 inches an over wide, 12 feet and over long, per 1,000 feet, B. M., 2-inch clear first quality White Oak, dressed two sides 1½-inch, 8 inches and over wide, 12 feet and over long, per 1,000 feet, B. M., 1½-inch clear first quality White Oak, dressed two sides 1½-inch, 8 inches and over wide, 12 feet and over long, per 1,000 feet, B. M., 1½-inch clear first quality White Oak, dressed two sides ½-inch, 8 inches and over wide, 12 feet and over long, per 1,000 feet, B. M., 1½-inch clear first quality White Oak, dressed two sides ½-inch, 8 inches and over wide, 12 feet and over long, per 1,000 feet, B. M., 3 inch clear first quality White Oak, dressed two sides ½-inch, 8 inches and over wide, 12 feet and over long, per 1,000 feet, B. M., 3 inch clear first quality Ash, dressed two sides ½-inch, 8 inches and over wide, 12 feet and over long, per 1,000 feet, B. M., 3 inch clear first quality Ash, dressed two s

The person or persons making any bid or estimate shall furnish the same in a seated envelope indorsed "Bid or Estimate for Lumber," with his or their name or names, and the date of presentation, to the head of said D partment, at the said office, on or before the day and hour above named, at which time and place the bids or estimates received will be publicly opened by the President of said Department, or his duly authorized agent, and read.

agent, and read.

The Board of Public Charities reserves the Right to reject all bids or estimates if deemed to be for the public interest. As provided in Section 64, Charter 410, Laws of 1852.

No bid or estimate will be accepted from or contract awarded to any person who is in arrears to the Corporation upon debt or contract, or who is a defaulter, as

176. 177.

187.

207.

surety or otherwise, upon any obligation to the Cor-

MONDAY, FEBRUARY 7, 1898.

Surety or otherwise, upon any obligation to the Corporation.

The award of the contract will be made as soon as practicable after the opening of the bids.

Delivery will be required to be made from time to time, and in such quantities as may be directed by the said Commissioners.

Any bidder for this contract must be known to be engaged in and well prepared for the business, and must have satisfactory testimonials to that effect, and the person or persons to whom the contract may be awarded will be required to give security for the performance of the contract by his or their bond, with two sufficient sureties, each in the penal amount of fifty (50) per cent. of the bid for each article.

Each bid or estimate shall contain and state the name and place of residence of each of the persons making the same, the names of all persons interested with him or them therein, and if no other person be so interested, it shall distinctly state that fact; also that it is made without any connection with any other person making an estimate for the same purpose, and is in all respects fair and without collusion or fraud, and that no member of the Common Council, head of a department, chief of a bureau, deputy thereof or clerk therein, or other officer of the Corporation, is directly or indirectly interested therein, or in the supplies or work to which it relates, or in any portion of the profits thereof. The bid or estimate must be verified by the oath, in writing, of the party or parties making the estimate, that the several matters stated therein are in all respects irue. Where more than one person is interested it is requisite the Verrication be made and subscribed by all the parties interested.

Each bid or estimate shall be accompanied by the coath, in writing, of two householders or freeholders in the City of New York, with their respective places of business or residence, to the effect that if the contract well and the person of persons to whom the contract may be awarded to which he would be en

amount of his deposit will be returned to him.

Should the person or persons to whom the contract may be awarded neglect or refuse to accept the contract within ive days after written notice that the same has been awarded to his or their bid or proposal, or if he or they accept but do not execute the contract and give the proper security, he or they shall be considered as having abandoned it and as in default to the Corporation, and the contract will be readvertised and relet, as provided by law.

abandoned it and as in default to the Corporation, and the contract will be readvertised and relet, as provided by law.

The quility of the articles, supplies, goods, wares and merchandise must conform in every respect to the samples of the same on exhibition at the office of the same Department, or, in the abs nce of samples, to the printed specifications. Bidders are cautioned to examine the specifications for particulars of the articles required before making their est mates.

Bidders will state the price for each article, by which the bids will be tested.

Bidders will write out the amount of their estimate in addution to inserting the same in figures.

Payment will be made by a requisition on the Comptroller, in accordance with the terms of the contract, or from time to time, as the Commissioners may determine.

The form of the contract, including specifications, and showing the manner of payment, c. n be obtained at the office of the Department, and bidders are caut oned to examine each and all of its povisions carefully, as the Board of Public Charities will insist upon its absolute enforcement in every particular.

Dated New York, February 2, 1898.

JOHN W. KELLER, President.

ADOLPH SIMIS, R... Commissioner.

JAMES FEENY, Commissioner.

Department of Public Charities.

DEPARTMENT OF PUBLIC CHARITIES, BOROUGHS OF MANHAITAN AND THE BRONK, NO. 66 THIRD AVERUE, NEW YORK, February 2, 1898. New York, February 2, 1898. J

ROPOSALS FOR ENGINEERS' SUPPLIES.
Sealed bids or estimates for lurnishing Engineers'
Supplies during the year 1898, in conformity with samples
and specifications, will be received at the office of the
Department of Pub'ic Charities, No. 66 Third avenue,
the City of New York, until 12 o'clock M., Monday,
February 14, 1898.
All goods to be delivered in installments as may be
required during the year 1898.
All quantities to be more or less.

	THE PROPERTY OF THE PROPERTY O	1000000
9	STEAM PIPE.	1
I.	600 feet 1-inch Pipe, equal to Byers.	154.
2.	500 feet 11/4-inch Pipe, equal to Byers.	155.
3.	500 feet 21/2-inch Pipe, equal to Byers.	156.
4.	500 feet 2-inch Pipe, equal to Byers.	
	20 lengths 3%-inch Pipe, equal to Byers.	157.
5.	20 lengths 1/2-inch Pipe, equal to Byers.	1
7.	20 lengths 34-inch Pipe, equal to Byers.	158.
-	PLUMBING MATERIAL.	
8.	2 lengths Soil Pipe, extra heavy, 3-inch.	159.
9.	1 length Soil Pipe, extra heavy, 4-inch.	160.
10.	50 feet Soil Pipe, extra heavy, 2-inch.	16I.
II.	r 31/8-inch Bend.	162.
12.	1 31/4-inch Bend.	163.
12.	10 21/2-inch Bend.	164.
14.	2 3-inch Y Branches.	165.
15.	1 3-inch 45 degree Branches.	165.
16.	z coil 3/ Lead Pipe "A."	167.
17.	r coil 5/8-mch Lead Pipe "A."	1
18.	12 feet 2-inch Lead Waste.	168.
19.	3 feet 3-inch Lead Waste.	169.
20.	15 feet %-inch Lead Pipe "A."	
21.	6 feet 1/2 inch Lead Pipe "A."	170.
22.	3 Full S Lead Traps, 2-inch.	171.
23.	3 Fuli S Lead Traps, 3/4-inch.	15.50
24.	3 1/2 S Lead Traps, 2-inch.	172.
25.	2 dozen Pl. Wash Tray Bibbs, 3/4-inch, I. P.	1000

dozen Pl. Wash Tray Bibbs, ¾-incdozen Comp. Bibbs, ¾-inch. dozen Faucets, Lever, ¾-inch. dozen Bath Tub Stoppers (sample).

8 dozen Bath Tub Plugs (Mott's Pattern).

1 dozen Basin Cocks, comp. plated, No. 2.
6 %-inch Rough Stopper Lever Handle, I. P.
8 Stop Cocks, r-inch T handle.
5 dozen Fibre Washers, %-inch.
5 dozen Tap Fibre Washers, %-inch.
200 Fibre Washers, comp. cock, %-inch.
201 Fibre Washers, comp. cock, %-inch.
201 Fibre Washers, comp. cock, %-inch.
202 Fibre Washers, comp. cock, %-inch.
203 Fibre Washers, comp. cock, %-inch.
204 Fibre Washers, comp. cock, %-inch.
205 Fibre Washers, comp. cock, %-inch.
206 Fibre Washers, comp. cock, %-inch.
207 Fibre Washers, comp. cock, %-inch.
208 Fibre Washers, comp. cock, %-inch.
208 Fibre Washers, comp. cock, %-inch.
209 Fibre Washers, comp. cock, %-inch.
200 Fibre Washers, comp. cock, %-inch.
2 178. 179. 180. 181. 182. 183. 184. 185. 186. 2 2-inch Anti-Siphon Air Vents (McClellan patent).
1 Plain Iron Sink, 3 feet long, 20 inches wide, 12 inches diameter.
2 Earthen Wash Basins, 14 inches by 14 inches diameter, no overflow.
1 Imperial Porcelain Pantry Sink, 24 inches by 17 inches by 6 inches, bowl plate, 838 Mott's "A."
1 Slop Sink, complete, plate, 805 Mott's "B." EABLE AND CAST IRON FITTINGS (SCREWED) 2 3-inch Ells.
2 3-inch Y's.
1 3-inch Solder Nipple.
6 dozen Elbows, 1-inch.
4 dozen Elbows, 1/inch.
4 dozen Elbows, 1/i-inch.
4 dozen Elbows, 1/i-inch.
4 dozen Elbows, 1/i-inch.
4 dozen Elbows, 1/i-inch. 4 dozen Elbows, 1/2-inch.
3 dozen Elbows, 2-i ch.
3 dozen R. and L. Elbows, 3-inch.
2 dozen R. & L. Elbows, 3-inch.
2 dozen Tees, 4-inch.
2 dozen Tees, 4-inch.
2 dozen Tees, 1-inch.

2 dozen Tees, %-inch.
2 dozen Tees, 1/4-inch.
2 dozen Bushings, 1/4 by 1/4 inch.
5 dozen Bushings, 1/4 by 1/4 inch.
8 dozen Bushings, 1/4 by 1/4 inch.
2 dozen Bushings, 1/4 by 1/4 inch.
2 dozen Bushings, 1/4 by 1/4 inch.
2 dozen Bushings, 1/4 by 1/4 inches.
2 dozen Bushings, 2 by 1/4 inches.
2 dozen Bushings, 3 by 2 inches.
1 dozen Bushings, 3 by 2 inches.
1 dozen Bushings, 3 by 2 inches.
1 dozen Bushings, 1 by 1/4 inch.
1 dozen Locknuts, 1/4-inch.
1 dozen Red Couplings, 3 inch to 2/4 inch.
1 dozen Plain Coups, 1/4-inch.
1 dozen Npples, 3 inches long, 1/4-inch.
1 dozen Nipples, 3 inches long, 1/4-inch.
1 dozen Nipples, 3 inches long, 1/4-inch.
1 dozen Nipples, 3 inches long, 1/4-inch.
1 dozen Clo. Nipples, 3 inches long, 1/4-inch.
1 dozen Clo. Nipples, 3/4-inch.
2 dozen Clo. Nipples, 1/4-inch.
2 dozen Plugs, 1/4-inch.
2 dozen Closples, 1/4-inch.
2 dozen Closples, 1/4-inch.
2 dozen Plugs, 1/4-inch.
2 dozen Closples, 1/4-inch.
3 dozen Mall. Iron Unions, 1/4-inch.
4 dozen Mall. Iron Union

2 dozen Caps, ½-iach.

MAL_EABLE IRON UNIONS.
2 dozen Mall, Iron Unions, ¾-inch.
2 dozen Mall, Iron Unions, ¾-inch.
2 dozen Mall, Iron Unions, ¾-inch.
1 dozen Mall, Iron Unions, 1¼-inch.
1 dozen Mall, Iron Unions, 1¼-inch.
1 dozen Flange Unions, 1¼-inch.
2 dozen Flange Unions, 1½-inch.
3 dozen Flange Unions, 2½-inch.
4 dozen Flange Unions, 2½-inch.

I dozen Flange Unions, 2/2-inch.

MALLEABLE IRON FITTINGS FOR GAS.
2 dozen Couplings, ¼-inch.
2 dozen Plugs, 1¼-inch.
1 dozen Plugs, 1,-inch.
1 dozen Plugs, ¼-inch.
1 dozen Drop Tees.
1 dozen Drop Elbows.
300 feet ¾-inch Gas-pipe.

GAS FIXTURES.

130. 131. 132. 133. 134. 135. 136.

300 feet ¾-inch Gas-pipe.

GAS FIXTURES.

25 feet Rubber l'ubing.

2 Single Swing Brackets, ¾-inch, 6 inches long.

2 dozen Stiff orackets, ¾-inch, 6 inches long.

2 dozen Long Ells.

2 dozen Plain Ells.

2 dozen Plain Ells.

3 dozen 3 inch Ell Burner Cocks.

48 2-light Pendant Cocks, ¾ inch by ¼ inch.

48 Elbow Burner Cocks, ¼ inch by ¼ inch.

48 Elbow Burner Cocks, ¼ inch.

1 gross Pillars.

42 Elbow Burner Cocks, ¾ inch by ¼ inch.
48 Side Nozzles, ¼-inch.
1 gross Pillars.
1 gross Pillars.
2 gross Lava Tips.
½ dozen 4-light Gas Fixture Pendant, with globes, 11-foot ceiling.
1 Cistern Pump, 1¼-inch connections.

PACKNGS.
2 yards Square ½ Sheet Rubber Packing.
1 yard Square ½ Sheet Rubber Packing.
1 vard Square ½ Sheet Rubber Packing.
1 bis. ¾-inch Eclipse Rainbow Gasket Material, with Ferrules.
10 lbs. ½-inch Eclipse Rainbow Gasket Material, with Ferrules.
10 lbs. ½-inch Eclipse Rainbow Gasket Material, with Ferrules.
10 lbs. ½-inch Eclipse Rainbow Packing. ¼-inch.
1 vard Square Rainbow Packing.
2 ioox ¼-inch Square Hemp Packing.
1 feet ¼-inch Peerless Packing.
2 feet ¼-inch Peerless Packing.
2 footy ¼-inch Square Hemp Packing.
1 footy ¼-inch Square Hemp Packing.
2 pounds Square Tuck's Packing.
2 pounds Square Tuck's Packing.
2 ioox-pound Bales Waste (sample).
2 pounds Square Tuck's Packing.
2 ioox-pound Bales Waste (sample).
2 boen Mall, Iron Squirt Cans, ½ pint (short stem).
2 bale Hoop Iron (sample).
3 hole Hoop Iron (sample).
4 Hoop Iron (sample).
5 Iooxen Scotch Gauge Glasses, ¼ inch by 15 inches.
5 Iooxen Scotch Gauge Glasses, ¼ inch by 18 inches.

21 dozen Scotch Gauge Glasses, 1/2 inches.
1 dozen Scotch Gauge Glasses, 1/2 inch by 18 inches.
1 dozen Scotch Gauge Glasses, 1/2 inch by 14 inches.
2 Boiler Gauge Glasses, 1/2 inch by 14 inches.
3 Boiler Gauge Cocks, 1/2 inches diameter.
12 Pieces Boiler Plates, 1/2 inches diameter.
12 Pieces Boiler Plates, 1/2 by 6 by 8.
1 Bearing Bar, 5 feet 8 inches long, 3 inches wide, 7 inches deep in centre.
14 Tupper Grate Bars, 3 feet long.
12 Tupper Grate Bars, 4 feet 7 inches long.
1 Arch Plate, 5-foot boiler.
1 No. 1/4 Scorcher Grate.
2 Sheet Brass S. G., No. 22, 24 inches by 24 inches.

5 barrels Fire Clay.

1 Sheet Brass S. G., No. 22, 24 inches by 24 inches.

1 Lunkenheimer Oil Cup, No. 2 Royal.

10 pounds Ball Lamp Wick.

10 pounds Asbestos Lamp Wick.

10 pounds Asbestos Lamp Wick.

10 dozen Lamp Wicks (large) (sample).

10 dozen Lamp Wicks (small) (sample).

11 dozen Deitz Lanterns.

12 dozen Deitz Globes.

12 dozen Lamp Burners (sample).

13 dozen Lamp Chimneys (sample).

14 dozen ½-inch Belt Lacings.

15 pound 1½-inch Brass Round Head Screws

16 dozen ½-inch Botts, 2½ inches long.

17 dozen ½-inch Botts, 2½ inches long.

18 dozen ½-inch Botts, 2½ inches long.

19 Lath Ha chets.

19 Follower and Set Screw for McMann & Taylor, stock No. 2.

10 Inches Labratian Compound (equal to Roberts).

10 Jenkins Bros.' Valves.

15 Globes ½-inch.

15 Globes ½-inch.

JENKINS B'OS. VALVES.
12 Globes, ¼-inch.
26 Globes, ¼-inch.
6 Globes, ¼-inch.
6 Globes, 1-inch.
7 Globes, 1-inch. 26 Globes, 2-inch.
3 Globes, 2-inch.
3 Globes, 2-inch.
12 Angle, ½ in h
12 Angle, ½ in h
12 Angle, z-inch.
4 Angle, z-inch.
7 Angle, z-inch.
5 Check, 1½-inch.
12 Radiator Angle, ¾-inch.
13 Radiator Angle, ¾-inch.
14 Sinch R. T. File.
15 12-inch R. T. File.
15 14-inch Flat Bast. Cut Files.
16 14-inch Flat Bast. Cut Files.
17 12-inch Screw Wrench.
17 12-inch Screw Wrench.
18 12-inch Screw Wrench.
19 12-inch Screw Wrench.
19 15-inch Screw Wrench.
20 15-inch.

215. 216. 217. 218. 229. 221. 222. 223. 224. 225. 227. 228. 230. 231. 232. 233. 234. 235. 236. 237. 238. 237. 238. 237. 238. 237. 238. 237. 238. 237. 238. 239.

231. 1 Sullson, 12-inch.
232. 3 Stillsons, 15-inch.
233. 3 Stillsons, 18 inch.
234. 1 1-pound R. Pein Hammer,
235. 1 2-pound R. Pein Hammer,
236. 1 1-pound Cross Pein Hammer,
237. 1 8-pound Button Set Hammer,
238. 1 Saunders' Pipe Cutter, No. 1.
239. 2 Heavy S. Wrenches, 1½ inch opening one end, 1½ the other.
240. 1 Heavy S. Wrench, 1½ inch opening one end, 1½ the other.
No empty packages are to be returned to bidders or contractors except such as are designated in the specifications.
The person or persons making any bid-mate shall furnish at

cations.

The person or persons making any bid or estimate shall furnish the same in a scaled envelope indorsed "Bid or Estimate for Engineers' Sypplies," with his or their name or names, and the date of presentation, to the head of said Department, at the said office, on or before the day and hour above named, at which time and place the bids or estimates received will be publicly opened by the President of said Department, or his duly authorized agent, and read.

said Department, or his duly authorized agent, and read.

The Board of Public Charities reserves the right to reject all bids or estimates if deemed to be for the public interest, as provided in section 64, chapter 410, Laws of 1882.

No bid or estimate will be accepted from, or contract awarded to, any person who is in arrears to the Corporation upon debt or contract, or who is a defaulter, assurety or otherwise, upon any obligation to the Corporation.

ration upon debt or contract, or who is a defaulter, as surety or otherwise, upon any obligation to the Corporation.

The award of the contract will be made as soon as practicable after the opening of the bids.

Delivery will be required to be made from time to time and in such quantities as may be directed by the said Commissioners.

Any bidder for this contract must be known to be engaged in and well prepared for the busin'ss, and must have satisfactory testimonials to that effect, and the person or persons to whom the contract may be awarded will be required to give security for the per formance of the contract, by his or their bond, with two sufficient sureties, each in the penal amount of fifty (50) per cent. of the bid for each article.

Each bid or estimate shall contain and state the name and place of residence of each of the persons making the same, the names of all persons interested with him or them therein, and if no other person be so interested it shall distinctly state that fact; also that it is made without any connection with any other person making an estimate for the same purpose, and is in all respects fair and without collusion or fraud, and that no member of the Common Council, head of a department, chief of a bureau, deputy thereof or clerk therein, or other officer of the Corporation, is directly or indirectly it terested therein, or in the supplies or work to which it relates, or in any portion of the profits thereof. The bid or estimate must be verified by the oath, in writing, of the parties making the estimate, that the several matters stated therein are in all respects true. Where more than one person is interested, it is requisite the verification of the profits thereof. The bid or estimate must be weithed and subscribed by all the parties interested.

Each bid or estimate shall be accompanied by the consent, in writing, of two householders or free-holders in the City of New York, with their re-

the Verification be made and subscribed by all the parties interested.

Each bid or estimate shall be accompanied by the consent, in writing, of two householders or free-holders in the City of New York, with their respective places of business or residence, to the effect that if the contract be awarded to the person making the estimate, they will, on its being so awarded, become bound as his sureties for its faithful performance, and that if he shall omit or refuse to execute the same they will pay to the Corporation any difference between the sum to which he would be entitled on its completion and that which the Corporation may be obliged to pay to the person or persons to whom the contract may be awarded at any subsequent letting; the amount in each case to be calculated upon the estimated amount of the work by which the bids are tested. The consent above mentioned shall be accompanied by the oath or affirmation, in writing, of each of the persons signing the same that he is a householder or freeholder in the City of New York, and is worth the amount of the security required for the completion of this contract over and above all his debts of every nature, and over and above his liabilities as ball, surely or otherwise, and that he has offered himself as surety in good faith and with the intention to execute the bond required by section 12 of chapter 7 of the Revised Ordinances of the City of New York, if the contract shall be awarded to the person or persons for whom he consens to become surety. The adequacy and sufficiency of the security offered to be approved by the Comptroller of the City of New York, if the contract shall be amount of five per centum of the amount of the security required for the faithful performance of the security required for the faithful performance of the contract Such check or money must not be inclosed in the

sealed envelope containing the estimate, but must be handed to the officer or clerk of the Department who has charge of the estimate-box, and no estimate can be deposited in said box until such check or money has been examined by said officer or clerk and found to be correct. All such deposits, except that of the successful bidder, will be returned to the persons making the same within three days after the contract is awarded. It the successful bidder shall refuse or neglect, within five days after notice that the contract has been awarded to him, to execute the same, the amount of the deposit made by him shall be forfeited to and retained by the City of New York as liquidated damages for such neglect or refusal, but if he shall execute the contract within the time aforessaid the amount of his deposit will be returned to him.

Should the person or persons to whom the contract may be awarded neglect or refuse to accept the contract within five days after written notice that the same has been awarded to his or their bid or proposal, or if he or they accept but do not execute the contract and give the proper security, he or they shall be considered as having abendoned it and as in default to the Corporation, and the contract will be readvertised and relet as provided by law.

The quality of the articles, supplies, goods, wares and merchandise must conform in every respect to the samples of the same on exhibition at the ophec of the sambles of the same on exhibition at the ophec of the sambles of the same on exhibition at the ophec of the sambles of the same on exhibition at the ophec of the sambles of the section on the compartment, or, in the absence of samples, to the printed specifications. Bidders are cautioned to examine the specifications for particulars of the articles, etc., required before making their estimates.

Bidders will state the price for each article, by which the bids will be tested.

Bidders will state the price for each article, by which the bids will be tested.

Bidders will state the price f

DEPARTMENT OF FINANCE.

NOTICE OF ASSESSMENTS FOR OPEN-ING STREETS AND AVENUES.

IN PURSUANCE OF SECTION 1018 OF THE
"Greater New York Charter," the Comptroller of
the City of New York hereby gives public notice of
the confirmation by the Supreme Court, and the entering
in the Eureau for the Collection of As essments and
Arrears, of the assessments for OPENING AND
ACQUIRING TITLE to the following-named streets
in the BOROUGH OF THE BRONX:

TWENTY-THIRD WARD.

in the Bureau for the Collection of As essments and Arrears, of the assessments for OPENING AND ACQUIRING TITLE to the following-named streets in the BOROUGH OF THE BRONX:

TWENTY-THIRD WARD.

TUDOR PLACE, from Walton avenue to the Concourse; confirmed December 13, 1897; entered January 20, 1898. Area of assessment includes all those lots, pieces or parcels of land, situated lying and being in the City of New York, which aken together are bounded and described as follows, viz.; On the north by the southerly side of East One Hundred and Sixty-seventh street, on the south by the northerly side of McClellan street, on the east by a line drawn parallel to the easterly side of the Grand Boulevard and Concourse and distant too feet easterly therefrom, on the west by a line drawn parallel to the westerly there rom, as said streets are shown upon the Final Maps of the Twenty-third and Twenty-fourth Wards of the City and County of New York.

TWENTY-FOURTH WARD.

EMMERICH PLACE, from Heath avenue to Kingsbridge road; confirmed December 13, 1897; entered January 20, 1898. Area of assessment includes all those lots, pieces or parcels of land stuate, lying and being in the City of New York, which taken to gether are bounded and described as follows, viz. Begin and avenue and do do the norther the content of the conten

lated from the date of such entry to the date of payment."

The above assessments are payable to the Collector of Assessments and Arrears, at the "Bureau tor the Collection of Assessments and Arrears," Room 3x, Stewart Building, between the hours of 9 A. M. and 2 F. M., and all payments made thereon on or before March 2x, 1898, will be exempt from interest, as above provided, and after that date will be charged interest at the rate of seven per cent, per annum from the above respective dates of entry of the assessments in the Record of Titles of Assessments in said Eureau to the date of payment.

BIRD S. COLER,

COMPTROLLER'S OFFICE, January 22, 1898.

SUPREME COURT.

In the matter of the application of The Mayor, Aldermen and Commonalty of The City of New York, relative to acquiring title, wherever the same has not been heretofore acquired, to the lands, tenements and hereditaments required for the purpose of opening LORING PLACE (although not yet named by proper authority), from Hampden street to Fordham road, as the same has been heretofore laid out and designated as a first-class street or road, in the Twenty-fourth Ward of The City of New York.

WE, THE UNDERSIGNED COMMISSIONERS of Estimate and Assessment in the above-entitled matter, hereby give notice to all persons interested in this proceeding, and to the owner or owners, occupant or occupants, of all houses and lots and improved and unimproved lands affected thereby, and to all others whom it may concern to wit.

entitled matter, hereby give notice to all persons interested in this proceeding, and to the owner or owners, occupant or occupants, of all houses and lots and improved and unimproved lands affected thereby, and to all others whom it may concern, to wit:

First—That we have completed our estimate and assessment, and that all persons interested in this proceeding, or in any of the lands affected thereby, and having objections thereto, do present their said objections, in writing, to us, at our office, Nos. go and 92 West Broadway, mint floor, in the Borough of Manhattan, in The City of New York, on or before the 8th day of March, 1808, and that we, the said Commissioners, will hear parties so objecting within the ten week days next after the said 8th day of March, 1808, and for that purpose will be in attendance at our said office on each of said ten days at 4 o'clock P. M.

Second—That the abstract of our said estimate and assessment, together with our damage and benefit maps, and also all the afficavits, estimates and other documents used by us in making our report, have been deposited in the Bureau of Street Openings in the Law Department of The City of New York, Nos. 90 and 92 West Broadway, in the Borough of Manhattan, in said city, there to remain until the 9th day of March, 1898,

Third—That the limits of our assessment for benefit include all those lots, pieces or parcels of land situate, lying and being in the Borough of The Bronx in the City of New York, which, taken together are bounded and described as follows, viz.: Beginning at a point, said point being the intersection of a line drawn parallel to Andrews avenue and said line produced to a line drawn parallel to Andrews avenue and said line produced and line drawn parallel to Andrews avenue and said line produced to a line drawn parallel to East One Hundred and Eighty-third (or Hampden) street and distant 100 feet casterly along said line to the middle line of the block between Loring place and Sedgwick avenue; thence southerly along said line to t

aforesaid.

Fourth—That our report herein will be presented to a Special Term of the Supreme Court, Part III., of the State of New York, to be held in and for the County of New York, at the New York County Court-house, in The City of New York, on the 22d day of April, 1898, at the opening of the Court on that day, and that then and there, or as soon thereafter as counsel can be heard thereon, a motion will be made that the said report be confirmed.

Dated Borough of Manhattan January 25, 1898.

ABRAHAM KLING, Chairman,
WM. S. KEILEY,
JNO. P. KELLY,
Commissioners.

JOHN P. DUNN, Clerk.

In the matter of the application of The Mayor, Aldermen and Commonalty of The City of New York, relative to acquiring title, wherever the same has not been heretofore acquired, to the lands, tenements and hereditaments required for the purpose of opening EAST ONE HUNDRED AND SIXIY-EIGHTH STREET (although not yet named by proper authority), from Marcher avenue to Boscobel avenue, as the same has been heretofore laid out and designated as a first-class street or road, in the Twenty-third Ward of The City of New York.

WE, THE UNDERSIGNED COMMISSIONERS

of The City of New York.

WE, THE UNDERSIGNED COMMISSIONERS of Estimate and Assessment in the above-entitled matter, hereby give notice to all persons interested in this proceeding, and to the owner or owners, occupant or occupants, of all houses and lots and improved and unimproved lands affected thereby, and to all others whom it may concern, to wit:

First—That we have completed our estimate and assessment, and that all persons interested in this proceeding, or in any of the lands affected thereby, and having objections thereto, do present their said objections in writing to us at our office, Nos. 90 and 92 West Broadway, mint floor, in the Borough of Manhattan, in The City of New York, on or before the 8th day of March, 1898, and that we, the said Commissioners, will hear parties so objecting within the ten week days next after the said 8th day of March, 1898, and for that purpose will be in attendance at our said office on each of said ten days at 11 o'clock A. M.

Second—That the abstract of our said estimate and assessment, together with our damage and benefit maps, and also all the affidavits, estimates and other documents used by us in making our report, have been deposited in the Bureau of Street Openings in the Law Department of The City of New York, Nos. 90 and 92 West Broadway, in the Borough of Manhattan, in said city, there to remain until the 9th day of March, 1898.

Third—That the limits of our assessment for benefit include all those lots, pieces or parcels of land situate, lying and being in the Borough of Manhattan, in said city, there to remain until the 9th day of March, 1898.

Third—That the limits of our assessment for benefit include all those lots, pieces or parcels of land situate, lying and being in the Borough of the Bronx, in The City of New York, which, taken together, are bounded and described as tollows, viz.: On the north by the middle line of the blocks between East One Hundred and Sixty-sinth street from a line drawn parallel to East One Hundred and Sixty-eighth street and Ea

Dated Borough of Manhattan, February 3, 1858.
FRANCIS D. HOYT,
WILLIAM T. GLOVER,

JOHN P. DUNN, Clerk.

In the matter of the application of The Mayor, Aldermen and Commonalty of The City of New York, relative to acquiring title, wherever the same has not been heretolore acquired, to the lands, tonements and hereditaments required for the purpose of opening LAFONTAINE AVENUE (although not yet named by proper authority), from Tremont avenue to Quarry road, as the same has been heretofore laid out and designated as a first-class street or road, in the Twenty-fourth Ward of The City of New York.

WE, THE UNDERSIGNED COMMISSIONERS

W E, THE UNDERSIGNED COMMISSIONERS of Estimate and Assessment in the above-entitled matter, hereby give notice to all persons interested in this proceeding, and to the owner or owners, occupant or occupants, of all houses and lots and improved and unimproved lands affected thereby, and to all others whom it may concern, to wit:

First—That we have completed our estimate and assessment, and that all persons interested in this proceeding, or in any of the lands affected thereby, and having objections thereto, do present their said objections, in writing, to us at our office, Nos. 90 and 92 West Broadway, mnth floor, in the Borough of Manhattan, in The City of New York, on or before the 8th day of March, 1898, and that we, the said Commissioners, will hear parties so objecting within the ten week days next after the said 8th day of March, 1898, and for that purpose will be in attendance at our said office on each of said ten days at 3 o'clock P. M.

Second—That the abstract of our said estimate and

our said office on each of said ten days at 3 o'clock r. M. Second—That the abstract of our said estimate and assessment, together with our damage and benefit maps, and also all the affidavits, estimates and other documents used by us in making our report, have been deposited in the Bureau of Street Openings in the Law Department of The City of New York, Nos. 90 and 92 West Broadway, in the Borough of Manbattan, in said city, there to remain until the 9th day of March, 1808.

Third—That the limits of our assessment for benefit include all those lots, pieces or parcels of land, situate, lying and being in the Borough of the Bronx in The City of New York, which taken together are bounded and described as follows, viz.: On the north by a line drawn parallel to Quarry road and distant roo feet northerly from the northerly side thereof from a line drawn parallel to Lafontaine avenue and said line produced distant roo feet easterly from the westerly side thereof to a line drawn parallel to Lafontaine avenue and said line produced distant roo feet easterly from the easterly side thereof; on the south by a line drawn parallel to Tremont avenue or East One Hundred and Seventy-seventh street distant roo feet southerly from the southerly side thereof from a line drawn parallel to Lafontaine avenue and said line produced distant roo feet westerly from the westerly side thereof to a line drawn parallel to Lafontaine avenue and said line produced distant roo feet easterly from the easterly from the easterly side thereof; on the east by a line drawn parallel to Lafontaine avenue and said line produced distant roo feet easterly from the easterly side thereof, and on the west by a line drawn parallel to Lafontaine avenue and said line produced distant roo feet easterly from the easterly side thereof, and on the west by a line drawn parallel to Lafontaine avenue and said line produced distant roo feet easterly from the westerly side thereof, and on the west by a line drawn parallel to Lafontaine avenue and said line produced distant roo feet easterly from the westerly side thereof, and on the westerly side thereof; excepting from said area all streets, avenues and roads or portions thereof heretotore legally opened, as such area is shown upon our benefit maps, deposited as aioresaid.

Fourth—That our report herein will be presented to a Special Term of the Supreme Court Part III. of the Third-That the limits of our assessment for benefit

deposited as aforesaid.

Fourth—That our report herein will be presented to a Special Term of the Supreme Court, Part III., of the State of New York, to be held in and for the County of New York, at the New York County Court-house, in The City of New York, on the 22d day of April, 1898, at the opening of the Court on that day, and that then and there, or as soon thereafter as counsel can be heard thereon, a motion will be made that the said report be confirmed.

Dated Borough of Manhattan, January 21, 1898. ARTHUR BERRY, Chairman, JULIAN B. SHOPE, CHAS. H. CRONIN,

JOHN P. DUNN, Clerk.

In the matter of the application of The Mayor, Aldermen and Commonalty of The City of New York, relative to acquiring title, wherever the same has not been heretofore acquired, to the lands, tenements and hereditaments required for the purpose of opening and extending of WILKINS PLACE (although not yet named by proper authority), from the Southern Boulevard to Boston read, as the same has been heretofore laid out and designated as a first-class street or road, in the Twenty-third and Twenty-fourth Wards of The City of New York.

NOTICE IS HEREBY GIVEN THAT THE SUP-NOTICE IS HEREBY GIVEN THAT THE SUPplemental and additional bill of costs, charges and expenses incurred by reason of the proceedings in the above-entitled matter will be presented for taxation to one of the Justices of the Supreme Count, at a Special Term thereof, Part I., to be held in and for the County of New York, at the New York County Court-house in The City of New York, on the 16th day of February, 1808, at 10.30 o'clock in the forenoon of that day, or as soon thereafter as counsel can be heard thereon, and that the said supplemental and additional bill of costs, charges and expenses has been deposited in the office of the Clerk of the County of New York, there to remain for and during the space of ten days, as required by law.

Dated BOROUGH OF MANHATTAN, January 28, 1808.
RIGNAL D. WOODWARD, EUGENE S. WILLARD, JOSEPH RILEY,
Commissioners.

HENRY DE FOREST BALDWIN, Clerk.

In the matter of the application of the Board of Education, by the Corporation Counsel of The City of New York, relative to acquiring title by The City of New York, to ertain lands on the SOUTHERLY SIDE OF FIFTY-SEVENTH STREET, between Second and Third avenues, in the Nineteenth Ward of said city, duly selected and approved by said Board as a site for school purposes, under and in pursuance of the provisions of chapter 191 of the Laws of 1888, chapter 35 of the Laws of 1890 and chapters 387 and 890 of the Laws of 1896.

PURSUANT TO THE STATUTES IN SUCH cases made and provided, notice is hereby given that an application will be made to a Special Term of the Supreme Court of the State of New York, in and for the First Judicial District to be held in Part III. thereof, at the County Court-house, in The City of New York, on the 10th day of February, 1898, at the opening of the Court on that day, or as soon thereafter as counsel can be heard thereon, for the appointment of Commissioners of Estimate in the above-entitled matter.

counsel can be heard thereon, for the appointment of Commissioners of Estimate in the above-entitled matter.

The nature and extent of the improvement hereby intended is the acquisition of title by The City of New York to certain lands and premises, with the buildings thereon and the appurtenances thereto belonging, on the southerly side of Fifty-seventh street, between Second and Third avenues, in the Nineteenth Ward of said city, in fee simple absolute, the same to be converted, appropriated and used for school purposes, said property having been duly selected and approved by the Board of Education as a site for school purposes, under and in pursuance of the provisions of chapter 191 of the Laws of 1888, chapter 350 the Laws of 1896, being the following-described lots, pieces or parcels of land, namely:

All those certain lots, pieces or parcels of land situate, lying and being in the Nineteenth Ward of The City of New York, bounded and described as follows:

First—Beginning at a point in the southerly line of Fifty-seventh street, distant 175 feet westerly from the corner formed by the intersection of the southerly line of Fifty-seventh street with the westerly line of Second avenue; running thence southerly parallel with Second avenue 100 feet and 5 inches to the

centre line of the block between Fifty-sixth and Fifty-seventh streets; thence westerly parallel with Fifty-seventh street and along said centre line of the block 25 feet; thence northerly parallel with Second avenue 100 feet and 5 inches to the southerly line of Fifty-seventh street; thence easterly along said southerly line of Fifty-seventh street 25 feet to the point or place of beginning.

Second—Beginning at a point in the southerly line of Fifty-seventh street distant 300 feet westerly from the corner formed by the intersection of the southerly line of Fifty-seventh street with the westerly line of Second avenue; running thence southerly parallel with Second avenue 100 feet and 5 inches to the centre line of the block between Fifty-sixth and Fifty-seventh street and along said centre line of the block 25 feet; thence northerly parallel with Fifty-seventh street and along said centre line of the block 25 feet; thence northerly parallel with Second avenue and part of the way through a party wall roo feet and 5 inches to the southerly line of Fifty-seventh street 25 feet to the point or place of beginning.

DATED NEW YORK, January 28, 1808.

DATED NEW YORK, January 28, 1808.

Fifty-seventh street 25 to beginning.
DATED NEW YORK, January 28, 1898.
JOHN WHALEN,
Corporation Counsel,
No. 2 Tryon Row,
New York City.

In the matter of the application of the Board of Edu cation, by the Corporation C unsel of The City of New York, relative to acquiring title by The City of New York, to certain lands at the SOUTHWEST CORNER OF ONE HUNDRED AND THIRTY-FIFTH STREET AND LENOX AVENUE, in the Twelfth Ward of said city, duly selected and approved by said Board as a s te for school purposes under and in pursuance of the provisions of chapter 191 of the Laws of 1888, chapter 35 of the Laws of 1890, and chapters 387 and 890 of the Laws of 1896.

of 1888. chapter 35 of the Laws of 1890, and chapters 387 and 890 of the Laws of 1895.

PURSUANT TO THE STATUTES IN SUCH cases made and provided, notice is hereby given that an application will be made to a Special Term of the Supreme Court of the State of New York, in and for the First Judicial District, to be held in Part III. thereof, at the County Court-house, in the City of New York, on the roth day of February, 1898, at the opening of the Court on that day, or as soon thereafter as counsel can be heard thereon, for the appointment of Commissioners of Estimate in the above-entitled matter.

The nature and extent of the improvement hereby intended is the acquisition of title by The City of New York to certain lands and premises, with the buildings thereon and the appurtenances thereto belonging, at the southwest corner of One Hundred and Thirty-fifth street and Lenox avenue, in the Twelfth Ward of said city, in fee simple absolute, the same to be converted, appropriated and used for school purposes, said property having been duly selected and approved by the Board of Education as a site for school purposes, under and in pursuance of the provisions of chapter 191 of the Laws of 1896, being the following-described lots, pieces or parcels of land, namely:

All those certain lets, pieces or parcels of land, namely:

All those certain lets, pieces or parcels of land, namely:

All those certain lets, pieces or parcels of land, namely:

All those certain lets, pieces or parcels of land, namely:

All those certain lets, pieces or parcels of land, namely:

All those certain lets, pieces or parcels of land, namely:

All those certain lets, pieces or parcels of land, namely:

All those certain lets, pieces or parcels of land, namely:

All those certain lets, pieces or parcels of land, namely:

All those certain lets, pieces or parcels of land, namely:

All those certain lets, pieces or parcels of land, namely:

All those certain lets, pieces or parcels of land, namely:

All those certain lets, pieces or parcels of lan

In the matter of the application of the Board of Education, by the Corporation Counsel of The City of New York, relative to acquiring title by The City of New York, to certain lands on the NORTHERLY SIDE OF NINETY-FIRST STREET, between First and Second avenues, in the Twelfth Ward of said city, duly selected and approved by said Board as a site for school purposes, under and in pursuance of the provisions of chapter 191 of the Laws of 1888, chapter 35 of the Laws of 1890 and chapters 387 and 890 of the Laws of 1896.

Laws of 1896.

DURSUANT TO THE STATUTES IN SUCH cases made and provided, notice is hereby given that an application will be made to a Special Term of the State of New York, in and for the First Judicial District, to be held at Part III, thereof, at the County Court-house, in The City of New York, on the roth day of February, 1898, at the opening of the Court on that day, or as soon thereafter as counsel can be heard thereon, for the appointment of Commissioners of Estimate in the above-entitled matter.

The nature and extent of the improvement hereby intended is the acquisition of title by the City of New York to certain lands and premises, with the buildings thereon and the appurtenances thereto belonging, on the northerly side of Ninety-first street, between First and Second avenues, in the Twelfth Ward of saud city, in fee simple absolute, the same to be converted, appropriated and used for school purposes, said property having been duly selected and approved by the Board of Education as a site for school purposes, under and in pursuance of the provisions of chapter 191 of the Laws of 1888, chapter 35 of the Laws of 1890, and chapters 387 and 890 of the Laws of 1896, being the following-described lots, pieces or parcels of land, namely:

All those certain lots, pieces or parcels of land, situate, lying and being in the Twelfth Ward of The City of New York, bounded and described as follows:

Beginning at a point in the northerly line of Ninety-first street distant 150 feet westerly from the corner formed by the intersection of the westerly line of Ninety-first street; tunning thence westerly along said northerly line of Ninety-first street; thence extertly along said northerly line of Ninety-first street; thence extertly along said northerly line of Ninety-first street; thence extertly along is not hence line of the block between Ninety-firsts and Ninety-second

of Ninety-first street 50 feet; thence northerly parallel with First avenue 100 feet 8½ inches into the centre line of the block between Ninety-first and Ninety-second streets; thence easterly parallel with Ninety-first street, and along said centre line of the block 50 feet; thence southerly parallel with First avenue 100 feet 8½ inches to the point or place of beginning.

Dated New York. January 28, 1893.

JOHN WHALEN,

Corporation Counsel,

No. 2 Tryon Row,

New York City.

In the matter of the application of the Board of Education, by the Corporation Counsel of The City of New
York, relative to acquiring title by The City of New
York, to certain lands on the NORTHERLY SIDE
OF TWO HUNDRED AND THIRTY-SECOND
STREET, between Kingsbridge and Corlear avenues,
in the Twenty-fourth Ward of said city, duly selected
and approved by said Board as a site for school purposes, under and in pursuance of the provisions of
chapter 191 of the Laws of 1888, chapter 35 of the
Laws of 1890 and chapters 387 and 890 of the Laws of
1896.

PURSUANT TO THE STATUTES IN SUCH cases made and provided, notice is hereby given that an application will be made to a Special Term of the Supreme Court of the State of New York, in and for the First Judicial District, to be held in Part III. thereof, at the County Court-house, in The City of New York, on the 10th day of February, 1898, at the opening of the Court on that day, or as soon thereafter as counsel can be heard thereon, for the appointment of Commissioners of Estimate in the above-entitled matter.

The nature and extent of the improvement hereby intended is the acquisition of title by The City of New

York, to certain lands and premises, with the buildings thereon and the appurtenances thereto belonging, on the northerly side of Two Hundred and Thirty-second street, between Kingsbridge and Corlear avenue, in the Twenty-fourth Ward of said city, in fee simple absolute, the same to be converted, appropriated and used for school purposes, said propperty having been duly selected and approved by the Board of Education as a site for school purposes, under and in pursuance of the provisions of chapter 191 of the Laws of 1888, chapter 35 of the Laws of 1890, and chapters 387 and 890 of the Laws of 1890, and chapters 387 and 890 of the Laws of 1890, being the following-described lots, pieces or parcels of land, namely:

All those certain lots, pieces or parcels of land situate, lying and being in the Twenty-fourthWard of The City of New York, bounded and described as follows:

Beginning at a point in the northerly line of Two Hundred and Thirty-second street as the same is now laid down upon the maps of the city (formerly known as Weber's lane), which point is distant 150 feet 5½ inches westerly from the corner formed by the intersection of the northerly line of Two Hundred and Thirty-second street with the westerly line of Kingsbridge avenue as the same is now laid down upon the maps of the city, said point of beginning being also the intersection of the northerly line of Two Hundred and Thirty-second street with the westerly line of the present site of Public School 66; running thence northerly parallel or nearly so with the said westerly line of Kingsbridge avenue and along the present site of Public School 66, 200 feet; thence westerly parallel with Two Hundred and Thirty-second street; thence southerly parallel or nearly so with Kingsbridge avenue accopied to the northerly line of Two Hundred and Thirty-second street; thence easterly along said northerly line of Two Hundred and Thirty-second street; thence casterly along said northerly line of Two Hundred and Thirty-second street 50 feet to the point or place o

WHALEN, Corporation Counsel, No. 2 Tryon Row, New York City.

In the matter of the application of the Board of Street Opening and Improvement of the City of New York, for and ou behalf of The Mayor, Aldermen and Commonalty of the City of New York, relative to acquiring title, wherever the same has not been heretofore acquired, to EDGECOMBE ROAD (although not yet named by proper authority), from One Hundred and Fifty-fifth street to a point in the easterly line of Tenth avenue opposite One Hundred and Seventy-fifth street, in the Twelfth Ward of the City of New York, as the same has been heretofore laid out and designated as a first-class street or road by said Board.

First-class street or road by said Board.

WE, THE UNDERSIGNED COMMISSIONERS of Estimate and Assessment in the above-entitled matter, hereby give notice to all persons interested in this proceeding, and to the owner or owners, occupant or occupants of all houses and lots and improved and unimproved lands affected thereby, and to all others whom it may concern, to wit:

First—That we have completed our estimate and assessment, and that all persons interested in this proceeding, or in any of the lands affected thereby, and having objections thereto, do present their said objections, in writing, to us, at our office, Nos. 90 and 92 West Broadway, ninth floor, in the Borough of Manhattan, in the City of New York, on or before the 28th day of February, 1898, and that we, the said Commissioners, will hear parties so objecting within the ten week days next after the said 28th day of February, 1898, and for that purpose will be in attendance at our said office on each of said ten days at 4 o'clock P. M.

Second—That the abstract of our said estimate and as-

the ten week days next after the said æth day of February, 1858, and for that purpose will be in attendance at our said office on each of said ten days at 4 o'clock P. M.

Second—That the abstract of our said estimate and assessment, together with our damage and benefit maps, and also all the affidavits, estimates and other documents used by us in making our report, have been deposited in the Bureau of Street Openings in the Law Department of the City of New York, Nos. 90 and 92 West Broadway, in the Borough of Manhattan, in said city, there to remain until the 1st day of March, 1898.

Third—That the limits of our assessment for benefit include all those lots, pieces or parcels of land situate, lying and being in the Borough of Manhattan, in the City of New York, which taken together are bounded and described as follows, viz. Beginning at a point on a line drawn parallel to One Hundred and Eighty-first street distant 190 feet northerly from the northerly side thereof and distant also 190 feet westerly from the westerly side of Audubon avenue; thence easterly along said line drawn parallel to One Hundred and Eighty-first street to a line drawn parallel to Amsterdam avenue and distant 190 feet easterly from the easterly side of the Croton Aqueduct; thence southerly along said line drawn parallel to Amsterdam avenue to the southerly along the southerly exterior line of the Reservoir; thence easterly along the southerly along the canter line of the Reservoir and said line produced to the easterly side of the Croton Aqueduct; thence southerly along the easterly side of the Croton Aqueduct to the prolongation easterly of the centre line of Edgecombe avenue; thence southerly along said centre line of the Harlem River Dr veway to the centre line of Edgecombe avenue; thence southerly along said centre line of Edgecombe avenue; thence southerly along said centre line of Edgecombe avenue; thence ontherly along said centre line of Hundred and Sixty-first street to a line drawn parallel to Awsterdam avenue and distant 190 f

aforesaid.

Fourth—That our report herein will be presented to a Special Term of the Supreme Court, Part III.; of the State of New York, to be held in and for the County of New York, at the New York County Court-house, in the City of New York, on the 18th day of April 1898, at the opening of the Court on that day, and that then and there, or as soon thereafter as counsel can be heard thereon, a motion will be made that the said report be confirmed.

Dated Borough of Manhattan, January 26, 1898. EDWARD F. O'DWYER, Chairman.

JOHN P. DUNN, Clerk.

THE CITY RECORD.

THE CITY RECORD IS PUBLISHED DAILY, Sundays and legal holidays excepted, at No. a City Hall, New York City. Annual subscription, 49, 30, postage prepaid. WILLIAM A. BUTLER,