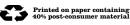


# THE CITY RECOR

Official Journal of The City of New York



#### **VOLUME CXXXVII NUMBER 14**

#### FRIDAY, JANUARY 22, 2010

#### **PRICE \$4.00**

TABLE OF CONTENTS					
PUBLIC HEARINGS & MEETINGS					
Queens Borough President173					
City Council					
City Planning Commission					
Community Boards					
Employees' Retirement System					
Environmental Protection					
Independent Budget Office					

Landmarks Preservation Commission 180
Parks and Recreation
Transportation
PROPERTY DISPOSITION
Citywide Administrative Services182
Division of Municipal Supply Services .182
Police
PROCUREMENT
Administration for Children's Services182
City University

Citywide Administrative Services182
Division of Municipal Supply Services .182
Vendor Lists
Design and Construction
Contract Section
Employees' Retirement System183
Health and Hospitals Corporation 183
Materials Management
Homeless Services
Office of Contracts and Procurement 183

Housing Preservation and Development .183
Juvenile Justice
Parks and Recreation
Revenue and Concessions
Transportation
AGENCY RULES
Buildings
SPECIAL MATERIALS
Citywide Administrative Services184

#### THE CITY RECORD

### MICHAEL R. BLOOMBERG, Mayor

MARTHA K. HIRST, Commissioner, Department of Citywide Administrative Services. ELI BLACHMAN, Editor of The City Record.

Published Monday through Friday, except legal holidays by the Department of Citywide Administrative Services of the City of New York under Authority of Section 1066 of the New York City Charter.

Subscription-\$500 a year; daily, \$4.00 a copy (\$5.00 by mail) POSTMASTER: Send address changes to THE CITY RECORD, 1 Centre Street, Room 2208, New York, N.Y. 10007 - 1602

Periodicals Postage Paid at New York, N.Y.

**Editorial Office** 1 Centre Street, Room 2208 New York N.Y. 10007-1602 Telephone (212) 669-8252

Subscription Changes/Information 1 Centre Street, Room 2208 New York N.Y. 10007-1602 Telephone (212) 669-8252

The City of New York Home Page provides Internet access via the WORLD WIDE WEB to solicitations and awards http://www.nyc.gov/cityrecord

## PUBLIC HEARINGS AND MEETINGS

See Also: Procurement; Agency Rules

## **QUEENS BOROUGH PRESIDENT**

PUBLIC HEARINGS

NOTICE IS HEREBY GIVEN THAT a Public Hearing will be held by the Borough President of Queens, Helen Marshall, on Thursday, January 28, 2010 at 10:30 A.M., in the Borough Presidents Conference Room located at 120-55 Queens Boulevard, Kew Gardens, New York 11424, on the following

NOTE: Individuals requesting Sign Language Interpreters should contact the Borough President's Office, (718) 286-2860, TDD users should call (718) 286-2656, no later than <u>FIVE BUSINESS DAYS PRIOR TO THE PUBLIC HEARING.</u>

CD10 - BSA# 1045-67 BZ - IN THE MATTER of an application submitted by Michael A. Consentino on behalf of Thomas Abruzzi, pursuant to sections 72-01 and 72-22 of the NYC Zoning Resolution, to waive the rules of practice and procedure and to reopen and extend the term of variance to allow continued use of a property for required accessory parking for a retail establishment and post office in an R-2 District located at 160-10, 36 and 50 Crossbay Boulevard, Block 14030, Lots 6 and 20, Zoning Map 18b, Howard Beach,

CD06 - BSA# 369-03 BZ - IN THE MATTER of an Becker on behalf of 99-01 Queens Boulevard LLC, pursuant to Sections 72-01 and 72-22 of the NYC Zoning Resolution, for an amendment of a previously granted variance allowing the operation of a physical culture establishment in an existing two-story commercial building in an R7-1/C1-2 District located at 99-01 Queens Boulevard, Block 2118, Lot 1, Zoning Map 14a, Rego Park, Borough of Queens.

CD07 - BSA# 58-07 BZ - IN THE MATTER of an application submitted by Eric Palatnik, P.C. on behalf of Vito Savino pursuant to Section 72-01 of the NYC Zoning Resolution, requesting amendment of a previously approved variance application to address dwelling unit size and side yard requirements for a proposed residence in a R3A district located at 18-02 Clintonville, Block 4731, Lot 9, Zoning Maps 7d and 10c, Whitestone, Borough of Queens.

 ${\bf CD06}$  - ULURP# 060550  ${\bf ZMQ}$  - IN THE MATTER of an application submitted by Herrick, Feinstein LLP on behalf of Kew Point Associates, pursuant to sections 197-c and 201 of the New York City Charter for an amendment of the Zoning Map N. 14b, changing from an R6 district to a C4-4D district property bounded by 78th Avenue, a line 100 feet southwesterly of Queens Boulevard, a line 100 feet northwesterly of Union Turnpike and Kew Forest Lane; changing from a C4-2 district to a C4-4D district property bounded by 78th Avenue, Queens Boulevard, a line 100 feet northwesterly of Union Turnpike and a line 100 feet southwesterly of Queens Boulevard; and changing from a C4-4 district to a C4-4D district property bounded by a line 100 feet northwesterly of Union Turnpike, Queens Boulevard, Interborough Parkway and Kew Forest Lane, Forest Hills, Borough of Queens.

## CITY COUNCIL

■ PUBLIC HEARINGS

NOTICE IS HEREBY GIVEN THAT the Council has scheduled the following public hearings on the matters

A public hearing will be held on the following matters in the Council Chambers, City Hall, New York, New York 10007, commencing at 9:30 A.M. on Tuesday, January 26, 2010:


WEBSTER AVENUE REZONING

BRONX CB - 12 C 090397 ZMX
Application submitted by Webster Commons, LLC pursuant to Sections 197-c and 201 of the New York City Charter for an amendment of the Zoning Map, Section No. 1 d, by changing from an R6 District to an R7X District property bounded by Webster Avenue, a line 1,910 feet northerly of East Gun Hill Road, the westerly boundary of a railroad right-of-way (New York and Harlem Line), and a line 800 feet northerly of East Gun Hill Road, as shown on a diagram (for illustrative purposes only) dated August 17, 2009, and subject to the conditions of CEQR Declaration E-240.

AMBOY ROAD TEXT AMENDMENT

STATEN ISLAND CB - 3 N 090176 ZRR Application submitted by Brookside Amboy, LLC., pursuant to Section 201 of the New York City Charter, for an amendment of the Zoning Resolution of the City of New York, concerning the Special South Bickmand Day 1 concerning the Special South Richmond Development District (Article X, Chapter 7) Appendix A, relating to modification of arterial setback requirements in Community District 3,

The Zoning Resolution of the City of New York, effective as of December 15, 1961, and as subsequently amended, is further amended as follows:



Indicates a 20 Foot Setback if there is no parking within the set 35 Foot Setback if parking is provided within the setback. The area enclosed by the dotted line delineates area deleted from the arterial setback provision within the Special South Richmond District

#### SANDY GROUND REZONING C 090042 ZMR STATEN ISLAND CB - 3

and 33b, changing from an R3-2 District to an R3-1 District

Application submitted by Andrew J. Lanza, the Civic Association of the Sandy Ground Area, and Pleasant Plains, Prince's Bay, Richmond Valley Civic Association pursuant to Sections 197-c and 201 of the New York City Charter for an amendment of the Zoning Map, Section Nos. 32c, 32d, 33a

- West Shore Expressway, a line 365 feet northeasterly of Winant Avenue and its northwesterly prolongation, Correll Avenue, Rossville Avenue, a line 300 feet northwesterly of Mason Boulevard, Bombay Street, Shiel Avenue, Bloomingdale Road, Candon Avenue, a line 450 feet northeasterly of Bloomingdale Road, Correll Avenue, Winant Avenue, Lucille Avenue, Bloomingdale Road, Candon Avenue, a line 330 feet southwesterly of Bloomingdale Road, the southwesterly centerline prolongation of Shiel Avenue, Bloomingdale Road, a line 500 feet southerly of Anthony Street, Maguire Avenue, Stafford Avenue, Lenevar Avenue, Ramona Avenue, Minturn Avenue, Rathbun Avenue,
- Rossville Avenue, a line 100 feet southeasterly of Barrow Place, Alverson Avenue, and Correll

Road, and Sharrotts Road and its easterly

centerline prolongation; and

Maguire Avenue, Ramona Avenue, Bloomingdale

as shown on a diagram (for illustrative purposes only) dated September 21, 2009.

A public hearing will be held on the following matters in the Council Chambers, City Hall, New York, New York 10007, commencing at 11:00 A.M. on Tuesday, January 26, 2010:

RALPH AND ANN E. VAN WYCK MEAD HOUSE MANHATTAN CB - 3 20105196 HKM (N 100129 HKM)

Designation (List No. 419/LP-2331) by the Landmarks Preservation Commission pursuant to Section 3020 of the New York City Charter of the landmark designation of the Ralph and Ann E. Van Wyck Mead House (later Isaac T. Hopper Home of the Women's Prison Association) building, located at 110 Second Avenue (Block 448, Lot 4), as an historic landmark.

JARMULOWSKY BANK BUILDING MANHATTAN CB - 3 20105197 HKM (N 100128 HKM)

Designation (List No. 419/LP-2363) by the Landmarks Preservation Commission pursuant to Section 3020 of the New York City Charter of the landmark designation of the (Former) Jarmulowsky Bank building, 54 Canal Street, a/k/a 54-58 Canal Street (Block 294, Lot 8), as an historic landmark.

## LAMARTINE PLACE HISTORIC DISTRICT MANHATTAN CB - 4 20105198 HKM (N 100130 HKM) Designation (List No. 419/LP-2324) by the Landmarks

Preservation Commission pursuant to Section 3020 of the New York City Charter of the landmark designation of the Lamartine Place Historic District. The district boundaries are: bounded by a line beginning at the southeast corner of the lot of No. 333 West 29th Street, extending northerly along the eastern side of the lot to the northern property line of No. 333 West 29th Street, then extending westerly along the northern property lines of No. 333 to No. 355 West 29th Street, then extending southerly along the western property line of No. 355 West 29th Street, to the southern curb line of West 29th Street, then easterly along the southern curb line  $\,$ in front of Nos. 355 to No. 333 West 29th Street, to a point in said curb line formed by a line extending southerly from the eastern property line of no. 333 West  $29^{\rm th}$  Street, then northerly across the sidewalk, to the point of beginning, as an historic district.

#### EDITH ANDREWS LOGAN RESIDENCE MANHATTAN CB - 5 20105200 HKM (N 100123 HKM)

Designation (List No. 418/LP-2329) by the Landmarks Preservation Commission pursuant to Section 3020 of the New York City Charter of the landmark designation of the of the Edith Andrews Logan Residence, located at 17 West 56th Street (Block 1272, Lot 25), as an historic landmark.

#### OCEAN ON THE PARK HISTORIC DISTRICT 20105201 HKK (N 100141 HKK) BROOKLYN CB - 9

Designation (List No. 421/LP-2334) by the Landmarks Preservation Commission pursuant to Section 3020 of the New York City Charter of the landmark designation of the Ocean on the Park Historic District. The district boundaries are: bounded by a line beginning at a point on the eastern curbline of Ocean Avenue on a line extending westerly from the southern property line of 211 Ocean Avenue, easterly along said line and the southern property line of 211 Ocean Avenue, northerly along the eastern property lines of Nos. 211 through 189 Ocean Avenue, westerly along the northern property line of 189 Ocean Avenue to the eastern curbline of Ocean Avenue, and southerly along the eastern curbline of Ocean Avenue, to the point of beginning, as an historic

#### 26 WEST 56TH STREET MANHATTAN CB - 5 20105262 HKM (N 100160 HKM)

Designation (List No. 422/LP-2330) by the Landmarks Preservation Commission pursuant to Section 3020 of the New York City Charter of the landmark designation of the E. Hayward and Amelia Parsons Ferry House, located at 26 West 56th Street (Block 1271, Lot 54), as an historic landmark.

#### 1780 BROADWAY

#### MANHATTAN CB - 5 20105263 HKM (N 100161 HKM)

Designation (List No. 421/LP-2380) by the Landmarks Preservation Commission pursuant to Section 3020 of the New York City Charter of the landmark designation of the B.F. Goodrich Company Building, located at 1780 Broadway (Block 1029, p/o Lot 14), as an historic landmark.

#### ASCHENBROEDEL VEREIN BUILDING MANHATTAN CB - 3 20105264 HKM (N 100166 HKM)

Designation (List No. 423/LP-2328) by the Landmarks Preservation Commission pursuant to Section 3020 of the New York City Charter of the landmark designation of the Aschenbroedel Verein Building (later Gesangverein Schillerbund/now La Mama Experimental Theatre Club), 74 East 4th Street (Block 459, Lot 23), as an historic landmark.

#### 145 EIGHTH AVENUE HOUSE MANHATTAN CB - 4 20105265 HKM (N 100167 HKM)

Designation (List No. 423/LP-2345) by the Landmarks Preservation Commission pursuant to Section 3020 of the New York City Charter of the landmark designation of the 145 Eighth Avenue House, located at 145 Eighth Avenue (Block 741, Lot 31), as an historic landmark.

#### 147 EIGHTH AVENUE HOUSE MANHATTAN CB - 4 20105267 HKM (N 100168 HKM)

Designation (List No. 423/LP-2346) by the Landmarks Preservation Commission pursuant to Section 3020 of the New York City Charter of the landmark designation of the 147 Eighth Avenue House, located at 147 Eighth Avenue (Block 741, Lot 32), as an historic landmark.

#### PARAMOUNT HOTEL MANHATTAN CB - 5 20105268 HKM (N 100169 HKM)

Designation (List No. 423/LP-2342) by the Landmarks Preservation Commission pursuant to Section 3020 of the New York City Charter of the landmark designation of the Paramount Hotel, located at 235-245 West 46th Street (Block 1018, Lot 6), as an historic landmark.

#### 327 WESTERVELT AVENUE STATEN ISLAND CB - 1 20105269 HKR (N 100170 HKR)

Designation (List No. 423/LP-2349) by the Landmarks Preservation Commission pursuant to Section 3020 of the New York City Charter of the landmark designation of 327 Westervelt Avenue known as the Vanderzee-Harper House(Block 27, Lot 5), as an historic landmark

A public hearing will be held on the following matters in the Council Chambers, City Hall, New York, New York 10007, commencing at 1:00 P.M. on Tuesday, January 26, 2010:

## 151 EAST TREMONT AVENUE

BRONX CB - 5 N 100116 HAX

Application submitted by the Department of Housing Preservation and Development (HPD):

- pursuant to Article 16 of the General Municipal 1) Law of New York State for:
  - the designation of property located at 151 a. East Tremont Avenue (Block 2808, Lot 4) as an Urban Development Action Area;
  - an Urban Development Action Area b. Project for such an area;

to facilitate development of the site.

Proposals subject to Council review and action pursuant to the Urban Development Action Area Act, Article 16 of the New York General Municipal Law, at the request of the Department of Housing Preservation and Development ("HPD"), which requests that the Council:

- Find that the present status of the listed areas tends 1. to impair or arrest the sound growth and development of the municipality and that the proposed Urban Development Action Area Project is consistent with the policy and purposes of Section 691 of the General Municipal Law;
- 2. Waive the area designation requirements of Section 693 of the General Municipal Law pursuant to said
- Waive the requirements of Sections 197-c and 197-d 3. of the New York City Charter pursuant to Section 694 of the General Municipal Law; and

- Approve the projects as Urban Development Action Area Projects pursuant to Section 694 of the General Municipal Law.
- Approve an exemption of the project from real 5. property taxes pursuant to Section 696 of the General Municipal Law for No. 2.

		BLOCK/		COMMUN	ITY
NO. ADDRESS		<b>LOT</b>	<b>BORO</b>	PROGRAM BOARD	
1.	226 W. 111th Street	1826/52	Manhattan	Tenant Interim	10
2.	14 Hill Street 35 Susan Court	556/142 556/159	Staten Island	Asset Central Area	01
l	37 Susan Court	556/160			
l	36A Thelma Court	556/168			
	15 Thelma Court	556/193			
3.	190-01-05 Linden Blvd.	11060/1	Queens	Tenant Ownership	12
4.	562 Gates Avenue	1815/27	Brooklyn	Cornerstone	03
l	564 Gates Avenue	1815/28			
l	566 Gates Avenue	1815/29			
l	566A Gates Avenue	1815/100			
l	560A Gates Avenue	1815/126			
l	562A Gates Avenue	1815/128			
				j20-	-26

#### CITY PLANNING COMMISSION

■ PUBLIC HEARING

NOTICE IS HEREBY GIVEN THAT RESOLUTIONS Have been adopted by the City Planning Commission scheduling public hearings on the following matters to be held at Spector Hall, 22 Reade Street New York, New York, on Wednesday, January 27, 2010, commencing at 10:00 A.M.

#### BOROUGH OF BROOKLYN Nos. 1, 2 & 3 ROSE PLAZA ON THE RIVER No. 1

CD<sub>1</sub> C 080339 ZMK

IN THE MATTER OF an application submitted by Rose Plaza on the River, LLC pursuant to Sections 197-c and 201 of the New York City Charter for an amendment of the Zoning Map, Section No. 12d:

- changing from an M3-1 District to an R7-3 District 1. property bounded by a line 850 feet southerly of the westerly centerline prolongation of Broadway, Kent Avenue, Division Avenue, a U.S. Pierhead and Bulkhead Line, and a U.S. Pierhead Line; and
- 2. establishing within the proposed R7-3 District a C2-4 District bounded by a line 850 feet southerly of the westerly centerline prolongation of Broadway, Kent Avenue, Division Avenue, a U.S. Pierhead and Bulkhead Line, a line 100 feet northeasterly of Division Avenue, and a line 100 feet westerly of Kent Avenue;

as shown on a diagram (for illustrative purposes only), dated November 2, 2009.

## No. 2

C 080340 ZSK IN THE MATTER OF an application submitted by Rose

Plaza on the River, LLC pursuant to Sections 197-c and 201 of the New York City Charter for the grant of a special permit pursuant to Section 62-736 of the Zoning Resolution to modify the requirements of former Section 62-34 (Height and Setback Regulations on Waterfront Blocks) to facilitate the construction of a mixed use development on property located at 470-490 Kent Avenue (Block 2134, Lots 1 and p/o 150), in R7-3 and R7-3/C2-4 Districts\*.

\*Note: The site is proposed to be rezoned from an M3-1 District to R7-3 and R7/-3/C2-4 Districts under a related concurrent application (C 080339 ZMK).

Plans for this proposal are on file with the City Planning Commission and may be seen in Room 3N, 22 Reade Street, New York, N.Y. 10007.

## No. 3

N 100056 ZRY

IN THE MATTER OF an application submitted by Rose Plaza on the River, LLC, pursuant to Section 201 of the New York City Charter, for an amendment of the Zoning Resolution of the City of New York, relating to Appendix F (INCLUSIONARY HOUSING DESIGNATED AREAS), inclusive, concerning the extension of the Inclusionary Housing Program to proposed R7-3 districts.

Matter in underline is new, to be added; Matter in strikeout is old, to be deleted: Matter within # # is defined in Section 12-10; \* \* indicates where unchanged text appears in the Zoning

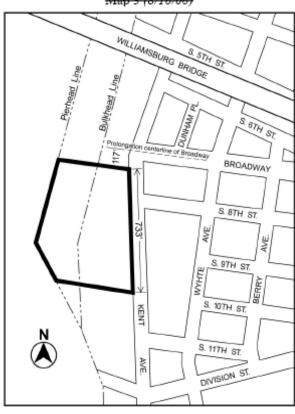
#### APPENDIX F INCLUSIONARY HOUSING DESIGNATED AREAS

The boundaries of #Inclusionary Housing designated areas# are shown on the maps listed in this Appendix F. The #Residence Districts# listed for such areas shall include #Commercial Districts# where #residential buildings# or the #residential# portion of #mixed buildings# are governed by #bulk# regulations of such #residence districts#.

## Brooklyn, Community District 1

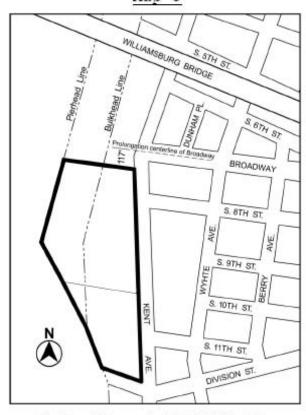
In Waterfront Access Plan BK-1, as set forth in Section 62-352, and in the R6, R6A, R6B, R7A and R7-3 Districts within the areas shown on the following Maps 1, 2 and 3:

## Map 3 (8/16/06)



Portion of Community District 1, Brooklyn EXISTING

Map 3



Portion of Community District 1, Brooklyn PROPOSED

#### BOROUGH OF MANHATTAN No. 4 55 BROADWAY

C 090069 ZSM

IN THE MATTER OF an application submitted by 55 Broadway L.L.C. pursuant to Sections 197-c and 201 of the New York City Charter for the grant of a special permit pursuant to Section 91-71(c) of the Zoning Resolution to allow the elimination of mandatory and elective public amenities and other improvements built pursuant to the regulations of the former Special Greenwich Street Development District without a corresponding reduction in floor area of an existing 31-story commercial building, on property located at 55 Broadway (Block 20, Lot 16), in a C5-5 District, within the Special Lower Manhattan District (LM).

Plans for this proposal are on file with the City Planning Commission and may be seen in Room 3N, 22 Reade Street, New York, N.Y. 10007.

# BOROUGH OF QUEENS No. 5 BOUNDARY FENCE

CD 9 C 100081 PPQ IN THE MATTER OF an application submitted by the Department of Citywide Administrative Services (DCAS) pursuant to Section 197-c of New York City Charter, for the disposition of one (1) city-owned property located at 87-35 131st Street, Block 9339, Lot 34, in the Jamaica Industrial Business Zone, South Jamaica Empire Zone, pursuant to

# No. 6 SPECIAL COLLEGE POINT DISTRICT TEXT AMENDMENT

CD 7 N100124 ZRQ IN THE MATTER OF an application submitted by Skanska USA Civil Northeast Inc. pursuant to Section 201 of the New York Civi Northeast Inc. pursuant to Section 201 of the Ne York City Charter, for an amendment of the Zoning Resolution of the City of New York, concerning Article XII, Special Purpose Districts, Chapter 6 (Special College Point District), relating to Section 126-233 (b) (Special provisions along district boundaries).

Matter <u>underlined</u> is new, to be added; Matter within # # is defined in Section 12-10;

Matter in strikeout is old, to be deleted; indicates where unchanged text appears in the Zoning Resolution

#### **Article XII - Special Purpose Districts**

Chapter 6 Special College Point District

SPECIAL BULK REGULATIONS

**Modification of Yard Regulations** 

## Special provisions along district boundaries

The following regulations shall supplement the provisions of Section 43-30 (Special Provisions Applying along District Boundaries).

- Sections 43-301 (Required yards along district boundary coincident with side lot line of zoning lot (a) in an R1, R2, R3, R4 or R5 District) and 43-30 (Required yards along district boundary coincident with side lot line of zoning lot in a Manufacturing District) shall be modified so that an open area not higher than #curb level# and at least 20 feet wide shall be provided within the #Manufacturing District# on any #zoning lot# which is within 25 feet of a #residence district#.
- Within the areas depicted on the Special College Point District Map as 60-foot buffer areas, an open area not higher than #curb level# shall be provided (b) <u>within the #Manufacturing District# as follows:</u>
  - <u>(1)</u> and at least 60 feet wide, or where such open buffer area is adjacent to a #street#, a #front yard# not higher than #eurb level# at least 60 feet in depth, shall be District#.
  - where such buffer area is not adjacent to a #street#, an open area at least 60 feet wide shall be provided along the boundary of the #Manufacturing District#. Such open area may be reduced to a width of not less than 25 feet where there is an open area in an adjacent #Residence District# so that, in combination with the open area within the #Manufacturing District#, there is an open area totaling at least 60 feet in width. The open area in the #Residence District# shall be subject to a restrictive declaration requiring that such area be maintained pursuant to the standards of this Section, in a form approved by the New York City
    Department of Buildings, and subsequently recorded in the Office of the City Register of the City of New York against all tax lots comprising such restricted open area. Proof of recordation of the restrictive declaration in a form acceptable to the New York City Department of Buildings shall be  $\underline{ ext{submitted}}$ .

All Such open areas shall not be used for #accessory# off-street parking, #accessory# off-street loading, or for storage or processing of any

All open areas required pursuant to this Section and Section 43-30 shall be planted, except at (c) entrances to and exits from the #building# and except for access driveways to #accessory# parking and loading areas. In addition, except within #front yards#, there shall be a planting strip at least four feet wide, along the portion of the #lot line# adjoining the #Residence District#, complying with the provisions applicable to Section 126-136 (Screening of storage), provided that paragraph (b) of Section 126-136 shall not be a permitted form of

# Nos. 7 & 8 GRYMES HILL/SUNNYSIDE REZONING No. 7

C 100120 ZMR IN THE MATTER OF an application submitted by Clove Lakes Civic Association pursuant to Sections 197-c and 201 of the New York City Charter for an amendment of the Zoning Map, Section No. 21b:

- changing from an R3-1 District to an R2 District property bounded by:
  - Waldron Avenue, a line 150 feet northeasterly of Clove Road, Victory Boulevard, and Clove Road; and a.
  - b. a line 140 feet southeasterly of Victory Boulevard, a line 100 feet northeasterly of Clove Road, a line midway between Victory Boulevard and Glenwood Avenue, a line 150 feet northeasterly of Clove Road, Dudley Avenue, and Clove Road;
- 2. changing from an R3X District to an R2 District property bounded by a southeasterly boundary line of Silver Lake Park and its southwesterly prolongation, a line 230 feet northeasterly of Melrose Avenue and its northwesterly prolongation, Waldron Avenue, a line 270 feet northeasterly of Melrose Avenue, a line midway between Victory Boulevard and Waldron Avenue, Cheshire Place, Victory Boulevard, a line 420 feet northeasterly of Grand Avenue, a line midway between Victory Boulevard and Glenwood Avenue, Highland Avenue, Arlo Road, a line 100 feet easterly of Highland Avenue, Howard Avenue, Highland Avenue, a line 95 feet northwesterly of Sunnyside Terrace and its northeasterly prolongation, a line 95 feet northeasterly of Clove Road, a line 60 feet southeasterly of Van Courtlandt Avenue, Clove Road, Dudley Avenue, a line 150 feet northeasterly of Clove Road, a line midway between Victory Boulevard and Glenwood Avenue, a line 100 feet southwesterly of Grand Avenue, Glenwood Avenue,

Grand Avenue, Victory Boulevard, a line 150 feet northeasterly of Clove Road, Waldron Avenue, Clove Road, a line perpendicular to the northeasterly street line of Clove Road distant 80 feet northwesterly (as measured along the street line) from the point of intersection of the northeasterly street line of Clove Road and the northwesterly street line of Beverly Avenue, a line 400 feet northeasterly of Clove Road, a line 75 feet southeasterly of Cheshire Place, a line 145 feet northeasterly of Clove Road, Cheshire Place, and Clove Road;

- changing from an R3X District to an R3-2 District property bounded by Cheshire Place, a line 145 feet 3. northeasterly of Clove Road, a line 75 feet southeasterly of Clove Road, a line 75 feet northeasterly of Clove Road, a line perpendicular to the northeasterly street line of Clove Road distant 80 feet northwesterly (as measured along the street line) from the point of intersection of the northeasterly street line of Clove Road and the northwesterly street line of Beverly Avenue, and Clove Road; and
- establishing a Special Hillsides Preservation District (HS) bounded by Victory Boulevard, 4. Highland Avenue, Howard Avenue, and Clove

as shown on a diagram (for illustrative purposes only) dated November 30, 2009.

### No. 8

N 100121 ZRR IN THE MATTER OF an application submitted by Clove Lakes Civic Association, pursuant to Section 201 of the New York City Charter, for an amendment of the Zoning Resolution of the City of New York, concerning an expansion to the boundaries of the Special Hillsides Preservation District (Article XI, Chapter 9).

# CITYWIDE No. 9 RESIDENTIAL STREETSCAPE PRESERVATION TEXT

IN THE MATTER OF an application submitted by the Department of City Planning pursuant to Section 201 of the New York City Charter, for an amendment of the Zoning Resolution of the City of New York, relating to Articles I, II, III, VII and XII and other related Sections concerning front and pursuant posting parking leasting and gurb out regulations for yard planting, parking location and curb cut regulations for residential uses.

Matter in <u>underline</u> is new, to be added; Matter in strikeout is old, to be deleted;
Matter within # # is defined in Section 12-10;
\* \* \* indicates where unchanged text appears in the Zoning Resolution.

#### Article I GENERAL PROVISIONS

## Chapter 2 Construction of Language and Definitions

## DEFINITIONS

Building segment

Building, Quality Housing A "Quality Housing building" is a #building developed, enlarged, extended# or converted pursuant to the Quality Housing Program.

Building segment, Quality Housing A "Quality Housing building segment" is a #building segment developed, enlarged, extended# or converted pursuant to the Quality Housing Program

#### Comprehensive Off-Street Parking Regulations in Community Districts 1 through 8 in Manhattan and a portion of Community Districts 1 and 2 in the Borough of Queens

## SPECIAL PERMITS AND AUTHORIZATIONS

#### 13-55 Authorizations

Accessory off-street parking spaces

The City Planning Commission may, by authorization, subject to the otherwise applicable zoning district regulations, allow on-site enclosed #accessory# off-street parking facilities with a maximum capacity of 15 spaces in existing #buildings#, provided that the Commission finds

- (a) the #building# does not have #accessory# off-street
- such parking spaces are needed for and will be used exclusively by the occupants of the #use# to which (b) they are #accessory#;
- (c) the parking spaces will not create or contribute to serious traffic congestion and will not unduly inhibit surface traffic and pedestrian moveme
- the parking spaces will not adversely affect (<u>d</u>) pedestrian movement; and
- the parking spaces will not be incompatible with, or adversely affect, adjacent #uses# including #uses# <del>(d)</del>(e) within the #building#; ; and
- the curb cut accessing such parking spaces is not inconsistent with the character of the existing <u>(f)</u> streetscape.

## 13-553

## **Curb** cuts

The City Planning Commission may authorize, subject to the applicable zoning district regulations, curb cuts located on a #wide street# provided the Commission finds that a curb cut at such location:

- is not hazardous to traffic safety;
- (b) will not create or contribute to serious traffic congestion, or unduly inhibit vehicular and pedestrian movement; and
- <u>(c)</u> will not adversely affect pedestrian movement;
- will not interfere with the efficient functioning of (e)(d) bus lanes, specially designated #streets# and public transit facilities-; and
- <del>(d)</del>(<u>e)</u> will not be inconsistent with the character of the existing streetscape.

#### Article 2 RESIDENCE DISTRICT REGULATIONS

#### Chapter 3 **Bulk Regulations for Residential Buildings in Residence Districts**

#### 23-011 **Quality Housing Program**

- In R6A, R6B, R7A, R7B, R7D, R7X, R8A, R8B, R8X, R9A, R9X, R10A or R10X Districts, any #development# or #enlargement# #building# shall comply with the applicable district #bulk# regulations as set forth in this Chapter and #residential development#, #enlargement#, #extension# or conversion any #building# containing #residences# shall also comply with the requirements of Article II, Chapter 8 (Quality Housing Program). In R5D Districts, certain requirements of Article II, Chapter 8, shall apply as set forth in Section 28-01 (Applicability of this
- In other R6, R7, R8, R9 or R10 Districts, the #bulk# regulations applicable to #Quality Housing #developments# buildings# may, as an alternative, be applied if the #zoning lot# is #developed# or #enlarged# pursuant to all of the requirements of the Quality Housing Program. Such #developments# #buildings# may be subsequently #colored# on present to the Quality Housing (b) #enlarged# only pursuant to the Quality Housing Program. In these districts, the Quality Housing #bulk# regulations may apply to #developments# or #enlargements# on #zoning lots# with existing #buildings# to remain, if:
  - the existing #buildings# are non-(1)#residential# and the entire #zoning lot# will comply with the #floor area ratio# and density standards applicable to Quality Housing #developments #Quality Housing buildings#; or
  - the existing #buildings# are #residential#, and such #buildings# comply with the (2) maximum base heights and maximum #building# heights listed in the tables in Section 23-633 or Section 35-24 for the applicable district, and the entire #zoning lot# will comply with the #floor area ratio#, #lot coverage#, and density standards applicable to Quality Housing #Quality Housing buildings#.
- (c) The <u>optional</u> Quality Housing #bulk# regulations permitted as an alternative pursuant to paragraph (b) of this Section shall not apply to:
  - (3)#zoning lots# in R6 or R7 Districts within the study areas set forth in this paragraph, (c)(3), and occupied, as of haragraph, (c)(3), and occupied, as of August 14, 1987, by a #single-#, #two-# or three-#family detached# or #semidetached residence# where 70 percent or more of the aggregate length of the blockfronts in #residential use# on both sides of the #street# facing each other are convinid by gust #residence#. For each occupied by such #residences#. For any #development# or #enlargement# on such #zoning lot#, the #floor area ratio# and density requirements of the underlying district shall apply. On a #narrow street# that intersects with a #wide street#, the 70 percent #residential use# requirement on a #narrow street# shall be measured from a distance of 100 feet from its intersection with a #wide street#.

The study areas are:

In the Borough of Brooklyn: Midwood Area

The area bounded by Avenue M, Coney Island

Avenue, Avenue P, Öcean Avenue, Quentin Road Avenue O, and a line midway between East 10th Street and Coney Island Avenue.

In the Borough of Queens: Elmhurst/Corona Area

The area bounded by Junction Boulevard, Roosevelt Avenue, 114th Street, 34th Avenue, 105th Street and 35th Avenue 112 Street.

## Bell Boulevard A

The area bounded by 213th Street, the southerly prolongation of the center line of 213th Street, 213th Street, Northern Boulevard, 211th Street, 45th Road, 215th Street, 43rd Road, 214th Place, the northerly prolongation of the center line of 214th Place, 214th Place, 40th Avenue, Corporal Stone Street and 38th Avenue.

Forest Hills Area

The area bounded by Queens Boulevard, Union Turnpike, Austin Street and 76th Road.

The area bounded by Hillside Avenue, 181st Street, <del>maica Avenue and 168th Street.</del>

The area bounded by Sutphin Boulevard, Jamaica Avenue, 138th Street and Hillside Avenue.

## OPEN SPACE AND FLOOR AREA REGULATIONS

#### Permitted Obstructions in Open Space R1 R2 R3 R4 R5 R6 R7 R8 R9 R10

In the districts indicated, the following shall not be considered obstructions when located in any open area on a #zoning lot#, or, where applicable, #open space# required on a #zoning lot#, except that no portion of such #open space# which is also a required #yard# or #rear yard equivalent#, or is #open space# needed to satisfy the minimum required area or dimensions of a #court#, may contain any obstructions not permitted in such #yard#, #rear yard equivalent# or #court#:

- Balconies, unenclosed, subject to the provisions of Section 23-13; (a)
- (b) Breezeways;
- (c) Driveways, private streets, open #accessory# offstreet parking spaces, unenclosed #accessory# bicycle parking spaces or open #accessory# offstreet loading berths, provided that, in accordance with the provisions of Section 25-64 (Restrictions on Use of Open Space for Parking), the total area occupied by all these items does not exceed the percent of the total open area or required #open space# on the #zoning lot#, as follows:
  - 50 percent in R1, R2, R3, R4A, R4-1, R4B, R6, R7, R8, R9 or R10 Districts; and (1)
  - 66 percent in R4 other than R4A, R4-1 and R4B Districts, or R5 Districts; (2)
- (d) Eaves, gutters or downspouts, projecting into such #open space# not more than 16 inches or 20 percent of the width of such #open space#, whichever is the lesser distance:
- (e) Parking spaces, off-street, enclosed, #accessory#, not to exceed one space per #dwelling unit#, when #accessory# to a #single-family#, #two-family# or three-#family residence#, provided that the total area occupied by a #building# used for such purposes does not exceed 20 percent of the total required #open space# on the #zoning lot#. However, two such spaces for a #single-family residence# may be permitted in #lower density growth management areas# and in R1-2A Districts;

## 23-44

Permitted Obstructions in Required Yards or Rear Yard Equivalents

In all #Residence Districts#, the following shall not be considered obstructions when located within a required #yard# or #rear yard equivalent#:

(a) In any #yard# or #rear yard equivalent#:

> Parking spaces, off-street, open, within a #front yard#, that are #accessory# to a #residential building# where provided that:

- (1)in R2X, R3, R4 and R5 Districts, no more than two parking spaces are required, provided such spaces are located in a permitted #side lot ribbon#;
- in R3. R4 and R5 Districts, more than two  $\frac{(2)}{2}$ parking spaces are required, provided such spaces meet all the requirements of paragraph (b) of Section 25-621 (Location of parking spaces in certain districts) and

<del>', no such parking space</del> shall be permit in any #front yard# within a R1, R2 other than R2X, R4B, R5B or R5D District, and no such required spaces shall be permitted in any #front yard# within any R1, R2, R3, R4A or R4-1 District

- in R1, R2, R3A, R3X, R3-1, R4A, R4-1 and R5A Districts, except in #lower density <u>(1)</u> growth management areas#, such spaces shall be located in a driveway that accesses parking spaces located to the side or rear of the #residential building#. No such spaces or portions thereof shall be located between the #street line# and #street wall# of such #building#, except that parking spaces may be located between the #street line# and #street wall# of the #residential building# only where such spaces are in front of a
- in R3-2, R4 other than R4A, R4-1 and R4B Districts, and R5 Districts other than R5A, R5B and R5D Districts, no more (2)than two parking spaces are required, and provided such spaces meet all the requirements of paragraph (a) of Section 25-621 (Location of parking spaces in certain districts);
- <u>(3)</u> in R3-2, R4 other than R4A, R4-1 and R4B Districts, and R5 Districts other than R5A, R5B and R5D Districts, more than two parking spaces are required, and provided such spaces meet all the requirements of paragraph (b) of Section 25-621 (Location of parking spaces in certain districts);
- (4)in #lower density growth management areas#, such spaces are non-required and located in a driveway that accesses parking spaces that are located behind the #street wall# of the #building# or prolongation thereof;

However, no parking spaces of any kind shall be permitted in any #front yard# in an R4B, R5B or R5D District. Furthermore, no parking spaces of any kind shall be permitted in any #front yard# on a #zoning lot# containing an #attached building# or

#semi-detached building# in an R1, R2, R3A, R3X, R4A or R5A District, or in any #front yard# on a #zoning lot# containing an #attached building# or a #semi-detached building# abutting an #attached building# in an R3-1 or R4-1 District.

In any #rear yard# or #rear yard equivalent#: (b)

> Parking spaces, off-street, #accessory#, for automobiles or bicycles, provided that

- the height of a #building# used for such purposes, if #accessory# to a #single-# or #two-family residence#, shall not exceed one #story# and, if located in an R1 District, such #building# may not be nearer than five feet to a #rear lot line# or #side lot line#. In R2A Districts, detached garages shall be included in #lot coverage#;
- if #accessory# to any other kind of #residential building#, the height of such #accessory building# shall not exceed six ten feet above #curb level# in R3, R4 or (2)R5 Districts, or fourteen feet above #curb level# or #base plane#, as applicable, in R6, R7, R8, R9 or R10 Districts;

## 23-451 Planting requirement R1 R2 R3 R4 R5

In the districts indicated, a minimum percentage of the area of the #front yard# shall be planted, which shall vary by #street# frontage of the #zoning lot# as set forth in the following table. For the purposes of this Section, the #front yard# shall include the entire area between all #street walls# of the #building# and their prolongations and the #street line#. Planted areas shall be comprised of any combination of grass, groundcover, shrubs, trees or other living plant material, and shall have a minimum dimension of one foot, exclusive of any bounding walls. Any planted area within a driveway or parking space shall not qualify towards meeting the minimum planting requirements of this Section.

For #through lots# or #corner lots#, the planting requirement of this Section shall be applied separately to each #street# frontage. For #corner lots#, planted areas of overlapping portions of #front yards# shall only be counted towards the lanting requirement of one #front yard#.

For #zoning lots# with multiple #building segments#, the planting requirement of this Section shall be determined by the #street# frontage of each #building segment# and applied separately to the entire area between the #street wall# of each #building segment# and the #street line#.

Where multiple #buildings# on a single #zoning lot# front upon the same #street#, the planting requirements of this Section shall be determined by the #street# frontage allocated to the area occupied by each such #building# and applied separately to the entire area between the #street line# and the #street wall# of each #building# and its prolongation. The allocation of planting requirements to open areas between #buildings# shall be determined by dividing such open area evenly, with an equal portion attributed to each #building# on both sides of such open area.

Any #zoning lot# occupied by a #residential building# constructed after April 30, 2008 shall provide planted areas in accordance with the provisions of this Section. Any #zoning lot# occupied by a #residential building# constructed prior to such date shall not be altered in any way that will either create a new non-compliance or increase the degree of noncompliance with the provisions of this Section.

Minimum percentage

of #front yard# to be planted

#Street# frontage of #zoning lot#, #street wall# width of #building segment#, or #street# frontage allocated to each of multiple #buildings# on a single #zoning lot#, as applicable. Less than 20 feet 20 to 34 feet 35 to 59 feet

20 25 30 60 feet or greater 50

# COURT REGULATIONS, MINIMUM DISTANCE BETWEEN WINDOWS AND WALLS OR LOT LINES AND OPEN AREA REQUIREMENTS

## Open Area Requirements for Residences in R1 through

## <u>23-891</u>

## In R1 through R5 Districts

 $R1\ R2\ R3\ R4\ R5$ In the districts indicated, except R4B and R5B Districts, the provisions of this Section shall apply to all #zoning lots# with two or more #residential buildings# or #building segments. All such #residential buildings# or #building segments# shall provide open areas as follows

- An open area shall be provided adjacent to the rear wall of each such #building# or #building segment#. For the purposes of this Section, the "rear wall" shall be the wall opposite the wall of each #building# or #building segment# that faces a #street# or #private road#. The width of such open area shall be equal to the width of each #building# or #building segment#, and the depth of such open area shall be at least 30 feet when measured perpendicular to each rear wall. No such open areas shall serve more than one #building# or #building segment#. Only those obstructions set forth in Section 23-44 shall be allowed, except that parking spaces, whether enclosed or unenclosed, and driveways shall not be permitted within such open areas.
- For #buildings# or #building segments# that front (b) upon two or more #streets# or #private roads#, and for #buildings# or #building segments# that do not face a #street# or #private road#, one wall of such #building# or #building segment# shall be designated the rear wall, and the open area provisions of this Section applied adjacent to such wall. However, for not more than one #building# or #building segment# located at the corner of intersecting #streets# or #private roads#, the depth

of such required open area may be reduced to 20

#### In R6 through R10 Districts

<u>R6A R6B R7A R7B R7X R8A R8B R8X R9A R9X R10A R10X</u> #zoning lot# between the #street line# and all #street walls# of the #building# and their prolongations shall be planted, except at the entrances to and exits from the #building#. No #zoning lot# shall be altered in any way that will either create a new pop-compliance or increase the either create a new non-compliance or increase the degree of non-compliance with the provisions of this

R6 R7 R8 R9 R10

In the districts indicated without a letter suffix, on #zoning lots# containing a #Quality Housing building#, the entire area of the #zoning lot# between the #street line# and all #street walls# of the #building# and their prolongations shall be planted, except at the entrances to and exits from the #building#.

#### Chapter 5

## \* \* \* Accessory Off-Street Parking and Loading Regulations

## GENERAL PURPOSES AND DEFINITIONS

#### 25-02 Applicability

### Applicability of regulations to Quality Housing

On any #zoning lot# containing #residences# in R6A, R6B, R7A, R7B, R7X, R8A, R8B, R8X, R9X, R9A, R9X, R10A or R10X Districts or their commercial equivalents, and on any #zoning lot# in other districts containing #residential u developed#, #enlarged# or converted pursuant to the Q Housing Program, a #Quality Housing building#, all #accessory# off-street parking spaces shall comply with the provisions of Section 28-50 (PARKING FOR QUALITY HOUSING).

## REQUIRED ACCESSORY OFF-STREET PARKING SPACES FOR RESIDENCES

## 25-21

## General Provisions

R1 R2 R3 R4 R5 R6 R7 R8 R9 R10

In all districts, as indicated, #accessory# off-street parking spaces, open or enclosed, shall be provided for all new #residences# constructed #dwelling units# or #rooming units# created after December 15, 1961, in accordance with the provisions of the following Sections and the other applicable provisions of this Chapter, as a condition precedent to the #use# of such #residences# #dwelling unit# or #rooming unit#.

Section 25-22	(Requirements Where Individual Parking Facilities Are Provided)
Section 25-23	(Requirements Where Group Parking Facilities Are Provided)
Section 25-24	$\begin{array}{c} (Modification\ of\ Requirements\ for\ Small\ Zoning\ Lots) \end{array}$
Section 25-25	(Modification of Requirements for Public Housing or Housing for Elderly)
Section 25-28	(Special Provisions for Zoning Lots

After December 15, 1961, for all #enlargements# which increase the number of #dwelling units# or #rooming units# #building#, the same requirements shall apply to the additional #dwelling units# or #rooming units#

For #dwelling units# or #rooming units# created on or prior to December 15, 1961, off-street parking spaces #accessory# to such #dwelling units# or #rooming units# cannot be removed if such spaces would be required for such #dwelling units# or #rooming units# as if they were created pursuant to the applicable zoning regulations currently in effect.

For the purposes of these Sections, three #rooming units# shall be considered the equivalent of one #dwelling unit#.

For the purposes of calculating the number of required parking spaces for any #residential development# #building# containing #residences#, any fraction of a space 50 percent or greater shall be counted as an additional space.

In the event that the number of #accessory# off-street parking spaces required under the provisions of these Sections exceeds the maximum number of spaces permitted under the provisions of Section 25-16 (Maximum Spaces for Other than Single-Family Detached Residences) the Commissioner of Buildings shall reduce the required number of spaces to the maximum number permitted.

## 25-211

#### Application of requirements to conversions and certain enlargements

#### R3 R4 (a)

In the districts indicated, except for #zoning lots# in R4 Districts utilizing the special optional regulations of a #predominately built-up area#, wherever additional #dwelling units# are created by conversions or #enlargements# of #residential buildings#, there shall be one off-street parking space provided on the #zoning lot# for each such additional #dwelling unit#. Such off-street parking spaces shall be in addition to any existing off-street parking spaces on the #zoning lot# and shall not be located in any common easement driveways or within a #front yard#. The provisions of Section 25-27 (Waiver of Requirements for All Zoning Lots Where Access Would be Forbidden) shall not apply to such #zoning lots#. Furthermore, such additional #dwelling units# shall be permitted only if the #zoning lot# complies with the provisions of Section 25-64 (Restrictions on Use of Open Space for 25-64 (Restrictions on Use of Open Space for Parking).

## $\frac{\text{R4 R5}}{\text{(b)}}$

In R5 Districts, and for #zoning lots# in R4 Districts utilizing the special optional regulations of a #predominately built-up area#, the requirements

of Section 25-21 (General Provisions) shall not apply to additional #dwelling units# created by conversions of #residential buildings# on #zoning lots# with less than 5,000 square feet of #lot area#, provided such #buildings# were constructed prior to (effective date of amendment) and not subsequently

R1 R2 R3 R4 R5 R6 R7-1 R7A R7B R7D R7X

(c) In the districts indicated, the requirements of Section 25-21 (General Provisions) shall not apply to #dwelling units# or #rooming units# created by conversions of non-#residential uses# to  $\frac{\text{\#residential uses\#} \text{ on \#zoning lots\#} \text{ with } \frac{1}{\text{less than}}}{5,000 \frac{1}{\text{or more}}} \text{ square feet of \#lot area\#}.$ 

R7-2 R8 R9 R10
(d) In the districts indicated, no #accessory# off-street parking is required for additional #dwelling units# created by conversions of any kind.

25-261

Maximum number

For new developments or enlargements R4B R5B R5D R6 R7 R8 R9 R10

In the districts indicated, for all new #developments# or #enlargements#, For #developments# in R4B and R5B Districts, and for #developments# and #dwelling units# within #enlarged# portions of #buildings# in R5D, R6, R7, R8 R9 and R10 Districts, the maximum number of #accessory# off-street parking spaces for which requirements are waived is as set forth in the following table:

of spaces waived	District		
1	R4B R5B R5D		
5	R6 R7-1 R7B		
15	R7-2 R7A R7D R7X R8 R9 R10		

#### 25-262

For conversions R6 R7-1 R7A R7B R7D R7X

In the districts indicated, for conversions of any kind in #buildings#, or portions thereof, which result in the creation of additional #dwelling units# or #rooming units#, the maximum number of #accessory# off-street parking spaces for which requirements are waived is 20 spaces; provided that However, the Board of Standards and Appeals may waive requirements for a greater number of spaces in accordance with the provisions of Section 73-46 (Waiver of Requirements for Conversions).

\* No accessory off street parking is required for additional dwelling units created by conversions in R7 2, R8, R9 or R10 Districts. See Section 25-211 (Application of requirements to

Waiver of Requirements for All Zoning Lots Where Access Would Be Forbidden R1 R2 R3 R4 R5 R6 R7 R8 R9 R10

In all districts, as indicated, the requirements set forth in Section 25-21 (General Provisions) shall not apply to any #building# or #zoning lot# as to which the Commissioner of the section of the sec Buildings has certified that where there is no way to arrange the required spaces with access to the #street# to conform to the provisions of Section 25-63 (Location of Access to the Street). The Commissioner of Buildings may refer such matter to the Department of Traffic for report and may base his determination on such report.

Size and location of Spaces

Location of parking spaces in certain districts
All #accessory# off-street parking spaces shall be located in
accordance with the provisions of this Section, except that in
R1, R2, R3, R4A and R4-1 Districts within #lower density
growth management areas#, the provisions of Section 25-622
whell early be addition all good parking representations. shall apply. In addition, all such parking spaces shall be subject to the curb cut requirements of Section 25-63 (Location of Access to the Street).

For #zoning lots# with #residential buildings# where no more than two accessory# parking spa are required:

R2X R3 R4 R5

In the districts indicated, except R4B or R5B Districts, #accessory# off-street parking spaces shall be permitted only in the #side lot ribbon#, within a #building# or in any open area on the #zoning lot# which is not between the #street line# and the #street wall# or prolongation thereof of the #building#. Access to the sory# spaces through a front setback area or required #front yard# shall be only through the #side lot ribbon#. However, for #zoning lots# that have a minimum of 35 feet of #street# frontage along one #street#, are occupied by a #single # or #two family detached vidence#, and maintain a minimum of 18 feet of uninterrupted curbside space along the #street# frontage, access to sory# spaces need not be through a #side lot ribbon# provided that, on a #zoning lot# with less than 50 feet of frontage along a #street#, no more than one enclosed #accessory# parking space is provided within the #residential <del>uilding#</del>

## R6 R7 R8

In the districts indicated without a letter suffix, for #zoning lots# comprised of #single #, #two #, or three #family sidences# or #building segments#, #accessory# off-street parking spaces shall be located in accordance with the provisions of paragraph (a)(1) of this ection.

## ${\color{red}R4B~R5B~R5D~R6B~R7B~R8B}$

In the districts indicated #accessory# off street parking spaces shall be located only within a #building#, or in any open area on the #zoning lot# which is not between #street line# and the #street wall# of the #building# or its prolongation. Ac

to such parking spaces shall be provided only through the #side lot ribbon# or ugh the #rear yard#.

#### R1 R2(4)

(4) In the districts indicated, required #accessory# off-street parking spaces shall be permitted only within a #building#, or in any open area on the #zoning lot# that is not between the #street line# and the #street wall# of the #building# or its prolongation

(b) For #zoning lots# with #residential buildings# where more than two #accessory# parking spaces

#### R2X R3 R4 R5

(1)

In the districts indicated, except R4B or R5B Districts, #accessory# off street parking spaces shall be permitted only within a #building# or in any open area on the #zoning lot# which is not between the #street line# and the #street wall# of the #building# or its prolongation, unless

<del>(i)</del> no more than two such unenclosed space are accessed from a single curb cut, and the parking area for these spaces is not than 20 feet in width measured parallel, or within 30 degrees of being

a #group parking facility# with five or <del>(ii)</del> more spaces is provided and is screen accordance with the requirements of Section 25-66 (Screening), paragraphs (a)

#### R6 R7 R8

In the districts indicated without a letter suffix, for #zoning lots# comprised of #single #, #two #, or three #family sidences# or #building segments#, #accessory# off street parking space shall be located in accordance with the provisions of paragraph (b)(1) of this

R4B R5B R5D R6B R7B R8B In the districts indicated, #accessory# off street parking spaces shall be located Only within a

building# or in any open area on the #zoning lot# that is not between the #street line# and the #street wall# of the #building# or its prolongation. Ace to such parking spaces shall be provided only through the #side lot ribbon# or through the #

#### R1 R2 R3A R3X R3-1 R4A R4-1 R5A

- In the districts indicated, #accessory# off-street parking spaces shall be located within or to the side or rear of #buildings#. Such parking spaces may also be located between the #street line# and #street wall# of #buildings# and their prolongations only in accordance with the following provisions:
  - for #detached# or #zero lot line buildings# on #zoning lots# with less than 35 feet of #street# frontage, if such parking spaces (1) are located in a driveway in the #side lot ribbon# that accesses parking spaces located to the side or rear of the #residential building#, and no such parking spaces or portions thereof are located in front of the #street wall# of the #building#;
  - (2)for #detached buildings# on #zoning lots# with at least 35 feet of #street# frontage and at least 18 feet of uninterrupted curb space along the #street#, and for #semidetached buildings#, where permitted, if such parking spaces are located in accordance with the following provisions:
    - <u>(i)</u> for #residential buildings# without garages accessed
      through the #street wall# of the
      #building#, if such parking
      spaces are located in a driveway that accesses parking spaces located to the side or rear of the #building#, and no such spaces shall be located in front of the #street wall# of the #building#;
    - for #residential buildings# with garages accessed through the (ii) #street wall# of the #building#, if such spaces are located in a <u>driveway in front of such</u> garage.
  - No parking spaces of any kind shall be <u>(3)</u> No parking spaces of any kind shar be allowed between the #street line# and #street wall# of an #attached building# or #semi-detached building# in an R1, R2, R3A, R3X, R4A or R5A District, or for an #attached building# or #semi-detached building# or #semi-detached building# obuilding# or #semi-detached building# abutting an #attached building# in an R1, R2, R3-1 or R4-1 District.

## R3-2 R4 R5

In the districts indicated, other than R4A, R4B, R4-(b) 1, R5A, R5B and R5D Districts, #accessory# off-street parking spaces shall be located within or to the side or rear of such #buildings#. Such parking spaces may also be located between the #street line# and #street wall# of such #buildings# and their prolongations provided that, for #buildings# on #zoning lots# with less than 35 feet of #street# frontage, such spaces are located in a driveway in the #side lot ribbon#, and provided that for #buildings# on #zoning lots# with at least 35 feet of #buildings# on #zoning l #buildings# on #zoning lots# with at least 35 feet of #street# frontage and at least 18 feet of uninterrupted curb space along a #street#, either:

> (1) no more than two parking spaces located between the #street line# and #street wall# of such #buildings# and their prolongations shall be accessed from a single curb cut, and the parking area for

these spaces shall not be more than 20 feet in width measured parallel, or within 30 degrees of being parallel, to the #street

a #group parking facility with five or more spaces is provided and is screened in accordance with the requirements of Section 25-66 (Screening), paragraphs (a) (2)

#### $\underline{\text{R4B R5B R5D R6A R6B R7A R7B R7X R8A R8B R8X}}$

In the districts indicated, #accessory# off-street parking spaces shall be located only within or to the side or rear of a #building# containing #residences#. No parking spaces of any kind shall be permitted between the #street line# and the #street wall# of such #buildings# and their prolongations.

#### R6 R7 R8

In the districts indicated without a letter suffix, the following provisions shall apply:

<u>(1)</u> for #zoning lots# comprised of non-#Quality Housing buildings# or non-#Quality Housing building segments#, each of which contains not more than three #dwelling units#, #accessory# offstreet parking spaces shall be located in accordance with the provisions of paragraph (b) of this Section;

for #zoning lots# comprised of #Quality <u>(2)</u> Housing #buildings# or #Quality Housing building segments#, #accessory# off-street parking spaces shall be located in accordance with the provisions of paragraph (c) of this Section.

#### 25-631 Location and width of curb cuts in certain districts

All curb cuts shall comply with the provisions of this Section, except that in #lower density growth management areas#, the provisions of Section 25-632 shall apply. The minimum width of a curb cut shall be eight feet, including splays. In addition, for #non-conforming buildings# in all districts, the provisions of Section 25-633 (Curb cut restrictions for nonconforming buildings in certain districts) shall apply.

For #zoning lots# with #residential buildings#  $\underline{\text{\#buildings\# containing \#residences\#}}$  where not more than two #accessory# parking spaces are required:

#### R2A (1)

In R2A Districts, the maximum width of a curb cut shall be 18 feet, and the maximum width of a driveway within a #front yard# shall be 20 feet. All #zoning lots# shall maintain at least 18 feet of uninterrupted curb space along each #street# frontage.

## R2X R3 R4 R5

In the districts indicated, except R4B and R5B Districts, and except as otherwise provided in Section 25 633 (Prohibition of eurb cuts in certain districts), curb cuts shall comply with the following provisions:

for #zoning lots# with less than (i) 50 feet of frontage along a #street#, only one curb cut, having a maximum width, including splays, of ten feet, shall be permitted. Where access to #accessory# parking spaces is only through a #side lot ribbon#, all curb cuts shall be a continuation of the #side lot ribbon#;

for #zoning lots# with at least (ii) 50 feet of frontage along a #street#, no more than two curb cuts shall be permitted along such #street# frontage. If one curb cut is provided, such curb cut shall have a maximum width, including splays, of 15 18 feet. If two curb cuts are provided, the maximum width of each curb cut, including splays, shall be ten feet, and a minimum distance of 30 feet of uninterrupted curb space shall be provided between such curb

Where access to #accessory# <del>(iii)</del> parking spaces is only through a #side lot ribbon#, all curb cuts shall be a continuation of the #side lot ribbon#;

<u>(iii)</u>

wherever #accessory# parking spaces are provided in adjacent #side lot ribbons# on #zoning lots# subdivided after June 30, 1989, the curb cuts giving access to such #side lot ribbons# shall be contiguous (paired), so that only one curb cut, having a maximum width of 15 18 feet, including splays, shall serve both #side lot ribbons#; and

<u>(iv)</u>

new #residential developments# shall maintain a minimum distance of 16 feet of

<del>15</del>

22

30

uninterrupted curb space shall be maintained between all curb cuts constructed after June 30, 1989, provided that this requirement may be waived if the Commissioner of Buildings certifies that, due to the location of curb cuts on adjacent #zoning lots#, there is no way to locate the curb cut in compliance with this requirement and that at least 16 feet of uninterrupted eurb space is maintained along the #street# in front of the #zoning lot#. shall not apply to #zoning lots# existing both on June 30,-1989 and (effective date of amendment) that are less than 40 feet wide and where at least 16 feet of uninterrupted curb space is maintained along the #street# in front of the #zoning lot#.

#### $R4B\ R5B \hbox{-} \hbox{R6B} \hbox{-} \hbox{R7B} \hbox{-} \hbox{R8B}$

In the districts indicated, <u>curb cuts are</u> permitted only on #zoning lots# with at <u>least 40 feet of #street# frontage and</u> existing on the effective date of establishing such districts on the #zoning maps#. For #detached#, #semi-detached# and #zero lot line buildings#, the width and location of curb cuts shall be in accordance with paragraph (a)(2), inclusive, of this Section. For #attached <del>lential</del> buildings# and <del>rowhouses,</del> #building segments#, and for multiple dwellings in R5B<del>, R6B, R7B and R8B</del> Districts, new #residential developments# shall provide a minimum distance of 34 feet of uninterrupted curb space between all curb cuts constructed after June 30, 1989. at least 34 feet of uninterrupted curb space shall be maintained between all curb cuts constructed after June 30, 1989, provided that this requirement shall not apply to #zoning lots# existing on both June 30, 1989 and (the effective date of amendment) that are less than 76 feet wide and where at least 34 feet of uninterrupted curb space is maintained along the #street# in front of the #zoning

#### $R6\ R7\ R8$

In the districts indicated without a letter suffix, the following provisions shall apply: for #zoning lots# comprised of #single #, #two #, or three #family residences# or #building segments#, the width and location of curb cuts shall be in accordance with the provisions of paragraph (a)(2), inclusive, of this

- <u>(i)</u> for #zoning lots# containing non-#Quality Housing buildings# or non-#Quality Housing building segments#, each of which contains not more than three #dwelling units#, #accessory# off-street parking spaces shall be located in accordance with the provisions of paragraph (a)(2), inclusive, of this
- <u>(ii)</u> for #zoning lots# containing #Quality Housing #buildings# or #Quality Housing building segments#, #accessory# off-street parking spaces shall be located in accordance with the provisions of paragraph (b)(3) of this Section.
- (b) For #zoning lots# with #residential buildings# #buildings# containing #residences# where more than two #accessory# parking spaces are required:

## $R2X\ R3\ R4\ R5$

In the districts indicated, except R4B and R5B Districts, and except as otherwise provided in Section 25 633, curb cuts shall comply with the following

> #zoning lots# with 35 feet or (i) more of frontage along a #street# shall maintain a minimum distance of 16 feet of uninterrupted curb space along such #street#;

(ii) #residential developments# shall maintain a minimum distance of 16 feet of uninterrupted curb space between all curb cuts on the same or adjoining #zoning lots# developed# after June 30, 1989;a minimum distance of 16 feet of uninterrupted curb space shall be maintained between all curb cuts constructed after June 30, 1989, provided that this requirement shall not apply to any #zoning lot# existing both on June 30,1989 and (effective date of amendment) that is less than 40 feet wide and where at least 16 feet of uninterrupted curb space is maintained in front of such #zoning lot# along the #street#.

> maximum width of a curb cut serving a #group parking

(iii)

facility# shall be as set forth in the following table:

Size of Facility **Maximum Width of Curb Cuts** (in feet)

5 to 24

25 and over

(iii)

all driveways shall be located at least 13 feet from any other driveway on the same or adjoining #zoning lots#. However, driveways may be paired with other driveways on the same or adjoining #zoning lots#, provided the aggregate width of such paired driveways, including any space between them, does not exceed 20 feet. Curb cuts accessing such paired driveway shall have a minimum width of 15 feet and a maximum width, including splays, of 18  $feet.\underline{(iv)}\ \underline{except\ for\ paired}$ driveways as set forth in paragraph (iii) above, the maximum width of a curb cut accessing a #group parking facility# with less than 50 spaces shall be 12 feet, including splays, and the maximum width of a curb cut accessing a #group parking facility# with 50 or more spaces shall be 22 feet, including splays. However, where Fire Department regulations set forth in the Administrative Code of the City of New York require curb cuts of greater width than listed in this chart such curb cuts may be increased to the minimum width acceptable to the Fire

#### R4B R5B R6B R7B R8B

In the districts indicated, for #attached residential developments# and rowhouses, and for multiple dwellings in R5B, R6B, R7B and R8B Districts, a minimum distance of 34 feet between curb cuts. In addition, the maximum width of curb cuts serving a #group parking facility# shall be as set forth in the table in paragraph (b)(1) of this Section. curb cuts are permitted only on #zoning lots# at least 40 feet wide and existing on the effective date of establishing such district on the #zoning maps#. For #detached#, #semi-detached# and #zero lot line buildings#, the width and location of curb cuts shall be in accordance with paragraph (a)(2), inclusive, of this Section. For #attached <del>vidential</del> buildings# and <del>row</del> #building segments#, and for multiple dwellings in R5B<del>, R6B, R7B and R8B</del> Districts, new #residential development shall provide a minimum distance of 34 feet of uninterrupted curb space between all curb cuts constructed after Jur 1989. at least 34 feet of uninterrupted curb space shall be maintained between all curb cuts constructed after June 30, 1989, provided that this requirement shall not apply to a #zoning lot# existing on both June 30, 1989 and (the effective date of amendment) that is less than 76 feet wide and where at least 34 feet of uninterrupted curb space is maintained in front of such #zoning lot# along the

Department.

## R6 R7 R8

In the districts indicated without a letter #zoning lots# compris #single #, #two #, or three #family residences# or #building segments#, width and location of curb cuts shall be in ordance with the provisions of paragraph (b)(1) of this Section.

#street#. Such permitted curb cuts shall

comply with the provisions of paragraph

(b)(3) of this Section.

## R6 R7 R8

In the districts indicated, only one curb cut, having a maximum width of 12 feet, including splays, shall be permitted on any #street# frontage of a #zoning lot#. However, where a curb cut accesses a #group parking facility# with 50 or more spaces, the maximum width of a curb cut shall be 22 feet, including splays, or alternatively, two curb cuts shall be permitted to access such #group parking facility#, each with a maximum width of 12 feet, including splays, and spaced at least 60 feet apart. For #zoning lots# subdivided after (the effective date of amendment), curb cuts complying with the provisions of this paragraph (b)(3) shall only be permitted along the #street# frontage of such subdivided #zoning lot# where at least 34 feet of uninterrupted curb space is maintained.

These curb cut provisions shall apply as

follows:

<u>(i</u>) In R6, R7 and R8 Districts without a letter suffix, to non-#Quality Housing buildings# or non-#Quality Housing building segments#, any of which contain four or more #dwelling units#;

<u>(ii</u>) In R6A, R6A, R7X, R8A, R8X Districts, to all #buildings#; and

> In R6B, R7B and R8B Districts, to #zoning lots# occupied by a #building# with a #street wall# at least 40 feet in width, or, for #zoning lots# with multiple #building segments#, only where such curb cut is in front of a #building segment# with a #street wall# at least 40 feet in width. On such #zoning lots#, curb cuts shall be permitted only on the #street# frontage that is at least 40 feet wide. On all other #zoning lots# in R6B, R7B and R8B Districts, curb cuts shall be prohibited.

Modification of curb cut location requirements: (c)

#### R2X R3 R4 R5 R6 R7 R8

(<u>iii</u>)

In the districts indicated, the location and width of curb cuts, as required by the provisions of this Section, may be modified if the Commissioner of Buildings certifies that the specified curb cut locations would require the removal of shade trees maintained by the City of New York. The Commissioner of Buildings may refer such matter to the Department of Parks and Recreation and the Department of Transportation for reports, and may base the determination on such report.

#### R6 R7 R8

In the districts indicated, except R6, R7 or R8 Districts with a letter suffix, the City Planning Commission may authorize modification of the location and width of curb cuts as required by the provisions of this Section provided that the Commission finds that:(i) the proposed modification does not adversely affect the character of the surrounding area; and (ii) where more than one curb cut is provided, the curb cuts are arranged to foster retention of curb side parking spaces along the #street frontage# of the #development#

#### Prohibition of curb cuts in certain districts R4B R5B R6B R7B R8B

In the districts indicated, eurb cuts are prohibited for #residential developments# on #zoning lots# having a w of less than 40 feet along a #street# and existing on the effective date of establishing such district on the #zoning

\* \* \*

#### Curb cut restrictions for non-conforming buildings in R1 through R5 Districts

## R1 R2 R3A R3X R3-1 R4A R4-1 R5A

(a) In the districts indicated, curb cuts are prohibited for #attached buildings#. Furthermore, for a #semidetached building# that abuts an #attached building#, a curb cut shall only be permitted along that portion of the #street# frontage of the #zoning lot# directly in front of a #side yard# that is at least eight feet wide and accesses a parking space located beyond the #front yard#.

## R1 R2 R3A R3X R4A R5A

<u>(b)</u> In the districts indicated, for #semi-detached buildings#, a curb cut shall only be permitted along that portion of the #street# frontage of the #zoning lot# directly in front of a #side vard# that is at least eight feet wide and accesses a parking space located beyond the #front yard#.

## 25-64

Restrictions on Use of Open Space for Parking Restrictions on the use of open space for parking and driveways are set forth in this Section, in accordance with the provisions of Section 23-12 (Permitted Obstructions in Open Space). For #zoning lots# in #lower density growth management areas#, the provisions of paragraph (b) of this Section shall apply.

In accordance with the provisions of Section 23-12 (Permitted Obstructions in Open Space), driveways, private streets, open #accessory# off street parking spaces, or open #accessory# off street loading berths may not use more of the required #open space# on any #zoning lot# than the percent set forth in the following table:

District Percent R1 R2 R3 R6 R7 R8 R9 R10 66 R4 R5

<del>(b)</del> In #lower density growth management ar following regulations shall apply:

Driveways, #private roads# and open ory# off street parking spa

occupy no more than 50 percent of the #lot area# not covered by #residential buildings# in R1, R2 and R3 Districts, and may occupy no more than 66 percent of the #lot area# not covered by #residential buildings# in R4 and R5 Districts; and

- (2) The area within 30 feet and perpendicular to the #rear wall line# of any #building# or #building segment# that does not front upon two #streets# in its entirety shall not be occupied by driveways or off street parking spaces, except that this provision shall not apply to any #zoning lot# occupied by only one #single # or #two-family detached# or #semi-detached
- (a) In R1, R2, R3, R4A, R4-1 and R4B Districts, driveways, #private roads# and open #accessory# off-street parking spaces may occupy no more than 50 percent of the #lot area# not covered by #buildings# containing #residences#;
- (b) In R4 Districts except for R4A, R4-1 and R4B
  Districts, and in R5 Districts, driveways, #private
  roads# and open #accessory# off-street parking
  spaces may occupy no more than 66 percent of the
  #lot area# not covered by #buildings# containing
  #residences#;
- (c) In R6, R7, R8, R9 and R10 Districts, driveways, private streets, open #accessory# off-street parking spaces, or open #accessory# off-street loading berths may not use more than 50 percent of the required #open space# on any #zoning lot#. The provisions of this paragraph (c) shall not apply to #Quality Housing buildings#.

#### Chapter 8 The Quality Housing Program

#### 28-00

#### GENERAL PURPOSES

The Quality Housing Program is established to foster the provision of multi-family housing that:

- (a) is compatible with existing neighborhood scale and character:
- $\begin{array}{c} \text{(b)} & \quad \text{provides on-site recreation space to meet the needs} \\ \text{of its occupants; and} \end{array}$
- $\begin{array}{ll} \text{(c)} & \text{is designed to promote the security and safety of} \\ & \text{the residents.} \end{array}$

#### 28-01 Applicability of this Chapter

The Quality Housing Program is a specific set of standards and requirements for #buildings# containing #residences#. In R6A, R6B, R7A, R7B, R7D, R7X, R8A, R8B, R8X, R9A, R9X, R10A or R10X Districts, and in the equivalent #Commercial Districts# listed in Sections 34-111 and 34-112, some standards and requirements are mandatory for the #development#, #enlargement#, #extension# of, or cor to any #residential use# other than #single # or #two family sidences#. all such #buildings# shall comply with the Quality Housing Program standards and requirements as set forth in this Chapter. In R5D Districts, only the requirements set forth in Sections 28-12 (Street Tree Planting), 28-23 (Refuse Storage and Disposal), 28-33 (Planting Areas) and 28-53 (Location of Accessory Parking) shall apply. In other R6, R7, R8, R9 or R10 Districts, and in the equivalent #Commercial Districts# listed in Sections 34-111 and 34-112, #residential developments#, or #residential enlargements# where permitted, electing to use the optional Quality Housing #bulk# regulations in Article II, Chapter 3, shall comply with the mandatory Quality Housing Program standards and requirements set forth in this Chapter.

## PARKING FOR QUALITY HOUSING

Except as modified by the provisions of this Section, #accessory# off-street parking for Quality Housing #developments#, #enlargements# or conversions- shall be provided as set forth in Article II, Chapter 5, and Article III, Chapter 6. the applicable underlying district regulations.

#### 28-52 Speci

Special Regulations for Off-Site Accessory Parking Off-site #accessory# off-street parking spaces for Quality Housing #development#, #enlargement# or conversion may be unenclosed, provided that the #zoning lot# on which such spaces are located does not contain a #residential use#.

#### 28-53 Location of Accessory Parking

On-site #accessory# off-street parking for Quality Housing #developments#, #enlargements# or conversions shall not be permitted between the #street line# and the #street wall# of a #building# or its prolongation.However, on #through lots# measuring less than 180 feet in depth from #street# to #street#, #accessory# off-street parking may be located between the #street line# and any #street wall# located beyond 50 feet of such #street line#.

#### Chapter 6 Accessory Off-Street Parking and Loading Regulations 36-00

## GENERAL PURPOSES AND DEFINITIONS

Off-Street Parking Regulations

#### 36-026 Applicability of regulations to Quality Housing

On any #zoning lot# containing #residential uses developed#, #enlarged# or converted pursuant to the Quality Housing Program, a #Quality Housing building#, all #accessory# offstreet parking spaces shall comply with the provisions of Section 28-50 (PARKING FOR QUALITY HOUSING) to 28-52.

#### )

## PERMITTED ACCESSORY OFF-STREET PARKING SPACES

#### 36-12

#### **Maximum Size of Accessory Group Parking Facilities**

#### C1 C2 C3 C4 C5 C6 C7 C8

In all districts, as indicated, no #accessory group parking facility# shall contain more than 150 off-street parking spaces or, in the case of a Quality Housing #development# or #enlargement#, #Quality Housing building#, more than 200 spaces, except as provided in Section 36-13 (Modification of Maximum Size of Accessory Group Parking Facilities).

The provisions of this Section shall not apply to #accessory# off-street parking spaces provided in #public parking garages# in accordance with the provisions of Section 36-57 (Accessory Off-Street Parking Spaces in Public Parking Garages).

#### 36-30

# REQUIRED ACCESSORY OFF-STREET PARKING SPACES FOR RESIDENCES WHEN PERMITTED IN COMMERCIAL DISTRICTS

#### 36-31

#### **General Provisions** C1 C2 C3 C4 C5 C6

In all districts, as indicated, #accessory# off-street parking spaces, open or enclosed, shall be provided for all new #residences# constructed #dwelling units# or #rooming unit# created after December 15, 1961, in accordance with the provisions of the following Sections and the other applicable provisions of this Chapter, as a condition precedent to the #use# of such #residences# #dwelling unit# or #rooming unit#:

Section 36-32	(Requirements Where Individual Parking Facilities Are Provided)
Section 36-33	(Requirements Where Group Parking Facilities Are Provided)
Section 36-34	$\begin{array}{c} (Modification\ of\ Requirements\ for\ Small \\ Zoning\ Lots) \end{array}$
Section 36-35	(Modification of Requirements for Public Housing or Non-profit Residences for Elderly)
Section 36-37	(Special Provisions for a Single Zoning Lot with Uses Subject to Different Parking Requirements)

After December 15, 1961, for all #enlargements# which increase the number of #dwelling units# or #rooming units# in a #building#, the same requirements shall apply to the additional #dwelling units# or #rooming units# created by such #enlargements#.

(Special Provisions for Zoning Lots

Divided by District Boundaries)

For the purposes of these Sections, three #rooming units# shall be considered the equivalent of one #dwelling unit#.

## 36-31

Section 36-39

## Application of requirements to conversions in C1 or C2 Districts

## C1 C2

In the districts indicated, where such districts are mapped within R1, R2, R3, R4, R5, R6, R7B or R7-1 Districts, the requirements of Section 36-31 (General Provisions) shall not apply to the additional #dwelling units# or #rooming units# created by conversions of any kind on #zoning lots# with less than 5,000 or more square feet of #lot area#, except as otherwise provided in Sections 36-363 (For conversions in C1 or C2 Districts governed by surrounding Residence District bulk regulations) and 73-46 (Waiver of Requirements for Conversions)

## 36-312

## Application of requirements to conversion in C3 or C4

## C3 C4-1 C4-2 C4-3

In the districts indicated, the requirements of Section 36-31 (General Provisions) shall <u>not</u> apply to the additional #dwelling units# or #rooming units# created by conversions <u>of any kind</u> on #zoning lots# with <u>less than</u> 5,000 <del>or more</del> square feet of #lot area#, except as otherwise provided in Sections 36-364 (For conversions in C4 Districts) and 73-46 (Waiver of Requirements for Conversions).

## 36-32

## Requirements Where Individual Parking Facilities Are Provided

C1-1 C1-2 C1-3 C1-4 C1-5 C2-1 C2-2 C2-3 C2-4 C2-5 C3 C4-1 C4-2 C4-3

In the districts indicated, where #group parking facilities# are not provided, the requirements for #accessory# off-street parking spaces are as set forth in this Section.

## 36-321

#### In C1 or C2 Districts governed by surrounding Residence District bulk regulations

C1-1 C1-2 C1-3 C1-4 C1-5 C2-1 C2-2 C2-3 C2-4 C2-5 In the districts indicated, where such districts are mapped within R1, R2, R3, R4, R5, R6 or R7-1 Districts, and where #group parking facilities# are not provided, one #accessory# off-street parking space, open or enclosed, shall be provided for each #dwelling unit#. The provisions of this Section shall not apply to these districts when mapped within R6A, R6B, R7A, R7B or R7X Districts or to #residential buildings developed# or #enlarged# pursuant to the Quality Housing

Program #Quality Housing buildings# in R6 or R7 Districts without a letter suffix.

179

#### 36-33

#### Requirements Where Group Parking Facilities Are Provided

 ${\rm C1~C2~C3~C4~C5~C6~C7~C8}$ 

In the districts indicated, for new #residences developed# under single ownership or control where #group parking facilities# are provided, the number of required #accessory# off-street parking spaces is as set forth in this Section.

#### 36-50

# ADDITIONAL REGULATIONS FOR PERMITTED OR REQUIRED ACCESSORY OFF-STREET PARKING SPACES

\* \* \*

### 36-52

## Size and Location of Spaces

C1 C2 C3 C4 C5 C6 C7 C8

In the districts indicated, all #accessory# off-street parking spaces shall comply with the size and location provisions of this Section.

#### (a) Size of spaces

## **36-521**

Size of spaces

C1 C2 C3 C4 C5 C6 C7 C8

#### (b) Location of parking spaces in certain districts

#### 36-522

Location of parking spaces in certain districts
C1-6A C1-7A C1-8A C1-8X C1-9A C2-6A C2-7A C2-7X C2-8A
C4-2A C4-3A C4-4A C4-4D C4-5A C4-5D C4-5X C4-6A C4-7A
C5-1A C5-2A C6-2A C6-3A C6-3D C6-4A C6-4X
In the districts indicated, and in C1 and C2 Districts mapped within R5D, R6A, R6B, R7A, R7B, R7D, R7X, R8A, R8B, R8X, R9A, R9D, R9X, R10A and R10X Districts, and for #Quality Housing buildings# in C1, C2, C4, C5 and C6
Districts without a letter suffix, all #accessory# off-street parking spaces shall comply with the provisions of this Section.

- #Buildings other than #mixed buildings# <u>(a)</u> #accessory# off-street parking spaces shall not be located between the #street wall# of a #building# and any #street line# that is coincident with the boundary of a #Commercial District# mapped along an entire blockfront. Where a #zoning lot# is bounded by more than one #street line# that is coincident with the boundary of a #Commercial District# mapped along an entire blockfront, this provision need not apply along more than one #street line#.For any blockfront that is entirely within a #Commercial District#, #accessory# offstreet parking spaces shall not be located between the #street wall# of a #building# and its prolongation and any #street line# of such blockfront. Where a #zoning lot# is bounded by more than one such #street line#, this provision shall apply along only one #street line#
- (b) #Mixed buildings#
  For #mixed buildings#, all #accessory# off-street
  parking spaces shall be located only within a
  #building# or in any open area on the #zoning lot#

wall# of the #building# or its prolongation.

that is not between the #street line# and the #street

#### 36-53 Width of Curb Cuts and Location of Access to the

Street C1 C2 C3 C4 C5 C6 C7 C8

## 36-531

## Location of curb cuts in C1 or C2 Districts mapped in R5D Districts

In C1 or C2 Districts mapped within R5D Districts, a minimum distance of 34 feet of uninterrupted curb space shall be provided between all curb cuts constructed after June 29, 2006. Furthermore, no curb cuts shall be permitted on the #wide street# frontage of any #zoning lot# existing on June 29, 2006, with access to a #narrow street#.

#### 36-532 Locati

## Location and width of curb cuts accessing residential parking spaces in certain districts

The provisions of this Section 36-532 shall apply to all curb cuts accessing off-street parking spaces #accessory# to #residences# in C1 and C2 Districts mapped within R1 through R8 Districts, and in all other #commercial districts# where, as set forth in the Tables in Section 34-112 or 35-23, as applicable, the applicable #Residential District# is R3, R4, R5, R6, R7 or R8.

- (a) All such curb cuts shall comply with the provisions of Section 25-631 (Location and width of curb cuts in certain districts), as set forth for the applicable #building#, #building segment# and #residence district#. All #buildings# containing #residences# in C1 and C2 Districts mapped within R1, R2, R3A, R3X, R3-1, R4A, R4-1 and R5A Districts shall comply with the provisions set forth in Section 25-631 for an R3-2 District;
- (b) All such curb cuts shall be prohibited on the #wide street# frontage of any #zoning lot# existing on (the effective date of amendment) with access to a #narrow street#; and
- Where a commercial district with only #narrow street# frontage is mapped along the short end of a #block#, and a #zoning lot# existing on (effective date of amendment) has access to both the short and long ends of such #block#, all such curb cuts shall be prohibited along the #street line# of the

short end of such #block#.

#### 73-46 Waiver of Requirements for Conversions

In R6 or R7-1 Districts, in C1 or C2 Districts mapped within R6 or R7-1 Districts, or in C4-2 or C4-3 Districts, where the number of #accessory# off-street parking spaces required for additional #dwelling units# created by conversions of any kind exceeds the number of spaces which may be waived as of right under the provisions of Sections 25-262 (For conversions), 36-363 (For conversions in C1 or C2 Districts governed by surrounding Residence District bulk regulations) or 36-364 (For conversions in C4 Districts), the Board of Standards and Appeals may waive all or part of the required spaces, provided that the Board finds that there is neither a practical possibility of providing such spaces:

- on the same #zoning lot# because of insufficient (a) #open space# and the prohibitive cost of structural changes necessary to provide the required spaces within the #building#; nor
- on a site located within 1,200 feet of the nearest (b) boundary of the #zoning lot# because all sites within such radius are occupied by substantial improvements.

**Article XII - Special Purpose Districts** Chapter 3 **Special Mixed Use District** 

123-70 PARKING AND LOADING

#### Residential and Community Facility Uses

For #residences# and #community facility uses#, the #accessory# off-street parking and loading regulations of the designated #Residence District#, as set forth in Article II, Chapter 5, shall apply, except that:

(a) the provisions of Section 25-50 (RESTRICTIONS ON LOCATION OF ACCESSORY OFF-STREET PARKING SPACES) shall not apply. In lieu thereof, the provisions of Section 44-30 (RESTRICTIONS ON LOCATION AND USE OF ACCESSORY OFF-STREET PARKING SPACES) shall apply to such #uses#; and in #mixed use buildings#, the provisions of Section 25-60 shall not apply. In lieu thereof, the provisions of Section 44-40 (ADDITIONAL REGULATIONS FOR PERMITTED OR REQUIRED ACCESSORY OFF STREET PARKING SPACES) shall apply to such #uses#. for #buildings# containing #residences# in #Special Mixed Use Districts#, in addition to the applicable #accessory# off-street parking and loading regulations set forth in Article II, Chapter 5, the provisions of Section 44-46 (Accessory Off-Street Parking Spaces in Public Parking Garages), Section 44-47 (Parking Lot Maneuverability and Curb Cut Regulations) and Section 44-48 (Parking Lot Landscaping) shall apply.

#### BOROUGH OF THE BRONX No. 10 PERRY AVENUE HISTORIC DISTRICT N 100193 HKX

IN THE MATTER OF a communication dated December 22, 2009, from the Executive Director of the Landmarks Preservation Commission regarding the landmark designation of the Perry Avenue Historic District, designated by the Landmarks Preservation Commission on December 15, 2009 (List No. 424, LP No. 2339). The district boundaries

property bounded by a line beginning at the intersection of the northwestern curbline of Perry Avenue with a line extending southeasterly from the northeastern property line of 2987 Perry Avenue, northwesterly along said property line to the northwestern property line of 2987 Perry Avenue, southwesterly along said property line and the property lines of 2985 through 2971 Perry Avenue to the southwestern property line of 2971 Perry Avenue, southeasterly along said property line to the northwestern curbline of Perry Avenue, northeasterly along said curbline to the point of the beginning.

YVETTE V. GRUEL, Calendar Officer **City Planning Commission** 22 Reade Street, Room 2E New York, New York 10007 Telephone (212) 720-3370

j14-27

## **COMMUNITY BOARDS**

■ PUBLIC HEARINGS

PUBLIC NOTICE IS HEREBY GIVEN THAT the following matters have been scheduled for public hearing by Community Boards:

## BOROUGH OF BROOKLYN

COMMUNITY BOARD NO. 12 - Monday, January 25, 2010 at 6:00 P.M., 5910 13th Avenue, Brooklyn, NY

## #C 070520ZMK

IN THE MATTER OF an application submitted by Job Tom Gluck pursuant to Sections 197-c and 201 of the New York City Charter for an amendment of the Zoning Map, by establishing within an existing R5 district a C1-3 district property, bounded by 48th Street, 18th Avenue, 49th Street and a line 100 feet northwesterly of 18th Avenue.

## BSA# 325-09-BZ

1362-1364 52nd Street

The application seeks to permit the development of a community facility on the referenced premises.

j19-25

#### **EMPLOYEES' RETIREMENT SYSTEM**

■ INVESTMENT MEETING

Please be advised that the next Investment Meeting of the Board of Trustees of the New York City Employees Retirement System has been scheduled for Tuesday, January 26, 2010 at 9:30 A.M. to be held at the New York City Employees' Retirement System, 335 Adams Street, 22nd Floor Boardroom, Brooklyn, NY 11201-3751.

j19-25

#### ENVIRONMENTAL PROTECTION

■ PUBLIC HEARINGS

NOTICE IS HEREBY GIVEN THAT a Public Hearing will be held at the Department of Environmental Protection Offices at 59-17 Junction Boulevard, 17th Floor Conference Room, Flushing, New York, on February 4, 2010 commencing at  $10:00~\mathrm{A.M.}$  on the following:

IN THE MATTER OF a proposed contract between the Department of Environmental Protection and AECOM/HydroQual, Joint Venture, 605 Third Avenue, New York, New York 10158 for CSO-DRDG: Citywide Dredging Engineering Design Contract Services. The Contract term shall be 72 months from the date of the written notice to proceed. The Contract amount shall be \$20,736,417.95 - Location: Citywide - PIN# 82609WP01142.

A copy of the Contract may be inspected at the Department of Environmental Protection, 59-17 Junction Boulevard, Flushing, New York, 11373, on the 17th Floor Bid Room, on business days from January 22, 2010 to February 4, 2010 between the hours of 9:30 A.M. - 12:00 P.M. and from 1:00 P.M. - 4:00 P.M.

Note: Individuals requesting Sign Language Interpreters should contact Ms. Debra Butlien, Office of the ACCO, 59-17 Junction Boulevard, 17th Floor, Flushing, New York 11373, (718) 595-3423, no later than FIVE(5) BUSINESS DAYS PRIOR TO THE PUBLIC HEARING.

**☞** j22

#### BUREAU OF WATER SUPPLY

■ PUBLIC HEARINGS

NOTICE IS HEREBY GIVEN THAT a Public Hearing will be held at the Department of Environmental Protection Offices at 59-17 Junction Boulevard, 17th Floor Conference Room, Flushing, New York, on February 4, 2010 commencing at 10:00 A.M. on the following:

IN THE MATTER OF a proposed contract between the Department of Environmental Protection and Ulster County Community College, Stone Ridge, New York 12484 for CAT-391: Student Interns in support of FAD Programs. The Contract term shall be four years from the date of the written notice to proceed. The Contract amount shall be \$335,800.00 Location: NYC Watershed Region - PIN# 82610WS00021.

A copy of the Contract may be inspected at the Department of Environmental Protection, 59-17 Junction Boulevard, Flushing, New York, 11373, on the 17th Floor Bid Room, on business days from January 22, 2010 to February 4, 2010 between the hours of 9:30 A.M. - 12:00 P.M. and from 1:00

Pursuant to Section 2-11(c)(3) of the Procurement Policy Board Rules, if DEP does not receive, by January 29, 2010, from any individual a written request to speak at this hearing, then DEP need not conduct this hearing. Written notice should be sent to Ms. Debra Butlien, NYCDEP, 59-17 Junction Blvd., 17th Floor, Flushing, NY 11373 or via email to distribute of the control of to dbutlien@dep.nyc.gov.

Note: Individuals requesting Sign Language Interpreters should contact Ms. Debra Butlien, Office of the ACCO, 59-17 Junction Boulevard, 17th Floor, Flushing, New York 11373, (718) 595-3423, no later than FIVE(5) BUSINESS DAYS PRIOR TO THE PUBLIC HEARING.

**☞** i22

## INDEPENDENT BUDGET OFFICE

**■** MEETING

The New York City Independent Budget Office Advisory Board will hold a meeting on Wednesday, January 27, 2010, beginning at 8:30 A.M., at the offices of the NYC Independent Budget Office, 110 William Street, 14th Floor. There will be an opportunity for the public to address the advisory board during the public portion of the meeting.

### LANDMARKS PRESERVATION COMMISSION

■ PUBLIC HEARINGS

NOTICE IS HEREBY GIVEN that pursuant to the provisions of Title 25, chapter 3 of the Administrative Code of the City of New York (Sections 25-307, 25-308, 25,309, 25-313, 25-318, 25-320) (formerly Chapter 8-A, Sections 207-6.0, 207-7.0, 207-12.0, 207-17.0, and 207-19.0), on Tuesday, **February 02, 2010 at 9:30 A.M.** in the morning of that day, a public hearing will be held in the Conference Room at 1 Centre Street Oth Fleen Persugh of Maphetten with vespect to the Street, 9th Floor, Borough of Manhattan with respect to the following properties and then followed by a public meeting. Any person requiring reasonable accommodation in order to participate in the hearing or attend the meeting should call or write the Landmarks Commission no later than five (5) business days before the hearing or meeting.

CERTIFICATE OF APPROPRIATENESS

BOROUGH OF STATEN ISLAND 10-4370 – Block 15, Lot 53-49 St. Marks Place - St. George Historic District A neo-Romanesque style church building designed by Harding and Gooch and built in 1900-01. Application is to replace face brick on the Carroll Place facade.

CERTIFICATE OF APPROPRIATENESS BOROUGH OF BROOKLYN 10-4968 - Block 45, Lot 7509-72 Front Street, aka 70 Washington Street - DUMBO Historic District

An Industrial neo-Classical style factory building designed by William Higginson and built in 1911. Application is to install

CERTIFICATE OF APPROPRIATENESS BOROUGH OF BROOKLYN 10-2543 -Block 31, Lot 1-201 Water Street - DUMBO Historic District A Daylight Factory style factory building designed by Frank H. Quinby and built in 1913; and a vernacular style factory building built c. 1900. Application is to amend a previous approval to alter ground floor openings and install storefront infill.

CERTIFICATE OF APPROPRIATENESS BOROUGH OF BROOKLYN 10-4512 - Block 252, Lot 60-31 Joralemon Street - Brooklyn Heights Historic District A Greek Revival style house built in 1845. Application is to construct a rear yard addition. Zoned R6.

CERTIFICATE OF APPROPRIATENESS BOROUGH OF BROOKLYN 10-4752 - Block 1059, Lot 64-181 Lincoln Place - Park Slope Historic District A complex of school buildings including the original neo-Jacobean style Berkeley Institute designed by Walker and Morris and built in 1896, and a gymnasium designed by John Burke and built in 1937-38. Application is to construct an addition and a rooftop fence. Zoned R7B.

CERTIFICATE OF APPROPRIATENESS BOROUGH OF BROOKLYN 10-3809 - Block 5032, Lot 9-130 Maple Street - Prospect Lefferts Gardens Historic District

A neo-Renaissance style rowhouse designed by Axel Hedman and built in 1908-1911. Application is construct a rear deck and alter openings.

ADVISORY REPORT BOROUGH OF BROOKLYN 10-5321 - Block 7073, Lot 1-West 16th Street at Reigelmann Boardwalk - The Parachute Jump- Individual Landmark

A structure invented by Commander James H. Strong, engineered by Elwyn E. Seelye & Company, and erected in 1939; and moved to its present site by architect Michael Marlo and engineer Edwin W. Kleinert in 1940-41. Application is to reconstruct the plaza surrounding and beneath the structure.

BINDING REPORT

BOROUGH OF BROOKLYN 10-4985 - Block 7073, Lot 1-West 16th Street at Reigelmann Boardwalk - The Parachute Jump- Individual Landmark

A structure invented by Commander James H. Strong, engineered by Elwyn E. Seelye & Company, and erected in 1939; and moved to its present site by architect Michael Marlo and engineer Edwin W. Kleinert in 1940-41. Application is to install fencing, lighting, bird control, and anti-climbing measures.

CERTIFICATE OF APPROPRIATENESS BOROUGH OF MANHATTAN 10-4370 - Block 41, Lot 15-60 Pine Street - Down Town Association- Individual Landmark

A Romanesque Revival style clubhouse designed by Charles C. Haight, built in 1886-87, and modified with an extension designed by Warren & Wetmore and built in 1910-11. Application is to construct a rooftop addition, infill the nonvisible interior courtyard, alter the Cedar Street façade and areaway to provide barrier-free access, and remove a fire escape. Zoned C5-5.

CERTIFICATE OF APPROPRIATENESS BOROUGH OF MANHATTAN 10-4718 - Block 189, Lot 5-  $\,$ 144 Franklin Street - Tribeca West Historic District A neo-Grec style warehouse building designed by J. Morgan Slade and built in 1882-1883. Application is to modify windows and install a balcony.

CERTIFICATE OF APPROPRIATENESS BOROUGH OF MANHATTAN 10-0515 - Block 189, Lot 7501-

6 Varick Street - Tribeca West Historic District A neo-Grec/Queen Anne style warehouse built in 1881-1882. Application is to establish a master plan governing the future installation of windows.

CERTIFICATE OF APPROPRIATENESS BOROUGH OF MANHATTAN 10-3122 - Block 193, lot 26 -35 Walker Street - Tribeca East Historic District
A building with mid-19th century features originally built as
a house circa 1808. Application is to reconstruct party walls;
construct rooftop additions; install a barrier-free access ramp; install doors; and remove a fire escape. Zoned C6-2A.

CERTIFICATE OF APPROPRIATENESS BOROUGH OF MANHATTAN 10-5026 - Block 515, Lot 15-155 Wooster Street - SoHo-Cast Iron Historic District A Classical Revival style store and loft building designed by George F. Pelham and built in 1897-1898. Application is to install a painted wall sign. Zoned M1-5A.

CERTIFICATE OF APPROPRIATENESS BOROUGH OF MANHATTAN 10-4067 - Block 632, Lot 55-535 Hudson Street - Greenwich Village Historic District An apartment building designed by Samuel Roth and built in 1951-1953. Application is to construct rooftop and rear yard additions. Zoned C1-6.

CERTIFICATE OF APPROPRIATENESS BOROUGH OF MANHATTAN 10-4692 - Block 572, Lot 52-17 West 8th Street - Greenwich Village Historic District A Greek Revival style house built in 1845-46. Application is to alter the facade and install windows and storefront infill.

CERTIFICATE OF APPROPRIATENESS BOROUGH OF MANHATTAN 10-2680 - Block 746, Lot 20-331 West 22nd Street - Chelsea Historic District An Italianate style rowhouse built in 1850. Application is to legalize the installation of window grilles without Landmarks Preservation Commission permits and alterations to the areaway completed in non-compliance with Permit for Minor Work 06-2142.

CERTIFICATE OF APPROPRIATENESS BOROUGH OF MANHATTAN 10-5380 - Block 1260, lot 16-37 West 44th Street - New York Yacht Club-Individual Landmark

A Beaux-Arts style building designed by Warren & Wetmore and built in 1899-1900. Application is to remove cast iron skylights.

CERTIFICATE OF APPROPRIATENESS

BOROUGH OF MANHATTAN 10-3014 - Block 1216, Lot 27-101 West 85th Street - Upper West Side/Central Park West Historic District

A Renaissance Revival style apartment hotel designed by John G. Prague and built in 1889-90. Application is to modify the areaway and install a barrier-free lift.

j20-f2

#### PARKS AND RECREATION

#### JOINT PUBLIC HEARING

NOTICE OF A JOINT PUBLIC HEARING of the Franchise and Concession Review Committee and the New York City Department of Parks and Recreation to be held on Monday, February 8, 2010 at 22 Reade Street, Borough of Manhattan, commencing at 2:30 P.M. relative to:

INTENT TO AWARD as a concession the operation of an outdoor café at the Rotunda, West 79th Street Boat Basin, Riverside Park, Manhattan, New York (Licensed Premises) for one (1) two-year term, commencing upon written notice to proceed, with four (4) one-year renewal options, exercisable at Parks' sole discretion, to Sunny Days in the Park, Inc. (Licensee), whose address is 49 West 64th Street, New York, New York 10023. Compensation to the City will be as follows: in each operating year of the License Agreement, Licensee shall pay the City license fees consisting of the higher of the minimum annual fee (Year 1: \$440,000; Year 2: \$462,000; Optional Year 1: \$485,500; Optional Year 2: \$510,250; Optional Year 3: \$535,750; Optional Year 4: \$562,750) or an annual percentage of gross receipts derived from the operation of the Licensed Premises (Year 1: 13%; Year 2: 13%; Optional Year 1: 14%; Optional Year 2: 14%; Optional Year 3: 14%; Optional Year 4: 14%).

LOCATION: A draft copy of the License Agreement may be reviewed or obtained at no cost, commencing Monday, February 1, 2010 through Monday, February 8, 2010, between the hours of 9:00 A.M. and 5:00 P.M., excluding weekends and holidays at the NYC Department of Parks and Recreation, located at 830 Fifth Avenue, Room 313, New York, NY 10065.

Individuals requesting Sign Language Interpreters should contact the Mayor's Office of Contract Services, Public Hearings Unit, 253 Broadway, 9th Floor, New York, NY 10007, (212) 788-7490, no later than SEVEN (7) BUSINESS

10007, (212) 788-7490, no later than SEVEN (7) BUSINESS DAYS PRIOR TO THE PUBLIC HEARING.

TELECOMMUNICATION DEVICE FOR THE DEAF (TDD)

**☞** j22

### TRANSPORTATION

## ■ PUBLIC HEARINGS

NOTICE IS HEREBY GIVEN, pursuant to law, that the following proposed revocable consents, have been scheduled for a public hearing by the New York City Department of Transportation. The hearing will be held at 55 Water Street, 9th Floor, Room 945 commencing at 2:00 P.M. on Wednesday, January 27, 2010. Interested parties can obtain copies of proposed agreements or request sign-language interpreters (with at least seven days prior notice) at 55 Water Street, 9th Floor SW, New York, NY 10041, or by calling (212) 839-6550.

#1 In the matter of a proposed revocable consent authorizing Bri-Senna Limited to maintain and use a stoop, an areaway and a planted area on the north sidewalk of West 89th Street, west of West End Avenue, in the Borough of Manhattan. The proposed revocable consent is for a term of ten years from July 1, 2010 to June 30, 2020 and provides, among other terms and conditions, for compensation payable to the City according to the following schedule:

For the period July 1, 2010 to June 30, 2025 - 25/4nnum

the maintenance of a security deposit in the sum of \$5,000, and the filing of an insurance policy in the minimum amount of \$250,000/\$1,000,000 for bodily injury and property damage for each occurrence in the aggregate amount of \$100,000

#2 In the matter of a proposed revocable consent authorizing Hospital for Special Surgery to maintain and use a conduit under and across East 71st Street, west of Franklin D. Roosevelt Drive, in the Borough of Manhattan. The proposed revocable consent is for a term of ten years from July 1, 2010 to June 30, 2020 and provides, among other terms and conditions, for compensation payable to the City according to the following schedule:

For the period July 1, 2010 to June 30, 2011 - \$4,618 For the period July 1, 2011 to June 30, 2012 - \$4,757 For the period July 1, 2012 to June 30, 2013 - \$4,896 For the period July 1, 2013 to June 30, 2014 - \$5,035 For the period July 1, 2014 to June 30, 2015 - \$5,174 For the period July 1, 2015 to June 30, 2016 - \$5,313 For the period July 1, 2016 to June 30, 2017 - \$5,459 For the period July 1, 2017 to June 30, 2018 - \$5,591 For the period July 1, 2018 to June 30, 2019 - \$5,730 For the period July 1, 2019 to June 30, 2020 - \$5,869

the maintenance of a security deposit in the sum of \$5,900, and the filing of an insurance policy in the minimum amount of \$250,000/\$1,000,000 for bodily injury and property damage for each occurrence in the aggregate amount of \$100,000.

#3 In the matter of a proposed revocable consent authorizing Tribeca Grand Hotel, Inc. to maintain and use cornices projecting beyond the building lines above the sidewalks of Avenue of the Americas, Church and Walker Streets, in the Borough of Manhattan. The proposed revocable consent is for a term of ten years from July 1, 2010 to June 30, 2020 and provides, among other terms and conditions, for compensation payable to the City according to the following schedule:

```
For the period July 1, 2010 to June 30, 2011 - $47,016 For the period July 1, 2011 to June 30, 2012 - $48,426 For the period July 1, 2012 to June 30, 2013 - $49,836 For the period July 1, 2013 to June 30, 2014 - $51,246 For the period July 1, 2014 to June 30, 2015 - $52,656 For the period July 1, 2015 to June 30, 2016 - $54,066 For the period July 1, 2016 to June 30, 2017 - $55,476 For the period July 1, 2017 to June 30, 2018 - $56,886 For the period July 1, 2018 to June 30, 2019 - $58,296 For the period July 1, 2019 to June 30, 2020 - $59,706
```

the maintenance of a security deposit in the sum of \$44,700, and the filing of an insurance policy in the minimum amount of \$250,000/\$1,000,000 for bodily injury and property damage for each occurrence in the aggregate amount of \$100,000.

#4 In the matter of a proposed revocable consent authorizing Gerald Gehman to maintain and use a fenced-in area on the north sidewalk of East 93rd Street, west of Madison Avenue, in the Borough of Manhattan. The proposed revocable consent is for a term of ten years from July 1, 2009 to June 30, 2019 and provides, among other terms and conditions, for compensation payable to the City according to the following schedule:

For the period July 1, 2009 to June 30, 2019 - \$25/annum

the maintenance of a security deposit in the sum of \$3,000, and the filing of an insurance policy in the minimum amount of \$250,000/\$1,000,000 for bodily injury and property damage for each occurrence in the aggregate amount of \$100,000.

#5 In the matter of a proposed revocable consent authorizing 306 East 86th Street LLC to maintain and use a sidewalk hatch under the south sidewalk of East 86th Street, east of Second Avenue, in the Borough of Manhattan. The proposed revocable consent is for a term of ten years from July 1, 2010 to June 30, 2020 and provides, among other terms and conditions, for compensation payable to the City according to the following schedule:

For the period July 1, 2010 to June 30, 2011 - \$514 For the period July 1, 2011 to June 30, 2012 - \$529 For the period July 1, 2012 to June 30, 2013 - \$544 For the period July 1, 2013 to June 30, 2014 - \$559 For the period July 1, 2014 to June 30, 2015 - \$574 For the period July 1, 2015 to June 30, 2016 - \$589 For the period July 1, 2016 to June 30, 2017 - \$604 For the period July 1, 2017 to June 30, 2018 - \$619 For the period July 1, 2018 to June 30, 2019 - \$634 For the period July 1, 2019 to June 30, 2020 - \$649

the maintenance of a security deposit in the sum of \$1,000, and the filing of an insurance policy in the minimum amount of \$500,000/\$2,000,000 for bodily injury and property damage for each occurrence in the aggregate amount of \$200,000.

#6 In the matter of a proposed revocable consent authorizing Urbivore Worldwide LLC to construct, maintain and use front entry steps on the south sidewalk of West 118th Street, west of Frederick Douglass Boulevard, in the Borough of Manhattan. The proposed revocable consent is for a term of ten years from the Date of Approval by the Mayor and provides among other terms and conditions, for compensation payable to the City according to the following schedule:

From the Date of Approval to June 30, 2010 -  $350/\mathrm{annum}$ 

For the period July 1, 2010 to June 30, 2011 - \$361 For the period July 1, 2011 to June 30, 2012 - \$372 For the period July 1, 2012 to June 30, 2013 - \$383 For the period July 1, 2013 to June 30, 2014 - \$394 For the period July 1, 2014 to June 30, 2015 - \$405 For the period July 1, 2015 to June 30, 2016 - \$416 For the period July 1, 2016 to June 30, 2017 - \$427 For the period July 1, 2017 to June 30, 2018 - \$438 For the period July 1, 2018 to June 30, 2019 - \$449 For the period July 1, 2019 to June 30, 2020 - \$460

the maintenance of a security deposit in the sum of \$3,000, and the filing of an insurance policy in the minimum amount of \$250,000/\$1,000,000 for bodily injury and property damage for each occurrence in the aggregate amount of \$100,000.

#7 In the matter of a proposed revocable consent authorizing 1251 Americas Associates II L.P. and 1221 Avenue Holdings LLC to maintain and use a passageway under and across West 49th Street, west of Avenue of the Americas, in the Borough of Manhattan. The proposed revocable consent is for a term of ten years from July 1, 2010 to June 30, 2020 and provides, among other terms and conditions, for compensation payable to the City according to the following schedule:

For the period July 1, 2010 to June 30, 2011 - \$108,821 For the period July 1, 2011 to June 30, 2012 - \$111,991 For the period July 1, 2012 to June 30, 2013 - \$115,161 For the period July 1, 2013 to June 30, 2014 - \$118,331 For the period July 1, 2014 to June 30, 2015 - \$121,501 For the period July 1, 2015 to June 30, 2016 - \$124,671 For the period July 1, 2016 to June 30, 2017 - \$127,841 For the period July 1, 2017 to June 30, 2018 - \$131,011 For the period July 1, 2018 to June 30, 2019 - \$134,181 For the period July 1, 2019 to June 30, 2020 - \$137,351

the maintenance of a security deposit in the sum of \$137,400, and the filing of an insurance policy in the minimum amount of \$1,250,000/\$5,000,000 for bodily injury and property damage for each occurrence in the aggregate amount of \$1,000,000.

#8 In the matter of a proposed revocable consent authorizing The New York and Presbyterian Hospitals, Inc. to maintain and use a pedestrian tunnel under and across York Avenue, north of East 68th Street, in the Borough of Manhattan. The proposed revocable consent is for a term of ten years from July 1, 2008 to June 30, 2018 and provides, among other terms and conditions, for compensation payable to the City according to the following schedule:

For the period July 1, 2008 to June 30, 2009 - \$26,809 For the period July 1, 2009 to June 30, 2010 - \$27,613 For the period July 1, 2010 to June 30, 2011 - \$28,417 For the period July 1, 2011 to June 30, 2012 - \$29,221 For the period July 1, 2012 to June 30, 2013 - \$30,025 For the period July 1, 2013 to June 30, 2014 - \$30,829 For the period July 1, 2014 to June 30, 2015 - \$31,633

```
For the period July 1, 2015 to June 30, 2016 - \$32,437 For the period July 1, 2016 to June 30, 2017 - \$33,241 For the period July 1, 2017 to June 30, 2018 - \$34,045
```

the maintenance of a security deposit in the sum of \$34,100, and the filing of an insurance policy in the minimum amount of \$1,250,000/\$5,000,000 for bodily injury and property damage for each occurrence in the aggregate amount of \$1,000,000.

#9 In the matter of a proposed revocable consent authorizing J.W. Mays, Inc. to maintain and use a bridge over and across Bond Street, north of Livingston Street, in the Borough of Brooklyn. The proposed revocable consent is for a term of ten years from July 1, 2010 to June 30, 2020 and provides, among other terms and conditions, for compensation payable to the City according to the following schedule:

```
For the period July 1, 2010 to June 30, 2011 - $13,216 For the period July 1, 2011 to June 30, 2012 - $13,601 For the period July 1, 2012 to June 30, 2013 - $13,986 For the period July 1, 2013 to June 30, 2014 - $14,371 For the period July 1, 2014 to June 30, 2015 - $14,756 For the period July 1, 2015 to June 30, 2016 - $15,141 For the period July 1, 2016 to June 30, 2017 - $15,526 For the period July 1, 2017 to June 30, 2018 - $15,911 For the period July 1, 2018 to June 30, 2019 - $16,296 For the period July 1, 2019 to June 30, 2020 - $16,681
```

the maintenance of a security deposit in the sum of \$59,000, and the filing of an insurance policy in the minimum amount of \$1,250,000/\$5,000,000 for bodily injury and property damage for each occurrence in the aggregate amount of \$1,000,000.

**#10** In the matter of a proposed revocable consent authorizing Marina Gafanovich to maintain and use an accessibility ramp and stairs on the north sidewalk of Avenue Z, between East 11th Street and East 12th Street, in the Borough of Brooklyn. The proposed revocable consent is for a term of ten years from July 1, 2009 to June 30, 2019 and provides, among other terms and conditions, for compensation payable to the City according to the following schedule:

For the period July 1, 2009 to June 30, 2019 - 25/annum

the maintenance of a security deposit in the sum of \$1,500, and the filing of an insurance policy in the minimum amount of \$500,000/\$2,000,000 for bodily injury and property damage for each occurrence in the aggregate amount of \$200,000.

#11 In the matter of a proposed revocable consent authorizing Midwood Hall Condominium to construct, maintain and use a fenced-in area, together with a stair and an entrance detail on the south sidewalk of Avenue J, east of Ocean Avenue, in the Borough of Brooklyn. The proposed revocable consent is for a term of ten years from the Date of Approval by the Mayor and provides among other terms and conditions, for compensation payable to the City according to the following schedule:

From the Date of Approval to June 30, 2010 - 1,500/annum

For the period July 1, 2010 to June 30, 2011 - \$1,545 For the period July 1, 2011 to June 30, 2012 - \$1,590 For the period July 1, 2012 to June 30, 2013 - \$1,635 For the period July 1, 2013 to June 30, 2014 - \$1,680 For the period July 1, 2014 to June 30, 2015 - \$1,725 For the period July 1, 2015 to June 30, 2016 - \$1,775 For the period July 1, 2016 to June 30, 2017 - \$1,815 For the period July 1, 2017 to June 30, 2018 - \$1,860 For the period July 1, 2018 to June 30, 2019 - \$1,905 For the period July 1, 2019 to June 30, 2020 - \$1,950

the maintenance of a security deposit in the sum of \$10,000, and the filing of an insurance policy in the minimum amount of \$250,000/\$1,000,000 for bodily injury and property damage for each occurrence in the aggregate amount of \$100,000.

j6-27

## NOTICE

#### COMMUTER VAN SERVICE AUTHORITY APPLICATION Staten Island/Manhattan

NOTICE IS HEREBY GIVEN that the Department of Transportation has received an application for a commuter van service authority. The applicant proposes to operate a van service in the Boroughs of Staten Island and Manhattan. From the Borough of Staten Island bounded on the north by Arthur Kill Road from Bloomingdale Road to Giffords Line, bounded on the east to Giffords Line from Arthur Kill Road to Ambov Road, bounded on the south by Ambov Road from Giffords Line to Bloomingdale Road, bounded on the west by Bloomingdale Road from Ambov Road to Arthur Kill Road to the Borough of Manhattan bounded on the north by Houston Street from Houston Street to South Street, bounded on the south by South Street from Clinton Avenue to Fulton Street, bounded on the west by Fulton Street from South Street to Broadway. The applicant is Red Color Van Service, Inc. They can be reached at 133-56 41st Avenue, 1st Floor, Flushing, NY 11355. The applicant is proposing to use 15 van(s) daily to provide this service 16 hours a day.

There will be a public hearing held on Thursday, February 11, 2010 at the Staten Island Borough Hall, 10 Richmond Terrace, Hearing Room 122, 1st Floor, Staten Island, NY 10301 from 2:00 P.M. - 4:00 P.M. and on February 24, 2010 at the Manhattan Borough President's Office, One Centre Street, 19th Floor South, New York, NY 10007, from 2:00 P.M. - 4:00 P.M. for an opportunity to voice your position on this application. In addition, written comments in support or in opposition to this application may be sent to Ms. Dorothy Szorc at the New York City Department of Transportation Office of Alternative Modes, 55 Water Street, 6th Floor, New York, NY 10041, no later than February 24, 2010. Any written comments received after this date may not be considered. Those opposing the application must clearly specify why the proposed additional van service will not meet present and/or future public convenience and necessity.

## PROPERTY DISPOSITION

#### CITYWIDE ADMINISTRATIVE SERVICES

DIVISION OF MUNICIPAL SUPPLY SERVICES

AUCTION

#### PUBLIC AUCTION SALE NUMBER 10001-P

NOTICE IS HEREBY GIVEN of a bi-weekly public auction of City fleet vehicles consisting of cars, vans, light duty vehicles, trucks, heavy equipment and miscellaneous automotive equipment to be held on Wednesday, February 3, 2010 (SALE NUMBER 10001-P). This auction is held every other Wednesday unless otherwise notified. Viewing is on auction day only from 8:30 A.M. until 9:00 A.M. The auction begins at 9:00 A.M.

LOCATION: 570 Kent Avenue, Brooklyn, NY (in the Brooklyn Navy Yard between Taylor and Clymer Streets).

A listing of vehicles to be offered for sale in the next auction can be viewed on our web site, on the Friday prior to the sale date at: http://www.nyc.gov/autoauction
Terms and Conditions of sale can also be viewed at this site.

For further information, please call (718) 417-2155 or

j19-f3

#### **POLICE**

OWNERS ARE WANTED BY THE PROPERTY CLERK DIVISION OF THE NEW YORK CITY POLICE DEPARTMENT.

The following listed property is in the custody, of the Property Clerk Division without claimants

Recovered, lost, abandoned property, property obtained from prisoners, emotionally disturbed, intoxicated and deceased persons; and property obtained from persons incapable of caring for themselves.

Motor vehicles, boats, bicycles, business machines, cameras, calculating machines, electrical and optical property, furniture, furs, handbags, hardware, jewelry, photographic equipment, radios, robes, sound systems, surgical and musical instruments, tools, wearing apparel, communications equipment, computers, and other miscellaneous articles.

## **INQUIRIES**

Inquiries relating to such property should be made in the Borough concerned, at the following office of the Property Clerk.

## FOR MOTOR VEHICLES

(All Boroughs):

\* College Auto Pound, 129-01 31 Avenue,

College Point, NY 11354, (718) 445-0100 Gowanus Auto Pound, 29th Street and 2nd Avenue, Brooklyn, NY 11212, (718) 832-3852

Erie Basin Auto Pound, 700 Columbia Street, Brooklyn, NY 11231, (718) 246-2029

FOR ALL OTHER PROPERTY

Manhattan - 1 Police Plaza, New York, NY 10038, (212) 374-4925.

Brooklyn - 84th Precinct, 301 Gold Street, Brooklyn, NY 11201, (718) 875-6675. Bronx Property Clerk - 215 East 161 Street,

Bronx, NY 10451, (718) 590-2806. Queens Property Clerk - 47-07 Pearson Place, Long Island City, NY 11101, (718) 433-2678. Staten Island Property Clerk - 1 Edgewater Plaza, Staten Island, NY 10301, (718) 876-8484.

j1-d31

## PROCUREMENT

"The City of New York is committed to achieving excellence in the design and construction of its capital program, and building on the tradition of innovation in architecture and engineering that has contributed to the City's prestige as a global destination. The contracting opportunities for construction/construction services and construction-related services that appear in the individual agency listings below reflect that committment to excellence.'

#### ADMINISTRATION FOR CHILDREN'S **SERVICES**

■ INTENT TO AWARD

Human / Client Service

FOSTER CARE SERVICES - CITYWIDE - Negotiated

Acquisition – DUE 01-27-10 AT 10:00 A.M. PIN# 06810FC10006 - FOSTER CARE SERVICES -

CITYWIDE PIN# 06810FC10001 - FOSTER CARE SERVICES -

CITYWIDE

PIN# 06810FC10008 - FOSTER CARE SERVICES -

CITYWIDE

PIN# 06810FC10012 - FOSTER CARE SERVICES -CITYWIDE

PIN# 06810FC10013 -FOSTER CARE SERVICES -

CITYWIDE PIN# 06810FC10015 - FOSTER CARE SERVICES -

PIN# 06810FC10016 - FOSTER CARE SERVICES -CITYWIDE

PIN# 06810FC10020 - FOSTER CARE SERVICES -CITYWIDE PIN# 06810FC10021 - FOSTER CARE SERVICES -

PIN# 06810FC10022 - FOSTER CARE SERVICES -CITYWIDE PIN# 06810FC10023 - FOSTER CARE SERVICES -

CITYWIDE PIN# 06810FC10024 - FOSTER CARE SERVICES -

PIN# 06810FC10025 - FOSTER CARE SERVICES -

CITYWIDE PIN# 06810FC10026 - FOSTER CARE SERVICES -

CITYWIDE PIN# 06810FC10029 - FOSTER CARE SERVICES -

PIN# 06810FC10031 - FOSTER CARE SERVICES -CITYWIDE PIN# 06810FC10033 - FOSTER CARE SERVICES -

CITYWIDE PIN# 06810FC10034 - FOSTER CARE SERVICES -

PIN# 06810FC10037 - FOSTER CARE SERVICES -

CITYWIDE PIN# 06810FC10039 - FOSTER CARE SERVICES -

CITYWIDE PIN# 06810FC10017 - FOSTER CARE SERVICES -

PIN# 06810FC10004 - FOSTER CARE SERVICES -CITYWIDE

PIN# 06810FC10010 - FOSTER CARE SERVICES -CITYWIDE

PIN# 06810FC10011 - FOSTER CARE SERVICES -CITYWIDE

To enter into negotiation with the twenty four (24) organizations cited below for the provision of Foster Care Services - Citywide.

Cardinal McCloskey Catholic Guardian Society

Catholic Guardian Society

Coalition Hispanic Family Services

Community Counseling and Mediation

**Edwin Gould Services** 

**Episcopal Social Services** Forestdale Inc.

Good Shepherd Services

10. Grahm Windham

11. Harlem Dowling - West Side 12. Heartshare Human Services

13. Inwood House 14. Jewish Child Care

15. Little Flower

16. Lutheran Social Services

17. N.Y. Foundling 18. Ohel Children Family Services

19. Seaman's Society 20. SCO Family of Services

21. Mercyfirst

22. St. Vincent Services

23. The Children Aid Society

24. The Children's Village

In accordance with Section 3-04(b)(2)(iii) of the Procurement Policy Board rules, ACS intends to use the Negotiated Acquisition process to extend the subject contracts' terms to ensure continuity of mandated services. The terms of the Foster Care contracts are projected to be for four (4) months from March 1, 2010 to June 30, 2010. Suppliers may express interest in future procurements by contacting Rafael Asusta at ACS' Child Welfare Services Unit, 150 William street, 9th Floor, NY NY 10038 or by calling (212) 341-3511 between the hours of 10:00 A.M. and 4:00 P.M. on business days.

Use the following address unless otherwise specified in notice, to secure, examine or submit bid/proposal documents, vendor pre-qualification and other forms; specifications/ blueprints; other information; and for opening and reading of

bids at date and time specified above. Administration for Children's Services, 150 William Street, New York, NY 10038. Rafael Asusta (212) 341-3511.

j15-22

## CITY UNIVERSITY

SOLICITATIONS

Goods & Services

ELECTRONIC SIGNAGE - Public Bid - PIN# N000002 -DUE 02-23-10 AT 11:00 A.M. – Note: Bids will only be accepted from vendors who have attended one of the two, or both, mandatory conferences: January 5, 2010 at 10:00 A.M. or February 9, 2010 at 1:00 P.M. The conference on February 9th will be held in Shuster Hall at Gate 4, Room 325. Questions for this project is due no later than February 17, 2010 at 11:00 A.M. Requests for this bid pkge must be faxed to (718) 960-6950.

Use the following address unless otherwise specified in notice, to secure, examine or submit bid/proposal documents, vendor pre-qualification and other forms; specifications/ blueprints; other information; and for opening and reading of bids at date and time specified above.

City University, 250 Bedford Park Blvd., W., Bronx, NY 10468. Noreen Crawford (718) 960-8301.

Construction Related Services

AV EQUIPMENT, ELECTRICAL OUTLETS, AND EAS ALARM INSTALLATION – Competitive Sealed Bids – PIN# CWE CONSTRUCTION BID – DUE 03-03-10 AT 10:00 A.M. – For Worker Education, located at 25 Broadway, 7th Floor. Contractor shall provide and install in Classrooms and Auditorium, (i) switching system and audio and video cables or adapters. (ii) podium and equipment rack. (iii) connectivity at rack plates and inside the podium, (iv) Audio System using existing ceiling mount speakers, (v) cable, supplies and molding, (vi) control system, and (vii) training. All components in classrooms will be connected through the equipment rack. Components for the classrooms will be controlled through smart podiums and Sonic Foundry EX

Use the following address unless otherwise specified in notice, to secure, examine or submit bid/proposal documents, vendor pre-qualification and other forms; specifications/ blueprints; other information; and for opening and reading of bids at date and time specified above. City University, 160 Convent Avenue, Wingate Hall 112, New York, NY 10031. Mario Crescenzo (212) 650-5250.

#### **CITYWIDE ADMINISTRATIVE SERVICES**

#### DIVISION OF MUNICIPAL SUPPLY SERVICES

SOLICITATIONS

Goods

Sealed Bids – PIN# 8571000405 – DUE 02-18-10 AT 10:30 A.M. GRP: FOR K.E.W. PRESSURE WASHER - Competitive

● GRP: MOTOROLA; RADIOS – Competitive Sealed Bids – PIN# 8571000409 – DUE 02-19-10 AT 10:30 A.M. 
● PRINTED ELECTION SUPPLIES – Competitive Sealed Bids – PIN# 8570801009 – DUE 02-11-10 AT 10:30

● VEHICLES, HYBRID - NYPD - Competitive Sealed Bids - PIN# 8571000582 - DUE 02-10-10 AT 10:30 A.M. Request via fax (212) 669-7603.

 $\it Use the following address unless otherwise specified in$ notice, to secure, examine or submit bid/proposal documents, vendor pre-qualification and other forms; specifications/ blueprints; other information; and for opening and reading of

bids at date and time specified above.  $Department\ of\ Citywide\ Administrative\ Services$ 1 Centre Street, 18th Floor, New York, NY 10007. Anna Wong (212) 669-8610, dcasdmssbids@dcas.nyc.gov

**☞** j22

#### ■ VENDOR LISTS

ACCEPTABLE BRAND LIST - In accordance with PPB Rules, Section 2-05(c)(3), the following is a list of all food items for which an Acceptable Brands List has been

Mix, Biscuit - AB-14-1:92
Mix, Bran Muffin - AB-14-2:91
Mix, Corn Muffin - AB-14-5:91
Mix, Pie Crust - AB-14-9:91
Mixes, Cake - AB-14-11:92A
Mix Egg Nog - AB-14-10:92

Mixes, Cake - AB-14-11:92A
 Mix, Egg Nog - AB-14-19:93
 Canned Beef Stew - AB-14-25:97
 Canned Ham Shanks - AB-14-28:91
 Canned Corned Beef Hash - AB-14-26:94
 Canned Boned Chicken - AB-14-27:91
 Canned Corned Beef - AB-14-30:91

11. Canned Corned Beef - AB-14-30:91
12. Canned Ham, Cured - AB-14-29:91
13. Complete Horse Feed Pellets - AB-15-1:92
14. Canned Soups - AB-14-10:92D
15. Infant Formula, Ready to Feed - AB-16-1:93
16. Spices - AB-14-12:95
17. Soy Sauce - AB-14-03:94

18. Worcestershire Sauce - AB-14-04:94

Application for inclusion on the above enumerated Acceptable Brand Lists for foods shall be made in writing and addressed to: Purchase Director, Food Unit, Department of Citywide Administrative Services, Division of Municipal Supply Services, 1 Centre Street, 18th Floor, New York, NY 10007. (212) 669-4207.

jv17-j4

#### EQUIPMENT FOR DEPARTMENT OF SANITATION -In accordance with PPB Rules, Section 2.05(c)(3), an

acceptable brands list will be established for the following equipment for the Department of Sanitation:

A. Collection Truck Bodies

B. Collection Truck Cab Chassis

C. Major Component Parts (Engine, Transmission, etc.)

Applications for consideration of equipment products for inclusion on the acceptable brands list are available from: Vendor Relations, Department of Citywide Administrative Services, Division of Municipal Supply Services, 1 Centre Street, 18th Floor, New York, NY 10007. (212) 669-8610.

jy17-j4

### OPEN SPACE FURNITURE SYSTEMS - CITYWIDE – ${\rm In}$ accordance with PPB Rules, Section 2.05(c)(3), an Acceptable

Brands List, #AB-17W-1:99, has been established for open space furniture systems.

Application for consideration of product for inclusion on this acceptable brands list shall be made in writing and addressed to: Vendor Relations, Department of Citywide Administrative Services, Division of Municipal Supply Services, 1 Centre Street, 18th Floor, New York, NY 10007, (212) 669-8610.

iv17-i4

## **DESIGN & CONSTRUCTION**

AWARDS

Construction / Construction Services

ARCHITECTURAL, ENGINEERING AND CONSTRUCTION RELATED SERVICES – Renewal – PIN# 8502006VP0013P – AMT: \$2,000,000.00 – TO: Greenman-Pedersen, Inc., 400 Rella Boulevard, Suite 207, Montebello, NY 10901.

## CONTRACT SECTION

Construction / Construction Services

**ELMHURST NEW BRANCH LIBRARY** – Competitive Sealed Bids - PIN# 8502010LQ0002C - DUE 03-03-10 AT 2:00 P.M. – PROJECT NO.: LQQ122-1E2-R

Contract documents will not be sold after Tuesday February 16, 2010. There will be a Mandatory Pre-Bid Conference on,

SOLICITATIONS

Wednesday February 17, 2010 at 10:00 A.M. at the Elmhurst Branch Library located at 86-01 Broadway, Queens, NY 11373.

#### SPECIAL EXPERIENCE REQUIREMENTS

Bid documents are available at: http://www.nyc.gov/ddc

This Bid Solicitation includes M/WBE Participation goals for subcontracted work. For the M/WBE Goals, Please visit our

website at www.ddc.nyc.gov/buildnyc See "Bid Opportunities". For more Information about M/WBE Certification, please call 311 or go to ww.nyc.gov/getcertified

Apprenticeship Requirements Apply to this Contract.

NOTICE TO BIDDERS: This contract is part of a Multi-Agency Pilot Program in which the City's Standard Construction Contract provisions concerning Delay Damages have been revised altering the allocation of the risk of project delays, to allow contractors appropriate compensation for certain delays that are reasonably considered to be the City's responsibility.

Vendor Source ID #: 66061.

Use the following address unless otherwise specified in notice, to secure, examine or submit bid/proposal documents, vendor pre-qualification and other forms; specifications/ blueprints; other information; and for opening and reading of bids at date and time specified above. Bid documents deposit \$35.00 per set. Company check or money order. No cash accepted. Late bids will not be accepted. Department of Design and Construction

30-30 Thomson Avenue, 1st Floor, Long Island City, NY 11101. Ben Perrone (718) 391-2614.

**☞** j22

**WATER MAIN INSTALLATION** – Competitive Sealed Bids – PIN# 8502010WM0006C – DUE 02-18-10 AT 11:00 A.M. – PROJECT NO.: QED1010. For new building construction and for improvement to the City's Water Main Distribution System and Fire Protection in various locations, Queens, Manhattan, and The Bronx.

Bid documents are available at: http://www.nyc.gov/buildnyc

This bid solicitation includes M/WBE participation goal(s) for subcontracted work. For the M/WBE goals, please visit our website at www.nyc.gov/buildnyc see "Bid Opportunities." For more information about M/WBE certification, please call 311 or go to www.nyc.gov/getcertified. Experience Requirements. Apprenticeship participation requirements apply to this contract. Vendor Source ID#: 66016.

Use the following address unless otherwise specified in notice, to secure, examine or submit bid/proposal documents, vendor pre-qualification and other forms; specifications/ blueprints; other information; and for opening and reading of sids at date and time specified above. Bid document deposit \$35.00 per set. Company check or money order only. No cash accepted. Late bids will not be accepted.

Department of Design and Construction
30-30 Thomson Avenue, 1st Floor, Long Island City, NY

11101. Ben Perrone (718) 391-2614.

**☞** j22

## EMPLOYEES' RETIREMENT SYSTEM

## ■ AWARDS

Human/Client Service

CONSULTANT SERVICES - Cooperative Purchasing -PIN# 00901152010 – AMT: \$120,000.00 – TO: Sharp Decision, 55 W. 39th Street, 4th Floor, NY, NY 10018.

**☞** j22

### **HEALTH AND HOSPITALS** CORPORATION

The New York City Health and Hospitals Corporation is regularly soliciting bids for supplies and equipment at its Central Purchasing Offices, 346 Broadway, New York City, Room 516, for its Hospitals and Diagnostic and Treatment Centers. All interested parties are welcome to review the bids that are posted in Room 516 weekdays between 9:00 a.m. and 4:30 p.m. For information regarding bids and the bidding process, please call (212) 442-3863.

j1-d31

## ■ SOLICITATIONS

Goods

Sealed Bids – PIN# 121110087 DUE 02-09-10 AT 3:00 P.M.

Use the following address unless otherwise specified in notice, to secure, examine or submit bid/proposal documents, vendor pre-qualification and other forms; specifications/blueprints; other information; and for opening and reading of bids at date and time specified above. Bellevue Hospital Center, Purchasing, 462 First Avenue, Room# 12 East 34, New York, NY 10016. Ezzat Saad (212) 562-2017, ezzat.saad@nychhc.org

**☞** j22

## MATERIALS MANAGEMENT

SOLICITATIONS

Goods & Services

PROVIDE AND INSTALL PARTITION IN THE MEN'S AND WOMEN'S BATHROOMS - Competitive Sealed Bids – PIN# 030-0016 – DUE 02-04-10 AT 10:00 A.M. – For a project located at Bellevue Hospital, 5th Floor.

Use the following address unless otherwise specified in notice, to secure, examine or submit bid/proposal documents, vendor pre-qualification and other forms; specifications/ blueprints; other information; and for opening and reading of bids at date and time specified above.

Health and Hospitals Corporation, 346 Broadway, 5th Floor, Room 516, New York, NY 10013-3990.

Sherry Lloyd (212) 442-3863, sherry.lloyd@nychhc.org

#### **HOMELESS SERVICES**

#### OFFICE OF CONTRACTS AND PROCUREMENT

**■ SOLICITATIONS** 

Human / Client Service

CORRECTION: TRANSITIONAL RESIDENCES FOR HOMELESS/ DROP-IN CENTERS – Competitive Sealed Proposals – Judgment required in evaluating proposals - PIN# 071-00S-003-262Z – DUE 06-27-11 AT 10:00 A.M. – CORRECTION: The Department of Homeless Services is soliciting proposals from organizations interested in developing and operating transitional residences for homeless adults and families including the Neighborhood Based Cluster Residence and drop-in centers for adults. This is an open-ended solicitation; there is no due date for

Use the following address unless otherwise specified in notice, to secure, examine or submit bid/proposal documents, vendor pre-qualification and other forms; specifications/ blueprints; other information; and for opening and reading of bids at date and time specified above.

Department of Homeless Services, 33 Beaver Street
13th Floor, New York, NY 10004. Marta Zmoira (212) 361-0888, mzmoira@dhs.nyc.gov

j6-20

#### **HOUSING PRESERVATION &** DEVELOPMENT

■ AWARDS

Services (Other Than Human Services)

## PROPRIETARY SOFTWARE SUPPORT AGREEMENT - Sole Source - Available only from a single source -

PIN# 806091000706 - AMT: \$154,968.00 - TO: Emphasys Computer Solutions, Inc. dba Emphasys Software, 8550 NW 33rd Street, Suite 200, Doral, FL 33122.

### JUVENILE JUSTICE

■ SOLICITATIONS

Human / Client Service

## PROVISION OF NON-SECURE DETENTION GROUP

**HOMES** – Negotiated Acquisition – Judgment required in evaluating proposals - PIN# 13010DJJ000 – DUE 06-30-11 AT 2:00 P.M. - The Department of Juvenile Justice is soliciting applications from organizations interested in operating non-secure detention group homes in New York City. This is an open-ended solicitation; applications will be accepted on a rolling basis until 2:00 P.M. on 6/30/11.

Use the following address unless otherwise specified in notice, to secure, examine or submit bid/proposal documents, vendor pre-qualification and other forms; specifications/ blueprints; other information; and for opening and reading of bids at date and time specified above.

Department of Juvenile Justice, 110 William Street
14th Floor, New York, NY 10038.

Chuma Uwechia (212) 442-7716, cuwechia@djj.

jy1-d16

<u>(b)</u>

## PARKS AND RECREATION

REVENUE AND CONCESSIONS

■ SOLICITATIONS

Services (Other Than Human Services)

DEVELOPMENT OF A CHILDREN'S AMUSEMENT VENUE, INCLUDING THE RENOVATION AND OPERATION OF THE FOREST PARK CAROUSEL
AND SNACK BAR – Competitive Sealed Proposals –
Judgment required in evaluating proposals PIN# Q15-B-CL-SB – DUE 03-03-10 AT 3:00 P.M. – In Forest

Park, Queens, NY.
There will be a recommended on-site proposer meeting and site tour on Thursday, January 28 at 11:00 A.M. We will be meeting at the concession site, which is located at the Woodhaven Blvd., entrance to the park. You may park in the parking lot next to the band shell. We will be meeting at the entrance to the concession premises. If you are considering responding to this RFP, please make every effort to attend this recommended meeting and site tour.

TELECOMMUNICATION DEVICE FOR THE DEAF (TDD)

Parks and Recreation, The Arsenal-Central Park Evan George (212) 360-1397, evan.george@parks.nyc.gov

j20-f2

## TRANSPORTATION

■ INTENT TO AWARD

Goods & Services

**HYBRID BLACK CAR PROGRAM** – Government to Government – PIN# 84110BXPS480 – DUE 02-04-10 AT 5:00 - Pursuant to Section 3-13 of the PPB Rules, DOT, Division of Planning and Sustainability, intends to enter into an Agreement with the New York State Energy Research and Development Authority for program management services in connection with the Black Car Hybrid Rebate Program, which seeks to accelerate the use of hybrid vehicle technology in the City's "Black Car" limousine industry. The DOT has determined to use this procurement method because NYSERDA is co-sponsor of the rebate program in conjunction with DOT. Qualified suppliers that wish to express their interest in providing such services in the future are invited to submit expressions of interest.

Use the following address unless otherwise specified in notice, to secure, examine or submit bid/proposal documents, vendor pre-qualification and other forms; specifications/ blueprints; other information; and for opening and reading of bids at date and time specified above. Department of Transportation, Vincent Pullo, Agency Chief Contracting Officer, 55 Water Street, 8th Floor, NY, NY 10041, or email vpullo@dot.nyc.gov

**AGENCY RULES** 

#### **BUILDINGS**

NOTICE

# NOTICE OF OPPORTUNITY TO COMMENT ON PROPOSED RULE 310-01 RELATING TO CLASSIFICATIONS OF STUDENT APARTMENTS.

NOTICE IS HEREBY GIVEN pursuant to the authority vested in the Commissioner of Buildings by section 643 of the New York City Charter, and in accordance with section 1043 of the Charter, that the Department of Buildings proposes to add a new Chapter 300 and a new section 310-01 to Title 1 of the Official Compilation of the Rules of the City of New York. Matter underlined is new.

A public hearing on the proposed rule will be held at the Executive Offices of the Department of Buildings, 280 Broadway, 6th Floor Training Room New York, New York on March 1, 2010 at 10:00 A.M. Written comments regarding the proposed rule may be submitted to John Lee, Senior Architect, New York City Department of Buildings, 280 Broadway, New York, New York 10007, on or before March 1,

Written comments and an audio tape of oral comments received at the hearing will be available for public inspection, within a reasonable time after receipt, between the hours of 9:00 A.M. and 5:00 P.M. at the Office of Technical Affairs, Department of Buildings.

Persons who request that a sign language interpreter or other form of reasonable accommodation for a disability be provided at the hearing are asked to notify Mr. Lee at the foregoing address by February 5, 2010.

This rule was not included in the agency's regulatory agenda because it was not anticipated at the time the agenda was  $\,$ 

Title 1 of the Rules of the City of New York is amended by adding a new Chapter 300 and a new Section 310-01 to read as follows:

Chapter 300 **Use and Occupancy Classification** 

## § 310-01 Student apartments.

Scope. This rule establishes criteria for determining when dwelling units are classified as student apartments and when the fire safety provisions of Chapter BC 9 are applicable to such apartments. Student apartments shall not include buildings or portions thereof classified or recorded as a dormitory pursuant to Chapter 3 of the 2008 <u>(a)</u>

Building Code or Subchapter 3 of Chapter 1 of Title 27 of the 1968 Building Code.

References. See section BC 310.2 (definitions of: apartment; apartment, student; family); section BC 907.2.9.1; housing maintenance code 27-2004(a)(4) (definition of family).

Classification as student apartments. Student

<u>(c)</u> apartment shall mean any apartment occupied or arranged to be occupied by students enrolled at a single accredited college or university and maintaining a common household pursuant to a lease, sublease, or occupancy agreement directly with such college or university, provided however, that the occupancy by fewer than four such students maintaining a common household and who are enrolled in a graduate program, a professional post-graduate program, or a continuing education postgraduate program, or a consiming education program intended for adult learners beyond traditional undergraduate university or college age shall not be deemed a student apartment.

(1) Definition of "family" under the New York City Zoning Resolution. Where the Zoning Resolution limits the use of a building to either a one-family or two-

building to either a one-family or two-family residence, the number of occupants in such residence occupied as a student apartment shall be limited to four unrelated persons in accordance with the definition of "family" in Section 12-10 of

the Zoning Resolution.

Applicability of fire safety requirements. <u>(d)</u> Apartments converted to student apartment use on or after July 1, 2009. An apartment first occupied as a student apartment on or after July 1, requirements:

where required by section 907.2.9.1, a fire alarm system complying with such section shall be installed;

the entire structure in which the dwelling unit is located shall be fully sprinklered, provided <u>(ii)</u> however, that a building previously approved as fully sprinklered in accordance with the laws in effect prior to July 1, 2009 shall suffice as fully sprinklered;

such occupancy shall not exceed the maximum occupancy contained in section 27-2075(a) of the New York city housing maintenance code; <u>(iii)</u>

prior to commencement of such (iv)occupancy, and on an annual basis thereafter, such college or university shall submit a fire safety and evacuation plan for such dwelling units and other student apartments in the building that contains fire safety and evacuation procedures acceptable to the fire commissioner and is in compliance with any rules promulgated by the fire

commissioner; and the dwelling unit shall comply (<u>v</u>) with additional occupancy and

<u>(3)</u>

**(2)** 

construction requirements as may be established by rule by the housing preservation and development commissioner; and an application for construction (vi) document approval shall be submitted to the department indicating the dwelling unit numbers to be converted to student apartments within the job description of such application, regardless of whether or not any construction activity will occur. A permit shall be issued and the project signed off prior to use as student apartments.

Apartments converted to student apartment use prior to July 1, 2009. The occupancy of an apartment first occupied as student apartment prior to July 1, 2009 may be continued without triggering the requirements of paragraph (1) of subdivision (d) of this section,

provided that:  $\underline{\text{the occupancy of such}}$ apartment is limited to no more than three students maintaining a common household; and

such apartment is thereafter occupied as a student

FUEL/OIL

apartment, although not necessarily by the same students, provided that such student apartment is not vacant for a period in excess of 12 months.

Summary chart. The chart in Figure 1 summarizes the applicability of fire safety requirements, but is not intended to supersede the text of paragraphs (1) and (2) of subdivision (d) of this section.

#### Figure 1 Summary chart of fire safety requirements

		Pre-2008-code buildi	2008-code buildings	
		Unit converted to student apartment prior to July 1, 2009	Units converted to student apartments on or after July 1, 2009	Units created or converted to student apartments
ADDIATE	1 to 3 students in the apartment	Requirements of §310-01 (d)(1) are not applicable	Requirements of §310- 01 (d)(1) are applicable	Requirements of §310- 01 (d)(1) are applicable
UNDERGRADUATE	4 to 7 students in the apartment	Requirements of §310-01 (d)(1) are applicable	Requirements of §310- 01 (d)(1) are applicable	Requirements of §310- 01 (d)(1) are applicable
ADUATE	1 to 3 students in the apartment	Not deemed a student apartment	Not deemed a student apartment	Not deemed a student apartment
POST-GRADUATE	4 to 7 students in the apartment	Requirements of §310-01 (d)(1) are applicable	Requirements of §310- 01 (d)(1) are applicable	Requirements of §310- 01 (d)(1) are applicable

Certificate of occupancy. An amended certificate <u>(e)</u> of occupancy need not be obtained in order to

Records. The college or university shall maintain records at the building that contains any student apartment, identifying the unit numbers of student <u>(f)</u> apartments, the maximum number of students housed in each such unit, whether the students are

noused in each such unit, whether the students are post-graduate or are permitted to be undergraduate, and where applicable, whether the apartment was first occupied as a student apartment prior to July 1, 2009. Such records shall be available for inspection by the department, the fire department, and the department of housing preservation and development. The college or university may be required to produce further university may be required to produce further records to substantiate compliance with this

occupy an otherwise lawful apartment for use as a

STATEMENT OF BASIS AND PURPOSE

The foregoing rule is proposed pursuant to the authority of the Commissioner of Buildings under Sections 643 and 1043(a) of the New York City Charter. The proposed rule clarifies the fire safety requirements of the 2008 Building Code for student apartments and establishes when such requirements apply to dwelling units that were first occupied as student apartments prior to the effective date of the Construction Codes. The fire safety requirements clarified by this rule also include the requirement that student apartments only be located in buildings equipped throughout with automatic sprinkler protection. The rule also serves to establish that the sharing of an apartment by up to three post-graduate students is not a student apartment.

CHANGE

PRICE

**☞** i22

## SPECIAL MATERIALS

(ii)

### CITYWIDE ADMINISTRATIVE SERVICES

ITEM

DIVISION OF MUNICIPAL SUPPLY SERVICES

**NOTICE** 

CONTRACT

#### OFFICIAL FUEL PRICE SCHEDULE NO. 6401 FUEL OIL AND KEROSENE

VENDOR

CONTRACT NO.	ITEM NO.	FUEL/OIL TYPE	VENDOR		CHANGE	PRICE EFF. 1/18/2010		
2887105	2.0	#1DULS	MANH	SPRAGUE ENERGY CORP	0919 GAL.	2.6160 GAL. 2.6160 GAL.		
2887105	3.0	#1DULS	BRONX	SPRAGUE ENERGY CORP	0919 GAL.	2.6160 GAL.		
2887105 2887105	4.0 5.0	#1DULS #1DULS	BROOKLYN QUEENS	SPRAGUE ENERGY CORP SPRAGUE ENERGY CORP	0919 GAL. 0919 GAL.	2.6510 GAL. 2.6510 GAL.		
2887105	6.0	#1DULS	S.I.	SPRAGUE ENERGY CORP	0919 GAL.	2.7160 GAL.		
2887105	7.0	#1DULS	P/U	SPRAGUE ENERGY CORP	0919 GAL.	2.5278 GAL.		
2887086	3.0	#1DULSB20	CITY WIDE BY TW	SPRAGUE ENERGY CORP	1118 GAL.	2.5435 GAL.		
2887086 2887086	7.0 1.0	#1DULSB20 #1DULSB5	P/U CITY WIDE BY TW	SPRAGUE ENERGY CORP SPRAGUE ENERGY CORP	1118 GAL. 0968 GAL.	2.4738 GAL. 2.5364 GAL.		
2887086	5.0	#1DULSB5	P/U	SPRAGUE ENERGY CORP	0968 GAL.	2.4544 GAL.		
3087064	1.0	#1DULSB50	CITY WIDE BY TW	METRO FUEL OIL CORP.	1416 GAL.	3.0612 GAL.		
2887052	1.0	#2	MANH	RAPID PETROLEUM	0927 GAL.	2.1718 GAL.		
2887052 2887052	4.0 7.0	#2 #2	BRONX BROOKLYN	RAPID PETROLEUM RAPID PETROLEUM	0926 GAL. 0927 GAL.	2.1716 GAL. 2.1612 GAL.		
2887052	13.0	#2	S.I.	RAPID PETROLEUM	0926 GAL.	2.2047 GAL.		
2887053	10.0	#2	QUEENS	METRO FUEL OIL CORP.	0927 GAL.	2.1945 GAL.		
2887169	1.0	#2B5	CITY WIDE BY TW	METRO FUEL OIL CORP.	0976 GAL.	2.5661 GAL.		
2887105 2887106	8.0 9.0	#2DHS #2DHS	BARGE M.T.F. 111 BARGE WI	SPRAGUE ENERGY CORP METRO FUEL OIL CORP.	0927 GAL. 0927 GAL.	2.4473 GAL. 2.3587 GAL.		
2887301	1.0	#2DLS	BARGE ST. GEORGE	METRO FUEL OIL CORP.	0905 GAL.	2.4433 GAL.		
2887301	3.0	#2DLS	P/U	METRO FUEL OIL CORP.	0905 GAL.	2.3061 GAL.		
2887302	4.0	#2DLS	CITY WIDE BY TW	SPRAGUE ENERGY CORP.	0905 GAL.	2.4278 GAL.		
2887105 2887105	1.0 1.1	#2DULS #2DULS	CITY WIDE BY TW P/U	SPRAGUE ENERGY CORP SPRAGUE ENERGY CORP.	0917 GAL. 0917 GAL.	2.2719 GAL. 2.2369 GAL.		
2887301	2.0	#2DULS	BARGE ST. GEORGE	METRO FUEL OIL CORP.	0917 GAL.	2.3516 GAL.		
2887086	4.0	#2DULSB20	CITY WIDE BY TW	SPRAGUE ENERGY CORP	1116 GAL.	2.3569 GAL.		
2887087	8.0	#2DULSB20	P/U	METRO FUEL OIL CORP.	1116 GAL.	2.7077 GAL.		
2887086 2887105	$\frac{2.0}{10.0}$	#2DULSB5 #2DULSB5	CITY WIDE BY TW BARGE ST. GEORGE	SPRAGUE ENERGY CORP SPRAGUE ENERGY CORP	0966 GAL. 0966 GAL.	2.3174 GAL. 2.8527 GAL.		
2887159	6.0	#2DULSB5	P/U	METRO FUEL OIL CORP.	0966 GAL.	2.3651 GAL.		
3087065	2.0	#2DULSB50	CITY WIDE BY TW	SPRAGUE ENERGY CORP.	1414 GAL.	2.8508 GAL.		
2887274 2887052	$7.0 \\ 2.0$	#2DULSDISP #4	DISPENSED MANH	SPRAGUE ENERGY CORP. RAPID PETROLEUM	0917 GAL. 0711 GAL.	2.5988 GAL.		
2887052 2887052	2.0 5.0	#4 #4	BRONX	RAPID PETROLEUM RAPID PETROLEUM	0711 GAL. 0711 GAL.	2.0465 GAL. 2.0499 GAL.		
2887052	8.0	#4	BROOKLYN	RAPID PETROLEUM	0711 GAL.	2.0607 GAL.		
2887052	14.0	#4	S.I.	RAPID PETROLEUM	0711 GAL.	2.0937 GAL.		
2887053 2887052	11.0 3.0	#4 #6	QUEENS MANH	METRO FUEL OIL CORP. RAPID PETROLEUM	0711 GAL. 0567 GAL.	2.0655 GAL. 1.9785 GAL.		
2887052	6.0	#6	BRONX	RAPID PETROLEUM	0567 GAL.	1.9785 GAL.		
2887052	9.0	#6	BROOKLYN	RAPID PETROLEUM	0567 GAL.	1.9935 GAL.		
2887052	15.0	#6	S.I.	RAPID PETROLEUM	0567 GAL.	2.0295 GAL.		
2887054 2787347	$12.0 \\ 1.0$	#6 JETA	QUEENS FLOYD BENNETT	CASTLE OIL CORPORATION SPRAGUE ENERGY CORP	0567 GAL. 0720 GAL.	1.9976 GAL. 2.9039 GAL.		
2101011	1.0	91111			0120 GIII.	2.5005 G/IL.		
			OFFICIAL FUEL PRICE SCHEDU FUEL OIL, PRIME AND ST					
CONTRACT	ITEM	FUEL/OIL	VENDOR		CHANGE	PRICE		
NO.	NO.	TYPE	36.3777	DA GUDIG DANDON		EFF. 1/18/2010		
2787117 2787117	$\frac{1.0}{79.0}$	#2 #2	MANH BRONX	PACIFIC ENERGY PACIFIC ENERGY	0927 GAL. 0927 GAL.	2.2511 GAL. 2.2511 GAL.		
2787117	157.0	#2 #2	QNS., BROOKLYN & S.I.	PACIFIC ENERGY	0927 GAL. 0927 GAL.	2.2511 GAL. 2.2501 GAL.		
2787118	235.0	#4	CITY WIDE BY TW	EAST COAST PETROLEUM	0711 GAL.	2.2386 GAL.		
2787118	236.0	#6	CITY WIDE BY TW	EAST COAST PETROLEUM	0567 GAL.	2.2236 GAL.		
	OFFICIAL FUEL PRICE SCHEDULE NO. 6403 FUEL OIL AND REPAIRS							
CONTRACT	ITEM	FUEL/OIL TYPE	VENDOR		CHANGE	PRICE		
<b>NO.</b> 2787112	<b>NO.</b> 1.0	#2	MANH	SJ FUEL CO. INC.	0927 GAL.	<b>EFF. 1/18/2010</b> 2.1291 GAL.		
2787113	79.0	#2	BRONX	PACIFIC ENERGY	0927 GAL.	2.0737 GAL.		
2787114	157.0	#2	QNS., BROOKLYN & S.I. CITY WIDE BY TW	NU WAY FUEL OIL	0927 GAL.	2.2447 GAL.		
2787115	234.0	#4	CITY WIDE BY TW	EAST COAST PETROLEUM	0711 GAL.	2.1946 GAL.		
OFFICIAL FUEL PRICE SCHEDULE NO. 6404 GASOLINE								
CONTRACT	ITEM	FUEL/OIL	VENDOR		CHANGE	PRICE		
<b>NO.</b> 2687312	<b>NO.</b> 1.0	<b>TYPE</b> E70	CITY WIDE BY TW	SPRAGUE ENERGY CORP.	0910 GAL.	<b>EFF. 1/18/2010</b> 2.3709 GAL.		
2787192	7.0	PREM	CITY WIDE BY TW	METRO TERMINALS	0623 GAL.	2.3184 GAL.		
2887274	6.0	PREM	CITY WIDE BY VEHICLE	SPRAGUE ENERGY CORP.	0623 GAL.	2.5519 GAL.		
$2787192 \\ 2887274$	$\frac{1.0}{1.0}$	U.L. U.L.	CITY WIDE BY TW MANH P/U BY VEHICLE	METRO TERMINALS SPRAGUE ENERGY CORP.	0532 GAL. 0532 GAL.	2.1884 GAL. 2.5595 GAL.		
2887274	$\frac{1.0}{2.0}$	U.L.	BX P/U BY VEHICLE	SPRAGUE ENERGY CORP.	0532 GAL.	2.4595 GAL.		
2887274	3.0	U.L.	BR P/U BY VEHICLE	SPRAGUE ENERGY CORP.	0532 GAL.	2.4595 GAL.		
2887274	4.0 5.0	U.L. U.L.	QNS P/U BY VEHICLE S.I. P/U BY VEHICLE	SPRAGUE ENERGY CORP. SPRAGUE ENERGY CORP.	0532 GAL. 0532 GAL.	2.4595 GAL. 2.4595 GAL.		
2887274	5.0	U.L.	S.I. F/U DI VERIULE	STRAGUE ENERGY CORP.	055Z GAL.	2.4090 GAL.		
						<b>☞</b> j22		