## New York City Department of Environmental Protection

### **Bureau of Water Supply**

Filtration Avoidance 6.1 Project Activities For the period April 1, 2013 through September 30, 2013

#### October 2013

Prepared in accordance with the November 2007 EPA Filtration Avoidance Determination



Dave Warne Assistant Commissioner Bureau of Water Supply

Prepared by: Brenda Drake and Jon Hairabedian Regulatory & Engineering Programs

Bureau of Water Supply

# **Table of Contents, Part 6.1.1**

1. Introduction	1
2. DEP Organization and Responsibilities	1
3. Specific Watershed Activities	3
3.1. Pesticide/Herbicide Permits	3
3.2. SEQRA	
3.2.1. West of Hudson	12
3.2.2. East of Hudson	15
3.3. Projects Under Construction	17
3.3.1. West of Hudson	17
3.3.2. East of Hudson	21
3.4. Summary of Project Review Activities	
3.4.1. West of Hudson	
3.4.2. East of Hudson	96
3.5. Individual Septic System Review	
3.5.1. West of Hudson	
3.5.2. East of Hudson	110
<u>Listing of Tables</u>	
Table 3.1.1 Right-of-Way Pesticide/Herbicide Applications	
Table 3.1.2 Aquatic Pesticide/Herbicide Applications	
Table 3.2.1 West of Hudson SEQRA Project Table	
Table 3.2.2 East of Hudson SEQRA Projects Table	
Table 3.3.1 West of Hudson Construction Projects	
Table 3.3.2 East of Hudson Construction Projects	
Table 3.4.1 Summary of Projects - West of Hudson	
Table 3.4.2 Summary of Projects - East of Hudson	
Table 3.5.1 Individual Septic System Reviews - West of Hudson	
Table 3.5.2 Individual Septic System Reviews - East of Hudson	110
<u>Listing of Figures</u>	1.4
Figure 3.2.1 West of Hudson SEQRA Projects Map	
Figure 3.2.2 East of Hudson SEQRA Projects Map	
Figure 3.3.1 West of Hudson Construction Projects Map	
Figure 3.3.2 East of Hudson Construction Projects Map	
Figure 3.4.1 West of Hudson New Projects Map	
Tiguic 3.4.2 Last of Huuson incw fidects Map	93

#### 1. Introduction

This bi-annual report covering October 1, 2013 through March 31, 2014, details proposed and on-going development projects within New York City's Catskill/Delaware watershed which are subject to review under the Watershed Regulations. The New York City Department of Environmental Protection (DEP) reviews all such projects for compliance with regulatory standards.

This report contains the following summary tables and corresponding maps: New Projects received by DEP, including variances; Ongoing Projects with SEQRA status of Type I and Unlisted actions; approved projects currently under construction by basin; and a summary status of the Individual SSTSs applications received, approved and under construction. The April reports will also include a description of the wastewater treatment plants (WWTP) replacement work required under the Public Health Law §1104 and the MOA.

This report's summary tables pertain to those activities within the Catskill/Delaware watershed, and are divided into two sections: **West of Hudson** (WOH) comprised of the following basins: Ashokan and Schoharie in the Catskill District, and Rondout, Neversink, Pepacton and Cannonsville in the Delaware District. Also included are those portions **East of Hudson** (EOH) comprised of the following basins: West Branch, Boyd Corners, Croton Falls, Cross River and Kensico.<sup>1</sup>

Projects new in this reporting period are contained in the New Projects Table and Maps. This report does not contain information on wastewater treatment facility inspections, which are covered in other Filtration Avoidance Determination (FAD) Deliverables.

#### 2. DEP Organization and Responsibilities

The review of development activities within the New York City (NYC) watersheds and the ongoing inspection of projects under construction or currently operating is the responsibility of the Regulatory and Engineering Programs (REP) section within the Bureau of Water Supply (BWS). REP has several field offices located in each of three watershed regions.

REP is divided into two units: Wastewater Treatment and Stormwater. Both of these units consist of Regulatory Compliance and Inspection groups. The activities of the Wastewater Treatment Plant Regulatory Compliance and Inspection unit, which focus primarily on monitoring the performance of all WWTP and other point source discharges within the watershed, are reported separately, in reports submitted pursuant to Section 6.2 of the Filtration Avoidance Determination.

The Wastewater Treatment and the Stormwater units review subsurface sewage treatment

<sup>&</sup>lt;sup>1</sup> As used in this report, the term East of Hudson (EOH) refers only to projects, permits or approvals for activities located in the West Branch, Boyd Corners, Croton Falls, Cross River or Kensico basins.

systems (SSTS), WWTPs, sewer systems, stormwater runoff, impervious surfaces, non-point source discharges, wetland protection, and applications pending before the State and federal agencies with the potential to affect water quality within the NYC watershed. These include activities such as stream crossings, wetland permits, mining operations and timber harvests. Comments are provided to other governmental agencies regarding potential water quality impacts and mitigation strategies. In addition to the review of individual and intermediate septic systems and all stormwater pollution prevention plans, REP is also responsible for the review of construction or alteration of all WWTPs having either surface or subsurface discharges. Engineering reports and facility plans for WWTPs are reviewed and technical standards are applied to all new and/or reconstructed facilities prior to approval.

In addition, all projects in the watershed are subject to the provisions of Section 8-0101 et seq. of the New York State Environmental Conservation Law and the corresponding regulations, 6 NYCRR Part 617, the State Environmental Quality Review Act (SEQRA). As an agency with the authority to issue discretionary approvals of actions, DEP is subject to the provisions of SEQRA. SEQRA requires that an approving or funding agency must consider the environmental impacts of the entire action before approving any specific element of that action. To comply with the requirements of SEQRA, DEP can either participate in a Coordinated Review conducted by the Lead Agency or conduct its own Uncoordinated Review. These reviews are handled by the SEQRA Coordination Section (SCS) within REP. Based on its review and approval authority over the disposal and treatment of wastewater and the control of stormwater and impervious surfaces, DEP is an "Involved Agency" during the SEQRA review process of such actions. This Involved Agency status requires that the SEQRA Lead Agency involve DEP in a coordinated review of the environmental impacts associated with any development proposal. The Wastewater Treatment and the Stormwater units participate in the SEQRA reviews of projects in the watershed through the SCS. Comments raised during the SEQRA review process provide a framework for assessing activity impacts and the potential for future enforcement issues. SEQRA reviews may also be conducted in conjunction with New York State Department of Environmental Conservation (DEC), local health departments, town planning boards, town engineers and building inspectors. This regulatory framework fosters DEP participation in all major activities proposed within the watershed.

During the regulatory review process, services or requirements of other Divisions within BWS are often necessary. For example, permit applications for particular entry or use of water supply lands, such as utility rights of way, scientific studies, or access to privately owned land are also reviewed by the Stormwater unit.

### 3. Specific Watershed Activities

#### 3.1 WWTP Capital Replacement Program

DEP successfully negotiated an agreement with the New York State Environmental Facility Corporation (EFC) to assist DEP manage a non-NYC owned WWTP Capital Replacement Program and a WWTP Future Regulatory Program.

The WWTP Capital Replacement Program is the program for which EFC will act as a consultant to provide program assistance to DEP in addressing New York City's obligations to provide funding for Capital Replacements pursuant to: (i) Watershed MOA ¶141, WWTP Regulatory

Upgrade Program; (ii) Watershed MOA ¶122, New Sewage Infrastructure Program; (iii) Watershed MOA ¶122, Community Wastewater Management Program; (iv) Watershed MOA ¶143, Future Regulatory Upgrades Program; and (v) as otherwise agreed to by the City pursuant to the Agreement for the Reconstruction of the Brewster WWTP; or (vi) any other projects as may be identified by DEP as eligible for Capital Replacement.

The WWTP Future Regulatory Program shall mean, as required by ¶143 of the Watershed MOA, the incremental costs incurred by new or expanded public wastewater treatment plants (as that term is interpreted under the Public Health Law) constructed in either West of Hudson or East of Hudson watersheds after the effective date of the Watershed Regulations to comply with the requirements imposed solely by the Watershed Regulations and not otherwise required by federal, State or local law, regulation or enforceable standard.

The Agreement is funded for \$5,340,000 and additional funding will be provided as needed. The term of the Agreement is ten years and may be extended for two additional ten year terms.

Currently the Agreement is with EFC for signature.

#### 3.2 SEQRA Project Summary

DEP is an Involved Agency on many major projects during the SEQRA process. DEP reviews a Draft Environmental Impact Statement (DEIS) and Final Environmental Impact Statement (FEIS) and issues comments to the Lead Agency. Before DEP approves an application for construction of an intermediate SSTS, stormwater pollution prevention plans (SWPPP) and/or WWTP, SEQRA is completed by the Lead Agency and DEP issues its findings. Tables 3.2.1 and 3.2.2 list the major SEQRA projects DEP is currently reviewing, and Figures 3.2.1 and 3.2.2 map these major SEQRA projects.

**Table 3.2.1 - SEQRA Project Summary West of Hudson** 

Map#	Log #	Project Name	Basin	Lead Agency	Status	Type
1	2014-SC-0040	C & C Excavation	Schoharie	Town Planning Board	Response to LA	Unlisted
2	2014-SC-0034	Cave Mountain Brewery	Schoharie	Town Planning Board	Response to LA	Unlisted
3	2011-CN-0584	Clark Companies Facility Expansion	Cannonsville	Town Planning Board	EAF	Unlisted
4	2011-CN-0584	Clark Companies Facility Expansion	Cannonsville	Town Planning Board	LA Request	Type I
5	1999-PE-1442	Crossroads Ventures, LLC/Belleayre Resort	Pepacton	DEC	DEIS Comment Letter	Type I

6	2013-SC-0657	Lorch, Stefan Estate	Schoharie	Town Planning Board	LA Neg Dec	Unlisted
7	2013-SC-0191	Mattei Subdivison	Schoharie	Town Planning Board	LA Neg Dec	Unlisted
8	2011-SC-0062	Nauvoo Road Subdivision (Windham Mountain Retreat)	Schoharie	Town Planning Board	Response to LA	Unlisted
9	2013-RO-0427	Neversink Ballfields	Rondout	Town Planning Board	Neg Dec	Type I
10	2012-SC-0658	Northgate Major Subdivision/Young , Christine	Schoharie	Town Planning Board	Public Hearing	Unlisted
11	2012-CN-0724	Ridgeline Energy (South Mountain Wind)	Cannonsville	Town Planning Board	Response to Scoping Letter	Type I
12	2013-CN-0587	Stamford Country Store	Cannonsville	Village Planning Board	Response to LA	Unlisted
13	2009-SC-0762	Weiss, Marc /Vlad Mamut	Schoharie	Town Planning Board	LA Neg Dec	Unlisted
14	2009-SC-0708	Windham Mountain Sporting Club	Schoharie	Town Planning Board	DEIS Comments	Type I

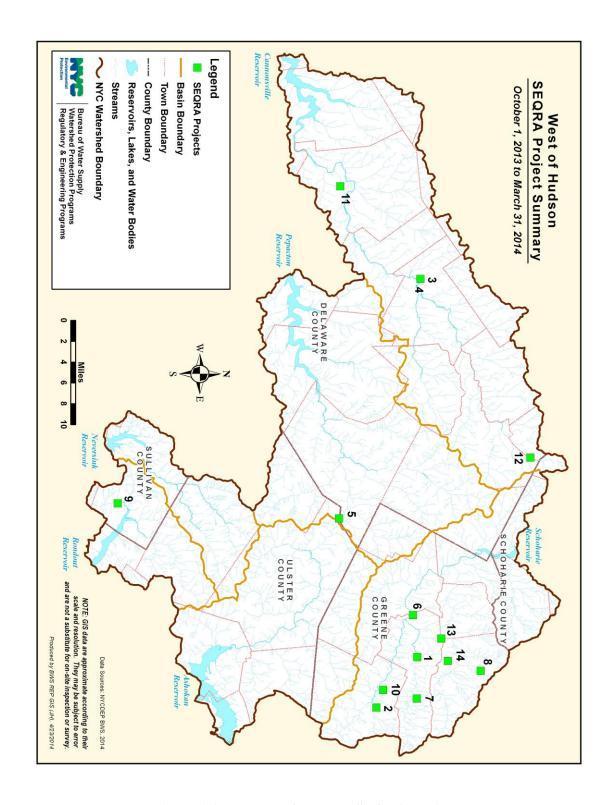


Figure 3.2.1 – West of Hudson SEQRA Projects Map

**Table 3.2.2 - SEQRA Project Summary East of Hudson** 

Map#	Log #	Project Name	Basin	Lead Agency	Status	Type
1	2008-KE-2045	11 New King Street	Kensico	Town Planning Board	DEIS Comment	Type I
2	2013-CR-0007	Bludhorn Subdivision aka American Capital Energy Corp	Cross River	Town Planning Board	Response to LA	Unlisted
3	2011-KE-0832	Briggs George E Excavation	Kensico	Town Planning Board	LA Neg Dec	Unlisted
4	2009-CF-0212	Guidepost Associates, Inc./Paladin	Croton Falls	Town Planning Board	LA Neg Dec	Unlisted
5	2008-CR-2005	Katonah Lewisboro UFSD John Jay Campus Playing Field Redevelopment	Cross River	Other	Response to LA	Type I
6	2011-WB- 0694	Town Of Kent Wireless Infrastructure Plan	West Branch	Town Board	FEIS Comments	Type I
7	2014-KE-0011	Whippoorwill Club Turf Management Facility	Kensico	Town Planning Board	Response to LA	Unlisted

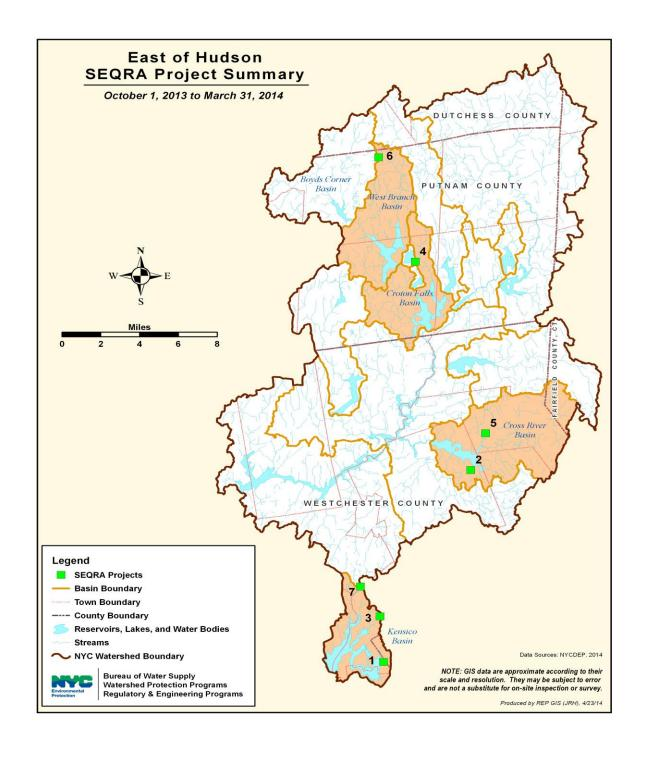


Figure 3.2.2 - East of Hudson SEQRA Projects Map

# 3.3 Projects under Construction

After DEP issues an approval for a project, it continues to inspect the project to ensure compliance with the Approval Determination. Tables 3.3.1 and 3.3.2 list the current projects under construction and figures 3.3.1 and 3.3.2 map the locations.

**Table 3.3.1 Projects under Construction Summary West of Hudson** 

Map#	Log#	Name	Basin	Proposed Completion Date
1	2012-SC-0723	518 Storage Building and Car Wash, 5126 State Rt 23, Windham, NY	Schoharie	Completed 9/11/13
2	1993-PE-0133	Ackerly Farm Proposed Subdivision, Andes, NY	Pepacton	Individual lots
3	2012-NV-0446	Aquatic Habitat Restoration @ Frost Valley Road, West Branch Rd, Neversink, NY	Neversink	On hold due to SWPPP modification
4	2009-PE-0547	Argyle Farm Properties, 465 Campbell Hollow Road, Andes, NY	Pepacton	Completed
5	2013-PE-0180	Arkville Trailer Park - EWP , Off Carlson Park Rd, Middletown, NY	Pepacton	Summer 2014
6	2009-SC-0077	Ashland Public Water Supply, Ashland, NY	Schoharie	Summer 2014
7	1996-SC-0309	Ashland WWTF, Ashland, NY	Schoharie	Summer 2014
8	2013-SC-0124	Batavia Kill Restoration @ Conine, Prattsville, NY	Schoharie	Summer 2014
9	2012-PE-0615	Bellmore Rod & Gun Club , 374 Griffith Rd, Colchester, NY	Pepacton	Completed 11/1/13
10	2006-AS-1143	Catskill Modular Homes (Krol), NYS Route 28, Olive, NY	Ashokan	Completed 10/10/13
11	2007-SC-0702	Copper Ridge, LLC, South St., Windham, NY	Schoharie	On hold due to lack of funds
12	2012-CN-0613	Delaware County Material Recovery Center, State Hwy 10, Walton, NY	Cannonsville	Fall 2014
13	2011-SC-0562	Destination Windham, C D Lane Rd, Windham, NY	Schoharie	Fall 2014
14	1996-RO-0086	Drake Lot Subdivision, Myers Road & Mutton Hill Road, Neversink, NY	Rondout	Individual lots
15	2010-PE-0521	Dry Brook Holdings LLC (Richard Gulde/Arkville trailer park/Gould), Carlson Park Rd, Middletown, NY	Pepacton	Summer 2014
16	2013-CN-0181	East Brook @ CR 22 EWP, 76 County Hwy 22, Walton, NY	Cannonsville	Summer 2014

17	2012-SC-0367	East Kill Restoration at Apple Hill, 288 Colgate, Jewett, NY	Schoharie	Summer 2014
18	2013-SC-0092	EWP - West Kill @ NYS Route 42, Rt 42, Lexington, NY	Schoharie	Summer 2014
19	2013-SC-0091	EWP - West Kill @ Spruceton Road (CR 6), 892 Spruceton, Lexington, NY	Schoharie	Summer 2014
20	2013-PE-0144	EWP -Vly Creek Bank Stabilization - Fleischmanns Site #4, 1245 Main St, Fleischmanns, NY	Pepacton	Summer 2014
21	2006-NV-0391	Frost Valley - Wellness Center, Denning, NY	Neversink	Summer 2014
22	2008-SC-0239	Greene-Del Sanitation & Recycling (Compton), 45 Timm-Loeffler Road, Roxbury, NY	Schoharie	Completed 12/13/13
23	2012-PE-0772	Halcottsville Fire Dept, Halcottsville Rd, Middletown, NY	Pepacton	Summer 2014
24	2010-SC-0329	Holden Stream Restoration Project, Route 23, Ashland, NY	Schoharie	Summer 2014
25	2011-SC-0697	Jaeger Subdivision - Lauren Lane (Lot #5), Lauren Lane Off Begley Rd, Windham, NY	Schoharie	Summer 2014
26	2007-SC-1080	Leach, Matthew (Wiltse, Jim), Clum Hill Road, Hunter, NY	Schoharie	Fall 2014
27	2011-RO-0682	Leak Stabilization Pilot Plan, 2000 Rt 55, Wawarsing, NY	Rondout	Summer 2014
28	1998-SC-0422	Maier Farm Stream Restoration, NYS Route 23, Ashland, NY	Schoharie	Summer 2014
29	2008-PE-2033	Margaretville Community Pool and Rec Facility, Highway 38, Middletown, NY	Pepacton	Summer 2014
30	2012-PE-0491	Mcardle, Andrew & Kimberly, 1117 Andrew Gray Rd, Roxbury, NY	Pepacton	Summer 2014
31	2009-NV-0027	Nicoletti, Frank (Blue Hill Lodge), 1463 Denning Road, Denning, NY	Neversink	Fall 2014
32	2010-CN-0078	Oorah Resort, LLC - Zone 2 (formerly Scotch Valley), 146 Scotch Valley Road, Jefferson, NY	Cannonsville	Summer 2014
33	2006-SC-1001	Pine Tree Enterprises, Inc. ( Vista/Casarella's/Westchester Consultant's), Main Street, Hunter, NY	Schoharie	Summer 2014
34	2012-SC-0353	Prattsville Plaza, 14520 Main St, Prattsville, NY	Schoharie	Summer 2014
35	2004-AS-0080	Realignment & Reconstruction of Rt. 28A - CAT-244, Route 28A, Olive, NY	Ashokan	Completed 10/28/13

36	2012-PE-0464	Roxbury Barn, 667 County Hwy 41, Roxbury, NY	Pepacton	Summer 2014
37	1993-CN-0030	SEVA Institute #2 & 3- WWTP, Kortright, NY	Cannonsville	Summer 2014
38	2010-AS-0115	Shandaken Town Hall, NYS Route 28, Shandaken, NY	Ashokan	Summer 2014
39	2013-AS-0500	Sharp Committee Inc, 20 Church St, Shandaken, NY	Ashokan	Completed 12/2/13
40	2006-CN-0475	Sheffield Estates Senior Housing, West Street, Walton, NY	Cannonsville	On hold
41	2013-AS-0491	Stony Clove & Warner Creek Confluence, 17 Private Rd #9, Shandaken, NY	Ashokan	Fall 2014
42	2012-AS-0551	Stony Clove @ Chichester Sites 2, 3 & 4, 16 Cinder Rd, Shandaken, NY	Ashokan	Summer 2014
43	2013-AS-0576	The Graham & Company, 78-80 Route 214, Shandaken, NY	Ashokan	Summer 2014
44	2013-SC-0221	Town of Ashland Well Head Protection Project - EWP, 12049 Route 23, Ashland, NY	Schoharie	Summer 2014
45	2008-PE-0421	Town of Roxbury-Lake Street Project, Lake Street, Roxbury, NY	Pepacton	Fall 2014
46	2000-SC-0602	Trailside at Hunter, LLC, Hunter Highlands Drive, Hunter, NY	Schoharie	On hold
47	2012-SC-0090	TREC Management Systems, Inc. (Byrne, Kyle), 1957 Route 296, Jewett, NY	Schoharie	Fall 2014
48	1996-CN-0311	Trout Creek CWMP-WWTF, Tompkins, NY	Cannonsville	Summer 2014
49	2012-AS-0560	Warner Creek - Site 5, Stony Clove Ln, Shandaken, NY	Ashokan	Summer 2014
50	2007-SC-0259	Windham Mountain Club - Phase II - Upper Wipeout, Club Road, Windham, NY	Schoharie	On hold
51	2003-SC-0612	Windham Mountain Stormwater Retrofit, Windham, NY	Schoharie	On hold
52	2004-SC-0915	Windham Willows Senior Apts., Mitchell Hollow Road, Windham, NY	Schoharie	On hold
53	2007-SC-0209	Windmont (Eagle's Landing) - Lot #22, Hollow View Road, Windham, NY	Schoharie	Summer 2014
54	2005-AS-0416	Woodstock Farm Animal Sanctuary - Education Center (Abel/Brown), Route 212, Town of Woodstock, NY	Ashokan	Completed 10/15/13

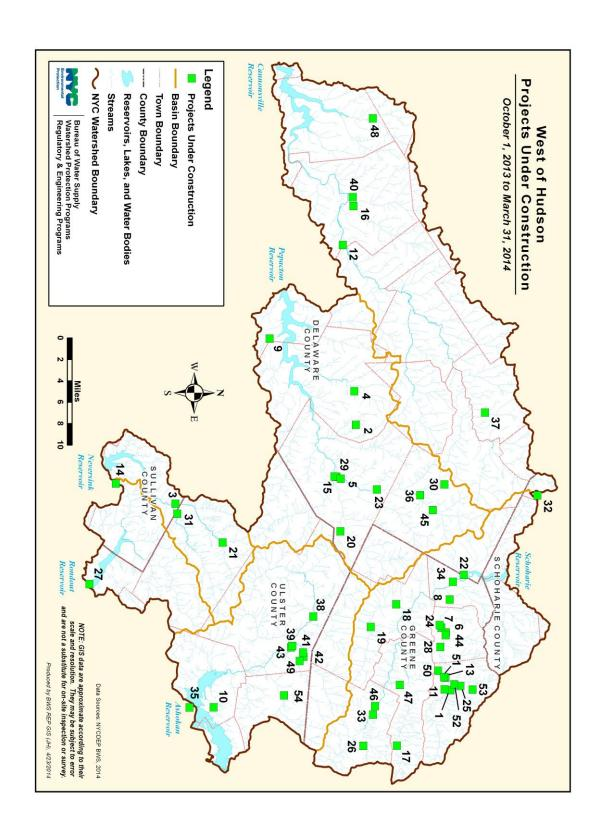


Figure 3.3.1 West of Hudson Construction Projects Map

**Table 3.3.2 Projects under Construction Summary East of Hudson** 

Map#	Log #	Name	Basin	Proposed Completion Date
1	2011-CF-0571	Brewster-Meadowland Pl Capital, 1952 Rt 6, Carmel, NY	Croton Falls	Summer 2014
2	2004-CF-0630	Carmel Center Senior Housing, Stoneleigh Avenue, Carmel, NY	Croton Falls	Spring 2015
3	2008-KE-2431	CRO-498 Stormwater Management Practices, Nannahagen Road, Mount Pleasant, NY	Kensico	Completed 11/15/13
4	2003-CF-0918	Hillcrest Commons, Route 52/Mahopac, Carmel, NY	Croton Falls	Completed 1/6/14
5	2000-CF-0048	Michael's Glen Subdivision, Fair Street, Carmel, NY	Croton Falls	Spring 2015
6	2010-CF-0088	Putnam County Landfill, Old Route 6, Carmel, NY	Croton Falls	Completed 12/24/13
7	2004-CF-0481	Shear Hill Estate, Shear Hill Road, Carmel, NY	Croton Falls	Spring 2015
8	2003-CF-0174	Stoneleigh Woods Subdivision, Stoneleigh Avenue, Carmel, NY	Croton Falls	Spring 2015

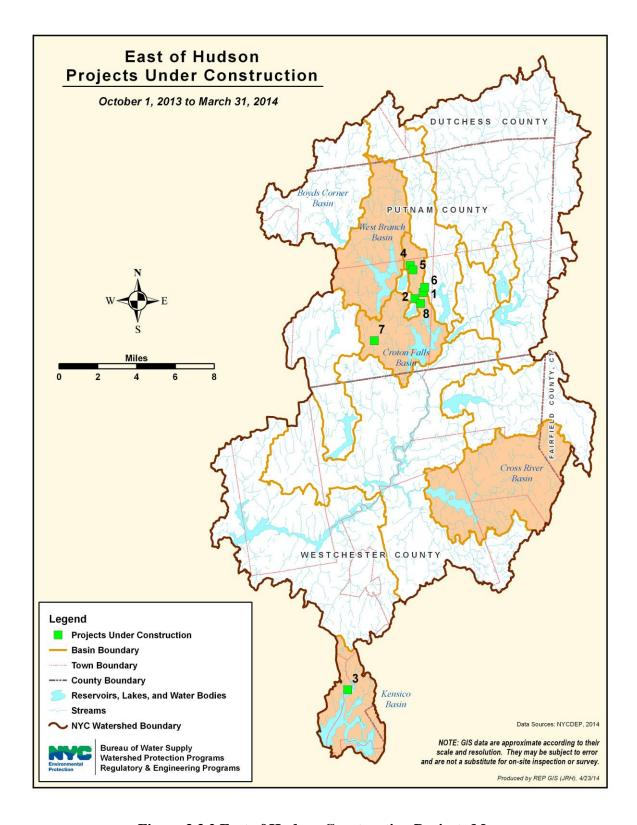


Figure 3.3.2 East of Hudson Construction Projects Map

### 3.4 New Projects

Table 3.4.1 and Table 3.4.2 are the New Projects DEP received during the past six months for this reporting period. Table 3.4.1 and Figure 3.4.1, identify the new project locations in the Ashokan, Schoharie, Rondout, Neversink, Pepacton and Cannonsville Basins. Tables 3.4.2 and Figure 3.4.2, identify the new project locations in the West Branch, Boyd Corners, Croton Falls, Cross River and Kensico Basins. These maps only include new projects that were reviewed within this reporting period.

**Table 3.4.1 New Projects List West of Hudson Catskill/Delaware District** 

Map#	Project Name	
1	Carr Road Bridge Replacement	Stream Disturbance
2	Dale, Carol & Diamant, Franck	City Sewer Connection
3	Eklund Farm Machinery, Inc	Other
4	Elm Ridge Llc, (Okonski)	Stormwater
5	Lake in the Sky (Clark)	Stormwater
6	Murphy Timber Harvest	Timber Harvest
7	NYSDOT - Culvert Under State Rt. 10	Other
8	Prattsville Commons Automotive Service Center	Stormwater
9	Shumway Road - Proposed Parking	Other
10	South Kortright CWMP	Stormwater
11	Stony Clove Restoration Project	Stormwater
12	The Graham & Company	Intermediate Repair
13	Tower Mtn. Timber Salvage	Timber Harvest

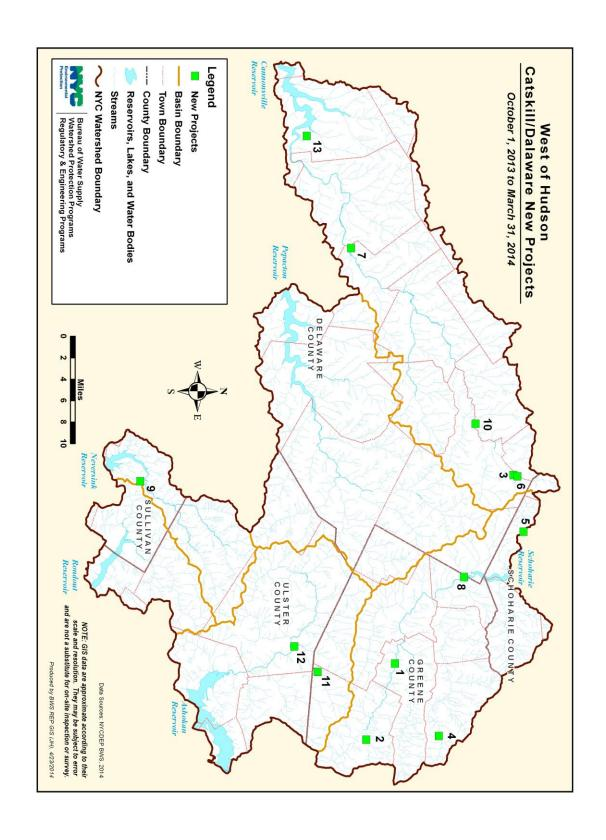


Figure 3.4.1 West of Hudson Catskill/Delaware New Projects Map

 Table 3.4.2 New Projects List East of Hudson Catskill/Delaware District

Map#	Project Name	
1	Center for Physical Therapy	Intermediate SSTS
2	Katonah Lewisboro UFSD John Jay Campus Playing Field Redevelopment	Stormwater
3	Lakeview Community Church/Formerly Dills Lumber Yard	Intermediate SSTS
4	PIN 8026.18	Other

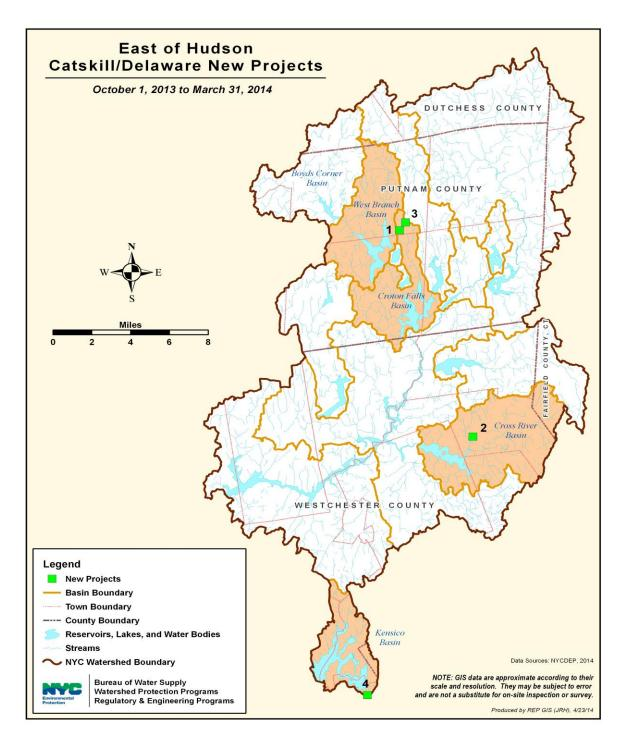


Figure 3.4.2 - East of Hudson Catskill/Delaware New Projects Map

# 3.5 Individual Septic System Review

Table 3.5.1 - Individual Septic System Reviews West Of Hudson

Reservoir	Town	# of New Septic Applications	# of Septic Repair Applications	# of Approvals Issued	# Denied	# of Construction Certifications Issued
Ashokan	Hunter	0	1	1	0	0
Ashokan	Hurley	0	0	0	0	4
Ashokan	Lexington	0	0	0	0	1
Ashokan	Olive	1	5	7	0	7
Ashokan	Shandaken	2	7	9	0	9
Ashokan	Woodstock	0	3	5	0	7
Schoharie	Ashland	2	0	2	0	3
Schoharie	Conesville	1	5	6	0	10
Schoharie	Gilboa	1	0	0	0	0
Schoharie	Halcott	0	0	0	0	0
Schoharie	Hunter	2	1	4	0	1
Schoharie	Jewett	2	1	5	0	4
Schoharie	Lexington	1	1	3	0	4
Schoharie	Prattsville	0	1	2	0	2
Schoharie	Roxbury	0	1	0	0	4
Schoharie	Stamford	0	0	0	0	0
Schoharie	Tannersville (V)	0	0	0	0	0
Schoharie	Windham	2	4	5	0	6
Catskill Tota	ls	14	30	49	0	62

Cannonsville	Bovina	0	2	2	0	2
Cannonsville	Delhi	0	4	5	0	5
Cannonsville	Franklin	0	1	1	0	0
Cannonsville	Hamden	2	0	2	0	2
Cannonsville	Harpersfield	0	1	2	0	0
Cannonsville	Hobart	0	0	0	0	0
Cannonsville	Jefferson	0	0	0	0	0
Cannonsville	Kortright	0	1	1	0	2
Cannonsville	Masonville	0	0	0	0	0
Cannonsville	Meredith	0	0	0	0	3
Cannonsville	Sidney	0	0	0	0	0
Cannonsville	Stamford	0	2	3	0	2
Cannonsville	Tompkins	0	3	3	0	2
Cannonsville	Walton	0	1	1	0	9
Neversink	Denning	0	0	1	0	1
Neversink	Fallsburgh	0	0	0	0	0
Neversink	Hardenburgh	0	0	0	0	0
Neversink	Liberty	0	0	0	0	0
Neversink	Neversink	0	0	1	0	3
Pepacton	Andes	0	0	0	0	6
Pepacton	Bovina	0	0	0	0	0
Pepacton	Colchester	0	1	3	0	1
Pepacton	Fleischmanns (V)	0	0	0	0	0
Pepacton	Halcott	0	1	1	0	0
Pepacton	Hamden	0	0	0	0	1
Pepacton	Hardenburgh	0	1	1	0	0
Pepacton	Margaretville (V)	0	0	0	0	1
Pepacton	Middletown	1	5	5	0	12
	•	•	1	•	į.	

Pepacton	Roxbury	0	4	5	0	5
Pepacton	Stamford	0	0	0	0	0
Pepacton	Wawarsing	0	0	0	0	0
Rondout	Denning	0	0	0	0	0
Rondout	Fallsburgh	0	0	0	0	0
Rondout	Neversink	0	1	1	0	6
Rondout	Rochester	0	0	0	0	0
Rondout	Wawarsing	0	0	0	0	0
<b>Delaware Totals</b>		3	28	38	0	63

Table 3.4.2 Individual Septic System Reviews East of Hudson

Reservoir	Town	# of New Septic Applications	# of Septic Repair Applications	# of Approvals Issued	# Denied	#of Construction Certifications Issued
Boyd Corners	East Fishkill	0	0	0	0	0
Boyd Corners	Kent	0	1	1	0	0
Boyd Corners	Putnam Valley	0	0	0	0	0
<b>Boyd Corners Totals</b>		0	1	1	0	0
Cross River	Bedford	0	0	2	0	1
Cross River	Lewisboro	1	0	1	0	1
Cross River	Pound Ridge	0	0	0	0	0
Cross River Totals		1	0	3	0	2
Croton Falls	Carmel	7	2	3	0	0

Croton Falls	Kent	0	0	1	0	0
Croton Falls	Southeast	0	0	0	0	0
Croton Falls	Somers	0	0	0	0	0
Croton Falls	Yorktown	0	0	0	0	0
Croton Falls Totals		7	2	4	0	0
Kensico	Mt. Pleasant	1	0	1	0	0
Kensico	New Castle	0	0	0	0	1
Kensico	North Castle	0	0	0	0	0
Kensico	Harrison	0	0	0	0	0
Kensico	Greenwich Ct.	0	0	0	0	0
West Branch	Carmel	0	0	0	0	0
West Branch	Kent	0	1	1	0	1
West Branch	East Fishkill	1	0	1	0	0
Kensico/WB Totals		2	1	3	0	2