


THE CITY RECOR

PROCUREMENT

Official Journal of The City of New York



VOLUME CXXXVIII NUMBER 130

THURSDAY, JULY 7, 2011

PRICE \$4.00

TABLE OF CONTENTS
PUBLIC HEARINGS & MEETINGS
City Planning Commission1555
Board of Correction
Employees' Retirement System
Franchise and Concession Review
Committee
Landmarks Preservation Commission1557
Board of Standards and Appeals 1558
Transportation

Supreme Court
Richmond County
Court Notice Maps1561-1562
PROPERTY DISPOSITION
Citywide Administrative Services1559
Municipal Supply Services1559
Sale by Auction
Sale By Sealed Bid
Police

COURT NOTICES

Administration for Children's Services .1560
Citywide Administrative Services1560
Municipal Supply Services1560
Vendor Lists
Comptroller
Accountancy1560
Environmental Protection
Wastewater Treatment1560
Health and Hospitals Corporation 1560

Health and Mental Hygiene 1560
Agency Chief Contracting Officer1560
Housing Authority
<i>Purchasing</i>
Human Resources Administration 1560
Agency Chief Contracting Officer1560
Parks and Recreation
Contract Administration
Revenue and Concessions
Youth and Community Development $\dots 1561$
LATE NOTICES
Economic Development Corporation1561

THE CITY RECORD

MICHAEL R. BLOOMBERG, Mayor

EDNA WELLS HANDY, Commissioner, Department of Citywide Administrative Services. **ELI BLACHMAN,** Editor of The City Record.

Published Monday through Friday, except legal holidays by the Department of Citywide Administrative Services of the City of New York under Authority of Section 1066 of the New York City Charter.

Subscription-\$500 a year; daily, \$4.00 a copy (\$5.00 by mail) POSTMASTER: Send address changes to THE CITY RECORD, 1 Centre Street, Room 2208, New York, N.Y. 10007 - 1602

Periodicals Postage Paid at New York, N.Y.

Editorial Office 1 Centre Street, Room 2208 New York N.Y. 10007-1602

Subscription Changes/Information 1 Centre Street, Room 2208 New York N.Y. 10007-1602 Telephone (212) 669-8252

The City of New York Home Page provides Internet access via the world wide web to THE DAILY CITY RECORD http://www.nyc.gov/cityrecord

Telephone (212) 669-8252

PUBLIC HEARINGS AND MEETINGS

See Also: Procurement; Agency Rules

CITY PLANNING COMMISSION

PUBLIC HEARINGS

NOTICE IS HEREBY GIVEN THAT RESOLUTIONS Have been adopted by the City Planning Commission Scheduling public hearings on the following matters to be held at Spector Hall, 22 Reade Street, New York, New York, on Wednesday, July 13, 2011 at 10:00 A.M.

> BOROUGH OF BROOKLYN Nos. 1, 2, 3, 4, & 5 BROOKLYN BAY CENTER

C 110047 ZMK

IN THE MATTER OF an application submitted by Thor Shore Parkway Developers, LLC. pursuant to Sections 197-c and 201 of the New York City Charter for the amendment of the Zoning Map, Section Nos. 28a and 28c, changing from an M3-1 District to an M1-1 District property bounded by Leif Ericson Drive, a line 210 feet northwesterly of Bay 38th Street and its southwesterly prolongation, the U.S. Pierhead Line, and a line 525 feet northwesterly of Bay 38th Street and its southwesterly prolongation, as shown on a diagram (for illustrative purposes only) dated March 14, 2011

C 110048 ZSK IN THE MATTER OF an application submitted by Thor Shore Parkway Developers, LLC. pursuant to Sections 197-c

and 201 of the New York City Charter for the grant of a special permit pursuant to Section 74-922 of the Zoning Resolution to allow large retail establishments (Use Group 6 and/or 10A uses) with no limitation on floor area per establishment within a proposed 2-story commercial development on property located at 1752 Shore Parkway (Block 6491, Lots 207, 292, and 8900), in an M1-1* District, within a Large-Scale General Development.

*Note: The site is proposed to be rezoned by changing an M3-1 District to an M1-1 District under a concurrent related application C 110047 ZMK.

Plans for this proposal are on file with the City Planning Commission and may be seen in Room 3N, 22 Reade Street, New York, N.Y. 10007.

No. 3

CD 11 C 110049 ZSK

IN THE MATTER OF an application submitted by Thor Shore Parkway Developers, LLC. pursuant to Sections 197-c and 201 of the New York City Charter for the grant of a special permit pursuant to Section 62-836 of the Zoning Resolution to modify the height and setback requirements of Section 62-341 (Developments on land and platforms), in

connection with a proposed 2-story commercial development on property located at 1752 Shore Parkway (Block 6491, Lots 207, 292, and 8900), in an M1-1* District, within a Large-Scale General Development.

*Note: The site is proposed to be rezoned by changing an M3-1 District to an M1-1 District under a concurrent related application C 110047 ZMK.

Plans for this proposal are on file with the City Planning Commission and may be seen in Room 3N, 22 Reade Street, New York, N.Y. 10007.

No. 4

C 110050 ZSK

IN THE MATTER OF an application submitted by Thor Shore Parkway Developers, LLC. pursuant to Sections 197-c and 201 of the New York City Charter for the grant of a special permit pursuant to Section 74-744(c) of the Zoning Resolution to modify the height requirements of Section 42-543 (Height of signs), in connection with a proposed commercial development on property located at 1752 Shore Parkway (Block 6491, Lots 207, 292, and 8900), in an M1-1* District, within a Large-Scale General Development.

*Note: The site is proposed to be rezoned by changing an M3-1 District to an M1-1 District under a concurrent related application C 110047 ZMK.

Plans for this proposal are on file with the City Planning Commission and may be seen in Room 3N, 22 Reade Street, New York, N.Y. 10007.

No. 5

C 110051 ZSK

IN THE MATTER OF an application submitted by Thor Shore Parkway Developers, LLC. pursuant to Sections 197-c and 201 of the New York City Charter for the grant of a special permit pursuant to Section 74-512 of the Zoning Resolution to allow an unattended public parking garage with a maximum capacity of 690 spaces within a proposed 3-story parking garage and to permit some of such spaces to be located on the roof of such public parking garage, in connection with a proposed 2-story commercial development on property located at 1752 Shore Parkway (Block 6491, Lots 207, 292, and 8900), in an M1-1* District, within a Large-Scale General Development.

*Note: The property is proposed to be rezoned by changing an M3-1 District to an M1-1 District under a concurrent related application C 110047 ZMK.

Plans for this proposal are on file with the City Planning Commission and may be seen in Room 3N, 22 Reade Street, New York, N.Y. 10007.

NOTICE

On Wednesday, July 13th, 2011, at 10:00 A.M., in Spector Hall, at the Department of City Planning, 22 Reade Street, in Lower Manhattan, a public hearing is being held by the City Planning Commission in conjunction with the above ULURP hearing to receive comments related to a Draft Environmental Impact Statement (DEIS) concerning a zoning map amendment for a rezoning from M3-1 to M1-1 in connection with the proposed redevelopment of a

property located at 1752 Shore Parkway (Block 6491, Lots 207 and 292), along the western shore of Gravesend Bay (Lower New York Bay) in the Bensonhurst neighborhood of Brooklyn, Community District 11. The applicant is also seeking special permits related to commercial development in a M1-1 district, bulk modifications on waterfront blocks and signage requirements within a General Large-Scale Development.

The proposed actions would facilitate a proposal by the applicant, Thor Shore Parkway Developers, LLC, Inc., to redevelop the project site with a two-story commercial building containing 214,000 gross square feet of Use Group 6 and 10 retail uses; 97,000 square feet of publicly accessible waterfront open space, and an unattended 690-space above-grade accessory parking garage. Comments are requested on the DEIS and will be accepted until Monday, July 25, 2011.

This hearing is being held pursuant to the State **Environmental Quality Review Act (SEQRA) and City** Environmental Quality Review (CEQR), CEQR No. 10DCP002K.

Nos. 6, 7, 8, 9, 10, 11 & 12 OCEAN DREAMS

No. 6

C 110058 ZMK IN THE MATTER OF an application submitted by ${\rm R.\,A.}$

Real Estate, Inc. pursuant to Sections 197-c and 201 of the New York City Charter for the amendment of the Zoning Map, Section Nos. 28b and 28d:

- changing from an R6A District to an R7-3 District property bounded by Surf Avenue, West 35th Street, the northerly boundary line of Coney Island Beach, and a line 140 feet westerly of West 36th
- establishing within a proposed R7-3 District a C2-4 $\,$ District bounded by Surf Avenue, West 35th Street, the northerly boundary line of Coney Island Beach, West 36th Street, a line 100 feet southerly of Surf Avenue, and a line 140 feet westerly of West 36th Street:

as shown on a diagram (for illustrative purposes only) dated March 28, 2011, and subject to the conditions of CEQR Declaration E-274.

C 110059 ZSK

IN THE MATTER OF an application submitted by R. A. Real Estate, Inc. pursuant to Sections 197-c and 201 of the New York City Charter for the grant of a special permit pursuant to Section 62-836 of the Zoning Resolution to modify the lot coverage requirements of Section 62-322 (Residential uses in R1, R2, R6, R7, R8, R9, and R10 Districts), the height and setback, maximum tower size, and ground floor streetscape requirements of Section 62-341 (Developments on land and platforms), and the rear yard requirements of Section 23-44 (Permitted Obstructions in Required Yards or Rear Yard Equivalents), in connection with a proposed mixed-use development on property located at 3602-3616 Surf Avenue (Zoning Lot A, Block 7065, Lots 6 & 12), in R7-3* and R7-3/C2-4* Districts, within a Large-Scale General Development (Block 7065, Lots 6, 12, 15, 20 & 25).

*Note: The site is proposed to be rezoned by changing an R6A District to R7-3 and R7-3/C2-4 Districts under a concurrent related application C 110058 ZMK.

Plans for this proposal are on file with the City Planning Commission and may be seen in Room 3N, 22 Reade Street, New York, N.Y. 10007.

No. 8

C 110060 ZSK

CD 13 IN THE MATTER OF an application submitted by R. A. Real Estate, Inc. pursuant to Sections 197-c and 201 of the New York City Charter for the grant of a special permit pursuant to Section 62-836 of the Zoning Resolution to modify the lot coverage requirements of Section 62-322

(Residential uses in R1, R2, R6, R7, R8, R9, and R10 Districts), and the height and setback and ground floor streetscape requirements of Section 62-341 (Developments on land and platforms), in connection with a proposed mixed-use development on property located at 3502-3532 Surf Avenue (Zoning Lot B, Block 7065, Lots 15, 20 & 25), in an R7-3/C2-4* District, within a Large-Scale General Development (Block 7065, Lots 6, 12, 15, 20 & 25).

*Note: The site is proposed to be rezoned by changing an R6A District to R7-3 and R7-3/C2-4 Districts under a concurrent related application C 110058 ZMK.

Plans for this proposal are on file with the City Planning Commission and may be seen in Room 3N, 22 Reade Street, New York, N.Y. 10007.

No. 9

CD 13 C 110060(A) ZSK

IN THE MATTER OF an application submitted by R. A. Real Estate, Inc. pursuant to Sections 197-c and 201 of the New York City Charter for the grant of a special permit pursuant to Section 62-836 of the Zoning Resolution to modify the lot coverage requirements of Section 62-322 (Residential uses in R1, R2, R6, R7, R8, R9, and R10 Districts), and the height and setback and ground floor streetscape requirements of Section 62-341 (Developments on land and platforms), in connection with a proposed mixed-use development on property located at 3502-3532 Surf Avenue (Zoning Lot B, Block 7065, Lots 15, 20 & 25), in an R7-3/C2-4* District, within a Large-Scale General Development (Block 7065, Lots 6, 12, 15, 20 & 25).

*Note: The site is proposed to be rezoned by changing an R6A District to R7-3 and R7-3/C2-4 Districts under a concurrent related application C 110058 ZMK.

Plans for this proposal are on file with the City Planning Commission and may be seen in Room 3N, 22 Reade Street, New York, N.Y. 10007.

No. 10

CD 13 C 110061 ZSK

IN THE MATTER OF an application submitted by R. A. Real Estate, Inc. pursuant to Sections 197-c and 201 of the New York City Charter for the grant of a special permit pursuant to Section 74-743 of the Zoning Resolution to modify the requirements of Section 23-87 (Permitted Obstructions in Courts) to allow balconies within courts, in connection with a proposed mixed-use development on property located at 3502-3532 Surf Avenue (Zoning Lot B, Block 7065, Lots 15, 20 & 25), in an R7-3/C2-4* District, within a Large-Scale General Development (Block 7065, Lots 6, 12, 15, 20 & 25).

*Note: The site is proposed to be rezoned by changing an R6A District to R7-3 and R7-3/C2-4 Districts under a concurrent related application C 110058 ZMK.

Plans for this proposal are on file with the City Planning Commission and may be seen in Room 3N, 22 Reade Street, New York, N.Y. 10007.

No. 11

C 110062 ZSK IN THE MATTER OF an application submitted by R. A. Real Estate, Inc. pursuant to Sections 197-c and 201 of the New York City Charter for the grant of a special permit pursuant to Section 74-744 of the Zoning Resolution to modify the use requirements of Section 32-421 (Limitation on floors occupied by commercial uses) to allow commercial uses listed in Use Group 6, 7, 8, 9 or 14 on portions of the 2nd and 3rd floors of a proposed mixed-use development on property located at 3502-3532 Surf Avenue (Zoning Lot B, Block 7065, Lots 15, 20 & 25), in an R7-3/C2-4* District, within a Large-Scale General Development (Block 7065, Lots 6, 12, 15, 20 & 25).

*Note: The site is proposed to be rezoned by changing an R6A District to R7-3 and R7-3/C2-4 Districts under a concurrent related application C 110058 ZMK.

Plans for this proposal are on file with the City Planning Commission and may be seen in Room 3N, 22 Reade Street, New York, N.Y. 10007.

No. 12

CD 13
CD 13
CD 13
CD 14
CD 16
CD 17
CD 18
CD 17
CD 18

*Note: The site is proposed to be rezoned by changing an R6A District to R7-3 and R7-3/C2-4 Districts under a concurrent related application C 110058 ZMK.

Plans for this proposal are on file with the City Planning Commission and may be seen in Room 3N, 22 Reade Street, New York, N.Y. 10007.

No. 13 BOERUM HILL REZONING

BOERUM HILL REZONING C 110252 ZMK

IN THE MATTER OF an application submitted by the Department of City Planning pursuant to Sections 197-c and 201 of the New York City Charter for an amendment of the Zoning Map, Section No. 16c:

- 1. eliminating from within an existing R6 District a C1-3 District bounded by:
 - a. Pacific Street, a line 150 feet southeasterly of Smith Street, Warren Street; and a line 150 feet northwesterly of Smith Street; and
 - b. Wyckoff Street, Hoyt Street, Warren

Street; and a line 150 feet northwesterly of Hoyt Street;

- eliminating from within an existing R6 District a C2-3 District bounded by a line midway between Atlantic Avenue and Pacific Street, a line 150 feet southeasterly of Smith Street, Pacific Street, Boerum Place, Dean Street, a line 125 feet northwesterly of Boerum Place, Pacific Street, a line 150 feet southeasterly of Court Street, Warren Street, Court Street, Pacific Street, and a line 75 feet southeasterly of Court Street;
- 3. changing from an R6 District to an R6A District property bounded by:
 - a line midway between Atlantic Avenue a. and Pacific Street, a line 100 feet southeasterly of Smith Street, Pacific Street, a line 250 feet southeasterly of Hoyt Street, a line midway between Pacific Street and Dean Street, a line 200 feet southeasterly of Hoyt Street, Dean Street, a line 100 feet southeasterly of Smith Street, Warren Street, a line 100 feet northwesterly of Smith Street, Bergen Street, a line 200 feet southeasterly of Court Street, Wyckoff Street, a line 100 feet southeasterly of Court Street, Warren Street, Court Street, Pacific Street, and a line 75 feet southeasterly of Court Street, and excluding property bounded by: a line midway between Pacific Street and Dean Street, a line 100 feet northwesterly of Smith Street, a line midway between Dean Street and Bergen Street, a line 200 feet northwesterly of Smith Street, Dean Street, and a line 100 feet southeasterly of Court Street;
 - b. a line midway between Atlantic Avenue and Pacific Street, a line 100 feet northwesterly of 3rd Avenue, Pacific Street, and Nevins Street; and
 - c. Dean Street, a line 100 feet northwesterly of 3rd Avenue, Bergen Street, Nevins Street, a line midway between Dean Street and Bergen Street, and a line 225 feet southeasterly of Nevins Street;
- 4. changing from a R6 District to an R6B District property bounded by:
 - a. a line midway between Pacific Street and
 Dean Street, a line 100 feet northwesterly
 of Smith Street, a line midway between
 Dean Street and Bergen Street, a line 200
 feet northwesterly of Smith Street, Dean
 Street, and a line 100 feet southeasterly
 of Court Street;
 - b. Bergen Street, a line 100 feet northwesterly of Smith Street, Warren Street, a line 100 feet southeasterly of Court Street, Wyckoff Street, and a line 200 feet southeasterly of Court Street;
 - a line midway between Pacific Street and c. Atlantic Avenue, Nevins Street, Pacific Street, a line 100 feet northwesterly of 3rd Avenue, Dean Street, a line 225 feet southeasterly of Nevins Street, a line midway between Dean Street and Bergen Street, Nevins Street, Warren Street, Bond Street, Wyckoff Street, Hoyt Street, Warren Street, a line 100 feet southeasterly of Smith Street, Dean Street, a line 200 feet southeasterly of Hoyt Street, a line midway between Pacific Street and Dean Street, a line 250 feet southeasterly of Hoyt Street, Pacific Street, and a line 100 feet southeasterly of Smith Street; and
 - d. a line midway between Bergen Street and Wyckoff Street, a line 120 feet northwesterly of 3rd Avenue, Wyckoff Street, and a line 275 feet southeasterly of Nevins Street;
- 5. changing from an R6 District to an R7A District property bounded by a line midway between Atlantic Avenue and Pacific Street, 3rd Avenue, Dean Street, a line 100 feet southeasterly of 3rd Avenue, Warren Street, 3rd Avenue, Bergen Street, and a line 100 feet northwesterly of 3rd Avenue;
- 6. changing from an R7B District to an R6B District property bounded by:
 - a. a line midway between Atlantic Avenue and Pacific Street, a line 100 feet northwesterly of 4th Avenue, a line midway between Dean Street and Bergen Street, a line 250 feet northwesterly of 4th Avenue, Dean Street, a line 100 feet southeasterly of 3rd Avenue, Pacific Street, and a line 400 feet northwesterly of 4th Avenue; and
 - b. a line midway between Bergen Street and St. Mark's Place, a line 100 feet northwesterly of 4th Avenue, a line midway between St. Mark's Place and Warren Street, and a line 100 feet southeasterly of 3rd Avenue;

- 7. establishing within a proposed R6A District a C2-4 District bounded by:
 - a. a line midway between Atlantic Avenue and Pacific Street, Boerum Place, a line midway between Dean Street and Pacific Street, a line 100 feet northwesterly of Boerum Place, Pacific Street, a line 100 feet southeasterly of Court Street, a line midway between Dean Street and Bergen Street, Boerum Place, Bergen Street, a line 150 feet southeasterly of Court Street, a line midway between Bergen Street, a line midway between Bergen Street and Wyckoff Street, a line 100 feet southeasterly of Court Street, Warren Street, Court Street, Pacific Street, and a line 75 feet southeasterly of Court Street;
 - b. a line midway between Atlantic Avenue and Pacific Street, a line 100 feet southeasterly of Smith Street, Warren Street, a line 100 feet northwesterly of Smith Street, Boerum Place, a line midway between Dean Street and Bergen Street, a line 100 feet northwesterly of Smith Street, Pacific Street, and Boerum Place;
- 8. establishing within a proposed R6B District a C2-4 District bounded by:
 - a. a line midway between Pacific Street and Dean Street, Boerum Place, Dean Street, and a line 100 feet northwesterly of Boerum Place;
 - b. Bergen Street, a line 100 feet northwesterly of Smith Street, a line midway between Wyckoff Street and Bergen Street, and a line 150 feet northwesterly of Smith Street; and
 - Wyckoff Street, Hoyt Street, Warren Street, and a line 50 feet northwesterly of Hoyt Street;
- 9. establishing within a proposed R7A District a C2-4
 District bounded by a line midway between Atlantic
 Avenue and Pacific Street, 3rd Avenue, Dean
 Street, a line 100 feet southeasterly of 3rd Avenue,
 Warren Street, 3rd Avenue, Bergen Street, and a
 line 100 feet northwesterly of 3rd Avenue;

as shown in a diagram (for illustrative purposes only) dated March 28, 2011, and subject to the conditions of CEQR Declaration E-273.

BOROUGH OF MANHATTAN No. 14 38-40 GRAND STREET

Associates Corp. pursuant to Sections 197-c and 201 of the New York City Charter for the grant of a special permit pursuant to Section 74-781 of the Zoning Resolution to modify the use regulations of Section 42-14D(2)(b) to allow Use Group 6 uses (retail uses) on portions of the ground floor and cellar of an existing 5-story building, on property located at 38-40 Grand Street (Block 476, Lot 88), in an M1-5B District.

Plans for this proposal are on file with the City Planning Commission and may be seen in Room 3N, 22 Reade Street, New York, N.Y. 10007.

IN THE MATTER OF an application submitted by West 116 Residential LLC pursuant to Sections 197-c and 201 of the New York City Charter for an amendment of the Zoning Map, Section No. 6b:

- eliminating from within an existing R7-2 District a C1-4 District bounded by West 117th Street, Fifth Avenue, West 116th Street, a line 450 feet easterly of Lenox Avenue- Malcolm X. Boulevard, a line midway between West 116th Street and West 117th Street, and a line 100 feet westerly of Fifth Avenue; and
- 2. changing from an R7-2 District to a C4-5X District property bounded by West 117th Street Fifth Avenue, West 116th Street, and a line 450 feet easterly of Lenox Avenue- Malcolm X. Boulevard;

as shown on a diagram (for illustrative purposes only) dated May 9, 2011 and subject to the conditions of CEQR Declaration E-278.

No. 16 CENTURY 21 TEXT AMENDMENT N 110307 ZRM

IN THE MATTER OF an application submitted by the Century 21 Department Stores, LLC pursuant to Section 201 of the New York City Charter, for an amendment of the Zoning Resolution of the City of New York, concerning the waiver of accessory off-street loading berths within the Special Lower Manhattan District in Community District 1, Borough of Manhattan.

Matter in <u>underline</u> is new, to be added; Matter in strikeout is to be deleted; Matter within # # is defined in Section 12-10 *** indicates where unchanged text appears in the Zoning Resolution

Article IX: Special Purpose Districts

CD₁

Chapter 1: Special Lower Manhattan District

91-50 OFF-STREET PARKING, LOADING AND CURB CUT REGULATIONS

<u>91-53</u>

Waiver of Requirements for Accessory Off-Street Loading Berths

For #zoning lots# containing Use Group 10A department stores and Use Group 6B offices, where not more than 78,000 square feet of such office #use# is changed to department store #use#, the Chairperson of the City Planning Commission may (1) waive #accessory# off-#street# loading berths required for such department store #use#, (2) waive existing required #accessory# off-#street# loading berths when such waiver is necessary to provide an improved goods receiving and in-store transport system and (3) permit existing loading berth floor space to be exempted from the definition of #floor area# as set forth in Section 12-10 when such floor space will be used for such improved goods receiving and in-store transport system, upon certification to the Department of Buildings that:

- (a) A plan for curb side deliveries has been approved by the Department of Transportation, as part of the improved goods receiving and in-store transport system for the department store #use#. Such plan shall be based upon a traffic study prepared by a qualified professional and a scope of work, both of which have been approved by the Department of Transportation, establishing that the plan for curbside deliveries will not create or contribute to serious traffic congestion or unduly inhibit vehicular or pedestrian movement and will not interfere with the efficient functioning of nearby public transit facilities;
- (b) At least one additional freight elevator and an aggregate of at least 6,000 square feet of staging area for loading and deliveries, exclusive of the area occupied by elevators, will be provided on the #zoning lot# to be used for the improved goods receiving and in-store transport system for such department store #use#, as depicted on a site plan;
- (c) In the event that any existing loading berth floor space is to be exempted from the definition of #floor area# as set forth in Section 12-10, such floor space will be used for the improved goods receiving and in-store transport system; and
- A Declaration of Restrictions has been executed, in (<u>d</u>) a form acceptable to the Department of City Planning, binding upon the owners and its successors and assigns, and providing for maintenance and use of the staging areas and additional elevators for the improved goods receiving and in-store transport system, as well as continued compliance with the plan for curbside deliveries, and the site plan. Such declaration shall be filed and recorded in the Office of the City Register of the City of New York against the lots comprising the #zoning lot#. Receipt of proof of recordation in a form acceptable to the Department shall be a precondition to the issuance of this certification, and the recording information shall be included on any temporary or final certificate of occupancy for any #building# or portion thereof, issued after the recording date.

YVETTE V. GRUEL, Calendar Officer City Planning Commission 22 Reade Street, Room 2E New York, New York 10007 Telephone (212) 720-3370

j29-jy13

BOARD OF CORRECTION

MEETING

Please take note that the next meeting of the Board of Correction will be held on July 11, 2011 at 9:00 A.M. in the Conference Room of the Board of Correction, located at 51 Chambers Street, Room 929, New York, NY 10007.

At that time, there will be a discussion of various issues concerning New York City's correctional system.

jy5-11

EMPLOYEES' RETIREMENT SYSTEM

MEETING

Please be advised that the next Regular Meeting of the Board of Trustees of the New York City Employees' Retirement System has been scheduled for Thursday, July 14, 2011 at 9:30 A.M. to be held at the New York City Employees' Retirement System, 335 Adams Street, 22nd Floor, Boardroom, Brooklyn, NY 11201-3751.

y7-13

FRANCHISE AND CONCESSION REVIEW COMMITTEE

MEETING

PUBLIC NOTICE IS HEREBY GIVEN THAT the Franchise and Concession Review Committee will hold a Public Meeting on Wednesday, July 13, 2011 at 2:30 P.M. at 22 Reade Street, Spector Hall, Borough of Manhattan.

NOTE: Individuals requesting Sign Language Interpreters should contact the Mayor's Office of Contracts Services, Public Hearings Unit, 253 Broadway, 9th Floor, New York, NY 10007, (212) 788-7490, no later than SEVEN (7) BUSINESS DAYS PRIOR TO THE PUBLIC MEETING. TDD users should call Verizon relay service.

jy1-8

LANDMARKS PRESERVATION COMMISSION

■ PUBLIC HEARINGS

Notice is hereby given that pursuant to the provisions of Title 25, chapter 3 of the Administrative Code of the City of New York (Sections 25-307, 25-308, 25,309, 25-313, 25-318, 25-320) (formerly Chapter 8-A, Sections 207-6.0, 207-7.0, 207-12.0, 207-17.0, and 207-19.0), on Tuesday, **July 12, 2011 at 9:30 A.M.** in the morning of that day, a public hearing will be held in the Conference Room at 1 Centre Street, 9th Floor, Borough of Manhattan with respect to the following properties and then followed by a public meeting. Any person requiring reasonable accommodation in order to participate in the hearing or attend the meeting should call or write the Landmarks Commission no later than five (5) business days before the hearing or meeting.

CERTIFICATE OF APPROPRIATENESS BOROUGH OF BROOKLYN 11-6122 - Block 2090, lot 63 -258 Adelphi Street - Fort Greene Historic District An Italianate style brick and brownstone house, constructed c.1860. Application is to raise the parapets and construct a

roof deck. Community District 2.

Community District 2.

CERTIFICATE OF APPROPRIATENESS BOROUGH OF BROOKLYN 12-0763 - Block 2099, lot 6 -65 South Elliott Place - Fort Greene Historic District An altered early Italianate style frame rowhouse built c.1854. Application is to construct a rear yard addition. Zoned R6B.

CERTIFICATE OF APPROPRIATENESS BOROUGH OF BROOKLYN 11-7865 - Block 20, lot 6 -25 Jay Street, aka 19-27 Jay Street - DUMBO Historic District

A Renaissance Revival style factory building designed by Flemer & Koehler and built in 1892. Application is to construct a rooftop addition. Zoned MX-2/R-8A. Community District 2.

CERTIFICATE OF APPROPRIATENESS BOROUGH OF BROOKLYN 12-0014 - Block 326, lot 2 -59 Tompkins Place - Cobble Hill Historic District An Anglo-Italianate style rowhouse built in the early 1850s

An Anglo-Italianate style rowhouse built in the early 1850s. Application is to enlarge window openings and install new windows. Community District 6.

CERTIFICATE OF APPROPRIATENESS

BOROUGH OF BROOKLYN 12-0494 - Block 5096, lot 38 - 1511 Albemarle Road - Prospect Park South Historic District A Colonial Revival style house designed by Frank Freeman and built in 1899. Application is to replace windows. Community District 14.

CERTIFICATE OF APPROPRIATENESS

BOROUGH OF MANHATTAN 12-0280 - Block 196, lot 3, 4 - 404-406 Broadway - Tribeca East Historic District A mid-twentieth century commercial style store and office building, designed by Frederic P. Kelley & Arthur Paul Hess and built in 1938. Application is to replace windows installed without Landmarks Preservation Commission permits. Community District 1.

CERTIFICATE OF APPROPRIATENESS

BOROUGH OF MANHATTAN 09-4750 - Block 214, lot 6 - 407-411 Greenwich Street - Tribeca West Historic District A utilitarian store and loft building with Italianate style elements, designed by John M. Forster, and built in 1867. Application is to construct rooftop additions and to install new storefront infill. Zoned C6-2A. Community District 1.

CERTIFICATE OF APPROPRIATENESS

BOROUGH OF MANHATTAN 12-0751 - Block 530, lot 38 - 334 Bowery - NoHo Historic District Extension A Classical Revival style store and loft building designed by Charles M. Straub, and built in 1908-09. Application is to install storefront infill. Community District 2.

CERTIFICATE OF APPROPRIATENESS

BOROUGH OF MANHATTAN 11-7263 - Block 475, lot 7502 - 35 Wooster Street - SoHo-Cast Iron Historic District A French Renaissance style store and loft building designed by S. Curtiss Jr. and built in 1866. Application is to remove an access lift and replace the loading platform and storefront infill. Community District 2.

CERTIFICATE OF APPROPRIATENESS

BOROUGH OF MANHATTAN 11-9130 - Block 500, lot 19-112-114 Prince Street - SoHo-Cast Iron Historic District A cast iron store and loft building, designed by Richard Berger and built in 1889-90. Application is to install new storefront infill. Community District 2.

CERTIFICATE OF APPROPRIATENESS

BOROUGH OF MANHATTAN 12-0270 - Block 500, lot 21 - 110 Prince Street - SoHo-Cast Iron Historic District A one story stucco-clad building designed by John Truso and built in 1994. Application is to install storefront infill, and replace mechanical equipment. Community District 2.

CERTIFICATE OF APPROPRIATENESS

BOROUGH OF MANHATTAN 12-0257 - Block 496, lot 36 - 71 Spring Street - SoHo-Cast Iron Historic District Extension A Queen Anne style store building, designed by Schneider & Herter and built in 1889-90. Application is to modify storefront infill and install signage. Community District 2.

CERTIFICATE OF APPROPRIATENESS

BOROUGH OF MANHATTAN 11-9008 - Block 499, lot 37 - 109-111 Spring Street - SoHo-Cast Iron Historic District A store and loft building, designed by J.B. Snook, built in 1878. Application is to install storefront infill. Community District 2.

CERTIFICATE OF APPROPRIATENESS

BOROUGH OF MANHATTAN 11-0464 - Block 506, lot 16 - 30 Charlton Street - Charlton-King-Vandam Historic District An eclectic Georgian style apartment building built in 1927. Application is to legalize facade alterations, and the installation of windows, light fixtures, and intercom boxes all without Landmarks Preservation Commission permits, and to install through-wall air conditioning units. Community District 2.

CERTIFICATE OF APPROPRIATENESS

ROPOLIGH OF MANHATTAN 11 8409 RIG

BOROUGH OF MANHATTAN 11-8409 - Block 611, lot 21 - 137 7th Avenue South, aka 137-141 7th Avenue South - Greenwich Village Historic District A commercial building designed by Charles A. Platt Partners and built in 1999. Application is to alter the façade and install signage, awnings, and lighting. Community District 2.

CERTIFICATE OF APPROPRIATENESS

BOROUGH OF MANHATTAN 11-8561 - Block 618, lot 7504 - 122 Greenwich Avenue - Greenwich Village Historic District A modern glass building, designed by William Pederson and built in 2009. Application is to construct a rooftop trellis. Community District 2.

CERTIFICATE OF APPROPRIATENESS

BOROUGH OF MANHATTAN 12-1018 - Block 617, lot 55 - 20 7th Avenue - Greenwich Village Historic District A contemporary institutional building designed by Arthur A. Schiller and Albert Ledner and built in 1962-63. Application is to alter the ground floor, install canopies and rooftop mechanical equipment, and remove tiles from the facade. Community District 2.

CERTIFICATE OF APPROPRIATENESS BOROUGH OF MANHATTAN 11-6129 - Block 631, lot 42 -527 Hudson Street - Greenwich Village Historic District A vernacular building built in 1858. Application is to construct a roof railing, deck, pergola and skylight. Community District 2.

CERTIFICATE OF APPROPRIATENESS BOROUGH OF MANHATTAN 11-8108 - Block 631, lot 42-527 Hudson Street - Greenwich Village Historic District A vernacular building built in 1858. Application is to reconstruct the facade. Community District 2.

CERTIFICATE OF APPROPRIATENESS BOROUGH OF MANHATTAN 12-0190 - Block 645, lot 35 -410 West 13th Street - Gansevoort Market Historic District A modern building designed by Jack Suben and built in 2007. Application is to construct a rooftop addition. Zoned 8-B.

 $\label{eq:community District 2.}$ ADVISORY REPORT

BOROUGH OF MANHATTAN 11-7182 - Block 712, lot 11 - 440 West 15th Street - Gansevoort Market Historic District A Romanesque Revival style stables building, designed by Thomas R. Jackson, built in 1892-93. Application is to install signage. Community District 4.

CERTIFICATE OF APPROPRIATENESS BOROUGH OF MANHATTAN 12-0801 - Block 745, lot 61 -344 West 22nd Street - Chelsea Historic District A Greek Revival style rowhouse built in 1841. Application is to construct a rear yard addition and reconstruct the rear facade. Zoned R7-B. Community District 4.

CERTIFICATE OF APPROPRIATENESS BOROUGH OF MANHATTAN 11-8142 - Block 824, lot 50 -20 West 23rd Street - Ladies' Mile Historic District An Italianate style building built c.1854, and altered for commercial use in 1881. Application is to replace storefront infill and second floor windows. Community District 5.

CERTIFICATE OF APPROPRIATENESS

BOROUGH OF MANHATTAN 11-9182 - Block 822, lot 7501 - 11 West 20th Street - Ladies' Mile Historic District A neo-Renaissance style store and loft building designed by George W. Spitzer and built in 1901. Application is to replace windows. Community District 5.

CERTIFICATE OF APPROPRIATENESS

BOROUGH OF MANHATTAN 11-6093 - Block 856, lot 11 - 15 East 26th Street - Madison Square North Historic District A neo-Medieval style store, loft and office building designed by Maynicke & Franke and built in 1910-12. Application is to install a marquee and light fixtures. Community District 5.

CERTIFICATE OF APPROPRIATENESS BOROUGH OF MANHATTAN 10-9759 - Block 1122, lot 29 -91 Central Park West - Upper West Side/Central Park West Historic District

A neo-Renaissance style apartment building designed by Schwartz and Gross and built in 1928-29. Application is to amend the existing master plan governing the future installation of windows. Community District 7.

CERTIFICATE OF APPROPRIATENESS

BOROUGH OF MANHATTAN 12-0599 - Block 1202, lot 36 - 285 Central Park West - Upper West Side/Central Park West Historic District

A Beaux-Arts style apartment building designed by Robert Lyons and built in 1904-05. Application is to modify a window and install louvers. Community District 7.

CERTIFICATE OF APPROPRIATENESS BOROUGH OF MANHATTAN 12-0407 - Block 1125, lot 62 - 271-275 Columbus Avenue - Upper West Side Historic A neo-Grec style apartment building with Queen Anne style elements designed by Charles Buek and built in 1888-89. Application is to legalize the installation of an awning without Landmarks Preservation Commission permits. Community District 7.

CERTIFICATE OF APPROPRIATENESS

BOROUGH OF MANHATTAN 11-4862 - Block 1197, lot 18-51 West 83rd Street - Upper West Side/Central Park West Historic District

An Italianate style rowhouse built in 1870-74. Application is to construct rear yard and rooftop additions, and excavate the rear yard. Zoned R8D. Community District 7.

CERTIFICATE OF APPROPRIATENESS

BOROUGH OF MANHATTAN 11-7288 - Block 1381, lot 69 -2 East 67th Street - Upper East Side Historic District A neo-Italian Renaissance style apartment building designed by Rosario Candela and built in 1927-28. Application is to establish Master Plan governing the future installation of through-the-wall air conditioning units. Community District 8.

CERTIFICATE OF APPROPRIATENESS

BOROUGH OF MANHATTAN 11-8548 - Block 1382, lot 69-860 Fifth Avenue - Upper East Side Historic District An apartment building designed by Sylvan Bien and built in 1949-50. Application is to construct rooftop additions. Zoned R10. Community District 8.

CERTIFICATE OF APPROPRIATENESS

BOROUGH OF MANHATTAN 11-8149 - Block 1385, lot 57 -822 Madison Avenue - Upper East Side Historic District A neo-Grec style rowhouse, designed by Charles Buek and built in 1881-82; altered in the early 20th century, and again in the mid 20th century. Application is to modify the window openings in the two- story retail base. Community District 8.

CERTIFICATE OF APPROPRIATENESS

BOROUGH OF MANHATTAN 11-8434 - Block 1378, lot 21 711 Madison Avenue - Upper East Side Historic District A neo-Grec style rowhouse designed by Charles Baxter and built in 1877, altered in the 20th century. Application is to alter the East 63rd Street facade. Community District 8.

j28-jy12

NOTICE IS HEREBY GIVEN THAT PURSUANT to the provisions of 3020 of the New York City Charter and Chapter 3 of Title 24 of the Administrative Code of the City of New York (Sections 25-303 and 25-313) that on Tuesday, July 12, 2011 at 9:30 A.M., at the Landmarks Preservation Commission will conduct a public hearing in the Public Meeting Room of the Landmarks Preservation Commission, located at The Municipal Building, 1 Centre Street, 9th Floor North, City of New York with respect to the following proposed Landmarks and Landmark Sites. Any person requiring reasonable accommodation in order to participate in the hearing should call or write the Landmarks Preservation Commission, [Municipal Building, 1 Centre Street, 9th Floor North, New York, NY 10007, (212) 669-77001 no later than five (5) business days before the hearing. There will also be a public meeting on that day.

ITEMS TO BE HEARD

BOROUGH OF MANHATTAN

PUBLIC HEARING ITEM NO. 1

LP-2474

MACY'S BUILDING, 56 West 14th Street, Manhattan. Landmark Site: Borough of Manhattan Tax Map Block 577,

PUBLIC HEARING ITEM NO. 2

LP-2428

MARTHA WASHINGTON HOTEL, 27 East 29th Street (aka 27-31 East 29th Street; 30 East 30th Street), Manhattan. Landmark Site: Borough of Manhattan Tax Map Block 859,

j24-jy11

BOARD OF STANDARDS AND APPEALS

■ PUBLIC HEARING

JULY 19, 2011, 10:00 A.M.

NOTICE IS HEREBY GIVEN of a public hearing, Tuesday morning, July 19, 2011, 10:00 A.M., at 40 Rector Street, 6th Floor, New York, N.Y. 10006, on the following matters:

1045-67-BZ

APPLICANT - Michael A. Cosentino, for Thomas Abruzzi,

SUBJECT - Application June 14, 2011 - Extension of Time to obtain a Certificate of Occupancy for a previously approved Variance (§72-01 & 72-22) for an accessory parking lot to be used for adjoining commercial uses which expired on May 18, 2011. C2-2/R-2 zoning district.

PREMISES AFFECTED - 160-10 Crossbay, between 160th and 161st Avenue, Block 14030, Lots 6 & 20, Borough of

COMMUNITY BOARD #10Q

172-96-BZ

APPLICANT - Law Office of Mitchell Ross, for Don Mitchell, owner; D/B/A Mitchell Iron Works, lessee. SUBJECT - Application June 29, 2011 - Extension of Time to obtain a Certificate of Occupancy for an existing (Use Group 16) welding shop which expired on May 17, 2010; Waiver of the Rules. C1-3/R6 zoning district.

 $PREMISES\ AFFECTED-597/599\ Marcy\ Avenue,\ southeast$ corner of March and Vernon Avenue, Block 1759, Lot 7, Borough of Brooklyn

COMMUNITY BOARD #3BK

JULY 19, 2011, 1:30 P.M.

NOTICE IS HEREBY GIVEN of a public hearing, Tuesday afternoon, July 19, 2011, at 1:30 P.M., at 40 Rector Street, 6th Floor, New York, N.Y. 10006, on the following matters:

ZONING CALENDAR

51-11-BZ

APPLICANT - Law Office of Fredrick A. Becker, for Susan Sherer and Shimishon Sherer, owners.

SUBJECT – Application April 18, 2011 – Special Permit $(\S73-622)$ for the enlargement of an existing single family residence contrary to floor area and open space 23-141; yard less than the required rear yard 23-47. R2 zoning district. PREMISES AFFECTED - 1226 East 26th Street, west side of 26th Street, between Avenue L and Avenue M, Block 7643, Lot 55, Borough of Brooklyn.

COMMUNITY BOARD #14BK

APPLICANT - Sheldon Lobel, P.C., for Acadia 2914 Third Avenue LLC, owner; Third Avenue Bronx Fitness Group,

SUBJECT - Application April 25, 2011 - Special Permit $(\S73-36)$ to allow the operation of a physical culture establishment (Planet Fitness). C4-4 zoning district. PREMISES AFFECTED - 2914 Third Avenue, south of East 152nd Street, Third Avenue and Bergen Avenue, Block 2362, Lot 13, Borough of Bronx. COMMUNITY BOARD #1BX

56-11-BZ

APPLICANT - Sheldon Lobel, P.C., for Mr. Adam Cohen,

 $SUBJECT-Application\ April\ 25,\ 2011-Variance\ (\S72\text{-}21)$ for the enlargement of an existing one-family semi-detached residence contrary to (§ZR 22-11) and (§ZR 52-22) for nonconforming building; (§ZR 23-461(a)) side yard and (§ZR 23-141) exceeds maximum floor area. R2X zoning district. PREMISES AFFECTED - 957 East 7th Street, between Avenue L and Avenue and Avenue I, Block 6560, Lot 68, Borough of Brooklyn

COMMUNITY BOARD #12BK

57-11-BZ

APPLICANT - Sheldon Lobel, P.C., for 208 West 125th Street Associates, LLC, owner; 208 West 125th Street Fitness Group, LLC, lessee.

 $SUB\bar{J}ECT-Application$ May 2, 2011– Special Permit (§73-36) to allow the operation of a physical culture establishment (Planet Fitness). C6-3/C4-4D.

PREMISES AFFECTED – 208 West 125th Street and West 124th Street, west of Adam Clayton Powell Boulevard, Block 1930, Lot 37, Borough of Manhattan. COMMUNITY BOARD #10M

Jeff Mulligan, Executive Director

jy6-7

TRANSPORTATION

■ PUBLIC HEARINGS

NOTICE IS HEREBY GIVEN, pursuant to law, that the following proposed revocable consents, have been scheduled for a public hearing by the New York City Department of Transportation. The hearing will be held at 55 Water Street, 9th Floor, Room 945 commencing at 2:00 P.M. on Wednesday, July 13, 2011. Interested parties can obtain copies of proposed agreements or request sign-language interpreters (with at least seven days prior notice) at 55 Water Street, 9th Floor SW, New York, NY 10041, or by calling (212) 839-6550.

#1 In the matter of a proposed revocable consent authorizing New York City Housing Authority to continue to maintain and use existing pipes under and across West 129th Street, east of Frederic Douglass Boulevard, in the Borough of Manhattan. The proposed revocable consent is for a term of ten years from the date of approval by the Mayor to June 30,

There shall be no compensation required for this revocable consent

there shall be no security deposit and the filing of an insurance policy in the minimum amount of \$250,000/ \$1,000,000 for bodily injury and property damage for each occurrence in the aggregate amount of \$100,000.

#2 In the matter of a proposed revocable consent authorizing New York City Housing Authority to construct, maintain and use a pipe under and across West 129th Street, between Frederic Douglass Boulevard and Adam Clayton Powell Boulevard, in the Borough of Manhattan. The proposed revocable consent is for a term of ten years from the date of approval by the Mayor to June 30, 2022.

There shall be no compensation required for this revocable consent

there shall be no security deposit and the filing of an insurance policy in the minimum amount of \$250,000/ \$1,000,000 for bodily injury and property damage for each occurrence in the aggregate amount of \$100,000.

#3 In the matter of a proposed revocable consent authorizing 42nd and 10th Associates, LLC to construct, maintain and use electrical sockets, together with conduits in the east sidewalk of Tenth Avenue, south of West 42nd Street, and in the south sidewalk of West 42nd Street, east of Tenth Avenue, in the Borough of Manhattan. The proposed revocable consent is for a term of ten years from the date of approval by the Mayor to June 30, 2022, and provides among other terms and conditions for compensation payable to the City according to the following schedule:

For the period from the date of final approval to June 30, 2022 - \$225/annum

the maintenance of a security deposit in the sum of \$1,000 and the filing of an insurance policy in the minimum amount of 250,000/1,000,000 for bodily injury and property damage for each occurrence in the aggregate amount of \$100,000.

#4 In the matter of a proposed revocable consent authorizing Bruno A. Carullo Jr. to construct, maintain and use a fencedin area on the north sidewalk of 21st Avenue, east of 48th Street, in the Borough of Queens. The proposed revocable consent is for a term of ten years from the date of approval by the Mayor to June 30, 2022 and provides among others terms and condition for compensation payable to the city according to the following schedule:

From the Approval Date to June 30, 2022 - 100/annum.

the maintenance of a security deposit in the sum of \$3,000 and the filing of an insurance policy in the minimum amount of \$250,000/\$1,000,000 for bodily injury and property damage for each occurrence in the aggregate amount of \$100,000.

 $\pmb{#5}$ In the matter of a proposed revocable consent authorizing 65 Androvette Street, LLC to construct, maintain and use a force main, together with a manhole under, across and along the roadway of Androvette Street, Kreischer Street and Arthur Kill Road, in the Borough of Staten Island. The proposed revocable consent is for a term of ten years from the date of approval by the Mayor to June 30, 2022 and provides among others terms and condition for compensation payable to the city according to the following schedule:

For the date of Approval by the Mayor to June 30, 2012 -\$14,793/annum

For the period July 1, 2012 to June 30, 2013 - \$15,246 For the period July 1, 2013 to June 30, 2014 - \$15,699 For the period July 1, 2014 to June 30, 2015 - \$16,152 For the period July 1, 2015 to June 30, 2016 - \$16,605 For the period July 1, 2016 to June 30, 2017 - \$17,058 For the period July 1, 2017 to June 30, 2018 - \$17,511 For the period July 1, 2018 to June 30, 2019 - \$17,964 For the period July 1, 2019 to June 30, 2020 - \$18,417 For the period July 1, 2020 to June 30, 2021 - \$18,870 For the period July 1, 2021 to June 30, 2022 - \$19,323

the maintenance of a security deposit in the sum of \$19,400and the filing of an insurance policy in the minimum amount of \$250,000/\$1,000,000 for bodily injury and property damage for each occurrence in the aggregate amount of \$100,000.

j22-jy13

COURT NOTICES

SUPREME COURT

NOTICE

RICHMOND COUNTY **IA PART 74** NOTICE OF PETITION INDEX NUMBER (CY) 4020/11

In the Matter of Application of the CITY OF NEW YORK relative to acquiring title in fee simple absolute to certain real property where not heretofore acquired for

SNEDEN AVENUE from Eagan Avenue to Arden Avenue

in the Borough of Staten Island, City and State of New York.

PLEASE TAKE NOTICE that the Corporation Counsel of the City of New York intends to make application to the Supreme Court of the State of New York, Richmond County, IA Part 74, for certain relief.

The application will be made at the following time and place: At 360 Adams Street, in the Borough of Brooklyn, City and State of New York, on July 28, 2011, at 2:30 P.M., or as soon thereafter as counsel can be heard. The application is for an order:

- authorizing the City to file an acquisition map in the Office of the Clerk of Richmond County:
- 2) directing that upon the filing of said map, title to the property sought to be acquired shall vest in the
- 3) providing that just compensation therefor be ascertained and determined by the Supreme Court without a jury; and
- 4) providing that notices of claim must be served and filed within one calendar year from the date of service of the Notice of Acquisition for this proceeding.

The City of New York, in this proceeding, intends to acquire title in fee simple absolute to certain real property where not heretofore acquired for the same purpose, for street purposes, in the Borough of Staten Island, City and State of New York.

The description of the real property to be acquired is as

BEGINNING at the point formed by the intersection of the easterly side of Seguine Place with the northerly side of Sneden Avenue.

- $1. \ \ Running thence north 65 degrees 07 minutes 25 seconds$ east 500.15 feet to a point.
- Thence north 76 degrees 45 minutes 25 seconds east 54.53 feet to a point.
- Thence north 65 degrees 07 minutes 25 seconds east 73.47 feet to a point.
- Thence south 59 degrees 57 minutes 22 seconds east 59.88 feet to a point.
- Thence south 65 degrees 07 minutes 25 seconds west 721.45 feet to a point.
- Thence north 24 degrees 52 minutes 35 seconds west 78.81 feet to a point.
- Thence north 58 degrees 56 minutes 54 seconds west
- 81.39 feet to a point. Thence south 75 degrees 51 minutes 36 seconds west
- 157.14 feet to a point. Thence north 24 degrees 52 minutes 35 seconds west
- 42.75 feet to a point. 10. Thence north $\hat{75}$ degrees 51 minutes 36 seconds east
- 192.45 feet to a point. 11. Thence south 58 degrees 56 minutes 54 seconds east
- 14.10 feet to a point. 12. Thence north $\hat{75}$ degrees 51 minutes 36 seconds east
- 15.50 feet to a point. 13. Thence south 58 degrees 56 minutes 54 seconds east 85.29 feet to a point.

Thence south 24 degrees 52 minutes 45 seconds east 37.19

feet to the point or place of beginning.

Surveys, maps or plans of the property to be acquired are on file in the office of the Corporation Counsel of the City of New York, 100 Church Street, New York, New York 10007.

PLEASE TAKE FURTHER NOTICE THAT, pursuant to EDPL $\S 402(B)(4)$, any party seeking to oppose the acquisition must interpose a verified answer, which must contain specific denial of each material allegation of the petition controverted by the opponent, or any statement of new matter deemed by the opponent to be a defense to the proceeding. Pursuant to CPLR 403, said answer must be served upon the office of the Corporation Counsel at least seven (7) days before the date that the petition is noticed to

Dated: June 13, 2011, New York, New York MICHAEL A. CARDOZO Corporation Counsel of the City of New York 100 Church Street, Rm 5-235 New York, New York 10007 Tel. (212) 788-0710

SEE MAPS ON BACK PAGES

jy1-15

RICHMOND COUNTY **IA PART 74** NOTICE OF PETITION INDEX NUMBER (CY) 4021/11

In the Matter of the Application of the CITY OF NEW YORK, relative to acquiring title in fee, to real property needed for:

IONIA AVENUE FROM JEFFERSON BOULEVARD TO APPROXIMATELY 300 FEET NORTHEASTERLY OF JEFFERSON BOULEVARD, and

IONIA AVENUE FROM CARLTON BOULEVARD TO ARDEN AVENUE, and

THE NORTHEASTERLY AREA OF THE INTERSECTION OF IONIA AVENUE AND ARDEN

in the Borough of Staten Island, City and State of New York.

PLEASE TAKE NOTICE that the Corporation Counsel of the City of New York intends to make application to the Supreme Court of the State of New York, Richmond County, IA Part 74, for certain relief.

The application will be made at the following time and place: At 360 Adams Street, in the Borough of Brooklyn, City and State of New York, on July 28, 2011, at 2:30 P.M., or as soon thereafter as counsel can be heard.

The application is for an order:

- authorizing the City to file an acquisition map in 1) the Office of the Clerk of Richmond County:
- directing that upon the filing of said map, title to 2) the property sought to be acquired shall vest in the
- 3) providing that just compensation therefor be ascertained and determined by the Supreme Court without a jury; and
- 4) providing that notices of claim must be served and filed within one calendar year from the date of service of the Notice of Acquisition for this proceeding.

The City of New York, in this proceeding, intends to acquire title in fee simple absolute to certain real property where not heretofore acquired for the same purpose, for the installation of storm and sanitary sewers, and water mains, in the Borough of Staten Island City and State of New York.

The description of the real property to be acquired is as

Parts of lots 69 and 72 in block 5699 and parts of beds of Ionia Avenue and Arden Avenue between Arden Avenue and Carlton Boulevard

PARCELS 1, 1A, 2 AND 3

Beginning at a point formed by the intersection of the southwesterly line of the said Carlton Boulevard and southeasterly line of the said Ionia Avenue;

- Running thence, S $33^{\circ}23'48$ " W, along the southeasterly line of the said Ionia Avenue and continuing along the northwesterly line of tax lot 9 in Staten Island tax block 5698, for 720.00 feet to a point on the southwesterly line of the said tax lot 9 in Staten Island tax block 5698, said point being in the bed of Arden Avenue (80 feet wide);
- Thence, N 56°36'12" W, through the bed of Arden Avenue, for 60.00 feet to a point on a southeasterly line of tax lot 1 in Staten Island tax block 5699;
- Thence, N $33^{\circ}23'48''$ E, along the said southeasterly line of tax lot 1 in Staten Island tax block 5699 and 3. continuing along the northwesterly line of the said Ionia Avenue, for 120.00 feet to a point on the jog in the said southeasterly line of tax lot 1 in Staten Island tax block 5699;
- Thence, S 56°36'12" E, through the bed of Ionia 4. Avenue and along the said jog in southeasterly line of tax lot 1 in Staten Island tax block 5699, for 30.00 feet to a point;
- Thence, N 33°23'48" E, through the bed of Ionia Avenue and along the said southeasterly line of tax lot 1 in Staten Island tax block 5699, for 139.00 feet to a point on the northeasterly line of the said tax lot 1 in Staten Island tax block 5699;
- Thence, N 56°36'12" W, through the bed of Ionia Avenue and along the said northeasterly line of tax 6. lot 1 in Staten Island tax block 5699, for 30.00 feet to a point on the northwesterly line of the said Ionia
- Thence, N $33^{\circ}23'48$ " E, along the northwesterly line of the said Ionia Avenue, and part of the distance 7. through the tax lots 72 and 69 in Staten Island tax block 5699, for 461.00 feet to a point on the southwesterly line of the said Carlton Boulevard;
- Thence, S 56°36'12" E, across the bed of Ionia Avenue, for 60.00 feet back to the point of 8.

This parcel consists of parts of beds of Ionia Avenue and Arden Avenue and parts of tax lots 69 and 72 in Staten Island tax block 5699 as shown on the "Tax Map" of the City of New York, for Borough of Staten Island, as said "Tax Map" existed on February 16, 2006, and comprises an area of 39,030 square feet or 0.89601 acres.

Part of bed of Ionia Avenue between Jefferson **Boulevard and Arden Avenue**

PARCELS 4 AND 5

Beginning at a point formed by the intersection of the northeasterly line of the said Jefferson Boulevard and the northwesterly line of the said Ionia Avenue;

- Running thence, N 33°23'48" E, along the northwesterly line of the said Ionia Avenue, for 300.00 feet to a point;
- Thence, S $38^{\circ}10'06$ " E, across the bed of Ionia Avenue, for 63.25 feet to a point on the southeasterly line of the said Ionia Avenue; 2.
- Thence, S 33°23'48" W, along the southeasterly line of the said Ionia Avenue, for 280.00 feet to a point on the northeasterly line of the said Jefferson 3. Boulevard:
- Thence, N $56^{\circ}36'12"$ W, across the bed of the said Ionia Avenue, for 60.00 feet back to the point of 4.

This parcel consists of part of bed of Ionia Avenue and comprises an area of 17,400 square feet or 0.39945 acres.

Surveys, maps or plans of the property to be acquired are on file in the office of the Corporation Counsel of the City of New York, 100 Church Street, New York, New York 10007.

PLEASE TAKE FURTHER NOTICE THAT, pursuant to EDPL \S 402(B)(4), any party seeking to oppose the acquisition must interpose a verified answer, which must contain specific denial of each material allegation of the petition controverted by the opponent, or any statement of new matter deemed by the opponent to be a defense to the proceeding. Pursuant to CPLR 403, said answer must be served upon the office of the Corporation Counsel at least seven (7) days before the date that the petition is noticed to

April 29, 2011, New York, New York Dated: MICHAEL A. CARDOZO Corporation Counsel of the City of New York 100 Church Street, Rm 5-235 New York, New York 10007 Tel. (212) 788-0710

SEE MAPS ON BACK PAGES

jy1-15

PROPERTY DISPOSITION

CITYWIDE ADMINISTRATIVE **SERVICES**

MUNICIPAL SUPPLY SERVICES ■ SALE BY AUCTION

NOTICE IS HEREBY GIVEN of a public auction of City fleet vehicles consisting of cars, vans, light duty vehicles, trucks, heavy equipment and miscellaneous automotive equipment to be held on Wednesday, July 20, 2011 (SALE NUMBER

PUBLIC AUCTION SALE NUMBER 12001-B

12001-B). Viewing is on auction day only from 8:30 A.M. until 9:00 A.M. The auction begins at 9:00 A.M.

LOCATION: 570 Kent Avenue, Brooklyn, NY (in the Brooklyn Navy Yard between Taylor and Clymer Streets).

A listing of vehicles to be offered for sale in the next auction can be viewed on our web site, on the Friday prior to the sale date at: http://www.nyc.gov/autoauction or http://www.nyc.gov/autoauctions

Terms and Conditions of Sale can also be viewed at this site.

For further information, please call (718) 417-2155 or (718) 625-1313.

☞ jy7-20

SALE BY SEALED BID

SALE OF: 1 LOT OF SALVAGED ARCHITECTURAL ELEMENTS.

S.P.#: 11030

DUE: July 21, 2011

Use the following address unless otherwise specified in notice, to secure, examine or submit bid/proposal documents, vendor pre-qualification and other forms; specifications/blueprints; other information; and for opening and reading of bids at date and time specified above.

DCAS, Division of Municipal Supply Services, 18th Floor
Bid Room, Municipal Building, New York, NY 10007. For sales proposal, contact Gladys Genoves-McCauley (718) 417-2156.

SALE OF: 3 LOTS OF MISCELLANEOUS EQUIPMENT, USED/UNUSED.

S.P.#: 11027

DUE: July 12, 2011

Use the following address unless otherwise specified in notice, to secure, examine or submit bid/proposal documents, vendor pre-qualification and other forms; specifications/ blueprints; other information; and for opening and reading of bids at date and time specified above. DCAS, Division of Municipal Supply Services, 18th Floor Bid Room, Municipal Building, New York, NY 10007. For sales proposal contact Gladys Genoves-McCauley (718) 417-2156.

j28-jy12

SALE OF: 120,000 LBS. OF UNCLEAN BRASS WATER METERS, USED.

S.P.#: 11026

DUE: July 7, 2011

Use the following address unless otherwise specified in notice, to secure, examine or submit bid/proposal documents, vendor pre-qualification and other forms; specifications/ blueprints; other information; and for opening and reading of bids at date and time specified above.

DCAS, Division of Municipal Supply Services, 18th Floor
Bid Room, Municipal Building, New York, NY 10007. For sales proposal contact Gladys Genoves-McCauley (718) 417-2156.

j23-jy7

POLICE

OWNERS ARE WANTED BY THE PROPERTY CLERK DIVISION OF THE NEW YORK CITY POLICE DEPARTMENT.

The following listed property is in the custody, of the Property Clerk Division without claimants.

Recovered, lost, abandoned property, property obtained from prisoners, emotionally disturbed, intoxicated and deceased persons; and property obtained from persons incapable of caring for themselves

Motor vehicles, boats, bicycles, business machines, cameras, calculating machines, electrical and optical property, furniture, furs, handbags, hardware, jewelry, photographic equipment, radios, robes, sound systems, surgical and musical instruments, tools, wearing apparel, communications equipment, computers, and other miscellaneous articles.

INQUIRIES

Inquiries relating to such property should be made in the Borough concerned, at the following office of the Property Clerk.

FOR MOTOR VEHICLES (All Boroughs):

Auto Pound, 129-01 31 College Point, NY 11354, (718) 445-0100 Gowanus Auto Pound, 29th Street and 2nd

Avenue, Brooklyn, NY 11212, (718) 832-3852 Erie Basin Auto Pound, 700 Columbia Street, Brooklyn, NY 11231, (718) 246-2029 L OTHER PROPERTY FOR AI

Manhattan - 1 Police Plaza, New York, NY 10038, (212) 374-4925.

Brooklyn - 84th Precinct, 301 Gold Street, Brooklyn, NY 11201, (718) 875-6675. Bronx Property Clerk - 215 East 161 Street,

Bronx, NY 10451, (718) 590-2806.

Queens Property Clerk - 47-07 Pearson Place, Long Island City, NY 11101, (718) 433-2678. Staten Island Property Clerk - 1 Edgewater Plaza, Staten Island, NY 10301, (718) 876-8484.

j1-d31

PROCUREMENT

"The City of New York is committed to achieving excellence in the design and construction of its capital program, and building on the tradition of innovation in architecture and engineering that has contributed

to the City's prestige as a global destination. The contracting opportunities for construction/construction services and construction-related services that appear in the individual agency listings below reflect that commitment to excellence.'

ADMINISTRATION FOR CHILDREN'S **SERVICES**

■ SOLICITATIONS

Human / Client Services

NON-SECURE DETENTION GROUP HOMES -Negotiated Acquisition – Judgment required in evaluating proposals - PIN# 06811N0004 – DUE 05-31-13 AT 2:00 P.M. – The Administration for Children's Services, Division of Youth and Family Justice is soliciting applications from organizations interested in operating non-secure detention group homes in New York City. This is an open-ended solicitation; applications will be accepted on a rolling basis until 2:00 P.M. on 5/31/13.

Use the following address unless otherwise specified in notice, to secure, examine or submit bid/proposal documents, vendor pre-qualification and other forms; specifications/blueprints; other information; and for opening and reading of bids at date and time specified above.

Administration for Children's Services, 150 William Street, 9th Floor, New York, NY 10038.

Patricia Chable (212) 341-3505; Fax: (212) 341-3625;

j1-n14

CITYWIDE ADMINISTRATIVE SERVICES

MUNICIPAL SUPPLY SERVICES

patricia.chabla@dfa.state.ny.us

SOLICITATIONS

Goods

ASPHALT PAVING MIX/COLD PATCHING RE-AD -Competitive Sealed Bids – PIN# 8571100807 – DUE 07-22-11 AT 10:30 A.M.

Use the following address unless otherwise specified in notice, to secure, examine or submit bid/proposal documents, vendor pre-qualification and other forms; specifications/ blueprints; other information; and for opening and reading of bids at date and time specified above.

Department of Citywide Administrative Services, 1 Čentre Street, 18th Floor, New York, NY 10007. Anna Wong (212) 669-8610; Fax: (212) 669-7603; dcasdmssbids@dcas.nyc.gov

☞ jy7

Goods & Services

FORKLIFTS, ELECTRIC, TRAINING, REPAIR, SERVICE – Competitive Sealed Bids – PIN# 8571100710 – DUE 08-02-11 AT 10:30 A.M.

Use the following address unless otherwise specified in notice, to secure, examine or submit bid/proposal documents, vendor pre-qualification and other forms; specifications blueprints; other information; and for opening and reading of bids at date and time specified above. Department of Citywide Administrative Services, 1 Centre Street, 18th Floor, New York, NY 10007. Anna Wong (212) 669-8610; Fax: (212) 669-7603; dcasdmssbids@dcas.nyc.gov **☞** jy7

AWARDS

Goods

SHELF STABLE FRUITS, VEG., FISH, DESSERTS / DOC – Competitive Sealed Bids – PIN# 8571100677 – AMT: \$3,062.30 – TO: Mivila Corp DBA Mivila Foods, 226 Getty Avenue, Paterson, NJ 07503.

■ SHELF STABLE FRUITS, VEG., FISH, DESSERTS /

DOC – Competitive Sealed Bids – PIN# 8571100677 – AMT: \$62,539.68 – TO: Universal Coffee Corp., 123 47th Street, P.O. Box 320187, Brooklyn, NY 11232.

• ASPHALT CEMENT, BULK DELIVERY RE-AD -Competitive Sealed Bids – PIN# 8571100310/11B0013 – AMT: \$20,111,915.00 – TO: Peckham Asphalt Resale Corp. dba Parco, 20 Haarlem Avenue, White Plains, NY 10603. ● BOOKS, RECORD/CUSTOM LEDGER FOR NYPD –
Competitive Sealed Bids – PIN# 8571100162 – AMT: \$1,875,000.00 - TO: Stratton Binding Corp., 67 34th Street, 5th Floor, Brooklyn, NY 11230.

IT EQUIPMENT FOR NYPD - Intergovernmental Purchase – PIN# 8571100699/13590662 – AMT: \$299,262.46 – TO: Edac Systems, Inc., 10970 Pierson Drive, Fredericksburg, VA 22408. GSA Contract #GS-35F-5840H.

Suppliers wishing to be considered for a contract with the General Services Administration of the Federal Government are advised to contact the Small Business Utilization Center, Jacob K. Javits Federal Building, 26 Federal Plaza, Room 18-130, NY, NY 10278 or by phone at 212-264-1234.

☞ jy7

■ VENDOR LISTS

Goods

ACCEPTABLE BRAND LIST – In accordance with PPB Rules, Section 2-05(c)(3), the following is a list of all food items for which an Acceptable Brands List has been

Mix, Biscuit - AB-14-1:92

Mix, Bran Muffin - AB-14-2:91 Mix, Corn Muffin - AB-14-5:91

Mix, Pie Crust - AB-14-9:91 Mixes, Cake - AB-14-11:92A Mix, Egg Nog - AB-14-19:93 Canned Beef Stew - AB-14-25:97

Canned Ham Shanks - AB-14-28:91
 Canned Corned Beef Hash - AB-14-26:94
 Canned Boned Chicken - AB-14-27:91
 Canned Corned Beef - AB-14-30:91
 Canned Ham, Cured - AB-14-29:91

13. Complete Horse Feed Pellets - AB-15-1:92
14. Canned Soups - AB-14-10:92D
15. Infant Formula, Ready to Feed - AB-16-1:93

16. Spices - AB-14-12:95 17. Soy Sauce - AB-14-03:94 18. Worcestershire Sauce - AB-14-04:94

Application for inclusion on the above enumerated Acceptable Brand Lists for foods shall be made in writing and addressed to: Purchase Director, Food Unit, Department of Citywide Administrative Services, Division of Municipal Supply Services, 1 Centre Street, 18th Floor, New York, NY 10007, (212) 669-4207.

j5-d31

EQUIPMENT FOR DEPARTMENT OF SANITATION -In accordance with PPB Rules, Section 2.05(c)(3), an

acceptable brands list will be established for the following equipment for the Department of Sanitation: A. Collection Truck Bodies

B. Collection Truck Cab Chassis

C. Major Component Parts (Engine, Transmission, etc.)

Applications for consideration of equipment products for inclusion on the acceptable brands list are available from: Vendor Relations, Department of Citywide Administrative Services, Division of Municipal Supply Services, 1 Centre Street, 18th Floor, New York, NY 10007. (212) 669-8610.

OPEN SPACE FURNITURE SYSTEMS - CITYWIDE - In accordance with PPB Rules, Section 2.05(c)(3), an Acceptable Brands List, #AB-17W-1:99, has been established for open space furniture systems.

Application for consideration of product for inclusion on this acceptable brands list shall be made in writing and addressed to: Vendor Relations, Department of Citywide Administrative Services, Division of Municipal Supply Services, 1 Centre Street, 18th Floor, New York, NY 10007, (212) 669-8610.

j5-d31

☞ jy7

COMPTROLLER

ACCOUNTANCY

AWARDS

Services (Other Than Human Services)

CAFR PRINTING AND RELATED SERVICES – Request for Proposals – PIN# 0152009CAFRPRT01 – AMT: \$300,000.00 – TO: Command Financial Press Corp.,

75 Varick Street, New York, NY 10013.

ENVIRONMENTAL PROTECTION

WASTEWATER TREATMENT

■ SOLICITATIONS

Services (Other Than Human Services)

SERVICE AND REPAIR OF AIR CONDITIONING SYSTEMS, SOUTH REGION – Competitive Sealed Bids – PIN# 826111292ACS – DUE 07-26-11 AT 11:30 A.M. BROOKLYN, QUEENS, AND STATEN ISLAND. CONTRACT 1292-ACS: Document Fee \$80.00. There will be a pre-bid conference on 7/19/2011 at $10{:}00$ A.M. at $96{-}05$ Horace Harding Expressway, 2nd Floor, Conference Room #4. The project manager for this job is Nabil El-Ghannam (718) 595-6289. Please be advised that this contract is subject to the Project Labor Agreement.

Use the following address unless otherwise specified in notice, to secure, examine or submit bid/proposal documents, vendor pre-qualification and other forms; specifications/ blueprints; other information; and for opening and reading of bids at date and time specified above.

Department of Environmental Protection, 59-17 Junction Boulevard, 17th Floor, Flushing, NY 11373. Greg Hall (718) 595-3236; g.hall@dep.nyc.gov

☞ jy7

HEALTH AND HOSPITALS CORPORATION

The New York City Health and Hospitals Corporation is regularly soliciting bids for supplies and equipment at its Central Purchasing Offices, 346 Broadway, New York City, Room 516, for its Hospitals and Diagnostic and Treatment Centers. All interested parties are welcome to review the bids that are posted in Room 516 weekdays between 9:00 a.m. and 4:30 p.m. For information regarding bids and the bidding process, please call (212) 442-4018.

j1-d31

☞ jy7

■ SOLICITATIONS

BRADLEY HAND WASHING LAVATORIES WITH ACCESSORIES – Competitive Sealed Bids – PIN# QHN2011-1112EHC – DUE 08-03-11 AT 2:00 P.M. Use the following address unless otherwise specified in notice, to secure, examine or submit bid/proposal documents, vendor pre-qualification and other forms; specifications/ blueprints; other information; and for opening and reading of bids at date and time specified above. Queens Health Network, 82-68 164th Street, "S" Building, 2nd Floor, Jamaica, NY 11432.

Boris Goltzman (718) 883-6000; Fax: (718) 883-6220; Goltzmbo@nychhc.org

ARMSTRONG TILES - Competitive Sealed Bids -PIN# QHN2011-1111EHC - DUE 08-01-11 AT 2:00 P.M.

Use the following address unless otherwise specified in notice, to secure, examine or submit bid/proposal documents, vendor pre-qualification and other forms: specifications/ blueprints; other information; and for opening and reading of bids at date and time specified above.

Queens Health Network, 82-68 164th Street, "S" Building, 2nd Floor, Jamaica, NY 11432. Boris Goltzman (718) 883-6000; Fax: (718) 883-620;

goltzmbo@nychhc.org

As a minimum qualification requirement for (1) the serious and persistent mentally ill populations, the proposer must be incorporated as a not-for-profit organization, and (2) for the young adult populations, the proposer must document site control and identify the source of the capital funding and being used to construct or renovate the building.

HEALTH AND MENTAL HYGIENE

Human/Client Services

CONGREGATE – Competitive Sealed Proposals – Judgment required in evaluating proposals - PIN# 81608PO076300R0X00-R – DUE 09-18-12 AT 4:00 P.M.

- The Department is issuing a RFP to establish 3,000 units of citywide supportive housing in newly constructed or rehabilitated single-site buildings for various homeless

populations pursuant to the New York III Supported Housing agreement. The subject RFP will be open-ended and proposals will be accepted on an on-going basis. The RFP is

available on-line at http://www.nyc.gov/html/doh/html/acco/acco-rfp-nynycongregate-

20070117-form.shtml. A pre-proposal conference was held on March 6, 2007 at 2:00 P.M. at 125 Worth Street, 2nd Floor Auditorium, New York, N.Y. Any questions regarding this

Additorium, New York, N.Y. Any questions regarding this RFP must be sent in writing in advance to Contracting Officer at the above address or e-mailed to the above address. All proposals must be hand delivered at the Agency Chief Contracting Officer, Gotham Center, CN#30A, 42-09 28th Street, 17th Floor, Queens, NY 11101-4132, no later than September 18, 2012.

AGENCY CHIEF CONTRACTING OFFICER

NEW YORK/NY III SUPPORTED HOUSING

SOLICITATIONS

Health and Mental Hygiene, ACCO, Gotham Center, CN#30A, 42-09 28th Street, 17th Floor, Queens, NY 11101-4132. Huguette Beauport (347) 396-6633; hbeaupor@health.nyc.gov

a6-s17

HOUSING AUTHORITY

SOLICITATIONS

Construction / Construction Services

WINDOWS REPLACEMENT AT MARLBORO HOUSES – Competitive Sealed Bids – PIN# WA1106070 – DUE 07-27-11 AT 10:30 A.M. – Bid documents are available Monday through Friday, 9:00 A.M. to 4:00 P.M., for a \$25.00 fee in the form of a money order or certified check made payable to NYCHA payable to NYCHA.

Use the following address unless otherwise specified in notice, to secure, examine or submit bid/proposal documents, vendor pre-qualification and other forms; specifications/blueprints; other information; and for opening and reading of bids at date and time specified above. Housing Authority, 90 Church Street, 11th Floor, New York, NY 10007. Gloria Guillo, MPA, CPPO, (212) 306-3121;

Fax: (212) 306-5151; gloria.guillo@nycha.nyc.gov

≠ jy7

PURCHASING

SOLICITATIONS

Goods

SCO-APRON, BIB TYPE - Competitive Sealed Bids -SCO# 28421,2 GV – DUE 07-21-11 AT 10:37 A.M.

Housing Authority, 23-02 49th Avenue, 5th Floor, Long Island City, NY 11101. Gerard Valerio (718) 707-5929.

✓ jy7

SCO-SHEETING FLAME RETARDENT – Competitive Sealed Bids - SCO# 28475 GV - DUE 07-14-11 AT 10:30

Housing Authority, 23-02 49th Avenue, 5th Floor Long Island City, NY 11101. Gerard Valerio (718) 707-5929.

☞ jy7

HUMAN RESOURCES ADMINISTRATION

AGENCY CHIEF CONTRACTING OFFICER

■ AWARDS

Human/Client Services

PERMANENT AND TRANSITIONAL CONGREGATE HOUSING – Competitive Sealed Proposals – Judgment required in evaluating proposals - PIN# 06911H067509 – AMT: \$4,118,855.00 – TO: Westside Federation for Senior and Supportive Housing, 2345 Broadway, NY, NY 10024. E-PIN: 09611P0049009. Term: 4/1/11 - 3/31/20.

PARKS AND RECREATION

CONTRACT ADMINISTRATION **■ SOLICITATIONS**

Construction / Construction Services

CONSTRUCTION OF CS 134 COMMUNITY IMPROVEMENT GARDEN AND CONSTRUCTION OF A COMFORT STATION – Competitive Sealed Bids – DUE 08-09-11 AT 10:30 A.M. – PIN# 8462011X340C01 - Located on the West side of Bristow Street PIN# 8462011B068C01 - Located of the prolongation of Argyle Road

Located on the West side of Bristow Street between Freeman and Jennings Streets, The Bronx, known as Contract #X340109M. E-PIN: 84611B0150.

Located on the prolongation of Argyle Road at the Parade Ground, Brooklyn, known as Contract #B068-108MA. E-PIN:

This procurement is subject to participation goals for MBEs and/or WBEs as required by Local Law 129 of 2005

Bid documents are available for a fee of \$25.00 in the Blueprint Room, Room #64, Olmsted Center, from 8:00 A.M. to 3:00 P.M. The fee is payable by company check or money order to the City of NY, Parks and Recreation. A separate check/money order is required for each project. The Company name, address and telephone number as well as the project contract number must appear on the check/money order. Bidders should ensure that the correct company name, address, telephone and fax numbers are submitted by your company/messenger service when picking up bid documents.

Parks and Recreation, Olmsted Center, Room 64, Flushing Meadows Corona Park, Flushing, NY 11368. Juan Alban (718) 760-6771; Juan. Alban@parks.nyc.gov

REVENUE AND CONCESSIONS

■ SOLICITATIONS

Services (Other Than Human Services)

RENOVATION, OPERATION AND MAINTENANCE OF A RESTAURANT, SNACK BAR, AND BOAT RENTAL – Competitive Sealed Proposals – Judgment required in evaluating proposals - PIN# R5-R, SB, BT-2011 – DUE 08-29-11 AT 3:00 P.M. – At the Boathouse at Clove Lakes Park. Staten Island.

There will be a recommended site visit on Thursday, July 21, 2011 at 3:00 P.M. We will be meeting at the restaurant entrance. If you are considering responding to this RFP, please make every effort to attend this recommended site visit.

TELECOMMUNICATION DEVICE FOR THE DEAF (TDD) 212-504-4115

Parks and Recreation, The Arsenal-Central Park, 830 Fifth Avenue, Room 407, New York, NY 10021. Charlotte Hall (212) 360-3407; Fax: (212) 360-3434; charlotte.hall@parks.nyc.gov

☞ jy7-20

YOUTH AND COMMUNITY DEVELOPMENT

SOLICITATIONS

Goods & Services

DYCD ONLINE SOFTWARE – Sole Source – Available only from a single source - PIN# 26012DONSS – DUE 07-11-11 AT 2:00 P.M. – The Department of Youth and Community Development intends to enter into a sole source agreement with Corporate Staff Services, Inc., for the DYCD Online Software. Any firm which believes it can also provide the required software is invited to do so indicate by letter or e-mail.

Department of Youth and Community Development, 156 William Street, 2nd Floor, New York, NY 10038. Michael Owh (212) 442-5982; Fax: (212) 676-8129; mowh@dycd.nyc.gov

j30-jy7

LATE NOTICES

ECONOMIC DEVELOPMENT CORPORATION

CONTRACTS

■ SOLICITATIONS

Goods & Services

FIVE BOROUGHS LABOR SERVICES, CONSULTANT SERVICES – Request for Proposals – PIN# 23570002 – DUE 07-29-11 AT 4:00 P.M. – Provide on-site training, supervision and labor for general maintenance services including, but not limited to, graffiti removal, vacant lot cleanup, cleaning out and/or securing of City-owned buildings, minor landscaping, minor concrete work, minor carpentry work, debris removal from City streets, litter removal from City-owned properties, snow removal and other general maintenance services at locations designated by NYCEDC throughout the City of New York.

The majority of consultant staff providing these services will be assigned to NYCEDC's Graffiti Free NYC program (GFNYC). GFNYC is the City's first ever street-by-street graffiti removal service. GFNYC provides services to both public and private properties citywide. GFNYC employs unique, state-of-the-art spray painting and pressure washing equipment that is placed on small EDC-owned vehicles, which enable the mobility and flexibility for crews to easily address areas marred by graffiti.

NYCEDC plans to select a consultant on the basis of factors stated in the RFP which include, but are not limited to: the quality of the proposal, experience of key staff identified in the proposal, experience and quality of any subcontractors proposed, demonstrated successful experience in performing services similar to those encompassed in the RFP and the proposed fee.

Companies who have been certified with the New York City Department of Small Business Services as Minority and Women Owned Business Enterprises ("M/WBE") are strongly encouraged to apply. To learn more about M/WBE certification and NYCEDC's M/WBE program, please visit www.nycedc.com/mwbeprogram.

An optional informational session will be held on Friday, July 15th 2011 at 2:30 P.M. at NYCEDC. Those who wish to attend should RSVP by email to lsrfp@nycedc.com on or before Wednesday, July 13th, 2011.

Respondents may submit questions and/or request clarifications from NYCEDC no later than 4:00 P.M. on Tuesday, July 19th, 2011. Questions regarding the subject matter of this RFP should be directed to lsrfp@nycedc.com. Answers to all questions will be posted by Friday, July 22nd, 2011, to www.nycedc.com/RFP.

Please submit five (5) sets of your proposal to NYCEDC.

Use the following address unless otherwise specified in notice, to secure, examine or submit bid/proposal documents, vendor pre-qualification and other forms; specifications/ blueprints; other information; and for opening and reading of bids at date and time specified above.

Economic Development Corp., 110 William Street, 6th Floor,

Economic Development Corp., 110 William Street, 6th Floo New York, NY 10038. Maryann Catalano (212) 312-3969; Fax: (212) 312-3918; lsrfp@nycedc.com

☞ jy7

SANITATION

AGENCY CHIEF CONTRACTING OFFICER

■ SOLICITATIONS

Construction / Construction Services

REPLACEMENT OF ROLL-UP DOOR, GRILLE AND MASONRY WORK AT CENTRAL REPAIR SHOP – Competitive Sealed Bids – PIN# 82711RR00014 – DUE 08-18-11 AT 11:00 A.M. – 52-35 58th Street, Woodside, Queens, N.Y. Bid Estimate: \$200,000. There is a \$40.00 refundable deposit for this bid document, postal money order only accepted. Please make payable to "Comptroller, City of New York".

Optional pre-bid conference July 21, 2011 at 11:00 A.M., 44 Beaver Street, 12th Floor Conference Room, NY, NY 10004. Last day for questions is 07/29/11 at 3:00 P.M., please contact Frank Mitchell at (212) 437-4542, or e-mail at fmitchell@dsny.nyc.gov.

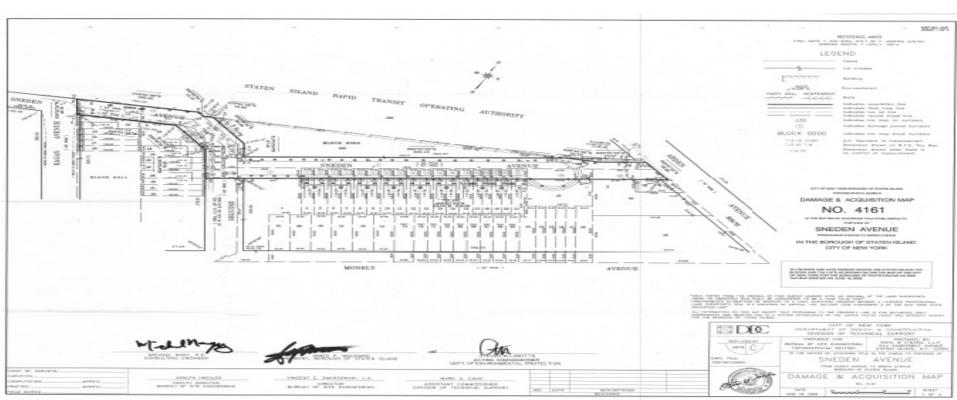
In accordance with Schedule A of the bid document, if your bid is over \$500,000, you must submit a certified check or money order equal to 5 percent of the Bid amount or Bid Bond with Penal Sum equal to 10 percent of the Bid amount. "This Procurement is subject to Local Law 129 of 2005." This Procurement is subject to a Project Labor Agreement (PLA). VSID#: 75325.


Use the following address unless otherwise specified in notice, to secure, examine or submit bid/proposal documents, vendor pre-qualification and other forms; specifications/ blueprints; other information; and for opening and reading of bids at date and time specified above.

Department of Sanitation, 51 Chambers Street, Room 806, New York, NY 10007. ACCO, (917) 237-5358; phone (917) 237-5357.

☞ jy7

COURT NOTICE MAPS FOR SNEDEN AVENUE STATEN ISLAND





COURT NOTICE MAPS FOR IONIA AVENUE STATEN ISLAND

