


THE CITY RECOR

Official Journal of The City of New York



VOLUME CXXXVIII NUMBER 3

WEDNESDAY, JANUARY 5, 2011

\mathbf{PR}	ICE	\$4 .	00

TABLE OF CONTENTS
PUBLIC HEARINGS & MEETINGS
Banking Commission
Brooklyn Borough President
Staten Island Borough President25
City Council
City Planning Commission
Community Board
Franchise and Concession Review
Committee
In Rem Foreclosure Release Board
Independent Budget Office35

Landmarks Preservation Commission 35
Transportation
PROPERTY DISPOSITION
Citywide Administrative Services36
Municipal Supply Services36
Sale by Auction
Police
PROCUREMENT
Citywide Administrative Services36
Municipal Supply Services36
Vendor Lists36
Correction
Central Office of Procurement

Design and Construction
Contract Section
Economic Development Corporation36
Contracts
Health and Hospitals Corporation
Health and Mental Hygiene37
Agency Chief Contracting Officer37
Homeless Services
Office of Contracts and Procurement37
Housing Authority
Purchasing Division
Juvenile Justice 37

Parks and Recreation
Capital Projects Division
Revenue and Concessions
Police
Contract Administration Unit
SPECIAL MATERIALS
Environmental Protection
Probation
Transportation
Changes in Personnel
READERS GUIDE

THE CITY RECORD

MICHAEL R. BLOOMBERG, Mayor

EDNA WELLS HANDY, Commissioner, Department of Citywide Administrative Services, **ELI BLACHMAN,** Editor of The City Record.

Published Monday through Friday, except legal holidays by the Department of Citywide Administrative Services of the City of New York under Authority of Section 1066 of the New York City Charter.

Subscription–\$500 a year; daily, \$4.00 a copy (\$5.00 by mail) POSTMASTER: Send address changes to THE CITY RECORD, 1 Centre Street, Room 2208, New York, N.Y. 10007 - 1602

Subscription Changes/Information

1 Centre Street, Room 2208 New York N.Y. 10007-1602 Telephone (212) 669-8252

1 Centre Street, Room 2208 New York N.Y. 10007-1602 Telephone (212) 669-8252

The City of New York Home Page provides Internet access via the WORLD WIDE WEB to solicitations and awards http://www.nyc.gov/cityrecord

Periodicals Postage Paid at New York, N.Y.

PUBLIC HEARINGS AND MEETINGS

See Also: Procurement; Agency Rules

BANKING COMMISSION

Editorial Office

PLEASE TAKE NOTICE THAT THERE WILL BE A Meeting of the Banking Commission on Monday, January 10, 2011 at 11:30 A.M. in the Conference Room at 66 John Street, 12th Floor, Manhattan.

BROOKLYN BOROUGH PRESIDENT

■ PUBLIC HEARINGS

UNIFORM LAND USE REVIEW PROCEDURE

NOTICE IS HEREBY GIVEN that, pursuant to Sections 82and 197-C of the New York City Charter, the Brooklyn Borough President will hold a public hearing on the following matters in the Borough President's Court Room, Brooklyn Borough Hall, 209 Joralemon Street, Brooklyn, New York 11201, commencing at 6:00 P.M. on Wednesday, January 5, 2011.

CALENDAR ITEM 1 CARROLL STREET REZONING ZONING MAP AMENDMENT **COMMUNITY DISTRICT 6** 090225ZMK

In the matter an application submitted by the Center for Negative Thinking LLC pursuant to Sections 197-c and 201 of the New York City Charter for an amendment of the zoning Map, changing from an M1-1 District to an R6B District property bounded by a line 100 feet southwesterly of President Street, a line 240 feet northwesterly of Columbia Street, Carroll Street, and a line 375 feet northwesterly of Columbia Street.

CALENDAR ITEM 2 20-30 CARROLL STREET REZONING ZONING MAP AMENDMENT **COMMUNITY DISTRICT 6** 110118ZMK

In the matter an application submitted by the NYC Department of City Planning pursuant to Sections 197-c and 201 of the New York City Charter for an amendment of the Zoning Map, changing from an M1-1 District to an R6B District property bounded by Carroll Street, a line 260 feet northwesterly of Columbia Street, a line midway between Carroll Street and Summit Street, and a line 380 feet northwesterly of Columbia Street.

CALENDAR ITEM 3 HOWARD AVENUE REZONING 542/556 HOWARD AVENUE ZONING MAP AMENDMENT **COMMUNITY DISTRICT 16** 070579ZMK

In the matter of an application submitted by S&H Glazer Bros., Inc. pursuant to Sections 197-c and 201 of the New York City Charter for an amendment to the Zoning Map changing from a C8-2 District property bounded by Eastern Parkway, Howard Avenue, and Pitkin Avenue; and, establishing within the proposed R6A District a C2-4 District bounded by Eastern Parkway, Howard Avenue, and Pitkin

Note: To request a sign language interpreter, or to request TTD services, call Mr. Kevin Parris at (718) 802-3856 at least five business days before the day of the hearing.

d29-j5

STATEN ISLAND BOROUGH PRESIDENT

■ PUBLIC MEETINGS

NOTICE OF PUBLIC MEETING of the Staten Island Borough Board on Wednesday, January 5, 2011 in Conference Room 122 at 5:30 P.M. at the Staten Island Borough Hall, Stuyvesant Place, Staten Island, New York 10301.

d28-j5

CITY COUNCIL

PUBLIC HEARING

NOTICE IS HEREBY GIVEN THAT the Council has scheduled the following public hearings on the matters indicated below:

The Subcommittee on Zoning and Franchises will hold a public hearing on the following matters in the Council Committee Room, 250 Broadway, 16th Floor. New York City, New York 10007, commencing at 9:30 A.M. on Tuesday, January 11, 2011:

DRESSLER

BROOKLYN CB - 1 20115171 TCK

Application pursuant to Section 20-226 of the Administrative Code of the City of New York, concerning the petition of 149 Broadway Restaurant, LLC, d/b/a Dressler, for a revocable consent to continue to maintain and operate an unenclosed sidewalk café located at 149 Broadway.

BELL BOULEVARD REZONING

QUEENS CB - 11 C 080293 ZMQ

Application submitted by LRHC Bayside N.Y. Inc. pursuant to Sections 197-c and 201 of the New York City Charter for an amendment of the Zoning Map, Section No. 11a:

1. eliminating from within an existing R6B District a C1-2 District bounded by Bell Boulevard, the southerly boundary line of the Long Island Railroad right-of-way (Northside Division), a line 100 feet easterly of Bell Boulevard, and 42nd Avenue; and

2. establishing within an existing R6B District a C2-2 District bounded by Bell Boulevard, the southerly boundary line of the Long Island Railroad right-ofway (Northside Division), a line 100 feet easterly of Bell Boulevard, and 42nd Avenue;

as shown on a diagram (for illustrative purposes only) dated July 26, 2010.

LOWER DENSITY GROWTH MANAGEMENT TEXT AMENDMENT AND COMMERCIAL CORRIDOR REZONING

STATEN ISLAND CBs - 1, 2 and 3 C 110069 ZMR Application submitted by the Department of City Planning pursuant to Sections 197-c and 201 of the New York City Charter for an amendment of the Zoning Map, Section Nos. 20d, 26c, 27a, 33c and 33d:

- eliminating from within an existing R3-1 District a C1-2 District bounded by Victory Boulevard, Saybrook Street, a line 150 feet southerly of Victory Boulevard, and Richmond Avenue;
- 2. eliminating from within an existing R3X District a C1-2 District bounded by Victory boulevard, Richmond Avenue, Clifton Street, and a line 150 feet westerly of Richmond Avenue;
- establishing within an existing R3-1 District a C1-2 District bounded by:
 - Eton Place, a westerly boundary line of Willowbrook Park and its northerly prolongation, a northerly boundary line of Willowbrook Park and its westerly prolongation, and Richmond Avenue:
 - Saxon Avenue, Steinway Avenue, a line b. 200 feet northeasterly of Travis Avenue, a line 100 feet southeasterly of Richmond Avenue, Travis Avenue, and Richmond Avenue:
 - Slater Boulevard, a line 150 feet southeasterly of Hylan Boulevard, a line midway between Slater Boulevard and Seaver Avenue, a line 100 feet southeasterly of Hylan Boulevard, a line 40 feet southwesterly of Seaver Avenue, and Hvlan Boulevard:
 - Goodall Street, a line 100 feet southeasterly d. of Hylan Boulevard, Walnut Avenue, and Hylan Boulevard:
 - Armstrong Avenue, a line 100 feet southeasterly of Hylan Boulevard, Groton Street, and Hylan Boulevard;
 - f. Littlefield Avenue, a line 100 feet southeasterly of Hylan Boulevard, Winchester Avenue, and Hylan Boulevard; and
 - a line 40 feet northeasterly of Oceanic Avenue, a line 100 feet southeasterly of Hylan Boulevard, Oceanic Avenue, a line 175 feet southeasterly of Hylan Boulevard, Richmond Avenue, and Hylan Boulevard;
- establishing within an existing R3-1 District a C2-24. District bounded by:
 - Victory Boulevard, Saybrook Street, a line 150 feet southerly of Victory Boulevard, a line 150 feet easterly of Richmond Avenue, a line 520 feet southerly of Victory Boulevard, and Richmond Avenue:
 - Walnut Avenue, a line 75 feet b. southeasterly of Hylan Boulevard,

- Armstrong Avenue, and Hylan Boulevard;
- Groton Street, a line 100 feet southeasterly c. of Hylan Boulevard, Littlefield Avenue, and Hylan Boulevard;
- establishing within an existing R3-2 District a C1-2 5. District bounded by:
 - a southerly boundary line of Willowbrook Park and its westerly prolongation, a westerly boundary line of Willowbrook Park, a northerly boundary line of Willowbrook Park and its westerly prolongation, and Richmond Avenue;
 - a southerly boundary line of Willowbrook b. Park and its westerly prolongation, a westerly boundary line of Willowbrook Park, a northerly boundary line of Willowbrook Park and its westerly prolongation, Richmond Avenue, the easterly prolongation of a line 100 feet northerly of Knapp Street, a line 100 feet westerly of Richmond Avenue, Rivington Avenue, and Richmond Avenue; and
 - Travis Avenue, Richmond Avenue, and c. Draper Place;
- establishing within an existing R3-2 District a C2-2 6. District bounded by Rockland Avenue, a line 100 feet easterly of Richmond Avenue, and Saxon Avenue, and Richmond Avenue;
- establishing within an existing R3A District a C1-2 7. District bounded by:
 - William Avenue, Hylan Boulevard, Armstrong Avenue, and a line 150 feet northwesterly of Hylan Boulevard; and
 - Ridgecrest Avenue, Hylan Boulevard, b. Richmond Avenue, and a line 100 feet northwesterly of Hylan Boulevard;
- establishing within an existing R3X District a C1-2 $\,$ 8. District bounded by:
 - Forest Street, Richmond Avenue, a line a. 75 feet southerly of Forest Street, and a line 100 feet westerly of Richmond Avenue; and
 - Draper Place, Richmond Avenue, and b. Travis Avenue;
- establishing within an existing R3X District a C2-2 $\,$ 9. District bounded by Victory Boulevard, Richmond Avenue, Clifton Street, and a line 350 feet westerly of Richmond Avenue; and
- 10. establishing within an existing R5 District a C1-2 District bounded by Naughton Avenue, a line 150 feet northwesterly of Hylan Boulevard, the northwesterly centerline prolongation of Slater Boulevard, Hylan Boulevard, Seaver Avenue, and Joyce Street;

as shown on a diagram (for illustrative purposes only) dated September 13, 2010, and subject to the conditions of CEQR Declaration E-262.

LOWER DENSITY GROWTH MANAGEMENT TEXT AMENDMENT AND COMMERCIAL CORRIDOR REZONING

N 110070 ZRY

Application submitted by the Department of City Planning pursuant to Section 201 of the New York City Charter for an amendment of the Zoning Resolution of the City of New York, pertaining to medical offices and day care centers in the Borough of Staten Island and Bronx Community Board 10, and commercial regulations.

Matter in <u>underline</u> is new, to be added; Matter in strikeout is old, to be deleted; Matter within # # is defined in Section 12-10: * * * indicates where unchanged text appears in the Zoning

Article I: General Provisions

Chapter 2 Construction of Language and Definitions

DEFINITIONS Words in the text or tables of this Resolution which are #italicized# shall be interpreted in accordance with the provisions set forth in this Section.

School

A "school" is:

- an institution providing full-time day instruction (a) and a course of study that meets the requirements of Sections 3204, 3205, and 3210 of the New York State Education Law; or
- (b) a nursery school or kindergarten:
 - (1) whose annual session does not exceed the school sessions for full-time day schools prescribed in Section 3204 of the New York State Education Law; and

- (2)which is operated by the Board Department of Education, or any established religious organization as part of an elementary school; or
- (c) A child care service operating under a permit issued pursuant to Section 47.03 of the New York City Health Code.

Article II: Residence District Regulations

Chapter 2

Use Regulations

USES PERMITTED AS-OF-RIGHT

Use Group 4

R1 R2 R3 R4 R5 R6 R7 R8 R9 R10

A. Community facilities

***Ambulatory diagnostic or treatment health care facilities, limited to public, private, for-profit or not-for-profit medical, health and mental health care facilities in which patients are diagnosed or treated by health care professionals, licensed by the New York State Department of Education or successor agency for medical, health or mental health conditions, and where such patients are ambulatory rather than admitted. Such facilities shall not include the practice of veterinary medicine, #physical culture or health establishments#, or ophthalmic dispensing. In #buildings# containing #residences#, such facilities shall be limited to locations below the level of the first #story# ceiling, except that such facilities may be located on a second #story# provided there is separate access from the outside or directly from a portion of such facility located on the ground floor.

C. #Accessory uses#

- st A #use# in Use Group 4, marked with an asterisk, is not permitted in R1or R2 Districts as-of-right.
- ** Use of #railroad or transit air space# is subject to the provisions of Section 22-41 (Air Space over Railroad or Transit Rights-of-Way or Yard).
- *** Not permitted in R1 or R2 Districts<u>.</u> and, in <u>In</u> R3A, R3X, R3-1, R4A, R4B or R4-1 Districts, such #use# shall be limited to a maximum of 1,500 square feet of #floor area#. However, in R3A, R3X, R3-1, R4A, or R4-1 Districts in #lower density growth management areas#, ambulatory diagnostic or treatment health care facilities shall be limited, on any #zoning lot#, to 1,500 square feet of #floor area#, including #cellar# space, except that where a #zoning lot# contains a hospital or nursing home as defined in the New York State Hospital Code, such 1,500 square feet restriction shall not include #cellar# space.

Chapter 3

Bulk Regulations for Residential Buildings in **Residence Districts**

APPLICABILITY AND GENERAL PURPOSES

Lower density growth management areas

For areas designated as #lower density growth management areas # pursuant to Section 12-10 (DEFINITIONS), the $\,$ underlying district regulations shall apply to all #reside ts# or #enlargements#. Such regulations are superseded or supplemented as set forth in the following Sections:

Section 11-45 (Authorizations or Permits in Lower Density Growth Management Areas)

Section 12-10 (DEFINITIONS - Floor area; Lower density growth management area, and Private road)

Section 22-14 (Use Group 4 - Ambulatory diagnostic or <u>treatment health care facilities</u>)

Section 23-12 (Permitted Obstructions in Open Space)

Section 23-141 (Open space and floor area regulations in R1, R2, R3, R4 or R5 Districts)

Section 23-32 (Minimum Lot Area or Lot Width for Residences)

Section 23-33 (Special Provisions for Existing Small Lots)

Section 23-35 (Special Provisions for Zoning Lots Containing Certain Community Facility Uses in Lower Density Growth Management Areas)

Section 23-44 (Permitted Obstructions in Required Yards or Rear Yard Equivalents)

ction 23-461 (Side yards for single- or two family residences)

Section 23-462 (Side yards for all other residential buildings)

Section 23-532 (Required rear yard equivalents)

Section 23-631 (Height and setback in R1, R2, R3, R4 and R5 Districts)

Section 23-711 (Standard minimum distance between buildings)

Section 23-881 (Minimum distance between lot lines and building walls in lower density growth management areas)

Section 24-013 (Exceptions to the bulk regulations of this

Chapter)

Section 24-04 (Modification of Bulk Regulations in Certain Districts)

Section 25-028 (Applicability of regulations to certain community facility uses in lower density growth management

Section 25-22 (Requirements Where Individual Parking Facilities Are Provided)

Section 25-23 (Requirements Where Group Parking Facilities Are Provided)

Section 25-31 (General Provisions)

 $\underline{Section\ 25\text{-}331\ (Exceptions\ to\ application\ of\ waiver\ provisions)}$

Section 25-62 (Size and Location of Spaces)

Section 25-621 (Location of parking spaces in certain districts)

Section 25-622 (Location of parking spaces in lower density growth management areas)

Section 25-624 (Special parking regulations for certain community facility uses in lower density growth management areas)

Section 25-631 (Location and width of curb cuts in certain

Section 25-632 (Driveway and curb cut regulations in lower density growth management areas)

Section 25-64 (Restrictions on Use of Open Space for Parking)

Section 25-66 (Screening)

Section 26-00 (Applicability of this Chapter)

Section 26-30 (SPECIAL REGULATIONS FOR DEVELOPMENTS WITH PRIVATE ROADS IN LOWER DENSITY GROWTH MANAGEMENT AREAS), inclusive

Section 32-11 (Use Groups 1 and 2)

Section 32-433 (Ground floor use in C1, C2 and C4 Districts in the Borough of Staten Island)

Section 37-10 (APPLICABILITY OF ARTICLE II, CHAPTER 6, TO DEVELOPMENTS WITH PRIVATE ROADS)

Section 37-20 (SPECIAL REGULATIONS FOR LOWER DENSITY GROWTH MANAGEMENT AREAS IN THE BOROUGH OF STATEN ISLAND, inclusive

Section 54-313 (Single- or two-family residences with noncomplying front yards or side yards)

Section 105-702 (Applicability of lower density growth management area regulations)

Section 107-412 (Special bulk regulations for certain community facility uses)

Section 107-421 (Minimum lot area and lot width for zoning lots containing certain community facility uses)

Section 107-62 (Yard, Court and Parking Regulations)

Section 107-464 (Side yards for permitted non-residential use)

Section 119-05 (Applicability of Parking Location Regulations)

Section 119-214 (Tier II requirements for driveways and

Section 128-052 (Applicability of Article 1, Chapter 2)

LOT AREA AND LOT WIDTH REGULATIONS

Minimum Lot Area or Lot Width for Residences R1 R2 R3 R4 R5 R6 R7 R8 R9 R10

Regulations Applying in Special Situations

Special Provisions for Zoning Lots Divided by District **Boundaries**

23-35

Special Provisions for Zoning Lots Containing Certain Community Facility Uses in Lower Density Growth **Management Areas**

In R1, R2, R3A, R3X, R3-1, R4A, and R4-1 districts in #lower density growth management areas#, the minimum #lot area# and #lot width# regulations of this Section shall apply to any #zoning lot# containing #buildings# used for:

- ambulatory diagnostic or treatment health care facilities, as listed in Section 22-14 (Use Group 4), except where such #zoning lot# contains #buildings# used for hospitals or nursing homes as defined in the New York State Hospital Code; and
- (b) child care service as listed under the definition of #school# in Section 12-10 (DEFINITIONS), except where such #zoning lot# contains #buildings# used for houses of worship, or, for #zoning lots that do not contain #buildings# used for houses of worship, where the amount of #floor area# used for child care services is equal to 25 percent or less of the amount of # floor area# permitted for #community facility use# on the #zoning lot#.

The minimum #lot area# for such #zoning lots# containing

ambulatory diagnostic or treatment health care facilities shall be 5,700 square feet, and the minimum #lot area# for such #zoning lots# containing child care services shall be 10,000 square feet. Where such #uses# are located in the same #building#, the minimum #lot area# shall be 10,000 square feet. In addition, each such #zoning lot# shall have a minimum #lot width# of 60 feet. Such #lot width# shall be applied as set forth in the definition of #lot width# in Section 12-10, provided that such #lot# width# shall also be met along at least one #street line# of the #zoning lot#. No #building#, or portion thereof, shall be permitted between opposing #side lot lines# where such #lot lines# would be nearer to one another at any point than 60 feet.

Chapter 4

Bulk Regulations for Community Facility Buildings in Residence Districts

APPLICABILITY, GENERAL PURPOSES AND **DEFINITIONS** 24-01

Applicability of this Chapter

The #bulk# regulations of this Chapter apply to any #community facility building# or any #building# used partly for a #community facility use# on any #zoning lot# located in any #Residence District# in which such #building# is permitted. As used in this Chapter, the term "any #building#" shall therefore not include a #residential building#, the #bulk# regulations for which are set forth in Article II, Chapter 3. In addition, the #bulk# regulations of this Chapter, or of specified sections thereof, also apply in other provisions of this Resolution where they are incorporated by cross reference.

When two or more #buildings# on a single #zoning lot# are used in any combination for #community facility uses# and #residential# or other permitted #uses#, the regulations set forth in Sections 24-11 to 24-163, inclusive, relating to Floor Area and Lot Coverage Regulations, shall apply as if such #buildings# were a single #building# used partly for #community facility use#.

However, in R3A, R3X, R3-1, R4A, R4-1, R4B or R5B Districts, except for #community facility uses# that have received tax exempt status from the New York City Department of Finance, orits successor, pursuant to Section 420 of the New York State Real Property Tax Law, or its essor, the #bulk# regulations of this Chapter shall apply only to a #building# that is usedentirely for #community facility uses# and the #bulk# regulations of Article II, Chapter 3, shall apply to any #building# that is used partly for #community facility use# and partly for #residential use# pt as otherwise permitted in Section 24 04 (Modifications of Bulk Regulations in Certain Districts).

Exceptions to the bulk regulations of this Chapter R1 R2 R3 R4 R5

#Buildings# used partly for #community facility

Except as provided in paragraph (b) of this Section, in R3A, R3X, R3-1, R4A, R4-1, R4B or R5B Districts, the #bulk# regulations of this Chapter shall apply only to a #zoning lot# or portion of a #zoning lot# which contains a #community facility building#, and the #bulk# regulations of Article II, Chapter 3 shall apply to any #zoning lot# or portion of a #zoning lot# which contains any #building# that is used partly for #community facility use# and partly for #residential use#. In such districts, the #bulk# regulations of this Chapter may apply to the #community facility# portion of a #building# that is used partly for #community facility use# and partly for #residential use# only where:

- such #community facility use# has received (1) tax-exempt status from the New York City Department of Finance, or its successor, pursuant to Section 420 of the New York State Real Property Tax Law, or
- (2)such #building# has received an authorization pursuant to Section 24-04 (Modifications of Bulk Regulations in Certain Districts).
- #Buildings# containing certain #community facility uses# in #lower density growth management areas#

In the districts indicated, in #lower density growth management areas#, the #bulk# regulations of this Chapter shall not apply to any #zoning lot# containing #buildings# used for:

- (1) ambulatory diagnostic or treatment health care facilities, as listed in Section 22-14 (Use Group 4), except where such #zoning lot# contains #buildings# used for hospitals or nursing homes as defined in the New York State Hospital Code; or
- (2)child care service as listed under the definition of #school# in Section 12-10 (DEFINITIONS), except where such #zoning lot# contains #buildings# used for houses of worship, or, for #zoning lots# that do not contain #buildings# used for houses of worship, the amount of #floor area# used for child care services is equal to 25 percent or less of the amount of # floor area# permitted for #community facility use# on the #zoning lot#.

In lieu thereof, the #residential bulk# regulations of Article II Chapter 3 (Bulk Regulations for Residential Buildings in Residence Districts) shall apply, except that:

- the provisions of Section 23-44 (Permitted (i) Obstructions in Required Yards or Rear Yard Equivalents) shall be modified to prohibit parking spaces of any kind within a #front yard#;
- in lieu of Sections 23-46 (Minimum (ii) Required Side Yards) and 23-66 (Required Side and Rear Setbacks), Sections 24-35 (Minimum Required Side Yards) and 24-55 (Required Side and Rear Setbacks) shall apply; and
- (iii) for child care services in R1 and R2 Districts, the provisions of paragraph (9) of Section 12-10, definition of #floor area#, pertaining to #floor area# exclusions for the lowest story of a residential #building#, shall not apply.

24-04

Modification of Bulk Regulations in Certain Districts R3-1 R3A R3X R4-1 R4A R4B R5B

In the districts indicated, except for #developments# subject to the provisions of paragraph (b) of Section 24-013 (Exceptions to the bulk regulations of this Chapter) the City Planning Commission may, upon application, authorize #developments# pursuant to the #bulk# regulations of this Chapter, provided that the Commission finds that:

- the design of the #development# ensures adequate separation of #uses# and sufficient independent access to each #use#; and
- the #floor area# designated for #community facility (b) use# is designed in a manner that is consistent with such #use# and physically distinguishes such space from that designated for #residential use#.

The Commission may prescribe additional safeguards to prevent the conversion of such #community facility use# to #residential use#.

Applications for authorizations shall be referred to the affected Community Board for a period of at least 30 days for comment. The City Planning Commission shall grant in whole or in part or deny the application within 60 days of the completion of the Community Board review period.

Chapter 5

Accessory Off-Street Parking and Loading Regulations

Off-street Parking Regulations

GENERAL PURPOSES AND DEFINITIONS

25-02

Applicability

Applicability of regulations to certain community facility uses in lower density growth management areas

In #lower density growth management areas# other than R6 and R7 Districts in Community District 10, Borough of the Bronx, all #zoning lots# containing #buildings# used for:

- ambulatory diagnostic or treatment health care (a) facilities, as listed in Section 22-14 (Use Group 4), except where such #zoning lot# contains #buildings# used for hospitals or nursing homes as defined in the New York State Hospital Code; or
- child care service as listed under the definition of (b) #school# in Section 12-10 (DEFINITIONS), except where such #zoning lot# contains #buildings# used for houses of worship; or, for #zoning lots# that do not contain #buildings# used for houses of worship, the amount of #floor area# used for child care services is equal to 25 percent or less of the amount of # floor area# permitted for #community facility use# on the #zoning lot# shall not be subject to the <u>following provisions:</u>
 - (1) the parking location provisions of Sections 25-622 (Location of parking spaces in lower density growth management areas) and 25-623 (Location of parking spaces for community facility uses);
 - (2) the driveway and curb cut provisions of Sections 25-632 (Driveway and curb cut regulations in lower density growth management areas) and 25-634 (Curb cut regulations for community facilities);
 - the open space provisions of Section 25-64 (3) (Restrictions on Use of Open Space for parking); and
 - the screening provisions of Section 25-66 (4) (Screening).

In lieu thereof, all such #zoning lots# shall comply with the provisions of Section 25-624 (Special parking regulations for certain community facility uses in lower density growth management areas).

In addition, where the #uses# listed in paragraphs (a) and (b) of this Section result from a change of #use#, the provisions of Section 25-31 (General Provisions) shall be modified to require #accessory# off-street parking spaces for such #uses#. However, the requirements of Sections 25-31 and 25-624 may be modified for #zoning lots# containing #buildings# with such changes of #use# where the Chairperson of the City Planning Commission certifies to the Commissioner of Buildings that such modifications are necessary due to the location of existing #buildings# on the #zoning lot#, and such requirements have been complied with to the maximum extent feasible.

25-30

REQUIRED ACCESSORY OFF-STREET PARKING SPACES FOR PERMITTED NONRESIDENTIAL USES

General Provisions

R1 R2 R3 R4 R5 R6 R7 R8 R9 R10

In all districts, as indicated, #accessory# off-street parking spaces, open or enclosed, shall be provided in conformity with the requirements set forth in the table at the end of this Section for all new #development# after December 15, 1961 for the #uses# listed in the table. In addition, all other applicable requirements of this Chapter shall apply as a condition precedent to the #use# of such #development#.

REQUIRED OFF-STREET PARKING SPACES FOR NON-RESIDENTIAL USES

Type of #use#

Parking Spaces Required in Relation

to Specified Unit of Measurement

District

FOR COMMUNITY FACILITY USES:

Ambulatory diagnostic or treatment health care facilities listed in Use Group 4

Square feet of #floor area# and #cellar# space, except #cellar# space #used# for storage

In #lower density growth management areas#, all #cellar# space, including storage space, shall be used to determine parking requirements.

None required - R7-2 R7A R7D R7X R8 R9 R10

1 per 400 - R3

1 per 500 - R4 R5

1 per 800 - R6 R7-1 R7B

Square feet of #floor area#:

None required - R3 R4 R5 R6 R7 R8 R9 R10 1 per 1,000 sq. ft. – R1 R2 R3 R4 R5 for child care services in ${\color{red}\#lower\ density\ growth\ management\ areas\#}$

1 per 1,500 - R1 R2

Requirements in the table are in addition to the area used for ambulance parking.

** Requirements in the table apply only to the #floor area# not used for storage

25-33

Waiver of Requirements for Spaces below Minimum Number

 $R1\ R2\ R3\ R4\ R5\ R6\ R7\ R8\ R9\ R10$

Exceptions to application of waiver provisions R1 R2 R3 R4 R5 R6 R7 R8 R9 R10

In all districts, as indicated, the waiver provisions of Section 25-33 (Waiver of Requirements for Spaces below Minimum Number) shall not apply to the following types of #uses#:

Agricultural #uses#, including greenhouses, nurseries or truck gardens;

Ambulatory diagnostic or treatment health care facilities in R3, R4A and R4-1 districts in #lower density growth management areas#. However, such waivers shall apply where such #use# is located in such areas on the same #zoning lot# as a hospital or nursing home as defined in the New York State Hospital Code, and shall apply where such #use# is located in such areas on any #zoning lot# in an R6 or R7 District in Community District 10, Borough of the Bronx; Outdoor tennis courts;

Camps, overnight or day;

#Schools# in R1 and R2 Districts, child care services in R1, R2, R3, R4A and R4-1 districts in #lower density growth management areas#. However, such waivers shall apply where child care services are located in such districts on the same #zoning lot# as a house of worship, and shall apply where child care services located in such districts on #zoning lots# that do not contain houses of worship where the amount of #floor area# used for child care services is equal to 25percent or less of the amount of #floor area# permitted for #community facility use# on the #zoning lot#,

25-60

ADDITIONAL REGULATIONS FOR PERMITTED OR REQUIRED ACCESSORY OFFSTREET PARKING

25-62

Size and Location of Spaces R1 R2 R3 R4 R5 R6 R7 R8 R9 R10

In all districts, as indicated, for all #accessory# off-street parking spaces, open or enclosed, each 300 square feet of unobstructed standing or maneuvering area shall be considered one parking space. However, an area of less than 300 square feet, but in no event less than 200 square feet, may be considered as one space, where the layout and design of the parking area are adequate to permit convenient access and maneuvering in accordance with regulations promulgated by the Commissioner of Buildings, or where the developer or applicant for a building permit or certificate of occupancy certifies that such spaces will be fully attended.

In any case where a reduction of the required area per parking space is permitted on the basis of the developer's certification that such spaces will be fully attended, it shall be set forth in the certificate of occupancy that paid attendants employed by the owners or operators of such spaces shall be available to handle the parking and moving of automobiles at all times when such spaces are in use.

In no event shall the dimensions of any parking stall be less than 18 feet long and 8 feet, 6 inches wide.

However, the width of a parking stall may be reduced to eight feet for #detached#, #semidetached# or #zero lot line buildings# on a #zoning lot# where not more than four #accessory# parking spaces are required if such #accessory# parking spaces are located in a #side lot ribbon# and are subject to the provisions of Section 25-621 (Location of parking spaces in certain districts).

In the Borough of Staten Island and in #lower density growth management areas# in Community District 10, Borough of the Bronx, for #community facility uses#, each required parking space in a parking area not within a #building# shall be within a parking stall accessed from a travel aisle, where each such stall and aisle complies with the maneuverability standards of paragraph (b) of Section 36-58 (Parking Lot Maneuverability and Curb Cut Regulations). The use of an attendant shall be permitted only where necessary to accommodate additional, non-required parking spaces within the travel aisles. For such open parking areas with 18 or more spaces, or greater than 6,000 square feet in area, the provisions of Section 37-90 (Parking Lots) shall also apply.

25-624 Special parking regulations for certain community facility uses in lower density growth management areas

In #lower density growth management areas#, other than R6 and R7 Districts in Community District 10, Borough of the Bronx, all #zoning lots# containing #buildings# used for:

- ambulatory diagnostic or treatment health care (a) facilities, as listed in Section 22-14 (Use Group 4), except where such #zoning lot# contains #buildings# used for hospitals or nursing homes as defined in the New York State Hospital Code; and
- (b) child care service as listed under the definition of #school# in Section 12-10 (DEFINITIONS), except where such #zoning lot# contains #buildings# used for houses of worship, and, for #zoning lots# that do not contain #buildings# used for houses of worship, the amount of #floor area# used for child care services is equal to 25 percent or less of the amount of # floor area# permitted for #community facility use# on the #zoning lot# shall comply with the following provisions:
 - #Accessory# off-street parking spaces (1) shall be permitted only within a #building# or in any open area on the #zoning lot# that is not between the $\# street \ line \# \ and \ the \ \# street \ wall \# \ or$ prolongation thereof of the #building#.
 - (2) The maneuverability provisions of paragraphs (b) of Section 36-58 (Parking Lot Maneuverability and Curb Cut Regulations) shall apply to all such #zoning lots#. No tandem parking shall be permitted.
 - (3) The curb cut provisions of paragraph (c) of Section 36-58 (Parking Lot Maneuverability and Curb Cut $\underline{Regulations}) \ shall \ apply \ to \ all \ such$ #zoning lots#, except that, for #zoning lots# with less than 75 feet of #street# frontage, a minimum distance of four feet from other curb cuts on adjacent #zoning lots# shall be maintained.
 - For #zoning lots# in R1, R2, R3A, R3X, (4)R3-1, R4A and R4-1 Districts with #buildings# containing child care services, a driveway shall be required for drop-off and pick-up of users of the child care facility. Such driveway shall have a minimum width of 15 feet and a maximum <u>width of 18 feet and shall serve one-way</u> traffic. Such driveway shall include a designated area for the drop-off and pickup of users of the facility with a minimum length of 25 feet and a minimum width of 10 feet. Such drop-off and pick-up area shall abut a sidewalk with a minimum width of four feet that connects to the child care facility entrance and all public sidewalks. No parking spaces shall be located within such driveway. Where the width of the #street# frontage of the #zoning lot# accessing such driveway is 75 feet or less, the minimum percentage of #front yard# required to be planted pursuant to Section 23-451 (Planting requirement) shall be reduced to 25 percent,
 - (5) For any #zoning lot# containing child care services, driveways and open #accessory# off-street parking spaces may occupy no more than 50 percent of the #lot area# not covered by #buildings#. For #zoning lots# containing ambulatory diagnostic or treatment health care facilities, driveways and open #accessory# off-street parking spaces may occupy no more than 66 percent of the #lot area# not covered by #buildings#.
 - All parking areas not within a #building# (6) shall be screened from adjoining #zoning

lots# and #streets# by a landscaped strip at least four feet wide densely planted with evergreen shrubs at least four feet high at time of planting, and of a type that may be expected to form a yearround dense screen at least six feet high within three years. Such screening shall be maintained in good condition at all times.

Any lighting provided in off-street (7) parking areas shall be directed away from #residences#.

25-625 Special certification to modify the parking regulations for certain community facility uses in lower density

growth management areas

(b)

In #lower density growth management areas#, other than R6 and R7 Districts in Community District 10, Borough of the Bronx, all #enlargements#, alterations and conversions on #zoning lots# containing #buildings# used for:

- (a) ambulatory diagnostic or treatment health care facilities, as listed in Section 22-14 (Use Group 4), except where such #zoning lot# contains #buildings# used for hospitals or nursing homes as defined in the New York State Hospital Code; and
 - child care service as listed under the definition of #school# in Section 12-10 (DEFINITIONS), except where such #zoning lot# contains #buildings# used for houses of worship, and, for #zoning lots# that do not contain #buildings# used for houses of worship, the amount of #floor area# used for child care services is equal to 25 percent or less of the amount of # floor area# permitted for #community facility use# on the #zoning lot# may modify the amount of #accessory# off-street parking required pursuant to Section 25-31 (General Provisions), or the special parking regulations of paragraphs (3), (4), and (5) of Section 25-624 (Special parking regulations for certain community facility uses in lower density growth management areas), where a site plan provided by the applicant demonstrates to the Chairperson of the City Planning Commission that the manner in which an existing #building# is placed upon the site restricts the ability to comply with such requirements, and where the Chairperson certifies to the Department of Buildings to the maximum extent feasible, the #enlargement#, alteration or conversion complies with such requirements.

Article III: Commercial District Regulations

Chapter 2 Use Regulations

32-11 Use Groups 1 and 2

 $\mathrm{C1}\;\mathrm{C2}\;\mathrm{C3}\;\mathrm{C4}\;\mathrm{C5}\;\mathrm{C6}$

Use Groups 1 and 2, as set forth in Section 22-11 and Section 22-12. However, in C3A Districts, Use Group 2 shall be limited to #single#-or #two-family detached# or #zero lot line

In #lower density growth management areas# in the Borough of Staten Island, except C3A Districts, Use Groups 1 and 2 shall be permitted only within #mixed buildings#. except that in C4 1 Districts that occupy at least four acres within a #block#, and in other C4-1 Districts for #zoning lots# that, on December 21, 2005, were greater than 20,000 square feet, #residences# shall be allowed only by special permit of the City Planning Commission, pursuant to Section 74-49 (Residential Use in C4 1 Districts in The Borough of St Island). However, no #residences# shall be allowed on the following #zoning lots#, except by special permit pursuant to Section 74-49 (Residential Use in C4-1 Districts in The Borough of Staten Island):

- any #zoning lot# in a C4-1 District, where such (a) district occupies at least four acres within a #block#, or
- any other #zoning lot# in a C4-1 District, where such #zoning lot# had a #lot area# greater than 20,000 square feet on December 21, 2005, or on any subsequent date.

SUPPLEMENTARY USE REGULATIONS

32-43

Ground Floor Use in Certain Locations

Ground floor use in C1, C2 and C4 Districts in the **Borough of Staten Island**

In all C1, C2 and C4 Districts in the Borough of Staten Island, #uses# on the ground floor of a #building# shall be limited to non-#residential uses#. The level of the finished floor of such ground floor shall be located not higher than two feet above nor lower than two feet below the as built level of the adjoining #street#.

Non #residential uses# shall have a depth of at least 30 feet from the #street wall# of the #building# and extend along the entire width of the #building# except for lobbics and entrances to #accessory# parking spaces, provided such lobbies and entrances do not occupy more than 25 percent of the #street wall# width of the #building#. Enclosed parking

spaces, or parking spaces covered by a #building#, including such spaces #accessory# to #residences#, shall be permitted to occupy the ground floor provided they are located beyond 30 feet of the #street wall# of the #building#.

In all C1, C2 and C4 Districts in the Borough of Staten Island, ground floor #uses# shall conform with the provisions of this Section 32-433.

Ground floor level #use# requirements

All #uses# on the ground floor of a #building# shall be limited to non-#residential uses# and have a depth of at least 30 feet from the #street wall# of the #building#, except that:

- (1) #Residential# lobbies, and an associated vertical circulation core, as well as entrances to #accessory# parking spaces shall be permitted on the ground floor, provided such lobbies and entrances conform to the frontage requirements of paragraph (b) of this Section;
- (2) Enclosed parking spaces, or parking spaces covered by a #building#, including such spaces #accessory# to #residences#, shall be permitted on the ground floor provided they are located beyond 30 feet of the #street wall# of the #building#; and
- (3) Where a #commercial district# is mapped along an entire #block# front, and a #zoning lot# includes #street# frontage along such #block# front, and also includes #street frontage along a #block# front that is not mapped as a #commercial district# in its entirety, non-#residential uses# shall only be required only within 30 feet of the #street wall# facing the #block# front mapped in its entirety as a #commercial district#.

The level of the finished floor of such ground floor shall be located not higher than two feet above nor lower than two feet below the as-built level of the adjoining #street#.

Ground floor frontage requirements

Non-#residential uses# shall extend along the entire width of the ground floor of the #building#, except as follows:

- In C1 and C2 Districts mapped within R1, (1)R2 and R3 Districts, and in C4 Districts, #residential# lobbies and entrances to #accessory# parking spaces shall be permitted, provided such lobbies and entrances do not occupy more than 25 percent of the #street wall# width of the #building#; and
- (2)In C1 and C2 Districts mapped within R4, R5 and R6 Districts, #residential# lobbies and entrances to #accessory# parking spaces shall be permitted, provided that:
 - For #zoning lots# with a #street# frontage of less than 60 feet, such lobbies and entrances do not occupy more than 50 percent of the #street wall# width along such frontage, or 20 feet, whichever is less. In addition, an entrance to #accessory# parking spaces shall not exceed a width of 15 feet; and
 - For #zoning lots# with a #street# frontage equal to or greater than 60 feet, such lobbies and entrances do not occupy more than 25 percent of the #aggregate width of street wall# of the #building#.
- (c) Non-conforming buildings

#Buildings# containing #non-conforming residential uses# on the ground floor shall be permitted to #enlarge# without regard to the #use# regulations of this Section 32-433 provided that such #enlargement# complies with the provisions of the #residential yard# regulations set forth in Section 23-40 (YARD REGULATIONS).

Bulk Regulations for Commercial or Community Facility Buildings in Commercial Districts

33-04

Lower density growth management areas

For areas designated as #lower density growth management areas# pursuant to Section 12-10 (DEFINITIONS), the underlying district regulations shall apply. Such regulations are superseded or supplemented as set forth in the following

Section 11-45 (Authorizations or Permits in Lower Density Growth Management Areas)

Section 12-10 (DEFINITIONS - Floor area; Lower density growth management area, and Private road)

Section 22-14 (Use Group 4 - Ambulatory diagnostic or

treatment health care facilities)

Section 32-11 (Use Groups 1 and 2)

Section 32-433 (Ground floor use in C1, C2 and C4 Districts in the Borough of Staten Island)

Section 33-121 (In districts with bulk governed by Residence District bulk regulations)

Section 33-431 (In districts with bulk governed by surrounding Residence District)

Section 36-21 (General provisions)

Section 36-231 (In districts with high, medium or low parking requirements)

Section 36-27 (Waiver for Certain Small Zoning Lots)

Section 36-521 (Size of Spaces)

Section 36-581 Special parking regulations for certain community facility uses in the Borough of Staten Island and Community District 10 in the Borough of the Bronx)

Section 37-10 (APPLICABILITY OF ARTICLE II, CHAPTER 6, TO DEVELOPMENTS WITH PRIVATE ROADS)

 $\begin{array}{c} \textbf{Section 37-20 (SPECIAL REGULATIONS FOR LOWER} \\ \underline{\textbf{DENSITY GROWTH MANAGEMENT AREAS IN THE}} \end{array}$ BOROUGH OF STATEN ISLAND, inclusive

Section 73-125 (Ambulatory diagnostic or treatment health care facilities)

Section 107-412 (Special bulk regulations for certain community facility uses in lower density growth management

Section 107-62 (Yard, Court and Parking Regulations)

Section 107-464 (Side yards for permitted non-residential use)

Section 119-05 (Applicability of Parking Location Regulations)

Section 119-214 (Tier II requirements for driveways and private roads)

Section 128-052 (Applicability of Article 1, Chapter 2)

FLOOR AREA REGULATIONS

In districts with bulk governed by Residence District bulk regulations

C1-1 C1-2 C1-3 C1-4 C1-5 C2-1 C2-2 C2-3 C2-4 C2-5

In the districts indicated, the maximum #floor area ratio# for a #commercial# or #community facility building# is determined by the #Residence District# within which such #Commercial District# is mapped and shall not exceed the maximum #floor area ratio# set forth in the following table:

MAXIMUM FLOOR AREA RATIO

District	For #Commercial Buildings#	For #Community Facility Buildings#	For #Buildings# Used for Both #Commercial# and #Community Facility Uses#
R1 R2	1.00	0.50	1.00
R3-1 R3A	1.00	1.00	1.00
R3X			
R3-2	1.00	1.60	1.60
R4 R5	1.00	2.00	2.00
R5D R6B	2.00	2.00	2.00
		sk sk sk	

* In R8B Districts, within the boundaries of Community Board District 8 in the Borough of Manhattan, the maximum #floor area ratio# on a #zoning lot# containing #community facility uses# exclusively shall not exceed 5.10.

In addition, the following provisions shall apply:

- In #buildings# used for both #commercial uses# and <u>(a)</u> #community facility uses#, the total #floor area# used for #commercial uses# shall not exceed the amount permitted for #commercial buildings#.
- In C1 and C2 Districts mapped within R1 and R2 <u>(b)</u> Districts, the maximum #floor area ratio# for #community facility uses# in a #building# used for both #commercial uses# and for #community facility uses# is 0.50 unless it is increased pursuant to the special permit provisions of Section 74-901 (Certain community facility uses in R1 and R2 Districts and certain Commercial Districts.)
- In C1 and C2 Districts mapped within R1, R2, R3-1, <u>(c)</u> R3A and R3X Districts in the Borough of Staten Island and in Community District 10 in the Borough of the Bronx, the maximum #floor area ratio# for any #zoning lot# containing a #building# used for ambulatory diagnostic or treatment health care facilities, as listed in Section 22-14 (Use Group 4), or child care services, as listed under the definition of #school# in Section 12-10 (DEFINITIONS) shall be 1.2.
- In C1 and C2 Districts mapped within R3, R4, R5, (<u>d</u>) R6, R7, R8 and R9 Districts, for any #zoning lot# containing nursing homes, health-related facilities, domiciliary care facilities for adults, sanitariums and philanthropic or non-profit institutions with

sleeping accommodations, the total #floor area# used for #community facility uses# shall not exceed the amount as set forth in paragraph (b) of Section 24-111 unless modified pursuant to Section 74-902.

<u>(e)</u> The maximum #floor area ratio# for any #building# used partly for #commercial uses# and partly for nursing homes, health-related facilities, domiciliary care facilities for adults, sanitariums and philanthropic or non-profit institutions with sleeping accommodations shall not exceed the amount permitted for a #commercial building# by the applicable district regulations. However, for the districts in which the allowable #floor area#, as set forth in paragraph (b) of Section 24-111, exceeds the amount permitted for a #commercial building#, the provisions of paragraph (b) of Section 24-111 shall be used to compute the maximum #floor area# permissible for the #building# unless modified pursuant to Section 74-902.

In C1 or C2 Districts with bulk governed by surrounding Residence District

 $C1\text{--}1\ C1\text{--}2\ C1\text{--}3\ C1\text{--}4\ C1\text{--}5\ C2\text{--}1\ C2\text{--}2\ C2\text{--}3\ C2\text{--}4\ C2\text{--}5$

In the districts indicated, the maximum height of a front wall and the required front setback of a #building or other structure# shall be determined by the #Residence District# within which such #Commercial District# is mapped and, except as otherwise set forth in this Section, shall be as set forth in the following table:

MAXIMUM HEIGHT OF FRONT WALL AND REQUIRED FRONT SETBACKS

				#Sky Exposure Plane#										
						5	Slo	pe	over #Z	Zon	ing	Lot	:#	
			Maximum Height of a			(ex	pr	essed as	s a :	rati	o of	F	
	#Initial Setba	ack	Front Wall or other	Height		v	er	tic	al dista	nce	to			
	Distance# (in	feet)	portion of a #Building#	above		1	ho	riz	ontal di	sta	nce)		
	On #Narrow	On #Wide	within the #initial	the #Street		(Эn	#1	Varrow	(On #	#Wi	de	
	Street#	Street	Setback Distance#	Line#		S	str	eet	:#	8	Stre	et#		
				(in feet)	Verti	ica	d I	Hor	izontal	Ver	tica	l H	oriz	onta
					Dista	an	ce	D	istance	Dis	stan	ce]	Dis	tanc
	Within R1,	R2, R3, F	R4, R5 R5A or R5B D	istricts										
	20	15	30 feet or two	30	:	1	t	0	1		1	to	1	
			#stories#,											
			whichever is less											
	Within R6	or R7 Dist	tricts											
	20	15	60 feet or four	60	2	2.7	7	to	1		5.	6 t	o	1
			#stories#,											
			whichever is less											

However, in accordance with the provisions of Section 32-42 (Location within Buildings), no #commercial building# or portion thereof occupied by non-#residential uses# listed in Use Groups 6A, 6B, 6C, 6F, 7, 8, 9 or 14 shall exceed in height 30 feet or two #stories#, whichever is less.

For #community facility buildings# or #buildings# used for both #community facility use# and #commercial use#, when mapped within R4, R5, R5A or R5B Districts, the maximum height of a front wall shall be 35 feet or three #stories#, whichever is less, and the height above #street line# shall be 35 feet and, when mapped within R7-2 Districts, the maximum height of a front wall shall be 60 feet or six #stories#, whichever is less.

 $\underline{\text{In C1 or C2 Districts mapped within R1, R2 or R3 Districts in}}$ the Borough of Staten Island or in Community District 10 in the Bronx, for #buildings# containing ambulatory diagnostic or treatment health care facilities, as listed in Section 22-14 (Use Group 4), or child care services, as listed under the definition of #school# in Section 12-10 (DEFINITIONS), the maximum height of a front wall or other portion of a #building# within the #initial setback distance# shall be 35feet, or three #stories#, whichever is less. However, such increased height shall only be permitted beyond 20 feet of a #Residence District# boundary or beyond 20 feet of any portion of a #building# containing a #residential use# located in a #Commercial District#.

C1-1 C1-2 C1-3 C1-4 C1-5 C2-1 C2-2 C2-3 C2-4 C2-5

In the districts indicated, when mapped within R6A, R6B. R7A, R7B, R7D, R7X, R8A, R8B, R8X, R9A, R10A or R10X Districts, the height and setback regulations of Sections 33-43 through 33-457, inclusive, shall not apply. In lieu thereof, the provisions of Section 35-24 (Special Street Wall Location and Height and Setback Regulations in Certain Districts) shall apply.

Chapter 6

Accessory Off-Street Parking and Loading Regulations

REQUIRED ACCESSORY OFF-STREET PARKING SPACES FOR COMMERCIAL OR COMMUNITY FACILITY USES

General Provisions

 ${\rm C1~C2~C3~C4~C5~C6~C7~C8}$

The requirements of this Section shall be waived in the following situations:

when, as a result of the application of such requirements, a smaller number of spaces would be required than is specified by the provisions of Section 36-23 (Waiver of Requirements for Spaces

- below Minimum Number); when the Commissioner of Buildings has certified, in accordance with the provisions of Section 36-24 (Waiver of Requirements for All Zoning Lots Where Access Would Be Forbidden), that there is no way to arrange the spaces with access to the #street# to conform to the provisions of Section 36-53 (Location
- (c) for houses of worship, in accordance with the provisions of Section 36-25 (Waiver for Locally-Oriented Houses of Worship); or

of Access to the Street);

for ambulatory diagnostic or treatment health care facilities, as listed in Section 22-14 (Use Group 4), or a child care service, as listed under the definition of #school# in Section 12-10 (DEFINITIONS), pursuant to Section 36-27 (Waiver for small zoning lots containing certain community facility uses in the Borough of Staten Island and Community District 10 in the Borough of the Bronx).

REQUIRED OFF-STREET PARKING SPACES FOR COMMERCIAL OR COMMUNITY FACILITY USES

Parking Spaces Required in Relation to Specified Unit of Measurement Districts

FOR COMMUNITY FACILITY USES

Ambulatory diagnostic or treatment health care facilities

listed in Use Group 4 None required - C1-5 C1-6 C1-7 C1-8 C1-9 C2-5 C2-6 C2-7

C2-8 C4-4A C4-5 C4-5A C4-5X C4-6 C4-7 C5 C6 C8-4 1 per 150* sq. ft. of #floor area# and #cellar# space, except

#cellar# space used for storage - C1- 1 C2-1 C3 C4-1 1 per 300* sq. ft. of #floor area# and #cellar# space, except

1 per 400* sq. ft. of #floor area# and #cellar# space, except

#cellar# space used for storage - C1- 2 C2-2 C4-2 C8-1

#cellar# space used for storage - C1- 3 C2-3 C4-2 C4-3 C7 C8-2 1 per 1,000 sq. ft. of #floor area# and #cellar# space, except

#cellar# space used for storage - C1- 4 C2-4 C4-4 C4-5D C8-3 $1~{\rm per}~400$ square feet of #floor area# when located above the

first #story# ceiling - C1-1, C1-2, C2-1 and C2-2 Districts mapped within R3-2 Districts 1 per 400 square feet of #floor area# and #cellar# space,

except #cellar# space used for storage, when located in #community facility buildings# or when located above the first #story# ceiling in #buildings# with both #commercial# and #community facility uses#- C1-1, C1-2, C2-1, and C2-2 Districts mapped within R1, R2, R3A, R3X and R3-1 Districts in the Borough of Staten Island and Community District 10 in the Borough of the Bronx and C4-1 and C4-2 Districts in the Borough of Staten Island and Community District 10 in the Borough of the Bronx

Child care services, as listed under the definition of #school# in Section 12-10 (DEFINITIONS), in #lower density growth management areas#

Square feet of #floor area#:

1 per 1000 square feet when located in #community facility buildings# or when located above the first #story# ceiling in #buildings# with both #commercial# and #community facility uses# - C1-1, C1-2, C2-1 and C2-2 Districts mapped within R1, R2, R3A, R3X and R3-1 Districts in the Borough of Staten Island and Community District 10 in the Borough of the Bronx and C4-1 and C4-2 Districts in the Borough of Staten Island and Community District 10 in the Borough of the Bronx.

36-231 In districts with high, medium, or low parking requirements

C1-1 C1-2 C1-3 C2-1 C2-2 C2-3 C3 C4-1 C4-2 C4-3 C7 C8-1 C8-2 In the districts indicated, except for the #uses# listed in Section 36-233 (Exceptions to application of waiver provisions), and except as otherwise provided in Section 36-27 (Waiver for Certain Small Zoning Lots), the parking requirements set forth in Sections 36-21 (General Provisions) or 36-22 (Special Provisions for a Single Zoning Lot with Uses Subject to Different Parking Requirements) shall not apply to #commercial uses# in parking requirement category A, B, B1, C, D, E, or H, or to permitted #community facility uses#, if the total number of #accessory# off-street parking spaces required for all such #uses# on the #zoning lot# is less than the number of spaces set forth in the following table:

Number of Spaces	Districts
10	C1-1 C2-1 C3 C4-1
15	C1-2 C2-2 C4-2 C8-1
25	C1-3 C2-3 C4-2A C4-3 C7 C8-2
20	C1-3 C2-3 C4-2A C4-3 C7 C6-2

36-27

Waiver for Certain Small Zoning Lots

C1-1 C1-2 C2-1 C2-2 C4-1 C4-2

In C1-1, C1-2, C2-1 and C2-2 Districts mapped within R1, R2, R3A, R3X and R3-1 Districts in the Borough of Staten Island and in Community District 10 in the Borough of the Bronx, and in C4-1 and C4-2 Districts in the Borough of Staten Island and in Community District 10 in the Borough of the Bronx, for #zoning lots# with a #lot area# of 4,000 square feet or less with #buildings# containing either ambulatory diagnostic or treatment health care facilities, as listed in

Section 22-14 (Use Group 4), or a child care service, as listed under the definition of #school# in Section 12-10 (DEFINITIONS), no #accessory# off-street parking spaces shall be required, provided such #zoning lot# existed both on (effective date of amendment) and on the date of application for a building permit.

REQUIRED ACCESSORY OFF-STREET PARKING SPACES FOR RESIDENCES WHEN PERMITTED IN COMMERCIAL DISTRICTS

Requirements Where Group Parking Facilities Are Provided

C1 C2 C3 C4 C5 C6 C7 C8

In the districts indicated, for #residences developed# under single ownership or control where #group parking facilities# are provided, the number of required #accessory# off-street parking spaces is as set forth in this Section.

36-34

Modification of Requirements for Small Zoning Lots

C1 C2 C4-2 C4-3 C4-4 C4-5 C4-6 C4-7 C5 C6 In the districts indicated for small #zoning lots#, the requirements set forth in Section 36-33 (Requirements Where Group Parking Facilities are Provided), shall be modified in accordance with the provisions set forth in this Section.

Waiver of requirements for small zoning lots in certain districts in the Borough of Staten Island

In the districts indicated mapped within R4, R5 and R6 Districts in the Borough of Staten Island, for #zoning lots# with a #lot area# of 4,000 square feet or less, no #accessory# off-street parking spaces shall be required, provided such #zoning lot# existed both on (effective date of amendment) and on the date of application for a building permit.

Size and Location of Spaces

C1 C2 C3 C4 C5 C6 C7 C8

In the districts indicated, all #accessory# off-street parking spaces shall comply with the size and location provisions of this Section.

Size of spaces

C1 C2 C3 C4 C5 C6 C7 C8

In all districts, as indicated, for all #accessory# off-street parking spaces, open or enclosed, each 300 square feet of unobstructed standing or maneuvering area shall be considered one parking space. However, an area of less than 300 square feet, but in no event less than 200 square feet, may be considered as one space, where the layout and design of the parking area are adequate to permit convenient access and maneuvering in accordance with regulations promulgated by the Commissioner of Buildings, or where the developer or applicant for a building permit or certificate of occupancy certifies that such spaces will be fully attended.

In any case where a reduction of the required area per parking space is permitted on the basis of the developer's certification that such spaces will be fully attended, it shall be set forth in the certificate of occupancy that paid attendants employed by the owners or operators of such spaces shall be available to handle the parking and moving of automobiles at all times when such spaces are in use.

In no event shall the dimensions of any parking stall be less than 18 feet long and eight feet, six inches wide.

In the Borough of Staten Island and in #lower density growth management areas# in Community District 10, Borough of the Bronx, for #commercial# or #community facility uses#, each required parking space not within a #building# shall be within a parking stall accessed from a travel aisle, where each such stall and aisle complies with the maneuverability standards of paragraph (b) of Section 36-58 (Parking Lot Maneuverability and Curb Cut Regulations). The use of an attendant shall be permitted only where necessary to accommodate additional, nonrequired parking spaces within the travel aisles. For such parking areas with 18 or more or greater than 6.000 square feet in area. provisions of Section 37-90 (Parking Lots) shall also apply.

36-522

Location of parking spaces in certain districts

C1-6A C1-7A C1-8A C1-8X C1-9A C2-6A C2-7A C2-7X C2-8A C4-2A C4-3A C4-4A C4-4D C4-5A C4-5D C4-5X C4-6A C4-7A C5-1A C5-2A C6-2A C6-3A C6-3D C6-4A C6-4X

36-56

Screening

C1 C2 C3 C4 C5 C6 C7 C8

In all districts, as indicated, all open off-street parking areas with 10 spaces or more, which are located on #zoning lots# adjacent to the boundary of a #Residence District#, either at natural grade or on a roof:

36-58

Parking Lot Maneuverability and Curb Cut Regulations

C1 C2 C3 C4 C5 C6 C7 C8

Special parking regulations for certain community facility uses in the Borough of Staten Island and Community District 10 in the Borough of the Bronx

In C1, C2 and C4 Districts in the Borough of Staten Island or in Community District 10 in the Borough of the Bronx, all #zoning lots# containing #buildings# used for:

- $\underline{ambulatory\ diagnostic\ or\ treatment\ health\ care}$ facilities, as listed in Section 22-14 (Use Group 4), except where such #zoning lot# contains #buildings# used for hospitals or nursing homes as defined in the New York State Hospital Code; or
- (b) child care service as listed under the definition of #school# in Section 12-10 (DEFINITIONS), except where such #zoning lot# contains #buildings# used for houses of worship; or, for #zoning lots# that do not contain #buildings# used for houses of worship, the amount of #floor area# used for child care services is equal to 25 percent or less of the amount of # floor area# permitted for #community facility use# on the #zoning lot# shall comply with the following provisions:
 - (1) Notwithstanding the applicability provisions of paragraph (a) of Section 36-58 (Parking Lot Maneuverability and Curb Cut Regulations), the maneuverability provisions of paragraph (b) and the curb cut provisions of paragraph (c) of such Section shall apply to all #group parking facilities#, open or enclosed. No tandem parking or attended parking shall be permitted.
 - (2)In addition to the screening requirements for open parking areas in Section 36-56 (Screening) any parking area covered by a roof shall be screened from adjoining #zoning lots# in #Residence Districts# and from adjacent #streets# in accordance with the following provisions:
 - (i) Screening shall consist of a wall or barrier or uniformly painted fence of fire resistant material at least six feet high above finished grade and may be interrupted by normal entrances or exits;
 - Such wall, barrier or fence may (ii) be opaque or perforated, provided that not more than 50 percent of the surface is open. No chain link fencing shall be permitted. Such screening shall be maintained in good condition at all times;
 - (iii) Where the exterior wall of a parking facility facing a #street# has an opaque area with a width greater than 40 feet and a height greater than six feet, such area shall be treated with a decorative element or material or shall be screened with planting so as to provide visual relief. Such screening or decorative treatment shall be applied to a minimum height of 15 feet above adjoining grade or the height of the wall, whichever is
 - For parking areas covered by a (iv) roof, where at least half of the surface area of such roof serves as children's play space for #buildings# containing child care services as listed under the definition of #school# in Section 12-10 (DEFINITIONS), such covered parking area shall not be considered an "open parking area" for the purposes of Section 37-90 (PARKING LOTS), inclusive, and shall therefore not require perimeter or interior landscaping pursuant to such Section. In lieu thereof, such covered parking area shall be screened in accordance with paragraph (2) of this Section 36-581.

Article VII: Administration

Chapter 3

Special Permits by the Board of Standards and Appeals

73-10 SPECIAL PERMIT USES

Ambulatory diagnostic or treatment health care facilities

In R3A, R3X, R3-1, R4A, R4B or R4-1 Districts, excluding #lower density growth management areas#, the Board of Standards and Appeals may permit ambulatory diagnostic or treatment health care facilities listed in Use Group 4, limited in each case to a maximum of 10,000 square feet of #floor area#, provided that the Board finds that the amount of open area and its distribution on the #zoning lot# conform to standards appropriate to the character of the neighborhood.

The Board may prescribe appropriate conditions and

safeguards to minimize adverse effects on the character of the surrounding area.

73-126

Certain community facility uses in lower density growth management areas

In R3A, R3X, R3-1, R4A, R4B or R4-1 Districts in #lower density growth management areas#, the Board of Standards and Appeals may permit ambulatory diagnostic or treatment health care facilities listed in Use Group 4, limited in each case to a maximum of 10,000 square feet of #floor area#, provided that such facilities are located on #zoning lots# that comply with the minimum #lot area# and #lot width# regulations of Section 23-35 (Special Provisions for Zoning Lots Containing Certain Community Facility Uses in Lower Density Growth Management Areas).

In addition, for #buildings# in R3, R4, and R5 Districts in #lower density growth management areas# subject to the provisions of paragraph (b) of Section 24-013 (Exceptions to the bulk regulations of this Chapter) the Board may permit the #development# of a #building# pursuant to the #bulk# regulations of Article II, Chapter 4 (Bulk Regulations for Community Facility Buildings in Residence Districts).

In order to grant such special permit, the Board shall find

- (a) the amount and type of open area and its distribution on the #zoning lot# is compatible with the character of the neighborhood;
- the distribution of #bulk# on the #zoning lot# will (b) not unduly obstruct access of light and air to adjoining properties or #streets#; and
- the scale and placement of the #building# on the (c) #zoning lot# relates harmoniously with surrounding #buildings#.

The Board may prescribe appropriate conditions and safeguards to minimize adverse effects on the character of the surrounding area.

Residential Use in C4-1 Districts in Staten Island In the Borough of Staten Island, in C4-1 Districts that occupy at least four acres within a #block# and in other C4-1 Districts for #zoning lots# that, on December 21, 2005, than 20,000 square feet, had a #lot area# greater than 20,000 square feet on December 21, 2005, or on any subsequent date, the City Planning Commission may permit

* * *

#residences#, provided such #residences# comply with the #bulk# regulations for R5 Districts as set forth in Article II, Chapter 3, or, for #mixed buildings#, Article III, Chapter 5.

Certain community facility uses in R1 and R2 Districts and certain Commercial Districts

In R1 and R2 Districts, and in C1 and C2 Districts mapped within such #Residence Districts# for any #development#, #extension# or #enlargement# or change of #use# involving any #community facility uses# other than domiciliary care facilities for adults or those for which a permit is required by the Board of Standards and Appeals pursuant to Sections 73-12 (Community Facility Uses in R1 or R2 Districts) or 73-13 (Open Uses in R1 or R2 Districts), the City Planning Commission may permit the allowable community facility #floor area ratio# and #lot coverage# of Section 24-11 (Maximum Floor Area Ratio and Percentage of Lot Coverage) to apply to all such #uses#, provided that the following findings are made:

- that the distribution of the #bulk# of the total (a) #development# will not unduly obstruct the access of light and air in and to adjoining properties or public #streets#, and will result in satisfactory site planning and satisfactory urban design relationships of #buildings# to adjacent #streets# and surrounding #developments#;
- that the architectural and landscaping treatment and the height of the proposed #building# containing such #uses# blends harmoniously with the topography and the surrounding area;
- that the proposed #development# will not require (c) any significant additions to the supporting services of the neighborhood or that provision for adequate supporting services has been made; and
- (d) that the #streets# providing access to such #use# are adequate to handle the traffic generated thereby or provision has been made to handle such

The Commission may request a report from appropriate governmental agencies with respect to #community facility uses# requesting a special permit under this Section.

To minimize traffic congestion in the area, the Commission may require where necessary off-street parking facilities and #accessory# off-street loading berths beyond the amount required by the district regulations.

The Commission may prescribe appropriate conditions and safeguards to minimize adverse effects on the character of the surrounding area.

Article X: Special Purpose Districts

Chapter 7

Special South Richmond Development District

SPECIAL USE, BULK AND PARKING REGULATIONS

107-412

Special bulk regulations for certain community facility uses in lower density growth management areas

The #bulk# regulations of this Chapter applicable to #residential buildings# shall apply to all #zoning lots# in #lower density growth management areas# containing #buildings# used for:

- (a) ambulatory diagnostic or treatment health care facilities, as listed in Section 22-14 (Use Group 4), except where such #zoning lot# contains #buildings# used for hospitals or nursing homes as defined in the New York State Hospital Code; or
- (b) child care service as listed under the definition of #school# in Section 12-10 (DEFINITIONS), except where such #zoning lot# contains #buildings# used for houses of worship; or, for #zoning lots# that do not contain #buildings# used for houses of worship, the amount of #floor area# used for child care services is equal to 25 percent or less of the amount of # floor area# permitted for #community facility use# on the #zoning lot#

107-42

Minimum Lot Area and Lot Width for Residences

.

<u>107-421</u>

Minimum lot area and lot width for zoning lots containing certain community facility uses
In R1, R2, R3A, R3X, R3-1, R4A, and R4-1 Districts the provisions of this Section shall apply to #zoning lots# containing #buildings# used for:

- (a) ambulatory diagnostic or treatment health care facilities, as listed in Section 22-14 (Use Group 4), except where such #zoning lot# contains #buildings# used for hospitals or nursing homes as defined in the New York State Hospital Code; and
- (b) child care service as listed under the definition of #school# in Section 12-10 (DEFINITIONS), except where:
 - (1) <u>such #zoning lot# contains #buildings#</u> <u>used for houses of worship; or</u>
 - (2) for #zoning lots# that do not contain
 #buildings# used for houses of worship,
 the amount of #floor area# used for child
 care services is equal to 25 percent or less
 of the amount of # floor area# permitted
 for #community facility use# on the
 #zoning lot#

The minimum #lot area# for such #zoning lots# containing ambulatory diagnostic or treatment health care facilities shall be 5,700 square feet, and the minimum #lot area# for such #zoning lots# containing child care services shall be 10,000 square feet, Where such #uses# are located on the same #zoning lot#, the applicable #lot area# requirement shall be allocated separately to each such #use#. In addition, each such #zoning lot# shall have a minimum #lot width# of 60 feet. Such #lot width# shall be applied as set forth in the definition of #lot width# in Section 12-10, provided that such #lot# width# shall also be met along at least one #street line# of the #zoning lot#. No #building#, or portion thereof, shall be permitted between opposing #side lot lines# where such #lot lines# would be nearer to one another at any point than 60 feet.

For such #zoning lots# containing multiple #buildings# used in any combination for ambulatory diagnostic or treatment health care facilities, child care serves, or #residences#, the applicable minimum #lot area# and #lot width# requirements shall be allocated separately to each such #building#.]

Article XI - Special Purpose Districts

Chapter 3

Special Ocean Parkway District

113-50

113-503 Special bulk regulations

THE SUB-DISTRICT

For #single-# and #two-family detached# and #semi-detached residences#, certain underlying district #bulk# regulations set forth in Article II, Chapter 3 (Bulk Regulations for Residential Buildings in Residence Districts) are superseded by those set forth in Sections 113-51 through 113-55. The regulations applicable to a #predominantly built-up area# shall not apply in the subdistrict.

For #community facility buildings#, certain underlying district #bulk# regulations set forth in Article II, Chapter 4 (Bulk Regulations for Community Facility Buildings in Residence Districts), are superseded by those set forth in Sections 113-51 (Maximum Permitted Floor Area Ratio), 113-52 (Density Regulations), 113-542 (Minimum required front yards), 113-543

(Minimum required side yards), 113-544 (Minimum required rear yards) and 113-55 (Height and Setback Regulations). The provisions of Sections 24-01 (Applicability of this Chapter), paragraph (a) of Section 24-013 (Exceptions to the bulk regulations of this Chapter), and 24-04 (Modification of Bulk Regulations in Certain Districts) pertaining to R4-1 Districts shall not apply in the subdistrict.

* * *

Chapter 9

Special Hillsides Preservation District

10.00

General Provisions

Those portions of a #zoning lot# having #areas of no disturbance#, however, may count as #lot area# for the purposes of the applicable regulations on #yards#, #floor area ratio#, #open space ratio# or maximum number of #dwelling units# or #rooming units#.

The following #uses#, including #enlargements# to such #uses#, shall not be permitted within the #Special Hillsides Preservation District# unless an authorization is granted by the City Planning Commission pursuant to Section 119-30: #commercial uses#, #community facility uses# within a #Residence District#, #group parking facilities# of 30 cars or more, whether or not they are necessary to satisfy parking requirements.

When the #Special Hillsides Preservation District# is designated on a #public park#, or portion thereof, #site alterations#, the construction of new park-related facilities such as, but not limited to, roadways, parking lots, comfort stations, storage facilities, swimming pools, eating establishments, tennis courts, amphitheaters and stadia, and improvements to existing park-related facilities, shall not be subject to the provisions of Sections 119-10 or 119-20 but shall require an authorization from the City Planning Commission, pursuant to Section 119-31 (Authorizations).

119-06

Special requirements for certain properties within Special Hillsides Preservation District

The following sites, Block 24, Lot 1; Block 23, Lots 17, 42; Block 23, Lots 1, 4, 13; Block 115, Lots 61, 62, 63; and Block 47, Lots 7, 10, 107 shall be subject to the procedures of Section 11-15 (Environmental Requirements) governing (E) designations, provided that the (E) designations shall not be shown on the zoning maps. The CEQR Declarations for these sites shall be listed in the City Environmental Quality Review (CEQR) Requirements Declarations which is appended to the zoning maps. Section 11-15 (b) shall not apply to such CEQR Declarations.

119-21

Tier II Requirements for Development

119-21

Lot coverage, floor area and density regulations

The area of a #private road# shall be excluded from the area of the #zoning lot# for the purposes of applying the applicable requirements of Sections 23-14 (Minimum Required Open Space, Open Space Ratio, Maximum Lot Coverage and Maximum Floor Area Ratio) as modified by this Section, and Sections 23-21 (Required Floor Area per Dwelling Unit or Floor Area per Rooming Unit) and 33-10 (FLOOR AREA REGULATIONS). For the purposes of this Section, the area of the #private road# shall include the area of the paved roadbed plus a seven-foot wide area adjacent to and along the entire length of the required curbs.

The maximum permitted percentage of #lot coverage# on a #zoning lot# shall be determined by Table I or Table II of this Section, as applicable.

TABLE I

PERMITTED PERCENTAGE OF LOT COVERAGE ON A ZONING LOT BY ZONING DISTRICT, AVERAGE PERCENT OF SLOPE AND RESIDENCE TYPE

#Residence District#* R6

#Average Percent of Slope#

Бторен						1-2	
	R1	R2	R3	R4	R5	Family	Other
10-14.9	22.5	22.5	22.5	36.0	45.0	48.6	32.4
15-19.9	20.0	20.0	20.0	32.0	40.0	43.2	28.8
20-24.9	17.5	17.5	17.5	28.0	35.0	37.8	25.2

* or **Residence District** equivalent when **zoning lot** is located within a **Commercial District**

If an authorization is granted for a #development#, #enlargement# or #site alteration# on a #zoning lot# or portion of a #zoning lot# having a #steep slope# or #steep slope buffer# pursuant to Section 119-311, the maximum permitted percentage of #lot coverage# for said #zoning lot# shall not exceed the maximum set forth in Table II of this

TABLE II

PERMITTED PERCENTAGE OF LOT COVERAGE ON A ZONING LOT OR PORTION OF A ZONING LOT WITH A STEEP SLOPE, BY ZONING DISTRICT AND RESIDENCE TYPE

#Residence District#*

						R6
					1-2	
R1	R2	R3	R4	R5	Family	Other
12.5	12.5	12.5	20.0	25.0	27.0	18.0

* or #Residence District# equivalent when #zoning lot# i

However, the maximum permitted percentage of #lot coverage# on a #zoning lot#, as determined by Table I or Table II, shall not apply to any #development#, #enlargement# or

#site alteration# that receives an authorization pursuant to

Section 119-312 (Authorization of certain uses within the Special Hillsides Preservation District) and is located in a #Commercial District#.

119-30

SPECIAL REVIEW PROVISIONS

119-31

Authorizations

119-312 Authorization of certain uses within the Special Hillsides Preservation District

The City Planning Commission may grant authorizations for #commercial uses#, #community facility uses#, #group parking facilities# of 30 cars or more and for #collargements# to any such #uses# and facilities.

Any #group parking facility# with 30 cars or more, and, in #residence districts#, any #community facility use# or #enlargement# thereof shall be allowed only by authorization of the City Planning Commission. In order to grant such authorizations, the Commission, upon review of the a site plan, shall find that:

- (a) the proposed #development#, #enlargement# or #site alteration# will not disturb adversely affect the drainage pattern and soil conditions of the area;
- (b) the proposed #development#, #enlargement# or #site alteration# has minimal impact on the existing natural topography and vegetation and blends harmoniously with it;
- (c) such #development#, #enlargement# or #site alteration# is so located as not to impair the essential character of the surrounding area;
- (d) the design of such #development#, #enlargement# or #site alteration# takes full advantage of all special characteristics of the site;
- (e) vehicular access and egress for such #development#,
 #enlargement# or #site alteration# is located and
 arranged so as to draw a minimum of vehicular
 traffic to and through local #streets# in nearby
 #residential# areas; and
- (f) where vehicular access and egress is located on an arterial, such location affords the best means for controlling the flow of traffic generated by such #development# to and from such arterial.

The City Planning Commission may permit modifications to parking lot landscaping and maneuverability requirements for applications for such authorizations of #group parking facilities# for over 30 cars or for #enlargements# to #group parking facilities# if such modifications preserve vegetation and natural topography.

119-317

$\label{eq:modification} \mbox{Modification of requirements for private roads and driveways}$

For any #development#, #enlargement# or #site alteration#, the City Planning Commission may authorize variations in the requirements for #private roads# and driveways on any #Tier II zoning lot# as set forth in Section 119-214 (Tier II requirements for driveways and private roads) as well as the requirements of Sections 25-621 (Location of parking spaces in certain districts), 25-624 (Special parking regulations for certain community facility uses in lower density growth management areas) and 25-631 (Location and width of curb cuts in certain districts).

In order to grant such authorizations, the Commission shall find that:

- (a) the #development# or #enlargement# is not feasible without such modification, or that the requested modification will permit a #development#, #enlargement# or #site alteration# that satisfies the purposes of this Chapter;
- $\begin{array}{c} \text{(b)} & \text{such modification is the least modification required} \\ & \text{to achieve the purpose for which it is granted;} \end{array}$
- (c) the requested modification will not disturb the drainage pattern and soil conditions of the area;
- (d) the requested modification has minimal impact on the existing natural topography and vegetation and blends harmoniously with it; and
- (e) such modification will enhance the quality of the design of the #development#, #enlargement# or site alteration#.

The Subcommittee on Landmarks, Public Siting and Maritime Uses will hold a public hearing in the Council Committee Room, 250 Broadway, 16th Floor, New York City, New York 10007, commencing at 11:00 A.M. on Tuesday, January 11, 2011.

JAMAICA CHAMBER OF COMMERCE BUILDING LANDMARK QUEENS CB - 12 N 110135 HKQ

Designation (List No. 434/LP No. 2386) by the Landmarks Preservation Commission pursuant to Section 3020 of the New York City Charter regarding the landmark designation of The Jamaica Chamber of Commerce Building located at 89-31 161st Street (Block 9760, Lot 27), as an historic landmark

JAMAICA SAVINGS BANK LANDMARK QUEENS CB - 12 N 110136 HKQ

Designation (List No. 434/LP No. 2393) by the Landmarks Preservation Commission pursuant to Section 3020 of the New York City Charter regarding the landmark designation of Jamaica Savings Bank located at 146-21 Jamaica Avenue (Block 9676, Lot 37), as an historic landmark.

QUEENS GENERAL COURT HOUSE LANDMARK QUEENS CB - 12 N 110137 HKQ

Designation (List No. 434/LP No. 2404) by the Landmarks Preservation Commission pursuant to Section 3020 of the New York City Charter regarding the landmark designation of The Queens General Court House located at 88-11 Sutphin Boulevard (Block 9691, Lot 1), as an historic landmark.

GRACE EPISCOPAL CHURCH MEMORIAL HALL LANDMARK QUEENS CB - 12 N 110138 HKQ

Designation (List No. 434/LP No. 2394) by the Landmarks Preservation Commission pursuant to Section 3020 of the New York City Charter regarding the landmark designation of Grace Episcopal Church Memorial Hall located at 155-24 90th Avenue (Block 9754, Lot 7), as an historic landmark.

RIDGEWOOD SOUTH HISTORIC DISTRICT QUEENS CB - 5 N 110139 HKQ

Designation (List No. 434, LP No. 2348) by the Landmarks Preservation Commission pursuant to Section 3020 of the New York City Charter regarding the landmark designation of Ridgewood South Historic District, as an historic landmark

The Subcommittee on Planning, Dispositions and Concessions will hold a public hearing in the Council Committee Room, 250 Broadway, 16th Floor, New York City, New York 10007, commencing at 1:00 P.M. on Tuesday, January 11, 2011.

NORTHSIDE TOWN HALL

BROOKLYN CB - 1 N 110065 HAK

Application submitted by the Department of Housing Preservation and Development (HPD):

- 1. pursuant to Article 16 of the General Municipal Law of New York State for:
 - a. the designation of property located at 134 Wythe Avenue (Block 2309, Lot 22) as an Urban Development Action Area; and
 - b. an Urban Development Action Area Project for such area;

to facilitate the rehabilitation of an existing three-story building for community facility use.

Proposal subject to Council review and action pursuant to the Urban Development Action Area Act, Article 16 of the New York General Municipal Law, at the request of the Department of Housing Preservation and Development ("HPD"), which requests that the Council:

- 1. Find that the present status of the listed area tends to impair or arrest the sound growth and development of the municipality and that the proposed Urban Development Action Area Project is consistent with the policy and purposes of Section 691 of the General Municipal Law;
- 2. Waive the area designation requirements of Section 693 of the General Municipal Law pursuant to said Section;
- Waive the requirements of Sections 197-c and 197-d of the New York City Charter pursuant to Section 694 of the General Municipal Law;
- 4. Approve the project as Urban Development Action Area Project pursuant to Section 694 of the General Municipal Law; and
- 5. Approve an exemption of the project from real property taxes pursuant to Section 696 of the General Municipal Law.

 NON

 ULURP
 BLOCK/
 COMMUNITY

 NO.
 ADDRESS
 LOT
 BORO
 PROGRAM
 BOARD

 1.
 2069 Bathgate Avenue
 3046/42
 Bronx
 Asset Control Area 6
 6

☞ j5-11

3.

5.

CITY PLANNING COMMISSION

■ PUBLIC HEARINGS

NOTICE IS HEREBY GIVEN THAT RESOLUTIONS Have been adopted by the City Planning Commission Scheduling public hearings on the following matters to be held at Spector Hall, 22 Reade Street New York, New York, on Wednesday, January 5, 2011 at 10:00 A.M.

BOROUGH OF THE BRONX

Nos. 1 & 2 WEBSTER AVENUE/BEDFORD PARK/NORWOOD REZONING

No. 1

CDs 7 & 12 C110085 ZMX IN THE MATTER OF an application submitted by the Department of City Planning pursuant to Sections 197-c and 201 of the New York City Charter for an amendment of the Zoning Map, Section Nos. 1d and 3c:

- 1. eliminating from within an existing R7-1 District a C13 District bounded by:
 - a. line 100 feet southwesterly of East Gun Hill Road, Reservoir Place, a line 150 feet southwesterly of East Gun Hill Road, and Putnam Place;
 - b. a line 100 feet southerly of East Gun Hill

- Road, a line midway between Decatur Avenue and Webster Avenue, a line 150 feet southerly of East Gun Hill Road, and Perry Avenue:
- East 207th Street-Msgr. John C. McCarthy Place and its westerly centerline prolongation, a line 150 feet easterly of Bainbridge Avenue, East 205th Street, a line 150 feet northeasterly of East 204th Street, a line 100 feet southeasterly of Decatur Avenue, a line 100 feet northeasterly of East 204th Street, Webster Avenue, a line 100 feet southwesterly of East 204th Street, a line midway between Decatur Avenue and Webster Avenue, a line 150 feet southwesterly of East 204th Street, Bainbridge Avenue, and a line midway between Rochambeau Avenue and Bainbridge Avenue;
- d. Valentine Avenue, a line 150 feet northeasterly of East 198th Street, Bainbridge Avenue, and line 100 feet northeasterly of East 198th Street;
- e. Valentine Avenue, a line 100 feet southwesterly of East 198th Street, a line 100 feet southeasterly of Bainbridge Avenue, East 198th Street, a line midway between Bainbridge Avenue and Pond Place, and a line 150 feet southwesterly of East 198th Street;
- f. a line 100 feet northwesterly of Decatur Avenue, Bedford Park Boulevard, Decatur Avenue, a line 150 feet northeasterly of Bedford Park Boulevard, Webster Avenue, and a line 100 feet southwesterly of Bedford Park Boulevard;
- g. a line 150 feet northeasterly of East 194th Street, Marion Avenue, and a line 100 feet northeasterly of East 194th Street, and a line midway between Valentine Avenue and Briggs Avenue; and
- h. Briggs Avenue, a line perpendicular to the southeasterly street line of Briggs Avenue distant 125 feet southwesterly (as measured along the street line) from the point of intersection of the southeasterly street line of Briggs Avenue and the southwesterly street line of East 194th Street, Bainbridge Avenue, a line midway between East 193rd Street and East 194th Street, Marion Avenue, Bainbridge Avenue, and a line 150 feet southwesterly of East 194th Street;
- eliminating from within an existing R7-1 District a C2-3 District bounded by:
- a. Van Courtlandt Avenue East and its northeasterly centerline prolongation, Reservoir Oval East, a line 150 feet easterly of Bainbridge Avenue, East 207th Street- Msgr. John C. McCarthy Place and its westerly centerline prolongation, and a line midway between Rochambeau Avenue and Bainbridge
 - b. a line 100 feet southeasterly of Decatur Avenue, East 205th Street, Webster Avenue, and a line 100 feet northeasterly of East 204th Street;
 - a line 100 feet northwesterly of Webster Avenue, East 201st Street, Webster Avenue, and a line 150 feet northeasterly of Bedford Park Boulevard;
 - d. a line 100 feet northwesterly of Webster Avenue, a line 100 feet southwesterly of Bedford Park Boulevard, Webster Avenue, and East 197th Street; and
 - e. East 194th Street, Webster Avenue, a line 100 feet southwesterly of East 193rd Street, and a line 100 feet northwesterly of Decatur Avenue;
- eliminating from within an existing R8 District a C2-3 District bounded by a line 100 feet northwesterly of Webster Avenue, East Mosholu Parkway South, Webster Avenue, and East 201st Street;
- 4. changing from an R7-1 District to an R4A District property bounded by East 193rd Street, a line 150 feet northwesterly of Decatur Avenue, a line 100 feet southwesterly of East 193rd Street, a line 300 feet northerly of East Fordham Road and its easterly prolongation, and Marion Avenue;
 - changing from an C4-4 District to an R4A District property bounded by a line 300 feet northwesterly of East Fordham Road and its easterly prolongation, a line 100 feet northwesterly of Decatur Avenue, a line perpendicular to the northwesterly street line of Marion Avenue distant 280 feet northeasterly (as measured along the street line) from the point of intersection of the northwesterly street line of Marion Avenue and the northerly street line of East Fordham Road, and Marion Avenue:
- 6. changing from an R7-1 District to an R5A District property bounded by:

- a. East 210th Street, Bainbridge Avenue, a line 100 feet southwesterly of East 210th Street, a line midway between Bainbridge Avenue and Reservoir Oval West, a line perpendicular to the northwesterly street line of Reservoir Oval West distant 320 feet southwesterly (as measured along the street line) from the point of intersection of the northwesterly street line of Reservoir Oval West and the southwesterly street line of East 210th Street, Reservoir Oval West, East 208th Street, and a line midway between Rochambeau Avenue and Bainbridge Avenue;
- b. East 207th Street, a line perpendicular to
 East 206th Street distant 315 feet
 westerly (as measured along the street
 line) from the point of intersection of
 northerly street line of East 206th Street
 and the westerly street line of Perry
 Avenue, East 206th Street, and a line 100
 feet easterly of Bainbridge Avenue;
- Hull Avenue, a line perpendicular to the c. southeasterly street line of Hull Avenue distant 100 feet southwesterly (as measured along the street line) from the point of intersection of the southeasterly street line of Hull Avenue and the southwesterly street line of East 207th Street, a line midway between Hull Avenue and Decatur Avenue, and a line perpendicular to the southeasterly street line of Hull Avenue distant 450 feet southwesterly (as measured along the street line) from the point of intersection of the southeasterly street line of Hull Avenue and the southwesterly street line of East 207th Street;
- d. Hull Avenue, a line 270 feet southwesterly of East 205th Street, a line midway between Hull Avenue and Decatur Avenue, a line 210 feet southwesterly of East 205th Street, Decatur Avenue, and a line 100 feet northeasterly of East 204th Street;
- e. East 201st Street, Bainbridge Avenue, a line 100 feet northeasterly of Bedford Park Boulevard, a line midway between Briggs Avenue and Bainbridge Avenue, a line 100 feet southwesterly of East 201st Street, and a line 70 feet southeasterly of Briggs Avenue;
- f. East 201st Street, a line 120 feet northwesterly of Webster Avenue, a line perpendicular to the southeasterly street line of Decatur Avenue distant 275 feet southwesterly (as measured along the street line) from the point of intersection of the southeasterly street line of Decatur Avenue and the southwesterly street line of East 201st Street, Decatur Avenue, a line 100 feet northeasterly of Bedford Park Boulevard, a line midway between Marion Avenue and Decatur Avenue, a line perpendicular to northwesterly street line of Decatur Avenue distant 130 feet southwesterly (as measured along the street line) from the point of intersection of the northwesterly street line of Decatur Avenue and the southwesterly street line of East 201st Street, and Decatur Avenue:
- g. East 198th Street, a line 100 feet northwesterly of Marion Avenue, East 196th Street, Bainbridge Avenue, a line 100 feet southwesterly of East 198th Street, and a line 100 feet southeasterly of Bainbridge Avenue; and
- h. a line 260 feet northeasterly of East 194th
 Street, a line 150 feet northwesterly of
 Marion Avenue, a line 100 feet
 northeasterly of East 194th Street, and a
 line midway between Briggs Avenue and
 Valentine Avenue;
- changing from an R8 District to an R5A District property bounded by a line 100 feet southwesterly of east Mosholu Parkway South, a line 125 feet northwesterly of Perry Avenue, a line 100 feet northeasterly of East 201st Street, Perry Avenue, East 201st Street, a line 90 feet northwesterly of Bainbridge Avenue, a line 100 feet northeasterly of East 201st Street, and Bainbridge Avenue;
- 8. changing from an R7-1 District to an R5B District property bounded by:
 - a. a line 100 feet southwesterly and southerly of East Gun Hill Road, a line midway between Perry Avenue and Hull Avenue, a line 200 feet northeasterly of East 209th Street, Perry Avenue, a line 375 feet northeasterly of Holt Place, Reservoir Oval East, and Putnam Place;
 - b. a line 50 feet southwesterly of East 209th Street, a line 100 feet southeasterly of Decatur Avenue, East 207th Street, a line midway between Perry Avenue and Hull Avenue, a line 350 feet southwesterly of East 209th Street, Perry Avenue, Holt

- Place, Reservoir Oval East, a line 200 feet northeasterly of Holt Place, Perry Avenue, a line 100 feet southwesterly of East 209th Street, and Hull Avenue;
- East 207th Street-Msgr. John C. McCarthy Place, Perry Avenue, a line 220 feet northeasterly of East 205th Street, a line midway between Perry Avenue and Hull Avenue, a line 55 feet northeasterly of East 205th Street, Hull Avenue, a line 100 feet northeasterly of East 204th Street, a line 100 feet easterly of Bainbridge Avenue, East 206th Street, and a line perpendicular to the northerly street line of East 206th Street distant 315 feet westerly (as measured along the street line) from the point of intersection of the northerly street line of East 206th Street and the northwesterly street line of Perry Avenue;
- d. a line 120 feet southwesterly of East 205th Street, a line 120 feet northwesterly of Webster Avenue, a line 100 feet northeasterly of East 204th Street, and Decatur Avenue;
- Bainbridge Avenue, East 201st Street, a e. line 110 feet northwesterly of Marion Avenue, a line perpendicular to the southeasterly street line of Perry Avenue distant 180 feet southwesterly (as measured along the street line) from the point of intersection of the southeasterly street line of Perry Avenue and the southwesterly street line of East 201st Street, Perry Avenue, a line 100 feet northeasterly of Bedford Park Boulevard, a line 100 feet southeasterly of Bainbridge Avenue, and a line perpendicular to the southeasterly street line of Bainbridge Avenue distant 195 feet southwesterly (as measured along the street line) from the point of intersection of the southeasterly street line of Bainbridge Avenue and the southwesterly street line of East 201st
- f. Valentine Avenue, a line 100 feet southwesterly of East 199th Street, a line 125 feet southeasterly of Briggs Avenue, a line perpendicular to the southeasterly street line of Briggs Avenue distant 325 feet southwesterly (as measured along the street line) from the point of intersection of the southeasterly street line of Briggs Avenue and the southwesterly street line of East 199th Street, Bainbridge Avenue, and a line 100 feet northeasterly of East 198th Street.
- Marion Avenue, East 199th Street, a line g. 80 feet northwesterly of Decatur Avenue, Oliver Place, Decatur Avenue, East 198th Street, a line 100 feet southeasterly of Decatur Avenue, a line 130 feet northeasterly of East 197th Street, Decatur Avenue, a line 150 feet southwesterly of East 198th Street, a line 90 feet northwesterly of Decatur Avenue, East 197th Street, a line 60 feet northwesterly of Decatur Avenue, a line 75 feet southwesterly of East 197th Street, Marion Avenue, and East 197th Street, a line 100 feet westerly of Marion Avenue, and East 198th Street; and
- h. a line 320 feet southwesterly of East
 196th Street, a line 110 feet southeasterly
 of Bainbridge Avenue, a line 450 feet
 northeasterly of East 194th Street,
 Marion Avenue, East 195th Street, a line
 175 feet southeasterly of Marion Avenue,
 a line 350 feet northeasterly of East 194th
 Street, a line 150 feet northwesterly of
 Marion Avenue, a line 260 feet
 northeasterly of East 194th Street, and a
 line midway between Briggs Avenue and
 Valentine Avenue;
- 9. changing from an R7-1 District to an R5D District property bounded by the westerly centerline prolongation of East 207th Street-Msgr. John C. McCarthy Place, Bainbridge Avenue, East 205th Street, a line 100 feet northeasterly of East 204th Street, a line 120 feet northwesterly of Webster Avenue, East 204th Street, a line midway between Decatur Avenue and Webster Avenue, a line 100 feet southwesterly of East 204th Street, Bainbridge Avenue, and a line midway between Rochambeau Avenue and Bainbridge Avenue;
- 10. changing from an R7-1 District to an R6B District property bounded by:
 - a. a line 100 feet southerly of East Gun Hill Road, a line midway between Hull Avenue and Decatur Avenue, a line 305 feet northeasterly of East 209th Street, Decatur Avenue, a line 250 feet northeasterly of East 209th Street, a line 100 feet southeasterly of Decatur Avenue, a line 50 feet northeasterly of East 209th Street, Decatur Avenue, a line 75 feet northeasterly of East 209th Street, and Hull Avenue;
 - b. a line 100 feet northwesterly of Bainbridge Avenue, a line midway

- between Rochambeau Avenue and Bainbridge Avenue, Bainbridge Avenue, a line 100 feet southwesterly of East 204th Street, a line midway between Decatur Avenue and Webster Avenue, a line 100 feet northeasterly of East Mosholu Parkway North, a line 400 feet southwesterly of East 204th Street, Bainbridge Avenue, and East Mosholu Parkway North, a line 110 feet northwesterly of Bainbridge Avenue, and Rochambeau Avenue;
- c. East 197th Street, Bainbridge Avenue, a line 150 feet southwesterly of East 197th Street, Briggs Avenue, a line 100 feet northeasterly of East 196th Street, and a line midway between Valentine Avenue and Briggs Avenue; and
- d. East 193rd Street, Marion Avenue, a line perpendicular to the northwesterly street line of Marion Avenue distant 460 feet northeasterly (as measured along the street line) from the point of intersection of the northwesterly street line of Marion Avenue and the northerly street line of East Fordham Road, Bainbridge Avenue, a line 100 feet northeasterly of Coles Lane, a line 85 feet northwesterly of Bainbridge Avenue, a line 125 feet northeasterly of Coles Lane, Briggs Avenue, a line 470 feet northeasterly of Coles Lane, and Bainbridge Avenue;
- 11. changing from an R7-1 District to an R7A District property bounded by:
 - a. East Gun Hill Road, a line midway between Decatur Avenue and Webster Avenue, a line 100 feet southerly and southwesterly of East Gun Hill Road, and Putnam Place;
 - b. Van Courtlandt Avenue East, Reservoir
 Oval East, a line 100 feet easterly of
 Bainbridge Avenue, East 205th Street,
 Bainbridge Avenue, the westerly
 centerline prolongation of East 207th
 Street-Msgr. John C. McCarthy Place, a
 line midway between Rochambeau
 Avenue and Bainbridge Avenue, a line
 100 feet southeasterly of Van Courtlandt
 Avenue East, a line 100 feet easterly of
 easterly and northeasterly of East
 Mosholu Parkway North, a line 110 feet
 northwesterly of Bainbridge Avenue, and
 East Mosholu Parkway North:
 - Bainbridge Avenue, a line 400 feet southwesterly of East 204th Street, a line 100 feet northeasterly of East Mosholu Parkway North, a line midway between Decatur Avenue and Webster Avenue, and East Mosholu Parkway North; and
 - d. Valentine Avenue, a line 100 feet northeasterly of Bedford Park Boulevard, Bainbridge Avenue, a line perpendicular to the southeasterly street line of Bainbridge Avenue distant 195 feet southwesterly (as measured along the street line) from the point of intersection of the southeasterly street line of Bainbridge Avenue and the southwesterly street line of East 201st Street, a line 100 feet southeasterly of Bainbridge Avenue, a line 100 feet northeasterly of Bedford Park Boulevard, Decatur Avenue, a line perpendicular to the southeasterly street line of Decatur Avenue distant 275 feet southwesterly (as measured along the street line) from the point of intersection of the southeasterly street line of Decatur Avenue and the southwesterly street line of East 201st Street, a line 120 feet northwesterly of Webster Avenue, a line 100 feet southwesterly of Bedford Park Boulevard, Marion Avenue, a line 190 feet northeasterly of East 198th Street, Bainbridge Avenue, and a line 100 feet southwesterly of Bedford Park Boulevard;
- 12. changing from an R7-1 District to an R7B District property bounded by:
 - a line 100 feet southwesterly of East Gun Hill Road, Hull Avenue, a line 75 feet northeasterly of East 209th Street, Decatur Avenue, a line 50 feet northeasterly of East 209th Street, a line 100 feet southeasterly of Decatur Avenue, a line 250 feet northeasterly of East 209th Street, Decatur Avenue, a line 305 feet northeasterly of East 209th Street, a line midway between Hull Avenue and Decatur Avenue, a line 100 feet southerly of East Gun Hill Road, a line midway between Decatur Avenue and Webster Avenue, the northwesterly centerline prolongation of East 210th Street, Webster Avenue, a line 130 feet northeasterly of East 205th Street, a line 100 feet southeasterly of Decatur Avenue, East 205th Street, a line 120 feet northwesterly of Webster Avenue, a line 120 feet southwesterly of East 205th Street, Decatur Avenue, a line 210 feet

southwesterly of East 205th Street, a line midway between Hull Avenue and Decatur Avenue, a line 270 feet southwesterly of East 205th Street, Hull Avenue, a line 55 feet northeasterly of East 205th Street, a line midway between Perry Avenue and Hull Avenue, a line 220 feet northeasterly of East 205th Street, Perry Avenue, East 207th Street-Msgr. John C. McCarthy Place, a line 100 feet easterly of Bainbridge Avenue, Reservoir Oval East, Holt Place, Perry Avenue, a line 350 feet southwesterly of East 209th Street, a line midway between Perry Avenue and Hull Avenue, East 207th Street, a line 100 feet southeasterly of Decatur Avenue, a line 50 feet southwesterly of East 209th Street, Hull Avenue, a line 100 feet southwesterly of East 209th Street, Reservoir Oval East, a line 375 feet northeasterly of Holt Place, Perry Avenue, a line 200 feet northeasterly of East 209th Street, and a line midway between Hull Avenue and Perry Avenue; and excluding the area bounded by Hull Avenue, a line perpendicular to the southeasterly street line of Hull Avenue distant 100 feet southwesterly (as measured along the street line) from the point of intersection of the southeasterly street line of Hull Avenue and the southwesterly street line of East 207th Street, a line midway between Hull Avenue and Decatur Avenue, and a line perpendicular to the southeasterly street line of Hull Avenue distant 450 feet southwesterly (as measured along the street line) from the point of intersection of the southeasterly street line of Hull Avenue and the southwesterly street line of East 207th Street:

33

- b. a line 100 feet southerly of Van
 Courtlandt Avenue, a line midway
 between Bainbridge Avenue and
 Rochambeau Avenue, a line 100 feet
 northwesterly of Bainbridge Avenue, and
 a line 100 feet easterly of East Mosholu
 Parkway North;
- c. East 201st Street, a line 70 feet southeasterly of Briggs Avenue, a line 100 feet southwesterly of East 201st Street, a line midway between Briggs Avenue and Bainbridge Avenue, a line 100 feet northeasterly of Bedford Park Boulevard, and Valentine Avenue;
- d. Valentine Avenue, a line 100 feet southwesterly of Bedford Park Boulevard, Bainbridge Avenue, a line perpendicular to the southeasterly street line of Briggs Avenue distant 325 feet southwesterly (as measured along the street line) from the point of intersection of the southeasterly street line of Briggs Avenue and the southwesterly street line of East 199th Street, a line 125 feet southeasterly of Briggs Avenue, and a line 100 feet southwesterly of East 199th Street;
- Perry Avenue, a line perpendicular to the e. southeasterly street line of Perry Avenue distant 180 feet southwesterly (as measured along the street line) from the point of intersection of the southeasterly street line of Perry Avenue and the southwesterly street line of East 201st Street, a line 110 feet northwesterly of Marion Avenue, East 201st Street, Decatur Avenue, a line perpendicular to northwesterly street line of Decatur Avenue distant 130 feet southwesterly (as measured along the street line) from the point of intersection of the northwesterly street line of Decatur Avenue and the southwesterly street line of East 204th Street, a line midway between Marion Avenue and Decatur Avenue, and a line 100 feet northeasterly and easterly of Bedford Park Boulevard;
- f. Marion Avenue, a line 100 feet southwesterly of Bedford Park Boulevard, a line 120 feet northwesterly of Webster Avenue, East 198th Street, Decatur Avenue, Oliver Place, a line 80 feet northeasterly of Decatur Avenue, and East 199th Street;
- Valentine Avenue, a line 100 feet g. northeasterly of East 198th Street, Bainbridge Avenue, a line 190 feet northeasterly of East 198th Street, Marion Avenue, East 198th Street, a line 100 feet southeasterly of Bainbridge Avenue, a line 100 feet southwesterly of East 198th Street, Bainbridge Avenue, East 197th Street, a line midway between Valentine Avenue and Briggs Avenue, a line 100 feet northeasterly of East 196th Street, Briggs Avenue, a line 150 feet southwesterly of East 197th Street, Bainbridge Avenue, East 196th Street, a line 100 feet northwesterly of Marion Avenue, East 197th Street, Marion Avenue, a line 75 feet southwesterly of East 197th Street, a line 60 feet

northwesterly of Decatur Avenue, East 197th Street, a line 90 feet northwesterly of Decatur Avenue, a line 150 feet southwesterly of East 198th Street, Decatur Avenue, a line 130 feet northeasterly of East 197th Street, a line 100 feet southeasterly of Decatur Avenue, East 197th Street, a line midway between Decatur Avenue and Webster Avenue, East 194th Street, Decatur Avenue, a line 100 feet southwesterly of East $193 \mathrm{rd}$ Street, a line 150 feet northwesterly of Decatur Avenue, East 193rd Street, Bainbridge Avenue, a line 470 feet northeasterly of Coles Lane, Briggs Avenue, a line 100 feet northeasterly of East 194th Street, a line 150 feet northwesterly of Marion Avenue, a line 350 feet northeasterly of East 194th Street, a line 175 feet southeasterly of Marion Avenue, East 195th Street, Marion Avenue, a line 450 feet northeasterly of East 194th Street, a line 110 feet southeasterly of Bainbridge Avenue, a line 320 feet southwesterly of East 196th Street, a line midway between Valentine Avenue and Briggs Avenue, and a line 100 feet northeasterly of East 194th Street; and

- h. a line 125 feet northeasterly of Coles
 Lane, Poe Place, a line 100 feet
 northeasterly of Coles Lane, Bainbridge
 Avenue, a line perpendicular to the
 northwesterly street line of Marion
 Avenue distant 460 feet northeasterly (as
 measured along the street line) from the
 point of intersection of the northwesterly
 street line of Marion Avenue and the
 northerly street line of East Fordham
 Road, Marion Avenue, the westerly
 prolongation of a line 300 feet northerly of
 East Fordham Road, Bainbridge Avenue,
 Coles Lane, and Briggs Avenue;
- 13. changing from an C4-4 District to an R7B District property bounded by the westerly prolongation of a line 300 feet northerly of Fordham Road, Marion Avenue, and a line perpendicular to the northwesterly street line of Marion Avenue distant 280 feet northeasterly (as measured along the street line) from the point of intersection of the northwesterly street line of Marion Avenue and the northerly street line of East Fordham Road;
- 14. changing from an C8-2 District to an R7B District property bounded by a line 360 feet southerly of East Gun Hill Road, Webster Avenue, the westerly centerline prolongation of East 210th Street, and a line midway between Decatur Avenue and Webster Avenue.
- 15. changing from an R7-1 District to an R7D District property bounded by:
 - a. a line 130 feet northeasterly of East 205th Street, Webster Avenue, a line 100 feet southwesterly of East 204th Street, a line midway between Decatur Avenue and Webster Avenue, East 204th Street, a line 120 feet northwesterly of Webster Avenue, East 205th Street, and a line 100 feet southeasterly of Decatur Avenue;
 - b. East 201st Street, Webster Avenue,
 Botanical Square, Webster Avenue, East
 197th Street, a line 100 feet southeasterly
 of Decatur Avenue, East 198th Street,
 and a line 120 feet northwesterly of
 Webster Avenue;
 - c. East 194th Street, Webster Avenue, a line 100 feet southwesterly of East 193rd Street, and Decatur Avenue;
- 16. changing from an C8-2 District to an R7D District property bounded by:
 - a. a line 320 feet northeasterly of the southeasterly prolongation of the northeasterly street line of East 205th Street, the southeasterly boundary line of a Rail Road right-of-way (New York and Harlem Rail Road), East Mosholu Parkway North and its southerly centerline prolongation, a line midway between Decatur Avenue and Webster Avenue, a line 100 feet southwesterly of East 204th Street, and Webster Avenue;
 - b. Webster Avenue, Botanical Square and its southeasterly centerline prolongation, the southeasterly boundary line of a Rail Road right-of-way (New York and Harlem Rail Road), and Bedford Park Boulevard;
 - c. a line midway between Decatur Avenue and Webster Avenue, East 197th Street, Webster Avenue, and East 194th Street;
- 17. changing from a C8-2 District to a C4-4 District property bounded by a line 800 feet northeasterly of East Gun Hill Road, the southeasterly boundary line of a Rail Road right-of-way (New York and Harlem Rail Road), East Gun Hill Road, Newell Street, East 210th Street, Webster Avenue, a line 360 feet southwesterly of East Gun Hill Road, a line

midway between Decatur Avenue and Webster Avenue, East 211th Street, and Webster Avenue;

- 18. changing from a C8-2 District to a C4-5D District property bounded by Bedford Park Boulevard, the southeasterly boundary line of a Rail Road right-of-way (New York and Harlem Rail Road), a line perpendicular to the centerline of a Rail Road right-of-way (New York and Harlem Rail Road) distant 1322 feet southwesterly (as measured along the Rail Road right-of-way) from the point of intersection of the centerline of a Rail Road right-of-way (New York and Harlem Rail Road) and the southwesterly street line of Bedford Park Boulevard, and Webster Avenue;
- 19. establishing within a proposed R5D District a C1-4
 District bounded by the westerly centerline
 prolongation of East 207th Street-Msgr. John C.
 McCarthy Place, Bainbridge Avenue, East 205th
 Street, a line 100 feet northeasterly of East 204th
 Street, a line 120 feet northwesterly of Webster
 Avenue, East 204th Street, a line midway between
 Decatur Avenue and Webster Avenue, a line 100
 feet southwesterly of East 204th Street, and a line
 midway between Rochambeau Avenue and
 Bainbridge Avenue;
- 20. establishing within a proposed R7A District a C1-4 District bounded by:
 - East 207th Street-Msgr. John C. McCarthy Place, a line 100 feet easterly of Bainbridge Avenue, East 205th Street, and Bainbridge Avenue; and
 - a line midway between Marion Avenue
 and Decatur Avenue, Bedford Park
 Boulevard, Decatur Avenue, a line 100
 feet northeasterly of Bedford Park
 Boulevard, a line 120 feet northwesterly
 of Webster Avenue, and a line 100 feet
 southwesterly of Bedford Park Boulevard;
- 21. establishing within a proposed R7A District a C2-4
 District bounded by Van Courtlandt Avenue East,
 Reservoir Oval East, a line 100 feet easterly of
 Bainbridge Avenue, East 207th Street, the westerly
 centerline prolongation of East 207th Street-Msgr.
 John C. McCarthy Place, and a line midway
 between Rochambeau Avenue and Bainbridge
 Avenue;
- 22. establishing within a proposed R7B District a C2-4
 District bounded by a line 100 feet northwesterly of
 Decatur Avenue, a line midway between East 194th
 Street and East 193rd Street, Decatur Avenue, and
 a line 100 feet southwesterly of East 193rd Street;
- 23. establishing within a proposed R7D District a C2-4
 District bounded by
 - a line 320 feet northeasterly of the southeasterly prolongation of the northeasterly street line of East 205th Street, the northwesterly boundary line of a Rail Road right-of-way (New York and Harlem Rail Road), a line 110 feet northeasterly of East 204th Street, a line 100 feet southeasterly of Webster Avenue, East Mosholu Parkway North and its southeasterly centerline prolongation, a line midway between Decatur Avenue and Webster Avenue, East 204th Street, a line 120 feet northwesterly of Webster Avenue, East 205th Street, a line 100 feet southeasterly of Decatur Avenue, a line 130 feet northeasterly of East 205th Street, and Webster Avenue; and
 - b. East 201st Street, Webster Avenue,
 Botanical Square and its southeasterly
 centerline prolongation, the northwesterly
 boundary line of a Rail Road right-of-way
 (New York and Harlem Rail Road),
 Bedford Park Boulevard, Webster
 Avenue, a line 100 feet southwesterly of
 East 193rd Street, Decatur Avenue, East
 194th Street, a line midway between
 Decatur Avenue and Webster Avenue,
 East 197th Street, a line 100 feet
 southeasterly of Decatur Avenue, East
 198th Street, and a line 120 feet
 northwesterly of Webster Avenue; and
- 24. establishing within an existing R8 District a C2-4
 District bounded by East Mosholu Parkway South,
 Webster Avenue, East 201st Street, and a line 120
 feet northwesterly of Webster Avenue;

as shown on a diagram (for illustrative purposes only) dated September 27, 2010 and subject to the conditions of CEQR Declaration E249.

No. 2

ED 7 N 110086 ZRX

IN THE MATTER OF an application submitted by the Department of City Planning pursuant to Section 201 of the New York City Charter, for an amendment of the Zoning Resolution of the City of New York, concerning Appendix F (Inclusionary housing designated areas).

Matter in <u>underline</u> is new, to be added; Matter with # # is defined in Section 12-10;

* * * indicates where unchanged text appears in the Zoning

Resolution

Article II Residence District Regulations

Chapter 3

Bulk Regulations for Residential Buildings in Residence Districts

23-144

In designated areas where the Inclusionary Housing Program is applicable

In #Inclusionary Housing designated areas#, as listed in the following table, the maximum permitted #floor area ratios# shall be as set forth in Section 23-942 (In Inclusionary Housing designated areas). The locations of such districts are specified in Section 23-922 (Inclusionary Housing designated areas).

Community District Zoning District

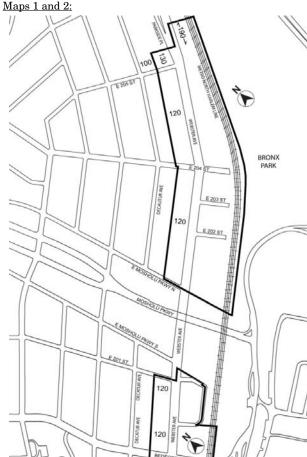
Community District 1, Bronx	R6A R7-2 R7A R7X R8A
Community District 4, Bronx	R8A R9D
Community District 7, Bronx	<u>R7D</u>
Community District 1, Brooklyn	R6 R6A R6B R7A R7-3
Community District 2, Brooklyn	R7A R8A R9A
Community District 3, Brooklyn	R7D
Community District 6, Brooklyn	R7-2
Community District 7, Brooklyn	R7A R8A
Community District 14, Brooklyn	R7A
Community District 3, Manhattan	R7A R8A R9A
Community District 6, Manhattan	R10
Community District 7, Manhattan	R9A
Community District 1, Queens	R7A
Community District 2, Queens	R7X
* * *	

APPENDIX F: Inclusionary Housing Designated Areas

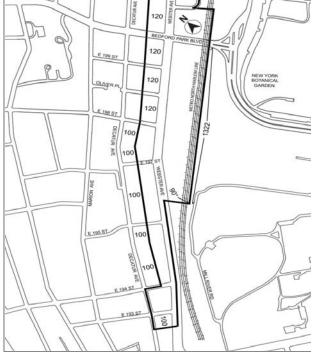
The Bronx

The Bronx Community District 7

In the R7D Districts within the areas shown on the following



Map 1. Portion of Community District 7, Bronx



Map 2. Portion of Community District 7, Bronx

NOTICE

On Wednesday, January 5, 2011, at 10:00 A.M., in Spector Hall, at the Department of City Planning, 22 Reade Street, in Lower Manhattan, a public hearing is being held by the City Planning Commission in conjunction with the above ULURP hearing to receive comments related to the Webster Avenue Rezoning Draft Environmental Impact Statement (DEIS) concerning Amendments to the Zoning Map and the text of the Zoning Resolution (ZR) within the Bedford

Park and Norwood neighborhoods of the Bronx. The zoning map amendment changes portions of 18 blocks currently zoned from C8-2, R7-1, R7-1/C1-3, and R7-1/C2-3 to R7D/C2-4, generally located along Webster Avenue north of East 193rd Street and south of East 205th Street; changes a portion of one block currently zoned C8-2 to C4-5D, generally located along Webster Avenue, north of East 195th Street and south of Bedford Park Boulevard; changes portions of four blocks from C8-2 to C4-4 and R7B generally located along Webster avenue, north of East 210th Street and south of East 213th Street; changes portions of 71 blocks from R7-1, R7-1/C1-3, R7-1/C2-3, R8, R8/C2-3, and C4-4 to contextual districts R4A, R5A, R5B, R5D/C1-4, R6B, R7B, R7B/C1-3, R7B/C2-4, R7A, R7A/C1-3, R7A/C1-4, R7A/C2-4, and R8/C2-4 generally located northwest of Webster Avenue, North of Fordham Road, southeast of Valentine Avenue, east of Rochambeau Avenue, and south of East Gun Hill Road. The zoning text amendment will establish the Inclusionary Housing program in the R7D and C4-5D districts within the proposed rezoning area in Community District 7. The proposed action will rezone 80 blocks (known as "Webster Avenue Rezoning") generally bounded by the Metro-North Railroad Harlem Line right-of-way to the southeast, Fordham Road and East Kingsbridge Road to the southwest, the Grand Concourse and Jerome Avenue to the northwest, and East Gun Hill Road to the northeast located in Bronx Community Districts 7

This hearing is being held pursuant to the State **Environmental Quality Review Act (SEQRA) and City** Environmental Quality Review (CEQR), CEQR No. 10DCP035X.

BOROUGH OF BROOKLYN No. 3 WHYTHE AVENUE REZONING C 070245 ZMK

CD₁

IN THE MATTER OF an application submitted by JBJ, LLC pursuant to Sections 197-c and 201 of the New York City Charter for an amendment of the Zoning Map, Section

- 1. changing from an M3-1 District to an M1-4/R6A District property bounded by South 2nd Street, Wythe Avenue, South 3rd Street, and a line 210 feet northwesterly of Wythe Avenue; and
- establishing a Special Mixed Use District (MX-8) 2. bounded by South 2nd Street, Wythe Avenue, South 3rd Street, and a line 210 feet northwesterly of Wythe Avenue;

as shown on a diagram (for illustrative purposes only) dated September 13, 2010 and subject to the conditions of CEQR Declaration E-261.

BOROUGH OF MANHATTAN SOHO BID

N 110128 BDM

IN THE MATTER OF an application submitted by the Department of Small Business Services on behalf of the SoHo Business Improvement District pursuant to Section 25-405 of the Administrative Code of the City of New York, as amended, concerning the formation of the SoHo Business Improvement District.

YVETTE V. GRUEL, Calendar Officer **City Planning Commission** 22 Reade Street, Room 2E New York, New York 10007 Telephone (212) 720-3370

d22-j5

COMMUNITY BOARDS

■ PUBLIC HEARINGS

PUBLIC NOTICE IS HEREBY GIVEN THAT the following matters have been scheduled for public hearing by Community Boards:

BOROUGH OF QUEENS

COMMUNITY BOARD NO. 04 - Tuesday, January 11, 2011, 7:00 P.M., Elks Lodge #878, 82-20 Queens Boulevard, Elmhurst, NY

BSA# 31-10-BZ

85-15 Queens Boulevard a.k.a. 51-35 Reeder Street Application pursuant to Section 72-21 of the Zoning Resolution of the City of New York and seeks to permit the proposed commercial building contrary to the objections cited on "List of BSA variances" on file at Community Board 4

Base License Renewal Cooperative Care Service-109-20 Corona Avenue

Base License Renewal Santo Domingo Car Service Inc. 96-28 Alstyne Avenue, Corona, NY

Proposed enclosed sidewalk café at Soneros Bar Restaurant, Inc. 92-02 Corona Avenue

One-way conversion of Granger Street between Westside Avenue and W/B HH $\ensuremath{\mathrm{Exp}}.$

PUBLIC NOTICE IS HEREBY GIVEN THAT the following matters have been scheduled for public hearing by Community Boards:

BOROUGH OF QUEENS

COMMUNITY BOARD NO. 07 - Tuesday, January 10, 2011 at 7:00 P.M., Union Plaza Care Center, 33-23 Union Street, 1st Fl., Flushing, NY

BSA# 192-10-BZ

Location: 39-16 College Point Boulevard Applicant seeks a waiver of the Height Restrictions within the flight obstruction area for a 12-story hotel building.

Location: 36-27 Prince Street Applicant seeks a waiver of the Height Restrictions within the flight obstruction area for a 12-story hotel building.

j4-11

FRANCHISE AND CONCESSION REVIEW COMMITTEE

■ MEETING

PUBLIC NOTICE IS HEREBY GIVEN THAT the Franchise and Concession Review Committee will hold a Public Meeting on Wednesday, January 12, 2011 at 2:30 P.M. at 22 Reade Street, Spector Hall, Borough of Manhattan.

NOTE: Individuals requesting Sign Language Interpreters should contact the Mayor's Office of Contracts Services, Public Hearings Unit, 253 Broadway, 9th Floor, New York, NY 10007, (212) 788-7490, no later than SEVEN (7) BUSINESS DAYS PRIOR TO THE PUBLIC MEETING. TDD users should call Verizon relay service.

i3-12

IN REM FORECLOSURE RELEASE **BOARD**

■ MEETING

PUBLIC NOTICE IS HEREBY GIVEN THAT THE IN REM FORECLOSURE RELEASE BOARD will meet on Tuesday, January 11, 2011 at 10:00 A.M., Spector Hall, 22 Reade Street, Main Floor, Borough of Manhattan.

NOTE: Individuals requesting Sign Language Interpreters should contact the Mayor's Office of Contract Services, Public Hearings Unit, 253 Broadway, 9th Floor, New York, New York 10007, (212) 788-7490, no later than SEVEN (7) BUSINESS DAYS PRIOR TO THE PUBLIC MEETING. TDD users should call Verizon relay services.

j3-11

INDEPENDENT BUDGET OFFICE

■ MEETING

The New York City Independent Budget Office Advisory Board will hold a meeting on Tuesday, January 11, 2011, beginning at 8:30 A.M., at the offices of the NYC Independent Budget Office, 110 William Street, 14th Floor. There will be an opportunity for the public to address the advisory board during the public portion of the meeting.

LANDMARKS PRESERVATION COMMISSION

■ PUBLIC HEARINGS

NOTICE IS HEREBY GIVEN THAT PURSUANT to the provisions of 3020 of the New York City Charter and Chapter 3 of Title 24 of the Administrative Code of the City of New York (Sections 25-303 and 25-313) that on Tuesday, January 11, 2011 at 9:30 AM, at the Landmarks Preservation Commission will conduct a public hearing in the Public Meeting Room of the Landmarks Preservation Commission, located at The Municipal Building, 1 Centre

Street, 9th Floor North, City of New York with respect to the following proposed Landmark and Landmark Site. Any person requiring reasonable accommodation in order to participate in the hearing should call or write the Landmarks Preservation Commission, [Municipal Building, 1 Centre Street, 9th Floor North, New York, NY 10007, (212) 669-7700] no later than five (5) business days before the hearing. There will also be a public meeting on that day.

ITEM TO BE HEARD

BOROUGH OF MANHATTAN

LP-2435

FREE PUBLIC BATH OF THE CITY OF NEW YORK, 344 East 54th Street (aka 324-348 East 54th Street), Manhattan. Landmark Site: Borough of Manhattan Tax Map Block 1346,

d23-i11

NOTICE IS HEREBY GIVEN that pursuant to the provisions of Title 25, chapter 3 of the Administrative Code of the City of New York (Sections 25-307, 25-308, 25,309, 25-313, 25-318, 25-320) (formerly Chapter 8-A, Sections 207-6.0, 207-7.0, 207-12.0, 207-17.0, and 207-19.0), on Tuesday, January 18, 2011 at 9:30 A.M. in the morning of that day, a public hearing will be held in the Conference Room at 1 Centre Street, 9th Floor, Borough of Manhattan with respect to the following properties and then followed by a public meeting. Any person requiring reasonable accommodation in order to participate in the hearing or attend the meeting should call or write the Landmarks Commission no later than five (5) business days before the hearing or meeting.

BINDING REPORT

BOROUGH OF THE BRONX 11-4500 - Block 2651, lot 23 & 27 -722 Home Street, aka 1146-1148 Jackson Avenue - Morris High School Historic District

A vacant lot. Application is to replace a fence.

Community District 3.

CERTIFICATE OF APPROPRIATENESS

BOROUGH OF BROOKLYN 10-7380 - Block 261, lot 54 56 Garden Place, aka 67-73 State Street - Brooklyn Heights Historic District

A neo-Grec style rowhouse built circa 1870. Application is to install a railing. Community District 2.

CERTIFICATE OF APPROPRIATENESS

BOROUGH OF BROOKLYN 11-4239 -Block 1165, lot 17-286 Park Place - Prospect Heights Historic District A Renaissance Revival style rowhouse with Romanesque Revival style elements designed by William H. Reynolds and built c. 1897. Application is to install rooftop skylights and solar panels, alter the areaway, install a rear yard addition, and modify the rear facade. Zoned R6B. Community District 8.

CERTIFICATE OF APPROPRIATENESS

BOROUGH OF BROOKLYN 11-5094-Block 1103, lot 12 -446 14th Street - Park Slope Historic District

A late Romanesque Revival style rowhouse built in 1894-95. Application is to legalize the painting of the facade and the installation of a lamppost without Landmarks Preservation Commission permits. Community District 6.

CERTIFICATE OF APPROPRIATENESS

BOROUGH OF STATEN ISLAND 11-5352 - Block 955, lot 200 -460 Brielle Avenue - New York City Farm Colony - Seaview Hospital

A group of hospital and dormitory buildings and grounds designed by Raymond F. Almirall and Renwich, Aspinwall & Tucker and built in 1905-1917. Application is to construct a new building. Zoned R3-2/NA-1. Community District 2.

CERTIFICATE OF APPROPRIATENESS BOROUGH OF MANHATTAN 11-4362 - Block 1400, lot 14 -

195-207 Broadway, aka 2-18 Dey Street, aka 170 Fulton Street - American Telephone & Telegraph Building -Individual and Interior Landmark

A neo-Classical style office building designed by William Welles Bosworth and built in phases from 1912-1922. Application is to create a new masonry opening, install a door and partitions, and a fire stair enclosure. Community District 1.

CERTIFICATE OF APPROPRIATENESS BOROUGH OF MANHATTAN 11-4203 - Block 1400, lot 14 -195-207 Broadway, aka 2-18 Dey Street, aka 170 Fulton Street - American Telephone & Telegraph Building -

Individual and Interior Landmark A neo-Classical style office building designed by William Welles Bosworth and built in phases from 1912-1922. Application is to install lighting at the ceiling and to Application is to install lighting at the ceiling and to establish a master plan governing the future installation of stairs, signage, displays, light fixtures, partitions, furniture, and power connections. Community District 1.

CERTIFICATE OF APPROPRIATENESS BOROUGH OF MANHATTAN 11-4117 - Block 215, lot 25 -151 Hudson Street - Tribeca North Historic District A Romanesque Revival style store and loft building designed by Julius Kastner and built in 1894. Application is to install storefront infill. Community District 1.

CERTIFICATE OF APPROPRIATENESS BOROUGH OF MANHATTAN 11-4013 - Block 13, lot 27 -25 Broadway, aka 13-39 Greenwich Street, aka 1-9 Morris Street - Conard Building - Individual & Interior Landmark A neo-Renaissance style office building designed by Benjamin Wistar Morris with consulting architects Carrere and Hastings and constructed in 1917-21. Application is to install a Con Edison transformer. Community District 1.

CERTIFICATE OF APPROPRIATENESS BOROUGH OF MANHATTAN 11-4093 - Block 615, lot 21 -252 West 12th Street - Greenwich Village Historic District An Italianate style rowhouse built in 1857. Application is to construct rooftop and rear yard additions, excavate the rear yard, and replace windows. Zoned R6. Community District 2.

CERTIFICATE OF APPROPRIATENESS BOROUGH OF MANHATTAN 09-2330 - Block 552, lot 63 - 69 Washington Place - Greenwich Village Historic District A Greek revival style house built in 1842. Application is to construct a rear yard addition and replace a window. Zoned R7-2. Community District 2.

CERTIFICATE OF APPROPRIATENESS BOROUGH OF MANHATTAN 10-5631 - Block 550, lot 1 -14A Washington Mews- Greenwich Village Historic District An apartment building designed by J.E. Terhune and built in 1884. Application is to alter the areaway and side facades, replace windows, and construct a roof bulkhead. Zoned R-6. Community District 2.

CERTIFICATE OF APPROPRIATENESS BOROUGH OF MANHATTAN 11-3580 - Block 512, lot 16 -591 Broadway, aka 164 Mercer Street – SoHo-Cast Iron Historic District

A store and loft building built in 1859. Application is to install painted wall signs. Zoned M1-5B. Community District 2.

CERTIFICATE OF APPROPRIATENESS BOROUGH OF MANHATTAN 11-1560 - Block 1287, lot 1 -52 West 22nd Street - Ladies' Mile Historic District An Italianate style rowhouse built 1851 and altered in the late 19th century. Application is to enlarge a penthouse addition. Zoned C6-4A. Community District 5.

CERTIFICATE OF APPROPRIATENESS BOROUGH OF MANHATTAN 10-9484 - Block 1333, lot 23 - 5 Tudor City Place - Tudor City Historic District A Tudor Revival style apartment building designed by Fred F. French and built in 1929-30. Application is to establish a master plan governing the future installation of signage. Community District 6.

CERTIFICATE OF APPROPRIATENESS BOROUGH OF MANHATTAN 11-4175 - Block 1204, lot 11 -51 West 90th Street - Upper West Side/Central Park West

A Renaissance Revival style rowhouse designed by Henry Andersen and built in 1893-94. Application is to demolish the rear extension and alter the rear facade. Community District 7.

CERTIFICATE OF APPROPRIATENESS BOROUGH OF MANHATTAN 11-1047 - Block 1416, lot 8 - 215 East 61st Street - Treadwell Farm Historic District A rowhouse designed by A. & S. Bussell, built in 1875 and later altered. Application is to construct a rear yard addition, replace windows and alter the facade. Zoned R8B. Community District 8.

CERTIFICATE OF APPROPRIATENESS

BOROUGH OF MANHATTAN 11-3388 - Block 1380, lot 69 - 4 East 66th Street - Upper East Side Historic District A neo-Italian Renaissance style apartment building, designed by J.E.R. Carpenter and built in 1919-20. Application is to install new masonry chimneys at the roof. Community District 8.

CERTIFICATE OF APPROPRIATENESS BOROUGH OF MANHATTAN 10-8688 - Block 1388, lot 7501 -923 Fifth Avenue - Upper East Side Historic District An apartment building designed by Sylvan Bien and built in 1949-51. Application is to alter window openings and construct terrace trellises. Community District 8.

CERTIFICATE OF APPROPRIATENESS BOROUGH OF MANHATTAN 10-8643 - Block 1399, lot 20 -851 Lexington Avenue - Upper East Side Historic District

A altered neo-Grec style rowhouse designed by Robert H. Coburn, and built in 1880-1. Application is to legalize the installation of storefront infill without Landmarks Preservation Commission permits. Community District 8.

CERTIFICATE OF APPROPRIATENESS

BOROUGH OF MANHATTAN 11-4128 - Block 1523, lot 9 -123 East 94th Street - Expanded Carnegie Hill Historic District

A neo-Grec style rowhouse, designed by F.S. Barus and built in 1878-79, and altered in 1946-47. Application is to construct a rear yard addition and alter the main entrance and areaway. Community District 8.

CERTIFICATE OF APPROPRIATENESS

BOROUGH OF MANHATTAN 11-0776 - Block 2024, lot 20 -223 West 138th Street - St. Nicholas Historic District A neo-Georgian style rowhouse designed by Bruce Price and Clarence S. Luce and built in 1891-92. Application is to legalize the installation of an areaway fence and parlor floor security grilles without Landmarks Preservation Commission permits. Community District 10.

CERTIFICATE OF APPROPRIATENESS

BOROUGH OF MANHATTAN 11-0187 - Block 2024, lot 113-243 West 138th Street - St. Nicholas Historic District A neo-Georgian rowhouse built in 1891-92 and designed by Bruce Price and Clarence S. Luce. Application is to legalize the installation of an areaway fence and window security grilles installed without Landmarks Preservation Commission permits. Community District 10.

j4-17

TRANSPORTATION

NOTICE

COMMUTER VAN SERVICE AUTHORITY APPLICATION Bronx/Manhattan

Notice is hereby given that the Department of Transportation has received an application for a commuter van service authority. The applicant proposes to operate a van service in the Boroughs of Bronx and Manhattan. From the Borough of The Bronx bounded on the north by East 181 Street from the Major Deegan Expressway to Walton Avenue, bounded on the east by Walton Avenue from East 181 Street to East 161st Street, bounded on the southwest by East 161 Street from Westchester Avenue to Walton Avenue, bounded on the west by 153rd Street, continuing northwest to Sedgwich Avenue/ the Major Deegan Expressway, bounded on the west by Sedgwich Avenue/ the Major Deegan Expressway to East 181st Street to the Borough of Manhattan bounded on the north by 57th Street from 11th Avenue to First Avenue, bounded on the east by First Avenue from 57th Street to 46th Street, bounded on the south by 46th Street from First Avenue to 11th Avenue, bounded on the west by 11th Avenue from 46th Street to 57th Street. . The applicant is Heng Tong Transportation, Inc. They can be reached at 126-13 11th Avenue 2nd Floor, College Point, New York 11356. The applicant is proposing to use 15 van(s) daily to provide this service 16 hours a day.

There will be a public hearing held on Thursday, January 20, 2011 at The Bronx Borough President's Office, 851 Grand Concourse, Veteran's Memorial Hall, 1st Floor, Bronx, NY 10351 from 2:00 P.M. to 4:00 P.M. and Thursday, January 27, 2011 at the at the Manhattan Borough President's Office, One Centre Street, 19th Floor South, New York, NY 10007 from 2:00 P.M. to 4:00 P.M. for an opportunity to voice your position on this application. In addition, written comments in support or in opposition to this application may be sent to Ms. Dorothy Szorc at the New York City Department of Transportation, Office of Alternative Modes, 55 Water Street York, NY 10041 no later than January 27, 2011. Any written comments received after this date may not be considered. Those opposing the application must clearly specify why the proposed additional van service will not meet present and/or future public convenience and necessity.

j3-7

PROPERTY DISPOSITION

CITYWIDE ADMINISTRATIVE **SERVICES**

MUNICIPAL SUPPLY SERVICES

■ SALE BY AUCTION

PUBLIC AUCTION SALE NUMBER 11001-K

NOTICE IS HEREBY GIVEN of a public auction of City fleet vehicles consisting of cars, vans, light duty vehicles, trucks, heavy equipment and miscellaneous automotive equipment to be held on Wednesday, January 5, 2011 (SALE NUMBER 11001-K). Viewing is on auction day only from 8:30 A.M. until 9:00 A.M. The auction begins at 9:00 A.M.

LOCATION: 570 Kent Avenue, Brooklyn, NY (in the Brooklyn Navy Yard between Taylor and Clymer Streets).

A listing of vehicles to be offered for sale in the next auction can be viewed on our website, on the Friday prior to the sale date at:

http://www.nyc.gov/autoauction

http://www.nyc.gov/autoauctions Terms and Conditions of Sale can also be viewed at this site.

For further information, please call (718) 417-2155 or (718) 625-1313.

d8-j5

POLICE

OWNERS ARE WANTED BY THE PROPERTY CLERK DIVISION OF THE NEW YORK CITY POLICE DEPARTMENT.

The following listed property is in the custody, of the Property Clerk Division without claimants

Recovered, lost, abandoned property, property obtained from prisoners, emotionally disturbed, intoxicated and deceased persons; and property obtained from persons incapable of caring for themselves

Motor vehicles, boats, bicycles, business machines, cameras, calculating machines, electrical and optical property, furniture, furs, handbags, hardware, jewelry, photographic equipment, radios, robes, sound systems, surgical and musical instruments, tools, wearing apparel, communications equipment, computers, and other miscellaneous articles.

Inquiries relating to such property should be made in the Borough concerned, at the following office of the Property Clerk.

FOR MOTOR VEHICLES (All Boroughs):

College Auto Pound, 129-01 31 Avenue, College Point, NY 11354, (718) 445-0100 Gowanus Auto Pound, 29th Street and 2nd Avenue, Brooklyn, NY 11212, (718) 832-3852

Erie Basin Auto Pound, 700 Columbia Street, Brooklyn, NY 11231, (718) 246-2029

FOR ALL OTHER PROPERTY

Manhattan - 1 Police Plaza, New York, NY 10038, (212) 374-4925.

Brooklyn - 84th Precinct, 301 Gold Street, Brooklyn, NY 11201, (718) 875-6675. Bronx Property Clerk - 215 East 161 Street,

Bronx, NY 10451, (718) 590-2806. Queens Property Clerk - 47-07 Pearson Place, Long Island City, NY 11101, (718) 433-2678.

Staten Island Property Clerk - 1 Edgewater Plaza, Staten Island, NY 10301, (718) 876-8484.

j1-d31

PROCUREMENT

"The City of New York is committed to achieving excellence in the design and construction of its capital program, and building on the tradition of innovation in architecture and engineering that has contributed to the City's prestige as a global destination. The contracting opportunities for construction/construction services and construction-related services that appear in the individual agency listings below reflect that commitment to excellence."

CITYWIDE ADMINISTRATIVE **SERVICES**

MUNICIPAL SUPPLY SERVICES

■ AWARDS

Goods

SURGICAL TAPE – Other – PIN# 8571100351 – AMT: \$15,784.80 – TO: MMS East, LLC, 145 Huguenot Street, Suite 108, New Rochelle, NY 10801. Original Vendor: and Company Inc.

Basis for Buy-Against: Non-delivery or original vendor on Purchase Order Nos. DO1 856 20111000770 and DO1 856

■ VENDOR LISTS

Goods

ACCEPTABLE BRAND LIST - In accordance with PPB Rules, Section 2-05(c)(3), the following is a list of all food items for which an Acceptable Brands List has been

Mix, Biscuit - AB-14-1:92 Mix, Bran Muffin - AB-14-2:91 Mix, Corn Muffin - AB-14-5:91 1. 2. 3.

Mix, Pie Crust - AB-14-9:91 Mixes, Cake - AB-14-11:92A

Mix, Egg Nog - AB-14-19:93 Canned Beef Stew - AB-14-25:97 Canned Ham Shanks - AB-14-28:91

Canned Corned Beef Hash - AB-14-26:94 Canned Boned Chicken - AB-14-27:91 Canned Corned Beef - AB-14-30:91

12. Canned Ham, Cured - AB-14-29:91
13. Complete Horse Feed Pellets - AB-15-1:92
14. Canned Soups - AB-14-10:92D

15. Infant Formula, Ready to Feed - AB-16-1:93

16. Spices - AB-14-12:95 17. Soy Sauce - AB-14-03:94 18. Worcestershire Sauce - AB-14-04:94

Application for inclusion on the above enumerated Acceptable Brand Lists for foods shall be made in writing and addressed

to: Purchase Director, Food Unit, Department of Citywide Administrative Services, Division of Municipal Supply Services, 1 Centre Street, 18th Floor, New York, NY 10007. (212) 669-4207.

j5-d31

EQUIPMENT FOR DEPARTMENT OF SANITATION -

In accordance with PPB Rules, Section 2.05(c)(3), an acceptable brands list will be established for the following equipment for the Department of Sanitation:

A. Collection Truck Bodies B. Collection Truck Cab Chassis

C. Major Component Parts (Engine, Transmission, etc.)

Applications for consideration of equipment products for inclusion on the acceptable brands list are available from: Vendor Relations, Department of Citywide Administrative Services, Division of Municipal Supply Services, 1 Centre Street, 18th Floor, New York, NY 10007. (212) 669-8610.

i5-d31

OPEN SPACE FURNITURE SYSTEMS - CITYWIDE – In accordance with PPB Rules, Section 2.05(c)(3), an Acceptable Brands List, #AB-17W-1:99, has been established for open space furniture systems.

Application for consideration of product for inclusion on this acceptable brands list shall be made in writing and addressed to: Vendor Relations, Department of Citywide Administrative Services, Division of Municipal Supply Services, 1 Centre Street, 18th Floor, New York, NY 10007, (212) 669-8610.

j5-d31

CORRECTION

CENTRAL OFFICE OF PROCUREMENT

SOLICITATIONS

Construction / Construction Services

UPGRADE TO VENTILATION SYSTEM – Negotiated UPGRADE TO VENTILATION SYSTEM – Negotiated Acquisition – PIN# 072201109CPD – DUE 02-01-11 AT 11:00 A.M. – The project is required due to Benjamin Litigation Court Order by the Federal Court. This order requires DOC to upgrade and enhance the ventilation in all six housing areas of Robert N. Davoren Center (RNDC). The Benjamin Litigation stipulates compliance by December 2011. A mandatory site visit will be held Friday, January 7, 2011 at 10:00 A.M. at Rikers Island, Construction Management Unit (CMU). Vendors must complete an Authorization Clearance Request Form and fax to Cassandra L. Dunham at (212) 278-6205 by Tuesday, January 4, 2011 by close of business 4:00 P.M. business 4:00 P.M.

Robert N. Davoren Center (RNDC) Mechanical, Electrical and Structural Ventilation System is being upgraded. This Procurement is time sensitive and mandated by Federal Court order. This project is Project Law Agreement (PLA) applicable.

Use the following address unless otherwise specified in notice, to secure, examine or submit bid/proposal documents, vendor pre-qualification and other forms; specifications/ blueprints; other information; and for opening and reading of bids at date and time specified above.

Department of Correction, 75-20 Astoria Boulevard, Suite 160, East Elmhurst, NY 11370.

Cassandra Dunham (718) 546-0766, fax: (718) 278-6205,

cass and ra.dunham @doc.nyc.gov

d30-j6

DESIGN & CONSTRUCTION

CONTRACT SECTION

SOLICITATIONS

 $Construction \, / \, Construction \, \, Services$ INSTALLATION OF PEDESTRIAN RAMPS AT

INSTALLATION OF PEDESTRIAN RAMPS AT DESIGNATED LOCATIONS, QUEENS – Competitive Sealed Bids – PIN# 85011B0062 – DUE 02-01-11 AT 11:00 A.M. – PROJECT NO.: HWP2011Q/DDC PIN: 8502011HW0012C. Vendor Source ID#: 72265.

■ INSTALLATION OF PEDESTRIAN RAMPS AT DESIGNATED LOCATIONS, BROOKLYN – Competitive Sealed Bids – PIN# 85011B0060 – DUE 01-27-11 AT 11:00 A.M. - PROJECT NO.: HWP2011K/DDC PIN: 8502011HW0009C. Vendor Source ID#: 72264.

Experience Requirements. Bid documents are available at: http://www.nyc.gov/buildnyc
These bid solicitations includes M/WBE participation goal(s) for subcontracted work. For the M/WBE goals, please visit our website at www.nyc.gov/buildnyc see "Bid Opportunities." For more information about M/WBE certification, please call 311 or go to www.nyc.gov/cotortified. 311 or go to www.nyc.gov/getcertified.

Use the following address unless otherwise specified in notice, to secure, examine or submit bid/proposal documents, vendor pre-qualification and other forms; specifications/ blueprints; other information; and for opening and reading of bids at date and time specified above. Bid document deposit -\$35.00 per set. Company check or money order only. No cash accepted. Late bids will not be accepted. Department of Design and Construction 30-30 Thomson Avenue, 1st Floor, Long Island City, NY 11101. Ben Perrone (718) 391-2614, fax: (718) 391-2615.

ECONOMIC DEVELOPMENT CORPORATION

restoration, paving and other related work.

CONTRACTS

SOLICITATIONS

Goods & Services CONSTRUCTION SERVICES, BROOKLYN RAIL,

IMPROVEMENTS: SBMT RAIL EXTENSION PROJECT IFB - Public Bid - PIN# 13690008 - DUE 02-02-11 AT 12:00 P.M. - The project site is located at the South Brooklyn Marine Terminal located between Second Avenue and the Gowanus Bay from approximately the south end of 39th Street to approximately the north end of 29th Street in the Borough of Brooklyn. The project includes removal of existing rails, construction for and installation of new rails, construction for and installation of new utilities, pavement

Detailed submission guidelines are outlined in the Bid package. The cost of the Bid package is \$150.00. The only form of payment accepted will be exact cash, certified check or money order payable to NYCEDC. The bid package will be available for pick up Wednesday, January 5, 2011 at the office of NYCEDC located at 110 William Street New York, NY 10038, 6th floor.

This project is being funded with Congestion Mitigation and Air Quality Improvement Program ("CMAQ") funds through the New York State Department of Transportation.

Therefore, this project has Disadvantaged Business Enterprise ("DBE") participation goals and all respondents will be required to submit a DBE Utilization Plan with their bids. Minority and Women Owned Business Enterprises are also encouraged to apply A list of companies who have been also encouraged to apply. A list of companies who have been certified as DBEs can be found at http://biznet.nysucp.net

Respondents may submit questions and/or request clarifications, with regard to the subject matter of the project, from NYCEDC no later than 5:00 P.M. on Wednesday, January 19, 2011. These questions should be directed to sbmtrailifb@nycedc.com. Any questions or requests for clarifications received after this date will not be answered. Answers to all questions will be posted by Wednesday, January 26, 2011 to www.nycedc.com/RFP, so as to be available to all respondents, if NYCEDC determines that such answers provide material clarification to the Bid. Bids will be opened publicly at the office of NYCEDC at the date and time specified above.

Use the following address unless otherwise specified in notice, to secure, examine or submit bid/proposal documents, vendor pre-qualification and other forms; specifications/ blueprints; other information; and for opening and reading of bids at date and time specified above.

Economic Development Corp., 110 William Street, 6th Floor New York, NY 10038. Maryann Catalano (212) 312-3969 Fax: (212) 312-3918, sbmtrailifb@nycedc.com **☞** j5

HEALTH AND HOSPITALS CORPORATION

The New York City Health and Hospitals Corporation is regularly soliciting bids for supplies and equipment at its Central Purchasing Offices, 346 Broadway, New York City, Room 516, for its Hospitals and Diagnostic and Treatment Centers. All interested parties are welcome to review the bids that are posted in Room 516 weekdays between 9:00 a.m. and 4:30 p.m. For information regarding bids and the bidding process, please call (212) 442-4018.

j1-d31

SOLICITATIONS

Goods

DETECTOR TO MEASURE RADIOACTIVITY AS REQUIRED BY NYS LAW – Competitive Sealed Bids - PIN# 22211027A-REBID – DUE 01-20-11 AT 3:00 P.M.

Use the following address unless otherwise specified in notice, to secure, examine or submit bid/proposal documents, vendor pre-qualification and other forms; specifications/ blueprints; other information; and for opening and reading of bids at date and time specified above. Lincoln Hospital Center, 234 East 149th Street, Bronx, NY 10451. Eleanor Munnerlyn (718) 579-5999, fax: (718) 579-4788, Eleanor Munnerlyn@nychhc.org

Goods & Services

MAINTENANCE OF PBX EQUIPMENT ROOMS Competitive Sealed Bids – PIN# 111-11-043 – DUE 01-26-11 AT 3:00 P.M. – A mandatory walk-through will be conducted on January 19th, 2011. Please meet at BHC, 462 First Avenue, New York, NY 10016. Telecommunication Department, Room C-12, 1st Floor, at 10:00 A.M. No bid will be accepted without the walk-through on January 19th note: $A\left(1\right)$ one year pricing protected agreement required with the optional of $\left(2\right)$ two additional one year renewal with no price

Use the following address unless otherwise specified in notice, to secure, examine or submit bid/proposal documents, vendor pre-qualification and other forms; specifications/ blueprints; other information; and for opening and reading of bids at date and time specified above.

Bellevue Hospital Center, Purchasing, 462 First Avenue, Room# 12 East 26, New York, NY 10016. Densil Lett (212) 562-5137,

 $densil. lett\hbox{-}rivera @bellevue.nychhc.org$

HEALTH AND MENTAL HYGIENE

AGENCY CHIEF CONTRACTING OFFICER ■ SOLICITATIONS

Human/Client Services

NEW YORK/NY III SUPPORTED HOUSING

CONGREGATE – Competitive Sealed Proposals – Judgment required in evaluating proposals -

PIN# 81608PO076300R0X00-R - DUE 03-22-12 AT 4:00 P.M. - The Department is issuing a RFP to establish 3,000 units of citywide supportive housing in newly constructed or rehabilitated single-site buildings for various homeless

populations pursuant to the New York III Supported Housing agreement. The subject RFP will be open-ended and proposals will be accepted on an on-going basis. The RFP is available on-line at http://www.nyc.gov/html/doh/html/acco/acco-rfp-nynycongregate-

20070117-form.shtml. A pre-proposal conference was held on March 6, 2007 at 2:00 P.M. at 125 Worth Street, 2nd Floor Auditorium, New York, N.Y. Any questions regarding this RFP must be sent in writing in advance to Contracting Officer at the above address or fax to (212) 219-5865. All proposals must be hand delivered at the Agency Chief Contracting Officer, 93 Worth Street, Room 812, New York, NY 10013, no later than March 22, 2012.

As a minimum qualification requirement for (1) the serious and persistent mentally ill populations, the proposer must be incorporated as a not-for-profit organization, and (2) for the young adult populations, the proposer must document site control and identify the source of the capital funding and being used to construct or renovate the building.

Use the following address unless otherwise specified in notice, to secure, examine or submit bid/proposal documents, vendor pre-qualification and other forms; specifications/ blueprints; other information; and for opening and reading of

bids at date and time specified above.

Health and Mental Hygiene, 93 Worth Street, Room 812

New York, NY 10013. Huguette Beauport (212) 219-5883
fax: (212) 219-5890, hbeaupor@health.nyc.gov

o1-m21

HOMELESS SERVICES

OFFICE OF CONTRACTS AND PROCUREMENT

■ SOLICITATIONS

Human/Client Services

CORRECTION: TRANSITIONAL RESIDENCES FOR HOMELESS/ DROP-IN CENTERS – Competitive Sealed Proposals – Judgment required in evaluating proposals -PIN# 071-00S-003-262Z – DUE 06-27-11 AT 10:00 A.M. – CORRECTION: The Department of Homeless Services is soliciting proposals from organizations interested in developing and operating transitional residences for homeless adults and families including the Neighborhood Based Cluster Residence and drop-in centers for adults. This is an open-ended solicitation; there is no due date for

Use the following address unless otherwise specified in notice, to secure, examine or submit bid/proposal documents, vendor pre-qualification and other forms; specifications/blueprints; other information; and for opening and reading of bids at date and time specified above Department of Homeless Services, 33 Beaver Street, 13th Floor, New York, NY 10004.

Marta Zmoira (212) 361-0888, mzmoira@dhs.nyc.gov

j6-20

HOUSING AUTHORITY

PURCHASING DIVISION

■ SOLICITATIONS

SCO_FURNISHING ELECTRICAL SMOKE-ALARM AND CARBON MONOXIDE – Competitive Sealed Bids – RFQ# 27667 AS – DUE 01-19-11 AT 10:35 A.M.

Use the following address unless otherwise specified in notice, to secure, examine or submit bid/proposal documents, vendor pre-qualification and other forms; specifications/ blueprints; other information; and for opening and reading of bids at date and time specified above.

Housing Authority, 23-02 49th Avenue, 5th Floor SCOD

Long Island City, NY 11101. Bid documents available via internet ONLY:

http://www.nyc.gov/html/nycha/html/business/goods_materials.shtml Atul Shah (718) 707-5450.

SCO_VARIOUS CERAMIC FLOOR TILE – Competitive Sealed Bids – RFQ# 27687 WL – DUE 01-26-11 AT 10:30

Use the following address unless otherwise specified in notice, to secure, examine or submit bid/proposal documents, vendor pre-qualification and other forms; specifications/ blueprints; other information; and for opening and reading of bids at date and time specified above.

Housing Authority, 23-02 49th Avenue, 5th Floor SCOD

Long Island City, NY 11101. Bid documents available via internet ONLY: http://www.nyc.gov/html/nycha/html/business/goods_materials.shtml Wayne Lindenberg (718) 707-5464.

SCO_FURNISHING GAS RANGE REPLACEMENT

PARTS – Competitive Sealed Bids – RFQ# 27701,1 AS DUE 01-19-11 AT 10:45 A.M.

■ SCO_FURNISHING WELBILT RANGE PARTS Competitive Sealed Bids – RFQ# 27705 AS – DUE 01-26-11 AT 10:35 A.M.

Use the following address unless otherwise specified in notice, to secure, examine or submit bid/proposal documents, vendor pre-qualification and other forms; specifications/

blueprints; other information; and for opening and reading of bids at date and time specified above.

Housing Authority, 23-02 49th Avenue, 5th Floor SCOD Long Island City, NY 11101. Bid documents available via internet ONLY:

http://www.nyc.gov/html/nycha/html/business/goods_materials.shtml Atul Shah (718) 707-5450.

JUVENILE JUSTICE

■ SOLICITATIONS

☞ j5

Human / Client Services

PROVISION OF NON-SECURE DETENTION GROUP HOMES - Negotiated Acquisition - Judgment required in evaluating proposals - PIN# 13010DJJ000 - DUE 06-30-11 AT 5:00 P.M. – ACS Division of Youth and Family Justice is soliciting applications from organizations interested in operating non-secure detention group homes in New York City. This is an open-ended solicitation; applications will be accepted on a rolling basis until 5:00 P.M. on 6/30/11.

Use the following address unless otherwise specified in notice, to secure, examine or submit bid/proposal documents, vendor pre-qualification and other forms; specifications/

blueprints; other information; and for opening and reading of bids at date and time specified above.

Department of Juvenile Justice, 150 William Street, 9th Floor, New York, NY 10038. Patricia Chabla (212) 341-3505 fax: (212) 341-3625, Patricia.chabla@dfa.state.ny.us

d15-j29

☞ j5

PARKS AND RECREATION

CAPITAL PROJECTS DIVISION

AWARDS

Construction Related Services

CONSTRUCTION PROJECT MANAGEMENT SERVICES - Request for Proposals - PIN# 8462009C000S4

AMT: \$6,000,000.00 - TO: Urban Engineers of New York PC, 2 Penn Plaza, Suite 1103, New York, NY 10121.

☞ j5

REVENUE AND CONCESSIONS

SOLICITATIONS

Services (Other Than Human Services)

DEVELOPMENT, OPERATION AND MAINTENANCE OF A SPORTS/RECREATION AND FOOD SERVICE FACILITY – Competitive Sealed Proposals – Judgment required in evaluating proposals - PIN# X39-O-2010 – DUE 02-16-11 AT 3:00 P.M. – At Turtle Cove, in Pelham Bay Park, Bronx.

There will be a recommended proposer meeting and site tour on Friday, January 21, 2011 at 11:00 A.M. We will be meeting at the proposed concession site (Block# 5650 and Lot# 1), which is located at 1 City Island Road, Pelham Bay Park, Bronx. If you are considering responding to this RFP, please make every effort to attend this recommended

TELECOMMUNICATION DEVICE FOR THE DEAF (TDD) 212-504-4115

Use the following address unless otherwise specified in notice, to secure, examine or submit bid/proposal documents, vendor pre-qualification and other forms; specifications/blueprints; other information; and for opening and reading of

bids at date and time specified above.

Parks and Recreation, The Arsenal-Central Park
830 Fifth Avenue, Room 407, New York, NY 10021 Alexander Han (212) 360-1397, fax: (212) 360-3434, alexander.han@parks.nyc.gov

j4-18

☞ j5

POLICE

CONTRACT ADMINISTRATION UNIT

SOLICITATIONS

Construction Related Services

LEAD AND ASBESTOS ABATEMENT – Competitive
Sealed Bids – PIN# 05611B0001 – DUE 02-01-11 AT 11:00
A.M. – The New York City Police Department seeks a vendor
for furnishing all labor and material. For the firing range
conversion at the 122nd Precinct Station House. Mandatory
pre-bid conferences will be held 10:00 A.M. on Wednesday,
January 19, 2011 at 122nd Precinct Station House, 2320
Hylan Boulevard, New Dorp, New York 10306. This
procurement is subject to the Project Labor Agreement
("PLA") entered into between the City and the Building and ("PLA") entered into between the City and the Building and Construction Trades Council of Greater New York ("BCTC") affiliated Local Unions. This procurement is subject to participation goals for MBEs and/or WBEs as required by Local Law 129 of 2005.

Use the following address unless otherwise specified in notice, to secure, examine or submit bid/proposal documents, vendor pre-qualification and other forms; specifications/ blueprints; other information; and for opening and reading of bids at date and time specified above.

Police Department, 51 Chambers Street, Room 310, New York,
NY 10007. Stephanie Gallop (646) 610-5225,

■ INTENT TO AWARD

stephanie.gallop@nypd.org

Goods

MINNESOTA MULTIPHASIC, PERSONALITY INVENTORY - 2 RESTRUCTURED FORM (MMPI-2-RF) AND ANSWER SHEETS – Sole Source – Available only from a single source - PIN# 056110000739 – DUE 01-10-11 AT 2:00 P.M. – The New York City Police Department intends to enter into Sole Source negotiations with NCS Pearson, Inc., located at 5601 Green Valley Drive, Bloomington, MN 55437, for the provision of a psychological test called the Minnesota Multiphasic Personality Inventory-2-Restructured Form (MMPI-2-RF) and the accompanying Answer Sheets for the test. Any entity which believes that it can provide the required services is invited to indicate such interest by letter. The letter should be sent to Jordan Glickstein, Deputy ACCO, NYPD Contract Amdinistration Unit, 51 Chambers Street, Room 310, New York, NY 10007, and must be received on or before Monday, January 10, 2011 at 2:00 P.M. Please note that it is anticipated that since the items being purchased are goods that any final contract would be entered into with the New York City Department of Citywide Administrative Services.

Pursuant to Section 3-05 (b) of the NYC Procurement Policy Board Rules, the ACCO has made a determination that a Sole Source procurement is justified due to the following circumstances: NCS Pearson, Inc. is the sole provider of the MMPI-2-RF tests and answer sheets. NCS Pearson, Inc. is the exclusive licensee of the University of MN Press for the distribution of the copyrighted MMPI-2-RF test in the United States. Thus, no other entity can provide the required materials to the NYPD.

Use the following address unless otherwise specified in notice, to secure, examine or submit bid/proposal documents, vendor pre-qualification and other forms; specifications/ blueprints; other information; and for opening and reading of bids at date and time specified above.

Police Department, 51 Chambers Street, Room 310, New York, NY 10007. Jordan Glickstein (646) 610-5753, fax: (646) 610-5224, jordan.glickstein@nypd.org

d29-j5

SPECIAL MATERIALS

ENVIRONMENTAL PROTECTION

BUREAU OF WATER SUPPLY NOTICE

The New York City Department of Environmental Protection, Bureau of Water Supply - Watershed Lands and Community Planning is posting this notice for the annual adjustment to Fee Schedule for Revocable Land Use Permits. Each year,

there is an annual adjustment to the fees NYCDEP charges for Revocable Land Use Permits. This annual adjustment is based on the United States Bureau of Labor Statistic's Consumer Price Index (CPI-W). For 2011, the annual adjustment is 0%. For a copy of the Fee Schedule, contact Judy Lapiner - Permit Specialist (914) 742-2076, jlapiner@dep.nyc.gov, 465 Columbus Avenue, Suite 350, Valhalla, NY 10595-1336.

j3-7

PROBATION

NOTICE

Notice of Concept Paper

The New York City Department of Probation (DOP) will release the Young Adult Justice Programs Concept Paper on Monday, January 10, 2011. This concept paper is the precursor to a forthcoming Request for Proposal (RFP) that will include programming for young adults involved in the criminal justice system. The goals of the Young Adult Justice Programs are to reduce crime and recidivism and to promote lifelong educational gains, career exploration, employment attainment (and retention) and community/civic engagement for court involved young adults in New York City.

All responses to this notice are due by February 4, 2011 and should be directed to: New York City Department of Probation, Basil Ciraolo, 33 Beaver Street, 21st Floor, New York, NY 10004 or (procurement@probation.nyc.gov).

j3-7

TRANSPORTATION

■ NOTICE

PUBLIC NOTICE OF A CONCESSION OPPORTUNITY FOR THE OPERATION, MANAGEMENT AND MAINTENANCE OF PEDESTRIAN PLAZAS LOCATED AT ASTOR PLACE, LAFAYETTE STREET, EAST 9TH STREET AND 4TH AVENUE, BOROUGH OF MANHATTAN

Pursuant to the Concession Rules of the City of New York, the Department of Transportation ("DOT") intends to enter into a concession for the operation, management, and maintenance of pedestrian plazas located at Astor Place, Lafayette Street, East 9th Street, and 4th Avenue in Manhattan ("Licensed Plaza"), including through DOT-approved events, sponsorships, and subconcessions including but not limited to providing for the sale of any of the following: prepared food, flowers, locally grown produce or locally manufactured products, merchandise (such as souvenirs or T-shirts) that helps brand or promote the neighborhood or the concessionaire, and other similar merchandise.

Subconcessions would be awarded based on solicitations issued by the concessionaire in the basic form of Request for Proposals or Request for Bids, subject to DOT's prior written approval of both solicitation and award.

01/01/10 01/01/10 01/01/10

01/01/10

01/01/10 01/01/10 01/01/10

01/01/10

01/01/10

YES

YES

YES

YES

YES

YES

The concession agreement will provide for one (1) five-year term, with four (4) one-year renewal options. The renewal options shall be exercisable at DOT's sole discretion.

DOT has identified the Village Alliance District Management Association, Inc. as a potential concessionaire, but DOT will consider additional expressions of interest from other potential not-for-profit concessionaires for the operation, management, and maintenance of the Licensed Plaza. In order to qualify, interested organizations should be active in the neighborhood of the Licensed Plaza and have demonstrated experience in the management, operation and maintenance of publicly accessible facilities, including but not limited to programming/events management and concession or retail operation/management.

Not for profit organizations may express interest in the proposed concession by contacting Andrew Wiley-Schwartz, Assistant Commissioner for Public Spaces, by email at awileyschwartz@dot.nyc.gov or in writing at 55 Water Street, 9th Floor, New York, NY 10041 by January 10, 2011. Mr. Wiley-Schwartz may also be contacted with any questions relating to the proposed concession by email or by telephone at (212) 839-6678.

Please note that the New York City Comptroller is charged with the audit of concession agreements in New York City. Any person or entity that believes that there has been unfairness, favoritism or impropriety in the concession process should inform the Comptroller, Office of Contract Administration, 1 Centre Street, New York, New York 10007, telephone number (212) 669-2323.

d17-j10

CHANGES IN PERSONNEL

BOARD OF ELECTION POLL WORKERS FOR PERIOD ENDING 12/23/10 TITLE <u>NUM</u> 9POLL ACTION APPOINTED EFF DATE 01/01/10 SALARY PROV \$1.0000 \$1.0000 CLAUDRIC E ADAMS DENISE 9POLL APPOINTED YES 01/01/10 APPOINTED APPOINTED JEANNE MARK M A 9POLL \$1.0000 YES 01/01/10 MARTHA ADAMS 9POLL \$1.0000 APPOINTED YES 01/01/10 APPOINTED APPOINTED YES YES RENEE SHELLY Α \$1.0000 01/01/10 9POLL ADAMS VELMA 9POLL \$1.0000 APPOINTED YES 01/01/10 YETUNDE V MIREILLE J ADEGOKE AFANADOR APPOINTED APPOINTED YES YES \$1.0000 01/01/10 AFODA MOUZAFFI 9POLL \$1.0000 APPOINTED YES 01/01/10 APPOINTED APPOINTED YES YES \$1.0000 AFRIN PALASHEE 9POLL \$1.0000 APPOINTED YES 01/01/10 AGOSTO AGUILAR CHRISTIN STEVEN APPOINTED APPOINTED YES YES \$1.0000 9POLL AGUILERA EDGAR 9POLL \$1.0000 APPOINTED YES 01/01/10 LETICIA MARIAM APPOINTED APPOINTED YES YES AGYEMAN AHAMED \$1.0000 01/01/10 JENNIFER J AHART 9POLL \$1.0000 APPOINTED YES 01/01/10 ISMAIL KAMRUN AHMED AHMED APPOINTED APPOINTED YES YES \$1.0000 01/01/10 9POLL AHMED MUBIN 9POLL \$1.0000 APPOINTED YES 01/01/10 APPOINTED APPOINTED 01/01/10 01/01/10 01/01/10 NASRIN SHAHRINA AHMED AHMED YES YES \$1.0000 AHMED TAMARA 9POLL \$1.0000 APPOINTED YES 01/01/10 APPOINTED APPOINTED GERALD ADENA YES YES \$1.0000 01/01/10 AIKEN 9POLL AIKENS KENNETH 9POLL \$1.0000 APPOINTED YES 01/01/10 APPOINTED APPOINTED YES YES AIKINS-ADDO AKHTER \$1.0000 01/01/10 SHALMA AKINWANDE OLUGBENG 9POLL \$1.0000 APPOINTED YES 01/01/10 SULTANA SHUMI AKTER AKTHAR APPOINTED APPOINTED YES YES 9POLL \$1.0000 01/01/10 ALAIMO ANGELO 9POLL \$1.0000 APPOINTED YES 01/01/10 APPOINTED APPOINTED 01/01/10 01/01/10 01/01/10 MARLENE MOHAMMED W YES YES \$1.0000 ALBADAWI SOUAD 9POLL \$1.0000 APPOINTED YES 01/01/10 ALBERT ALBERT APPOINTED APPOINTED YES YES 9POLL \$1.0000 01/01/10 STEPHANI ALBURY 9POLL \$1.0000 APPOINTED YES 01/01/10 ALEJANDR JAZMINE APPOINTED APPOINTED YES YES ALDANA ALEJANDRO \$1.0000 01/01/10 9POLL ALEMAN LUISA 9POLL \$1.0000 APPOINTED YES 01/01/10 ALEXANDER ALEXANDER CHRISTIN P FRANK APPOINTED APPOINTED YES YES \$1.0000 01/01/10 9POLL ALEXANDER GAVIN 9POLL \$1.0000 APPOINTED YES 01/01/10 ALEXANDER ALEXANDER APPOINTED APPOINTED 01/01/10 01/01/10 01/01/10 YES YES 9POLL \$1.0000 ALEXANDER С WILLIS 9POLL \$1.0000 APPOINTED YES 01/01/10 ALEXANDRE ALFORD FANILA WANDA APPOINTED APPOINTED YES YES 9POLL \$1.0000 01/01/10 ANTOTNET ALI 9POLL \$1.0000 APPOINTED YES 01/01/10 \$1.0000 APPOINTED APPOINTED ALI ALI ASHRAF FAHAD YES YES 01/01/10 01/01/10 ALI JAHARRAH K 9POLL \$1.0000 APPOINTED YES 01/01/10 APPOINTED ALI TAREK 9POLL \$1.0000 YES 01/01/10 HECTOR APPOINTED 01/01/10 ALICEA 9POLL \$1.0000 YES 01/01/10 \$1.0000 APPOINTED ALLADEEN RUKSANA APPOINTED \$1.0000 01/01/10 ALLAH RAMEL 9POLL \$1.0000 APPOINTED YES 01/01/10 ALLEN ALLEN \$1.0000 APPOINTED YES ALLEN BRANDY 9POLL \$1.0000 APPOINTED YES 01/01/10 EVELYN APPOINTED HOPETON н 01/01/10 ALLEN INEZ 9POLL \$1.0000 APPOINTED YES 01/01/10 01/01/10 01/01/10 ALLEN ALLEN MARCELLA L APPOINTED NATALIE 9POLL \$1.0000 APPOINTED YES ALLEN REGINALD 9POLL \$1.0000 APPOINTED YES 01/01/10 ALLEN ALLGOOD APPOINTED APPOINTED ROXANNA ISIAH 9POLL \$1.0000 YES 01/01/10 AT.T.WOOD MICHAEL 9POLL \$1.0000 APPOINTED YES 01/01/10 ELENA LISANDRA ALMANZAR ALMARANTE 01/01/10 01/01/10 YES \$1.0000 APPOINTED ALMOND CHERLYN 9POLL \$1.0000 APPOINTED YES 01/01/10 01/01/10 01/01/10 01/01/10 JACQUELI ROSELYN APPOINTED APPOINTED ALMONTE ALMONTE \$1.0000 YES 9POLL APPOINTED ALO ROSEMARY T 9POLL \$1.0000 YES 01/01/10 ALSTON ALSTON-ALLEN 01/01/10 01/01/10 01/01/10 BRIDGETT 9POLL \$1.0000 APPOINTED YES ALVARADO DENNIS L 9POLL \$1.0000 APPOINTED YES 01/01/10 01/01/10 01/01/10 01/01/10 ALVARADO ALVAREZ APPOINTED APPOINTED MERCEDES OLGA \$1.0000 YES 9POLL AMADOR ELIZA 9POLL \$1.0000 APPOINTED YES 01/01/10 01/01/10 01/01/10 EDDIE KATRINA AMBRIS 9POLL \$1.0000 APPOINTED YES AMIANDA ERICA 9POLL \$1.0000 APPOINTED YES 01/01/10 01/01/10 01/01/10 01/01/10 REGINA XIAOHUI APPOINTED APPOINTED AMOS \$1.0000 9POLL YES ANCHUNDIA MICHELLE APPOINTED 9POLL \$1.0000 YES 01/01/10 01/01/10 01/01/10 01/01/10 ANDERSON KAREN RHONDA 9POLL 9POLL \$1.0000 APPOINTED YES ANDERSON THELMA 9POLL \$1.0000 APPOINTED YES 01/01/10 01/01/10 01/01/10 01/01/10 APPOINTED APPOINTED DOMINICK YES ANDINO 9POLL \$1.0000 ANDRADE FERNANDO 9POLL \$1.0000 APPOINTED YES 01/01/10

9POLL

9POLL

9POLL

9POLL

9POLL

9POLL

IVAN

KEENAN LEORIS

THOMAS

PHILIP

SHAHRINA H

ANDREWS

ANDREWS

ANDREWS

ANGLIN

ANKHI

\$1.0000

\$1.0000

\$1.0000

\$1.0000

\$1.0000

\$1.0000

\$1.0000

APPOINTED

APPOINTED

APPOINTED APPOINTED

APPOINTED

APPOINTED

APPOINTED

9POLL 9POLL \$1.0000 \$1.0000 ANOCHUNDIA JEANETTE APPOINTED YES 01/01/10 YES ANTHONY EDMEAD APPOINTED 01/01/10 \$1.0000 ANTHONY NEKIA 9POLL APPOINTED YES 01/01/10 APPOINTED APPOINTED ANTINERELLA FRANCIS 9POLL \$1.0000 YES 01/01/10 ANTONENKO VITALLI 9POLL \$1.0000 YES 01/01/10 01/01/10 В ANTWINE MIKAEL 9POLL \$1.0000 APPOINTED YES \$1.0000 \$1.0000 \$1.0000 01/01/10 01/01/10 01/01/10 AQUINO ARCHER GERALLYN SHATINA APPOINTED APPOINTED 9POLL YES S 9POLL \$1.0000 01/01/10 ARDOLINO NEIL 9POLL APPOINTED YES \$1.0000 \$1.0000 \$1.0000 APPOINTED APPOINTED AREVALO RUSSA 9POLL YES 01/01/10 ARGUELLO SANDRA 9POLL YES 01/01/10 01/01/10 ARIAS LEONCIO 9POLL APPOINTED YES ARIAS RAMIREZ ARJUNE \$1.0000 \$1.0000 APPOINTED APPOINTED 01/01/10 01/01/10 STNELLY 9POLL YES HANNAH 9POLL ARMSTRONG TIFFANY 9POLL \$1.0000 APPOINTED YES 01/01/10 APPOINTED APPOINTED ARNOLD ANNIE 9POLL \$1.0000 YES 01/01/10 ARRINGTON BARBARA YES 9POLL \$1.0000 01/01/10 ARROYO JUAN 9POLL \$1.0000 APPOINTED YES 01/01/10 \$1.0000 \$1.0000 \$1.0000 01/01/10 01/01/10 01/01/10 ARROYO ARTIS ARZU APPOINTED APPOINTED RAQUEL 9POLL YES 9POLL CHRISTIA A \$1.0000 01/01/10 9POLL APPOINTED YES ARZU ARZU \$1.0000 \$1.0000 \$1.0000 APPOINTED APPOINTED EDSON 9POLL YES 01/01/10 FANNY 9POLL YES 01/01/10 01/01/10 ASAD SADID 9POLL APPOINTED YES ASANTE ASHLEY \$1.0000 \$1.0000 APPOINTED APPOINTED 01/01/10 01/01/10 KOFI 9POLL YES MAXINE A 9POLL ASHMEADE NEKEISHA 01/01/10 9POLL \$1.0000 APPOINTED YES ASSAN ATEHORTUA APPOINTED APPOINTED LLOYD 9POLL \$1.0000 YES 01/01/10 CAROL YES 9POLL \$1.0000 01/01/10 ATKINS BARBARA 9POLL \$1.0000 APPOINTED YES 01/01/10 \$1.0000 \$1.0000 \$1.0000 01/01/10 01/01/10 01/01/10 ATKINS AUBERT APPOINTED APPOINTED FRANCILL 9POLL YES CORAL 9POLL R \$1.0000 AUGUSTINE CLYDE 9POLL APPOINTED YES 01/01/10 AUGUSTUS JR AULTMAN PILMOND DESIREE \$1.0000 \$1.0000 \$1.0000 APPOINTED APPOINTED 9POLL YES 01/01/10 9POLL YES 01/01/10 01/01/10 AUSTIN RUBINA 9POLL APPOINTED YES \$1.0000 \$1.0000 APPOINTED APPOINTED 01/01/10 01/01/10 AVENT HOWARD 9POLL YES AVERY TINIA 9POLL ROSALIND AVIGLIANO 9POLL \$1.0000 APPOINTED YES 01/01/10 APPOINTED APPOINTED AVIGLIANO THOMAS 9POLL \$1.0000 YES 01/01/10 YES AVILA AVILA JAKIRA 9POLL \$1.0000 01/01/10 LAZARO 9POLL \$1.0000 APPOINTED YES 01/01/10 AVILA AVILES \$1.0000 \$1.0000 APPOINTED APPOINTED 01/01/10 01/01/10 VERONICA J 9POLL YES JOHN A LINNETTE M 9POLL AVILES 9POLL \$1.0000 APPOINTED YES 01/01/10 \$1.0000 \$1.0000 \$1.0000 APPOINTED APPOINTED AVILES MARCIA 9POLL YES 01/01/10 SHUKHAIN YES AW AYALA 9POLL 01/01/10 01/01/10 BRIAN 9POLL APPOINTED YES ELIZABET JENNIFER \$1.0000 \$1.0000 APPOINTED APPOINTED 01/01/10 01/01/10 AYALA 9POLL YES AYALA AYESTARAN 9POLL ANDREA 9POLL \$1.0000 APPOINTED YES 01/01/10 APPOINTED APPOINTED AYODELE LINDA 9POLL \$1.0000 YES 01/01/10 ZAHIR 9POLL \$1.0000 YES 01/01/10 AZAD AZUARU JOSEPHIN 9POLL \$1.0000 APPOINTED YES 01/01/10 BABA BACCHIANO SHAMOON GREGORY \$1.0000 \$1.0000 APPOINTED APPOINTED 01/01/10 01/01/10 9POLL YES 9POLL \$1.0000 BACCHUS QUINTAN 9POLL APPOINTED YES 01/01/10 \$1.0000 \$1.0000 \$1.0000 APPOINTED APPOINTED BADGETT BONNIE 9POLL YES 01/01/10 BADILLO JENNY 9POLL YES 01/01/10 01/01/10 BAE KANGNAM 9POLL APPOINTED YES FLORENCE ORIANA \$1.0000 \$1.0000 APPOINTED APPOINTED 01/01/10 01/01/10 BAEZ 9POLL YES C BAEZ 9POLL MAHAMUDA BAGAM 9POLL \$1.0000 APPOINTED YES 01/01/10 APPOINTED APPOINTED BAGGA MEENA 9POLL \$1.0000 YES 01/01/10 HALIMATO BAH 9POLL \$1.0000 YES 01/01/10 BAILEY EBONY 9POLL \$1.0000 APPOINTED YES 01/01/10 \$1.0000 \$1.0000 APPOINTED APPOINTED 01/01/10 01/01/10 BAILEY LESLEY-A B 9POLL YES BAJWA BAKER MUHAMMAD F 9POLL 01/01/10 DAVID 9POLL \$1.0000 APPOINTED YES \$1.0000 \$1.0000 \$1.0000 APPOINTED APPOINTED BAKER DENTSE 9POLL YES 01/01/10 BAKER TARAGE 9POLL 01/01/10 01/01/10 BALDWIN STEVEN Е 9POLL APPOINTED YES APPOINTED APPOINTED 01/01/10 01/01/10 01/01/10 \$1.0000 \$1.0000 BALGOBIN MELISSA 9POLL YES BANATTE MARIE 9POLL BANCHON JUDITH 9POLL \$1.0000 APPOINTED YES 01/01/10 BANKS BARBARA 9POLL \$1.0000 APPOINTED YES 01/01/10 MORATIS BANKS 9POLI .0000 APPOINTED YES BANKS WARREN C 9POLL \$1.0000 APPOINTED 01/01/10 YES 01/01/10 01/01/10 01/01/10 BAPTISTE BAPTISTE 9POLL \$1.0000 APPOINTED YES KEVIN LASHAWN APPOINTED 9POLL \$1.0000 YES 01/01/10 BAPTISTE LIAN 9POLL \$1.0000 APPOINTED YES BAPTISTE NICOLE 9 POT.T. \$1.0000 APPOINTED YES 01/01/10 BARAHONA JOSE \$1.0000 APPOINTED YES 01/01/10 9POLL 01/01/10 BARBER ALEXANDE 9POLL \$1.0000 APPOINTED YES 01/01/10 01/01/10 01/01/10 BARCZAK LISA 9POLL \$1.0000 APPOINTED YES BARHAM RONALD APPOINTED 9POLL \$1.0000 YES 01/01/10 BARKER GAVIN 9POLL \$1.0000 APPOINTED YES BARKER-FIGUEROA ANN 9POLL \$1.0000 APPOINTED YES 01/01/10 RAHDIAH BARNES APPOINTED 9POLL \$1.0000 YES 01/01/10 BARNES RANDY 9POLL \$1.0000 APPOINTED YES 01/01/10 01/01/10 01/01/10 BARNES TIFFANY 9POLL \$1.0000 APPOINTED YES APPOINTED BARNEY YVONNE 9POLL \$1.0000 YES 01/01/10 BARNHART EDWARD L 9POLL \$1.0000 APPOINTED YES BARNHILL CHTANDRA 9POLL \$1.0000 APPOINTED YES 01/01/10 APPOINTED BARODIN MAUREEN 9POLL \$1.0000 YES 01/01/10 01/01/10 BARON MARIE 9POLL \$1.0000 APPOINTED YES 01/01/10 01/01/10 01/01/10 CHRISTOP BARR 9POLL \$1.0000 APPOINTED YES GLENDA APPOINTED BARR 9POLL \$1.0000 YES 01/01/10 BARR SANDRA 9POLL \$1.0000 APPOINTED YES BADDEDA NANCY 9POLL \$1.0000 APPOINTED YES 01/01/10 MAUREEN BARRETT APPOINTED 9POLL \$1.0000 YES 01/01/10 BARRETT MONIOUE 01/01/10 9POLL \$1.0000 APPOINTED YES 01/01/10 01/01/10 BARRETT RAYMOND 9POLL \$1.0000 APPOINTED YES BARRETT APPOINTED 9POLL \$1.0000 YES SEAN BARRETT-BEECHAM VERONICA 9POLL \$1.0000 APPOINTED YES 01/01/10 ELLA MAE BARROW 9POLL \$1.0000 APPOINTED YES 01/01/10 AISSATOU BARRY APPOINTED 9POLL \$1.0000 YES 01/01/10 BARTIROMO THERESA 01/01/10 9POLL \$1.0000 APPOINTED YES 01/01/10 01/01/10 BASCOM ISHABET 9POLL \$1.0000 APPOINTED YES BASKERVILLE APPOINTED LATONYA R 9POLL \$1.0000 YES BASKERVILLE LINWOOD 9POLL \$1.0000 APPOINTED YES 01/01/10 BASNIGHT SEAN 9POLL \$1.0000 APPOINTED YES 01/01/10 IMANI BATES 9POLL \$1.0000 APPOINTED YES 01/01/10 BATISTA CLARA 9POLL \$1.0000 APPOINTED YES 01/01/10 BATISTA TIFFANY 9POLL \$1.0000 APPOINTED YES 01/01/10 CHRISTIN N BATSON \$1.0000 APPOINTED YES \$1.0000 BAUTISTA MICHAEL 9POLL APPOINTED YES 01/01/10

BAWAZIR BEATO	SARA 9PO CINDY A 9PO		APPOINTED APPOINTED	YES YES	01/01/10 01/01/10	BROWN BROWN	MARY D 9POLL MARY L 9POLL	\$1.0000 \$1.0000	APPOINTED APPOINTED	YES YES	01/01/10 01/01/10
BEATTY BEAUBRUN	ELWOOD 9PO MARTINE 9PO	LL \$1.0000	APPOINTED APPOINTED	YES YES	01/01/10 01/01/10	BROWN BROWN	MERRIL J 9POLL NATASHA F 9POLL	\$1.0000 \$1.0000	APPOINTED APPOINTED	YES YES	01/01/10 01/01/10
BEAUMONT	RAFAEL 9PO	LL \$1.0000	APPOINTED	YES	01/01/10	BROWN	OTIS 9POLL	\$1.0000	APPOINTED	YES	01/01/10
BEAUMONT BECKER	SARAN D 9PO ELIZABET V 9PO		APPOINTED APPOINTED	YES YES	01/01/10 01/01/10	BROWN BROWN	RODNEY B 9POLL RONISE 9POLL	\$1.0000 \$1.0000	APPOINTED APPOINTED	YES YES	01/01/10 01/01/10
BECKFORD BECKMAN	COLLETTE 9PO RUTH 9PO		APPOINTED APPOINTED	YES YES	01/01/10 01/01/10	BROWN BROWN	ROSAN A 9POLL SHARON R 9POLL	\$1.0000 \$1.0000	APPOINTED APPOINTED	YES YES	01/01/10 01/01/10
BEGUM BEGUM	LIPY 9PO NAJMIN 9PO		APPOINTED APPOINTED	YES YES	01/01/10 01/01/10	BROWN BROWN	SHAWN D 9POLL TAKEYA 9POLL	\$1.0000 \$1.0000	APPOINTED APPOINTED	YES YES	01/01/10 01/01/10
BELFON BELIZAIRE	NICHOLE T 9PO MARLENE E 9PO	LL \$1.0000	APPOINTED APPOINTED	YES YES	01/01/10 01/01/10	BROWN BROWN	TEJWANA 9POLL TEMPRESS 9POLL	\$1.0000 \$1.0000	APPOINTED APPOINTED	YES YES	01/01/10 01/01/10
BELL	COLEMAN L 9PO	LL \$1.0000	APPOINTED	YES	01/01/10	BROWN	WANDA V 9POLL	\$1.0000	APPOINTED	YES	01/01/10
BELL BELLO	FLEURDEL 9PO BLANCA 9PO		APPOINTED APPOINTED	YES YES	01/01/10 01/01/10	BROWN BROWN	WILHEMIN 9POLL YVETTE 9POLL	\$1.0000 \$1.0000	APPOINTED APPOINTED	YES YES	01/01/10 01/01/10
BELLO BELLO	ERIC 9PO MARILYN 9PO		APPOINTED APPOINTED	YES YES	01/01/10 01/01/10	BROWNE BRUCE-ROBINSON	JANINE 9POLL SHANNON R 9POLL	\$1.0000 \$1.0000	APPOINTED APPOINTED	YES YES	01/01/10 01/01/10
BELT BELT	JENAYA N 9PO RASHAWNA S 9PO		APPOINTED APPOINTED	YES YES	01/01/10 01/01/10	BRUTON BRUZZESE	BRIDIE V 9POLL BRUNO 9POLL	\$1.0000 \$1.0000	APPOINTED APPOINTED	YES YES	01/01/10 01/01/10
BELTON BELTRAN	SOULE Y 9PO GUSTAVO 9PO	LL \$1.0000	APPOINTED APPOINTED	YES YES	01/01/10 01/01/10	BRYANT BRYANT	CARLOS A 9POLL DEBRA A 9POLL	\$1.0000 \$1.0000	APPOINTED APPOINTED	YES YES	01/01/10 01/01/10
BELTRAN	KAREN 9PO	LL \$1.0000	APPOINTED	YES	01/01/10	BRYANT	JAMELIA E 9POLL	\$1.0000	APPOINTED	YES	01/01/10
BENDEZU BENITEZ	PAOLA A 9PO ALEJANDR 9PO	LL \$1.0000	APPOINTED APPOINTED	YES YES	01/01/10 01/01/10	BRYANT BRYANT	JOHN K 9POLL LENORA 9POLL	\$1.0000 \$1.0000	APPOINTED APPOINTED	YES YES	01/01/10 01/01/10
BENITEZ BENJAMIN	MIRIAN 9PO ERNESTIN 9PO		APPOINTED APPOINTED	YES YES	01/01/10 01/01/10	BRYANT BRYANT	LINDA L 9POLL PAULA J 9POLL	\$1.0000 \$1.0000	APPOINTED APPOINTED	YES YES	01/01/10 01/01/10
BENJAMIN BENJAMIN	MALAIKA C 9PO MINNIE R 9PO		APPOINTED APPOINTED	YES YES	01/01/10 01/01/10	BUCONJIC BUENVIAJE	MARK D 9POLL RITA 9POLL	\$1.0000 \$1.0000	APPOINTED APPOINTED	YES YES	01/01/10 01/01/10
BENJAMIN-PHILL		LL \$1.0000	APPOINTED APPOINTED	YES YES	01/01/10 01/01/10	BUMBURY BUNTING	BETTINA S 9POLL FABIAN A 9POLL	\$1.0000 \$1.0000	APPOINTED APPOINTED	YES YES	01/01/10 01/01/10
BENN BENNETT	LINDA L 9PO FRANCENA 9PO	LL \$1.0000	APPOINTED APPOINTED	YES YES	01/01/10 01/01/10	BUNTING BUONO	VINCENT B 9POLL BRIANA 9POLL	\$1.0000 \$1.0000	APPOINTED APPOINTED	YES YES	01/01/10 01/01/10
BENNETT	JOHN P 9PO	LL \$1.0000	APPOINTED	YES	01/01/10	BURDIER	KENNY 9POLL	\$1.0000	APPOINTED	YES	01/01/10
BENNETT BENNETT	LINDA A 9PO ROBERT 9PO	LL \$1.0000	APPOINTED APPOINTED	YES YES	01/01/10 01/01/10	BURGESS BURGOS	PATRICIA E 9POLL MARICELA 9POLL	\$1.0000 \$1.0000	APPOINTED APPOINTED	YES YES	01/01/10 01/01/10
BENNETT BENNETT	ROBERT L 9PO THERESA D 9PO		APPOINTED APPOINTED	YES YES	01/01/10 01/01/10	BURKE BURKE	RHASON A 9POLL THOMAS P 9POLL	\$1.0000 \$1.0000	APPOINTED APPOINTED	YES YES	01/01/10 01/01/10
BENYAMINOVA BERENBLIT	SARAH R 9PO SARA 9PO		APPOINTED APPOINTED	YES YES	01/01/10 01/01/10	BURKLEY BURNS	DENNIS S 9POLL RHONDA 9POLL	\$1.0000 \$1.0000	APPOINTED APPOINTED	YES YES	01/01/10 01/01/10
BERKELEY BERKLEY	ROBERTA A 9PO AYANNA A 9PO	LL \$1.0000	APPOINTED APPOINTED	YES YES	01/01/10 01/01/10	BURROWS BURRUS-KINES	DEREK W 9POLL TONI 9POLL	\$1.0000 \$1.0000	APPOINTED APPOINTED	YES YES	01/01/10 01/01/10
BERKLEY BERKLEY	BRIDGET C 9PO SEAN P 9PO	LL \$1.0000	APPOINTED APPOINTED	YES YES	01/01/10 01/01/10	BUSETTI BUSHELL	LINDA A 9POLL SHAWNA M 9POLL	\$1.0000 \$1.0000	APPOINTED APPOINTED	YES YES	01/01/10 01/01/10
BERKO	DORIS B 9PO	LL \$1.0000	APPOINTED	YES	01/01/10	BUSTAMENTE	ASHLEE 9POLL	\$1.0000	APPOINTED	YES	01/01/10
BERMAN BERMEJO	DONALD F 9PO JOEL P 9PO	LL \$1.0000	APPOINTED APPOINTED	YES YES	01/01/10 01/01/10	BUTLER BUTLER	DELORES 9POLL LILLIE B 9POLL	\$1.0000 \$1.0000	APPOINTED APPOINTED	YES YES	01/01/10 01/01/10
BERMUDEZ BERMUDEZ	CHRISTIA 9PO JASMINE 9PO	LL \$1.0000	APPOINTED APPOINTED	YES YES	01/01/10 01/01/10	BUTLER BUTLER	MARGARET B 9POLL MAURICE 9POLL	\$1.0000 \$1.0000	APPOINTED APPOINTED	YES YES	01/01/10 01/01/10
BERNADEL BERNAL	STEPHANI 9PO HECTOR 9PO	LL \$1.0000	APPOINTED APPOINTED	YES YES	01/01/10 01/01/10	BUTLER BUTLER	MICHAEL M 9POLL RENEE S 9POLL	\$1.0000 \$1.0000	APPOINTED APPOINTED	YES YES	01/01/10 01/01/10
BERNAL BERRY	JOHN C 9PO DONNA M 9PO	LL \$1.0000	APPOINTED APPOINTED	YES YES	01/01/10 01/01/10	BUTLER BUTT	TAMIKA C 9POLL AMINA T 9POLL	\$1.0000 \$1.0000	APPOINTED APPOINTED	YES YES	01/01/10 01/01/10
BETHANCOURT BEY	ANA 9PO DAVID 9PO	LL \$1.0000	APPOINTED APPOINTED	YES YES	01/01/10 01/01/10 01/01/10	BUTTEN BYNOE	YANIRY K 9POLL VALERIE M 9POLL	\$1.0000 \$1.0000 \$1.0000	APPOINTED APPOINTED	YES YES	01/01/10 01/01/10 01/01/10
BHAIYAT	KAMRAN 9PO	LL \$1.0000	APPOINTED	YES	01/01/10	BYNOE GRIFFIFT	H KARA ANN 9POLL	\$1.0000	APPOINTED	YES	01/01/10
BHARBWAJ BHATTI	SATISH C 9PO ARIF R 9PO	LL \$1.0000	APPOINTED APPOINTED	YES YES	01/01/10 01/01/10	BYRD BYRNES	JOVAN 9POLL MICHELE F 9POLL	\$1.0000 \$1.0000	APPOINTED APPOINTED	YES YES	01/01/10 01/01/10
BIBBINS BICHOTTE	LINDA 9PO MARCELLE B 9PO	LL \$1.0000	APPOINTED APPOINTED	YES	01/01/10 01/01/10	CABALLERO CABRERA	DELORIS L 9POLL MARLENA E 9POLL	\$1.0000 \$1.0000	APPOINTED APPOINTED	YES	01/01/10 01/01/10
BICHOTTE BILBAO	RODNEYSE 9PO SANTOS A 9PO		APPOINTED APPOINTED	YES YES	01/01/10 01/01/10	CABRERA CABRERA	NICHOLAS F 9POLL PEDRO 9POLL	\$1.0000 \$1.0000	APPOINTED APPOINTED	YES YES	01/01/10 01/01/10
BILLUPS BINEY	HERMAN 9PO YVONNE 9PO	LL \$1.0000	APPOINTED APPOINTED	YES YES	01/01/10 01/01/10	CADET CAESAR	JEAN MAR 9POLL ELAINE 9POLL	\$1.0000 \$1.0000	APPOINTED APPOINTED	YES YES	01/01/10 01/01/10
BINYARD BISSONDHARRY	LARRY 9PO EVELYN 9PO	LL \$1.0000	APPOINTED APPOINTED	YES YES	01/01/10 01/01/10	CAINES CAINES	CARMEN 9POLL VALAN 9POLL	\$1.0000 \$1.0000	APPOINTED APPOINTED	YES YES	01/01/10 01/01/10
BLACK	VERNEL C 9PO	LL \$1.0000	APPOINTED	YES	01/01/10	CALDERON	NATALIE 9POLL	\$1.0000	APPOINTED	YES	01/01/10
BLACKMON BLACKSHER	EDWARD E 9PO CLEOPATR 9PO	LL \$1.0000	APPOINTED APPOINTED	YES YES	01/01/10 01/01/10	CALDWELL CALDWELL	BOISEY 9POLL GERARD H 9POLL	\$1.0000 \$1.0000	APPOINTED APPOINTED	YES YES	01/01/10 01/01/10
BLACKWOOD BLAIN	EDWARD S 9PO BETTY 9PO	LL \$1.0000	APPOINTED APPOINTED	YES YES	01/01/10 01/01/10	CALDWELL CALI	RONNIE A 9POLL ANTHONY 9POLL	\$1.0000 \$1.0000	APPOINTED APPOINTED	YES YES	01/01/10 01/01/10
BLAIR BLAIR	MIRIAM 9PO TISHANA B 9PO		APPOINTED APPOINTED	YES YES	01/01/10 01/01/10	CALICCHIO CALIX	TINA A 9POLL BARBARAJ M 9POLL	\$1.0000 \$1.0000	APPOINTED APPOINTED	YES YES	01/01/10 01/01/10
BLANCHARD BLANCHARD	CHARLES 9PO JULIETTE F 9PO	LL \$1.0000	APPOINTED APPOINTED	YES YES	01/01/10 01/01/10	CALIZAIRE CALLEJO	JASELINE S 9POLL FAY P 9POLL	\$1.0000 \$1.0000	APPOINTED APPOINTED	YES YES	01/01/10 01/01/10
BLAYLOCK BLOCK	DONNA LY L 9PO TAKARAH M 9PO	LL \$1.0000	APPOINTED APPOINTED	YES YES	01/01/10 01/01/10	CALLENDER CALLISTE	ANDRE 9POLL KWESI 9POLL	\$1.0000 \$1.0000	APPOINTED APPOINTED	YES YES	01/01/10 01/01/10
BLUEMKE	RALPH L 9PO	LL \$1.0000	APPOINTED	YES	01/01/10	CALLUM	KADISH T 9POLL	\$1.0000	APPOINTED	YES	01/01/10
BLUNT BLUSTIN	JEREMIAH A 9PO IZABELLA 9PO	LL \$1.0000	APPOINTED APPOINTED	YES	01/01/10 01/01/10	CALVIN CAMACHO	MONIQUE T 9POLL LISSETTE 9POLL	\$1.0000 \$1.0000	APPOINTED APPOINTED	YES	01/01/10 01/01/10
BLYTHERS BOBAN	WILLIAM R 9PO NATASHA 9PO		APPOINTED APPOINTED	YES YES	01/01/10 01/01/10	CAMACHO CAMACHO-RODRIG	MYRNA 9POLL U DIANA 9POLL	\$1.0000 \$1.0000	APPOINTED APPOINTED	YES YES	01/01/10 01/01/10
BOBB BOBB	ANDRIA L 9PO JEAN A 9PO		APPOINTED APPOINTED	YES YES	01/01/10 01/01/10	CAMERON CAMPBELL	TORNEISH S 9POLL ALIMAYU A 9POLL	\$1.0000 \$1.0000	APPOINTED APPOINTED	YES YES	01/01/10 01/01/10
BOCAR BOCHKAREVA	LEINA A 9PO KSENIYA Y 9PO	LL \$1.0000	APPOINTED APPOINTED	YES YES	01/01/10 01/01/10	CAMPBELL CAMPBELL	ARLENE 9POLL BRITTNEY T 9POLL	\$1.0000 \$1.0000	APPOINTED APPOINTED	YES YES	01/01/10 01/01/10
BODD BODDIE	DAWN 9PO TURELL A 9PO	LL \$1.0000	APPOINTED APPOINTED	YES YES	01/01/10 01/01/10	CAMPBELL CAMPOS	LUKESHIA D 9POLL KARIM D 9POLL	\$1.0000 \$1.0000	APPOINTED APPOINTED	YES YES	01/01/10 01/01/10
BOGATZ-HALL	SONDRA D 9PO	LL \$1.0000	APPOINTED	YES	01/01/10	CAMPOS	PETER 9POLL	\$1.0000	APPOINTED	YES	01/01/10
BOLAND BOLLING	CRYSTAL A 9PO DENISHA L 9PO	LL \$1.0000	APPOINTED APPOINTED	YES YES	01/01/10 01/01/10	CAPELLAN CARABALLO	YASMILET D 9POLL MICHAEL 9POLL	\$1.0000 \$1.0000	APPOINTED APPOINTED	YES YES	01/01/10 01/01/10
BONHOMME BONILLA	LORI 9PO KARINA D 9PO	LL \$1.0000	APPOINTED APPOINTED	YES YES	01/01/10 01/01/10	CARANANTE CARDONA	MANGINY 9POLL JUAN D 9POLL	\$1.0000 \$1.0000	APPOINTED APPOINTED	YES YES	01/01/10 01/01/10
BOODHRAM BOOKER	RAJKUMAR 9PO KENDRA M 9PO		APPOINTED APPOINTED	YES YES	01/01/10 01/01/10	CARDONA CARILICE	MARIA P 9POLL TASSY 9POLL	\$1.0000 \$1.0000	APPOINTED APPOINTED	YES YES	01/01/10 01/01/10
BOOKER BOOKER	LINWOOD F 9PO RONNEIL L 9PO	LL \$1.0000	APPOINTED APPOINTED	YES YES	01/01/10 01/01/10	CARLO CARLO	CARMEN B 9POLL ROY 9POLL	\$1.0000 \$1.0000	APPOINTED APPOINTED	YES YES	01/01/10 01/01/10
BOONE BOONE	JANICE M 9PO LARRY 9PO	LL \$1.0000	APPOINTED APPOINTED	YES YES	01/01/10 01/01/10	CARMICHAEL CARMONA	SHATOYA L 9POLL BENITA R 9POLL	\$1.0000 \$1.0000	APPOINTED APPOINTED	YES YES	01/01/10 01/01/10
BOOTH BOOTHE	MARJORIE 9PO NICHOLE C 9PO	LL \$1.0000	APPOINTED APPOINTED	YES YES	01/01/10 01/01/10	CARNEGIE CARO	THELMA 9POLL MARLO R 9POLL	\$1.0000 \$1.0000	APPOINTED APPOINTED	YES YES	01/01/10 01/01/10
BORDEN	TAWANNA N 9PO	LL \$1.0000	APPOINTED	YES	01/01/10	CARR	ELLICE M 9POLL	\$1.0000	APPOINTED	YES	01/01/10
BORUM BOSWORTH	RAY A 9PO ROBERT T 9PO	LL \$1.0000	APPOINTED APPOINTED	YES YES	01/01/10 01/01/10	CARRASCO CARRASQUILLO	JAPIRI 9POLL MELANIE 9POLL	\$1.0000 \$1.0000	APPOINTED APPOINTED	YES YES	01/01/10 01/01/10
BOTERO BOTTARO	BLANCA N 9PO SHARON C 9PO	LL \$1.0000	APPOINTED APPOINTED	YES YES	01/01/10 01/01/10	CARRILLO CARRILLO	EDWARD N 9POLL FRANCISC A 9POLL	\$1.0000 \$1.0000	APPOINTED APPOINTED	YES YES	01/01/10 01/01/10
BOWIE-OMEIR BOWMAN	SANDRA 9PO DEBRA 9PO	LL \$1.0000	APPOINTED APPOINTED	YES YES	01/01/10 01/01/10	CARRILLO CARRINGTON	LILIANA 9POLL RUSSELL F 9POLL	\$1.0000 \$1.0000	APPOINTED APPOINTED	YES YES	01/01/10 01/01/10
BOX BOYCE	BRIAN P 9PO NASTASSI 9PO	LL \$1.0000	APPOINTED APPOINTED	YES YES	01/01/10 01/01/10	CARRIS CARROLL	JOAN W 9POLL ANNETTE 9POLL	\$1.0000 \$1.0000	APPOINTED APPOINTED	YES YES	01/01/10 01/01/10
BOYD BOYD	CASSANDR 9PO DOMINIQU 9PO	LL \$1.0000	APPOINTED APPOINTED	YES YES	01/01/10 01/01/10 01/01/10	CARROLL CARROLL	KENZIL D 9POLL KEVIN P 9POLL	\$1.0000 \$1.0000 \$1.0000	APPOINTED APPOINTED	YES YES	01/01/10 01/01/10 01/01/10
BOYD BOYKINS	GERALD 9PO BARBARA 9PO	LL \$1.0000	APPOINTED APPOINTED	YES YES	01/01/10 01/01/10 01/01/10	CARROLL CARTER	SHAVANDA 9POLL BARBARA C 9POLL	\$1.0000 \$1.0000 \$1.0000	APPOINTED APPOINTED	YES YES	01/01/10 01/01/10 01/01/10
BOYNTON BRABHAM	DOUGLAS 9PO CIACIAWN S 9PO	LL \$1.0000	APPOINTED APPOINTED	YES YES	01/01/10 01/01/10 01/01/10	CARTER CARTER CARTER	NATASHIA L 9POLL NICOLE A 9POLL	\$1.0000 \$1.0000 \$1.0000	APPOINTED APPOINTED	YES YES	01/01/10 01/01/10 01/01/10
BRADLEY	FLORENCE 9PO	LL \$1.0000	APPOINTED	YES	01/01/10	CARTER	OSCAR A 9POLL	\$1.0000	APPOINTED	YES	01/01/10
BRAGG BRAHAM	ALECIA R 9PO VALERIE 9PO	LL \$1.0000	APPOINTED APPOINTED	YES YES	01/01/10 01/01/10	CARTER CARTER	OWETTA M 9POLL SHAMIKA K 9POLL	\$1.0000 \$1.0000	APPOINTED APPOINTED	YES YES	01/01/10 01/01/10
BRANCH BRANDY	GREGORY G 9PO GENIEVA 9PO	LL \$1.0000	APPOINTED APPOINTED	YES YES	01/01/10 01/01/10	CARY CASADO	BEATRICE A 9POLL EDDY L 9POLL	\$1.0000 \$1.0000	APPOINTED APPOINTED	YES YES	01/01/10 01/01/10
BRANIGAN BRANTLEY	ALICIA E 9PO THERESA 9PO	LL \$1.0000	APPOINTED APPOINTED	YES YES	01/01/10 01/01/10	CASALE CASALE	JEANNE A 9POLL ROSEMARI 9POLL	\$1.0000 \$1.0000	APPOINTED APPOINTED	YES YES	01/01/10 01/01/10
BRATHWAITE BRAVO	GREGORY P 9PO CAROLINE S 9PO	LL \$1.0000	APPOINTED APPOINTED	YES YES	01/01/10 01/01/10	CASAS CASE	OLGA 9POLL LISA M 9POLL	\$1.0000 \$1.0000	APPOINTED APPOINTED	YES YES	01/01/10 01/01/10
BRAXTON	EMANUEL 9PO	LL \$1.0000	APPOINTED	YES	08/29/10	CASERUSSELL	ELSA 9POLL	\$1.0000	APPOINTED	YES	01/01/10
BRAXTON BRAXTON	EUGENE D 9PO KATHERIN D 9PO	LL \$1.0000	APPOINTED APPOINTED	YES YES	01/01/10 01/01/10	CASSINELLI CASTELLAN	ADRIANA D 9POLL CARL H 9POLL	\$1.0000 \$1.0000	APPOINTED APPOINTED	YES YES	01/01/10 01/01/10
BRILL BRIM	GLENDA P 9PO COLEEN P 9PO	LL \$1.0000	APPOINTED APPOINTED	YES	01/01/10 01/01/10	CASTELLANOS CASTILLO	BENJAMIN B 9POLL ANGELA 9POLL	\$1.0000 \$1.0000	APPOINTED APPOINTED	YES YES	01/01/10 01/01/10
BRINSON BRITO	AYESHA D 9PO DENISSE M 9PO	LL \$1.0000	APPOINTED APPOINTED	YES YES	01/01/10 01/01/10	CASTILLO	DIANA 9POLL	\$1.0000	APPOINTED	YES	01/01/10
BRITO BRITO	ELENA 9PO URBAMA A 9PO	LL \$1.0000	APPOINTED APPOINTED	YES YES	01/01/10 01/01/10	CASTILLO CASTILLO	ELIZ A 9POLL ERIKA M 9POLL	\$1.0000 \$1.0000	APPOINTED APPOINTED	YES YES	01/01/10 01/01/10
BRIZZ BROADNAX	NATASHA R 9PO ADELE 9PO	LL \$1.0000	APPOINTED APPOINTED	YES YES	01/01/10 01/01/10	CASTILLO CASTILLO	HILDA 9POLL JEAMES 9POLL	\$1.0000 \$1.0000	APPOINTED APPOINTED	YES YES	01/01/10 01/01/10
BROGAN BROOKS	TODD B 9PO KAMILAH S 9PO	LL \$1.0000	APPOINTED APPOINTED	YES YES	01/01/10 01/01/10 01/01/10	CASTILLO CASTILLO CASTILLO	LENZO A 9POLL MARIA F 9POLL	\$1.0000 \$1.0000 \$1.0000	APPOINTED APPOINTED APPOINTED	YES YES	01/01/10 01/01/10 01/01/10
BROOKS	KEOSHA I 9PO	LL \$1.0000	APPOINTED	YES	01/01/10	CASTRO	AURA L 9POLL	\$1.0000	APPOINTED	YES	01/01/10
BROOKS BROOKS	SHARONDE 9PO SIMONE M 9PO	LL \$1.0000	APPOINTED APPOINTED	YES YES	01/01/10 01/01/10	CASTRO CASTRO	REGINA 9POLL STEFAN 9POLL	\$1.0000 \$1.0000	APPOINTED APPOINTED	YES YES	01/01/10 01/01/10
BROUN BROWN	LAWANDA 9PO ALICE 9PO	LL \$1.0000	APPOINTED APPOINTED	YES YES	01/01/10 01/01/10	CATAPANO CATAPANO	JAMES M 9POLL MICHAEL 9POLL	\$1.0000 \$1.0000	APPOINTED APPOINTED	YES YES	01/01/10 01/01/10
BROWN BROWN	ALIYA 9PO ALLISON T 9PO	LL \$1.0000	APPOINTED APPOINTED	YES YES	01/01/10 01/01/10	CATZIM	ANTOINET N 9POLL	\$1.0000	APPOINTED	YES	01/01/10
BROWN BROWN	ANGRA 9PO ANNA I 9PO	LL \$1.0000	APPOINTED APPOINTED	YES YES	01/01/10 01/01/10	CAVAN CAZE	NAZARIUS 9POLL STEVEN 9POLL	\$1.0000 \$1.0000	APPOINTED APPOINTED	YES YES	01/01/10 01/01/10
BROWN BROWN	APRIL 9PO CAMILLA 9PO	LL \$1.0000	APPOINTED APPOINTED	YES YES	01/01/10 01/01/10 01/01/10	CERDA MOREL	ROSA E 9POLL	\$1.0000	APPOINTED	YES	01/01/10
BROWN	CAREN D 9PO	LL \$1.0000	APPOINTED	YES YES	01/01/10	CERNEKA CESPEDES	PETER 9POLL ARLET A 9POLL	\$1.0000 \$1.0000	APPOINTED APPOINTED	YES	01/01/10 01/01/10
BROWN BROWN	GERRY G 9PO	LL \$1.0000	APPOINTED APPOINTED	YES	01/01/10 01/01/10	CESPEDES CETTA	PEDRO M 9POLL NICHOLAS M 9POLL	\$1.0000 \$1.0000	APPOINTED APPOINTED	YES YES	01/01/10 01/01/10
BROWN BROWN	HAROLD R 9PO	LL \$1.0000	APPOINTED APPOINTED	YES	01/01/10 01/01/10	CHABRIEL CHAE	MARCY I 9POLL HONG YOO 9POLL	\$1.0000 \$1.0000	APPOINTED APPOINTED	YES YES	01/01/10 01/01/10
BROWN BROWN	JAMES 9PO JEROME A 9PO	LL \$1.0000	APPOINTED APPOINTED	YES YES	01/01/10 01/01/10	CHAMBERS	ERICA L 9POLL	\$1.0000	APPOINTED	YES	01/01/10 01/01/10 01/01/10
BROWN BROWN	JEWEL A 9PO KAMEISHA L 9PO	LL \$1.0000 LL \$1.0000	APPOINTED APPOINTED	YES YES	01/01/10 01/01/10	CHAMBERS CHAMORRO	LEVAL 9POLL CAROLYN 9POLL	\$1.0000 \$1.0000	APPOINTED APPOINTED	YES YES	01/01/10
BROWN BROWN	LORRAINE C 9PO MARSHA N 9PO	LL \$1.0000	APPOINTED APPOINTED	YES YES	01/01/10 01/01/10						☞ j5
	220	,=		-		•					

READER'S GUIDE

The City Record (CR) is, published each business day and includes notices of proposed New York City procurement actions, contract awards, and other procurement-related information. Solicitation notices for most procurements valued at or above \$100,000 for information technology and for construction and construction related services, above \$50,000 for other services, and above \$25,000 for other goods are published for at least one day. Other types of procurements, such as sole source, require notice in the City Record for five consecutive days. Unless otherwise specified, the agencies and offices listed are open for business Mondays thru Fridays from 9:00 A.M. to 5:00 P.M. except legal holidays.

NOTICE TO ALL NEW YORK CITY CONTRACTORS

The New York State Constitution ensures that all laborers. workers or mechanics employed by a contractor or subcontractor doing public work are to be paid the same wage rate that prevails in the trade where the public work is being done. Additionally, New York State Labor Law §§ 220 and 230 provide that a contractor or subcontractor doing public work in construction or building service must pay its employees no less than the prevailing wage. Section 6-109 (the Living Wage Law) of the New York City Administrative Code also provides for a "living wage", as well as prevailing wage, to be paid to workers employed by City contractors in certain occupations. The Comptroller of the City of New York is mandated to enforce prevailing wage. Contact the NYC Comptrollers Office at www.comptroller.nyc.gov, click on Labor Law Schedules to view rates.

New York City's "Burma Law" (Local Law No. 33 of 1997) No Longer to be Enforced. In light of the United States Supreme Court's decision in **Crosby v. National Foreign Trade Council**, 530 U.S. 363 (2000), the City has determined that New York City's Local Law No. 33 of 1997 (codified in Administrative Code Section 6-115 and Charter Section 1524), which restricts City business with banks and companies doing business in Burma, is unconstitutional. This is to advise, therefore, that the language relating to Burma contained in existing New York City contracts may not be enforced

CONSTRUCTION/CONSTRUCTION SERVICES OR CONSTRUCTION RELATED SERVICES

The City of New York is committed to achieving excellence in the design and construction of its capital program, and building on the tradition of innovation in architecture and engineering that has contributed to the City's prestige as a global destination.

VENDOR ENROLLMENT APPLICATION

New York City procures approximately \$7 billion worth of goods, services, construction and construction-related services every year. The NYC Procurement Policy Board Rules require that agencies primarily solicit from established mailing lists called bidder/proposer lists. To register for these lists--free of charge-, prospective suppliers should fill out and submit the NYC-FMS Vendor Enrollment application.

- Online at http://nyc.gov/selltonyc
- To request a hardcopy application, call the Vendor Enrollment Center at (212) 857-1680.

Attention Existing Suppliers:

Even if you already do business with NYC agencies, be sure to fill out an application. We are switching over to citywide, centralized Bidders Lists instead of the agency-specific lists previously used to issue notices about upcoming contract opportunities. To continue receiving notices of New York City contract opportunities, you must fill out and submit a NYC-FMS Vendor Enrollment application.

If you are uncertain whether you have already submitted an application, call us at (212) 857-1680.

SELLING TO GOVERNMENT TRAINING WORKSHOP

New and experienced vendors are encouraged to register for a free training course on how to do business with New York City. "Selling to Government" workshops are conducted by the Department of Small Business Services, 110 William Street, New York, NY 10038. Morning and afternoon sessions are convened on the first Tuesday of each month. For more information, and to register, call (212) 618-8845.

PRE-QUALIFIED LIST

New York City procurement policy permits agencies to develop and solicit from pre-qualified lists of vendors, under prescribed circumstance. When it is decided by an agency to develop a pre-qualified list, criteria for pre-qualification must be clearly explained in the solicitation and notice of the opportunity to pre-qualify for that solicitation must be published in at least five issues of the $\it CR$.

Information and qualification questionnaires for inclusion on such list may be obtained directly from the Agency Chief Contracting Officer at each agency, (see Vendor Information Manual). A completed qualification Questionnaire may be submitted to the Chief Contracting Officer at any time, unless otherwise indicated and action (approval or denial) shall be taken by the agency within 90 days from the date of submission. Any denial or revocation of pre-qualified status can be appealed to the Office of Administrative Trials and Hearings, (OATH), Section 3-11 of the Procurement Policy Board Rules describes the criteria for the general use of pre-qualified lists.

NON-MAYORAL ENTITIES

The following agencies are not subject to Procurement Policy Board rules and do not follow all of the above procedures: City University, Department of Education, Metropolitan Transportation Authority, Health & Hospitals Corporation, Housing Authority. Suppliers interested in applying for inclusion on bidders list should contact these entities directly (see Vendor Information Manual) at the addresses given.

PUBLIC ACCESS CENTER

The Public Access Center is available to suppliers and the public as a central source for supplier-related information through on-line computer access. The Center is located at 253 Broadway, 9th floor, in lower Manhattan, and is open Monday through Friday from 10:00 A.M to 3:00 P.M. For information, contact the Mayor's Office of Contract Services at (212) 788-0010.

ATTENTION: NEW YORK CITY MINORITY AND WOMEN OWNED BUSINESS ENTERPRISES

Join the growing number of Minority and Women Owned Business Enterprises (M/WBEs) that are competing for New York City's business. In order to become certified for the program, your company must substantiate that it: (1) is at least fifty-one percent (51%) owned, operated and controlled by a minority or woman and (2) is either located in New York City or has a significant tie to New York City's business community. To obtain a copy of the certification application and to learn more about the program, contact the New York City Department of Small Business Services, 110 William Street, 2nd Floor, New York, New York 10038 (212) 513-6311.

PROMPT PAYMENT

It is the policy of the City of New York to pay its bills promptly. The Procurement Policy Board Rules generally require that the City pay its bills within 30 days after the receipt of a proper invoice. The City now pays interest on all late invoices. The grace period that formerly existed was eliminated on July 1, 2000. However, there are certain types of payments that are not eligible for interest. These are listed in Section 4-06 of the Procurement Policy Board Rules. The Comptroller and OMB determine the interest rate on late payments twice a year, in January and in July.

PROCUREMENT POLICY BOARD RULES

The Rules may also be accessed on the City Website, $\label{eq:http://nyc.gov/selltonyc} http://nyc.gov/selltonyc$

COMMON ABBREVIATIONS USED IN THE CR

The CR contains many abbreviations. Listed below are simple explanations of some of the most common ones appearing in the CR:

appearing in the CR:
AB Acceptable Brands List
ACAccelerated Procurement
AMTAmount of Contract
BLBidders List
CSBCompetitive Sealed Bidding
(including multi-step)
$CB/PQCB \ from \ Pre-qualified \ Vendor \ List$
CPCompetitive Sealed Proposal
(including multi-step)
CP/PQCP from Pre-qualified Vendor List

CRThe City Record newspaper
DADate bid/proposal documents available
DUEBid/Proposal due date; bid opening date
EMEmergency Procurement

IGIntergovernmental Purchasing
LBE.....Locally Based Business Enterprise
M/WBEMinority/Women's Business Enterprise

NA......Negotiated Acquisition
NOTICE....Date Intent to Negotiate Notice was published in CR
OLB......Award to Other Than Lowest Responsible &

Responsive Bidder/Proposer
PIN......Procurement Identification Number

PPBProcurement Policy Board
PQPre-qualified Vendors List
RS....Source required by state/fe

RS.....Source required by state/federal law or grant SCE....Service Contract Short-Term Extension DP....Demonstration Project

SS.....Sole Source Procurement

 $ST/FED.....Subject\ to\ State\ \&/or\ Federal\ requirements$

KEY TO METHODS OF SOURCE SELECTION

The Procurement Policy Board (PPB) of the City of New York has by rule defined the appropriate methods of source selection for City procurement and reasons justifying their use. The CR procurement notices of many agencies include an abbreviated reference to the source selection method utilized. The following is a list of those methods and the abbreviations used:

${\bf CSB}.....{\bf Competitive~Sealed~Bidding}$

(including multi-step)

Special Case Solicitations/Summary of Circumstances:

CPCompetitive Sealed Proposal (including multi-step)

CP/1Specifications not sufficiently definite
CP/2Judgement required in best interest of City
CP/3Testing required to evaluate
CB/PQ/4

${\rm CP/PQ/4} \dots \textbf{CB or CP from Pre-qualified Vendor List/}$

Advance qualification screening needed DP.....Demonstration Project

SS.....Sole Source Procurement/only one source
RS....Procurement from a Required Source/ST/FED
NA.....Negotiated Acquisition

For ongoing construction project only: NA/8......Compelling programmatic needs

NA/9.........New contractor needed for changed/additional work

NA/10.......Change in scope, essential to solicit one or limited number of contractors

NA/11......Immediate successor contractor required due to termination/default

For Legal services only:

NA/12......Specialized legal devices needed; CP not advantageous

WASolicitation Based on Waiver/Summary of
Circumstances (Client Services/BSB or CP
only)

WA1Prevent loss of sudden outside funding

WA2Existing contractor unavailable/immediate need WA3Unsuccessful efforts to contract/need continues

IG.....Intergovernmental Purchasing (award only)

IG/F.....Federal

IG/S.....State

IG/OOther

EMEmergency Procurement (award only) An unforeseen danger to:

EM/A.....Life

EM/B.....Safety

EM/C.....Property

EM/D.....A necessary service

ACAccelerated Procurement/markets with significant short-term price fluctuations

SCE.....Service Contract Extension/insufficient time; necessary service; fair price

Award to Other Than Lowest Responsible & Responsive Bidder or Proposer/Reason (award only)

OLB/a.....anti-apartheid preference

OLB/b.....local vendor preference

OLB/c.....recycled preference OLB/d......other: (specify)

HOW TO READ CR PROCUREMENT NOTICES

Procurement Notices in the CR are arranged by alphabetically listed Agencies, and within Agency, by Division if any. The notices for each Agency (or Division) are further divided into three subsections: Solicitations, Awards; and Lists & Miscellaneous notices. Each of these subsections separately lists notices pertaining to Goods, Services, or Construction.

Notices of Public Hearings on Contract Awards appear at the end of the Procurement Section. At the end of each Agency (or Division) listing is a paragraph giving the specific address to contact to secure, examine and/or to submit bid or proposal documents, forms, plans, specifications, and other information, as well as where bids will be publicly opened and read. This address should be used for the purpose specified UNLESS a different one is given in the individual notice. In that event, the directions in the individual notice should be followed. The following is a SAMPLE notice and an explanation of the notice format used by the CR.

SAMPLE NOTICE:

POLICE

DEPARTMENT OF YOUTH SERVICES

■ SOLICITATIONS

 $Services\ (Other\ Than\ Human\ Services)$

BUS SERVICES FOR CITY YOUTH PROGRAM – Competitive Sealed Bids – PIN# 056020000293 – DUE 04-21-03 AT 11:00 A.M.

Use the following address unless otherwise specified in notice, to secure.

examine or submit bid/proposal documents, vendor pre-qualification and other forms; specifications/blueprints; other information; and for opening and reading of bids at date and time specified above.

NYPD, Contract Administration Unit, 51 Chambers Street, Room 310, New

York, NY 10007. Manuel Cruz (646) 610-5225.

☞ m27-30

ITEM EX

DEPARTMENT OF YOUTH SERVICES

SOLICITATIONS

POLICE DEPARTMENT

 $Services\ (Other\ Than\ Human\ Services)$

BUS SERVICES FOR CITY YOUTH PROGRAM CSB PIN # 056020000293 DUE 04-21-03 AT 11:00 am

Use the following address unless otherwise specified in notice, to secure, examine-submit bid/proposal documents; etc.

EXPLANATION

Name of contracting division

Type of Procurement action

Category of procurement

Short Title

Method of source selection Procurement identification number Bid submission due 4-21-03 by 11:00 am; bid opening date/time is the same.

Paragraph at the end of Agency Division listing giving contact information, or submit bid/information or and Agency Contact address

NYPD, Contract Administration Unit 51 Chambers Street, Room 310 New York, NY 10007. Manuel Cruz (646) 610-5225.

Indicates New Ad

Date that notice appears in City Record

NUMBERED NOTES

m27-30

Numbered Notes are Footnotes. If a Numbered Note is referenced in a notice, the note so referenced must be read as part of the notice. **1.** All bid deposits must be by company certified check or money order made payable to Agency or Company.