

PROCUREMENT

# THE CITY RECO

Official Journal of The City of New York

THE CITY RECORD U.S.P.S. 0114-660
Printed on paper containing 30% post-consumations.

Price: \$4.00

#### **VOLUME CXLVI NUMBER 34**

### WEDNESDAY, FEBRUARY 20, 2019

Citywide Administrative Services . . . . . . . 831

	Office of Citywide Procurement 831
TABLE OF CONTENTS	Correction831
	Central Office of Procurement 831
PUBLIC HEARINGS AND MEETINGS	Design and Construction831
Borough President - Manhattan 805	Professional Contracts831
Charter Revision Commission 805	Emergency Management
City Planning Commission806	Agency Chief Contracting Officer 831
Community Boards	Environmental Protection832
Comptroller	Finance832
Board of Education Retirement System825	Administration and Planning 832
Environmental Protection 825	Fire Department
Housing Authority825	Fiscal Services
Landmarks Preservation Commission 826	Health and Mental Hygiene
Board of Standards and Appeals 826	Parks and Recreation
Transportation827	Contracts
•	Sanitation833
COURT NOTICES	Agency Chief Contracting Office833
Supreme Court	
<i>Queens County</i> 829	CONTRACT AWARD HEARINGS
	Environmental Protection833
PROPERTY DISPOSITION	Small Business Services
Citywide Administrative Services 829	CDTCIAL MARTEDIAL C
Office of Citywide Procurement 830	SPECIAL MATERIALS
Housing Programation and Davidsonment 820	Comptroller 833

# THE CITY RECORD

BILL DE BLASIO

Mayor

#### LISETTE CAMILO

Commissioner, Department of Citywide Administrative Services

#### ELI BLACHMAN

Editor, The City Record

#### JANAE C. FERREIRA

Assistant Editor, The City Record

Published Monday through Friday except legal holidays by the New York City Department of Citywide Administrative Services under Authority of Section 1066 of the New York City Charter.

Subscription \$500 a year, \$4.00 daily (\$5.00 by mail). Periodicals Postage Paid at New York, NY POSTMASTER: Send address changes to THE CITY RECORD, 1 Centre Street, 17th Floor, New York, NY 10007-1602

Editorial Office/Subscription Changes: The City Record, 1 Centre Street, 17th Floor, New York, NY 10007-1602 (212) 386-0055

Visit The New City Record Online (CROL) at www.nyc.gov/cityrecord for a searchable database of all notices published in the City Record.

# PUBLIC HEARINGS AND MEETINGS

See Also: Procurement; Agency Rules

# **BOROUGH PRESIDENT - MANHATTAN**

■ PUBLIC HEARINGS

The February Manhattan Borough Board Meeting and Public Hearing on 1) FY 2020 Preliminary Expense and Capital Budget and 2) the Department of City Planning's City-Wide Zoning Text Amendment for residential buildings in high-density tower districts to discourage excessively tall mechanical voids that elevate upper-story residential

units above the surrounding context, will be held on Thursday, February 21st, 2019, at 8:30 A.M., at 1 Centre Street, 19th Floor South, New York, NY 10007. The proposed change would apply to residential towers in non-contextual R9 and R10 Residence Districts and their equivalent Commercial Districts.

Accessibility questions: Brian Lafferty, (212) 669-4564, blafferty@ manhattanbp.nyc.gov, by: Wednesday, February 20, 2019, 5:00 P.M.



Housing Preservation and Development...834

Mayor's Office of Contract Services . . . . . . 835

f15-21

## CHARTER REVISION COMMISSION

■ MEETING

#### NOTICE OF PUBLIC MEETING

The New York City Charter Revision Commission 2019, will hold an issues forum open to the public, at 6:00 P.M., on Monday, February 25, 2019, at City Hall in Council Chambers, City Hall, New York, NY 10007. This forum will include experts discussing City governance issues including the roles of the Borough Presidents, the Public Advocate, and the Corporation Counsel, together with related matters; and the appointment and removal powers of City officials.

This meeting is open to the public. Because this is a public meeting and not a public hearing, the public will have the opportunity to observe the Commission's discussions, but not testify before it. There will be opportunities for testimony by members of the public, at future public hearings of the Commission.

If you are not able to attend, but wish to watch the meeting, all public hearings and meetings will be livestreamed, at the Commission's website found here: www.charter2019.nyc.

# What if I need assistance to observe the meeting?

This location is accessible to individuals using wheelchairs or other mobility devices. With advance notice, American Sign Language

interpreters will be available and members of the public may request induction loop devices and language translation services. Please make induction loop, language translation or additional accessibility requests by 5:00 P.M., Thursday, February 21, 2019, by emailing the Commission at info@charter2019.nyc or calling (212) 482-5155. All requests will be accommodated to the extent possible.

**Find out more** about the NYC Charter Revision Commission 2019, by visiting us at our website: www.charter2019.nyc.

Follow us on Twitter @charter2019nyc, Instagram @charter2019nyc and Facebook, at facebook.com/Charter2019/

Accessibility questions: info@charter2019.nyc, (212) 482-5155, by: Thursday, February 21, 2019, 5:00 P.M.



f19-25

#### NOTICE OF PUBLIC MEETING

The New York City Charter Revision Commission 2019, will hold an issues forum open to the public, at 6:00 P.M., on Wednesday, February 20, 2019, at City Hall in Council Chambers, City Hall, New York, NY 10007. This forum will include experts discussing the administration of elections by instant runoff voting/rank choice voting and related election process reforms; the composition of the NYC Districting Commission and the process of redistricting council districts; and the structure of the New York City Campaign Finance Board, and alternative campaign finance mechanisms.

This meeting is open to the public. Because this is a public meeting and not a public hearing, the public will have the opportunity to observe the Commission's discussions, but not testify before it. There will be opportunities for testimony by members of the public, at future public hearings of the Commission.

If you are not able to attend, but wish to watch the meeting, all public hearings and meetings will be livestreamed, at the Commission's website found here: www.charter2019.nyc.

What if I need assistance to observe the meeting?

This location is accessible to individuals using wheelchairs or other mobility devices. With advance notice, American Sign Language interpreters will be available and members of the public may request induction loop devices and language translation services. Please make induction loop, language translation or additional accessibility requests by 5:00 P.M., Friday, February 15, 2019, by emailing the Commission at info@charter2019.nyc, or calling (212) 482-5155. All requests will be accommodated to the extent possible.

Find out more about the New York City Charter Revision Commission 2019, by visiting us at our website: www.charter2019.nyc.

Follow us on Twitter @charter2019nyc, Instagram @charter2019nyc, and Facebook, at facebook.com/Charter2019/.

Accessibility questions: info@charter2019.nyc, (212) 482-5155, by: Friday, February 15, 2019, 5:00 P.M.

**%** 

f13-20

# CITY PLANNING COMMISSION

■ PUBLIC HEARINGS

**NOTICE IS HEREBY GIVEN** that resolutions have been adopted by the City Planning Commission, scheduling a public hearing on the following matters to be held at NYC City Planning Commission Hearing Room, Lower Concourse, 120 Broadway, New York, NY, on Wednesday, February 27, 2019, at 10:00 A.M.

#### BOROUGH OF THE BRONX Nos. 1 & 2 2069 BRUCKNER BOULEVARD REZONING No. 1

CD 9 C 190102 ZMX IN THE MATTER OF an application submitted by Azimuth Development Group LLC, pursuant to Sections 197-c and 201 of the New York City Charter for an amendment of the Zoning Map, Section Nos. 4b & 7a:

- changing from an R5 District to an R7A District property bounded by Chatterton Avenue, Olmstead Avenue, Bruckner Expressway, and a line 300 feet westerly of Olmstead Avenue; and
- establishing within the R7A District a C2-4 District bounded by Chatterton Avenue, Olmstead Avenue, Bruckner Expressway, a line 300 feet westerly of Olmstead Avenue, a line midway between Chatterton Avenue and Bruckner Boulevard (northerly portion), and a line 100 feet westerly of Olmstead Avenue;

as shown on a diagram (for illustrative purposes only) dated January 7, 2019, and subject to the conditions of CEQR Declaration E-515.

No. 2

CD 9 N 190103 ZRX IN THE MATTER OF an application submitted by Azimuth Development Group LLC, pursuant to Section 201 of the New York City Charter, for an amendment of the Zoning Resolution of the City of New York, modifying Appendix F for the purpose of establishing a Mandatory Inclusionary Housing area.

Matter <u>underlined</u> is new, to be added; Matter <del>struck out</del> is to be deleted; Matter within # # is defined in Section 12-10; \* \* \* indicates where unchanged text appears in the Zoning Resolution.

APPENDIX F

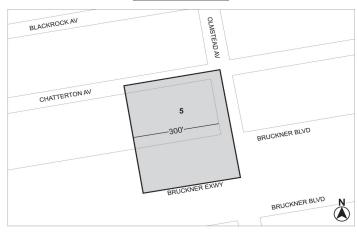
Inclusionary Housing Designated Areas and Mandatory Inclusionary Housing Areas

THE BRONX

The Bronx Community District 9

Map 5 - [date of adoption]

#### [PROPOSED MAP]



Mandatory Inclusionary Housing Area see Section 23-154(d)(3)

Area 5 — [date of adoption] — MIH Program Option 1

Portion of Community District 9, The Bronx

#### BOROUGH OF BROOKLYN Nos. 3-6 1921 ATLANTIC AVENUE No. 3

 $\begin{array}{c} \textbf{CD 3} & \textbf{C 190160 HAK} \\ \textbf{IN THE MATTER OF} \text{ an application submitted by the NYC} \\ \textbf{Department of Housing Preservation and Development (HPD)} \end{array}$ 

- pursuant to Article 16 of the General Municipal Law of New York State for:
  - a) the designation of properties located at 17-23 Prescott Place,18-22 Bancroft Place and 1911-1923 Atlantic Avenue (Block 1557, Lots 1, 2, 3, 4, 23, 26, 28, 31, 32, 33, 34, 35, 36, 37 and 38) as an Urban Development Action Area; and
  - b) an Urban Development Action Area Project for such area; and
- 2. pursuant to Section 197-c of the New York City Charter for the disposition of properties located at Block 1557, Lots 3, 4, 23, 26, 28, 31, 32, 33, 34, 35, 36 and 37 to a developer to be selected by HPD:

to facilitate a mixed-use development containing approximately 235 affordable housing units, commercial and community facility space.

C 190161 ZMK

IN THE MATTER OF an application submitted by NYC Department of Housing Preservation and Development and DTF Atlantic, LLC, pursuant to Sections 197-c and 201 of the New York City Charter for the amendment of the Zoning Map, Section No. 17a:

- eliminating a Special Mixed Use District (MX-10) bounded by a line midway between Herkimer Street and Atlantic Avenue, Bancroft Place, the northerly boundary line of the Long Island Railroad Right-Of-Way (Atlantic Division), and Prescott Place;
- changing an M1-1/R7D District to an R8A District property bounded by a line midway between Herkimer Street and Atlantic Avenue, Bancroft Place, the northerly boundary line of the Long Island Railroad Right-Of-Way (Atlantic Division), and Prescott Place: and
- establishing within the proposed R8A District a C2-4 District bounded by a line 100 feet northerly of Atlantic Avenue, Bancroft Place, the northerly boundary line of the Long Island Railroad Right-Of-Way (Atlantic Division), and Prescott Place;

as shown on a diagram (for illustrative purposes only) dated November 13, 2018.

No. 5

 $\mathbf{CDs}\ \mathbf{3}$ N 190162 ZRK IN THE MATTER OF an application submitted by NYC Department of Housing Preservation and Development and DTF Atlantic, LLC, pursuant to Section 201 of the New York City Charter, for an amendment of the Zoning Resolution of the City of New York, modifying APPENDIX F for the purpose of establishing a Mandatory Inclusionary Housing

Matter <u>underlined</u> is new, to be added;

Matter struck out is to be deleted;

Matter within # # is defined in Section 12-10;

indicates where unchanged text appears in the Zoning Resolution.

APPENDIX F

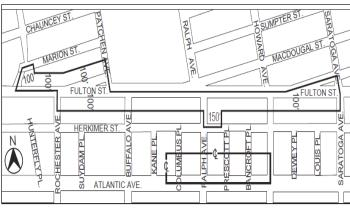
**Inclusionary Housing Designated Areas and Mandatory Inclusionary Housing Areas** 

**BROOKLYN** 

**Brooklyn Community District 3** 

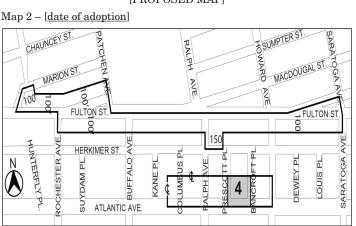
[EXISTING MAP]

Map 2 - (10/29/07)



[PROPOSED MAP]

Map 2 – [date of adoption]



<u>Inclusionary Housing designated area</u>

Mandatory Inclusionary Housing Program Area see Section 23-154 (d) (3)

Area 4 [date of adoption] - MIH Program Option 1 Portion of Community District 3, Borough of Brooklyn

No. 6

CDs 3 & 16
IN THE MATTER OF an application submitted by the Department C 190163 HUK of Housing Preservation and Development (HPD) pursuant to Section 505 of Article 15 of the General Municipal (Urban Renewal) Law of New York State and Section 197-c of the New York City Charter, for the first amendment to the Saratoga Square Urban Renewal Plan for the Saratoga Square Urban Renewal Area.

No. 7 813 STERLING PLACE

**CD** 8 C 190181 PQK IN THE MATTER OF an application submitted by the Administration for Children's Services and the Department of Citywide Administrative Services, pursuant to Section 197-c of the New York City Charter, for the acquisition of property located at 813 Sterling Place (Block 1240, Lot 56) for continued use as a child care center.

No. 8 370 NEW LOTS AVENUE

CD 5 C 190182 PQK IN THE MATTER OF an application submitted by the Administration

for Children's Services and the Department of Citywide Administrative Services, pursuant to Section 197-c of the New York City Charter, for the acquisition of property located at 370 New Lots Avenue (Block 4298, Lot 7) for continued use as a child care center.

> BOROUGH OF QUEENS Nos. 9 & 10 47-15 34<sup>TH</sup> AVENUE REZONING No. 9

C 180530 ZMQ IN THE MATTER OF an application submitted by Ashley Young LLC and John Young Associates LLC pursuant to Sections 197-c and 201 of the New York City Charter for an amendment of the Zoning Map, Section No. 9b:

- changing from an R5 District to an R6B District property bounded by a line 150 northeasterly of  $34^{\rm th}$  Avenue,  $47^{\rm th}$  Street, a line 140 feet northeasterly of 34th Avenue, and a line midway between 46th Street and 47th Street;
- changing from a C8-1 District to an R6B District property bounded by a line 140 feet northeasterly of 34th Avenue, 47th Street, 34th Avenue, a line 50 feet northwesterly of 47th Street, a line 100 feet northeasterly of 34th Avenue, and a line midway between 46th Street and 47th Street;
- 3. changing from an R5 District to an R7X District property bounded by a line 150 feet northeasterly of  $34^{\rm th}$  Avenue,  $48^{\rm th}$  Street, a line 140 feet northeasterly of  $34^{\rm th}$  Avenue, and  $47^{\rm th}$  Street;
- changing from a C8-1 District to an R7X District property bounded by a line 140 feet northeasterly of 34th Avenue, 48th Street, 34th Avenue, and 47th Street;
- establishing within existing and proposed R6B Districts a C2-4 district bounded by a line 150 feet northeasterly of  $34^{\rm th}$  Avenue, 5. 47th Street, 34th Avenue, and a line midway between 46th Street and 47th Street; and,
- 6. establishing within a proposed R7X District a C2-4 District bounded by a line 150 feet northeasterly of 34th Avenue, 48th Street, 34th Avenue, and 47th Street;

as shown on a diagram (for illustrative purposes only) dated November 13, 2018, and subject to the conditions of CEQR Declaration E-509.

No. 10

IN THE MATTER OF an application submitted by Ashley Young LLC and John Young Associates LLC pursuant to Section 201 of the New York City Charter, for an amendment of the Zoning Resolution of the City of New York, modifying Appendix F for the purpose of establishing a Mandatory Inclusionary Housing area.

Matter <u>underlined</u> is new, to be added; Matter struck out is to be deleted; Matter within # # is defined in Section 12-10; \* indicates where unchanged text appears in the Zoning Resolution.

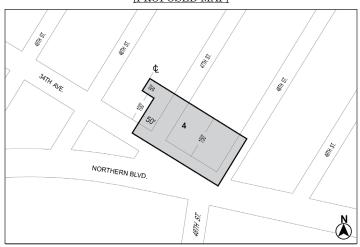
APPENDIX F Inclusionary Housing Designated Areas and Mandatory Inclusionary Housing Areas

#### **QUEENS**

Queens Community District 1

Map 5 - [date of adoption]

# [PROPOSED MAP]



Portion of Community District 1, Queens

Mandatory Inclusionary Housing Area (see Section 23-154(d)(3))

Area 4 — [date of adoption] — MIH Program Option 2

#### BOROUGH OF STATEN ISLAND Nos. 11-16 SPECIAL BAY STREET CORRIDOR DISTRICT No. 11

CD 1 C 190113 ZMR IN THE MATTER OF an application submitted by the NYC Department of City Planning pursuant to Sections 197-c and 201 of the New York City Charter for the amendment of the Zoning Map, Section Nos. 21c and 21d:

- eliminating from within an existing R3-2 District a C2-2 District bounded by a line 150 feet northwesterly of Canal Street, a line 700 feet southwesterly of Wright Street, a line 125 feet northwesterly of Canal Street, a line 200 feet southwesterly of Wright Street, Canal Street, Broad Street, and Cedar Street;
- 2. eliminating from within an existing R4 District a C2-2 District bounded by Canal Street, Wright Street, and Broad Street;
- 3. changing from an R3X District to an R6 District property bounded by a line 130 feet northwesterly of Bay Street, a line 105 feet northeasterly of Baltic Street, a line 100 feet northwesterly of Bay Street, and Baltic Street;
- 4. changing from an M1-1 District to an R6 District property bounded by Bay Street (easterly portion), the southerly street line of Victory Boulevard, the easterly boundary line of the Staten Island Rapid Transit (SIRT) Right-of-Way, Sands Street, Bay Street, Sands Street, a line 100 feet westerly of Bay Street, Congress Street, a line 100 feet southeasterly of Van Duzer Street, Baltic Street, a line 100 feet northwesterly of Bay Street, Clinton Street, a line 100 feet southeasterly of Van Duzer Street, St. Julian Place, Van Duzer Street extension, Swan Street, a line 100 feet northeasterly of Van Duzer Street, Hannah Street, a line midway between Van Duzer Street and Bay Street, and the southwesterly centerline prolongation of Minsthorne Street;
- changing from an R3-2 District to an R6B District property bounded by a line 150 feet northwesterly of Canal Street, a line 700 feet southwesterly of Wright Street, a line 125 feet northwesterly of Canal Street, a line 200 feet southwesterly of Wright Street, Canal Street, Broad Street, and Cedar Street;
- changing from an R3X District to an R6B District property bounded by Van Duzer Street, Baltic Street, a line 100 feet southeasterly of Van Duzer Street, and a line 100 feet northeasterly of Congress Street;
- 7. changing from an R4 District to an R6B District property bounded by Canal Street, Wright Street, and Broad Street;

- 8. changing from an M1-1 District to an R6B District property bounded by Van Duzer Street, a line 150 feet northwesterly of Hannah Street, a line midway between Van Duzer Street and Bay Street, Hannah Street, a line 100 feet northeasterly of Van Duzer Street, Swan Street, Van Duzer Street Extension, St. Julian Place, a line 100 feet southeasterly of Van Duzer Sreet, and Grant Street;
- 9. establishing within a proposed R6 District a C2-3 District bounded by a line midway between Van Duzer Street and Bay Street, the southwesterly centerline prologation Minsthorne Street, Bay Street, the easterly centerline prolongation Swan Street, the easterly boundary line of the Staten Island Rapid Transit (SIRT) Right-of-Way, Sands Street, Bay Street, Sands Street, a line 100 feet easterly of Bay Street, Congress Street, a line 100 feet southeasterly of Van Duzer Street, Baltic Street, a line 130 feet northwesterly of Bay Street, a line 105 feet northeasterly of Baltic Street, a line 100 feet northwesterly of Bay Street, St. Julian Place, Van Duzer Street Extension, Swan Street, a line 100 feet northeasterly of Van Duzer Street, and Hannah Street;
- 10. establishing within a proposed R6B District a C2-3 District bounded by:
  - a. Van Duzer Street, a line 150 feet northwesterly of Hannah Street, a line midway between Van Duzer Street and Bay Street, Hannah Street, a line 100 feet northeasterly of Van Duzer Street, Swan Street, Van Duzer Street Extension, St. Julian Place, a line 100 feet southeasterly of Van Duzer Street, and Grant Street; and
  - a line 150 feet northwesterly of Canal Street, a line 700 feet southwesterly of Wright Street, a line 125 feet northwesterly of Canal Street, a line 200 feet southwesterly of Wright Street, Canal Street, Wright Street, Broad Street, and Cedar Street;
- 11. establishing within a proposed R6 District a C2-4 District bounded by Bay Street (easterly portion), the southerly street line of Victory Boulevard, the easterly boundary line of the Staten Island Rapid Transit (SIRT) Right-of-Way, the easterly centerline prolongation of Swan Street, and Bay Street; and
- 12. establishing a Special Bay Street Corridor District (BSC) bounded by Bay Street (easterly portion), the southerly street line of Victory Boulevard, the easterly boundary line of the Staten Island Rapid Transit (SIRT) Right-of-Way, Sands Street, Bay Street, Sands Street, a line 100 feet westerly of Bay Street, Congress Street, a line 100 feet southeasterly of Van Duzer Street, a line 100 feet northeasterly of Congress Street, Van Duzer Street, Baltic Street, a line 130 feet northwesterly of Bay Street, a line 105 feet northeasterly of Baltic Street, a line 100 feet southeasterly of Bay Street, Clinton Street, a line 100 feet southeasterly of Van Duzer Street, Grant Street, Van Duzer Street, a line 150 feet northwesterly of Hannah Street, a line midway between Van Duzer Street and Bay Street, and the southwesterly centerline prolongation of Minsthorne Street;

as shown on a diagram (for illustrative purposes only) dated May 22, 2017, and subject to the conditions of CEQR Declaration E-429.

#### No. 12

CD 1 N 190114 ZRR IN THE MATTER OF an application submitted by New York City Department of City Planning, pursuant to Section 201 of the New

York City Charter, for an amendment of the Zoning Resolution of the City of New York establishing the Special Bay Street Corridor District (Article XIII, Chapter 5) and modifying APPENDIX F for the purpose of establishing a Mandatory Inclusionary Housing area, and modifying related Sections.

Matter <u>underlined</u> is new, to be added; Matter <del>struck out</del> is to be deleted; Matter within # # is defined in Section 12-10;

\* \* \* indicates where unchanged text appears in the Zoning Resolution.

#### ARTICLE I GENERAL PROVISIONS

Chapter 1
Title, Establishment of Controls and Interpretations of Regulations

#### 11-122 Districts established

Establishment of the Special Bay Ridge District

In order to carry out the special purposes of this Resolution as set forth in Article XI, Chapter 4, the #Special Bay Ridge District# is hereby established

Establishment of the Special Bay Street Corridor District

In order to carry out the special purposes of this Resolution as set forth in Article XIII, Chapter 5, the #Special Bay Street Corridor District# is hereby established.

Establishment of the Special City Island District

\* \* \*

# Chapter 2

**Construction of Language and Definitions** 

12-10 DEFINITIONS

\* \* \*

Special Bay Ridge District

The "Special Bay Ridge District" is a Special Purpose District designated by the letters "BR" in which special regulations set forth in Article XI, Chapter 4, apply.

Special Bay Street Corridor District

The "Special Bay Street Corridor District" is a Special Purpose District designated by the letters "BSC" in which special regulations set forth in Article XIII, Chapter 5, apply.

Special City Island District

Chapter 4

Sidewalk Cafe Regulations
\*

14-44 Special Zoning Districts Where Certain Sidewalk Cafes Are Permitted

Staten Island #Enclosed #Unenclosed Sidewalk Cafe# Sidewalk Cafe# Bay Street Corridor Yes. <u>District</u> South Richmond Yes Yes Development District St. George District Yes Yes Stapleton Waterfront Yes Yes District

# ARTICLE II RESIDENCE DISTRICT REGULATIONS

Chapter 3

Residential Bulk Regulations in Residence Districts

23-011 Quality Housing Program

\* \* \*

- (c) In the districts indicated without a letter suffix, the optional Quality Housing #bulk# regulations permitted as an alternative, pursuant to paragraph (b) of this Section, shall not apply to:
  - (2) Special Purpose Districts

However, such optional Quality Housing #bulk# regulations are permitted as an alternative to apply in the following Special Purpose Districts:

#Special 125th Street District#; #Special Bay Street Corridor District#; #Special Downtown Brooklyn District#;

#### 23.09

# Street Tree Planting in Residence Districts

 $R1\ R2\ R3\ R4\ R5\ R6\ R7\ R8\ R9\ R10$ 

In all districts, as indicated, the following shall provide #street# trees in accordance with Section 26-41 (Street Tree Planting):

y Housing #bulk# regulations follows:

(b) #enlargements# of #single-# or #two-family residences# by 20 percent or more within the following special purpose districts:

#Special Bay Ridge District#;

#Special Bay Street Corridor District#; #Special Clinton District#;

#### ARTICLE III COMMERCIAL DISTRICT REGULATIONS

Chapter 3

Bulk Regulations for Commercial or Community Facility Buildings in Commercial Districts

\* \* \*

#### 33-03

# **Street Tree Planting in Commercial Districts**

C1 C2 C3 C4 C5 C6 C7 C8

In all districts, as indicated, the following shall provide # trees in accordance with Section 26-41 (Street Tree Planting):

\* \* \*

(b) #enlargements# of #single-# or #two-family residences# by 20 percent or more within the following special purpose districts:

#Special Bay Ridge District#;

#Special Bay Street Corridor District#;

#Special Clinton District#;

\* \* \*

#### ARTICLE XI SPECIAL PURPOSE DISTRICTS

Chapter 6

Special Stapleton Waterfront District

\* \*

#### 116-20 SDECIAL DIE

# SPECIAL BULK REGULATIONS

\* \*

#### 16-23

# Special Height and Setback Regulations

The special height and setback regulations set forth in this Section shall apply.

\* \* \*

#### 116-232

#### Street wall location

Within the #Special Stapleton Waterfront District#, the #street wall# location regulations shall be modified as follows:

(a) Subareas A and B1

In Subareas A and B1, the underlying #street wall# location regulations shall apply, except that the provisions of paragraph (a)(1) of Section 35-651 (Street wall location) shall be modified to require at least 70 percent of the #aggregate width of street wall# be located with 15 feet of the #street line# and extend to the minimum base heights specified in Section 116-233 (Height and setback), or the height of the #building#, whichever is less.

(b) Subareas B2 through B5 and C

In Subareas B B2 through B5 and C, the underlying #street wall# location regulations of a C4-2A District or an R6B District, as applicable, shall be modified as set forth in this Section. Map 3 (Mandatory Front Building Wall Lines) in the Appendix to this Chapter, specifies locations in Subareas B B2 through B5 and C where #mandatory front building wall# requirements apply as follows:

- (a)(1) Type 1: Front #building# walls shall be coincident with and extend along the entire length of the #mandatory front building wall line#, except, to allow articulation at the intersection of two such lines, the front #building# wall may be located anywhere within 15 feet of their point of intersection.
- (b)(2) Type 2: Front #building# walls shall be located within eight feet of and extend along at least 70 percent of the length of the #mandatory front building wall line#. For phased #development#, this requirement may be satisfied by more than one #building#, provided that upon completion 70 percent of the length of the #mandatory front building wall line# is occupied by such front #building# walls.

(c)(3) Wherever Map 3 does not indicate a #mandatory front building wall line#, the underlying #street wall# location rules shall apply.

If more than one #building# is #developed# in Subareas B1, B2, B3 or B4, the first #building# shall be located along a Type 1 #mandatory front building wall line#. Subsequent #buildings# shall locate along a Type 2 #mandatory front building wall line# until 70 percent of the length of the #mandatory front building wall line# is occupied.

#### [MOVED HEIGHT AND SETBACK PROVISIONS TO 116-233]

All #mandatory front building walls# shall rise without setback to a maximum height of 40 feet the minimum base height specified in Section 116-233, or the height of the #building#, whichever is less. A #building# may exceed a height of 40 feet, up to the maximum #building# height specified in Section 116-233, if a setback is provided at a minimum height of 35 feet. Such setback shall have a minimum depth of 10 feet and shall be measured from the front #building# wall. Recesses shall be permitted on the ground floor where required to provide access to the #building#. Above the ground floor, up to 30 percent of the aggregate width of the front #building# wall may be recessed.

However, in Subarea B2, the #mandatory front building wall# may rise without setback to the permitted maximum height of the #building#.

#### 116-233

# Maximum building height Height and setback

Within the #Special Stapleton Waterfront District#, the underlying height and setback regulations shall be modified as follows:

#### (a) Subareas A and B1

(1) Base heights and maximum #building# heights

Table 1 below sets forth the minimum and maximum base height, the maximum transition height, the maximum height of a #building or other structure#, and the maximum number of #stories# for #buildings# in Subareas A and B1. The maximum #building# height set forth in the table shall only be permitted in locations where the maximum #street wall# width of a #building# above the transition height, or, where applicable, the maximum base height, does not exceed 100 feet. At least 60 feet of separation shall exist between any portions of #buildings# located above such maximum transition height, or maximum base height, as applicable.

A setback is required for all portions of #buildings or other structures# that exceed the maximum base height specified for the Subarea, and shall be provided in accordance with paragraph (a)(2) of this Section.

Table 1

Maximum base heights and maximum #building# heights for Subareas A and B1

Minimum Base Height (in feet)	Maximum Base Height (in feet)	Maximum Transition Height (in feet)	Maximum Height of #Buildings or Other Structures# in Certain Locations (in feet)	Maximum Number of #Stories#
<u>40</u>	<u>65</u>	<u>85</u>	125	<u>12</u>

# (2) Required setbacks

At a height not lower than the minimum base height or higher than the maximum base height specified for the Subarea in the table in paragraph (a)(1) of this Section, a setback with a depth of at least 10 feet shall be provided from the front #building# wall.

In addition, the underlying provisions of paragraphs (c) (2) through (c)(4) of Section 23-662 (Maximum height of buildings and setback regulations) shall apply to such setbacks.

#### (3) Dormer provisions

The underlying dormer provisions of paragraph (c) of Section 23-621 shall apply, except that no dormer shall be permitted above a height of 85 feet, or above the maximum height of the #building or other structure# permitted in paragraph (a) of this Section, whichever is less.

# (b) Subarea B2

Within Subarea B2, the maximum height of a #building or other structure# shall not exceed 60 feet.

#### (c) Subareas B3 through B5 and C

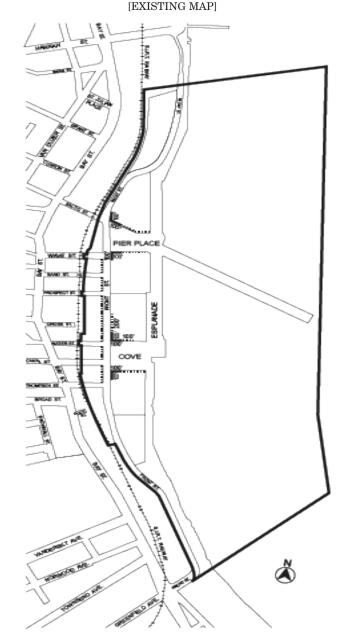
In Subareas B3 through B5, and C, the minimum base height shall be 35 feet and the maximum base height shall be 40 feet. At a height not lower than the minimum base height or higher than the maximum base height, a setback with a depth of at least 10 feet shall be provided, as measured from the front #building# wall.

Within the #Special Stapleton Waterfront District#, the The maximum height of a #building or other structure# outside of Subarea B2 shall not exceed 50 feet. However, where the ground floor level of a #building# provides a #qualifying ground floor# in accordance with the supplemental provisions set forth in paragraph (b) of Section 35-652, the maximum height of a #building or other structure# may be increased to 55 feet.

Within Subarea B2, the maximum height of a #building or otherstructure# shall not exceed 60 feet.

#### Appendix A Stapleton Waterfront District Plan

Map 3. Mandatory Front Building Wall Lines



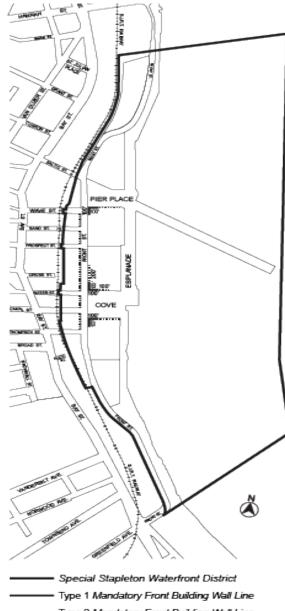
Special Stapleton Waterfront District

Type 1 Mandatory Front Building Wall Line

...... Type 2 Mandatory Front Building Wall Line

#### [PROPOSED MAP]

Type 1 and Type 2 Mandatory Front Building Wall Lines to be removed from Subarea B1]



...... Type 2 Mandatory Front Building Wall Line

#### ARTICLE XIII SPECIAL PURPOSE DISTRICTS

Chapter 5 Special Bay Street Corridor District

#### 135-00 GENERAL PURPOSES

The "Special Bay Street Corridor District" established in this Resolution is designed to promote and protect public health, safety and general welfare. These general goals include, among others, the following specific purposes:

- to encourage well-designed buildings that complement the built character of the St. George, Stapleton and Tompkinsville neighborhoods;
- to achieve a harmonious visual and functional relationship with the adjacent neighborhoods;
- to maintain and reestablish physical and visual public access to the Stapleton neighborhood and to the waterfront; (c)
- (d) to enhance neighborhood economic diversity by broadening the range of housing choices for residents at varied incomes;

- to provide flexibility to attract new commercial and retail uses and support the existing businesses that define the area;
- <u>(f)</u> to create a livable community combining housing, retail and other uses throughout the district;
- to create a walkable, urban street scape environment through a  $\underline{\rm mix}$  of ground floor uses that connect the town centers of (g) St George and Stapleton;
- to create a lively and attractive built environment that will provide daily amenities and services for the use and enjoyment of area residents, workers and visitors;
- to provide flexibility of architectural design within limits established to assure adequate access of light and air to the street, and thus to encourage more attractive and economic building forms; and
- to promote the most desirable use of land in accordance with a well-considered plan and thus conserve the value of land and buildings, and thereby protect the City's tax revenues.

# General Provisions

The provisions of this Chapter shall apply within the #Special Bay Street Corridor District#. The regulations of all other Chapters of this Resolution are applicable, except as superseded, supplemented or modified by the provisions of this Chapter. In the event of a conflict between the provisions of this Chapter and other regulations of this Resolution, the provisions of this Chapter shall control.

#### 135-02 District Plan and Maps

District maps are located in Appendix A of this Chapter and are hereby incorporated and made an integral part of this Resolution. They are incorporated for the purpose of specifying locations where special regulations and requirements, as set forth in the text of this Chapter,

Map 1 Special Bay Street Corridor District and Subdistricts

Map 2 Location of visual corridors

#### **135-03 Subdistricts**

In order to carry out the purposes and provisions of this Chapter, five subdistricts are established, as follows:

Subdistrict A Subdistrict B, which is comprised of Subdistricts B1 and B2

Subdistrict C

Subdistrict D

The location and boundaries of these subdistricts are shown on Map 1 (Special Bay Street Corridor District and Subdistricts), in Appendix A

#### 135-04 Applicability

#### 135-041

# Applicability of Article I, Chapter 2

The definition of "lower density growth management area" in Section 12-10 shall be modified to exclude all districts within the #Special Bay Street Corridor District#.

#### 135-042

# Applicability of the Quality Housing Program

Any #building# containing #residences#, #long-term care facilities# or philanthropic or non-profit institutions with sleeping accommodations that is constructed in accordance with the #bulk# regulations of this Chapter shall be considered a #Quality Housing building#, and shall comply with the provisions of Article II, Chapter 8.

#### 135-043

#### Applicability of the Inclusionary Housing Program

For the purposes of applying the Inclusionary Housing Program set forth in Section 23-90, the #Special Bay Street Corridor District# shall <u>be a #Mandatory Inclusionary Housing area#.</u>

## 135-044

#### Applicability of Article VI, Chapter 4

Notwithstanding the provisions of Section 135-01, in #flood zones#, in the event of a conflict between the provisions of this Chapter and the provisions of Article VI, Chapter 4 (Special Regulations Applying in Flood Hazard Areas), the provisions of Article VI, Chapter 4, shall control

Applicability of this Chapter to certain zoning lots in Subdistrict D

For #zoning lots# in Subdistrict D containing a Use Group 16 or 17 #use# operated in support of a public service or transportation facility and existing on [date of enactment], the provisions of this Chapter shall not apply. In lieu thereof, the provisions of an M1-1 District shall apply.

#### 135-10 SPECIAL USE REGULATIONS

The underlying #use# regulations are modified by the provisions of this Section, inclusive.

#### 135-11 Ground Floor Use Regulations

For the purposes of applying the special #ground floor level# streetscape provisions set forth in Section 37-30 to this Chapter, any portion of a #ground floor level street# frontage along Bay Street, as well as any #street# frontage within 50 feet of Bay Street, shall be considered a #primary street frontage#. A #ground floor level street# frontage along any other #street# shall be considered a #secondary street frontage#. For the purposes of this Section, defined terms shall include those in Section 12-10 and Section 37-311.

The provisions of this Section shall apply to #developments# or ground floor level #enlargements#.

#### (a) Along #primary street frontages#

For #buildings#, or portions thereof, with #primary street frontage#, #uses# on the #ground floor level#, to the minimum depth set forth in Section 37-32 (Ground Floor Depth Requirements for Certain Uses), shall be limited to non-#residential uses#, except for Type 1 lobbies and entrances and exits to #accessory# parking spaces provided in accordance with the applicable provisions of Section 37-33 (Maximum Width of Certain Uses). #Group parking facilities# located on the #ground floor level# shall be wrapped by #floor area# in accordance with the provisions of paragraph (a) of Section 37-35 (Parking Wrap and Screening Requirements). #Ground floor level street walls# shall be glazed in accordance with the provisions set forth in Section 37-34 (Minimum Transparency Requirements).

For #zoning lots# with a #lot area# of less than 5,000 square feet existing both on [date of adoption] and on the date of application for a building permit, the provisions of this paragraph shall not apply. In lieu thereof, the provisions of paragraph (b) of this Section shall apply.

In #flood zones#, where no transparent materials or #building# entrances or exits are provided on the #ground floor level street wall# below a height of four feet above the level of the adjoining sidewalk for a continuous width of at least 15 feet, visual mitigation elements shall be provided in accordance with Section 135-12 for such blank wall.

# (b) Along #secondary street frontages#

For #buildings#, or portions thereof, with #secondary street frontage#, all #uses# permitted by the underlying district shall be permitted on the #ground floor level#, provided that any #accessory# off-street parking spaces on the #ground floor level# shall be wrapped or screened in accordance with Section 37-35.

The level of the finished floor of such ground floor shall be located not higher than five feet above nor lower than five feet below the as-built level of the adjoining #street#.

#### 135-12 Special Streetscape Provisions for Blank Walls

Where visual mitigation elements are required on a blank wall along the #ground floor level street wall# pursuant to the provisions of Section 135-11 (Ground Floor Use Regulations), at least 75 percent of the linear footage of any such blank wall shall be treated by one or more of the following visual mitigation elements.

# (a) Planting

Where utilized as a visual mitigation element, any combination of perennials, annuals, decorative grasses or shrubs shall be provided in planting beds, raised planting beds or planter boxes in front of the #street wall#. Each foot in width of a planting bed, raised planting bed or planter box, as measured parallel to the #street wall#, shall satisfy one linear foot of frontage mitigation requirement. Such planting bed shall extend to a depth of at least three feet, inclusive of any structure containing the planted material. Any individual planted area shall have a width of at least five feet, and the height of such planting, inclusive of any structure containing the planted materials, shall be at least three foot

Where a blank wall exceeds a #street wall# width of 50 feet, at least 25 percent of such #street wall# width shall be planted in accordance with the provisions of this paragraph.

#### (b) Benches

Where utilized as a visual mitigation element, fixed benches with or without backs shall be provided in front of the #street wall#. Unobstructed access shall be provided between such benches and an adjoining sidewalk or required circulation paths. Each linear foot of bench, as measured parallel to the #street wall#, shall satisfy one linear foot of frontage mitigation requirement. Any individual bench shall have a width of at least five feet, and no more than 20 feet of benches may be used to fulfill such requirement per 50 feet of frontage.

#### (c) Bicycle racks

Where utilized as a visual mitigation element, bicycle racks, sufficient to accommodate at least two bicycles, shall be provided in front of the #street wall#, and oriented so that the bicycles are placed parallel to the #street wall#. Each bicycle rack so provided shall satisfy five linear feet of frontage mitigation requirement. No more than three bicycle racks may be used to fulfill such requirement per 50 feet of frontage.

#### (d) Tables and chairs

Where utilized as a visual mitigation element, fixed tables and chairs shall be provided in front of the #street wall#. Each table shall have a minimum diameter of two feet, and have a minimum of two chairs associated with it. Each table and chair set so provided shall satisfy five linear feet of frontage mitigation requirement.

#### (e) Wall treatment

Where utilized as a visual mitigation element, wall treatment, in the form of permitted #signs#, graphic or sculptural art, rustication, decorative screening or latticework, or living plant material, shall be provided along the #street wall#. Each linear foot of wall treatment shall constitute one linear foot of frontage mitigation requirement. Such wall treatment shall extend to a height of at least 10 feet, as measured from the level of the adjoining sidewalk or grade, and have a minimum width of 10 feet, as measured parallel to the #street wall#.

All visual mitigation elements shall be provided on the #zoning lot#, except where such elements are permitted within the #street# under other applicable laws or regulations.

#### 135-13

#### Physical Culture or Health Establishments

Within the #Special Bay Street Corridor District#, a #physical culture or health establishment# shall be permitted as-of-right in #Commercial Districts#. For the purposes of applying the underlying regulations to such #use#, a #physical culture or health establishment# shall be considered a Use Group 9 #use# and shall be within parking requirement category B.

#### 135-14 Modification of Supplemental Use Provisions

In Subdistricts A, B and C, the underlying provisions of Section 32-421 (Limitation on floors occupied by commercial uses) shall be modified as follows:

- (a) For #mixed buildings#, offices, as listed in Use Group 6B, shall be permitted on the lowest two #stories# of a #building#, provided that no access exists between such offices and any #residential uses#: and
- (b) For #commercial buildings#, the provisions restricting the location of #uses# listed in Use Group 6A, 6B, 6C, 6F, 7, 8, 9 or 14 to two #stories#, shall not apply.

#### <u>135-15</u>

# **Enlargement of Certain Non-conforming Uses**

For #zoning lots# containing alcoholic beverage manufacturing establishments, or breweries, as listed in Use Group 18, the provisions of Section 52-40 (ENLARGEMENTS OR EXTENSIONS) shall be modified to permit an #enlargement# or #extension# of such #use# after [date of adoption], provided that:

- (a) the performance standards for M1 Districts set forth in Section 42-20, inclusive, shall apply to the #enlarged# or #extended# portion;
- (b) the #enlarged# or #extended# area does not exceed 15,000 square feet;
- (c) such #enlargement# or #extension# is located within a #completely enclosed building#; and
- all construction has been completed prior to [15 years after date of adoption].

#### 135-20

# SPECIAL BULK REGULATIONS

The underlying #floor area#, #yard#, #street wall# location and height and setback regulations are modified by the provisions of this Section.

#### 135-21

#### **Special Floor Area Regulations**

The underlying #floor area# regulations are modified by the provisions of this Section. For the purpose of this Section, defined terms include those set forth in Sections 12-10 and 23-911.

Table 1 below sets forth the maximum #floor area ratio# of a #zoning lot# for each Subdistrict. Column 1 sets forth the maximum #floor area ratio# for #commercial uses# other than offices, as listed in Use Group 6B, and Column 2 sets forth the maximum #floor area ratio# for offices. Column 3 sets forth the maximum #floor area ratio# for #residences#, other than #MIH sites# and #affordable independent residences for seniors#, that are subject to the provisions of paragraph (d)(4)(i) or (d) (4)(iii) of Section 23-154 (Inclusionary Housing). Column 4 sets forth the maximum #residential floor area ratio# for #MIH sites# where either #affordable floor area# is provided in accordance with the provisions of paragraphs (d)(3)(i) through (d)(3)(iv) or paragraph (d)(5) of Section 23-154, or where a contribution to the #affordable housing fund# is made in accordance with paragraph (d)(3)(v) of such Section. Column 4 also sets forth the maximum #floor area ratio# for #community facility uses#, other than #long-term care facilities#. Column 5 sets forth the maximum #floor area ratio# for #zoning lots# containing #affordable independent residences for seniors# or #longterm care facilities#.

For #zoning lots# with #buildings# containing multiple #uses# or for #zoning lots# with multiple #buildings# containing different #uses#, the maximum #floor area ratio# for each #use# shall be as set forth in the table, and the maximum #floor area ratio# for the #zoning lot# shall not exceed the greatest #floor area ratio# permitted for any such #use# on the #zoning lot#.

<u>Table 1</u> <u>Maximum #floor area ratio#</u>

	Column 1	Column 2	Column 3	Column 4	Column 5
Subdistrict	For #commercial uses# other than offices	<u>For</u> <u>offices</u>	For #residences# other than #MIH sites# and #affordable independent residences for seniors#	sites# and	For #affordable independent residences for seniors# or #long- term care facilities#
<u>A</u>	2.0	4.60	4.00	4.60	5.01
<u>B</u>	<u>2.0</u>	<u>3.60</u>	<u>3.00</u>	<u>3.60</u>	<u>3.90</u>
<u>C</u>	<u>2.0</u>	3.00	<u>2.50</u>	<u>3.00</u>	<u>3.25</u>
$\underline{\mathbf{D}}$	<u>2.0</u>	2.00	2.50	<u>3.00</u>	<u>3.25</u>
E	<u>2.0</u>	2.00	2.00	2.20	2.20

#### 135-22

#### Special Lot Coverage Regulations

The underlying #lot coverage# regulations are modified by the provisions of this Section.

The maximum #residential lot coverage# for interior lots# or #through lots# shall be 65 percent, and the maximum #residential lot coverage# for #corner lots# shall be 100 percent.

#### 135-23

# **Special Yard Regulations**

The underlying #yard# regulations are modified by the provisions of this Section.

In Subdistrict A, no #rear yard# or #rear yard equivalent# need be provided for #commercial buildings#, #community facility buildings#, or the portion of a #mixed building# containing #commercial# or #community facility uses#.

#### 135-24

# **Special Street Wall Location Regulations**

The underlying #street wall# location provisions are modified by the provisions of this Section.

(a) Along Bay Street

Along Bay Street and along #streets# within 50 feet of their intersection with Bay Street, the following #street wall# regulations shall apply:

- (1) At least 70 percent of the #aggregate width of street walls# of a #building# shall be located within eight feet of the #street line#, and shall rise without setback up to at least the minimum base height specified in Section 135-25 (Special Height and Setback Regulations), or the height of the #building#, whichever is less. Pursuant to Section 135-31 (Special Visual Corridor Requirements), required visual corridors shall be considered #streets#.
- For #developments# or horizontal #enlargements# of #buildings# within the #flood zone#, or portions thereof, where no transparent materials are provided on the #ground floor level street wall# below a height of four feet above the level of the adjoining sidewalk pursuant to the provisions of Section 135-11 (Ground Floor Use Regulations) and Section 37-34 (Minimum Transparency Requirements) for a continuous distance of more than 25 feet, such #street wall# shall be located at least three feet beyond the #street line#. Such #street wall# shall not be located beyond five feet of the #street line#, except as permitted pursuant to Section 64-333 (Street wall location in certain districts). Such #street wall# shall provide visual mitigation elements in accordance with the provisions of Section 135-12 (Special Streetscape Provisions for Blank Walls), and any area between the #street wall# and the sidewalk that does not contain any planting material pursuant to the provisions of paragraph (a) of Section 135-12 shall be improved to Department of Transportation standards for sidewalks.
- (3) A minimum of 20 percent of the surface area of such #street walls# above the level of the first #story# shall be recessed a minimum of three feet. In addition, up to 30 percent of such #street wall# may be recessed at any level, provided that any recesses deeper than 10 feet are located within an #outer court#. Furthermore, no recesses greater than three feet shall be permitted within 30 feet of the intersection of two #street lines#.

# (b) Along Van Duzer Street

Along Van Duzer Street, and along #streets# within 50 feet of their intersection with Van Duzer Street, the underlying #street wall# location regulations shall apply.

(c) Along all other #streets#

Along all #streets# that are not subject to paragraphs (a) or (b) of this Section, at least 50 percent of the #aggregate width of street walls# shall be located within 15 feet of the #street line#. The remaining #aggregate width of street walls# may be recessed beyond 15 feet of the #street line#, provided that any such recesses deeper than 10 feet are located within an #outer court#. Where the #street wall# of a #building#, or an individual segment thereof, exceeds the maximum base height established in Section 135-25, such #street wall# shall rise without setback to at least the minimum base height specified in Section 135-25.

The underlying allowances for #street wall# articulation, set forth in paragraph (d) of Section 23-661 or paragraph (e) of Section 35-651, as applicable, shall be permitted to project or recess beyond the #street wall# locations established in paragraphs (a), (b), or (c) of this Section.

#### 135-25

#### Special Height and Setback Regulations

The underlying height and setback provisions are modified by the provisions of this Section.

Pursuant to Section 135-31 (Special Visual Corridor Requirements), required visual corridors shall be considered #streets#. Such visual corridors shall be considered #wide streets# for the purposes of applying the height and setback regulations of this Section.

(a) Base heights and maximum #building# heights

Table 1 below sets forth the minimum and maximum base height, the maximum transition height, where applicable, the maximum height of a #building or other structure#, and the maximum number of #stories# for #buildings# in the #Special Bay Street Corridor District#.

In all Subdistricts, a setback is required for all portions of #buildings or other structures# that exceed the maximum base height specified for the Subdistrict, and shall be provided in accordance with paragraph (b) of this Section.

In Subdistrict A and B1, any portion of a #building# located above the maximum transition height, and in Subdistrict B2 and C, any portion of a #building located above the maximum base height, shall be subject to the maximum #street wall# width restrictions set forth in paragraph (c) of this Section.

Table 1
Maximum Base Heights and Maximum #Building# Heights

Subdistrict	Minimum Base Height (in feet)		Maximum Transition Height (in feet)	Maximum Height of #Buildings or Other Structures# in Certain Locations (in feet)	Maximum Number of #Stories#
<u>A</u>	<u>40</u>	<u>65</u>	<u>85</u>	<u>145</u>	<u>14</u>
<u>B1</u>	<u>40</u>	<u>65</u>	<u>85</u>	<u>125</u>	<u>12</u>
<u>B2</u>	<u>40</u>	<u>65</u>	<u>N/A</u>	<u>125</u>	<u>12</u>
$\underline{\mathbf{C}}$	<u>40</u>	<u>65</u>	<u>N/A</u>	<u>85</u>	<u>8</u>
$\underline{\mathbf{D}}$	<u>40</u>	<u>65</u>	<u>N/A</u>	<u>75</u>	7
<u>E</u>	<u>30</u>	<u>45</u>	N/A	<u>55</u>	<u>5</u>

# (b) Required setbacks

At a height not lower than the minimum base height or higher than the maximum base height specified for the subdistrict in Table 1 in paragraph (a) of this Section, a setback with a depth of at least 15 feet shall be provided from any #street wall# fronting on a #narrow street#, and a setback with a depth of at least 10 feet shall be provided from any #street wall# fronting on a #wide street#.

In addition, the underlying provisions of paragraphs (c)(2) through (c)(4) of Section 23-662 (Maximum height of buildings and setback regulations) shall apply to such setbacks.

(c) Maximum #street wall# width in Subdistricts A, B and C

In Subdistricts A, B and C, the maximum #building# height set forth in Table 1 in paragraph (a) of this Section shall only be permitted within 100 feet of #streets# intersecting Bay Street. In addition, in Subdistrict B2, such maximum #building# height shall be permitted beyond 100 feet of #streets# intersecting Bay Street, provided that the maximum #street wall# width above the maximum base height does not exceed 100 feet.

In all such Subdistricts, at least 60 feet of separation shall exist between any portions of #buildings# located above such maximum transition height, or maximum base height, as applicable.

#### (d) Dormer provisions

The underlying dormer provisions of paragraph (c) of Section 23-621 shall apply, except that no dormer shall be permitted above a height of 85 feet, or above the maximum height of the #building or other structure# permitted in paragraph (a) of this Section, whichever is less.

#### **135-30**

#### SPECIAL PUBLIC ACCESS AREA REGULATIONS

## 135 - 31

# **Special Visual Corridor Requirements**

Within the Special Bay Street Corridor District, visual corridors shall be provided east of Bay Street, prolonging Swan Street, Clinton Street, Grant Street and Baltic Street, as shown on Map 2 in the Appendix to this Chapter. The location of the visual corridor prolonging Grant Street may be located anywhere within the flexible location designated on Map 2.

Such visual corridors shall be a minimum of 60 feet wide and shall be improved to minimum Department of Transportation (DOT) standards for public #streets#.

The boundaries of visual corridors shall be considered #street lines# for the purposes of applying the #use#, #bulk# and parking provisions of this Resolution, except that such portion of the #zoning lot#:

- (a) shall continue to generate #floor area#;
- (b) may be included for the purposes of calculating #lot coverage#; and
- (c) shall be permitted to accommodate open, unscreened, tandem (one behind the other) #accessory# off-street parking spaces provided that any such parking spaces are provided in accordance with DOT standards for on-street parking.

#### 135-40

#### SPECIAL PARKING AND LOADING REGULATIONS

The underlying parking provisions are modified by the provisions of this Section.

#### 135-41

#### Commercial Parking Requirements

In #mixed buildings#, the underlying parking requirements shall apply, except that for the purposes of determining the parking requirement for #commercial uses# other than offices, as listed in Use Group 6B, the equivalent of 0.5 #floor area ratio#, or the amount of non-office #commercial floor area# in the #building#, whichever is less, may be deducted from the #floor area# used to determine such #commercial# parking calculation.

#### 135-42

# Residential Parking Waivers

The underlying #residential# parking waivers shall only apply to #zoning lots# existing both on [date of adoption] and on the date of application for a building permit.

#### 135-43

#### **Location of Parking Spaces**

All #accessory# off-street parking spaces may be provided within #public parking garages#. Such spaces may also be provided within parking facilities on #zoning lots# other than the same #zoning lot# as the #use# to which they are #accessory#, provided:

- (a) such parking facilities are located either:
  - (1) within the #Special Bay Street Corridor District#; or
  - (2) outside the #Special Bay Street Corridor District#, subject to the underlying provisions for off-site parking spaces set forth in Sections 25-52 (Off-site Spaces for Residences), 25-53 (Off-site Spaces for Permitted Non-residential Uses), 36-42 (Off-site Spaces for Residences) or 36-43 (Off-site Spaces for Commercial or Community Facility Uses), as applicable;
- (b) each off-street parking space within such facility is counted only once in meeting the parking requirements for a specific #zoning lot#; and
- (c) in no event shall the number of #accessory# parking spaces within such facility exceed that permitted in accordance with the underlying regulations.

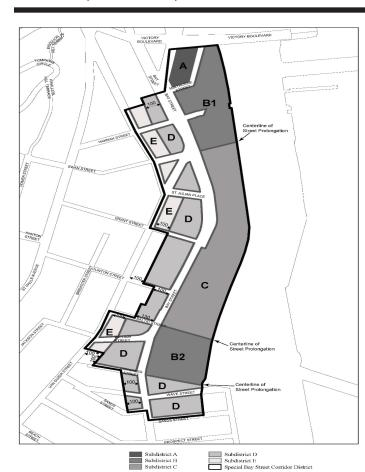
#### <u> 135-44</u>

#### **Location of Curb Cuts**

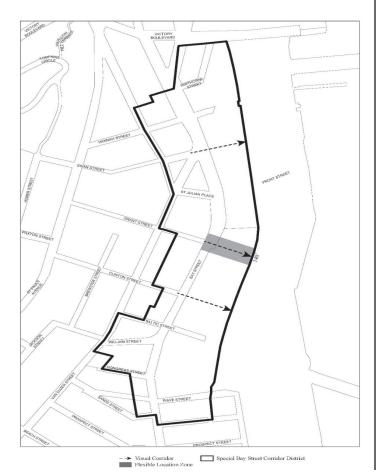
For #zoning lots# existing on [date of adoption] with frontage along Bay Street and along another #street# frontage, no curb cut accessing off-street parking spaces or loading spaces shall be permitted along Bay Street.

#### Appendix A - Special Bay Street Corridor District

# Map 1 - Special Bay Street Corridor District and Subdistricts



Map 2 - Location of visual corridors



APPENDIX F Inclusionary Housing Designated Areas and Mandatory Inclusionary Housing Areas

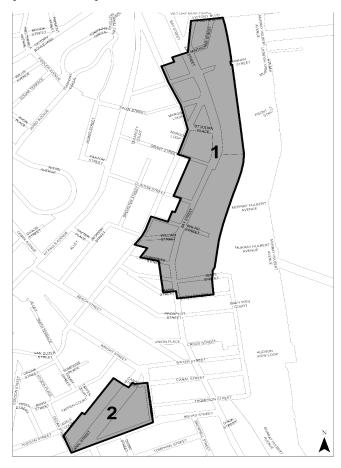
Zoning Map	Community District	Maps of Inclusionary Housing Designated Areas	Maps of Mandatory Inclusionary Housing Areas
1d	Bronx CD 7	Map 1	

21c	Staten Island CD 1		Map 1
<u>21c</u>	Staten Island CD 1		<u>Map 2</u>
22a	Brooklyn CD 7	Map 2	

# STATEN ISLAND

# Staten Island Community District 1

Map 2 - (date of adoption)



Mandatory Inclusionary Housing Area
Area 1 – [Date of adoption] Mill Program Option 1. Option 2, Deep Affordability Option and Workforce Option
see Sections 23-154 (d)(3), 135-043, and 135-21
Area 2 – [Date of adoption] Mill Program Option 1. Option 2, Deep Affordability Option and Workforce Option
see Section 23-154 (d)(3)

## Portion of Community District 1, Staten Island

No. 13

CD 1 N 190114(A) ZRR IN THE MATTER OF an application submitted by New York City Department of City Planning, pursuant to Section 201 of the New York City Charter, for an amendment of the Zoning Resolution of the City of New York establishing the Special Bay Street Corridor District (Article XIII, Chapter 5), modifying height and bulk regulations in the Special Stapleton Waterfront District (Article XI, Chapter 6), modifying

APPENDIX F for the purpose of establishing a Mandatory Inclusionary Housing area, and modifying related Sections.

Matter <u>underlined</u> is new, to be added;

Matter struck out is to be deleted;

Matter within # # is defined in Section 12-10;

\* \* \* indicates where unchanged text appears in the Zoning Resolution.

#### ARTICLE I GENERAL PROVISIONS

#### Chapter 1

Title, Establishment of Controls and Interpretation of Regulations

\* \* \*

#### 11-122

## Districts established

Establishment of the Special Bay Ridge District

In order to carry out the special purposes of this Resolution as set forth in Article XI, Chapter 4, the #Special Bay Ridge District# is hereby established

Establishment of the Special Bay Street Corridor District

In order to carry out the special purposes of this Resolution as set forth in Article XIII, Chapter 5, the #Special Bay Street Corridor District# is hereby established.

Establishment of the Special City Island District

\* \* \*

#### Chapter 2

#### Construction of Language and Definitions

\* \* \*

#### 12-10 DEFINITIONS

\* \*

Special Bay Ridge District

The "Special Bay Ridge District" is a Special Purpose District designated by the letters "BR" in which special regulations set forth in Article XI, Chapter 4, apply.

Special Bay Street Corridor District

The "Special Bay Street Corridor District" is a Special Purpose District designated by the letters "BSC" in which special regulations set forth in Article XIII, Chapter 5, apply.

Special City Island District

Chapter 4

**Sidewalk Cafe Regulations** 

14-44 Special Zoning Districts Where Certain Sidewalk Cafes Are Permitted

Staten Island #Enclosed #Unenclosed Sidewalk Sidewalk Cafe# Cafe# **Bay Street Corridor District** Yes Yes South Richmond Development Yes Yes District St. George District Yes Yes Stapleton Waterfront District Yes Yes

# ARTICLE II

# RESIDENCE DISTRICT REGULATIONS

# Chapter 3

Residential Bulk Regulations in Residence Districts

#### 23-011

# **Quality Housing Program**

\* \* \*

(d) In the districts indicated without a letter suffix, the optional Quality Housing #bulk# regulations permitted as an alternative pursuant to paragraph (b) of this Section, shall not apply to:

· ·

Special Purpose Districts

However, such optional Quality Housing #bulk# regulations are permitted as an alternative to apply in the following Special Purpose Districts:

#Special 125th Street District#; #Special Bay Street Corridor District#; #Special Downtown Brooklyn District#;

4 4

#### 23-03

# Street Tree Planting in Residence Districts

R1 R2 R3 R4 R5 R6 R7 R8 R9 R10

In all districts, as indicated, the following shall provide #street# trees in accordance with Section 26-41 (Street Tree Planting):

\* \* \*

(b) #enlargements# of #single-# or #two-family residences# by 20 percent or more within the following special purpose districts:

#Special Bay Ridge District#;

#Special Bay Street Corridor District#;

#Special Clinton District#;

\* \*

# ARTICLE III

#### COMMERCIAL DISTRICT REGULATIONS

#### Chapter 3

Bulk Regulations for Commercial or Community Facility Buildings in Commercial Districts

\* \* \*

#### 33-03

# Street Tree Planting in Commercial Districts

C1 C2 C3 C4 C5 C6 C7 C8

In all districts, as indicated, the following shall provide #street# trees in accordance with Section 26-41 (Street Tree Planting):

\* \* \*

(b) #enlargements# of #single-# or #two-family residences# by 20 percent or more within the following special purpose districts:

#Special Bay Ridge District#;

#Special Bay Street Corridor District#;

#Special Clinton District#;

SPECIAL PURPOSE DISTRICTS

# ARTICLE XI

#### Chapter 6

Special Stapleton Waterfront District

\* \* \*

#### 116-20

SPECIAL BULK REGULATIONS FOR SUBAREAS A, B AND C, THE ESPLANADE, PIER PLACE AND THE COVE

\* \* \*

# 116-22 Maximum Floor Area Ratio

The maximum #floor area ratio# for all #uses# shall be 2.0.

However, for #zoning lots# in Subareas A and B1, up to a total of 100,000 square feet of floor space, within a #school# shall be exempt from the definition of #floor area#. #Zoning lots# within Subarea A and B1 that are contiguous or would be contiguous but for their separation by a #street#, may be considered one #zoning lot# for the purpose of applying these special #floor area# regulations.

#### 116-23

#### Special Height and Setback Regulations

The special height and setback regulations set forth in this Section shall apply.

\* \* \*

#### 116-232

#### Street wall location

Within the #Special Stapleton Waterfront District#, the #street wall# location regulations shall be modified as follows:

#### (a) Subareas A and B1

In Subareas A and B1, the underlying #street wall# location regulations shall apply, except that the provisions of paragraph (a)(1) of Section 35-651 (Street wall location) shall be modified to require that at least 70 percent of the #aggregate width of street wall# be located within 15 feet of the #street line# and extend to the minimum base heights specified in Section 116-233 (Height and setback), or the height of the #building#, whichever is less.

#### (b) Subareas B2 through B5 and C

In Subareas B <u>B2 through B5</u> and C, the underlying #street wall# location regulations of a C4-2A District or an R6B District, as applicable, shall be modified as set forth in this Section. Map 3 (Mandatory Front Building Wall Lines) in Appendix A of this Chapter, specifies locations in Subareas B <u>B2 through B5</u> and C where #mandatory front building wall# requirements apply as follows:

- (a)(1) Type 1: Front #building# walls shall be coincident with and extend along the entire length of the #mandatory front building wall line#, except, to allow articulation at the intersection of two such lines, the front #building# wall may be located anywhere within 15 feet of their point of intersection.
- (b)(2) Type 2: Front #building# walls shall be located within eight feet of and extend along at least 70 percent of the length of the #mandatory front building wall line#. For phased #development#, this requirement may be satisfied by more than one #building#, provided that upon completion 70 percent of the length of the #mandatory front building wall line# is occupied by such front #building# walls.
- (e)(3) Wherever Map 3 does not indicate a #mandatory front building wall line#, the underlying #street wall# location rules shall apply.

If more than one #building# is #developed# in Subareas B1, B2, B3 or B4, the first #building# shall be located along a Type 1 #mandatory front building wall line#. Subsequent #buildings# shall locate along a Type 2 #mandatory front building wall line# until 70 percent of the length of the #mandatory front building wall line# is occupied.

# [MOVED HEIGHT AND SETBACK PROVISIONS TO 116-233]

All #mandatory front building walls# shall rise without setback to a maximum height of 40 feet the minimum base height specified in Section 116-233, or the height of the #building#, whichever is less. A #building# may exceed a height of 40 feet, up to the maximum #building# height specified in Section 116-233, if a setback is provided at a minimum height of 35 feet. Such setback shall have a minimum depth of 10 feet and shall be measured from the front #building# wall. Recesses shall be permitted on the ground floor where required to provide access to the #building#. Above the ground floor, up to 30 percent of the aggregate width of the front #building# wall may be recessed.

However, in Subarea B2, the #mandatory front building wall# may rise without setback to the permitted maximum height of the #building#.

#### 116-233

## Maximum building height Height and setback

Within the #Special Stapleton Waterfront District#, the underlying height and setback regulations shall be modified as follows:

#### (a) Subareas A and B1

(1) Base heights and maximum #building# heights

The table below sets forth the minimum and maximum base height, the maximum transition height, the maximum height of a #building or other structure#, and the maximum

number of #stories# for #buildings# in Subareas A and B1. The maximum #building# height set forth in the table shall only be permitted in locations where the maximum #street wall# width of a #building# above the transition height, or, where applicable, the maximum base height, does not exceed 100 feet. At least 60 feet of separation shall exist between any portions of #buildings# located above such maximum transition height, or maximum base height, as applicable.

A setback is required for all portions of #buildings or other structures# that exceed the maximum base height specified for the Subarea, and shall be provided in accordance with paragraph (a)(2) of this Section.

# Maximum Base Heights and Maximum #Building# Heights for Subareas A and B1

E	finimum Base leight in feet)	Maximum Base Height (in feet)	Maximum Transition Height (in feet)	Maximum Height of #Buildings or Other Structures# in Certain Locations (in feet)	Maximum Number of #Stories#
4	0	<u>65</u>	<u>85</u>	125	<u>12</u>

#### (2) Required setbacks

At a height not lower than the minimum base height, or higher than the maximum base height specified for the Subarea in the table in paragraph (a)(1) of this Section, a setback with a depth of at least 10 feet shall be provided from the front #building# wall.

In addition, the underlying provisions of paragraphs (c) (2) through (c)(4) of Section 23-662 (Maximum height of buildings and setback regulations) shall apply to such setbacks.

# (3) Dormer provisions

The underlying dormer provisions of paragraph (c) of Section 23-621 (Permitted obstructions in certain districts) shall apply, except that no dormer shall be permitted above a height of 85 feet, or above the maximum height of the #building or other structure# permitted in paragraph (a) of this Section, whichever is lower.

#### (b) Subarea B2

Within Subarea B2, the maximum height of a #building or other structure# shall not exceed 60 feet.

# (c) Subareas B3 through B5 and Subarea C

In Subareas B3 through B5 and Subarea C the minimum base height shall be 35 feet and the maximum base height shall be 40 feet. At a height not lower than the minimum base height or higher than the maximum base height, a setback with a depth of at least 10 feet shall be provided, as measured from the front #building# wall.

In Subareas A, B and C, the The maximum height of a #building or other structure# outside of Subarea B2 shall not exceed 50 feet. However, where the ground floor level of a #building# provides a #qualifying ground floor# in accordance with the supplemental provisions set forth in paragraph (b)(2) of Section 35-652 (Maximum height of buildings and setback regulations), the maximum height of a #building or other structure# may be increased to 55 feet.

Within Subarea B2, the maximum height of a #building or other structure# shall not exceed 60 feet.

# Appendix A Stapleton Waterfront District Plan

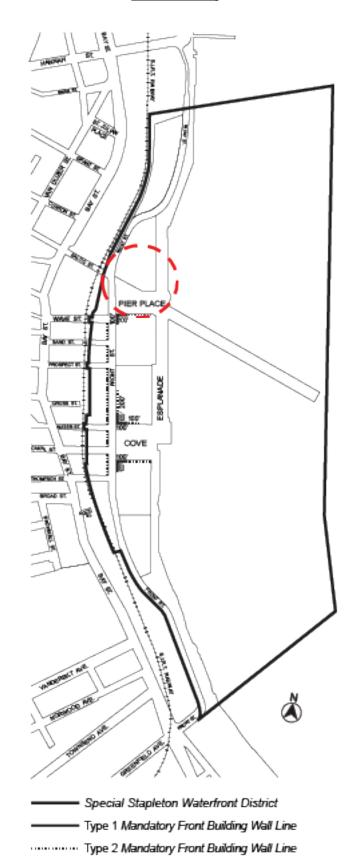
Map 3 - Mandatory Front Building Wall Lines

\* \* \*

# [EXISTING MAP] COVE Special Stapleton Waterfront District Type 1 Mandatory Front Building Wall Line

...... Type 2 Mandatory Front Building Wall Line

# [PROPOSED MAP]



ARTICLE XIII
SPECIAL PURPOSE DISTRICTS

#### <u>Chapter 5</u> Special Bay Street Corridor District

#### 135-00 **GENERAL PURPOSES**

The "Special Bay Street Corridor District" established in this Resolution is designed to promote and protect public health, safety and general welfare. These general goals include, among others, the following specific

- to encourage well-designed buildings that complement the (a) built character of the St. George, Stapleton and Tompkinsville neighborhoods;
- to achieve a harmonious visual and functional relationship with the adjacent neighborhoods;
- to maintain and reestablish physical and visual public access to the Stapleton neighborhood and to the waterfront;
- to enhance neighborhood economic diversity by broadening the range of housing choices for residents at varied incomes;
- to provide flexibility to attract new commercial and retail uses and support the existing businesses that define the area;
- to create a livable community combining housing, retail and other uses throughout the district;
- to create a walkable, urban streetscape environment through a mix of ground floor uses that connect the town centers of St.George and Stapleton;
- to create a lively and attractive built environment that will (h) provide daily amenities and services for the use and enjoyment of area residents, workers and visitors;
- to provide flexibility of architectural design within limits established to assure adequate access of light and air to the street, and thus to encourage more attractive and economic building forms; and
- to promote the most desirable use of land in accordance with a well-considered plan and thus conserve the value of land and buildings, and thereby protect the City's tax revenues.

#### 135-01 **General Provisions**

The provisions of this Chapter shall apply within the #Special Bay Street Corridor District#. The regulations of all other Chapters of this Resolution are applicable, except as superseded, supplemented or modified by the provisions of this Chapter. In the event of a conflict between the provisions of this Chapter and other regulations of this Resolution, the provisions of this Chapter shall control.

# District Plan and Maps

District maps are located in Appendix A of this Chapter and are hereby incorporated and made an integral part of this Resolution. They are incorporated for the purpose of specifying locations where special regulations and requirements, as set forth in the text of this Chapter, apply.

 $\frac{Map\ 1}{Map\ 2} - \frac{Special\ Bay\ Street\ Corridor\ District\ and\ Subdistricts}{Map\ 2} - \frac{Location\ of\ Visual\ Corridors}{Location\ of\ Visual\ Corridors}$ 

#### 135-03 Subdistricts

In order to carry out the purposes and provisions of this Chapter, five subdistricts are established, as follows:

Subdistrict A

Subdistrict B Subdistrict C

<u>Subdistrict D</u> Subdistrict E

In Subdistrict B, subareas are established as follows:

Subarea B1 Subarea B2

The location and boundaries of these subdistricts are shown on Map 1 (Special Bay Street Corridor District and Subdistricts) in Appendix A of this Chapter.

# 135-04

Applicability

# 135-041

# **Applicability of Article I, Chapter 2**

The definition of "lower density growth management area" in Section 12-10 shall exclude all districts within the #Special Bay Street Corridor District#.

#### Applicability of the Quality Housing Program

Any #building# containing #residences#, #long-term care facilities# or philanthropic or non-profit institutions with sleeping accommodations that is constructed in accordance with the #bulk# regulations of this Chapter shall be considered a #Quality Housing building#, and shall comply with the provisions of Article II, Chapter 8.

#### 135-043

#### Applicability of the Inclusionary Housing Program

For the purposes of applying the Inclusionary Housing Program set forth in Section 23-90, the #Special Bay Street Corridor District# shall be a #Mandatory Inclusionary Housing area#.

#### 135-044

# Applicability of Article VI, Chapter 4

Notwithstanding the general provisions of Section 135-01, in #flood zones#, in the event of a conflict between the provisions of this Chapter and the provisions of Article VI, Chapter 4 (Special Regulations Applying in Flood Hazard Areas), the provisions of Article VI, Chapter 4 shall control.

#### Applicability of this Chapter to certain zoning lots in Subdistrict D

For #zoning lots# in Subdistrict D containing a Use Group 16 or 17 #use# operated in support of a public service or transportation facility and existing on [date of adoption], the provisions of this Chapter shall not apply. In lieu thereof, the provisions of an M1-1 District shall apply.

#### 135-10 SPECIAL USE REGULATIONS

The underlying #use# regulations are modified by the provisions of this Section, inclusive.

#### 135 - 11

# Ground Floor Use Regulations

For the purposes of applying to this Chapter the special #ground floor level# streetscape provisions set forth in Section 37-30, any portion of a #ground floor level street# frontage along Bay Street, as well as any #street# frontage within 50 feet of Bay Street, shall be considered a #primary street frontage#. A #ground floor level street# frontage along any other #street# shall be considered a #secondary street frontage#. For the purposes of this Section, inclusive, defined terms shall include those in Sections 12-10 and 37-311.

The provisions of this Section shall apply to #developments# or #ground floor level enlargements#.

Along #primary street frontages#

For #buildings#, or portions thereof, with #primary street frontage#, #uses# on the #ground floor level#, to the minimum depth set forth in Section 37-32 (Ground Floor Depth Requirements for Certain Uses), shall be limited to non-#residential uses#, except for Type 1 lobbies and entrances and exits to #accessory# parking spaces provided in accordance with the applicable provisions of Section 37-33 (Maximum Width of Certain Uses). #Group parking facilities# located on the #ground floor level# shall be wrapped by #floor area# in accordance with the provisions of paragraph (a) of Section 37-35 (Parking Wrap and Screening Requirements). #Ground floor level street walls# shall be glazed in accordance with the provisions set forth in Section 37-34 (Minimum Transparency Requirements)

For #zoning lots# with a #lot area# of less than 5,000 square feet existing both on [date of adoption] and on the date of application for a building permit, the provisions of this paragraph (a) shall not apply. In lieu thereof, the provisions of paragraph (b) of this Section shall apply.

In #flood zones#, where no transparent materials or #building# entrances or exits are provided on the #ground floor level street wall# below a height of four feet above the level of the adjoining sidewalk for a continuous width of at least 15 feet, visual mitigation elements shall be provided in accordance with Section 135-12 for such blank wall.

Along #secondary street frontages#

For #buildings#, or portions thereof, with #secondary street frontage#, all #uses# permitted by the underlying district shall be permitted on the #ground floor level#, provided that any #accessory# off-street parking spaces on the #ground floor level# shall be wrapped or screened in accordance with Section 37-35.

The level of the finished floor of such ground floor shall be located not higher than five feet above nor lower than five feet below the as-built level of the adjoining #street#.

#### 135-12 Special Streetscape Provisions for Blank Walls

Where visual mitigation elements are required on a blank wall along the #ground floor level street wall# pursuant to the provisions of Section 135-11 (Ground Floor Use Regulations), at least 75 percent of the linear footage of any such blank wall shall be treated by one or more of the following visual mitigation elements:

#### (a) Planting

Where utilized as a visual mitigation element, any combination of perennials, annuals, decorative grasses or shrubs shall be provided in planting beds, raised planting beds or planter boxes in front of the #street wall#. Each foot in width of a planting bed, raised planting bed or planter box, as measured parallel to the #street wall#, shall satisfy one linear foot of frontage mitigation requirement. Such planting bed shall extend to a depth of at least three feet, inclusive of any structure containing the planted material. Any individual planted area shall have a width of at least five feet, and the height of such planting, inclusive of any structure containing the planted materials, shall be at least three feet.

Where a blank wall exceeds a #street wall# width of 50 feet, at least 25 percent of such #street wall# width shall be planted in accordance with the provisions of this paragraph.

#### (b) Benches

Where utilized as a visual mitigation element, fixed benches with or without backs shall be provided in front of the #street wall#. Unobstructed access shall be provided between such benches and an adjoining sidewalk or required circulation paths. Each linear foot of bench, as measured parallel to the #street wall#, shall satisfy one linear foot of frontage mitigation requirement. Any individual bench shall have a width of at least five feet, and no more than 20 feet of benches may be used to fulfill such requirement per 50 feet of frontage.

#### (c) Bicycle racks

Where utilized as a visual mitigation element, bicycle racks, sufficient to accommodate at least two bicycles, shall be provided in front of the #street wall#, and oriented so that the bicycles are placed parallel to the #street wall#. Each bicycle rack so provided shall satisfy five linear feet of frontage mitigation requirement. No more than three bicycle racks may be used to fulfill such requirement per 50 feet of frontage.

#### (d) Tables and chairs

Where utilized as a visual mitigation element, fixed tables and chairs shall be provided in front of the #street wall#. Each table shall have a minimum diameter of two feet, and have a minimum of two chairs associated with it. Each table and chair set so provided shall satisfy five linear feet of frontage mitigation requirement.

## (e) Wall treatment

Where utilized as a visual mitigation element, wall treatment, in the form of permitted #signs#, graphic or sculptural art, rustication, decorative screening or latticework, or living plant material, shall be provided along the #street wall#. Each linear foot of wall treatment shall constitute one linear foot of frontage mitigation requirement. Such wall treatment shall extend to a height of at least 10 feet, as measured from the level of the adjoining sidewalk or grade, and have a minimum width of 10 feet, as measured parallel to the #street wall#.

All visual mitigation elements shall be provided on the #zoning lot#, except where such elements are permitted within the #street# under other applicable laws or regulations.

# 135-13

#### Physical Culture or Health Establishments

Within the #Special Bay Street Corridor District#, a #physical culture or health establishment# shall be permitted as-of-right in #Commercial Districts#. For the purposes of applying the underlying regulations to such #use#, a #physical culture or health establishment# shall be considered a Use Group 9 #use# and shall be within parking requirement category PRC-B.

#### 135-14 Breweries

Within the #Special Bay Street Corridor District#, breweries, as listed in Use Group 18 A, shall be permitted in Commercial Districts provided that:

- (a) the size of such brewery does not exceed 30,000 square feet; and
- (b) any brewery #developed# or #enlarged# after [date of adoption] shall contain an #accessory# eating or drinking establishment.

For the purposes of applying the underlying regulations, such brewery shall be considered a Use Group 11A #use# and shall be within

parking requirement category PRC-F. The performance standards for an M1 District set forth in Section 42-20, inclusive, shall apply to such breweries.

#### 135-15 Modification of Supplemental Use Provisions

In Subdistricts A, B and C, the underlying provisions of Section 32-421 (Limitation on floors occupied by commercial uses) shall be modified as follows:

- (a) For #mixed buildings#, offices, as listed in Use Group 6B, shall be permitted on the lowest two #stories# of a #building#, provided that no access exists between such offices and any #residential uses#:
- (b) For #commercial buildings#, the provisions restricting the location of #uses# listed in Use Group 6A, 6B, 6C, 6F, 7, 8, 9 or 14 to two #stories#, shall not apply; and
- (c) Any brewery #developed# or #enlarged# in accordance with the provisions of Section 135-14, shall be subject to the provisions of Section 32-421.

#### 135-20 SPECIAL BULK REGULATIONS

The underlying #floor area#, #yard#, #street wall# location and height and setback regulations are modified by the provisions of this Section.

#### 135-21 Special Floor Area Regulations

The underlying #floor area# regulations are modified by the provisions of this Section. For the purpose of this Section, defined terms include those set forth in Sections 12-10 and 23-911.

The table below sets forth the maximum #floor area ratio# of a #zoning lot# for each Subdistrict. Column 1 sets forth the maximum #floor area ratio# for #commercial uses# other than offices, as listed in Use Group 6B, and Column 2 sets forth the maximum #floor area ratio# for offices. Column 3 sets forth the maximum #floor area ratio# for #residences#, other than #MIH sites# and #affordable independent residences for seniors#, that are subject to the provisions of paragraph (d)(4)(i) or (d)(4)(iii) of Section 23-154 (Inclusionary Housing). Column 4 sets forth the maximum #residential floor area ratio# for #MIH sites# where either #affordable floor area# is provided in accordance with the provisions of paragraphs (d)(3)(i) through (d)(3)(iv) or paragraph (d)(5) of Section 23-154, or where a contribution to the #affordable housing fund# is made in accordance with paragraph (d)(3)(v) of such Section. Column 4 also sets forth the maximum #floor area ratio# for #community facility uses#, other than #long-term care facilities#. Column 5 sets forth the maximum #floor area ratio# for #zoning lots# containing #affordable independent residences for seniors# or #longterm care facilities#.

For #zoning lots# with #buildings# containing multiple #uses# or for #zoning lots# with multiple #buildings# containing different #uses#, the maximum #floor area ratio# for each #use# shall be as set forth in the table, and the maximum #floor area ratio# for the #zoning lot# shall not exceed the greatest #floor area ratio# permitted for any such #use# on the #zoning lot#.

#### MAXIMUM #FLOOR AREA RATIO#

	Column 1	Column 2	Column 3	Column 4	Column 5
Subdistrict	For #commercial uses# other than offices	For offices	For #residences# other than #MIH sites# and #affordable independent residences for seniors#	For #MIH sites# and #community facility uses# other than #long- term care facilities#	For #affordable independent residences for seniors# or #long-term care facilities#
<u>A</u>	2.0	4.6	4.0	4.6	5.01
<u>B</u>	2.0	3.6	3.0	3.6	3.9
<u>C</u>	2.0	3.0	2.5	3.0	3.25
<u>D</u>	2.0	2.0	2.5	3.0	3.25
<u>E</u>	2.0	2.0	2.0	2.2	2.2

# **135-22**

# Special Lot Coverage Regulations

The underlying #lot coverage# regulations are modified by the provisions of this Section.

The maximum #residential lot coverage# for #interior lots# or #through lots# shall be 65 percent, and the maximum #residential lot coverage# for #corner lots# shall be 100 percent.

#### 135-23 Special Yard Regulations

The underlying #yard# regulations are modified by the provisions of this Section.

In Subdistrict A, no #rear yard# or #rear yard equivalent# need be provided for #commercial buildings#, #community facility buildings#, or the portion of a #mixed building# containing #commercial# or #community facility uses#.

#### 135-24

# Special Street Wall Location Regulations

The underlying #street wall# location provisions are modified by the provisions of this Section.

#### (a) Along Bay Street

Along Bay Street, and along #streets# within 50 feet of their intersection with Bay Street, the following #street wall# regulations shall apply:

- (1) At least 70 percent of the #aggregate width of street walls# of a #building# shall be located within eight feet of the #street line#, and shall rise without setback up to at least the minimum base height specified in Section 135-25 (Special Height and Setback Regulations), or the height of the #building#, whichever is lower. Pursuant to Section 135-31 (Special Visual Corridor Requirements), required visual corridors shall be considered #streets#.
- For #developments# or horizontal #enlargements# of #buildings#, or portions thereof, within the #flood zone# where no transparent materials are provided on the #ground floor level street wall# below a height of four feet above the level of the adjoining sidewalk, pursuant to the provisions of Sections 135-11 (Ground Floor Use Regulations) and 37-34 (Minimum Transparency Requirements) for a continuous distance of more than 25 feet, such #street wall# shall be located at least three feet beyond the #street line#. Such #street wall# shall not be located beyond five feet of the #street line#, except as permitted pursuant to Section 64-333 (Street wall location in certain districts). Such #street wall# shall provide visual mitigation elements in accordance with the provisions of Section 135-12 (Special Streetscape Provisions for Blank Walls), and any area between the #street wall# and the sidewalk that does not contain any planting material pursuant to the provisions of paragraph (a) of Section 135-12 shall be improved to Department of Transportation standards for sidewalks.
- (3) A minimum of 20 percent of the surface area of such #street walls# above the level of the first #story# shall be recessed a minimum of three feet. In addition, up to 30 percent of such #street wall# may be recessed at any level, provided that any recesses deeper than 10 feet are located within an #outer court#. Furthermore, no recesses greater than three feet shall be permitted within 30 feet of the intersection of two #street lines#.

#### (b) Along Van Duzer Street

Along Van Duzer Street, and along #streets# within 50 feet of their intersection with Van Duzer Street, the underlying #street wall# location regulations shall apply.

#### (c) Along all other #streets#

Along all #streets# that are not subject to paragraphs (a) or (b) of this Section, at least 50 percent of the #aggregate width of street walls# shall be located within 15 feet of the #street line#. The remaining #aggregate width of street walls# may be recessed beyond 15 feet of the #street line#, provided that any such recesses deeper than 10 feet are located within an #outer court#. Where the #street wall# of a #building#, or an individual segment thereof, exceeds the maximum base height established in Section 135-25, such #street wall# shall rise without setback to at least the minimum base height specified in Section 135-25.

The underlying allowances for #street wall# articulation, set forth in paragraph (d) of Section 23-661 or paragraph (e) of Section 35-651, as applicable, shall be permitted to project or recess beyond the #street wall# locations established in paragraphs (a), (b) or (c) of this Section.

#### 135-25

#### **Special Height and Setback Regulations**

The underlying height and setback provisions are modified by the provisions of this Section.

Pursuant to Section 135-31 (Special Visual Corridor Requirements), required visual corridors shall be considered #streets#. Such visual corridors shall be considered #wide streets# for the purposes of applying the height and setback regulations of this Section.

(a) Base heights and maximum #building# heights

The table below sets forth the minimum and maximum base height, the maximum transition height, where applicable, the maximum height of a #building or other structure# and the maximum number of #stories# for #buildings# in the #Special Bay Street Corridor District#.

In all subdistricts, a setback is required for all portions of #buildings or other structures# that exceed the maximum base height specified for the subdistrict, and shall be provided in accordance with paragraph (b) of this Section.

In Subdistrict A and Subarea B1, any portion of a #building or other structure# located above the maximum transition height, and in Subarea B2 and Subdistrict C, any portion of a #building or other structure# located above the maximum base height, shall be subject to the maximum #street wall# width restrictions set forth in paragraph (c) of this Section.

#### MAXIMUM BASE HEIGHTS AND MAXIMUM #BUILDING# HEIGHTS

Subdistrict or Subarea, as applicable	Minimum Base Height (in feet)	Maximum Base Height (in feet)	Maximum Transition Height (in feet)	Maximum Height of #Buildings or Other Structures# in Certain Locations (in feet)	Maximum Number of #Stories#
<u>A</u>	<u>40</u>	<u>65</u>	<u>85</u>	<u>145</u>	<u>14</u>
<u>B1</u>	<u>40</u>	<u>65</u>	<u>85</u>	<u>125</u>	<u>12</u>
<u>B2</u>	<u>40</u>	<u>65</u>	N/A	<u>125</u>	<u>12</u>
<u>C</u>	<u>40</u>	<u>65</u>	N/A	<u>85</u>	8
$\underline{\mathbf{D}}$	<u>40</u>	<u>65</u>	<u>N/A</u>	<u>75</u>	7
$\underline{\mathbf{E}}$	<u>30</u>	<u>45</u>	N/A	<u>55</u>	<u>5</u>

#### (b) Required setbacks

At a height not lower than the minimum base height or higher than the maximum base height specified for the subdistrict in the table in paragraph (a), a setback with a depth of at least 15 feet shall be provided from any #street wall# fronting on a #narrow street#, and a setback with a depth of at least 10 feet shall be provided from any #street wall# fronting on a #wide street#.

In addition, the underlying provisions of paragraphs (c)(2) through (c)(4) of Section 23-662 (Maximum height of buildings and setback regulations) shall apply to such setbacks.

(c) Maximum #street wall# width in Subdistricts A, B and C

In Subdistricts A, B and C, the maximum #building# height set forth in the table in paragraph (a) shall only be permitted within 100 feet of #streets# intersecting Bay Street. In addition, in Subarea B2, such maximum #building# height shall be permitted beyond 100 feet of #streets# intersecting Bay Street, provided that the maximum #street wall# width above the maximum base height does not exceed 100 feet.

In all such Subdistricts, at least 60 feet of separation shall exist between any portions of #buildings# located above such maximum transition height, or maximum base height, as applicable.

(d) Dormer provisions

The underlying dormer provisions of paragraph (c) of Section 23-621 (Permitted obstructions in certain districts) shall apply, except that no dormer shall be permitted above a height of 85 feet, or above the maximum height of the #building or other structure# permitted in paragraph (a) of this Section, whichever is less.

#### 135-30

#### SPECIAL PUBLIC ACCESS AREA REGULATIONS

35-31

**Special Visual Corridor Requirements** 

Within the #Special Bay Street Corridor District#, visual corridors shall be provided east of Bay Street, prolonging Swan Street, Clinton Street, and Grant Street, as shown on Map 2 in the Appendix to this Chapter. The location of the visual corridor prolonging Grant Street may be located anywhere within the flexible location designated on Map 2.

#### (a) General Requirements

The boundaries of visual corridors shall be considered #street lines# for the purposes of applying the #use#, #bulk# and parking provisions of this Resolution, except that such portion of the #zoning lot#:

- (1) shall continue to generate #floor area#;
- (2) may be included for the purposes of calculating #lot coverage#; and
- (3) shall be permitted to accommodate open, unscreened, tandem (one behind the other) #accessory# off-street parking spaces, provided that any such parking spaces are provided in accordance with DOT standards for on-street parking.

Such visual corridors shall be a minimum of 60 feet wide and shall be improved in accordance with paragraph (b) of this Section

#### (b) Required improvements

All required visual corridors shall be improved as follows:

- (1) Where a visual corridor is utilized to provide access to #accessory# off-street parking, such visual corridor shall be improved to the minimum Department of Transportation (DOT) standards for public #streets#, from its intersection with Bay Street to at least the curb cut provided to such #accessory# off-street parking, or as deep as necessary to accommodate any parking located on the visual corridor, as applicable. Any remaining portion of the visual corridor may be improved in accordance with the standards in paragraph (b)(2)(ii) of this Section.
- (2) Where a visual corridor does not provide access to #accessory# off-street parking, such visual corridors, may either:
  - (i) be improved to the minimum DOT standards for public #streets#: or
  - (ii) be improved to provide an open area, as follows:
    - (a) a minimum of 20 percent of the open area shall be planted with any combination of perennials, annuals, decorative grasses, shrubs or trees in planting beds, raised planting beds or planter boxes. Such planting bed shall extend to a depth of at least three feet, inclusive of any structure containing the planted material, and any individual planted area shall have a width of at least five feet;
    - (b) the remainder of the open area, as applicable, may contain any combination of:
      - (1) streetscape amenities including, but not limited to, benches or tables and chairs;
      - (2) entertainment amenities including, but not limited to, water features, playgrounds, dog runs, game tables, courts or skateboard parks;
      - (3) unenclosed eating or drinking establishments; or
      - (4) streetscape-enhancing amenities including, but not limited to, lighting or sculptural artwork.
    - (c) In no event shall fencing be permitted in any open area of the visual corridor, except along the portion of a #lot line# adjacent to a railroad right-of-way.

#### **135-40**

# SPECIAL PARKING AND LOADING REGULATIONS

The underlying parking provisions are modified by the provisions of this Section.

#### 135-41

#### **Commercial Parking Requirements**

In #mixed buildings#, the underlying parking requirements shall apply, except that for the purposes of determining the parking requirement for #commercial uses# other than offices, as listed in Use Group 6B, the equivalent of 0.5 #floor area ratio#, or the amount of non-office #commercial floor area# in the #building#, whichever is less, may be deducted from the #floor area# used to determine such #commercial# parking calculation.

#### 135-42

#### Residential Parking Waivers

The underlying #residential# parking waivers shall apply only to #zoning lots# existing both on [date of adoption] and on the date of application for a building permit.

#### 135-43

#### **Location of Parking Spaces**

All #accessory# off-street parking spaces may be provided within #public parking garages#. Such spaces may also be provided within parking facilities on #zoning lots# other than the same #zoning lot# as the #use# to which they are #accessory#, provided:

- (a) such parking facilities are located either:
  - (1) within the #Special Bay Street Corridor District#; or
  - (2) outside the #Special Bay Street Corridor District#, subject to the underlying provisions for off-site parking spaces set forth in Sections 25-52 (Off-site Spaces for Residences), 25-53 (Off-site Spaces for Permitted Non-residential Uses), 36-42 (Off-site Spaces for Residences) or 36-43 (Off-site Spaces for Community Facility Uses), as applicable;
- (b) each off-street parking space within such facility is counted only once in meeting the parking requirements for a specific #zoning lot#; and
- (c) in no event shall the number of #accessory# parking spaces within such facility exceed that permitted in accordance with the underlying regulations.

#### 135-44

#### **Special Loading Regulations**

For the purposes of applying the underlying loading regulations, the requirements for C2 Districts mapped within an R7 District shall apply to all #Commercial Districts# in the #Special Bay Street Corridor District#.

In addition, the underlying loading regulations shall be modified as follows:

- (a) the requirements of Section 36-60, inclusive, shall not apply to changes of #uses#;
- (b) the provisions of Sections 36-63 (Special Provisions for a Single Zoning Lot With Uses Subject to Different Loading Requirements) and 36-64 (Wholesale, Manufacturing, or Storage Uses Combined With Other Uses) shall not apply; and
- the minimum length requirements for loading berths #accessory#
  to #commercial uses#, other than funeral establishments, set forth
  in Section 36-681 (Size of required berths) shall be increased to 37
  feet

#### 135-45

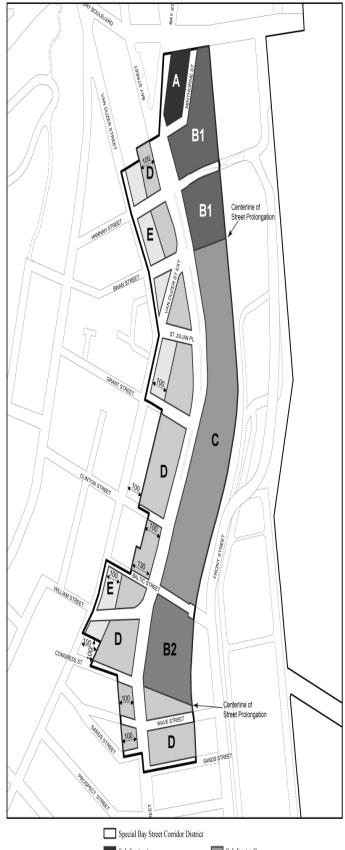
# **Location of Curb Cuts**

For #zoning lots# existing on [date of adoption] with frontage along Bay Street and along another #street# frontage, no curb cut accessing off-street parking spaces or loading spaces shall be permitted along Bay Street.

# APPENDIX A

SPECIAL BAY STREET CORRIDOR DISTRICT

<u>Map 1 - Special Bay Street Corridor District, Subdistricts and</u> **Subareas** 

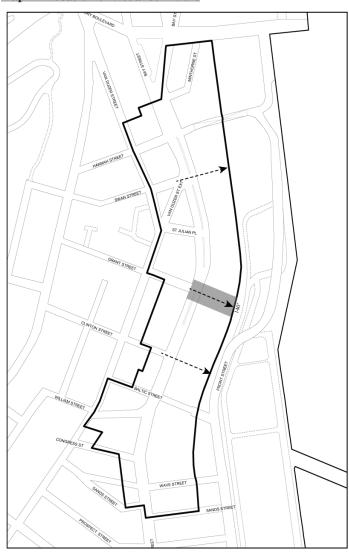


Subdistrict A Subdistrict B Subarea B1

Subarea B2

Subdistrict C Subdistrict D Subdistrict E

Map 2 - Location of visual corridors



APPENDIX F **Inclusionary Housing Designated Areas and Mandatory Inclusionary Housing Areas** 

Special Bay Street Corridor District

Zoning Map	Community District	Maps of Inclusionary Housing Designated Areas	Maps of Mandatory Inclusionary Housing Areas
1d	Bronx CD 7	Map 1	

- → Visual Corridor
Flexible Location Zone

21c	Staten Island CD 1		Map <u>s</u> 1 <u>, 2</u>
22a	Brooklyn CD 7	Map 2	

# STATEN ISLAND

Staten Island Community District 1

Map 2 - (date of adoption)



Area 2 – [date of adoption] MIH Program Option 1, Option 2, Deep Affordability Option and Workforce Option
Area 3 – [date of adoption] MIH Program Option 1, Option 2, Deep Affordability Option and Workforce Option

Portion of Community District 1, Staten Island

#### No. 14

CD 1 C 190115 PPR IN THE MATTER OF an application submitted by the Department of Citywide Administrative Services (DCAS), pursuant to Section 197-c of New York City Charter, for the disposition of one city-owned property (Block 9, Lot 9) pursuant to zoning.

No. 15

CD 1 C 190179 HAR IN THE MATTER OF an application submitted by the NYC Department of Housing Preservation and Development (HPD)

- pursuant to Article 16 of the General Municipal Law of New York State for;
  - a) the designation of property located at 539 Jersey Street
     a.k.a. 100 Brook Street (Block 34, Lot 1) as an Urban
     Development Action Area; and
  - b) Urban Development Action Area Project for such area; and
- 2) pursuant to Section 197-c of the New York City Charter for the disposition of such property to a developer to be selected by HPD

to facilitate a mixed-use development containing approximately 108 affordable residential units and commercial and/or community facility space.

No. 16

CD 1 C 190179(A) HAR IN THE MATTER OF an application submitted by the NYC

Department of Housing Preservation and Development (HPD)

- pursuant to Article 16 of the General Municipal Law of New York State for;
  - the designation of property located at 539 Jersey Street a.k.a. 100 Brook Street (Block 34, Lot 1) as an Urban Development Action Area; and
  - b) Urban Development Action Area Project for such area; and

 pursuant to Section 197-c of the New York City Charter for the disposition of such property to a developer to be selected by HPD

to facilitate a mixed-use development containing approximately 223 affordable residential units, including approximately 90 affordable independent residences for seniors (AIRS) and commercial and/or community facility space.

#### NOTICE

On Wednesday, February 27, 2019, in the NYC City Planning Commission Hearing Room, Lower Concourse, 120 Broadway, New York, NY 10271, a public hearing is being held by the City Planning Commission in conjunction with the above ULURP hearing to receive comments related to a Draft Environmental Impact Statement (DEIS) concerning an application by the New York City Department of City Planning (DCP), together with NYC Department of Housing Preservation and Development (HPD) and NYC Department of Citywide Administrative Services (DCAS). The Proposed Actions consist of a series of land use actions including zoning map and text amendments, disposition of city-owned property, and designation of an Urban Development Area Action Project (UDAAP). The Proposed Actions would affect an approximately 20-block area in the Tompkinsville, Stapleton, and St. George neighborhoods of Staten Island, Community District 1.

The public hearing will also consider modifications to the zoning text amendment and UDAAP applications (ULURP Nos. N 190114 (A) ZRR and C 190179 (A) HAR). Written comments on the DEIS are requested and will be received and considered by the Lead Agency through Monday, March 11, 2019.

This hearing is being held, pursuant to the State Environmental Quality Review Act (SEQRA) and City Environmental Quality Review (CEQR), CEQR No. 16DCP156R.

YVETTE V. GRUEL, Calendar Officer City Planning Commission 120 Broadway, 31<sup>st</sup> Floor, New York, NY 10271 Telephone (212) 720-3370



f12-27

# COMMUNITY BOARDS

■ PUBLIC HEARINGS

**NOTICE IS HEREBY GIVEN** that the following matters have been scheduled for a Public Hearing by Community Board:

#### BOROUGH OF BROOKLYN

COMMUNITY BOARD NO. 18 - Wednesday, February 20, 2019, at 7:00 P.M., 1097 Bergen Avenue, Brooklyn, NY 11234.

#335-88-BZ

5808/28 Flatlands Avenue, Block 7784, Lot 41.

A Public Hearing on an Application for a Variance, pursuant to Section 11-411 of the Zoning Resolution of the City of New York, to Waive the Rules of Practice and Procedure and, to extend the term of a previously granted Variance, which expired on June 3, 2015, to authorize the continued use of the Premises as an automotive service station, with minor repairs and convenience store, in compliance with TPPN # 10/99, for an additional ten (10) years, to June 3, 2025.



**f6-20** 

**NOTICE IS HEREBY GIVEN** that the following matters have been scheduled for public hearing by Community Board:

# BOROUGH OF BROOKLYN

COMMUNITY BOARD NO. 10 - Wednesday, February 20, 2019, at 7:00 P.M., Brooklyn Community Board 18 Meeting Room, 1097 Bergen Avenue, Brooklyn, NY.

Public Comment on the Agency Responses to the Community Board's Fiscal Year 2020 Register of Capital and Expense Priorities.




f11-20

**NOTICE IS HEREBY GIVEN** that the following matter has been scheduled for public hearing by Community Board 10:

# BOROUGH OF BROOKLYN

COMMUNITY BOARD NO. 10 - Monday, February 25, 2019, at 7:00 P.M., Norwegian Christian Home, 1250 67th Street, Brooklyn, NY.

A public hearing with respect to the Mayor's response to the Board's FY 2020 Budget Priorities.



**NOTICE IS HEREBY GIVEN** that the following matter has been scheduled for public hearing by Community Board:

#### BOROUGH OF QUEENS

COMMUNITY BOARD NO. 11 - Monday, March 4, 2019, 7:30 P.M., M.S. 158 46-35 Oceania Street, Bayside, NY.

BSA Cal.l No 2019-16-BZ

An application to the NYC Board of Standards and Appeals, pursuant to Section 73-243 of the NYC Zoning Resolution to legalize the operation of a drive-through facility accessory, to a Use Group 6 eating and drinking establishment, at 250-01 Northern Boulevard Queens.

Accessibility questions: Jane Bentivenga (718) 225-1054, Queens CB11, by: Monday, March 4, 2019, 5:00 P.M.



f19-25

# COMPTROLLER

#### ■ MEETING

The City of New York Audit Committee Meeting, is scheduled for Wednesday, February 27, 2019, from 9:30 A.M. to NOON, at 1 Centre Street, Room 1005 North. Meeting is open to the general public.

f20-27

#### BOARD OF EDUCATION RETIREMENT SYSTEM

#### ■ MEETING

The Board of Trustees of the Board of Education Retirement System, will be meeting, at 5:00 P.M., on Wednesday, February 27, 2019, at MS 131 Dr. Sun Yat Sen Middle High School, at 100 Hester Street, Room TBD, New York, NY 10002.

f14-27

#### **ENVIRONMENTAL PROTECTION**

■ PUBLIC HEARINGS

**NOTICE IS HEREBY GIVEN** that, pursuant to Title 5, Chapter 3, Subchapter 3 of the Administrative Code of the City of New York, a public hearing, will be held, at 22 Reade Street, Spector Hall, Borough of Manhattan, on Wednesday, February 27, 2019, at 10:00 A.M., on the following:

REAL PROPERTY PUBLIC HEARING IN THE MATTER OF the acquisition by the City of New York of Fee Simple (Fee) interests, including properties in the City Funded Flood Buyout Program (FBO) and Streamside Acquisition Program (SAP), as well as the acquisition by the Watershed Agricultural Council of conservation easement interests on agricultural lands (WAC CE) and forest lands (WAC FE), using funds provided by the City on the following real estate, in the Counties of Delaware, Greene, and Ulster, for the purposes of preserving and preventing the contamination or pollution, of the New York City water supply system:

NYC ID	County	<u>Town</u>	<u>Type</u>	Tax Lot ID	<u>Acres</u> (+/-)
6263	Delaware	Andes	WAC FE	2391-12 & 2601-5.1	682.26
6264		Andes	WAC FE	3012-1	247.00
6260		Franklin	WAC CE	1243-5	178.60
8680		Hamden	Fee	p/o 1902-1 & 1902-2	17.58
6255		Kortright	WAC CE	652-38	103.00
5002		Meredith	Fee	1242-5.4	18.70
6236		Middletown	WAC CE	2651-46	161.00
6007		Roxbury	WAC CE	712-6 & 10; 721-44.21	238.00
6268		Stamford	WAC FE	551-9 & 10	232.00
6117		Walton	WAC CE	2943-9	80.00

6256	Greene	Walton	WAC FE	2951-18.1	176.40
8847		Hunter	FBO	216.00-3-27	22.00
9277		Hunter	SAP	p/o 208.00-1-19	5.80
9263		Jewett	SAP	p/o 129.00-5-36	9.40
6265		Lexington	WAC FE	145.00-2-10.1	155.44
9324		Prattsville	SAP	p/o 43.00-2-18	22.00
9351		Prattsville	SAP	58.00-3-30.2	5.70
7866		Denning	Fee	p/o 422-27	93.00
9374		Olive	FBO	36.11-1-30.100	1.30
9381		Olive	FBO	36.11-1-29	1.00
9381		Olive	FBO	36.11-1-29	1.00
8515		Wawarsing	Fee	p/o 66.3-1-7.1	89.00

**REAL PROPERTY PUBLIC HEARING IN THE MATTER OF** the acquisition by the listed town of fee simple interests as part of the City Funded Flood Buyout Program (FBO), on the following real estate, in the County of Ulster, for the purposes of preserving and preventing the contamination or pollution of the City's water supply system:

NYC	County	<u>Town</u>	<b>Type</b>	Tax Lot ID	Acres
<u>ID</u>	T.T	0.11	TTD 0		<u>(+/-)</u>
9309	Ulster	Olive	FBO	36.11-1-16.100	1.30
9311		Olive	$_{\mathrm{FBO}}$	36.11-1-35	1.18
9315		Olive	FBO	36.11-1-17	0.33
9406		Shandaken	FBO	25.15-1-46,	0.49
				47 & 51	
9407		Shandaken	FBO	25.15-1-50	0.43
9408		Shandaken	FBO	25.15-1-49	0.43

A copy of the Mayor's Preliminary Certificates of Adoption and maps of the real estate to be acquired, are available for public inspection upon request. Please call (845) 340-7810.

Note: This location is accessible to individuals using wheelchairs or other mobility devices. For further information on accessibility or to make a request for accommodations, such as sign language interpretation services, please contact the Mayor's Office of Contract Services (MOCS), via email, at DisabilityAffairs@mocs.nyc.gov, or via phone, at (212) 788-0010. Any person requiring reasonable accommodation for the public hearing, should contact MOCS at least three (3) business days in advance of the hearing, to ensure availability.

**≠** f20

# **HOUSING AUTHORITY**

#### ■ MEETING

The next Board Meeting of the New York City Housing Authority is scheduled for Wednesday, February 27, 2019, at 10:00 A.M., in the Board Room on the 12th Floor of 250 Broadway, New York, NY (unless otherwise noted). Copies of the Calendar will be available on NYCHA's website, or may be picked up at the Office of the Corporate Secretary, at 250 Broadway, 12th Floor, New York, NY, no earlier than 24 hours before the upcoming Board Meeting. Copies of the Minutes will also be available on NYCHA's website, or may be picked up at the Office of the Corporate Secretary no earlier than 3:00 P.M., on the Thursday following the Board Meeting.

Any changes to the schedule will be posted here, and on NYCHA's website, at http://www1.nyc.gov/site/nycha/about/board-calendar.page, to the extent practicable, at a reasonable time before the meeting.

The meeting is open to the public. Pre-Registration, at least 45 minutes before the scheduled Board Meeting, is required by all speakers. Comments are limited to the items on the Calendar. Speaking time will be limited to three minutes. The public comment period will conclude upon all speakers being heard, or at the expiration of 30 minutes allotted by law for public comment, whichever occurs first.

The meeting will be streamed live on NYCHA's website, at http://nyc.gov/nycha, and http://on.nyc.gov/boardmeetings.

For additional information, please visit NYCHA's website or contact (212) 306-6088.

Accessibility questions: Office of the Corporate Secretary (212) 306-6088 or corporate.secretary@nycha.nyc.gov, by: Wednesday, February 13, 2019, 5:00 P.M.



f8-27

#### LANDMARKS PRESERVATION COMMISSION

#### ■ PUBLIC HEARINGS

**NOTICE IS HEREBY GIVEN** that, pursuant to the provisions of Title 25, Chapter 3 of the Administrative Code of the City of New York (Sections 25-303, 25-307, 25-308, 25-309, 25-313, 25-318, 25-320), on Tuesday, March 5, 2019, a public hearing, will be held, at 1 Centre Street, 9th Floor, Borough of Manhattan, with respect to the following properties, and then followed by a public meeting. The final order and estimated times for each application, will be posted on the Landmarks Preservation Commission website, the Friday before the hearing. Any person requiring reasonable accommodation in order to participate in the hearing or attend the meeting, should contact the Landmarks Commission no later than five (5) business days before the hearing or meeting.

# 181 Atlantic Avenue - Brooklyn Heights Historic District LPC-19-29675 - Block 276 - Lot 12 - Zoning: R6, C2-3 CERTIFICATE OF APPROPRIATENESS

A one-story brick store building. Application is to demolish the existing building and construct a new building.

# 206A Bergen Street - Boerum Hill Historic District Extension LPC-19-31163 - Block 387 - Lot 15 - Zoning: R6B CERTIFICATE OF APPROPRIATENESS

An Italiante style rowhouse, built c. 1871-1872. Application is to construct rooftop and rear yard additions.

# 200 Montague Street - Borough Hall Skyscraper Historic

District LPC-19-35463 - Block 250 - Lot 39 - Zoning: C5-2A, DB CERTIFICATE OF APPROPRIATENESS

An altered Modern style bank building, designed by Philip Birnbaum and built in 1959-60, with two stories added in 1967-68 and a new curtain-wall façade added in 2006. Application is to demolish the building and construct a new building.

# 18 Harrison Street - Tribeca West Historic District LPC-19-31261 - Block 181 - Lot 5 - Zoning: C6-2A CERTIFICATE OF APPROPRIATENESS

A Utilitarian store and loft building, with Neo-Grec style elements, designed by Detlef Lienau and built in 1885. Application is to construct rooftop and rear yard additions, and replace windows and storefront infill.

# Governors Island - Governors Island Historic District LPC-19-33946 - Block 1 - Lot 10 - Zoning: R3-2 BINDING REPORT

A Georgian style guard house, built c. 1805-13 and altered in 1939. Application is to modify retaining walls and install railings.

# 686 Broadway - NoHo Historic District LPC-19-33095 - Block 531 - Lot 3 - Zoning: M1-5B CERTIFICATE OF APPROPRIATENESS

A building originally built in the mid-19th century, and altered multiple times with the current façade, designed by Harold Weinberg and built in 1993. Application is to alter the front façade.

# 210 6th Avenue - Sullivan-Thompson Historic District LPC-19-35275 - Block 519 - Lot 44 - Zoning: R7-2 CERTIFICATE OF APPROPRIATENESS

An Art Deco/Art Moderne style apartment building, designed by John B. Peterkin and built in 1928. Application is to install storefront infill.

#### 173 7th Avenue South - Greenwich Village Historic District LPC-19-17112 - Block 613 - Lot 62 - Zoning: C2-6 CERTIFICATE OF APPROPRIATENESS

A restaurant building, built in the 1960s. Application is to legalize painting the façade, cladding stairs, and installing signage, refuse enclosures, and HVAC equipment without Landmarks Preservation Commission permit(s), and to install additional signage and establish a Master Plan for the installation of painted wall signage.

# 121 Washington Place - Greenwich Village Historic District LPC-19-34085 - Block 592 - Lot 78 - Zoning: R6 CERTIFICATE OF APPROPRIATENESS

A rowhouse, built in 1831, and altered in the Neo-Georgian style in 1925. Application is to excavate the cellar, modify the back house, and replace windows.

# 760 Madison Avenue, aka 23-25 East 65th Street; 19 East 65th Street; 21 East 65th Street - Upper East Side Historic District LPC-19-35833 - Block 1380 - Lot 17, 14, 15 - Zoning: 8C CERTIFICATE OF APPROPRIATENESS

A commercial building, designed by Peter Marino and built in c. 1996, pursuant to Certificate of Appropriateness 96-0030; a vernacular Neo-Federal style apartment and commercial building, designed by Scott and Prescott and built in 1928-1929; and a vernacular Neo-Federal style apartment and commercial building, originally built in 1881 and altered in 1929 by Scott and Prescott. Application is to

demolish one building and portions of two other buildings; construct a new building; and modify masonry openings, replace infill and install a canopy at existing buildings.

# 132 East 71st Street - Upper East Side Historic District LPC-19-29857 - Block 1405 - Lot 60 - Zoning: R9X, R8B CERTIFICATE OF APPROPRIATENESS

A residence originally built in 1884-85, and redesigned in the Neo-Federal style in 1928. Application is to replace windows and modify the rooftop addition.

#### 200 Convent Avenue - Individual Landmark **LPC-19-33564** - Block 1957 - Lot 200 - **Zoning:** R7-2 ADVISORY REPORT

A Collegiate Gothic style university building, designed by George B. Post and built in 1897-1906. Application is to install a door and alter the facades.

**ኇ** f20-m5

#### BOARD OF STANDARDS AND APPEALS

■ PUBLIC HEARINGS

#### March 5, 2019, 10:00 A.M.

NOTICE IS HEREBY GIVEN of a public hearing, Tuesday morning March 5, 2019, 10:00 A.M., in Spector Hall, 22 Reade Street, New York, NY 10007, on the following matters:

#### SPECIAL ORDER CALENDAR

#### 218-58-BZ

APPLICANT – Nasir J. Khanzada, for Norman Dawson, owner. SUBJECT – Application September 20, 2018 – Extension of Term (11-411) of a previously approved variance which permitted the operation of an automotive service station (UG 16B) which expired on July 29, 2018; Amendment to permit the legalization of the addition of an accessory convenience store; Waiver of the Board's Rules. PREMISES AFFECTED – 77-40 Hewlett Street, Block 08555, Lot 60, Borough of Queens.

#### COMMUNITY BOARD #13Q

#### 1016-86-BZ

APPLICANT - Law Office of Fredrick A. Becker, for Opera Owner Inc., c/o Halstead Management Co., LLC, lessee

SUBJECT – Application November 16, 2018 – Extension of Term of a previously approved Special Permit (§73-36) which permitted the operation of a Physical Cultural Establishment (New York Sports Club) which expired on May 5, 2017; Amendment to permit a change in hours of operation and to reflect a new operator (Studio IX); Waiver of the Board's Rules. C4-6A zoning district. PREMISES AFFECTED – 2162-2166 Broadway, Block 1168, Lot 22,

Borough of Manhattan

#### **COMMUNITY BOARD #7M**

APPLICANT – Eric Palatnik, P.C., for Blue Hills Fuels, LLC, owner;

PMG Northeast, LLC, lessee. SUBJECT – Application September 25, 2018 – Extension of Term of a previously approved Special Permit (§73-211) which permitted the operation of an Automotive Service Station (UG 16B) which expires on January 29, 2019. C2-2/R4 zoning district. PREMISES AFFECTED – 3602 Snyder Avenue, Block 4907, Lot 1,

Borough of Brooklyn

#### COMMUNITY BOARD #17BK

APPLICANT – Willy C. Yuin, R.A., for Daniel Cassella, owner. SUBJECT - Application October 2, 2017 - Extension of Time to Obtain a Certificate of Occupancy of a previously approved variance (§72-21) which permitted day care use in the cellar of the subject premises in conjunction with a banquet hall use, which expired on February 9, 2017; Waiver of the Rules. R3X, Cl-1 SRD zoning district. PREMISES AFFECTED – 3948 Amboy Road, Block 5142, Lot 22, Borough of Staten Island.

# COMMUNITY BOARD #3SI

APPLICANT – Francis R. Angelino, Esq., for Martin A. Gleason Funeral Home, LLC, owner.

SUBJECT – Application August 2, 2018 – Amendment of a previously approved Variance (§72-21) which permitted an accessory open parking lot (UG 7E) for use with a funeral establishment (UG 7B). The amendment seeks to reflect a reduction in the size of the zoning lot and number of parking spaces from 34 spaces to 29; Extension of Term which expired on August 11, 2018. R2A zoning district. PREMISES AFFECTED – 150-19 11<sup>th</sup> Avenue, Block 4515, Lot 52,

Borough of Queens.
COMMUNITY BOARD #7Q

#### 271-09-BZ

APPLICANT - Akerman LLP, for Syracuse Fund II LLC, owner;

Jamaica Fitness Group, LLC, lessee. SUBJECT – Application November 30, 2018 – Extension of Term of a previously approved Special Permit (§73-36) which permitted the operation of a physical culture establishment (Planet Fitness) on the first, second, and third floors of an existing three-story building which is set to expire on January 17, 2019. C2-3 zoning district. PREMISES AFFECTED – 132-40 Metropolitan Avenue, Block 9284,

Lot 19, Borough of Queens.

#### **COMMUNITY BOARD #9Q**

#### March 5, 2019, 1:00 P.M.

NOTICE IS HEREBY GIVEN of a public hearing, Tuesday afternoon, March 5, 2019, 1:00 P.M., in Spector Hall, 22 Reade Street, New York, NY 10007, on the following matters:

#### **ZONING CALENDAR**

#### 2017-233-BZ

APPLICANT - Sheldon Lobel, P.C., for 446-448 Park Realty Corp., owner

SUBJECT – Application August 8, 2017 – Variance (§72-21) to allow for the development of six-story plus cellar (UG 2) residential building contrary to ZR §42-10. M1-1 zoning district.

PREMISES AFFECTED – 446-448 Park Avenue, Block 1898, Lot(s) 37

& 38, Borough of Brooklyn.
COMMUNITY BOARD #3BK

#### March 7, 2019, 10:00 A.M.

NOTICE IS HEREBY GIVEN of a special hearing, Thursday morning, March 7, 2019, 10:00 A.M., in Spector Hall, 22 Reade Street, New York, NY 10007, on the following matters:

# SPECIAL HEARING

#### 2018-166-A

APPLICANT - Queens Neighborhoods United/c/o Tania Mattos, for AA 304 GC LLC, owner.

SUBJECT - Application October 18, 2018 - Interpretative Appeal challenging the Department of Buildings permit issued for the development of a mixed-use building. Appeal of DOB permit that classifies the retail space occupied by Target as a UG 6 use. PREMISES AFFECTED – 40-31 82<sup>nd</sup> Street aka 40-19 82<sup>nd</sup> Street, Block 1493, Lot 15, Borough of Queens.

**COMMUNITY BOARD #4Q** 

#### Margery Perlmutter, Chair/Commissioner

Accessibility questions: mmilfort@bsa.nyc.gov, (212) 386-0078, by: Friday, March 1, 2019, 4:00 P.M.



f19-20

# TRANSPORTATION

# ■ PUBLIC HEARINGS

NOTICE IS HEREBY GIVEN, pursuant to law, that the following proposed revocable consents, have been scheduled for a public hearing by the New York City Department of Transportation. The hearing will be held, at 55 Water Street, 9th Floor, Room 945, commencing at 2:00 P.M. on Wednesday, February 27, 2019. Interested parties can obtain copies of proposed agreements or request sign-language interpreters (with at least seven days prior notice), at 55 Water Street, 9th Floor SW, New York, NY 10041, or by calling (212) 839-6550.

**IN THE MATTER OF** a proposed revocable consent authorizing 16 Lincoln Square LLC, to continue to maintain and use an accessibility ramp on the south sidewalk of West  $61^{\rm st}$  Street, between Broadway and Columbus Avenue, in the Borough of Manhattan. The proposed revocable consent is for a term of ten years from July 1, 2018 to June 30, 2028, and provides among other terms and conditions for compensation payable to the City according to the following schedule: R.P. #1655

For the period July 1, 2018 to June 30, 2028 - \$25/per annum

the maintenance of a security deposit in the sum of \$5,000 and the insurance shall be in the amount of Two Million Dollars (\$2,000,000) per occurrence for bodily injury and property damage, One Million Dollars (\$1,000,000) for personal and advertising injury, Two Million Dollars (\$2,000,000) aggregate, and Two Million Dollars (\$2,000,000) products/completed operations.

#2 IN THE MATTER OF a proposed revocable consent authorizing 23rd Street Properties LLC, to continue to maintain and use nine (9) lampposts, together with electrical conduits on the south sidewalk of West 23<sup>rd</sup> Street, between Fifth Avenue and Avenue of the Americas, in the Borough of Manhattan. The proposed revocable consent is for a term of ten years from July 1, 2018 to June 30, 2028, and provides among other terms and conditions for compensation payable to the City according to the following schedule: R.P. #1284

For the period July 1, 2018 to June 30, 2028 - \$1,350/per annum

the maintenance of a security deposit in the sum of \$1.350 and the insurance shall be in the amount of Two Million Dollars (\$2,000,000) per occurrence for bodily injury and property damage, One Million Dollars (\$1,000,000) for personal and advertising injury, Two Million Dollars (\$2,000,000) aggregate, and Two Million Dollars (\$2,000,000) products/completed operations.

**#3** IN THE MATTER OF a proposed revocable consent authorizing 108-07 Corona Avenue LLC, to construct, maintain and use a sidewalk hatch door in the south sidewalk of 52<sup>nd</sup> Avenue, east of Corona Avenue, in the Borough of Queens. The proposed revocable consent is for a term of ten years from Approval by the Mayor and provides among other terms and schedule: **R.P. # 2459** 

From the Approval Date by the Mayor to June 30, 2019 - \$373/per annum

For the period July 1, 2019 to June 30, 2020 - \$379 For the period July 1, 2020 to June 30, 2021 - \$385 For the period July 1, 2021 to June 30, 2022 - \$391 For the period July 1, 2022 to June 30, 2023 - \$397 For the period July 1, 2023 to June 30, 2024 - \$404 For the period July 1, 2024 to June 30, 2025 - \$410 For the period July 1, 2025 to June 30, 2026 - \$416 For the period July 1, 2026 to June 30, 2027 - \$422 For the period July 1, 2027 to June 30, 2028 - \$428 For the period July 1, 2028 to June 30, 2029 - \$434

the maintenance of a security deposit in the sum of \$1,000 and the insurance shall be in the amount of Two Million Dollars (\$2,000,000) per occurrence for bodily injury and property damage, One Million Dollars (\$1,000,000) for personal and advertising injury, Two Million Dollars (\$2,000,000) aggregate, and Two Million Dollars (\$2,000,000) products/completed operations.

IN THE MATTER OF a proposed revocable consent authorizing 866 United Nations Plaza Condominium, to continue to maintain and use pipes under and across Franklin D. Roosevelt Drive and General Douglass MacArthur Plaza, between East 48<sup>th</sup> and East 49<sup>th</sup> Streets, in the Borough of Manhattan. The proposed revocable consent is for a term of ten years from July 1, 2018 to June 30, 2028, and provides among other terms and conditions for compensation payable to the City according to the following schedule: R.P. #822

> For the period July 1, 2018 to June 30, 2019 - \$29,941 For the period July 1, 2019 to June 30, 2020 - \$30,420 For the period July 1, 2020 to June 30, 2021 - \$30,899For the period July 1, 2020 to June 30, 2021 - \$30,899 For the period July 1, 2021 to June 30, 2022 - \$31,378 For the period July 1, 2022 to June 30, 2023 - \$31,857 For the period July 1, 2023 to June 30, 2024 - \$32,336 For the period July 1, 2024 to June 30, 2025 - \$32,815 For the period July 1, 2025 to June 30, 2026 - \$33,294 For the period July 1, 2026 to June 30, 2027 - \$33,773 For the period July 1, 2027 to June 30, 2028 - \$34,252

the maintenance of a security deposit in the sum of \$34,300 and the insurance shall be in the amount of Two Million Dollars (\$2,000,000) per occurrence for bodily injury and property damage, One Million Dollars (\$1,000,000) for personal and advertising injury, Two Million Dollars (\$2,000,000) aggregate, and Two Million Dollars (\$2,000,000) products/completed operations.

IN THE MATTER OF a proposed revocable consent authorizing BOP NE LLC, to construct, maintain and use 57 security bollards, at 401 Ninth Avenue, along the south sidewalk of West 33rd Street and along the west sidewalk of Ninth Avenue, in the Borough of Manhattan. The proposed revocable consent is for a term of ten years from the Approval Date by the Mayor and provides among other terms and conditions for compensation payable to the City according to the following schedule: **R.P. #2461** 

> From the date of the final approval by the Mayor (the "Approval Date"), to June 30, 2029 - \$0/per annum.

the maintenance of a security deposit in the sum of \$60,000 and the insurance shall be in the amount of Two Million Dollars (\$2,000,000) per occurrence for bodily injury and property damage, One Million Dollars (\$1,000,000) for personal and advertising injury, Two Million Dollars (\$2,000,000) aggregate, and Two Million Dollars (\$2,000,000) products/completed operations.

**IN THE MATTER OF** a proposed revocable consent authorizing Chanel Inc. & Subsidiaries, to construct, maintain and use a 5/8-inch diameter hydronic snowmelt system under the north sidewalk of East 57th Street, between Fifth Avenue and Madison Avenue, in the Borough of Manhattan. The proposed revocable consent is for a term of ten years from the Date of Approval by the Mayor, and provides among other terms and conditions for compensation payable to the City according to the following schedule: **R.P. #2452** 

```
From the Approval Date to June 30, 2019 - $11,473/per annum For the period July 1, 2019 to June 30, 2020 - $11,652 For the period July 1, 2020 to June 30, 2021 - $11,831 For the period July 1, 2021 to June 30, 2022 - $12,010 For the period July 1, 2022 to June 30, 2023 - $12,189 For the period July 1, 2023 to June 30, 2024 - $12,368 For the period July 1, 2024 to June 30, 2025 - $12,547 For the period July 1, 2025 to June 30, 2026 - $12,726 For the period July 1, 2026 to June 30, 2027 - $12,705 For the period July 1, 2026 to June 30, 2027 - $12,905 For the period July 1, 2027 to June 30, 2028 - $13,084 For the period July 1, 2028 to June 30, 2029 - $13,263
```

the maintenance of a security deposit in the sum of \$13,300 and the insurance shall be in the amount of Two Million Dollars (\$2,000,000) per occurrence for bodily injury and property damage, One Million Dollars (\$1,000,000) for personal and advertising injury, Two Million Dollars (\$2,000,000) aggregate, and Two Million Dollars (\$2,000,000) products/completed operations.

#7 IN THE MATTER OF a proposed revocable consent authorizing Memorial Sloan-Kettering Cancer Center, to construct, maintain and use a fuel oil storage tank under the north sidewalk of East 67th Street, between First and York Avenues, in the Borough of Manhattan. The proposed revocable consent is for a term of ten years from the Date of Approval by the Mayor, and provides among other terms and conditions for compensation payable to the City according to the following schedule: R.P. #2460

```
From the Approval Date to June 30, 2019 - $20,208/per annum For the period July 1, 2019 to June 30, 2020 - $20,531 For the period July 1, 2020 to June 30, 2021 - $20,854 For the period July 1, 2021 to June 30, 2022 - $21,177 For the period July 1, 2022 to June 30, 2023 - $21,500 For the period July 1, 2023 to June 30, 2024 - $21,823 For the period July 1, 2024 to June 30, 2025 - $22,146 For the period July 1, 2025 to June 30, 2026 - $22,469 For the period July 1, 2026 to June 30, 2027 - $22,792 For the period July 1, 2027 to June 30, 2028 - $23,115 For the period July 1, 2028 to June 30, 2029 - $23,438
```

the maintenance of a security deposit in the sum of \$23,500 and the insurance shall be in the amount of Two Million Dollars (\$2,000,000) per occurrence for bodily injury and property damage, One Million Dollars (\$1,000,000) for personal and advertising injury, Two Million Dollars (\$2,000,000) aggregate, and Two Million Dollars (\$2,000,000) products/completed operations.

#8 IN THE MATTER OF a proposed revocable consent authorizing Museum at Eldridge Street, to continue to maintain and use security bollards on the east sidewalk of Eldridge Street, between Canal and Division Streets, in the Borough of Manhattan. The proposed revocable consent is for a term of ten years from July 1, 2016 to June 30, 2026, and provides among other terms and conditions for compensation payable to the City according to the following schedule: R.P. #1576

For the period July 1, 2016 to June 30, 2026 - \$0/per annum

the maintenance of a security deposit in the sum of \$1,000 and the insurance shall be in the amount of Two Million Dollars (\$2,000,000) per occurrence for bodily injury and property damage, One Million Dollars (\$1,000,000) for personal and advertising injury, Two Million Dollars (\$2,000,000) aggregate, and Two Million Dollars (\$2,000,000) products/completed operations.

**#9** IN THE MATTER OF a proposed revocable consent authorizing Waterside Plaza Ground LLC, to continue to maintain and use a sewer pipe in an existing and abandoned coal conveyor tunnel, under the Franklin D. Roosevelt (FDR) Drive north of East 29th Street, in the Borough of Manhattan. The proposed revocable consent is for a term of ten years from July 1, 2016 to June 30, 2026, and provides among other terms and conditions for compensation payable to the City according to the following schedule: **R.P. #1035** 

```
For the period July 1, 2016 to June 30, 2017 - $14,552 For the period July 1, 2017 to June 30, 2018 - $14,878 For the period July 1, 2018 to June 30, 2019 - $15,204 For the period July 1, 2019 to June 30, 2020 - $15,530 For the period July 1, 2020 to June 30, 2021 - $15,856 For the period July 1, 2021 to June 30, 2022 - $16,182 For the period July 1, 2022 to June 30, 2023 - $16,508 For the period July 1, 2023 to June 30, 2024 - $16,834 For the period July 1, 2024 to June 30, 2025 - $17,160 For the period July 1, 2025 to June 30, 2026 - $17,486
```

the maintenance of a security deposit in the sum of \$17,500 and the insurance shall be in the amount of Two Million Dollars (\$2,000,000) per occurrence for bodily injury and property damage, One Million Dollars (\$1,000,000) for personal and advertising injury, Two Million Dollars (\$2,000,000) aggregate, and Two Million Dollars (\$2,000,000) products/completed operations.

**#10** IN THE MATTER OF a proposed revocable consent authorizing Waterside Plaza Ground Lessee LLC, to continue to maintain and use a security guard booth on the East  $25^{\rm th}$  Street pedestrian bridge

spanning the Franklin D. Roosevelt Drive, in the Borough of Manhattan. The proposed revocable consent is for a term of ten years from July 1, 2016 to June 30, 2026, and provides among other terms and conditions for compensation payable to the City according to the following schedule: R.P. #1124

```
For the period July 1, 2016 to June 30, 2017 - $4,890 For the period July 1, 2017 to June 30, 2018 - $5,000 For the period July 1, 2018 to June 30, 2019 - $5,110 For the period July 1, 2019 to June 30, 2020 - $5,220 For the period July 1, 2020 to June 30, 2021 - $5,330 For the period July 1, 2021 to June 30, 2022 - $5,440 For the period July 1, 2022 to June 30, 2023 - $5,550 For the period July 1, 2022 to June 30, 2024 - $5,660 For the period July 1, 2024 to June 30, 2025 - $5,770 For the period July 1, 2025 to June 30, 2026 - $5,880
```

the maintenance of a security deposit in the sum of \$5,900 and the insurance shall be in the amount of Two Million Dollars (\$2,000,000) per occurrence for bodily injury and property damage, One Million Dollars (\$1,000,000) for personal and advertising injury, Two Million Dollars (\$2,000,000) aggregate, and Two Million Dollars (\$2,000,000) products/completed operations.

#11 IN THE MATTER OF a proposed revocable consent authorizing Yeshivas Ahavas Israel, to construct, maintain and use the entrance steps on the south sidewalk of Lee Avenue, between Clymer Street and Taylor Street, and to continue to maintain and use the ADA ramp on the east sidewalk of Clymer Street, between Lee Avenue and Bedford Avenue, in the Borough of Brooklyn. The proposed revocable consent is for a term of ten years from the Approval Date by the Mayor and provides among other terms and conditions for compensation payable to the City according to the following schedule: R.P. #2454

```
From the Approval Date to June 30, 2019 - $3,295/per annum For the period July 1, 2019 to June 30, 2020 - $3,353 For the period July 1, 2020 to June 30, 2021 - $3,411 For the period July 1, 2021 to June 30, 2022 - $3,469 For the period July 1, 2022 to June 30, 2023 - $3,527 For the period July 1, 2023 to June 30, 2024 - $3,585 For the period July 1, 2024 to June 30, 2025 - $3,643 For the period July 1, 2025 to June 30, 2026 - $3,701 For the period July 1, 2026 to June 30, 2027 - $3,759 For the period July 1, 2026 to June 30, 2027 - $3,759 For the period July 1, 2028 to June 30, 2029 - $3,817 For the period July 1, 2028 to June 30, 2029 - $3,875
```

the maintenance of a security deposit in the sum of \$24,000 and the insurance shall be in the amount of Two Million Dollars (\$2,000,000) per occurrence for bodily injury and property damage, One Million Dollars (\$1,000,000) for personal and advertising injury, Two Million Dollars (\$2,000,000) aggregate, and Two Million Dollars (\$2,000,000) products/completed operations.

#12 IN THE MATTER OF a proposed revocable consent modification authorizing Time Warner Condominium, to continue to maintain and use security bollards on the sidewalks of the site bounded by West 60th Street, Broadway, Columbus Circle and West 58th Street, in the Borough of Manhattan. The proposed revocable consent is for a term of ten years from July 1, 2018 to June 30, 2028, and provides among other terms and conditions for compensation payable to the City according to the following schedule: R.P. #1879

For the period from July 1, 2018 to June 30, 2028 - \$0/per annum

the maintenance of a security deposit in the sum of \$60,000 and the insurance shall be in the amount of Two Million Dollars (\$2,000,000) per occurrence for bodily injury and property damage, One Million Dollars (\$1,000,000) for personal and advertising injury, Two Million Dollars (\$2,000,000) aggregate, and Two Million Dollars (\$2,000,000) products/completed operations.

#13 IN THE MATTER OF a proposed revocable consent authorizing 333 West 84th Street Owners, Inc., to continue to maintain and use a stoop, stair, storage and planted area on the north sidewalk of West 84th Street, between West End Avenue and riverside Drive, in the Borough of Manhattan. The proposed revocable consent is for a term of ten years from July 1, 2014 to June 30, 2024, and provides among other terms and conditions for compensation payable to the City according to the following schedule: R.P. #1895

For the period July 1, 2014 to June 30, 2024 - \$25/per annum

the maintenance of a security deposit in the sum of \$2,000 and the insurance shall be in the amount of Two Million Dollars (\$2,000,000) per occurrence for bodily injury and property damage, One Million Dollars (\$1,000,000) for personal and advertising injury, Two Million Dollars (\$2,000,000) aggregate, and Two Million Dollars (\$2,000,000) products/completed operations.

**#14 IN THE MATTER OF** a proposed revocable consent authorizing The New York Public Library Astor, Lenox and Tilden Foundations, to continue to maintain and use a ramp, together with stairs on the east sidewalk of Saint Nicholas Avenue, north of West 160<sup>th</sup> Street, in the Borough of Manhattan. The proposed revocable consent is for a term of

ten years from July 1, 2016 to June 30, 2026, and provides among other terms and conditions for compensation payable to the City according to the following schedule:  ${\bf R.P.~\#1957}$ 

For the period July 1, 2016 to June 30, 2026 - \$25/per annum

there is no security deposit and the insurance shall be in the amount of Two Million Dollars (\$2,000,000) per occurrence for bodily injury and property damage, One Million Dollars (\$1,000,000) for personal and advertising injury, Two Million Dollars (\$2,000,000) aggregate, and Two Million Dollars (\$2,000,000) products/completed operations.

#15 IN THE MATTER OF a proposed revocable consent authorizing The New York Public Library Astor Lenox and Tilden Foundations, to continue to maintain and use an accessibility ramp, together with stairs on the north sidewalk of West 115<sup>th</sup> Street, west of Adam Clayton Powell Jr. Boulevard, in the Borough of Manhattan. The proposed revocable consent is for a term of ten years from July 1, 2016 to June 30, 2026, and provides among other terms and conditions for compensation payable to the City according to the following schedule: R.P. #1965

For the period July 1, 2016 to June 30, 2026 - \$25/per annum

there is no security deposit and the insurance shall be in the amount of Two Million Dollars (\$2,000,000) per occurrence for bodily injury and property damage, One Million Dollars (\$1,000,000) for personal and advertising injury, Two Million Dollars (\$2,000,000) aggregate, and Two Million Dollars (\$2,000,000) products/completed operations.

**f6-27** 

# COURT NOTICES

# SUPREME COURT

QUEENS COUNTY

■ NOTICE

QUEENS COUNTY
I.A.S. PART 38
NOTICE OF PETITION
INDEX NUMBER 701761 /2019
CONDEMNATION PROCEEDING

**IN THE MATTER OF** the Application of the CITY OF NEW YORK, relative to Acquiring Title in Fee Simple to Property located in Queens, including All or Parts of

# 162ND AVENUE BETWEEN SHELLBANK BASIN AND 95TH STREET

in the Borough of Queens, City and State of New York.

**PLEASE TAKE NOTICE** that the City of New York ("City") intends to make an application to the Supreme Court of the State of New York, Queens County, IAS Part 38, for certain relief.

The application will be made at the following time and place: At the Queens County Courthouse, located at 88-11 Sutphin Avenue, Part 38, Courtroom 116, in the Borough of Queens, City and State of New York, on March 7, 2019, at 9:30 A.M., or as soon thereafter as counsel can be heard.

The application is for an order:

- authorizing the City to file an acquisition map in the Office of the City Register;
- directing that, upon the filing of the order granting the relief sought in this petition, together with the filing of the acquisition map, title to the property shown on said map and sought to be acquired and more particularly described in this petition shall vest in the City in fee simple absolute;
- providing that the compensation which should be made to the owners of the real property sought to be acquired and described in this petition be ascertained and determined by the Court without a jury;
- 4. directing that within thirty days of entry of the order granting the relief sought in this petition, the City shall cause a Notice of Acquisition to be published in at least ten successive issues of The City Record, an official newspaper published in the City of New York, and shall serve a copy of such notice by first class mail on each condemnee or his, her, or its attorney of record; and

5. directing that each condemnee shall have a period of one calendar year from the vesting date for this proceeding, in which to file a written claim, demand or notice of appearance with the Clerk of this Court and to serve a copy of the same upon the Corporation Counsel of the City of New York, 100 Church Street, New York, NY, 10007

The City of New York, in this proceeding, intends to acquire title in fee simple absolute to certain real property where not heretofore acquired for the same purpose, for the construction of storm and sanitary sewers and replacement of water mains and appurtenances in the Borough of Queens, City and State of New York.

The real property that is to be acquired in fee simple absolute in this proceeding is described as follows:

#### 162ND AVENUE BETWEEN SHELLBANK BASIN AND 95TH STREET

All that certain plot, piece or parcel of land, situate, lying and being in the Borough and County of Queens, City and State of New York, as bounded and described as follows:

BEGINNING at a point formed by the intersection of the northerly line of the said 162nd Avenue and the easterly Pierhead and Bulkhead line of Shellbank Basin.

RUNNING THENCE eastwardly along the said northerly line of 162nd Avenue for 10.00 feet to the intersection of the said northerly line of 162nd Avenue and the westerly line of Lot 26 in Block 62 as shown on a Filed Map entitled "Revised Map of Lots Howard Beach Estates" filed April 13, 1916 in the Office of the Clerk (now Register) of the County of Queens as Map number 3432;

THENCE, southwardly deflecting 90°00′00″ to the right from the last mentioned course and along the easterly line of Shellbank Basin as shown on the said Filed Map number 3432, through the bed of the said  $162^{\rm nd}$  Avenue for 100.00 feet to a point on the southerly line of the said 162nd Avenue, said point also being the northwesterly corner of lot 1 in Block 61 as shown on the said Filed Map number 3432

THENCE, westwardly deflecting  $90^{\circ}00'00"$  to the right from the last mentioned course and along the southerly line of 162nd Avenue for 10.00 feet to the said easterly Pierhead and Bulkhead line of Shellbank Basin;

THENCE, northwardly deflecting 90°00′00″ to the right from the last mentioned course and along the said Pierhead and Bulkhead line for 100.00 feet to the point of BEGINNING.

Surveys, maps or plans of the property to be acquired are on file in the office of the Corporation Counsel of the City of New York, 100 Church Street, New York, NY 10007.

PLEASE TAKE FURTHER NOTICE that, pursuant to EDPL § 402(B)(4), any party seeking to oppose the acquisition must interpose a verified answer, which must contain specific denial of each material allegation of the petition controverted by the opponent, or any statement of new matter deemed by the opponent to be a defense to the proceeding. Pursuant to CPLR § 403, said answer must be served upon the office of the Corporation Counsel at least seven (7) days before the date that the petition is noticed to be heard.

Dated: New York, NY January 31, 2019 ZACHARY W. CARTER Corporation Counsel of the City of New York 100 Church Street New York, NY 10007 Tel. (212) 356-4064

f12-26

# PROPERTY DISPOSITION

# CITYWIDE ADMINISTRATIVE SERVICES

■ SALE

The City of New York in partnership with PropertyRoom.com posts vehicle and heavy machinery auctions online every week at: https://www.propertyroom.com/s/nyc+fleet

All auctions are open to the public and registration is free.

Vehicles can be viewed in person by appointment at:

Kenben Industries Ltd., 1908 Shore Parkway, Brooklyn, NY 11214. Phone: (718) 802-0022

m30-s11

# OFFICE OF CITYWIDE PROCUREMENT

#### ■ NOTICE

The Department of Citywide Administrative Services, Office of Citywide Procurement is currently selling surplus assets on the Internet. Visit http://www.publicsurplus.com/sms/nycdcas.ny/browse/home

To begin bidding, simply click on 'Register' on the home page.

There are no fees to register. Offerings may include but are not limited to: office supplies/equipment, furniture, building supplies, machine tools, HVAC/plumbing/electrical equipment, lab equipment, marine equipment, and more.

Public access to computer workstations and assistance with placing bids is available at the following locations:

- DCAS Central Storehouse, 66-26 Metropolitan Avenue, Middle Village, NY 11379
- DCAS, Office of Citywide Procurement, 1 Centre Street, 18th Floor, New York, NY 10007

i2-d31

#### HOUSING PRESERVATION AND DEVELOPMENT

#### ■ PUBLIC HEARINGS

All Notices Regarding Housing Preservation and Development Dispositions of City-Owned Property appear in the Public Hearing

j9-30

# **POLICE**

# ■ NOTICE

#### OWNERS ARE WANTED BY THE PROPERTY CLERK DIVISION OF THE NEW YORK CITY POLICE DEPARTMENT

The following list of properties is in the custody of the Property Clerk Division without claimants:

Motor vehicles, boats, bicycles, business machines, cameras, calculating machines, electrical and optical property, furniture, furs, handbags, hardware, jewelry, photographic equipment, radios, robes, sound systems, surgical and musical instruments, tools, wearing apparel, communications equipment, computers, and other miscellaneous articles.

Items are recovered, lost, abandoned property obtained from prisoners, emotionally disturbed, intoxicated and deceased persons; and property obtained from persons incapable of caring for themselves.

Inquiries relating to such property should be made in the Borough concerned, at the following office of the Property Clerk.

# FOR MOTOR VEHICLES (All Boroughs):

- Springfield Gardens Auto Pound, 174-20 North Boundary Road, Queens, NY 11430, (718) 553-9555
- Erie Basin Auto Pound, 700 Columbia Street, Brooklyn, NY 11231,  $(718)\ 246-2030$

#### FOR ALL OTHER PROPERTY

- Manhattan 1 Police Plaza, New York, NY 10038, (646) 610-5906
- Brooklyn 84th Precinct, 301 Gold Street, Brooklyn, NY 11201, (718) 875-6675
- Bronx Property Clerk 215 East 161 Street, Bronx, NY 10451, (718) 590-2806
- Queens Property Clerk 47-07 Pearson Place, Long Island City, NY 11101, (718) 433-2678
- Staten Island Property Clerk 1 Edgewater Plaza, Staten Island, NY 10301, (718) 876-8484

# PROCUREMENT

#### "Compete To Win" More Contracts!

Thanks to a new City initiative - "Compete To Win" - the NYC Department of Small Business Services offers a new set of FREE services to help create more opportunities for minority and women-owned businesses to compete, connect and grow their business with the City. With NYC Construction Loan, Technical Assistance, NYC Construction Mentorship, Bond Readiness, and NYC Teaming services, the City will be able to help even more small businesses than before.

● Win More Contracts at nyc.gov/competetowin

"The City of New York is committed to achieving excellence in the design and construction of its capital program, and building on the tradition of innovation in architecture and engineering that has contributed to the City's prestige as a global destination. The contracting opportunities for construction/construction services and construction-related services that appear in the individual agency listings below reflect that commitment to excellence."

#### HHS ACCELERATOR

To respond to human services Requests for Proposals (RFPs), in accordance with Section 3-16 of the Procurement Policy Board Rules of the City of New York ("PPB Rules"), vendors must first complete and submit an electronic prequalification application using the City's Health and Human Services (HHS) Accelerator System. The HHS Accelerator System is a web-based system maintained by the City of New York for use by its human services Agencies to manage procurement. The process removes redundancy by capturing information about boards, filings, policies, and general service experience centrally. As a result, specific proposals for funding are more focused on program design, scope, and budget.

Important information about the new method

- Prequalification applications are required every three years.
- Documents related to annual corporate filings must be submitted on an annual basis to remain eligible to compete.
- Prequalification applications will be reviewed to validate compliance with corporate filings, organizational capacity, and relevant service experience.
- Approved organizations will be eligible to compete and would submit electronic proposals through the system.

The Client and Community Service Catalog, which lists all Prequalification service categories and the NYC Procurement Roadmap, which lists all RFPs to be managed by HHS Accelerator may be viewed at http://www.nyc.gov/html/hhsaccelerator/html/ roadmap/roadmap.shtml. All current and prospective vendors should frequently review information listed on roadmap to take full advantage of upcoming opportunities for funding.

#### Participating NYC Agencies

HHS Accelerator, led by the Office of the Mayor, is governed by an Executive Steering Committee of Agency Heads who represent the following NYC Agencies:

Administration for Children's Services (ACS)

Department for the Aging (DFTA)
Department of Consumer Affairs (DCA)
Department of Corrections (DOC)

Department of Health and Mental Hygiene (DOHMH)

Department of Homeless Services (DHS)

Department of Probation (DOP)

Department of Small Business Services (SBS)

Department of Youth and Community Development (DYCD)

Housing and Preservation Department (HPD) Human Resources Administration (HRA)

Office of the Criminal Justice Coordinator (CJC)

To sign up for training on the new system, and for additional information about HHS Accelerator, including background materials, user guides and video tutorials, please visit www.nyc.gov/hhsaccelerator.

#### ADMINISTRATION FOR CHILDREN'S SERVICES

#### ■ INTENT TO AWARD

Human Services/Client Services

**EVENING REPORTING CENTER** - Demonstration Project - Testing or experimentation is required - PIN#06819D0002 - Due 3-1-19 at 5:00 P.M.

The Administration for Children's Services (ACS) Division of Youth and Family Justice (DYFJ), intends to enter into a demonstration project for an Evening Reporting Center (ERC). The ERC is an innovative approach to providing support and supervision to adjudicated juvenile delinquents who have been placed in ACS's Close to Home program, and who are residing in the community. ACS intends contract with the Jamaica YMCA, located at 89-25 Parsons Boulevard, Jamaica, NY 11432, for this demonstration project. The ERC model leverages the experiences of the Jamaica YMCA to engage youth and families, as well as evidence-based approaches such as Motivational Interviewing, Stages of Change model and Restorative Practice, to keep adjudicated youth safely in the community and to promote positive outcomes for youth.

This notice is for informational purposes only. Organizations interested in a future solicitation for these services, are invited to do so by enrolling in New York City's Health and Human Services Accelerator, at www.nyc.gov/hhsaccelerator.

*Use the following address* unless otherwise specified in notice, to secure, examine or submit bid/proposal documents, vendor prequalification and other forms; specifications/blueprints; other information; and for opening and reading of bids at date and time specified above.

Administration for Children's Services, 150 William Street, 9th Floor, New York, NY 10038. Michael Walker (212) 341-3617; michael.walker2@acs.nyc.gov

f19-25

#### CITYWIDE ADMINISTRATIVE SERVICES

#### OFFICE OF CITYWIDE PROCUREMENT

■ AWARD

Goods

TRUCK, (26,000 GVW) DUMP W/VARIOUS BODIES - Competitive Sealed Bids - PIN#8571700049 - AMT: \$3,357,427.00 - TO: Gabrielli Truck Sales Ltd, 153-20 South Conduit Avenue, Jamaica, NY 11434.

• f20

# CORRECTION

# CENTRAL OFFICE OF PROCUREMENT

■ INTENT TO AWARD

Goods

**SECURITY DOORS/WINDOWS AND ACCESSORIES** - Sole Source - Available only from a single source - PIN#2-2804-5000-2019 - Due 3-4-19 at 11:00 A.M.

The New York City Department of Correction (DOC), is required to provide secure locking devices, hardware and parts, in order to ensure a safe and secure detention environment. The Department of Correction is currently in the process of replacing and upgrading cell doors throughout the department. Several of DOC's facilities were originally constructed with unique and specialized jail cell locking and release mechanisms, manufactured by Willo Products built into the facility's infrastructure. It is essential for the security, safety, and good operating order of a high security correctional environment that cell locking devices are operable as designed and maintained as required.

*Use the following address* unless otherwise specified in notice, to secure, examine or submit bid/proposal documents, vendor prequalification and other forms; specifications/blueprints; other information; and for opening and reading of bids at date and time specified above.

Correction, 75-20 Astoria Boulevard, Suite 160, East Elmhurst, NY 11370. Steven Stein (718) 546-0675; Fax: (718) 278-6205; steven.stein@doc.nyc.gov

#### DESIGN AND CONSTRUCTION

#### PROFESSIONAL CONTRACTS

■ SOLICITATION

Construction/Construction Services

RESIDENT ENGINEERING INSPECTION SERVICES -Competitive Sealed Proposals - Judgment required in evaluating proposals - PIN# 8502019HW0028P - Due 3-20-19 at 4:00 P.M.

SANDR02, for the Reconstruction of Far Rockaway and Urban Design Street Scape, Borough of Queens. All qualified and interested firms are advised to download the Request for Proposal, at http://ddcftp.nyc.gov/rfpweb/, from February 20, 2019, or contact the person listed for this RFP.

Procurement and Sourcing Solutions Portal (PASSPort) Disclosure Filing (formerly known as Vendor Information Exchange System (VENDEX) Forms or Certificate of No Change).

All organizations intending to do business with the City of New York, must complete a disclosure process in order to be considered for a contract. This disclosure process was formerly completed using Vendor Information Exchange System (VENDEX) paper-based forms. Beginning in summer 2017, the City of New York, will move collection of vendor disclosure information online. In anticipation of awards, proposers to Resident Engineering Inspection Services for the Reconstruction of Far Rockaway and Urban Design Street Scape, Borough of Queens, must create online accounts in the new Procurement and Sourcing Solutions Portal (PASSPort), and file all disclosure information when the system becomes available. Paper submissions, including certifications of no changes to existing VENDEX packages, will not be accepted in lieu of complete online filings. For more information about PASSPort, please visit www.nyc.gov/passport.

This procurement is subject to participation goals for MBEs and/or WBEs, as required by Section 6-129 of the New York City Administrative Code.

Use the following address unless otherwise specified in notice, to secure, examine or submit bid/proposal documents, vendor prequalification and other forms; specifications/blueprints; other information; and for opening and reading of bids at date and time specified above.

Design and Construction, 30-30 Thomson Avenue, 4th Floor, Long Island City, NY 11101. Maritza Ortega (718) 391-1542; ortegama@ddc.nyc.gov

Accessibility questions: For additional accessibility requests or inquiries, contact DDC's Disability Services Facilitator (718) 391-2815, or accessibility @ddc.nyc.gov, by: Wednesday, March 13, 2019, 4:00 P.M.



**☞** f20

# EMERGENCY MANAGEMENT

## AGENCY CHIEF CONTRACTING OFFICER

■ SOLICITATION

Services (other than human services)

**OUT OF HOME MARKETING SERVICES REBID** - Competitive Sealed Proposals - Judgment required in evaluating proposals - PIN#01719P0001 - Due 3-13-19 at 4:00 P.M.

NYC Emergency Management (NYCEM), seeks a qualified vendor, to provide Out-of-Home Marketing Services - placing advertisements in nontraditional spaces, that include, but are not limited to: check cashing offices, laundromats, convenience stores, coffee cups, deli bags, ATM toppers, pharmacy bags in independent pharmacies, nail/hair/barber shops, wrapped coffee carts and food cart umbrellas - to reach New Yorkers, both Citywide and in specific neighborhoods. The goal is to promote the Agency's various campaigns and initiatives, including Notify NYC (the City of New York's free, official emergency communications program), the Know Your Zone hurricane awareness campaign, and more.

Use the following address unless otherwise specified in notice, to secure, examine or submit bid/proposal documents, vendor prequalification and other forms; specifications/blueprints; other information; and for opening and reading of bids at date and time specified above.

Emergency Management, 165 Cadman Plaza East, Brooklyn, NY 112011-0007. Simone Gainey (718) 422-4659; Fax: (718) 246-6011; sgainey@oem.nyc.gov

#### ENVIRONMENTAL PROTECTION

■ AWARD

Goods and Services

#### DOOR INSTALLATION AND ACCESS CONTROL SYSTEM

- Innovative Procurement - Other - PIN#9010326 - AMT: \$99,792.78 - TO: Care Security Systems Inc, 7 Hermion Road, Montebello, NY 10901.

MWBE Innovative Procurement.

**ኇ** f20

# **FINANCE**

#### ADMINISTRATION AND PLANNING

■ INTENT TO AWARD

Services (other than human services)

**COURT ASSETS TRACKING SYSTEMS** - Negotiated Acquisition - Available only from a single source - PIN#83618TYLEREXT1 - Due 3-1-19 at 3:00 P.M.

This is a notice of intent, to enter into negotiations for a two (2) year extension of the current contract for Tyler Technologies's Court Asset Tracking System (CATS) for the Department of Finance, Treasury Division.

*Use the following address* unless otherwise specified in notice, to secure, examine or submit bid/proposal documents, vendor prequalification and other forms; specifications/blueprints; other information; and for opening and reading of bids at date and time specified above.

Finance, 1 Centre Street, Room 1040, New York, NY 10007. Tia Clarke (212) 602-7128; Fax: (212) 602-7206; clarket@finance.nyc.gov

f14-21

#### FIRE DEPARTMENT

#### FISCAL SERVICES

■ AWARD

Construction Related Services

#### GENERAL CONSTRUCTION SERVICES- ON CALL- BK/SI

- Competitive Sealed Bids PIN#057180000648 AMT: \$42,767,730.00
- TO: ZHL Group, Inc., 2383 McDonald Avenue, Brooklyn, NY 11201.

Vendor Source ID # 92706.

EPIN # 05718B0006001.

**ኇ** f20

#### HEALTH AND MENTAL HYGIENE

■ AWARD

Human Services/Client Services

# CHILDREN'S SERVICES, MEDICAL AND MENTAL HEALTH

- Negotiated Acquisition Other PIN#18MR008608R0X00 AMT: \$190,000.00 TO: Montefiore Medical Center, 111 East 210th Street, Bronx, NY 10467.
- HEALTH CARE MANAGEMENT SERVICES INCLUDING MANAGED CARE SERV BP/City Council Discretionary PIN#19HN036901R0X00 AMT: \$200,000.00 TO: Sloan-Kettering Institute for Cancer Research, 1275 York Avenue, New York, NY 10065-6007.
- MENTAL HEALTH SERVICES FOR ADULTS BP/City Council Discretionary PIN# 19CR021701R0X00 AMT: \$273,437.00 TO: Astoria Queens Shareing and Careing Inc, 4502 Ditmars Boulevard, Suite 1016, Astoria, NY 11105.

#### PARKS AND RECREATION

■ VENDOR LIST

Construction Related Services

PREQUALIFIED VENDOR LIST: GENERAL CONSTRUCTION, NON-COMPLEX GENERAL CONSTRUCTION SITE WORK ASSOCIATED WITH NEW YORK CITY DEPARTMENT OF PARKS AND RECREATION ("DPR" AND/OR "PARKS") PARKS AND PLAYGROUNDS CONSTRUCTION AND RECONSTRUCTION PROJECTS.

NYC DPR is seeking to evaluate and pre-qualify a list of general contractors (a "PQI") exclusively to conduct non-complex general construction site work involving the construction and reconstruction of NYC DPR parks and playgrounds projects not exceeding \$3 million per contract ("General Construction").

By establishing contractor's qualification and experience in advance, NYC DPR will have a pool of competent contractors from which it can draw to promptly and effectively reconstruct and construct its parks, playgrounds, beaches, gardens and green-streets. NYC DPR will select contractors from the General Construction PQL for non-complex general construction site work of up to \$3,000,000.00 per contract, through the use of a Competitive Sealed Bid solicited from the PQL generated from this RFQ.

The vendors selected for inclusion in the General Construction PQL, will be invited to participate in the NYC Construction Mentorship. NYC Construction Mentorship focuses on increasing the use of small NYC contracts, and winning larger contracts with larger values. Firms participating in NYC Construction Mentorship will have the opportunity to take management classes and receive on-the-job training provided by a construction management firm.

NYC DPR will only consider applications for this General Construction PQL from contractors who meet any one of the following criteria:

- 1) The submitting entity must be a Certified Minority/Woman Business enterprise  $(M/WBE)^*$ ;
- 2) The submitting entity must be a registered joint venture or have a valid legal agreement as a joint venture, with at least one of the entities in the joint venture being a certified M/WBE\*;
- 3) The submitting entity must indicate a commitment to sub-contract no less than 50 percent of any awarded job to a certified M/WBE for every work order awarded.
- \* Firms that are in the process of becoming a New York City-Certified M/WBE, may submit a PQL application and submit a M/WBE Acknowledgement Letter, which states the Department of Small Business Services has begun the Certification process.

Application documents may also be obtained online at:  $http://a856\text{-internet.nyc.gov/nycvendoronline/home.asap.}; or \\ http://www.nycgovparks.org/opportunities/business.$ 

Use the following address unless otherwise specified in notice, to secure, examine or submit bid/proposal documents, vendor pre-qualification and other forms; specifications/blueprints; other information; and for opening and reading of bids at date and time specified above. Parks and Recreation, Olmsted Center Annex, Flushing Meadows-Corona Park, Flushing, NY 11368. Alicia H. Williams (718) 760-6925; Fax: (718) 760-6885; dmwbe.capital@parks.nyc.gov

j2-d31

#### CONTRACTS

■ SOLICITATION

Construction/Construction Services

**RECONSTRUCTION OF A PARK** - Competitive Sealed Bids - PIN#M113-118M - Due 3-15-19 at 10:30 A.M.

The Reconstruction of Joseph C. Sauer Park, located on East 12th Street, between Avenues A and B, Borough of Manhattan.

E-Pin#: 84619B0081.

This procurement is subject to participation goals for MBEs and/or WBEs, as required by Local Law 1 of 2013.

This Contract is subject to Apprenticeship Program Requirements.

Bid Security: Bid Bond in the amount of 10 percent of Bid Amount or Bid Deposit in the amount of 5 percent of Bid Amount.

The cost estimate range is: \$3,000,000.00 - \$5,000,000.00.

To request the Plan Holder's List, please call the Blue Print Room, at  $\left(718\right)760\text{-}6576.$ 

To manage your vendor name and commodity codes on file with the City of New York, please go to New York City's Procurement and Sourcing Solutions Portal (PASSPort), at https://a858-login.nyc.gov/osp/a/t1/auth/saml2/sso. To manage or update your email, address or contact information, please go to New York City's Payee Informational Portal, at https://a127-pip.nyc.gov/webapp/PRDPCW/SelfService.

Bid documents are available for a fee of \$25.00 in the Blueprint Room, Room #64, Olmsted Center, from 8:00 A.M. to 3:00 P.M. The fee is payable by company check or money order to the City of New York, Parks and Recreation. A separate check/money order is required for each project. The company name, address and telephone number as well as the project contract number must appear on the check/money order. Bidders should ensure that the correct company name, address, telephone number and email address information are submitted by your company/messenger service when picking up bid documents.

Use the following address unless otherwise specified in notice, to secure, examine or submit bid/proposal documents, vendor prequalification and other forms; specifications/blueprints; other information; and for opening and reading of bids at date and time specified above.

specified above.
Parks and Recreation, Olmsted Center, Room 64, Flushing Meadows-Corona Park, Flushing, NY 11368. Kylie Murphy (718) 760-6855; kylie.murphy@parks.nyc.gov

**≠** f20

# **SANITATION**

# AGENCY CHIEF CONTRACTING OFFICE

■ AWARD

Goods and Services

WHEELS, PARTS, AND ACCESSORIES - Innovative Procurement - Other - PIN#20195090230 - AMT: \$100,000.00 - TO: Finesse Creations Inc., 3004 Avenue J, Brooklyn, NY 11210.

MWBE Award.

**ኇ** f20

# CONTRACT AWARD HEARINGS

NOTE: LOCATION(S) ARE ACCESSIBLE TO INDIVIDUALS USING WHEELCHAIRS OR OTHER MOBILITY DEVICES. FOR FURTHER INFORMATION ON ACCESSIBILITY OR TO MAKE A REQUEST FOR ACCOMMODATIONS, SUCH AS SIGN LANGUAGE INTERPRETATION SERVICES, PLEASE CONTACT THE MAYOR'S OFFICE OF CONTRACT SERVICES (MOCS) VIA E-MAIL AT DISABILITYAFFAIRS@MOCS.NYC.GOV OR VIA PHONE AT (212) 788-0010. ANY PERSON REQUIRING REASONABLE ACCOMMODATION FOR THE PUBLIC HEARING SHOULD CONTACT MOCS AT LEAST THREE (3) BUSINESS DAYS IN ADVANCE OF THE HEARING TO ENSURE AVAILABILITY.



#### **ENVIRONMENTAL PROTECTION**

■ PUBLIC HEARINGS

## THIS PUBLIC HEARING HAS BEEN CANCELED.

**NOTICE IS HEREBY GIVEN** that a Public Hearing, will be held, at the Department of Environmental Protection Offices, at 59-17 Junction Boulevard, 17<sup>th</sup> Floor, Conference Room, Flushing, NY, on February 21, 2019, commencing at 10:00 A.M. on the following:

IN THE MATTER OF a proposed Purchase between the Department of Environmental Protection and Pina M. Inc, 16 West Main Street, 2nd Floor, Freehold, NJ 07728, for Telog Data Logger Equipment. The Contract term shall be 5 months from the date of the written notice to proceed. The Contract amount shall be \$124,915.80—Location: Citywide: Pin 9002625.

Contract was selected by Innovative Procurement, pursuant to Section 3-12(e) of the PPB Rules.

A copy of the Purchase may be inspected, at the Department of Environmental Protection, 59-17 Junction Boulevard,  $17^{\rm th}$  Floor, Bid

Room, Flushing, NY 11373, on business days, from February 5, 2019 to February 21, 2019, between the hours of 9:30 A.M. - 12:00 P.M. and from 1:00 P.M. - 4:00 P.M.

Pursuant to Section 2-11(c)(3) of the Procurement Policy Board Rules, if DEP does not receive, by February 12, 2019, from any individual, a written request, to speak at this hearing, then DEP need not conduct this hearing. Written notice should be sent, to Mr. Noah Shieh, NYCDEP, 59-17 Junction Boulevard, 17th Floor, Flushing, NY 11373, or via email, to noahs@dep.nyc.gov.

Note: Individuals requesting Sign Language Interpreters, should contact Mr. Noah Shieh, Office of the Agency Chief Contracting Officer, 59-17 Junction Boulevard, 17th Floor, Flushing, NY 11373, (718) 595-3241, no later than FIVE (5) BUSINESS DAYS PRIOR TO THE PUBLIC HEARING.

**≠** f20

**ず** f20

#### SMALL BUSINESS SERVICES

■ PUBLIC HEARINGS

New York, NY 10017

NOTICE IS HEREBY GIVEN that a Contract Public Hearing, will be held on Thursday, February 28, 2019, in Spector Hall, 22 Reade Street, Borough of Manhattan, commencing at 10:00 A.M. on the following:

**IN THE MATTER OF** a proposed contract between the Department of Small Business Services (DSBS) and the contractor listed below, to support the creation of jobs in worker cooperative businesses. The term of the contract shall be for 12 months from July 1, 2017 to June 30, 2018.

Contractor/AddressAmountE-PIN #Manhattan Chamber of<br/>Commerce Foundation<br/>575 Fifth Avenue, 14th Floor\$123,000.0080119L0034001

The proposed contractor is being funded through City Council Discretionary Funds appropriation, pursuant to Section 1-02 (e) of the Procurement Policy Board Rules.

A draft copy of the proposed contract is available for public inspection, at the Department of Small Business Services, 110 William Street, 7th Floor, New York, NY 10038, from February 19, 2019 to February 28, 2019, excluding weekends and holidays, from 9:00 A.M. to 5:00 P.M.



# SPECIAL MATERIALS

# COMPTROLLER

■ NOTICE

NOTICE OF ADVANCE PAYMENT OF AWARDS, PURSUANT TO THE STATUTES IN SUCH cases made and provided, notice is hereby given that the Comptroller of the City of New York, will be ready to pay, at 1 Centre Street, Room 629, New York, NY 10007, 2/7/2019, to the person or persons legally entitled an amount as certified to the Comptroller by the Corporation Counsel on damage parcels, as follows:

 Damage
 Parcel No.
 Block
 Lot

 3
 411
 24

 2
 418
 1

Acquired in the proceeding entitled: GOWANUS CANAL SUPERFUND, PHASE I subject to any liens and encumbrances of record on such property. The amount advanced shall cease to bear interest on the specified date above.

Scott M. Stringer Comptroller

f7-21

#### FINANCE

■ NOTICE

#### NOTICE OF INTEREST RATES ON NEW YORK CITY INCOME AND EXCISE TAXES

Pursuant to the power vested in the Commissioner of Finance, by 11-537(f)(1), 11-687(5)a, 11-715(h)(1), 11-817(g)(1), 11-905(g) (1), 11-114(g)(1), 11-1213(g)(1), 11-1317(d)(2), 11-1413(g)(1), 11-2114(g)(1), 11-2414(g)(1), 11-2515(g)(1) of the Administrative Code of the City of New York

**NOTICE IS HEREBY GIVEN** of the interest rates to be set for the period April 1, 2019 through June 30, 2019, for underpayments and, where applicable, overpayments of New York City income and excise taxes.

Interest on overpayments of the following taxes that remain or become overpaid on or after April 1, 2019, is to be paid at the rate of 5%:

City Business Taxes (General Corporation Tax, Banking Corporation Tax and Business Corporation Tax) (Chapter 6 of Title 11 of the Administrative Code of the City of New York) City Unincorporated Business Income Tax

(Chapter 5 of Title 11 of the Administrative Code of the City of New York)

Tax upon Foreign and Alien Insurers (Chapter 9 of Title 11 of the Administrative Code of the City of New York)

Interest on underpayments of the following taxes and charges that remain or become underpaid on or after April 1, 2019, is to be paid at the rate of 10%:

City Unincorporated Business Income Tax (Chapter 5 of Title 11 of the Administrative Code of the City of New York)

City Business Taxes (General Corporation Tax, Banking Corporation Tax and Business Corporation Tax) (Chapter 6 of Title 11 of the Administrative Code of the City of New York)

Commercial Rent or Occupancy Tax (Chapter 7 of Title 11 of the Administrative Code of the City of New York)

Tax on Commercial Motor Vehicles and Motor Vehicles for Transportation of Passengers (Chapter 8 of Title 11 of the Administrative Code of the City of New York)

Tax Upon Foreign and Alien Insurers (Chapter 9 of Title 11 of the Administrative Code of the City of New York)

Utility Tax

(Chapter 11 of Title 11 of the Administrative Code of the City of New York)

Horse Race Admissions Tax (Chapter 12 of Title 11 of the Administrative Code of the City of New York)

Cigarette Tax

(Chapter 13 of Title 11 of the Administrative Code of the City of New York)

Tax on Transfer of Taxicab Licenses (Chapter 14 of Title 11 of the Administrative Code of the City of New York)

Real Property Transfer Tax (Chapter 21 of Title 11 of the Administrative Code of the City of New York)

Tax on Retail Licensees of the State Liquor Authority (Chapter 24 of Title 11 of the Administrative Code of the City of New York)

Tax on Occupancy of Hotel Rooms (Chapter 25 of Title 11 of the Administrative Code of the City of New York)

Questions regarding this notice, may be directed, to the New York City Department of Finance, Legal Affairs Division, 345 Adams Street, 3rd Floor, Brooklyn, NY 11201, (718) 488-2498.

#### HOUSING PRESERVATION AND DEVELOPMENT

■ NOTICE

#### REQUEST FOR COMMENT REGARDING AN APPLICATION FOR A CERTIFICATION OF NO HARASSMENT

Notice Date: February 15, 2019

To: Occupants, Former Occupants, and Other Interested
Parties

]	Property: <u>Address</u>	Application #	<b>Inquiry Period</b>
	27 West 11 <sup>th</sup> Street, Manhattan	12/19	January 3, 2016 to Present
	14A Monroe Street, Manhattan	14/19	January 9, 2016 to Present
	515 West 145 <sup>th</sup> Street, Manhattan	2/19	January 18, 2016 to Present
	209 East 34 <sup>th</sup> Street, Manhattan	4/19	January 23, 2016 to Present

#### Authority: SRO, Administrative Code §27-2093

Before the Department of Buildings can issue a permit for the alteration or demolition of a single room occupancy multiple dwelling, the owner must obtain a "Certification of No Harassment" from the Department of Housing Preservation and Development ("HPD") stating that there has not been harassment of the building's lawful occupants during a specified time period. Harassment is conduct by an owner that is intended to cause, or does cause, residents to leave or otherwise surrender any of their legal occupancy rights. It can include, but is not limited to, failure to provide essential services (such as heat, water, gas, or electricity), illegally locking out building residents, starting frivolous lawsuits, and using threats or physical force.

The owner of the building identified above has applied for a Certification of No Harassment. If you have any comments or evidence of harassment at this building, please notify HPD at CONH Unit, 100 Gold Street, 6th Floor, New York, NY 10038, by letter postmarked not later than 30 days from the date of this notice or by an in-person statement made within the same period. To schedule an appointment for an in-person statement, please call (212) 863-5277 or (212) 863-8211.

f15-26

#### REQUEST FOR COMMENT REGARDING AN APPLICATION FOR A CERTIFICATION OF NO HARASSMENT

Notice Date: February 15, 2019

To: Occupants, Former Occupants, and Other Interested Parties

Property: Address	Application #	<b>Inquiry Period</b>
435 West 48 <sup>th</sup> Street, Manhattan	1/19	January 4, 2004 to Present
359 West 46 <sup>th</sup> Street, Manhattan	3/19	January 22, 2004 to Present

#### Authority: Special Clinton District, Zoning Resolution §96-110

Before the Department of Buildings can issue a permit for the alteration or demolition of a multiple dwelling in certain areas designated in the Zoning Resolution, the owner must obtain a "Certification of No Harassment" from the Department of Housing Preservation and Development ("HPD") stating that there has not been harassment of the building's lawful occupants during a specified time period. Harassment is conduct by an owner that is intended to cause, or does cause, residents to leave or otherwise surrender any of their legal occupancy rights. It can include, but is not limited to, failure to provide essential services (such as heat, water, gas, or electricity), illegally locking out building residents, starting frivolous lawsuits, and using threats or physical force.

The owner of the building identified above has applied for a Certification of No Harassment. If you have any comments or evidence of harassment at this building, please notify HPD at CONH Unit, 100 Gold Street, 6th Floor, New York, NY 10038, by letter postmarked not later than 30 days from the date of this notice or by an in-person statement made within the same period. To schedule an appointment for an in-person statement, please call (212) 863-5277 or (212) 863-8211.

# REQUEST FOR COMMENT REGARDING AN APPLICATION FOR A CERTIFICATION OF NO HARASSMENT PILOT PROGRAM

Notice Date: February 15, 2019

Occupants, Former Occupants, and Other Interested

Parties

Property: Address	Application #	<b>Inquiry Period</b>
24 Charles Street, Manhattan	11/19	January 2, 2014 to Present
864 Elton Street, Brooklyn a/k/a 841-843 Stanley Avenue	13/19	January 7, 2014 to Present
684 Flushing Avenue, Brooklyn	15/19	January 16, 2014 to Present

#### **Authority:** Pilot Program Administrative Code §27-2093.1, §28-505.3

Before the Department of Buildings can issue a permit for the alteration or demolition of a multiple dwelling on the Certification of No Harassment Pilot Program building list, the owner must obtain a "Certification of No Harassment" from the Department of Housing Preservation and Development ("HPD") stating that there has not been harassment of the building's lawful occupants during a specified time period. Harassment is conduct by an owner that is intended to cause, or does cause, residents to leave or otherwise surrender any of their legal occupancy rights. It can include, but is not limited to, failure to provide essential services (such as heat, water, gas, or electricity), illegally locking out building residents, starting frivolous lawsuits, and using threats or physical force.

The owner of the building identified above has applied for a Certification of No Harassment. If you have any comments or evidence of harassment at this building, please notify HPD at CONH Unit, 100 Gold Street, 6th Floor, New York, NY 10038, by letter postmarked not later than 45 days from the date of this notice or by an in-person statement made within the same period. To schedule an appointment for an in-person statement, please call (212) 863-5277 or (212) 863-8211.

f15-26

# MAYOR'S OFFICE OF CONTRACT SERVICES

#### ■ NOTICE

Notice of Intent to Issue New Solicitation Not Included in FY 2019 Annual Contracting Plan and Schedule

NOTICE IS HEREBY GIVEN that the Mayor will be issuing the following solicitation not included in the FY 2019 Annual Contracting Plan and Schedule that is published, pursuant to New York City Charter §312(a):

Agency: HRA/DSS

Description of services: Hardware/Software procurement of 30th Street

Bellevue Diversion Project

Start date of the proposed contract: 4/1/2019 End date of the proposed contract: 3/31/2022

Method of solicitation the agency intends to utilize: Intergovernmental Personnel in substantially similar titles within agency: None

Headcount of personnel in substantially similar titles within agency: 0

**≠** f20

BLACKWELL

#### CHANGES IN PERSONNEL

DEPARTMENT OF CORRECTION FOR PERIOD ENDING 01/11/19

			TITLE					
NAME			NUM	SALARY	ACTION	PROV	EFF DATE	AGENCY
JORDAN	HOLGER	G	91717	\$409.7800	RETIRED	NO	01/02/19	072
LESLIE	DANIELLE		70410	\$48371.0000	RESIGNED	NO	01/03/19	072
LOPEZ	DAVID		70410	\$44333.0000	RESIGNED	NO	12/20/18	072
LOUIS	LAMONTE	Ρ	06316	\$67228.0000	APPOINTED	YES	12/30/18	072
MAXWELL	TYREE	В	70410	\$48371.0000	TERMINATED	NO	12/29/18	072

DEI	PARTMENT	OF	COI	RECTI	NC
FOR	PERIOD	END	ING	01/11	/19

			TITLE					
NAME			NUM	SALARY	ACTION	PROV	EFF DATE	AGENCY
MCLAUGHLIN	CARLEEN	G	60948	\$88577.0000	RESIGNED	NO	12/23/18	072
MORRISH	CHAZ		70410	\$52170.0000	RESIGNED	NO	01/03/19	072
MURPHY JR	MICHAEL	D	92508	\$38275.0000	APPOINTED	NO	09/28/18	072
NIEVES	JENNIFER	E	56058	\$52524.0000	APPOINTED	YES	12/30/18	072

RECORD								835
OLMO	STEVEN	P	06316	\$56473.0000	APPOINTED	YES	01/02/19	072
PEOPLES PEREZ	STEVE FRANKIE		31142 92508	\$125132.0000 \$33872.0000	INCREASE APPOINTED	YES NO	12/02/18 12/30/18	072 072
PERSAD	KELLY	N	50910	\$76399.0000	DECREASE	YES	12/16/18	072
PHILLIPS	EZRA	D	56058	\$52524.0000	INCREASE	YES	01/03/19	072
PINGLING	AMMAL		70410	\$48371.0000	TERMINATED	NO	12/28/18	072
RAZZOUKI	SALAH	1/	70410	\$44333.0000	RESIGNED	NO NO	12/30/18	072 072
RIDDICK ROSARIO	DANIEL CESAR	M A	70410 70410	\$52170.0000 \$85292.0000	RESIGNED RETIRED	NO	12/29/18 01/01/19	072
SALDARRIAGA CAR		A	06316	\$56473.0000	APPOINTED	YES	12/30/18	072
SMITH	SEAN	A	70410	\$85292.0000	RESIGNED	NO	12/20/18	072
SOLDANO	CLAUDIA		70410	\$44333.0000	RESIGNED	NO	12/26/18	072
SOLLECITO	CHARLES	C	70410	\$52170.0000	RESIGNED	NO NO	12/18/18 12/27/18	072
SOTO STRONG	TAKARA	s	1002C 30081	\$73130.0000 \$50763.0000	RESIGNED RESIGNED	NO	12/21/18	072 072
TAYLOR	MICHELLE		06316	\$56473.0000	APPOINTED	YES	01/02/19	072
THOMPSON	THEODORE		70410	\$43042.0000	RESIGNED	NO	06/27/17	072
TITTLE	AMADI	K	06316	\$56473.0000	APPOINTED	YES	12/30/18	072
VICE	KISHA	K	70410	\$85292.0000	DISMISSED	NO	01/02/19	072
WRIGHT	KARL	A	06316	\$67228.0000	APPOINTED	YES	12/30/18	072
				ORS OFFICE OF C				
			TITLE	OR PERIOD ENDIN				
NAME	VDT OFF	2.5	NUM	SALARY	ACTION		EFF DATE	AGENCY
BROWN PHAM	KRISTINE		0527A 0527A	\$103000.0000 \$95000.0000	APPOINTED RESIGNED	YES	12/23/18 10/14/18	082 082
PHAM	PP17WDF1	G	052/A	\$95000.0000	RESIGNED	ILS	10/14/10	002
				PUBLIC ADV	OCATE			
				OR PERIOD ENDIN	IG 01/11/19			
			TITLE		. am			
NAME BROWER	ANINTA		NUM 94501	\$ALARY \$132925 0000	ACTION		01/01/19	AGENCY
FUHRMAN	ANNA JASON	м	94501 94498	\$132925.0000 \$90396.9300	RESIGNED RESIGNED	YES	01/01/19	101 101
HOVA	JARRET	44	60809	\$112475.0000	RESIGNED	YES	01/01/19	101
JAMES	LETITIA	A	94495	\$184800.0000	RESIGNED	YES	01/01/19	101
JOHNSON	TAI	D	94508	\$88650.7500	RESIGNED	YES	01/04/19	101
KEMPNER	DELANEY	C	94508	\$76687.5000	RESIGNED	YES	01/01/19	101
KHAN	MUHAMMAD		94501	\$166872.0000	RESIGNED	YES	01/01/19	101
PRICE RUBIN	SHELLIE MORGAN	G D	94497 94497	\$54233.4000 \$63395.0000	RESIGNED RESIGNED	YES	12/29/18 01/05/19	101 101
SCHIMMEL	LAWRENCE		94498	\$140483.7100	RESIGNED	YES	01/03/19	101
SHABSHAIKHES	JONATHAN		94497	\$55276.3500	RESIGNED	YES	01/04/19	101
NAME			F TITLE NUM	CITY COUN OR PERIOD ENDIN SALARY		DDO17	EFF DATE	AGENCY
ATTIA	SORAYA	N	94425	\$18.0000	APPOINTED	YES	12/27/18	102
BRADFORD	PATRICK	A	94451	\$148263.0000	RESIGNED	YES	12/25/18	102
CEILEMA	MARILYN	I	94074	\$36400.0000	RESIGNED	YES	12/29/18	102
FORST	ROBIN		94074	\$80000.0000	APPOINTED	YES	01/02/19	102
GIUNTA	PETER	R	94074	\$65000.0000	RESIGNED	YES	01/01/19	102
LEVERS MANIGAULT	ANNA SHANNON	C	94435 30166	\$87000.0000 \$82615.0000	INCREASE RESIGNED	YES	12/23/18 09/02/14	102 102
MARTIN	EDWINA	F	94074	\$73500.0000	RESIGNED	YES	01/01/19	102
MASSALAY ELLIS	TRISTAN	A	94074	\$55000.0000	RESIGNED	YES	12/23/18	102
MERRILL	JEANETTE	M	94069	\$76688.0000	RESIGNED	YES	12/30/18	102
RAMOS	CARMEN	J	94074	\$45000.0000	APPOINTED	YES	12/12/18	102
RODRIGUEZ	JOSE	_	94074	\$70000.0000		YES		
SANTOS SHAVITT	BORIS YARIV		94074 40507	\$45000.0000 \$66463.0000		YES	12/28/18 12/28/18	
THOMAS	VICTORIA							
				CITY CLE				
			F TITLE	OR PERIOD ENDIN				
NAME			NUM	SALARY	ACTION		EFF DATE	
ARYAKIA	ROBIN		10124	\$66559.0000		NO	01/02/19	
KARAME	DYLAN	K	10209	\$13.7500	APPOINTED	YES	12/16/18	103
				DEPARTMENT FOR OR PERIOD ENDIN				
			TITLE					
NAME			NUM	SALARY	ACTION		EFF DATE	
AMMONS	AUDREY	J		\$26.9300		YES		
AMMONS	AUDREY			\$28588.0000		NO		
BELLIDO BRANHAM	IRRAIDA MICHELE		09749		APPOINTED APPOINTED			
BROWN			09749		APPOINTED			
BYERS	LOUELLA		10084	\$131412.0000	INCREASE	NO	11/25/18	125
CALDERON	LUIS			\$13.0000	APPOINTED	YES	12/16/18	125
CHEN	LIEW KEW				APPOINTED			
COOKE ENGLISH	RUTH LINDA		52441 09749		APPOINTED APPOINTED			
GONG	PUN		40510	\$64640.0000			12/16/18	
LIGHTY	BLONDELL				APPOINTED			
PHILLIP	MARALYN				APPOINTED			
				INANCIAL INFO S				
				OR PERIOD ENDIN				
NAME			NUM	SALARY	ACTION		EFF DATE	
POSS	BRYAN KE			\$107159.0000 \$75591.0000		NO VEC		
PRYCE	PETROY	ע	1404/	91335T.0000	ALLOIN LED	125	TT/ 04/ TQ	14/
				ARTMENT OF JUVE OR PERIOD ENDIN				

\$40224.0000 RESIGNED

ACTION

PROV EFF DATE AGENCY

01/20/10 130

NO

TITLE

52295

MELANTE

			F OF PAYROLL AD OR PERIOD ENDIN		N			CALHOUN CAMACHO	DEBORAH NIXIDA	9POLL 9POLL	\$1.0000 \$1.0000	APPOINTED APPOINTED	YES	01/01/19 01/01/18	
		TITLE						CAMPBELL	TANTA M	9POLL	\$1.0000	APPOINTED	YES	01/01/18	300
NAME BECKERMAN	JUDITH	NUM 10124	\$ALARY \$72710.0000	ACTION RETIRED	PROV NO	01/01/19	AGENCY 131	CARTER CARTER	DARRELL ROSEAN M	9POLL 9POLL	\$1.0000 \$1.0000	APPOINTED APPOINTED	YES	01/01/19 01/01/19	
GOODWIN	TAKEIRA M	10124	\$72000.0000	APPOINTED	YES	12/30/18	131	CASTILLO	ADAM A	9POLL	\$1.0000	APPOINTED	YES	12/28/18	300
HORNSTEIN JOSEPH	HAROLD C MERLYN J	10050 56058	\$122599.0000 \$71190.0000	RETIRED RETIRED	NO YES	01/20/18 12/29/18	131 131	CASTILLO CAVER	ARNALDO JAMES	9POLL 9POLL	\$1.0000 \$1.0000	APPOINTED APPOINTED	YES YES	01/01/18 12/26/18	300 300
RAHMAN	HASIB	10209	\$13.7500	RESIGNED	YES	12/29/18	131	CHAN	SELINA	9POLL	\$1.0000	APPOINTED	YES	01/01/19	300
VINCENT	ANTOINET M	10124	\$69228.0000	APPOINTED	YES	12/23/18	131	CHIAVIELLO CHILLOUS	SAMER VIOLETA A	9POLL 9POLL	\$1.0000 \$1.0000	APPOINTED APPOINTED	YES YES	01/01/19 01/01/18	
		E	QUAL EMPLOY PRA	CTICES COMM				CHIN	JAMES G	9POLL	\$1.0000	APPOINTED	YES	01/01/19	
		F	OR PERIOD ENDIN	G 01/11/19				CHOWDHURY CHOWDHURY	HUMAIRAT A RABAKA S	9POLL 9POLL	\$1.0000 \$1.0000	APPOINTED APPOINTED	YES	01/01/19 01/01/19	
NAME		NUM	SALARY	ACTION	PROV	EFF DATE	AGENCY	CHU	JANICE	9POLL	\$1.0000	APPOINTED	YES	01/01/18	
BOYLE	JOHN P	21744	\$105268.0000	RESIGNED	YES	12/29/18	133			BOAT	RD OF ELECTION	DOT.T. WORKERS	3		
			'AXI & LIMOUSINE							F	OR PERIOD ENDIN				
		TITLE	OR PERIOD ENDIN	G 01/11/19				NAME		TITLE	SALARY	ACTION	PROV	EFF DATE	AGENCY
NAME		NUM	SALARY	ACTION	PROV		AGENCY	CLARKE	JANICE A	9POLL	\$1.0000	APPOINTED	YES	12/28/18	300
CAMPBELL COSME	CARLENE ROBERT	35116 90698	\$39350.0000 \$232.0000	RESIGNED APPOINTED	NO NO	01/03/19 01/02/19	156 156	COCURULLO COMBS JR	JOSEPH ROBERT A	9POLL 9POLL	\$1.0000 \$1.0000	APPOINTED APPOINTED	YES YES	12/26/18 01/01/18	
000112		,,,,,,			2.0	02, 02, 25	-50	CORCINO	THALIA	9POLL	\$1.0000	APPOINTED	YES	01/01/19	300
		F	PUBLIC SERVIC OR PERIOD ENDIN					CRAWLEY CROFT	CARLA H JOHN L	9POLL 9POLL	\$1.0000 \$1.0000	APPOINTED APPOINTED	YES YES	01/01/18 01/01/19	300 300
		TITLE						CRUZ	MARTHA G	9POLL	\$1.0000	APPOINTED	YES	01/01/18	300
NAME BISSOON	DHENISHA	NUM 10209	\$ALARY \$15.5000	ACTION	PROV	12/30/18	AGENCY 210	CRUZ CRUZ	MIRIAM D ROSA I	9POLL 9POLL	\$1.0000 \$1.0000	APPOINTED APPOINTED	YES YES	01/01/18 01/01/19	
LAMAZON	SHENIKA Q	10209	\$13.5000	APPOINTED	YES	11/26/18	210	CRUZ-RIVERA	DORIS	9POLL	\$1.0000	APPOINTED	YES	01/01/18	300
MCDONALD	SUSAN A	10209	\$14.5000	RESIGNED	YES	12/16/18	210	DATTA DE LEON RODRIGU	BINA P I DIGNA E	9POLL 9POLL	\$1.0000 \$1.0000	APPOINTED APPOINTED	YES YES	12/28/18 01/01/18	
			OFFICE OF LABOR					DEBRUCE BANJO	OLAYINKA J	9POLL	\$1.0000	APPOINTED	YES	01/01/18	300
		F TITLE	OR PERIOD ENDIN	G 01/11/19				DEFENSOR DELACRUZ	STEPHANI L ROSSY L	9POLL 9POLL	\$1.0000 \$1.0000	APPOINTED APPOINTED	YES	01/01/18 01/01/19	
NAME		NUM	SALARY	ACTION	PROV	EFF DATE	AGENCY	DELGADO	LOUIS	9POLL	\$1.0000	APPOINTED	YES	01/01/18	
BRIGHT COTTER	AUBRY R MICHAEL P	56058 06361	\$62577.0000 \$68465.0000	RESIGNED APPOINTED	YES	12/29/18 01/02/19	214 214	DHANPAT DRUMGO	ANOOP DANISAH	9POLL 9POLL	\$1.0000 \$1.0000	APPOINTED APPOINTED	YES YES	01/01/19 01/04/19	
COTTER	MICHIEL I	00301	·		120	01/02/15		EASTERLIN	JULIA	9POLL	\$1.0000	APPOINTED	YES	01/01/18	300
		F	HUMAN RIGHTS C OR PERIOD ENDIN					EATMON ECHEVERRIA	FENUKU FRANCISC	9POLL 9POLL	\$1.0000 \$1.0000	APPOINTED APPOINTED	YES YES	01/01/18 01/01/18	
		TITLE						EDWARDS	WINSTON	9POLL	\$1.0000	APPOINTED	YES	01/01/18	300
NAME BARTHOLOMEW	BRITNEY A	NUM 56056	\$ALARY \$15.1212	ACTION APPOINTED	PROV	12/09/18	AGENCY 226	EISEMAN ELDORR	KEVIN A RANA	9POLL 9POLL	\$1.0000 \$1.0000	APPOINTED APPOINTED	YES YES	01/01/19 01/01/18	
KOCHI	KANDACE C	55016	\$47933.0000	APPOINTED	YES	12/16/18	226	ELSHABRAWI	KAMELA	9POLL	\$1.0000	APPOINTED	YES	01/01/18	300
LIZ PELLERANO	LUISANNE MELISSA N	30087 55018	\$66326.0000 \$47933.0000	INCREASE APPOINTED	NO YES	12/09/18 12/09/18	226 226	ENAM ENGLERT	NILUFAR FRANCIS D	9POLL 9POLL	\$1.0000 \$1.0000	APPOINTED APPOINTED	YES YES	01/01/18 01/01/19	
WHEELER	AZURE	30087	\$58716.0000	APPOINTED	YES	01/02/19	226	ENOCH	FRANCES L	9POLL	\$1.0000	APPOINTED	YES	01/01/18	300
WHITE	SOPHIE E	30087	\$67523.0000	INCREASE	YES	07/22/18	226	ESPEJO GOMEZ EWEN	JAZMIN NICKHESI	9POLL 9POLL	\$1.0000 \$1.0000	APPOINTED APPOINTED	YES YES	12/26/18 01/01/19	300 300
			PT OF YOUTH & C		S			FAROOQI	FAWWAZ	9POLL	\$1.0000	APPOINTED	YES	01/01/18	300
		F	OR PERIOD ENDIN	G 01/11/19				FELDER FELICIANO	AUDREY M JUSTIN	9POLL 9POLL	\$1.0000 \$1.0000	APPOINTED APPOINTED	YES YES	01/01/18 12/26/18	
NAME		NUM	SALARY	ACTION		EFF DATE	AGENCY	FELIX	JEFFREY	9POLL	\$1.0000	APPOINTED	YES	12/27/18	300
BROWN CHEN	PAUL A CHICONG	51402 10050	\$27.5700 \$96681.0000	APPOINTED RESIGNED	YES YES	12/23/18 12/23/18	261 261	FELIZ FERDOUS	LEANDRA B JANNATUL	9POLL 9POLL	\$1.0000 \$1.0000	APPOINTED APPOINTED	YES YES	12/28/18 01/01/18	300 300
GRULICH	LAURA	12627	\$76725.0000	RETIRED	NO	01/01/19	261	FERNANDEZ	EMMA	9POLL	\$1.0000	APPOINTED	YES	01/01/19	
LEWIS RUMI	CHRISTOP M TARIQUE A	10026 40562	\$145000.0000 \$67792.0000	INCREASE RESIGNED	NO YES	12/23/18 12/27/18	261 261	FERNANDEZ FERNANDEZ	LUZ A YINNDRA	9POLL 9POLL	\$1.0000 \$1.0000	APPOINTED APPOINTED	YES YES	01/01/18 01/01/18	
SINCLAIR	ERTHA D	1009A	\$90210.0000	RESIGNED	NO	12/29/18	261	FLORES	JOLENNE G	9POLL	\$1.0000	APPOINTED	YES	12/26/18	
VASQUEZ	PRIMAVER M	56058	\$71000.0000	APPOINTED	YES	12/23/18	261	FLORES FORD	NANCY JEFF	9POLL 9POLL	\$1.0000 \$1.0000	APPOINTED APPOINTED	YES	01/01/19 12/27/18	
			RD OF ELECTION		S			FORDE	C	9POLL	\$1.0000	APPOINTED	YES	01/01/18	
		TITLE	OR PERIOD ENDIN	G 01/11/19				FRANCIS FRANKLIN	DELROY TIA RENE	9POLL 9POLL	\$1.0000 \$1.0000	APPOINTED APPOINTED	YES	01/01/18 01/01/18	
NAME		NUM	SALARY	ACTION			AGENCY	FRIAS	JAMILE G	9POLL	\$1.0000	APPOINTED	YES	12/26/18	300
ADEDOYIN AHMED	ADENIKE FAHMIDA	9POLL 9POLL		APPOINTED APPOINTED	YES	01/01/19 01/01/18	300 300	FUNG GAANDER	AMERICA MARVIN C	9POLL 9POLL	\$1.0000 \$1.0000	APPOINTED APPOINTED	YES	01/01/19 01/01/19	
AKTER	MUSAMMAT N	9POLL	\$1.0000	APPOINTED	YES	01/01/19	300	GAITHER	ERENA S	9POLL	\$1.0000	APPOINTED	YES	01/01/18	300
ALFORD ALLAH	HOWARD RAIMORA Q	9POLL 9POLL	\$1.0000	APPOINTED APPOINTED	YES	01/01/18 01/01/19	300 300	GALARZA GALBRAITH	RICHARD MARY A	9POLL 9POLL	\$1.0000 \$1.0000	APPOINTED APPOINTED	YES	01/01/19 01/01/18	
ALVARADO	ELSIE C	9POLL 9POLL	\$1.0000	APPOINTED	YES	01/01/18	300			DOM	D OF FIRMION	DOLL MODERN	,		
AMADI AMBERSLIE	UCHE A ASHA J	9POLL	\$1.0000	APPOINTED APPOINTED	YES YES	01/01/18 12/27/18	300 300				RD OF ELECTION OR PERIOD ENDIM		-		
AMILCAR ANDERSON	SHEILA JASMIN M	9POLL 9POLL		APPOINTED APPOINTED	YES	12/27/18 12/26/18	300 300	NAME		TITLE	SALARY	ACTION	ייספק	EFF DATE	AGENCY
ANSWICK	HAZEL J	9POLL	\$1.0000	APPOINTED	YES	01/01/19	300	GARCIA LOPEZ	CHRISCEL A	9POLL	\$1.0000	APPOINTED	YES	01/01/19	300
ARMSTRONG AYBAR	NARAYANI N FRANCISC D	9POLL 9POLL		APPOINTED APPOINTED	YES	01/01/18 01/01/19	300 300	GARRIS GENCO	HERBERT R JOANN	9POLL 9POLL	\$1.0000 \$1.0000	APPOINTED APPOINTED	YES	01/01/18 12/26/18	
BAH	FATMATA	9POLL	\$1.0000	APPOINTED	YES	01/01/19	300	GIBBS	KATHY	9POLL	\$1.0000	APPOINTED	YES	01/01/18	300
BALDE BANKS	RABIATOU DORIAN	9POLL 9POLL		APPOINTED APPOINTED	YES	01/01/19 01/01/18	300 300	GLOVER GOFFIN	TRACIA D TAMELE A	9POLL 9POLL	\$1.0000 \$1.0000	APPOINTED APPOINTED	YES YES	12/28/18 01/01/19	
BARRETT	TINA S	9POLL	\$1.0000	APPOINTED	YES	01/01/18	300	GOMEZ	CHRISTIA M	9POLL	\$1.0000	APPOINTED	YES	01/01/19	300
BAYSAH BEAUTY	ANSU C REZIA	9POLL 9POLL		APPOINTED APPOINTED	YES YES	01/01/18 01/01/19	300 300	GOMEZ GOMEZ-RAMIREZ	DAVID NELLY M	9POLL 9POLL	\$1.0000 \$1.0000	APPOINTED APPOINTED	YES	01/04/19 01/01/18	
BECTON	JAY B	9POLL	\$1.0000	APPOINTED	YES	01/01/18	300	GONSALVES	CHANDRA	9POLL	\$1.0000	APPOINTED	YES	01/01/18	300
BEGUM BELEN	REMA JOSE M	9POLL 9POLL		APPOINTED APPOINTED	YES	01/01/19 12/26/18	300 300	GONZALES GONZALEZ	DAISY MINERVA	9POLL 9POLL	\$1.0000 \$1.0000	APPOINTED APPOINTED	YES	01/01/18 12/28/18	
BELL	FELICIA	9POLL	\$1.0000	APPOINTED	YES	01/01/18	300	GONZALEZ	RONALD F	9POLL	\$1.0000	APPOINTED	YES	01/01/19	300
BELTRE BENABE	JAVIER F MARIO	9POLL 9POLL		APPOINTED APPOINTED	YES	12/26/18 01/01/18	300 300	GORDON GRADY	JEREMY L SHARON L	9POLL 9POLL	\$1.0000 \$1.0000	APPOINTED APPOINTED	YES YES	12/26/18 12/28/18	
BENN	TALEIJA	9POLL	\$1.0000	APPOINTED	YES	01/01/18	300	GRAHAM	CLAUDE J	9POLL	\$1.0000	APPOINTED	YES	01/01/18	300
BETHEA BORTUGNO	TIESHA T ANTHONY J	9POLL 9POLL		APPOINTED APPOINTED	YES	12/28/18 01/01/18	300 300	GRANT GRIFFITH	JERKEIDA ANDREA B	9POLL 9POLL	\$1.0000 \$1.0000	APPOINTED APPOINTED	YES	12/26/18 01/01/18	
BRAND	KELVIN T	9POLL	\$1.0000	APPOINTED	YES	01/01/18	300	GUERRA	JOANNIE	9POLL	\$1.0000	APPOINTED	YES	01/01/18	300
BRONW WRIGHT BROWN	TYZHANE ADRJANE	9POLL 9POLL		APPOINTED APPOINTED	YES	01/01/19 01/01/18	300 300	GYAMFI HABIB	FRANCIS MOHAMMED A	9POLL 9POLL	\$1.0000 \$1.0000	APPOINTED APPOINTED	YES	01/01/18 01/01/19	
BROWN-MODESTE	EVAN	9POLL	\$1.0000	APPOINTED	YES	01/01/19	300	HANCEL	TANYA R	9POLL	\$1.0000	APPOINTED	YES	01/01/18	300
BRYANT BUCETA	DANA JULIAN	9POLL 9POLL	\$1.0000 \$1.0000	APPOINTED APPOINTED	YES YES	01/01/19 12/26/18	300 300	HARILAL HARKINS	FABIANA JERNAE	9POLL 9POLL	\$1.0000 \$1.0000	APPOINTED APPOINTED	YES	01/01/18 12/26/18	
BUNDY	ELIZABET E	9POLL	\$1.0000	APPOINTED	YES	01/01/18	300	HARRIS	CAROLYN G	9POLL	\$1.0000	APPOINTED	YES	01/01/18	300
BYRD	DIANA	9POLL	\$1.0000	APPOINTED	YES	01/01/18	300	HERNANDEZ	PRISCILL	9POLL	\$1.0000	APPOINTED	YES	01/01/18	300